

EXECUTIVE SUMMARY		1
INTRODUCTION		3
BACKGROUND		4
WATER POLLUTION CONTROL IN INDIANA	4	
IDEM'S WATERSHED APPROACH	5	
IDEM'S OFFICE OF WATER QUALITY PROGRAMS	6	
Water Quality Standards Program		6
National Pollutant Discharge Elimination System Permit Program		8
Compliance and Technical Assistance Program		9
Storm Water Program		10
Wetlands Program		11
Total Maximum Daily Load Program		13
Nonpoint Source Pollution Program		14
Volunteer Monitoring Programs		18
COORDINATION WITH OTHER AGENCIES	19	
Indiana Department of Natural Resources		20
Indiana Conservation Partnership		22
National Water Quality Initiative		23
Indiana Water Monitoring Council		25
COST/BENEFIT ASSESSMENT	28	
Funding Water Quality Improvements through Better Infrastructure		29
Successes in Water Quality Improvement through Strategic Measures		29
Grand Calumet River Indiana Harbor Ship Canal Area of Concern		32
SPECIAL STATE CONCERNS AND RECOMMENDATIONS	33	
SURFACE WATER MONITORING AND ASSESSME	NT	33
SURFACE WATER MONITORING STRATEGY	34	
Probabilistic Monitoring Program		35
DATA QUALITY ASSURANCE AND QUALITY CONTROL	36	
DATA MANAGEMENT	37	
Management of Water Quality Monitoring Data		37

Management of Water Quality Assessment Information		3/
WATER QUALITY ASSESSMENTS	39	
Water Quality Data Used to Make Designated Use Assessments		39
Water Quality Assessment Methodology		40
REPORTING WATER QUALITY ASSESSMENT RESULTS	42	
Indiana's Consolidated List		42
Indiana's 303(d) List of Impaired Waters		43
CLEAN WATER ACT SECTION 305(B) ASSESSMENTS	43	
Rivers and Streams Water Quality Assessment		45
Great Lakes Shoreline Water Quality Assessment		45
Lake Michigan Water Quality Assessment		45
Lake Water Quality Assessment		46
CLEAN WATER ACT SECTION 314 ASSESSMENTS	46	
PUBLIC HEALTH/AQUATIC LIFE CONCERNS	47	
Fish Consumption		47
Cyanobacteria and Algal Toxins		48
Fish Kills and Chemical or Other Spills		49
GROUND WATER ASSESSMENT		49
INTRODUCTION TO INDIANA GROUND WATER	50	
Major Sources of Ground Water Contamination		50
Ground Water Protection Programs		53
Ground Water Monitoring for Public Water Supplies		55
Statewide Ground Water Monitoring Network		56
REFERENCES		59
APPENDICES		
Appendix A: Tables		
Appendix B: Figures		
Appendix C: Metadata and Definitions		
Appendix D: Status of Category 4 Waters		
Appendix E: IDEM's Short Term Schedule for Total Maximum Daily Load	d Developmen:	t

Appendix F: IDEM's Long Term Schedule for Total Maximum Daily Load Development

Appendix G: IDEM's 305(b)/303(d) Monitoring, Assessment, Reporting and Listing Schedule

Appendix H: Comprehensive Aquatic Life Use and Recreational Use Assessments

Appendix I: Indiana's Consolidated List – Categories 1-5

Appendix J: Trophic Status and Trends of Indiana's Lakes

Appendix K: Summaries of Hydrolgeologic Settings and Ground Water Quality in Indiana

Appendix L: IDEM's Notice of Comment Period for the draft 2016 303(d) List of Impaired Waters and Consolidated Assessment and Listing Methodology

LIST OF TABLES (APPENDIX A)

Table 1: Summary of designated use support by waterbody type.

Table 2: Atlas information.

Table 3: 205(j) and 319(h) investments in SFY 2003-2013.

Table 4: Reductions in sediment, phosphorus, and nitrogen reaching Indiana waters.

Table 5: Water quality improvements in Indiana watersheds reported to U.S. EPA for measures SP-12 and WQ-10.

Table 6: Binational phosphorus load reduction targets for Lake Erie under the Great Lakes Water Quality Agreement, Annex 4.

Table 7: SRF investments in SFY 2012 and 2015.

Table 8: A comparison of means for selected nonpoint source pollution-related parameters at two sites on Emma Creek, before (2007–2008) and after (2009–2010) BMP implementation.

Table 9: Pathogen concentrations in colony-forming units per 100 milliliters (cfu/100mL) and dissolved oxygen levels in milligrams per liter (mg/L) in the Devils Backbone segment of Indian Creek, 2000 and 2010.

Table 10: OWQ's primary water quality monitoring objectives and the type of monitoring approaches needed to meet them.

Table 11: External data sets that met the data quality requirements for 305(b) assessment and 303(d) listing processes under the draft EDF.

Table 12: Summary of water quality assessment methodology for determining designated use support.

Table 13: Individual use support summary for Indiana streams.

Table 14: Summary of national and state causes impairing Indiana streams.

Table 15: Summary of national and state sources impairing Indiana streams.

Table 16: Individual use support summary – Indiana's Great Lakes shoreline.

- Table 17: Summary of national and state causes impairing Indiana's Great Lakes shoreline.
- *Table 18: Summary of national and state sources impairing Indiana's Great Lakes shoreline.*
- Table 19: Individual use support summary for Lake Michigan.
- Table 20: Summary of national and state causes impairing Lake Michigan.
- Table 21: Summary of national and state sources impairing Lake Michigan.
- Table 22: Individual use support summary for Indiana Lakes.
- Table 23: Summary of national and state causes impairing Indiana Lakes.
- Table 24: Summary of national and state sources impairing Indiana Lakes.
- Table 25: Lake classification scheme for Indiana.
- Table 26: Trophic status of lakes assessed 2005-2013.
- *Table 27: Trends in the trophic status of lakes assessed 2005-2013.*
- Table 28: Calls, spills and fish kills reported from 1998 to 2016.
- Table 29: Major sources of ground water contamination.
- *Table 30: Ground water protection programs and activities currently established or under development in Indiana.*
- Table 31: Indiana Ground Water Monitoring Network analytical results, 2012.
- Table 32: Summary statistics calculated from nitrogen concentrations measured as milligrams per liter (mg/L) nitrate-nitrite for Indiana's generalized hydrogeologic settings.
- Table 33: Average nitrogen concentrations measured as milligrams per liter (mg/L) nitratenitrite for each hydrogeologic setting calculated for different well type and depth, aquifer conditions and aquifer sensitivity.
- Table 34: Summary statistics calculated from arsenic concentrations in micrograms per liter (ug/L) for Indiana's generalized hydrogeologic settings.
- Table 35: Average arsenic concentrations in micrograms per liter (ug/L) for each hydrogeologic setting calculated for different well type and depth, aquifer conditions and aquifer sensitivity.

LIST OF FIGURES (APPENDIX B)

- Figure 1: Surface water monitoring sites sampled 2010-2015.
- Figure 2: State Revolving Fund Clean Water Program projects 1992-2016.
- Figure 3: State Revolving Fund Drinking Water Program projects, 1999-2016.
- Figure 4: Paired watersheds used to measure water quality improvements in the Emma Creek watershed.
- Figure 5: Water quality monitoring in the Devils Backbone section of Indian Creek.
- Figure 6: IDEM's nine-year rotating basin monitoring schedule for 2011-2019.

Figure 7: Decision-making process for determining Consolidated List categories for Indiana Waters.

Figure 8: IDEM's statewide ground water monitoring network.

Figure 9: Ground water monitoring results for nitrogen (as nitrate-nitrite), sampled from May 2013 to August 2014, shown within areas of hydrologic sensitivity identified by Fleming, et al (1995).

Figure 10: Ground water monitoring results for nitrogen (as nitrate-nitrite), sampled from May 2013 to August 2014, shown within the context of aquifer sensitivity as determined by Letsinger (2015).

Figure 11: Ground water monitoring results for arsenic, sampled from May 2013 to August 2014.

METADATA AND DEFINITIONS (APPENDIX C)

Table 1: Data dictionary and notes.

Table 2: User flags in the database.

Table 3: Codes used in the Assessment Database (ADB) to describe causes of water quality impairments.

Table 4: Codes used in the Assessment Database (ADB) to describe sources of water quality impairments.



EXECUTIVE SUMMARY

Section 305(b) of the federal Clean Water Act (CWA) requires states to prepare and submit a water quality assessment report of state water resources to the U.S. Environmental Protection Agency (U.S. EPA) every two years. States are also required to develop and submit a list of impaired waters to U.S. EPA for approval under CWA Section 303(d).

IDEM used agency-collected data and other data collected by other organizations to develop this report. IDEM's solicitation, review and use of external data are described in detail in the section of this report entitled, Assessment Methodology and Summary Data. IDEM data used to develop this report were collected in accordance with IDEM's 2010 water quality monitoring strategy (WQMS), which describes a nine-year basin rotation approach to monitoring for CWA purposes. Using this strategy, one basin (approximately 10% of the state) is monitored each year, which provides a comprehensive statewide data set for assessments every nine years. The most current and readily existing available data were reviewed for the purposes of making 305(b) assessment and 303(d) listing decisions using IDEM's consolidated assessment and listing methodology (CALM).

A summary of IDEM's methods for determining support of beneficial uses is provided in the Assessment Methodology and Summary Data Section. IDEM's CALM is provided in its entirety in Appendix L along with Indiana's draft 2016 303(d) Impaired Waters List. Indiana's water quality standards provide the basis for IDEM's CWA Section 305(b) water quality assessments, designating the beneficial uses that Indiana waters must support. Of the beneficial uses designated in the state's water quality standards, IDEM assesses aquatic life use support, recreational use support and drinking water for surface waters that serve as a public water supply. IDEM also assesses waterbodies for fish consumption. Although there are additional uses

designated in Indiana's water quality standards, IDEM limits its assessments to these four uses because the criteria in place to protect them are more stringent than those necessary to protect other uses. Thus, by protecting these four uses, other uses such as agricultural and industrial uses are also protected.

IDEM conducts water quality assessments using both statistical and empirical methods. Using data from its Probabilistic Monitoring Program, IDEM determines statistically for each of Indiana's nine major basins the percentage of river and stream miles that are meeting recreational and aquatic life uses and the percentage likely to be impaired. While the results from IDEM's comprehensive assessments cannot be applied to specific waterbodies, they provide important information regarding the overall water quality condition of waters in each basin. IDEM also uses the data it collects through its Probabilistic Monitoring Program and other available data to make reach-specific assessments of rivers and streams for recreational and aquatic life uses. Other empirical assessments include waterbody-specific assessments for fish consumption and public water supply.

IDEM completed its first comprehensive aquatic life use support assessments for the entire state in 2002 and reported similar information for recreational uses for the first time in 2012. IDEM published its first Integrated Report (IR) in 2002, which has been revised biennially since then. The 2016 IR provides the most recent comprehensive report on Indiana water quality to date.

Results from IDEM's comprehensive recreational and aquatic life use support assessments are provided in this report (Appendix E). Cumulative results for IDEM's stream-specific assessments are summarized in Table 1 (Appendix A). Approximately 68 percent of the 37,693 stream miles assessed for aquatic life use were found to be fully supporting. Approximately 26 percent of the 31,683 stream miles assessed support full body contact recreational use. Almost all of Indiana's 59 miles of Lake Michigan shoreline outside the Indiana Harbor fully supports aquatic life use, while only 7% of the shoreline waters support full body contact recreational use.

Causes of nonsupport (impairment) are included in this report for each waterbody type including flowing waters (rivers and streams) and non-flowing waters (lakes and reservoirs). Lake Michigan and its shoreline in Indiana are also discussed in this report. Pathogens are the top cause of stream impairments, impacting more than 23,000 miles of streams. Polychlorinated biphenyl (PCB) in fish tissue impacts more than 4,900 miles of streams while mercury in fish tissue impacts nearly 760 miles. Nearly 8,300 stream miles also have biological communities with measurable adverse response to pollutants.

Potential sources impacting Indiana waters include nonpoint sources that impact 16,040 miles of streams, while unknown sources impact almost 10,000 miles of streams. IDEM has several programs in place to address nonpoint source pollution. The Nonpoint Source Program and the Total Maximum Daily Load Program work together to facilitate restoration of impaired waters by locally-led groups committed to improving Indiana's water resources. IDEM's Watershed Specialists promote the holistic watershed approach by working closely with these groups to ensure they have the resources and information they need to succeed in their restoration efforts.



INTRODUCTION

States are required by the Clean Water Act (CWA) to prepare a water quality assessment report of state water resources and a list of impaired waters to submit to the U.S. Environmental Protection Agency (EPA) every two years. In 2002, the U.S. EPA encouraged states to combine the information that was previously submitted as two separate reports – the 305(b) water quality monitoring and assessment report and the 303(d) list of impaired waters – into one integrated report following the two-year schedule mandated in CWA Section 305(b).

The Indiana Department of Environmental Management (IDEM), Office of Water Quality (OWQ) publishes the Indiana Integrated Water Quality Monitoring and Assessment Report (IR) every two years. Using U.S. EPA's integrated format, Indiana's IR contains two lists – the Consolidated List and the 303(d) List of Impaired Waters. While they differ in purpose and scope, together they provide a comprehensive assessment of surface water quality conditions throughout the state of Indiana. The Consolidated List contains comprehensive statistical assessments for all major basins in the state, which is developed to fulfill CWA Section 305(b) requirements. The 303(d) List of Impaired Waters is a subset of the Consolidated List and identifies only those waters that are impaired and for which total maximum daily loads (TMDLs) are required per CWA Section 303(d). In accordance with U.S. EPA guidance, the IR also contains information on trends and trophic state of Indiana's lakes pursuant to CWA Section 314 as well as information pertaining to Indiana's ground water and wetland resources.

IDEM's OWQ prepared the 2016 IR following the guidelines provided by U.S. EPA (1997a, 1997b, 2005, 2006a, 2009a, 2011, 2013 & 2015). This report for 2016 meets the reporting requirements articulated in Sections 305(b), 303(d) and 314 of the CWA.

Most of the data used in this report come from IDEM's Probabilistic Monitoring Program, which employs a stratified random sampling (probabilistic) design to generate a representative set of sampling locations for each basin. IDEM uses probabilistic results to make comprehensive use support assessments, which are statistically valid statements about the overall water quality within a given watershed. The same data used to make comprehensive statistical assessments for a given basin are also applied to the specific stream or stream reach from which they were collected in order to make site-specific assessments.

In addition to data from the Probabilistic Monitoring Program, results from IDEM's targeted monitoring programs were used to make empirical, waterbody-specific assessments included in this report, including the Fixed Station Monitoring Program, the Watershed Characterization (formerly Baseline) Monitoring Program, the Fish Tissue Contaminant Program, and the Special Studies Program. Results from monitoring conducted by Indiana-University's Indiana Clean Lakes Program, which operates under a contractual agreement with funding from IDEM, were also used.

IDEM stores assessment information – decisions about water quality based on the data collected – in the Assessment Database. The Assessment Database is continually updated with new assessment information in order to facilitate the transmittal to U.S. EPA of the most up-to-date and accurate information concerning Indiana waters.

BACKGROUND

Indiana is located on the eastern edge of the North American great interior plains. The North - South continental divide traverses through northern Indiana, draining watersheds into the Great Lakes basin and the Mississippi River and Ohio River systems. Surface water in the northern one-quarter of the state flows north into the Great Lakes and then through the St. Lawrence River to the Atlantic Ocean. The southern three-quarters of the state drains into the Ohio River or Illinois River, flows into the Mississippi River and then south to the Gulf of Mexico. Indiana has approximately 63,130 miles of rivers, streams, ditches and drainage ways based on the Indiana Reach Index, which is keyed to the U.S. Geological Survey's high resolution (1:24,000 scale) National Hydrography Dataset (UGSG, 2014). State water types are described in Table 2 (Appendix A). Metadata and definitions for this report are located in Appendix C.

WATER POLLUTION CONTROL IN INDIANA

Water pollution control authority is shared by several agencies in Indiana. IDEM holds authority to carry out several Clean Water Act (CWA) programs, including Sections 305(b), 303(d), 314, and others. The Indiana State Department of Health (ISDH) has regulatory authority for septic systems, and the Office of the Indiana State Chemist (OISC) regulates pesticides and nutrients.

The State Soil Conservation Board (SSCB), Indiana State Department of Agriculture (ISDA), and the Indiana Department of Natural Resources (IDNR) – including its Lake and River Enhancement (LARE) Program and its Lake Michigan Coastal Program (LMCP) – administer voluntary and grant programs to help abate various types of nonpoint source pollution. Indiana also partners with many federal agencies and nonprofit organizations in order to accomplish its work, including assistance from the United States Geological Survey (USGS), the United States Environmental Protection Agency (USEPA), the United States Department of Agriculture (USDA), the United States Fish and Wildlife Service (USFWS), the United States Forest Service (USFS), and the National Park Service. Additional research, technical and funding assistance is provided by Purdue University and its Extension Service, Indiana University, The Nature Conservancy, the Indiana Water Monitoring Council, county soil and water conservation districts, and local non-profit and ad-hoc watershed groups.

IDEM'S WATERSHED APPROACH

IDEM employs a watershed approach in its Clean Water Act (CWA) programs. This approach is hydrologically well defined and geographically focused, providing an effective framework to address water quality issues by taking into account land, air and water stressors. Key benefits of the watershed approach are that it integrates multiple programs through coordination of public, private, and not-for-profit stakeholders and leverages limited resources to address priority concerns.

The foundation of IDEM's watershed approach is internal and external collaboration across program areas through timely and effective communication and adaptive management. IDEM's work with other state and federal agencies and other external organizations is described in more detail in later sections of this report.

Internally, IDEM's senior staff, including the commissioner, meets weekly to discuss progress on priorities as well as emerging concerns and then relays this information to IDEM's Office of Water Quality (OWQ) managers at their weekly meeting. Cross-program teams continually work to develop strategies and work plans that ensure internal resources are focused on addressing the most significant environmental issues affecting water quality.

IDEM's water quality monitoring also employs a watershed approach. IDEM adopted a statewide rotating basin approach to watershed monitoring in 1996 in order to regularly update the water quality information for the entire state. From 1996-2010, IDEM monitored watersheds throughout the state on a five-year rotation, which provided a complete update once every five years.

In 2010, IDEM revised its water monitoring strategy and began using a nine-year rotating basin approach in 2011, which will result in a comprehensive and updated data set for the entire state in 2019. The water quality assessments included in this report are cumulative and include all waterbodies that have been assessed to date in all basins of the state. Figure 1 (Appendix B) shows the monitoring locations for all of IDEM's surface water sampling programs and illustrates the sampling density achieved through IDEM's water quality monitoring strategy over

the past five years (2011-2015).

IDEM'S OFFICE OF WATER QUALITY PROGRAMS

IDEM's Clean Water Act (CWA) programs work together to protect and improve the quality of Indiana's surface waters. Indiana's water quality standards, which are developed by the Office of Water Quality (OWQ) Water Quality Standards (WQS) program, provide the foundation for implementation of many of IDEM's CWA programs. IDEM's water monitoring programs provide much of the data necessary to conduct CWA Section 305(b) water quality assessments and to support the development of Indiana's 303(d) List of Impaired Waters and total maximum daily loads (TMDLs) required under Section 303(d) of the CWA.

Nonpoint source (NPS) pollution is addressed primarily through non-regulatory watershed management planning and implementation projects funded through IDEM's NPS Program and through the development of TMDLs for impaired waters. The agency's National Pollution Discharge Elimination System (NPDES) provides a robust regulatory program to control point sources of pollution to Indiana surface waters.

IDEM also works with the Indiana Finance Authority (IFA) to issue low cost loans to communities for infrastructure improvements to their wastewater and drinking water facilities. Many of these loans go to municipalities in watersheds where water quality impairments have been identified and for which total maximum daily loads (TMDLs) have been approved by the U.S. Environmental Protection Agency (EPA). It is anticipated that in time these projects will result in measureable improvements in water quality.

Water Quality Standards Program

Indiana's WQS can be found in 327 IAC Article 2. They were first adopted into the Indiana Administrative Code (IAC) in 1986 and underwent significant revisions in 1990. At that time, Indiana adopted numeric criteria into its WQS for all pollutants for which U.S. EPA had developed ambient water quality criteria for the protection of either human health or aquatic life. Procedures for developing additional criteria were also included in these rules.

Beneficial uses, which are the uses that the waterbody should support, were also established at that time. With a few exceptions, all waters in Indiana were designated for warm water aquatic life use, full body contact recreational use, public water supply (where there are drinking water

¹There are 34 streams or stream reaches designated for limited use in 327 IAC 2-1-11(a) and 327 IAC 2-1-1.5-19(a). These waters so designated after use attainability analyses confirmed their inability to fully support aquatic life use due to natural low flow conditions throughout much of the year. In 2007, another limited use designation was added to Indiana's WQS in 327 IAC 2-1-3.1, which is applicable only to waters receiving wet weather discharges from combined sewer overflows (CSOs). Currently, no waters are so designated because to date, no communities with CSOs have completed the steps required to receive this designation. Indiana's WQS also include waters that are designated as outstanding state resources in 327 IAC 2-1.5-19(b), 327 IAC 2-1.3-3(d) and 327 IAC 2-1-11(b). Thus, all waters in the state are currently designated for uses consistent with the requirements of the CWA or U.S. EPA's implementing regulations and have criteria appropriate to determine support of these uses.

intakes from surface waters), industrial uses and agricultural uses. In addition, certain waters, where natural temperature conditions will support cold water fisheries, were designated for put-and-take (stocked) trout fishing. For those waters where multiple uses exist, the criteria that support the most stringent uses must be met. The most stringent criteria in Indiana's WQS are those established to protect aquatic life use, recreational uses for all Indiana waters and where applicable, public water supply. IDEM's water quality assessments focus primarily on these uses and are based on the narrative and numeric criteria in the WQS established to protect them.

NPDES permits are also based on Indiana's WQS. In 1993, the rules and regulations that guide the implementation of Indiana's WQS through NPDES permits were extensively revised. Although this revision resulted in significant changes to these rules, only minor changes were made to Indiana's WQS.

With the issuance of the final Great Lakes Water Quality Guidance in 1995, IDEM began the process of revising the WQS and implementation regulations for those waters in Indiana's Great Lakes system. These revisions incorporated the various criteria and procedures identified in the guidance into Indiana's WQS. As a part of this rulemaking, IDEM also developed procedures to implement the antidegradation policy for all substances discharged to waters in the Great Lakes system. These revisions adopted by the Indiana Water Pollution Control Board became effective in February, 1997 and were subsequently submitted to the U.S. Environmental Protection Agency (EPA) for approval.

Ground water quality standards became effective in March 2002. Drinking water from public water supplies is regulated through the Safe Drinking Water Act (SDWA). IDEM defines public water supplies in accordance with the SDWA and has established minimum requirements regarding the information included in consumer confidence reports, which public water suppliers must deliver to their customers annually.

WQS development is an ongoing process. For example, 2008, in order to begin using fish tissue data to make its fish consumption assessments, IDEM had to first derive a numeric criterion for polychlorinated biphenyls (PCBs) in fish tissue. IDEM used U.S. EPA guidance for calculating screening values for target analytes, which provides the basis for developing water quality criteria for the protection of human health.

In 2012, Indiana formally adopted antidegradation standards and implementation procedures applicable to all waters of the state. These rules supersede previous antidegradation rules established in 1997, which applied only to the Great Lakes Basin. And in 2013, Indiana adopted revised chloride criteria developed by the WQS Program based on hardness and sulfate concentrations.

U.S. EPA has required all states to develop numeric water quality criteria for nutrients to support CWA Assessments and permit development. The agency has also issued guidance that appears to give states flexibility in the development of nutrient criteria if the state and U.S. EPA have agreed on a plan to accomplish this goal. Indiana is actively participating in this effort and has submitted a nutrient criteria development plan to U.S. EPA that includes a schedule for the development of nutrient criteria. This plan has been approved by U.S. EPA and is kept updated.

In accordance with the approved plan, IDEM is working with U.S. EPA Region 5 and the United States Geological Survey (USGS) to develop nutrient criteria for different water body types throughout the state. IDEM has worked collaboratively with the USGS in Indianapolis over the last 14 years to collect and analyze relevant stream data from waters throughout the state. Recent analyses of these data indicate that another study is warranted, this time collecting diurnal dissolved oxygen in addition to nutrient parameters for flowing streams. For lakes and reservoirs, data analysis was completed in 2008 by LimnoTech, Inc. IDEM then performed additional analyses on the data set to refine the nutrient benchmarks developed by LimnoTech. On June 30, 2010, IDEM issued a first notice in the Indiana Register announcing a rulemaking to formally incorporate numeric nutrient water quality criteria for lakes and reservoirs into Indiana's water quality standards. IDEM also developed a non-rule policy that went into effect on 12/12/2014 to limit total phosphorus discharge to 1 mg/L for wastewater treatment plants discharging ≥1 million gallons per day.

Currently, IDEM is planning revisions to the metals criteria in the WQS for the protection of aquatic life and human health. On March 5, 2014, IDEM issued a first notice in the Indiana Register announcing a rulemaking to formally incorporate revised water quality criteria for dissolved metals into Indiana's water quality standards. More information about this rulemaking can be found on IDEM's WQS website at: http://in.gov/idem/cleanwater/2329.htm.

IDEM has also collected considerable data on the macroinvertebrate and fish communities for many Indiana waters. A 2014 evaluation of IDEM's biological monitoring program revealed a need to select reference sites that are based on quantitative descriptions of non-biological characteristics (primarily land use and landscape condition); to refine macroinvertebrate assessment techniques; to update biological indices; and to establish a biological condition gradient to characterize the state of aquatic communities in Indiana waters at a finer resolution. IDEM has begun this work through a Section 106 Monitoring Initiative grant from the U.S. EPA.

National Pollutant Discharge Elimination System Permit Program

Point source pollution in Indiana is controlled primarily through permits issued by IDEM for discharges to surface water under the National Pollutant Discharge Elimination System (NPDES) Permit Program in IDEM's Permits Branch. Regulated facilities which discharge to waters of the state must apply for and receive a NPDES permit. Limitations in each permit are determined based on water quality criteria developed to protect all designated and existing uses of the receiving water body.

The Permits Branch issues individual (municipal, semi-public and industrial) NPDES permits. The program also issues industrial wastewater pretreatment permits to industries that discharge to municipal wastewater treatment plants. In addition, the Permits Branch issues general permits for:

- Hydrostatic testing
- Non-contact cooling
- Sand and gravel operations
- Petroleum product terminals
- Groundwater petroleum remediation systems
- Coal mines

There are currently 1194 active individual NPDES permits, 180 pretreatment permits, and 300 facilities covered by general permits.

The Permits Branch is also responsible for the review and approval of long term control plans (LTCPs) submitted by communities to reduce discharges from combined sewers. All of the combined sewer overflow communities for which IDEM is the lead regulating agency are currently under one of three enforceable mechanisms (permit, agreed order or state judicial agreement). These mechanisms are in place to help implement the approved LTCP and/or to develop and implement an approvable LTCP. There are two remaining communities for which U.S. EPA is the lead regulating agency that have not yet entered into an enforceable mechanism for development and implementation of an approved LTCP. These communities are still in negotiations with U.S. EPA.

Compliance and Technical Assistance Program

The Compliance Branch in the Office of Water Quality is responsible for the following:

- Conducting routine inspections of wastewater treatment plants to evaluate operation and maintenance, as well as complaint investigations.
- Providing operator assistance and training.
- Administration of the wastewater operator continuing education and certification program.
- Entering a wide range of NPDES compliance data into the Federal ICIS data system.
- Tracking reported bypass and overflow events.
- Administration of the sewer ban and early warning program.
- Review of compliance data, including data quality assurance.
- Conducting informal enforcement actions through the issuance of violation letters, and assisting in the enforcement process.
- Oversight and auditing of municipal pretreatment programs in the 47 municipalities with U.S. EPA delegated pretreatment programs.
- Administering the laboratory proficiency program.

The Compliance Branch works closely with the Permits Branch and staff from the OWQ's Enforcement section to ensure that permit limits are adequate for protection of designated uses and dischargers remain in compliance with their permit requirements. For example, when unpermitted dischargers are identified, or when NPDES permit holders are found to be in violation of permit limitations or conditions, they may be referred to OWQ's Enforcement section for appropriate action.

Storm Water Program

Storm water run-off from urban, industrial, and rural areas contributes to water pollution in Indiana. IDEM's Stormwater Programs process permit applications and issue permits, conducts compliance inspections, and conducts audits for three program areas that together, help to mitigate the impacts of storm water to Indiana waters. These program areas target storm water discharges from construction site run-off, industrial storm water run-off, and municipal separate storm sewer systems.

Most of the activities that discharge storm water are regulated through general permits. General permits are issued through rulemaking and as such, become part of Indiana's Administrative Code. Unlike individual permits, which IDEM issues to individual permittees when needed, general permits apply universally to all entities required to operate in accordance with the rule.

Construction Site Run-off

Any activity that results in the disturbance of one acre or more of land requires a permit in accordance with 327 IAC 15-5 (commonly known as "Rule 5"). Rule 5 is intended to reduce pollutants, principally sediment, which is a result of soil erosion. Rule 5 also covers other activities associated with construction projects including, concrete washout; fueling, etc. Most construction projects in Indiana are regulated through the general Rule 5 permit. However, in cases where an adverse environmental impact from a project site is evident or if IDEM determines that the discharge will significantly lower water quality, an individual permit may be required.

Industrial Storm Water

Industrial storm water is managed through a general permit developed in accordance with 327 IAC 15-6 (commonly known as "Rule 6"). Rule 6 permits are required for certain categories of industrial activities that are exposed to storm water and where the run-off is discharged through a point source to one or more Indiana waters. There are at least 32 categories of industrial activities regulated under Rule 6. Most industrial activities in Indiana are covered by the Rule 6 general permit. However, under certain circumstances, an industrial facility may require an individual storm water permit. Individual permits are typically required only if a regulated industrial activity category has established effluent limitations under IDEM's NPDES Program or if IDEM determines the storm water discharge will significantly lower water quality.

Municipal Separate Storm Sewer Systems

Municipal separate storm sewer systems (MS4s) are entities that are required by IDEM under 327 IAC 15-13, or "Rule 13" to develop and implement a local storm water management program.

The first MS4s were designated in 1990 and included cities (and certain counties) with a population of 100,000 or more. In Indiana, the City of Indianapolis is the only designated Phase I MS4. The city has an individual storm water permit that was specifically written to address storm water quality and management.

Federal Phase II MS4 rules were complete in 1999 and designated small urbanized areas such as cities, towns, universities, colleges, correctional facilities, hospitals, conservancy districts, homeowner's associations and military bases located within urbanized areas, as delineated by the U.S. Census Bureau. Most of these MS4s are covered under a general permit and are required to develop a storm water quality management plan that must address six minimum control measures (public education, public involvement, illicit discharged detection and elimination, construction site run-off, post-construction run-off, and good housekeeping for MS4 owned and operated facilities). Indiana currently has 186 MS4 permittees implementing Storm Water Quality Management Plans under a general permit.

Wetlands Program

IDEM administers the federal Clean Water Act (CWA) Section 401 Water Quality Certification (WQC) Program and also administers Indiana's State Isolated Wetlands Law (IC 13-18-22) for those wetlands that are not under federal jurisdiction.

IDEM regulates the placement of fill materials, excavation (in certain cases) and mechanical clearing of wetlands and other waterbodies. IDEM draws its authority from the federal CWA, state law and rules for state-regulated wetlands, and from Indiana's water quality standards. IDEM regulates some activities in waterbodies in conjunction with the U.S. Army Corps of Engineers (ACOE).

Anyone who wants to place fill materials, use heavy equipment to excavate, dredge, or mechanically clear areas within a jurisdictional wetland, lake, river or stream must first apply to the ACOE for a CWA Section 404 permit. If the ACOE decides a permit is needed, then the person must also obtain a CWA Section 401 WQC from IDEM. Placement of fill into non-jurisdictional wetlands is also regulated by Indiana law (IC 13-18-22 and 327 IAC 17).

Under CWA Section 401, IDEM reviews the proposed activity to determine if it will comply with Indiana's water quality standards. The applicant may be required to avoid impacts, minimize impacts or mitigate for impacts to wetlands and other waters. IDEM will deny water quality certification if the activity will cause adverse impacts to water quality, the application is deficient, the wetland activities are not necessary, or compensatory mitigation does not offset impacts. A regulated project is not allowed to proceed until it has received a certification from

IDEM. A key goal of the program is to ensure that all activities regulated by IDEM meet the national no-net-loss of wetlands policy.

Development of Wetlands Program Plan

In March 2015, the Indiana Department of Environmental Management (IDEM), Office of Water Quality completed work on a long-term Wetlands Program Plan (WPP) for Indiana. A WPP is a voluntary plan that describes the goals a state or tribe wants to achieve related to its wetland resources over time. The WPP is not a rule-making or regulatory document, nor is it a strict commitment by the state to achieve all aspects of the plan. Rather, it serves to inform future prioritization and action. The planning effort was funded through a U.S. Environmental Protection Agency (EPA) Wetland Program Development grant and is intended to guide IDEM's wetland program activities through 2022. The WPP is available online at http://www.in.gov/idem/wetlands/files/program_plan.pdf.

In-lieu Fee Program

The Indiana Department of Natural Resources (IDNR) is developing, and seeking approval to sponsor (referred to as the "in-lieu fee program"), the Indiana Stream and Wetland Mitigation Program. The program requires the approval of the U.S. Army Corps of Engineers (USACE) and the Interagency Review Team and must meet the requirements laid out in the federal mitigation rule (33 CFR §332.8). The in-lieu program, once fully developed, will provide an additional option for permittees to meet mitigation requirements associated with a Section 404 permit from the USACE, a 401 Water Quality Certification and/or an Isolated Wetland Permit from IDEM. The IDNR hopes to have the program approved by the USACE before the end of 2016.

Integrity and Extent of Wetland Resources

Wetlands occur in and provide benefits to every county in Indiana. The lack of quantitative information on some aspects of Indiana's wetland resources is a major obstacle to improving wetland conservation efforts. The most extensive database of wetland resources in Indiana is the National Wetlands Inventory (NWI) developed by the U.S. Fish and Wildlife Service (USFWS). The original NWI maps were produced primarily from interpretation of high-altitude color infrared aerial photographs taken of Indiana during spring and fall 1980-87. These maps were updated at a much higher resolution during 2008-2009 through a grant to Ducks Unlimited. The updated maps indicate wetlands extent and type, using the Cowardin, *et al.* classification scheme (Cowardin 1979). A 2009 analysis of the state's wetlands compared with 1986 conditions indicates that:

- Indiana has experienced a net loss in the number of emergent, forested, shore, and scrub-shrub wetlands.
- Indiana has experienced a net loss in the extent (acres) of forested, scrub-shrub, and shore wetland sub-types.

The results of this study are available at http://www.fws.gov/wetlands/Data/SupMapInf/R03Y11P02.pdf.

IDEM uses the updated, higher resolution NWI inventory primarily in its Wetlands Program as a screening tool when evaluating applications for impacts to wetlands and streams and also to help identify wetland compensatory mitigation or restoration sites. It has also helped IDEM wetland staff to set priorities for complaint investigations.

Wetland Protection Activities

In addition to the review of applications for Section 401 WQC and state regulated wetland permits, IDEM's Wetlands Program works on additional projects devoted to wetland assessment and wetland protection:

- IDEM staff work closely with the ACOE, U.S. FWS, and IDNR to evaluate proposed projects to coordinate requirements for various state and federal permits related to wetlands.
- IDEM maintains a web page devoted to wetlands and water quality issues: http://www.in.gov/idem/wetlands/index.htm. This page includes information on the status of Indiana's wetlands, current laws and rules, conservation programs and links to other regulatory and non-regulatory wetland programs.
- IDEM maintains a web-based mapping tool for potential wetland restoration sites, including opportunities for compensatory mitigation and non-regulatory purposes: http://idemmaps.idem.in.gov/MitigationVolunteer/.
- Section 401 WQC Program staff conduct outreach events at various locations to promote the importance of wetlands and to educate the public on regulations protecting wetlands.
- IDEM continues to work closely with all partners in the Indiana wetland conservation plan.

Total Maximum Daily Load Program

Status of Total Maximum Daily Load Development

As of March 1, 2016, the Total maximum Daily Load (TMDL) program has developed 1224 TMDLs (individually counting each waterbody impairment that was evaluated), all of which have been approved by U.S. EPA. Appendix D provides an accounting of all TMDLs approved to date. Appendix E provides IDEM's short term TMDL schedule – those either planned or currently being developed for the 2018 cycle.

Two watersheds – the Upper Mississinewa and the South Fork Blue River – are in progress for the 2016 cycle. Previous TMDLs have focused on *E. coli* impairments. More recently, however, the TMDL program has worked to develop TMDLs to address other issues related to NPS pollution such as impaired biotic communities and nutrient impairments.

Long Term Total Maximum Daily Load Development Schedule

U.S. EPA announced its long term vision in 2013 to improve implementation of the CWA 303(d) Program through a new framework for managing program responsibilities. In order to achieve the goals of its vision, U.S. EPA required states to develop a new framework for prioritizing impaired waters for TMDL development.

IDEM developed its TMDL Program Priority Framework in 2015, which describes IDEM's methods for prioritizing waters for TMDL planning and watershed restoration and includes the agency's long term TMDL development schedule. This long term schedule identifies the watersheds in which TMDLs will be developed through the 2022 cycle (Appendix F). IDEM submitted the framework and its long term schedule to U.S. EPA on July 8, 2015, and U.S. EPA approved both on September 16, 2015.

IDEM's long term schedule for TMDL development can be found in Appendix F, while more detailed information on IDEM's 303(d) TMDL Program Priority Framework is provided in Appendix H, Attachment 3). The specific waterbodies identified on IDEM's long term schedule, like those identified in IDEM's short term schedule, may change based on unanticipated circumstances. Although the specific waterbodies may change, IDEM will follow the methods described in its Program Priority Framework when prioritizing impaired waters for TMDL development to help ensure ongoing consistency with U.S. EPA's long term vision.

Nonpoint Source Pollution Program

Nonpoint source (NPS) pollution in Indiana is addressed in many ways through a number of agencies and organizations in the state. IDEM's Watershed Planning and Restoration Section leads the agency's efforts to reduce nonpoint source pollution in Indiana waters in partnership with other agencies and organizations including the Natural Resources Conservation Service (NRCS), Indiana Association of Soil and Water Conservation Districts (IASWCD), Indiana State Department of Agriculture (ISDA), the Indiana Department of Natural Resources (IDNR) and the Indiana Finance Authority (IFA) State Revolving Fund (SRF) Loan Program. The Watershed Planning and Restoration Section also leads efforts to restore waters of the state that are identified on the 303(d) List of Impaired Waters. In addition to working with other state and federal agencies, IDEM employs four watershed specialists who work with local watershed groups to promote the watershed approach and assist them in their watershed planning and restoration activities.

Nonpoint Source Program Grants

The Watershed Planning and Restoration Section manages two federal pass-through grant programs aimed at improving water quality in the state – Section 205(j) and Section 319(h) – each named after the authorizing section of the CWA.

The Section 205(j) Grant Program is dedicated to water quality management planning. Funds are used to determine the nature, extent, and causes of point and nonpoint source pollution

problems and to develop plans to solve these problems. In federal fiscal year (FFY) 2014-15, U.S. EPA allocated to Indiana \$681,000 in 205(j) funds. These funds were used to support five projects: three watershed management plan development projects (on the Browns-Wonder Sugar Creek, South Fork Blue River, and Upper Middle Eel River), one sampling project on the Kankakee River, and one database enhancement project.

The Section 319(h) Program is one of the primary resources for reducing NPS pollution in Indiana and receives a significantly larger allocation than that under CWA Section 205(j) (Table 3, Appendix A). In FFYs 2014 and 2015, U.S. EPA allocated \$7,023,714 in Section 319(h) funds to Indiana, which funded a total of 18 projects. An additional \$131,600 planning project was funded in FFY 2015 using remaining funds from FFY 2013. Several grant proposals are submitted to the program each year by eligible organizations. Proposals are reviewed internally by a committee comprised of OWQ staff and selected for funding based on the NPS Program's priorities and the quality of the proposal. Much of this funding goes to groups working to develop and/or implement a comprehensive watershed management plan which will lead to implementation of on-the-ground best management practices (BMPs) in critical areas of their watersheds.

Additional information about IDEM's 205(j) and 319(h) grant programs and their different requirements is available online at: http://www.in.gov/idem/nps/.

Nonpoint Source Program Focus

IDEM's NPS Program is built on the foundation of the Indiana State Nonpoint Source (NPS) Management Plan. The NPS management plan, required by Section 319(b) of the CWA, is a strategic document developed by state program staff and approved by U.S. EPA that identifies strategic priorities, goals, and milestones to more effectively address NPS problems in Indiana. The plan, which is updated every five years, provides the basis for funding decisions and programmatic direction for the state program and its partners. The current plan was last revised in FFY 2013 and approved by U.S. EPA on March 14, 2014.

The majority of Indiana's Section 319(h) grant funds provide for the development and implementation of watershed management plans (WMPs). Developing and implementing a comprehensive watershed management plan is an effective way to focus efforts and resources on a watershed and its particular problems and to implement solutions to those problems. In the planning process the watershed group identifies the problems, causes, sources, and critical or target areas in the watershed, then sets goals and chooses measures or best management practices (BMPs) to be implemented to achieve those goals. WMPs now under development must meet the required elements of IDEM's 2009 Watershed Management Plan Checklist before they can be implemented with CWA Section 319(h) funds. The checklist incorporates EPA's nine required components of a watershed-based plan and also provides comprehensive guidance on IDEM's Nonpoint Source Program expectations, as well as examples and direction on how to meet those expectations.

Many of the projects funded with NPS Program grants include the collection of water quality data for watershed planning and other purposes. In accordance with their grant agreements, these projects must develop a quality assurance project plan (QAPP) to ensure the data they collect will be reliable for their project needs. Once the QAPP is approved by the NPS Program, they may begin sampling and submitting their data – also a requirement for funding – to the NPS Program. These data are then entered into IDEM's Assessment Information Management System (AIMS) database. The AIMS database is continually maintained and was recently upgraded to make NPS Program data more readily available for internal and external use. In addition, the NPS Program also funded a recent project to update IDEM's Hoosier Riverwatch database in order to improve its ability to manage and display volunteer data and accept data submitted through Indiana's External Data Framework.

Nonpoint Source Program Priorities

Each year, IDEM identifies priority projects for Section 319(h) funds in order to more efficiently meet NPS Program goals, coordinate with TMDL Program efforts to identify and reduce NPS pollution, and focus more funding on impaired waters.

For FFYs 2014 and 2015, the NPS Program has focused funding on the following priorities:

- In order to continue to make measurable improvements in water quality in Indiana, and to prioritize watersheds for actions focused on reducing nutrient loading to the Gulf of Mexico in coordination with the Indiana Conservation Partnership, IDEM's Nonpoint Source Program has focused funding watershed management plan implementation projects addressing nutrients in the following watersheds:
 - o White River, East Fork Basin
 - o Upper Wabash River Basin
 - o Lower Wabash River Basin
- In 2014 the NPS program prioritized funding to support the conditionally approved Lake Michigan Coastal Plan. Until this plan is finalized and meets the requirements of the Coastal Zone Act Reauthorization Amendments (CZARA), IDEM's NPS Program will continue to provide technical and financial assistance for watershed planning and/or implementation in the Coastal Zone Program area.
- The program has continued to prioritize funding for:
 - Watershed planning and/or implementation efforts in watersheds with one or more impaired waterbodies that have an approved TMDL.
 - o Watershed planning and/or implementation in watersheds that include waterbodies in categories 5A or 4A of Indiana's Draft 2012 Integrated Report.
 - o Implementation of watershed management plans that have met, or will soon meet, IDEM's Watershed Management Plan 2003 or 2009 Checklists.

In FFY 2016, the CWA Section 319(h) program tied its funding to the TMDL vision. IDEM continued in FFY 2016 to prioritize funding for implementation of watershed management plans that meet IDEM's 2009 watershed management plan checklist and in addition, targeted specific watersheds for the following three priorities in its solicitation:

- Develop a WMP or implement an IDEM approved WMP that contains a 10-digit HUC watershed with a public lake (a lake with public access) identified as having a high blue-green algae count when monitored by IDEM and/or the lake is influenced by waterbodies listed in category 5A of the then-draft 2014 303(d) List of Impaired Waters.
- Develop a WMP or implement an IDEM approved WMP in a watershed that includes waterbodies listed on the then-draft 2014 303(d) List of Impaired Waters for Impaired Biotic Communities (IBC).
- Develop a WMP or implement an IDEM approved WMP that includes a 10-digit HUC watershed with a surface water intake for public water supply and waters identified in category 5A of the then-draft 2014 303(d) List of Impaired Waters.

One important indicator of program and project success is the quantity of pollutants, such as sediment, phosphorus, nitrogen, and *E. coli*, prevented from entering waterbodies as a result of BMPs implemented. Most NPS Program projects in Indiana use the U.S. EPA Region 5 Load Estimation Model to estimate the pollutant load reductions for each BMP they implement and submit their data to IDEM. The total reported estimated pollutant load reductions in Indiana for FFY 2014 and 2015 combined are represented in Table 4 (Appendix A). Another program measure (commonly referred to as "WQ-10" or "success stories") tracks the number of waterbodies identified by states as being primarily NPS-impaired that have been partially or fully restored as a result of restoration efforts (5, Appendix A). More detail on Indiana's FFY 2014 and 2015 success stories can be found in the cost/Benefit Section of the report.

IDEM's Watershed Specialists

The NPS Program employs four watershed specialists who provide an important link between watershed groups and other interested stakeholders and OWQ programs. In 2014 and 2015, the watershed specialists assisted nearly 90 watershed groups on many levels including: meeting facilitation, reviewing draft and final watershed management plans, reviewing grant proposals, providing water quality data and watershed maps, connecting them with other local organizations and agencies to complement planning efforts, and assisting watershed coordinators with the overall watershed planning and implementation processes. The watershed specialists also work with the TMDL Program by attending TMDL public meetings to provide information on watershed planning and to build local partnerships to address water quality.

Volunteer Monitoring Programs

Hoosier Riverwatch

From 1999-2002, IDEM and IDNR worked cooperatively to develop and implement the Hoosier Riverwatch Program (HRW), a statewide volunteer stream water quality monitoring program. The mission of Hoosier Riverwatch is to involve the citizens of Indiana in becoming active stewards of Indiana's water resources through watershed education, water monitoring, and clean-up activities. The program accomplishes the first two parts of this goal by educating citizen volunteers in a variety of watershed and pollution issues, and providing them with training and equipment to conduct water quality monitoring. The HRW Program also maintains an online database which allows volunteers to enter their own data and view data collected by other volunteers. Volunteers are encouraged to enter their results into the database to make them available to other interested parties such as watershed groups, schools and IDEM technical staff for potential use in various OWQ programs. In addition to basic search functions, the visualization tools of the database also allow volunteers to view their data and that collected by others in comparison with state and watershed averages through simple graphics.

HRW resided at IDNR until late 2012, when the program moved to IDEM's OWQ to better integrate volunteer water monitoring with OWQ's watershed monitoring and planning activities. Over the past three years, HRW has become more fully integrated into the Watershed Assessment and Planning Branch within OWQ, allowing better coordination with NPS Program whose grantees commonly use HRW methods to meet the monitoring and outreach components of their funded projects and encouraging greater data sharing through OWQ's EDF. The HRW Program has also initiated planning discussions to determine how volunteer monitoring can become more fully involved in watershed planning and restoration efforts as a whole.

The move to IDEM also provides volunteer monitors more opportunities to interact with their professional counterparts. Since 2012, HRW program staff have worked with OWQ biologists and others to offer training to the program's corps of trained volunteer instructors in topics such as basic fish and advanced macroinvertebrate identification, introductions to IDEM's mobile *E. coli* van, the collection and analysis of fish tissue for consumption advisories, the use of various electrofishing gear, and the process of estimating pollutant loads using flow and concentration data.

Indiana Clean Lakes Program

The Indiana University School of Public and Environmental Affairs (IU-SPEA) has been working with IDEM's NPS Program since 1989 to administer the Indiana Clean Lakes Program (CLP). The Indiana CLP is funded through CWA Section 319(h) and provides a comprehensive, statewide public lake management program that includes public information and education, technical assistance, volunteer lake monitoring, and lake water quality assessment.

Indiana has more than 1,400 lakes, reservoirs, and ponds, many of which are under pressure from human activities such as poorly managed agriculture, suburbanization of lakeshores, boating

impacts, and septic system discharges. These activities can result in excessive nutrient concentrations reaching lakes which can lead to accelerated eutrophication and related undesirable effects including nuisance algae, excessive plant growth, murky water, odor, and fish kills.

Indiana's CLP, which is coordinated by IU-SPEA staff and students, includes the following components:

- Annual professional sampling of lakes and reservoirs.
- Training and support of a corps of volunteer lake monitors.
- Education and outreach through a quarterly newsletter
- Development of other educational materials such as brochures and fact sheets.
- Maintenance of the Indiana Clean Lakes Program website.
- Technical assistance and expertise on lake-related issues.

The Indiana CLP also participates in the annual Indiana Lake Management Conference as part of its education and outreach activities.

In 2012, IU-SPEA expanded its volunteer monitoring program to include aquatic invasive species monitoring with the goal of helping to detect the presence of invasive species early and to prevent their spread. In 2014, Zebra mussels were added to the program.

The program also holds workshops each year to help increase public understanding of the important zones of a lake that provide essential habitat and ecosystem services. Volunteers that participate in the workshops often expand their monitoring efforts becoming even better lake stewards. This program has been very well received and continues to improve with each workshop.

Volunteers enter their data on the Indiana CLP <u>website</u>. Volunteer data reports are available on the website for the years 1999-2011. Information regarding IDEM's use of the data collected by IU-SPEA staff and students for CWA Section 305(b) and Section 314 assessments can be found in a later section of this report.

COORDINATION WITH OTHER AGENCIES

Nonpoint source (NPS) pollution ranges from urban sources to construction and agricultural runoff which makes cooperation essential across political boundaries and disciplines. Many local, regional, state, and federal agencies play an essential part in addressing NPS pollution, especially at the watershed level. Various agencies in Indiana provide data, technical resources and grants to local watershed groups to assist with planning, infrastructure design review and implementation of best management practices (BMPs) to reduce and prevent NPS pollution. Through coordination and collaboration, IDEM and the other agencies can more effectively focus water quality protection efforts. IDEM works closely with other state and federal agencies engaged in improving water quality. For example, IDEM serves as a member of the Indiana Conservation Partnership (ICP) – a partnership comprised of eight state and federal agencies and other organizations committed to the goal of promoting conservation.

IDEM also has four watershed specialists that act as liaisons for local, state and federal entities to integrate watershed planning into local level planning efforts. These specialists serve as Section 319(h) project managers and assist in a technical, managerial and financial advisory role for local watershed groups.

IDEM staff in the Wetlands and Storm Water Programs work cooperatively with the U.S. Army Corps of Engineers, IDNR, the U.S. Fish and Wildlife Service (USFWS), local soil and water conservation districts (SWCDs) and other agencies to provide technical assistance and to issue Clean Water Act (CWA) Section 401 water quality certifications, state permits for isolated wetlands, and construction /land disturbance permits to protect water quality.

Indiana Department of Natural Resources

Division of Reclamation, Abandoned Mine Lands Program

IDEM's total Maximum Daily Load (TMDL) and Nonpoint source (NPS) Programs work with IDNR's Abandoned Mine Lands (AML) Program on any TMDL development and potential water quality improvements in watersheds where abandoned coal mines exist. The AML Program contributes to these efforts by sharing water quality data and information regarding the costs and techniques involved in their reclamation projects. The AML Program has also helped educate IDEM's Office of Water Quality (OWQ) staff about areas impacted by acid mine drainage by touring reclamation projects with them at different points in the reclamation process.

Division of Fish and Wildlife, Lake and River Enhancement Program

The goal of the Lake and River Enhancement (LARE) Program in the IDNR Division of Fish and Wildlife is to reduce the amount of sediment and nutrients entering Indiana's lakes and rivers. Coincidental to this goal is an ongoing effort to utilize LARE-funded projects to protect and enhance aquatic habitat for fish and wildlife to ensure the continued viability of Indiana's publicly accessible lakes and streams for multiple uses, including recreational opportunities.

These goals are accomplished through the granting of funds to appropriate sponsoring entities to provide for technical and financial assistance to qualifying projects. These projects range from diagnostic studies of targeted sub-watersheds to determine the design and construction feasibility of measures to reduce erosion and sedimentation in lakes and streams. Indiana law dedicates a portion of LARE funding to the removal of sediment, logjams and other obstructions, and control of invasive aquatic species. And, the program also provides funding to county SWCDs to assist individual landowners in the use of BMPs in targeted watersheds.

In 2015, LARE grants totaled more than two million dollars to projects in numerous counties across the state. Funding for the program comes from a lake and river enhancement fee paid by boat owners annually to the Bureau of Motor Vehicles. LARE projects leverage these funds to benefit not only boaters but everyone who uses Indiana's publicly accessible lakes and streams. LARE-funded projects also help to improve aquatic habitat and reduce the amount of nutrients entering both the Great Lakes and the Mississippi River System.

Indiana Lake Michigan Coastal Program

The purpose of IDNR's Lake Michigan Coastal Program (LMCP) is to enhance the state's role in planning for and managing natural and cultural resources in the coastal region and to support partnerships between federal, state and local agencies, and other organizations.

The LMCP annually awards a variety of grants through its Coastal Grants Program to coastal municipalities, counties, nonprofit groups, and universities for projects that protect and restore natural, cultural and historic resources in Indiana's Lake Michigan coastal region. Examples of how these funds might be used include:

- Protection and restoration of significant natural and cultural resources.
- Programs to prevent the loss of life and property in coastal hazard areas.
- Improved public access for recreational purposes.
- Revitalized urban waterfronts and ports.
- Improved coordination among government agencies when making policy decisions.
- Pollution prevention initiatives, including NPS pollution into coastal water.

The Coastal Nonpoint Pollution Control Program, established in 1990 by Section 6217 of the Coastal Zone Act Reauthorization Amendments, is jointly administered by National Oceanic and Atmospheric Administration (NOAA) and the U.S. Environmental Protection Agency (EPA). The program establishes a set of management measures for states to use in controlling runoff from six main sources: agriculture, forestry, urban areas, marinas, hydromodification (shoreline and stream channel modification), wetlands, and riparian and vegetated treatment systems. The goal is to reduce polluted runoff to coastal waters. All coastal and Great Lakes states and territories that participate in the National Coastal Zone Management Program are required to develop coastal nonpoint pollution control programs. State authorities ensure implementation.

Indiana's Coastal Nonpoint Pollution Control Program received conditional U.S. EPA/NOAA approval in 2008. The LMCP is working closely with IDEM's NPS Program and other NPS program partners to implement management measures specified by U.S. EPA to prevent and mitigate NPS pollution in Lake Michigan coastal watersheds. Documentation indicating how Indiana meets all remaining Coastal NPS Pollution Control Program conditions must be submitted to U.S. EPA/NOAA by September 30, 2019.

The Septic System Coordination Work Group established and facilitated by the LMCP is an example of how coastal partners collaborate to address the management measure for inspection of potentially failing septic systems. The Indiana State Department of Health (ISDH), county

health departments, IDEM, the Northwest Indiana Federal Urban Waters Partnership, local municipal separate storm sewer systems (MS4s), watershed groups, and regional environmental agencies and organizations meet on a regular basis to share information on local conditions and ordinance development, address failing systems, and identify innovative funding mechanisms. In 2014 and 2015 the work group spearheaded adoption and promotion of U.S. EPA's SepticSmart Week by ISDH, IDEM, IDNR, and more than 40 coastal towns, agencies, and organizations.

Indiana Conservation Partnership

IDEM is one of eight agencies and organizations that comprise the Indiana Conservation Partnership (ICP). The ICP works to provide technical, financial, and educational assistance needed to implement conservation practices that are environmentally and economically compatible and that promote good stewardship of Indiana's soil and water resources. IDEM serves on the ICP with the following agencies and organizations:

- Natural Resources Conservation Service (NRCS)
- Farm Service Agency (FSA)
- State Soil Conservation Board
- Indiana State Department of Agriculture (ISDA)
- Indiana Department of Natural Resources (IDNR)
- Indiana Association of Soil and Water Conservation Districts (IASWCD)
- Purdue University Cooperative Extension Service

The ICP meets bimonthly for partner updates, to coordinate and collaborate where possible to optimize their resources – particularly their various cost-share and grant programs – and the technical training they can provide for achieving water quality objectives. The ICP also prepares an annual work plan that defines objectives for up to four conservation focus areas and includes the actions, responsible entities and deadlines for achieving them.

The ICP sponsors a number of initiatives that have the potential to improve water quality in Indiana. One example is the Conservation Cropping Systems Initiative, which provides education on the use of a system of practices that promote soil health. These include cover crops, nutrient and pest management, continuous no-till/strip-till, and precision farming, all of which can provide water quality benefits. Many of the agencies participating in the ICP also provide funding on a continuing or limited basis to address nonpoint source (NPS) pollution such as NRCS's Regional Conservation Partnership Program and ISDA's Clean Water Indiana (CWI) program.

Indiana's State Nutrient Reduction Strategy – a collaborative effort between ISDA and IDEM with contributions from other ICP partners – was developed in 2015 to provide a framework for reducing nutrients entering Indiana waters. As part of this strategy, the ICP has committed to report load reductions of sediment, nitrogen, and phosphorus achieved by the practices installed under various funding authorities of its participating agencies. ISDA technicians were trained by

IDEM NPS staff to use the U.S. EPA Region 5 model to calculate load reductions. For calendar years 2013 and 2014, the ICP has reported the following load reductions for the Indiana:

- Sediment 2,658,398 tons/year
- Nitrogen 4,901,344 pounds/year
- Phosphorus 2,607,847 pounds/year

Indiana's State Nutrient Reduction Strategy along with maps showing the locations at which these reductions were achieved are available at: http://www.in.gov/isda/2991.htm. More detail information about the ICP and its activities can be found at: http://icp.iaswcd.org/.

National Water Quality Initiative

The U.S. Department of Agriculture (USDA) annually targets Farm Bill dollars to the NRCS National Water Quality Initiative (NWQI) Monitoring Project watersheds to promote the implementation of conservation practices. IDEM worked closely with NRCS to prioritize watersheds for the NWQI using the decision criteria of watersheds with impaired waters, high risk natural resource areas, active local watershed groups or conservation interests, and baseline water quality data. As a partner on the NWQI, the U.S. EPA requires IDEM, as the state agency in Indiana charged with implementing the CWA, to contribute monitoring resources to at least one NWQI watershed.

The watershed selected for NWQI monitoring is the School Branch watershed, a small (8.4 square miles) watershed located in northeastern Hendricks County, Indiana. School Branch is nested in the Eagle Creek watershed, which is located in the larger Upper White River Watershed. Land use in the watershed is predominately agricultural with interspersed residential areas. Soil classes in the School Branch watershed are predominantly poorly drained and the watershed is extensively tile drained. School Branch eventually drains into Eagle Creek Reservoir, a primary drinking water source for Indianapolis.

School Branch, Eagle Creek, and the Upper White River watersheds are on Indiana's 303d List of Impaired Waters due to high levels of nutrients. The size of the Eagle Creek and Upper White River watersheds (163 and 2,718 square miles, respectively) and the variety in land uses at these scales has made it difficult to evaluate the effects of conservation and land management strategies. Therefore, focusing on the much smaller School Branch watershed, in which 80% of the land use is agricultural, will allow researchers to adequately isolate water quality impacts from agriculture versus other sources.

Previous attempts to document water quality improvements from agricultural conservation practices at the watershed scale have proven particularly difficult due to the number of issues that can hinder the ability to attribute improvements to specific practices. These issues include:

- Insufficient baseline data
- Incomplete separation of agricultural influences from non-agricultural sources
- Inadequate sampling duration and intensity to account for "lag time", seasonal influences, and storm events
- Insufficient adoption of complete conservation systems within watersheds

A collaboration of federal, state, local, and academic entities along with dedicated conservation-minded farmers in the School Branch watershed has provided a unique monitoring opportunity to assess the chemical, physical, and biological impacts of conservation practices at the watershed, sub-watershed, and edge-of-field scales. The project is currently measuring water quality associated with conservation cropping systems that improve soil health in predominantly corn and soybean row crop agriculture.

The data collected in this watershed will allow evaluation of how production agriculture can complement sustainable water resources. In addition, because the School Branch watershed is nested within two successively larger watersheds of similar land use and hydrology, the project is monitoring and can model impacts of conservation at multiple scales. Historical data is also available to enhance the assessment of improvements over time.

Monitoring and evaluation efforts are being conducted at different scales by IDEM, the U.S. Geological Survey (USGS), the Indiana Geological Survey (IGS), the Marion County Health Department (MCHD), USDA-NRCS, and the Center for Earth and Environmental Services (CEES) at Indiana University - Purdue University, Indianapolis.

Through this monitoring – a collaborative effort without precedent in Indiana – these agencies and organizations are measuring streamflow and groundwater levels, collecting water samples from the stream and edge-of-field surface runoff, and monitoring sub-surface flows for nitrogen, phosphorus, and suspended sediment. Groundwater is also being monitored for nitrogen and phosphorus. Soils are being monitored as well, to determine moisture levels, water-holding capacity, and nutrient content. Supplementary biological indicators will used to evaluate factors affecting water quality and nutrient source tracking from field, in-stream bed and bank, and residential sources and sediment characteristics analyses will be conducted.

Thanks to conservation-minded farmers participating in this study, the research partners collaborating on this project will be better able to distinguish between the water quality effects associated with complete conservation cropping systems from other agricultural and non-agricultural sources of sediment and nutrients.

Indiana Water Monitoring Council

The Indiana Water Monitoring Council (InWMC), is a broad-based, state-wide organization whose primary mission is to enhance the communication, collaboration and coordination of professionals, organizations, and individuals involved in water monitoring within Indiana. As a charter member, IDEM has remained actively involved with the InWMC since its formation in 2008. IDEM staff serve on the board and on a number of InWMC committees to assist with activities to:

- Provide a forum for communication among groups involved in monitoring Indiana waters.
- Promote the sharing of monitoring data and information on effective procedures and protocols for sample collection.
- Facilitate the development of collaborative monitoring strategies.

The Ag Water Monitoring Forum is one example of the type of activities IDEM supports through its work on the InWMC. On August 28, 2015, the InWMC partnered with Indiana Farm Bureau, Purdue University's Agricultural Research Department, and the NRCS to convene a meeting of several leading researchers in the state who are focusing on the effects of conservation practices on water quality.

The meeting focused on the Indiana Nutrient Management and Soil Health Strategy, a 10-year plan developed through a collaborative effort of Indiana agricultural producers to help protect Indiana's soil and water resources through the optimization of nutrient management and implementation of practices to reduce nutrient loss from fields. Researchers and producers shared updates on the strategy and gathered input on recommended protocols and study designs for its continued implementation. The meeting agenda and presentations are available at the InWMC website: http://www.inwmc.org/event-1986971. The Indiana Nutrient Management and Soil Health Strategy, which is an addendum to the Indiana's State Nutrient Reduction Strategy, is also available online at: https://inagnutrients-public.sharepoint.com/.

Multiple state, federal, and local agencies and organizations are monitoring water quality within Indiana, each with its own mandate or reason for monitoring. Although each agency and organization is collecting potentially valuable data on Indiana's water resources, the lack of coordination can lead to duplication of efforts and important information that may be overlooked from the resulting lack of data sharing.

Members of the InWMC have overwhelmingly cited the need for a shared understanding among the water resources community of existing active monitoring networks within Indiana as critical to more effective management of water resources throughout the state. Shortly after its formation, the InWMC's Coordination and Collaboration Committee responded to this need by convening the Integrated Water Monitoring Network Optimization Taskforce to begin working toward a better understanding of the monitoring efforts going on throughout the state.

Soon, the InWMC will release the first product of the taskforce – a study of ongoing monitoring networks throughout Indiana to help environmental managers, researchers, and interested citizens find data from sampling sites with long periods of record. The study will highlight the existing river and stream water quality networks that can provide data and identify new sites that may be needed to augment existing networks and/or eliminate sites that are currently being monitored by more than one group. The paper is currently in draft and is expected to be published later in 2016. In the meantime, those wanting to learn more about the InWMC can find more information about its activities as well as a number of resources online at: www.InWMC.org.

Indiana State Revolving Fund Loan Program

The Indiana State Revolving Fund (SRF) Loan Program administers two different loan programs that provide low-interest loans to Indiana communities, one for projects that improve drinking water and the other for wastewater infrastructure projects. The Indiana Finance Authority administers these programs to protect public health and the environment. Cities, towns, counties, regional sewer/water districts, and conservancy districts are eligible for the programs. Private and not-for-profit public water systems and water authorities are also eligible for drinking water SRF loans.

Eligible projects include those that abate water pollution problems, provide greater protection for public health or ensure compliance with either the CWA or the Safe Water Drinking Act. Wastewater projects may include wastewater treatment plant construction or improvements, sewer line extensions to existing unsewered areas, decentralized treatment systems, combined sewer overflow elimination and infiltration/inflow corrections. Drinking water projects may include treatment plant construction and improvements, water storage facilities, water distribution systems and water supply. The program provides additional financial incentives to projects to include green technology, a Brownfields Program² project or a sustainable infrastructure component.

Both SRF Loan Programs offer a 20-year, fixed rate loan term. Interest rates on loans through the SRF Programs use a base interest rate, which is reset on the first business day of each January, April, July, and October. The base rate is calculated by using 90 percent of the average 20-year AAA-rated, general obligation bond Municipal Market Data composite index for the most recent calendar month. The base rate is then discounted further based upon a community's median household income from 2010 census data and projected user rates. As an incentive to communities to address nonpoint source water pollution, for projects with a NPS component or green/sustainable infrastructure components, the interest rate on their loans may be reduced by up to 0.5 percent. The program has established a floor of two percent as the lowest possible interest rate, including any reductions.

²The Indiana Brownfields Program works in partnership with the U.S. Environmental Protection Agency and other Indiana agencies to assist communities with redevelopment of "brownfield" properties where making productive use redevelopment is complicated due to actual or potential environmental contamination.

The SRF Loan Programs coordinate with state and federal programs, including IDEM's OWQ, to identify ways it might provide assistance to Indiana communities that will ultimately help to achieve common goals. For example, the Clean Water SRF ranking and scoring gives additional points for projects that remove a pollutant source from an impaired stream. This way of scoring increases the likelihood that projects with a water quality benefit will rank high on the SRF project priority list. The funds loaned for these removal projects can be documented as a match, when applicable, for projects submitting grant proposals to the NPS Program. Projects eligible for match must provide water quality benefits to their respective communities and may include, but are not limited to, one or more of the following:

- Wetland restoration/protection
- Erosion control measures
- Groundwater remediation
- Repair or replacement of failing septic systems or connection to sewer
- Storm water BMPs
- Source water and wellhead protection
- Conservation easements
- Agricultural and waste management BMPs

The SRF Loan Programs also serve on the Indiana Rural Wastewater Task Force's Environmental Infrastructure Working Group, which allows the SRF Program the opportunity to provide input and offer financing options to communities for their drinking water and/or wastewater infrastructure needs. The SRF Loan Programs work with communities addressing combined sewer overflows, enforcement issues or those with or nearing a sewer ban.

Over the State Fiscal Years (SFYs) 2014 and 2015, one project with a NPS component saved an additional \$3,314,189 over the 20-year term of their loans. While these savings are realized over the longer term, these projects are typically completed within two years and the water quality benefits are achieved much sooner than 20 years.

Annex 4 of the Great Lakes Water Quality Agreement

The 2012 amendments to the Great Lakes Water Quality Agreement (GLWQA) included Annex 4 on nutrients. The Annex 4 binational subcommittee was established in 2013 to coordinate binational actions to manage phosphorus loadings and concentrations in the Great Lakes. Indiana has been an active member of this subcommittee since its inception. The GLWQA Lake Ecosystem Objectives include the following:

- Minimize the extent of hypoxic zones in the Great Lakes due to excessive phosphorous loading with emphasis on Lake Erie.
- Maintain levels of algal biomass below nuisance level conditions.
- Maintain algal species consistent with healthy aquatic ecosystems in nearshore waters.

- Maintain cyanobacteria biomass at levels that do not produce concentrations of toxins that pose a threat to human or ecosystem health.
- Maintain an oligotrophic state, relative algal biomass, and algal species consistent with healthy aquatic ecosystems in the open waters of Lakes Superior, Michigan, Huron and Ontario.
- Maintain mesotrophic conditions in the open waters of the western and central basins of Lake Erie, and oligotrophic conditions in the eastern basin of Lake Erie.

Commitments under the Nutrients Annex include the following:

- By February 2016, establish binational phosphorous objectives, loading targets and allocations for the nearshore and offshore waters to achieve the ecosystem objectives for each lake, starting with Lake Erie.
- Assess and where necessary, develop/implement regulatory and non-regulatory programs/measures to reduce phosphorous loadings from agricultural, rural non-farm, urban and industrial point and nonpoint sources.
- By 2018, develop a binational phosphorous reduction strategy and domestic action plans designed to meet nearshore and open water phosphorous objectives and loading targets for Lake Erie.

On February 22, 2016, the United States and Canada adopted new phosphorous reduction targets for Lake Erie, which are noted in Table 6 (Appendix A). Indiana's Domestic Action Plan (DAP) will be led by IDEM and developed by a steering committee comprised of representatives from different stakeholder sectors. The DAP will follow an outline that includes purpose, background, goals, objectives, tactics, and measuring and reporting progress.

Indiana's portion of the Western Lake Erie Basin is comprised of the St. Joseph, Maumee, Auglaize, and St. Marys watersheds. The St. Joseph River and the St. Marys River enter Indiana from Ohio and, at their confluence, form the Maumee River. The Maumee flows eastward into Ohio and into Lake Erie. The 40 percent reduction in spring-time total phosphorus and soluble reactive phosphorus noted in Table 6 for the Maumee River translates to a flow-weighted mean concentration of 0.23 milligrams per liter total phosphorus and 0.05 milligrams per liter soluble reactive phosphorus. Progress toward these target values will be measured on the Maumee River as close to the Indiana-Ohio border as feasible. A draft of the DAP will be available by December 31, 2016.

COST/BENEFIT ASSESSMENT

Water is a vital component of the economic health of Indiana, which is diverse in its agriculture, industry, population, and environmental resources. Finding the right balance between these often competing needs promises the benefits associated with a robust economy, high quality of life, and healthy ecosystems. However, the finances available to restore, enhance, and protect our water resources is limited in comparison to the work needed to ensure that balance. The following is a discussion of some of the revenue sources available to state, regional, and local

entities to achieve the objectives of the Clean Water Act (CWA) as well as case studies that illustrate improvements in water quality and their resulting benefits.

Funding Water Quality Improvements through Better Infrastructure

Since 1992, the State Revolving Fund (SRF) Programs have provided more than \$3.7 billion dollars for more than 679 wastewater (Figure 2, Appendix B) and drinking water (Figure 3, Appendix B) infrastructure improvement projects. SRF Program assistance to communities is expected to result in water quality benefits for many Indiana rivers and streams.

In state fiscal years (SFYs) 2014 and 2015, the Wastewater SRF Program closed 34 loans totaling almost \$300 million. This provided an estimated savings (compared to open market interest rates) of more than \$64.5 million. In SFYs 2014 and 2015, the Drinking Water SRF Program closed on 22 loans for totaling almost \$40 million with savings to Indiana communities estimated at more than \$19 million (Table 7, Appendix A).

Successes in Water Quality Improvement through Strategic Measures

IDEM has reported improvements in water quality in almost 220 miles of streams in 12 different watersheds since 2007 to the U.S. Environmental Protection Agency (U.S. EPA) to meet measures outlined in U.S. EPA's strategic plan (Table 5). Measure SP-12 (commonly called "Measure W") is used by U.S. EPA to track improvements in water quality conditions in impaired watersheds resulting from watershed planning and restoration activities. For the purposes of meeting this measure, improvements may be demonstrated by the removal of at least 40 percent of the impairments or impaired miles/acres in the watershed from the state's 303(d) List of Impaired Waters or by valid scientific information that indicates significant watershed-wide improvement in one or more water quality parameters associated with impairments listed on Indiana's 2002 303(d) list. WQ-10 is a performance measure that requires states to develop Nonpoint Source (NPS) Program "Success Stories" and submit them to U.S. EPA for the purposes of tracking how NPS restoration efforts are improving water quality. To meet this measure, IDEM must identify nonpoint source-impaired waters that have been improved as a result of watershed restoration efforts funded in whole or in part by IDEM's NPS Program.

In 2014 and 2015, IDEM reported water quality improvements in the Emma Creek and Indian Creek watersheds, respectively. Two additional stories will be reported in 2016. These successes and others can be found on U.S. EPA's Nonpoint Source Success Stories website.

Reducing Livestock-Induced Pollution in Emma Creek

Emma Creek is a 38.2-mile tributary to the Little Elkhart River, which flows through southeastern Lagrange County in northeastern Indiana. IDEM monitored a small, 2.3-mile tributary to Emma Creek in 2000, collecting fish community and habitat data along with water chemistry samples. Analysis of fish community data showed an Index of Biotic Integrity score of 14, well below the score necessary to be considered supportive of the biological integrity. In addition, habitat and chemistry data collected by IDEM in 2000 revealed that siltation, excess

nutrients and low dissolved oxygen (particularly during the summer months) contributed to impaired biotic communities in the stream. IDEM's analyses of water samples also showed an ammonia level much higher than the state's water quality criterion for the protection of aquatic life. These results prompted IDEM to add the stream to the 303(d) list in 2002 for impaired biotic communities (IBC) and ammonia. Suspected pollutant sources included barnyard runoff, failing septic systems, and livestock access to the stream.

The Lagrange County Soil and Water Conservation District (SWCD) developed a watershed management plan (WMP) for the Little Elkhart River in 2007 using water quality data collected from June 2005 through December 2006 to guide the efforts. As part of the WMP implementation, the SWCD conducted a paired watershed study on the upper and lower Emma Creek subwatersheds from 2009 to 2011 (Figure 4, Appendix B). In the paired study, the lower watershed was used as the control watershed while project partners implemented best management practices (BMPs) in the upper watershed – the treatment watershed.

Between 2009 and 2010, landowners installed numerous BMPs in the Little Elkhart River watershed including the upper Emma Creek treatment watershed. As a result, water quality in the Emma Creek Tributary is improving. Data collected along the impaired segment (Figure 4) show that pollutant levels decreased in 2009–2010 as compared to 2007–2008 (Table 8, Appendix A).

Key to this restoration effort was the participation of members of the Amish community, which comprises about 75 percent of the agrarian population of the Emma Creek watershed. Participation in cost-share programs by this community has been traditionally low. Outreach and education proved to be a successful strategy in convincing the community to change their management practices to protect water quality, including installing some BMPs without financial assistance.

Data collected by the SWCD at the mouth of Emma Creek showed similar improvements in water quality, indicating that the benefits realized by the BMPs implemented in the upper watershed carry through the watershed and into the Little Elkhart River. Net load reductions in the Emma Creek watershed were 42 percent for *E. coli*, 20 percent for nitrates, 58 percent for total suspended solids, 63 percent for total phosphorus, and 89 percent for ammonia. With the exception of *E. coli*, all of these parameters are associated with watershed-based improvements eventually leading to healthier biological communities.

In 2011 IDEM returned to the Emma Creek tributary to monitor for improvements in the fish community. The IBI score indicated that no significant change in biological condition has yet occurred suggesting a time-lag between BMP implementation and the habitat recovery necessary to fully support a healthy fish community. Although the SWCD data appear to show that ammonia levels are meeting water quality standards, the stream cannot be removed from the 303(d) list for ammonia until data meeting IDEM's data quality requirements for CWA Section 305(b) assessments are available. The impaired segment must remain listed as impaired for both IBC and ammonia.

These water quality improvements are the result of collaboration between the Lagrange County SWCD, IDEM, Indiana Department of Natural Resources, the Great Lakes Commission and the Natural Resources Conservation Service (NRCS). The Lagrange County SWCD sponsored the development of the WMP and coordinated the implementation of the paired watershed study with funding and assistance from IDEM. IDEM also provided more than 1.7 million in CWA Section 319(h) funding to implement BMPs. The Indiana Department of Natural Resources and Great Lakes Commission provided additional funding for watershed land treatment practices and implementation of the WMP, with contributions of \$75,000 and \$515,000, respectively. NRCS provided engineering design and support. And, landowners in the watershed paid \$30,000 out-of-pocket to install BMPs without the added incentive of cost-share funding.

Watershed Restoration Work Improved a Section of Indian Creek

The Devils Backbone section of Indian Creek is a 21-mile reach in Harrison County, Indiana, just upstream of Indian Creek's confluence with the Ohio River (Figure 5, Appendix B). Water quality data collected from this reach by IDEM in 2000 indicated that the geometric mean of the *E. coli* samples collected as well as the individual sample results exceeded the state's water quality criteria for recreational use. In addition, four out of the six dissolved oxygen results were below the levels set in the water quality standards for the protection of aquatic life use. Given these results, IDEM added the Devils Backbone section of Indian Creek to the 303(d) list in 2002 for and *E. coli* and low dissolved oxygen.

From 1996 to 2010, numerous state and federal partners and other organizations funded watershed planning and restoration efforts in the Indian Creek watershed. As a result, water quality conditions in the Devils Backbone reach have improved.

From 1996 to 2006 The Nature Conservancy (TNC) provided \$210,000 is funding for stream restoration and outreach projects in the Indian Creek watershed. Then in 2006, IDEM awarded the Harrison County Regional Sewer District a CWA Section 205(j) almost \$100 thousand in grant funds to develop a watershed management plan (WMP) for the Indian Creek watershed. The resulting WMP helped to inform the installation of numerous BMPs throughout the watershed, targeting areas where they might have the greatest impact.

Project partners in the Indian Creek watershed used \$687,567 in financial and technical assistance provided through the NRCS' Environmental Quality Incentives Program (EQIP) to implement numerous conservation practices between 2003 and 2010. Additional practices were also installed during this time with \$55,094 in Farm Service Agency (FSA) Conservation Reserve Program (CRP) funds. Harrison County also allocated \$950,000 between 2002 and 2010 toward agricultural BMPs in the county and used funding from the Clean Water Indiana state fund to install additional BMPs in the Indian Creek watershed.

In 2010, IDEM returned to monitor the Devils Backbone reach of Indian Creek and found that water quality has improved, with results meeting the state's water quality standards for *E. coli* and dissolved oxygen. Based on these results, Indiana removed the Devils Backbone section of Indian Creek from its 2014 CWA section 303(d) impaired waters list.

Grand Calumet River Indiana Harbor Ship Canal Area of Concern

Prior to strict environmental regulations industries, factories, and municipal sanitary districts commonly discharged chemicals and contaminants directly into the Grand Calumet River in northwest Indiana. The accumulation of such pollution containing oils and greases in the river sediments caused drastic harm to the ecosystem. By the 1980s, new environmental regulations changed how municipalities and industries could operate, which reduced the amount of contaminants being discharged into the river. However, even with new operational standards the impacts of legacy contaminants – those discharge prior to the change in regulations – had already caused great harm to the river. The Grand Calumet River was highly impaired for human and wildlife use and as a result, was identified by the International Joint Commission as an Area of Concern (AOC). The Grand Calumet River Indiana Harbor Ship Canal AOC is one of 43 AOCs identified by the commission in its 1978 Great Lakes Water Quality Agreement (GLWQA). The GLWQA requires that each AOC have a Remedial Action Plan (RAP) developed for it to provide a blueprint for the remediation of 14 designated beneficial use impairments (BUIs) of the waterway.

- 1. Restrictions on fish and wildlife consumption
- 2. Tainting of fish and wildlife flavor
- 3. Degradation of fish and wildlife populations
- 4. Fish tumors or other deformities
- 5. Bird or animal deformities or reproduction problems
- 6. Degradation of benthos
- 7. Restriction on dredging activities
- 8. Eutrophication or undesirable algae
- 9. Restrictions on drinking water consumption, or taste and odor
- 10. Beach closings
- 11. Degradation of aesthetics
- 12. Added costs to agriculture and industry
- 13. Degradation of phytoplankton and zooplankton populations
- 14. Loss of fish and wildlife habitat

For Indiana this meant that IDEM would take the lead in developing the RAP with the aid of the Citizens Advisory for the Remediation of the Environment (CARE) Committee – a group of individuals selected by IDEM to provide input into the RAP planning process.

The RAP identifies key projects including sediment remediation for the entire river system as well as habitat restoration on over 900 acres. Through the assistance of the Great Lakes Legacy Act (GLLA) and the Great Lakes Restoration Initiative (GLRI) as well as funding from state and local sponsors, significant progress has been made toward the RAP restoration goals. In 2011 and 2012 respectively BUI #12 and BUI #9 were removed from the list of impairments for the Grand Calumet River Indiana Harbor Ship Canal AOC. Since the early 2000s more that 3.25 million cubic yards of contaminated sediments containing heavy metals, polycyclic aromatic hydrocarbons, and polychlorinated biphenyls have been removed. An additional 14,600 cubic

yards of sediment are expected to be removed by the end of 2016. Habitat restoration has also been a priority, with GLLA projects restoring 84 acres of wetland and riverine marshes including Roxana Marsh in East Chicago, Indiana and Seidner Dune and Swale in Hammond, Indiana. In addition, the GLRI has funded the restoration of more than 800 acres throughout the AOC including key dune and swale habitats such as Clark and Pine Nature Preserve, DuPont Natural Area and Gibson Woods Nature Preserve. GLRI-funded projects are expected to conclude in 2020.

Monitoring throughout the restoration process is essential to ensure work is on track to meet restoration goals. IDEM has implemented monitoring projects to assess fish and benthic communities, water chemistry and aesthetics and provides GLRI funds to universities and federal agencies to monitor algal and plankton populations in the river and conduct microbial source tracking at AOC beaches.

SPECIAL STATE CONCERNS AND RECOMMENDATIONS

Reductions in federal and state resources for data collection and analysis coupled with increased federal directives and competing policy and program objectives continue to strain IDEM's ability to optimize its limited resources to monitor Indiana waters in order to support Office of Water Quality (OWQ) programs and emerging state priorities.

IDEM acknowledges that fiscal responsibility may necessitate reductions in funding and staffing levels. In light of these constraints, IDEM recommends the following actions:

- Increase states' flexibility to allocate the federal funding it receives to take advantage of and optimize other funding sources.
- Combine supplemental and base funding to states provided through Clean Water Act (CWA) Section 106 funds so that in lean times, maintaining current monitoring efforts may be considered by the U.S. Environmental Protection Agency (U.S. EPA) as a valid use of supplemental funds.
- Eliminate the use of states' 2002 303(d) lists as the baseline for showing CWA program successes this is a false construct that fails to recognize that other more recently listed waters may be better candidates for restoration in the short term.
- Acknowledge the continuum of progress demonstrated by social indicators or other factors in addition to measurable water quality improvements.

SURFACE WATER MONITORING AND ASSESSMENT

IDEM conducts most of its surface water monitoring through various programs in the Watershed Assessment and Planning Branch (WAPB). This section includes a discussion of IDEM's surface water monitoring strategy, a description of the assessment methodology for classifying all surface waters according to the degree to which they meet their designated uses, and the most current assessment results available. This section also provides a description of Indiana's Wetlands Program, an analysis of surface water quality trends, and information on public health issues.

SURFACE WATER MONITORING STRATEGY

The United States Environmental Protection Agency (U.S. EPA) recommends that states develop a comprehensive monitoring program strategy for collecting the data and information needed to address its water quality management needs. IDEM developed its first IDEM's Water Quality Monitoring Strategy (WQMS) in 1995 (IDEM, 1995), which has undergone a number of revisions, most recently in 2011 (IDEM, 2010). Table 10 shows the Office of Water Quality's (OWQ's) primary water quality monitoring objectives identified in IDEM WQMS and the types of monitoring needed to meet them.

IDEM's WQMS uses a watershed approach to prioritize water quality management needs and the monitoring activities intended to meet them. Most of IDEM's surface water monitoring is conducted by the WAPB within IDEM's Office of Water Quality (OWQ). The WAPB includes several Clean Water Act (CWA) programs and conducts both targeted and probabilistic (randomized) monitoring to meet the following objectives:

- To fulfill requirements of the CWA Sections 305(b), 303(d) and 314 to assess all waters of the state to determine if they are meeting their designated uses and to identify those waters that are not.
- To support OWQ programs including WQ standards development, NPDES permitting, and compliance.
- To support public health advisories and address emerging water quality issues.
- To support watershed planning and restoration activities.
- To determine WQ trends and evaluate performance of programs.

For its Probabilistic Monitoring Program, IDEM has divided the state into nine major water management basins and employs a rotating basin strategy that targets a different basin each year (Figure 6, Appendix B). IDEM's 305(b) assessment and 303(d) listing processes also follow this rotating basin approach, which ensures that all basins in the state are assessed at least once every nine years.

Probabilistic monitoring is conducted within a given basin and the results are reviewed for quality assurance and quality control in year one. In year two, the quality-assured data are used to make water quality assessments for the basin. These assessments and any waterbody impairments identified through these assessments are reported in the next biennial integrated reporting cycle. Appendix G provides a detailed schedule of IDEM's 305(b) assessment and reporting, and 303(d) listing activities before and after the change made to the rotating basin approach.

IDEM's targeted monitoring programs select sites based on their specific program objectives. Therefore, data collected from these programs in a given year may come from anywhere in the state, which may or may not include the basin monitored by the Probabilistic Monitoring Program that year. These data are likewise quality assured and are assessed as they become available.

The following monitoring programs are employed to achieve the above objectives:

- Probabilistic monitoring in one basin/year on a nine-year rotating basin cycle.
- Fixed station monitoring at 163 sites across the state.
- Fish tissue and sediment contaminants' monitoring on a five-year rotating basin cycle.
- Targeted monitoring for TMDL reassessments and development, watershed baseline planning, and performance measures.
- Cyanobacteria monitoring of 10-12 lakes.
- Special studies such as that conducted to support hydrographically controlled release facilities.

Lakes monitoring is conducted by the Indiana Clean Lakes Program (CLP) under contract for IDEM and is discussed in later sections of this report.

Probabilistic Monitoring Program

IDEM's Probabilistic Monitoring Program samples at least 38 randomly selected sites in a given basin and is the primary source of data used in IDEM's CWA assessments. This program, which focuses specifically on rivers and streams, is designed to characterize the overall water quality in each major river basin and to identify specific waterbodies within each basin that are not fully supporting their beneficial designated uses.

IDEM uses the data collected by the Probabilistic Monitoring Program to make water quality assessments of rivers and streams at two different spatial scales, reach-specific assessments and basin-wide assessments.

Reach-specific Use Support Assessments

IDEM uses the data collected by the Watershed Monitoring Program to make use support assessments of the stream or stream reach from which they were collected and any other reaches for which the results are representative. For these assessments, the water quality data are compared to applicable water quality criteria to determine whether or not the reach or reaches represented by the data are supporting one or more of their designated uses. Results from IDEM's reach-specific assessments are summarized in the "Rivers and Streams Water Quality Assessment" section of this report. In addition to data collected through the Watershed Monitoring program, IDEM also uses data collected by the agency's other water monitoring programs to make reach-specific assessments and may use data from external sources if they meet the necessary data quality requirements.

Comprehensive Use Support Assessments

Comprehensive assessments are statistical calculations that allow IDEM to predict with reasonable certainty the percentage of Indiana's rivers and streams within a given basin that are either impaired or supporting their designated uses. Comprehensive use support assessments are

based solely on the reach-specific assessment results from data collected by the Probabilistic Monitoring Program because, unlike data collected through other IDEM monitoring programs and most external organizations, these data are collected using a probability-based sampling design, which is necessary to make statistically valid calculations.

IDEM's comprehensive use support assessments and its reach-specific assessments of designated use support provide water quality information in two very different ways, and IDEM uses both types of assessments to meet different CWA requirements. The agency's comprehensive assessments, which rely on probabilistic data, provide statistically valid statements about the overall water quality throughout Indiana on a basin level, which allows IDEM to meet the CWA requirement to assess all the waters of the state. These results are stated as the percentage of the total stream miles in each basin meeting their designated uses and the percentage that are impaired. These percentages are statistically derived and cannot be applied to specific streams or stream reaches. Given this, they do not identify where specific impairments exist, which is required by Section 303(d) of the CWA. Information regarding the location of impairments is provided by IDEM's reach-specific results, which are based on data collected from a variety of sources including IDEM's Probabilistic Monitoring Program.

This report provides comprehensive assessments for watersheds in all of Indiana's major basins (Appendix H) in addition to summaries of results from IDEM reach-specific assessments (Appendix I). This report also includes the 2016 draft 303(d) List of Impaired Waters (Appendix L), which identifies waters that are impaired for one or more designated uses.

This report builds on the water quality assessment results reported in the 2014 Integrated Report and includes revised assessments for the Patoka River monitored in 2012 and the East Fork White River monitored in 2013. This report also contains assessment information based on total maximum daily loads developed in other basins throughout Indiana.

DATA QUALITY ASSURANCE AND QUALITY CONTROL

To ensure the quality of the data used in IDEM's Clean Water Act Section 305(b) assessments, all surface water monitoring is conducted in accordance with IDEM's quality assurance project plan (QAPP) for its surface water monitoring programs. This QAPP is part of IDEM's overall quality management plan approved by the U.S. Environmental Protection Agency (EPA). IDEM's surface water monitoring QAPP was most recently revised in October 2004 and complies with the 2002 U.S. EPA guidance (U.S. EPA, 2002).

The QAPP outlines specific data quality objectives and serves as a tool for planning for the collection of environmental data to support IDEM Office of Water Quality needs. Additionally, the QAPP describes a well-defined data quality assessment process for reviewing analytical data and categorizing analytical results in one of four levels of data quality. These data quality levels are used to determine the usability of the data for water quality assessments and other decisions.

DATA MANAGEMENT

Management of Water Quality Monitoring Data

IDEM's Watershed Assessment and Planning Branch (WAPB) in the Office of Water Quality (OWQ) maintains its surface water quality data in the Assessment Information Management System (AIMS) database. The AIMS houses several types of data including surface water chemistry data, fish and macroinvertebrate community data, assessments of habitat quality, results from algal monitoring, and fish tissue and sediment contaminant data.

Water chemistry and fish community results from water quality monitoring programs which were collected prior to 2014 have been uploaded into the new U.S. Environmental Protection Agency (EPA) EnviroFacts Data Warehouse through the Water Quality Exchange (WQX). IDEM is continuing modifications to the AIMS database that will improve quality control and usability of results uploaded through the WQX.

Recent modifications to the AIMS database now allow for more efficient datasheet upload and retrieval with additional search functions for faster query building through a user-friendly interface for staff members. AIMS also now allows for storage of additional water quality data from nonpoint source (NPS) projects (including estimated load reductions) and third-party datasets for potential use in assessing waters for the integrated report. IDEM is now receiving data from NPS projects for import into the AIMS database. IDEM is working to develop and implement standard operating procedures for receiving, assessing, and importing water quality data from third-party sources to make them more readily available for potential use in IDEM's water quality assessments.

The load reduction estimates provided by the NPS project sponsors, which are housed in AIMS and reported to U.S. EPA through its Grants Reporting and Tracking System are included in this report (Table 4). The load reductions are estimated using models and are used to assist in the evaluation of water quality sampling data collected by the project sponsors and IDEM WAPB staff.

Management of Water Quality Assessment Information

IDEM's WAPB maintains IDEM's assessment database (ADB). The assessment database houses the CWA Section 305(b) assessment decisions that have been made on the basis of the results stored in the AIMS database.

In the ADB, water quality assessment information is associated with a specific waterbody assessment unit (AU), which is assigned a unique assessment unit identifier (AUID). The geographical extent and location of each AU within a given watershed based on its 12- or 14-digit hydrologic unit code (HUC)³ is defined for mapping purposes through a process called

³ Hydrologic unit codes (HUCs) are a numbering system used to identify watersheds at various scales. The length of the code corresponds to the relative size of the watershed with 12- or 14-digit HUCs assigned to smaller watersheds that lie within larger watersheds, which are identified by 8- or 10-digit HUCs.

reach indexing. Reach indexing uses tools that work within geographical information systems (GIS) software to associate one or more reaches of a given waterbody to a single AU and to "key" these AUs to the National Hydrography Dataset (NHD)⁴. This "key" is called the Reach Index. By associating the information in the ADB to its geographic location, the Reach Index allows IDEM to display assessment information on a map through the use of GIS software.

Indiana lakes and reservoirs, including Lake Michigan, are each treated as a single AU and assigned an AUID based on the 12- or 14-digit watershed in which they are located. Sizes are reported in acres.

Indiana's Lake Michigan shoreline is divided into five separate AUs with AUIDs based on the 8-digit HUC in which each shoreline reach is located. The shoreline is measured and reported in miles.

All flowing waters are measured and reported in miles. The Ohio River is divided into 69 AUs ranging in size between 2-14 miles and with AUIDs that are likewise associated with the 8-digit HUCs in which they are located. Other Indiana rivers and streams in the Reach Index may be divided or combined into one or more AUs, each of which is assigned an AUID based on the 12-digit HUC in which it is located. The length of a stream AU can vary, and a single AU may or may not represent the entire stream to which it is associated. For example, large rivers are commonly broken into smaller, separate AUs while smaller streams may be grouped together into a single, "catchment" AU based on hydrology and other factors that can affect water quality. More detailed information on how IDEM determines the size extent of a given AU is provided in its Consolidated Assessment and Listing Methodology (Appendix L, Attachment 1).

IDEM's biennial Integrated Report (IR) to U.S. EPA includes the ADB. U.S. EPA extracts the data contained in the ADB for incorporation into its Assessment, TMDL Tracking and Implementation System (ATTAINS). ATTAINS is a national database U.S. EPA uses to evaluate assessment data submitted by states and to make those data available to the public online.

In 2014, U.S. EPA convened four workgroups to redesign ATTAINS. These workgroups were comprised of headquarter and regional staff along with staff from several state agencies. IDEM participated in two of these workgroups to help:

- Define the data elements needed in the redesigned ATTAINS.
- Draft an extensible markup language schema for exchanging integrated reporting information between the states and U.S. EPA.
- Develop recommendations on data exchange approaches and system design.

⁴ The NHD is a database created by the U.S. EPA and the United States Geological Survey that provides a comprehensive coverage of hydrographic data for the United States. It uniquely identifies and interconnects the stream segments that comprise the nation's surface water drainage system and contains information for other common surface waterbodies such as lakes, reservoirs, estuaries, and coastlines.

The new ATTAINS became available for states to begin using in late 2015. In 2016, IDEM will begin migrating the assessment data presently housed in its ADB to the new ATTAINS online. Once this process is complete and the data verified, IDEM will begin entering its water quality assessments and other integrated reporting information directly into ATTAINS instead of sending its ADB to U.S. EPA for upload into the system.

WATER QUALITY ASSESSMENTS

Indiana's water quality standards (WQS) provide the basis for IDEM's Clean Water Act (CWA) Section 305(b) water quality assessments and are intended to protect the beneficial uses for Indiana waters. IDEM's water quality assessments determine the degree to which Indiana's waterbodies are supporting aquatic life use, recreational uses, and fishable uses. IDEM also assesses drinking water use support on surface waters that serve as a public water supply. There are additional uses for Indiana waters described in the state's WQS. However, IDEM limits its assessments to these four because the criteria in place to protect them are more stringent than those necessary to protect other uses. Thus, by protecting these uses, other uses such as agricultural and industrial uses are also protected.

Water Quality Data Used to Make Designated Use Assessments

IDEM uses all existing and readily available data to make its CWA Section 305(b) water quality assessments, including data collected by IDEM's water quality monitoring programs as well as external sources whenever possible. Internally, IDEM draws from the following Office of Water Quality (OWQ) monitoring programs:

- Probabilistic Monitoring Program
- Fixed Station Monitoring Program
- Contaminants Monitoring Program
- Performance Measure Monitoring Program
- Special Studies Program
- Watershed Characterization Program

In addition to the water quality data IDEM collects, the agency reviews data from other sources for potential use in its CWA assessments, including data collected through partnerships with other state and federal agencies and by nonpoint source grant projects, including the Indiana Clean Lakes Program (CLP).

IDEM is committed to making greater use of external data not only in its CWA Section 305(b) assessments but wherever possible in all OWQ programs. On September 23, 2015, IDEM launched its External Data Framework (EDF) to provide a systematic, transparent, and voluntary means for external organizations to share the water quality data they collect with IDEM for possible use in its CWA assessment and listing processes and other OWQ programs.

A number of organizations submitted their data sets in response to solicitations conducted by IDEM when the EDF was still under development. IDEM was able to complete its review of

these data and found that the external data sets shown in Table 11 (Appendix A) met the necessary data quality requirements for the 305(b) and 303(d) assessment and listing processes that were in place at the time they were submitted. However, with continued development of EDF, these requirements have since been revised.

In addition, the data sets in Table 11 were not standardized in any way in terms of their format or the data quality documentation provided. The time and staff resources required to review data sets from varied sources in various formats and with various levels of data quality documentation have long been significant barriers to the use of external data in the development of state 303(d) lists. The EDF will remove these barriers going forward.

For the 2016 cycle, IDEM focused its resources on completing development of the EDF rather than investing the significant time that would be required to re-evaluate data sets that may no longer be representative of current conditions. Now that the EDF is complete, IDEM will contact early EDF participants and work with them directly to submit any more current data they might have through one of the three data submittal processes built into the EDF. These processes are designed to facilitate broader solicitation and more efficient data quality review of external data going forward.

External organizations can learn more about the EDF and how to participate on the agency's EDF website at http://in.gov/idem/cleanwater/2485.htm. Those interested in sharing their water quality data through the EDF and may begin submitting data sets to IDEM in one of three ways through the Secondary Data Portal at: http://www.hoosierriverwatch.com/portal/

Water Quality Assessment Methodology

IDEM's CWA Section 305(b) water quality assessments are conducted in accordance with its Consolidated Assessment and Listing Methodology (CALM), which is provided in Appendix L (Attachment 1).

Water quality assessments are made for each designated use and waterbody type by comparing the available with the applicable WQS following the methods articulated in the CALM and summarized in Table 12 (Appendix A). Assessment results are then entered into IDEM's Assessment Database, which IDEM uses to compile its Consolidated List and 303(d) List of Impaired Waters.

Assessment Methods for Public Water Supply

IDEM's methods for determining support of the public water supply (previously referred to as the "Drinking Water Use") have changed very little since 2002 when IDEM published its first CALM. While these methods provide the ability to make assessments for a wide variety of potential drinking water contaminants, generally, there is very little data available for use in making such assessments. In addition, for lakes and reservoirs, IDEM's method for determining whether the source water is supporting the public water supply use relies solely on whether or not a facility has applied for a permit to apply chemicals on the waterbody to control algae – an

indirect measure of use support lacking the follow-through necessary to determine whether the chemicals were in fact applied.

Given these issues, IDEM convened an internal work group in 2015 to review the current methodology and explore ways to improve the assessment of the quality of surface waters designated as source waters for public water supplies. The result of this effort is a new set of methods for determining use support for waters that serve as a source of public water supply.

IDEM has published these methods in its notice of comment period for the draft 2016 303(d) list (Appendix L). IDEM hopes to implement these methods beginning with the 2018 integrated reporting cycle. However, further refinements may be needed based on the information received during the public comment period. In the meantime, although IDEM currently lacks the resources to support a new monitoring program dedicated to monitoring source waters for public water supplies, IDEM is continuing to explore strategies for increasing the amount of available data for source water assessments. IDEM believes that these methods, coupled with more readily available data for assessments, will result in greater protection of Indiana's public water supplies going forward.

Assessment Methods for the Ohio River

For the Ohio River, IDEM collaborates with the Ohio River Sanitation Commission (ORSANCO) to conduct water quality assessments of the river reaches that border Indiana. ORSANCO is an interstate water pollution control agency for the Ohio River established through a compact agreement between member states and approved by Congress. Under the terms of the compact, member states cooperate in the control of water pollution in the Ohio River Basin.

ORSANCO collects most of the data used to make assessments and works with the compact states to determine the degree to which the Ohio River is meeting its designated uses. Based on the results of this collaborative assessment, ORSANCO produces a CWA Section 305(b) water quality assessment report for the Ohio River every two years. Member states then incorporate those results into their individual CWA 303(d) lists in accordance with their individual 303(d) listing methods. A more detailed discussion of the Ohio River assessments can be found in IDEM's CALM (Appendix L, Attachment 1).

Although the assessment methodology for the Ohio River differs somewhat from the methods IDEM uses to assess other Indiana rivers and streams, the assessment results for all rivers and streams in Indiana, including the Ohio River are combined for the purposes of this report.

REPORTING WATER QUALITY ASSESSMENT RESULTS

Indiana's Consolidated List

For the purposes of CWA 305(b) reporting, IDEM employs a multi-category approach to develop the state's Consolidated List, which provides a full inventory of all Indiana waters IDEM tracks in its ADB and information regarding the degree to which they are supporting their designated uses.

With a multi-category approach, every waterbody in the ADB is placed into one of five categories (or subcategories where applicable) for each of the following designated uses: aquatic life use, recreational use, fish consumption⁵, and public water supply⁶.

For each use, a waterbody is assessed as fully supporting when it is found to be meeting the WQS applicable to the use. When a waterbody is not meeting one or more of the applicable standards, it is considered impaired, meaning it is not fully supporting the use. Figure 7 in Appendix B illustrates the decision-making process IDEM uses to determine the appropriate category for each use for which a waterbody is designated. A more detailed explanation of the five categories and their subcategories is provided in IDEM's CALM (Appendix L). The following provides a summary:

- Category 1 The available data and/or information indicate that all designated uses are supported and no use is threatened.
- Category 2 The available data/or information indicate the individual designated use is supported.
- Category 3 The available data and/or other information are insufficient data to determine if the individual designated use is supported.
- Category 4 The available data and/or information indicate that the individual designated use is impaired or threatened but a total maximum daily load (TMDL) is not required.
- Category 5 The available data and/or information indicate the individual designated use is impaired or threatened, and a TMDL is required.

Indiana's Consolidated List for 2016 is provided in Appendix I and includes the results of all assessments of Indiana waters to date.

⁵Fish consumption is not a designated use in Indiana's WQS. IDEM assesses Indiana waters for fish consumption pursuant to current U.S. EPA policy and in keeping with CWA goals, which are reflected in Indiana's WQS (327 IAC 2-1-1.5 and 2-1.5-3.

⁶Applicable only to waters that serve as a routine or emergency source of water for a public water system.

Indiana's 303(d) List of Impaired Waters

The 303(d) List of Impaired Waters is a subset of the Consolidated List and includes only Category 5 waters – those for which a TMDL is required. Unlike the Consolidated List, which is required under CWA Section 305(b), the CWA Section 303(d) List of Impaired Waters is subject to U.S. EPA approval.

On May 8, 2013, U.S. EPA partially approved Indiana's 2010 303(d) List of Impaired Waters. U.S. EPA's partial approval is based on concerns regarding IDEM's methods for evaluating metals data for the purposes of determining impairment. More detail about these concerns and IDEM's response to them can be found online at: http://www.in.gov/idem/nps/3889.htm.

The issues delaying full approval by U.S. EPA remain unresolved. In the meantime, IDEM has continued to conduct water quality assessments and remains committed to reporting the results of its assessments to the public.

To ensure that Indiana's 303(d) list contains the most up-to-date assessment information, each 303(d) list builds upon the list developed for the previous two-year reporting cycle. Therefore, to develop its 2012 303(d) List of Impaired Waters, IDEM used the approved portion of the 2010 303(d) list as a starting point. IDEM used the same approach to develop the 2014 303(d) list and now, the draft 2016 303(d) list, building each from the list submitted for the previous cycle.

The Notice of Public Comment Period, which includes the draft 2016 Section 303(d) Impaired Waters List (Category 5 of the Consolidated List) and the Consolidated Assessment and Listing Methodology used to develop it is included in Appendix L of this report. The draft 2016 303(d) list reflects the most current information IDEM has regarding the status of impairment of Indiana's surface waters.

CLEAN WATER ACT SECTION 305(B) ASSESSMENTS

This report provides summary assessment results for designated use support for waters throughout Indiana based on waterbody type. Lakes and reservoirs are each assigned a single AUID with sizes reported in acres. Due to its large size and unique characteristics as compared to other freshwater lakes in Indiana, Lake Michigan and its shoreline are each discussed in separate sections of this report. Results for Lake Michigan reported in acres, and results for the shoreline are reported in miles. Assessment information for rivers and streams are likewise discussed in a separate section of this report with results given in miles.

Each section provides a table summarizing designated use support by individual use and total size in miles or acres. It should be noted that these values are not additive because a single waterbody is typically designated for at least three uses and sometimes four. Thus, adding the total values reported for each use would result in far more stream miles and lake acres than what actually exists in Indiana.

Summary results regarding the causes/stressors and sources of impairment are also provided for each water body type. As with the values in the summary tables for designated use support, the summary values in each table should not be added because doing so will artificially inflate the number of miles or acres actually impaired. A summary of the total number of impaired waters in Indiana waters to date is provided in Appendix L.

Causes of impairment identified in the summary tables are those pollutants or other stressors that contribute to the actual or threatened impairment of designated uses in a waterbody. In some cases, only the symptom(s) of impairment can be identified. For example, IDEM may have evidence that biotic communities in a waterbody are impaired but the data are insufficient to determine the actual pollutant or stressor causing the impairment. In these cases, the symptom – impaired biotic communities – are treated as the cause of impairment for the purposes of this report.

The sources shown in the summary tables are the activities that contribute the pollutant(s) or create other stressors that result in impairment of a designated use. For most assessments, the sources identified at the time of assessment for a given impairment are not precisely known, this is because IDEM's monitoring and assessment processes are designed to identify impairments, not specific sources.

Accurately attributing a given impairment to specific sources is difficult at best without more detailed and resource intensive sampling and analyses than and is in many cases impossible to do with a high degree of certainty. This kind of monitoring is typically conducted with watershed characterization monitoring during total maximum daily load (TMDL) development, which must identify the sources of impairment to a waterbody and develop recommended loadings to support its restoration.

The sources identified during the assessment process and summarized in the following sections represent those sources determined by IDEM staff to be the most likely sources given a variety of factors, including but not limited to:

- Land uses (as indicated by field observations and land use data from published sources such as the U.S. Geological Survey Gap Analysis Program, aerial photography, etc.).
- Field observations of potential sources such as illegal straight pipes, tillage to the stream's edge, livestock in the stream, etc.
- The presence of permitted facilities within close proximity of the impaired waterbody in cases where the impairment is something that could reasonably be expected to be associated with the discharge of those facilities.
- Naturally occurring conditions that could contribute to impairment.

IDEM believes that by using best professional judgment, scientists can distinguish the most likely sources of impairment in the watershed and provide a starting point for a TMDL, watershed planning or other activities aimed at restoring the waterbody.

Rivers and Streams Water Quality Assessment

Rivers and streams are assessed for support of aquatic life use, recreational uses, and fish consumption. Where there is sufficient data, rivers and streams that serve as a source water for a public water supply are also assessed to determine the degree to which they support such use.

The number of stream miles in Indiana that have been assessed to date, and the number of miles fully supporting and impaired are shown for each individual use in Table 13 (Appendix A).

Table 14 (Appendix A) represents the total miles of streams affected by each cause/stressor in Indiana. These tables include identified causes of impairment and symptom of other unknown causes, including impaired biotic community status. For these impairments, the fish and/or benthic macroinvertebrate communities have been found to be impaired by substances or stressors not yet identified.

Table 15 (Appendix A) includes all the potential sources driving one or more of the impairments in Table 14, and the total stream miles impaired due to each. Potential sources include agricultural sources and sources resulting from urban activities and land development. Illicit connections identify "straight pipes" from buildings in unsewered areas that flow into state waters with no or insufficient treatment. Contaminated sediments are largely due to polychlorinated biphenyls (PCBs) that correlate with elevated PCB levels in fish tissue.

Great Lakes Shoreline Water Quality Assessment

Indiana's entire portion of the Lake Michigan shoreline was last assessed in 2001 and was found to be fully supporting of aquatic life use and fully supporting its use as a public water supply for the 33 miles so designated. All 59 miles of the shoreline in Indiana were assessed as impaired for recreational use and fish consumption.

The required total maximum daily loads for the shoreline's recreational uses have been approved by U.S. EPA in 2004: http://www.in.gov/idem/nps/2856.htm. As a result, the *E. coli* impairments for which the shoreline has been assessed now appear in Category 4 of Indiana's Consolidated List while the fish consumption impairments for PCBs and mercury in fish tissue remain in Category 5 (Indiana's 303(d) list).

IDEM's assessment results are summarized in Table 16 (Appendix A). The specific causes of impairment to Indiana's Lake Michigan shoreline are reported in Table 17 (Appendix A), and the potential sources are summarized in Table 18 (Appendix A).

Lake Michigan Water Quality Assessment

Because Lake Michigan is assessed as a single unit, any impairment identified in any part of the lake is applied to all 154,176 acres of Lake Michigan. Assessments made in the Indiana waters of Lake Michigan indicate impairment for mercury and PCBs in fish tissue. Tables 19-21 in Appendix A reflect the results of these assessments.

Lake Water Quality Assessment

IDEM conducts two types of assessments on Indiana Lakes and Reservoirs. CWA Section 314 requires states to report on the trophic status and trends of all publicly owned lakes in Indiana, and CWA Section 305(b) requires states to report on the degree to which Indiana's lakes and reservoirs are supporting their designated uses. Both types of assessments and the methods with which they are conducted are described in IDEM's CALM (Appendix L, Attachment 1).

IDEM evaluates lakes primarily for recreational uses and fish consumption for the purposes of CWA Section 305(b) assessments. While IDEM monitors several lakes and reservoirs for fish consumption, other types of monitoring for CWA Section 305(b) designated use support assessments of Indiana lakes is limited. As a result, IDEM's assessments have relied primarily on external data collected through the Indiana Clean Lakes Program for the purposes of CWA Section 314 assessments.

The monitoring conducted by the Indiana CLP provides results for all the parameters necessary to calculate an Indiana trophic state index (TSI) score, which allows IDEM to make both CWA Section 314 trophic state assessments and some CWA Section 305(b) assessments for recreational use. However, neither the individual parameter results nor the TSI scores are considered sufficient for determining the condition of biological communities for the purposes of Section 305(b) assessments for aquatic life use support.

Use support assessments of lakes and reservoirs for public water supply are also limited but for different reasons. Compared to other designated uses, which apply to all waters of the state, these assessments are made only to the relatively few lakes and reservoirs in Indiana that are used directly or indirectly as source water for public water supplies.

IDEM's assessment methods for CWA Section 305(b) assessments of lakes and reservoirs are described in more detail in its CALM (Appendix L, Attachment 1). Summary assessment results for the 2016 cycle are provided in Tables 22-24 (Appendix A).

CLEAN WATER ACT SECTION 314 ASSESSMENTS

Section 314 of the federal Clean Water Act (CWA) requires states to report on the trophic status and trends of all publicly owned lakes in Indiana. To determine the trophic state for a given lake, IDEM uses the Indiana Trophic Score Index (ITSI), which based on water quality sampling results, assigns points for each of 10 common water quality parameters. The points for each are added together to calculate a trophic score for the lake. The ITSI score is an indicator of nutrient enrichment, which can come from both natural sources and sources related to human activities. Details on the water quality parameters used to calculate Indiana's TSI can be found in IDEM's CALM (Appendix L, Attachment 1).

For the purposes of this report, Indiana lakes were placed in one of five classes per U.S. EPA guidelines (U.S. EPA, 1997b) based on their trophic state as measured by the Indiana TSI score. These classes are shown in Table 25 (Appendix A). A summary of the trophic status information for lakes assessed to date is presented in Table 26 (Appendix A).

Lake trends based on changes in trophic status over time as indicated by TSI scores are summarized in Table 27 (Appendix A). Approximately 11 percent of the lakes assessed to date (15 percent of the acres assessed) show some water quality improvement as measured by a reduction in their trophic scores. Twenty-three percent of the lakes (30 percent of the acres assessed) appear to have relatively stable trophic conditions. Five percent of the lakes sampled during this time (two percent of the acres assessed) show an increase in their trophic scores indicating that the trophic conditions are degrading.

The water quality trend is fluctuating for 61 percent of the lakes (54 percent of the acres assessed). For these lakes, the lack of detectable trend may be due to abnormal seasonal effects or changing activities in the surrounding watershed. An unknown trend is used in this report in cases where the available data are insufficient to determine a trend.

Waterbody-specific results for trend and trophic status and trends for Indiana's lakes and reservoirs statewide are provided in Appendix J.

PUBLIC HEALTH/AQUATIC LIFE CONCERNS

The release of toxic materials into the aquatic environment can produce harmful impacts:

- Contaminants present in acutely toxic amounts can directly kill fish or other aquatic organisms.
- Substances present in lesser, chronically toxic amounts can reduce densities and growth rates of aquatic organisms and/or become concentrated in their body tissues. These substances can be further passed to humans through consumption of the organism.
- Toxic materials in the water could potentially affect human health by contaminating public water supplies.

Fish Consumption

In the last several years, advances in analytical capabilities and techniques and the generation of more frequent and higher quality toxicity information on chemicals have led to an increased concern about their presence in the aquatic environment and the associated effects on human health and other organisms. Because many pollutants are likely to be found in fish tissue and bottom sediments at levels higher than in the water column, much of the data on toxic substances used for fishable use assessments in this report were obtained through IDEM's Contaminants Monitoring Program.

While not all species of fish found in Indiana lakes and streams have been tested, carp are commonly found to be contaminated with both polychlorinated biphenyls (PCBs) and mercury at levels exceeding the state's benchmark criteria for these contaminants in fish tissue. Waterbodies in which exceedances are found are considered impaired for fish consumption and placed on Indiana's 303d) List of Impaired Waters.

Fish consumption assessments are reported separately from aquatic life use in order to provide more information about each individual use. Concerns related to fish consumption should be evaluated independently by referring to the Indiana State Department of Health (ISDH) fish consumption advisories online at: http://www.in.gov/isdh/23650.htm. The 303(d) List of Impaired Waters is not designed to provide public health information whereas the fish consumption advisory is and as such is far more reliable for using in deciding how much fish might safely be consumed from a given waterbody.

Cyanobacteria and Algal Toxins

Blue-green algae (cyanobacteria) continue to be a concern in Indiana lakes and reservoirs both with respect to recreational uses and public water supply for drinking water. Blue-green algae are common constituents of algal communities in lakes and many are known to produce potent toxins, which are now recognized as a potentially serious threat to human and animal health. Microcystin is the cyanotoxin most commonly monitored. In 2010, IDEM piloted a targeted monitoring effort to support the development of an interagency process for the development of public health advisories for blue green algae and algal toxins. Monitoring is conducted statewide at 14 swimming areas owned or managed by the Indiana Department of Natural Resources (IDNR) on a monthly basis from May through August. Sampling frequency is increased to biweekly for lakes where cyanobacteria densities are found to be greater than 100,000 cells per milliliter, as recommended by the World Health Organization.

The public is kept informed of the status of the sampled swimming areas by the www.algae.IN.gov website and the IDNR site for the specific property. IDEM's website also incorporates public health information related to blue-green algae from the ISDH and the Board of Animal Health (BOAH) as well as other relevant information from government agencies and educational institutions. When the two-year grant period for the pilot project ended, IDEM incorporated a blue-green algae monitoring program as a part of its overall water monitoring strategy.

In 2010, IDEM also contracted with Indiana University's School of Public and Environmental Affairs (SPEA) to conduct a different, but related, pilot project to monitor Microcystin at all of the same lakes to be monitored for the Indiana Clean Lakes Program (CLP). Like the Microcystin monitoring conducted by IDEM, it is anticipated that the results from this monitoring will help IDEM to better understand the environmental variables associated with blue-green algal blooms and Microcystin production. However, results from the CLP Microcystin monitoring are not used to support the development of public health advisories because they are collected for a different purpose and use different methods than those used by IDEM to conduct its sampling.

IDEM does not use information collected through these monitoring programs to make 305(b) assessments because the environmental factors that influence the occurrence and production of algal toxins are still not well understood, and there are no federal drinking water standards for blue-green algae. However, algal toxins now appear on U.S. Environmental Protection Agency's (EPA's) federal drinking water contaminant candidate list (CCL 3), which is used to prioritize federal research and data collection efforts to help determine whether a specific contaminant needs to be regulated. Details regarding U.S. EPA's CCL are available online at: http://water.epa.gov/scitech/drinkingwater/dws/ccl/ccl3.cfm#microbial. It is anticipated that as more scientific information becomes available, including the development of a federal water quality criteria for algal toxins, it may be possible to develop water quality assessment methods that will allow IDEM to determine the impact that algal toxins may be having on designated uses of Indiana waters.

Fish Kills and Chemical or Other Spills

A diverse and healthy fish community is considered an indication of good water quality. Serious public concern is often raised when dead and dying fish are noted in the aquatic environment because fish kills are sometimes evidence of a severe water quality problem. Fish kills also have the potential to impair the use of the waterbody in the short or long term. A fish kill can occur as a result of:

- An accidental or intentional spill of a toxic compound or oxygen depleting substance into the aquatic environment.
- A continuous industrial or municipal discharge due to a system upset which can result releases of atypical or unusually high concentrations of pollutants.
- Natural causes such as disease, extreme drought or depletion of dissolved oxygen from extreme weather conditions.

IDEM's Office of Land Quality tracks spills and fish kills that are reported to IDEM or discovered by agency staff. The total number of calls, spills, and kills recorded from 1998 to 2015 are listed in Table 28 (Appendix A).

GROUND WATER ASSESSMENT

In order to be eligible for Clean Water Act (CWA) Section 106 grant funds, Indiana is required to have the means to monitor water quality and to annually update water quality data and include the results in their biennial Integrated Reports (IR) to U.S. Environmental Protection Agency (EPA). While the IR requirement pertains primarily to navigable waters, U.S. EPA guidance suggests that state updates should also include ground waters to the extent practicable. This section provides a summary of Indiana's ground water monitoring and protection programs, ground water/surface water interactions within Indiana, and ground water quality and ground water contamination sources.

INTRODUCTION TO INDIANA GROUND WATER

Ground water is an important resource for Indiana citizens, agriculture and industry. The majority of Indiana's population relies on ground water for drinking water and other household uses. IDEM's 2014 Annual Compliance Report for Indiana public water supply (PWS) systems is online at: http://in.gov/idem/cleanwater/files/dw_compliance_report_2014.pdf.

Major Sources of Ground Water Contamination

The major contaminant sources impacting Indiana ground water are listed by general activity types in Table 29 (Appendix A). All sources listed are a potential threat to ground water. However, the degree to which the source is a threat to ground water depends on several factors with the most significant being hydrogeologic sensitivity. Other major risk factors include location of the contaminant source relative to drinking water sources, toxicity of the contaminant and the size of the population at risk. All risk factors listed in Table 29 were considered in the selection of the 10 priority contaminant sources, and those risk factors relevant to the highest priorities are identified. Classes of contaminants commonly associated with each high priority contaminant source are also given. Due to resource constraints, this information has not been significantly updated since the 2000 305(b) report. However, anecdotal evidence indicates the same major contaminant sources are impacting Indiana ground water now as they were at that time.

Fertilizers

Nitrate is a potential contaminant from commercial fertilizer and animal manure applications to farm land, and septic systems, all of which are considered high priority sources of potential contamination to Indiana ground water. Nitrate is a highly mobile and soluble contaminant and is most frequently detected in ground water contaminant in rural areas. However, determining the specific sources of nitrates detected in ground water can be difficult and costly.

When applied at the proper rate and time, commercial fertilizer poses little threat of contamination to ground water. Purdue University Cooperative Extension Service staff, Natural Resource Conservation Service staff, and private consultants assist crop producers in developing nutrient management plans that focus on meeting crop nutrient needs.

On July 28, 2010, the Indiana rule requiring certification for distributors and users of fertilizer materials (355 IAC 7-1-1) became effective and is administered through the Office of the Indiana State Chemist (OISC). The rule was supported by a variety of agricultural groups and other stakeholders who envisioned this as an opportunity for fertilizer material applicators and distributors to demonstrate their competency to handle and apply these materials safely and effectively. In addition, the rule provides a statewide standard for applicator certification and training.

For purposes of this rule, "fertilizer material" is defined to mean both commercial fertilizer and manure from a confined feeding operation (CFO). Any person hired to apply, handle, or

transport fertilizer material for the purposes of producing an agricultural crop must be certified and licensed by OISC. Alternatively, he or she must be trained and supervised by a certified applicator and be working for a licensed fertilizer business. Any person applying manure from a CFO (in excess of 10 cubic yards or 4,000 gallons per year) to his/her own property must be certified by OISC as a private fertilizer applicator. Any person, partnership, corporation, or business that only distributes but does not use fertilizer material must obtain a fertilizer distributor business license.

Confined Feeding Operations

Livestock and poultry confined feeding operations exist throughout Indiana and are an integral component of Indiana's agricultural economy. The primary concerns associated with CFOs are the proper storage and land application of the large volumes of manure produced by these operations. The manure is applied to farmland to recycle the nutrients to fertilize crops. Manure contains ammonia-nitrogen which is converted to nitrate through biological processes in the soil. Consequently, the rate of manure application to farmland is a major concern when the application provides more nitrogen than a crop will use. Because excess nitrogen can move beyond the crop root zone and potentially into underlying aquifers, Indiana's current regulations for CFOs require the proper design and construction of manure storage structures and the application of manure to land in a manner that protects ground and surface water quality. Crop nutrients contained in manure are available at a slower rate than commercial fertilizer nutrients due to the rate of decomposition of the manure. Therefore, when applied at the proper agronomic rate, manure poses little threat of contamination to ground water.

Septic Systems

Properly constructed and maintained septic systems provide satisfactory on-site treatment of domestic wastewater in rural and unsewered suburban areas of Indiana. However, improperly constructed or poorly maintained septic systems, as well as systems operating in areas of high seasonal water tables or other ground water sensitive areas, are also of concern as a source of nitrate contamination to ground water.

Landfills and Underground Storage Tanks

Landfills and underground storage tanks are a high priority concern for ground water largely due to practices or activities that occurred prior to construction standards and legislation established for the protection of ground water. Landfills constructed after 1988 have been required to adhere to stringent construction standards. Since then, all underground storage tank registrations, upgrades, closure activities and site assessments have been closely reviewed by the IDEM's Underground Storage Tank (UST) Section.

IDEM ensures that all regulated UST system owners and operators properly registered, upgraded and/or closed existing UST systems in accordance with state requirements. Currently, IDEM inspects all USTs systems at least once every three years to ensure that systems are properly designed and operated for corrosion protection, spill and overfill protection, and leak detection in

order to prevent releases or ensure early detection of releases. UST systems that are no longer in use are inspected to ensure they are properly closed. In addition, IDEM ensures that all confirmed releases to the environment of petroleum and hazardous substances are cleaned up as necessary to protect human health, including those released into ground water.

<u>Underground Injection Wells</u>

Class V underground injection wells are widespread throughout the state and occur in high concentration in several areas, including some areas where ground water is highly sensitive to contamination. Most Class V wells are shallow wells that are used by business and individuals to dispose of a wide variety of waste fluids into the ground. Under current regulation, Class V wells may be used to dispose of non-hazardous fluids only. However, this was not always the case.

Prior to 2000 when the U.S. Environmental Protection Agency (EPA) passed more intensive regulations and enforcement for Class V wells, they were sometimes used to dispose of potentially hazardous fluids. These older wells create the potential for groundwater contamination if the fluids they contain are hazardous and leach into or above aquifers supplying drinking water. These wells are regulated directly through the U.S. EPA Class V Underground Injection Control Program, which targets the wells that pose the greatest environmental risk.

Industrial Activities

Several cases of ground water contamination due to industrial facilities or their ancillary operations have been documented in Indiana. Although many contamination events occurred prior to the development of regulations for the storage and handling of industrial materials, ground water contamination still occurs as a result of either accidents or intentional dumping of waste. In 1998, Indiana's Secondary Containment of Above-Ground Storage Tanks Containing Hazardous Materials Rule (327 IAC 2-10) was adopted. This rule requires that new facilities provide secondary containment for storage of 660 gallons or more of hazardous wastes if the facility is located outside an approved delineated wellhead protection area. However, if the facility is located within an approved delineated wellhead protection area, the tank requires secondary containment if 275 gallons or more of hazardous materials are stored there. The secondary containment rule, along with outreach and education programs, has helped to prevent further ground water contamination from the storage and handling of industrial materials. However, these activities continue to be a potential source of contamination to ground water in Indiana.

Road Salts

The storage and extensive use of salt as a deicing agent during the winter months can also have an impact on ground water, and contamination from road salt has been documented in Indiana. Efforts are being made by the Indiana Department of Transportation (INDOT) to build salt storage facilities in areas where ground water is not sensitive to contamination and to upgrade existing facilities to protect ground water. Currently, all INDOT salt storage facilities are covered by domes or canopies, and several new facilities were built to contain all surface runoff

on-site to reduce ground water contamination. In addition, road salt use and application rates have been significantly reduced from past years through computerized weather forecasting and roadway temperature sensors.

Spills

Ground water contamination as a result of spills can be avoided or minimized if spills are reported to IDEM, which helps to ensure that they are handled and cleaned up properly. Indiana has a law in place to ensure that spills with the potential to contaminate ground water are reported and managed in a way that minimizes their impact (327 IAC 2-6.1).

Ground Water Protection Programs

Programs that conduct monitoring to evaluate and protect ground water resources in Indiana occur at all levels of government. At the state level, several ground water protection programs and activities have been implemented or are in the process of being implemented. Table 30 (Appendix A) lists key ground water protection programs and activities in Indiana, the developmental stage of the program or activity, and the agency or agencies responsible for the program's implementation and/or enforcement.

Classification of Indiana's Ground Water Resources

Indiana's ground water quality standards became effective in March 2002. The language of the rule includes numeric standards that provides ground water protection for wells and allows for the classification of ground water. The rule states that all ground water of the state shall be classified as drinking water class ground water unless it is classified as limited class ground water or impaired drinking water class ground water. IDEM may classify ground water as limited when ground water is shown to have a yield of less than 200 gallons per day or a total dissolved solids concentration of more than 10,000 parts per million (ppm). Additionally, ground water that is in the crop root zone, in a coal mined area, or in an injection zone of a permitted Class I, II or III injection well or gas storage well may be considered limited. IDEM may classify ground water as impaired when specific conditions are also met. These conditions include, but are not limited to:

- The ground water is not in a state approved wellhead protection area established pursuant to 327 IAC 8-4.1.
- The ground water has one or more contaminant concentrations above the numeric criteria established in the rule.
- The commissioner has approved a ground water remediation, closure, cleanup or corrective action plan that describes the nature and extent of contaminants exceeding the criteria.

Source Water Assessment Program

In 2000, U.S. EPA approved Indiana's Source Water Assessment Program developed by Indiana stakeholders. IDEM has prepared source water protection plans (SWAPs) for public water systems with the exception of community water systems that instead use ground water as their primary source of water. Those community ground water systems are required by the Indiana Wellhead Protection Rule (327 IAC 8.4.1) to prepare a wellhead protection plan for each well or well field that provides water to the public. Since 2000, source water areas for more than 3,600 public water systems have been delineated. IDEM has also inventoried the potential sources of contamination of these source water areas from regulated facilities and has assessed water system susceptibility to contamination. As of the end of 2008, IDEM distributed all SWAPs for Indiana's public water systems to their owners. As a result of this effort, IDEM's Source Water Assessment Program is completely implemented and satisfies the requirements of the Source Water Assessment Program as defined by IDEM and accepted by U.S. EPA Region 5.

Wellhead Protection Program

The Indiana Wellhead Protection Rule (327 IAC 8-4.1) became effective in March 1997. IDEM's Wellhead Protection Program implements this rule to proactively protect public water supplies from contamination. The Wellhead Protection Rule outlines the minimum requirements community public water supplies must meet to comply with the Wellhead Protection Program. As of October 2009, 633 (close to 98 percent) of Indiana's community water systems using ground water as their source of drinking water have an approved wellhead protection plan. Having an approved Wellhead Protection Plan indicates that a community has met the requirements of the Indiana Wellhead Protection Rule and has developed strategies to adequately protect their community water supplies from becoming contaminated.

Other Programs Working to Protect Indiana's Ground Water Resources

In addition to regulatory programs and other structured ground water protection activities listed in Table 30, there are several educational programs conducted in Indiana that place an emphasis on ground water protection. The Purdue University Extension Service's Safe Water for the Future Program serves as an umbrella program for several other programs that provide resources on drinking water protection for individuals and communities. The Farm*A*Syst and Home*A*Syst Programs are essentially wellhead protection programs for rural and domestic private wells. A series of publications and brochures on wellhead protection are also available to assist communities working on wellhead protection. "Watershed Connections" brings together local contacts to produce a community specific publication on water resources and their protection.

The Indiana Department of Natural Resources' Project WET (Water Education for Teachers) and Purdue University Extension Service's "Water Riches" Program are two general water education programs that provide information about ground water protection. The Purdue University Cooperative Extension Service's Water Quality Program has made more than 70 publications addressing specific topics for the general public available through its website.

Ground Water Monitoring for Public Water Supplies

The Compliance Section of the Drinking Water Branch at IDEM receives ground water compliance monitoring results reported by public water systems for volatile organic compounds (VOCs), synthetic organic compounds (SOCs), inorganic compounds (IOCs), nitrates (NO₃), and radionuclides.

Radionuclide monitoring consists of analysis for gross alpha particle activity. Public water supply systems collect samples from various points within their system including after the water is treated and before it enters the distribution system. Samples can be collected from a single well or blended from two or more wells.

Other parameters monitored by public water systems depend on the type of system. There are three types of public water systems: community, non-transient non-community, and transient non-community. Compliance monitoring results reported by public water systems are considered "treated water" and may not represent "source" or "raw water" results. Information reported to IDEM from public water systems may be viewed through the Safe Drinking Water Information System at: https://myweb.in.gov/IDEM/DWW/.

The three types of public water systems are defined below:

- A community system is defined as a system that serves water to the public and has at least 15 service connections used by year-round residents or regularly serves at least 25 year-round residents. Examples of community water systems are municipal systems, mobile home parks, nursing homes and homeowners associations. Along with regular bacteria sampling, community systems are required to test for thirty regulated SOCs, 21 VOCs, 12 regulated IOCs, sodium, and radionuclides. Sampling for these parameters is required a minimum of once every three years depending on the levels of contaminants detected. As of this report, there are 788 community systems in Indiana.
- A non-transient non-community water system is defined as a public water system that is not a community water system and which regularly serves the same 25 or more persons at least six months per year. Examples of non-transient non-community water systems could include restaurants, factories, daycares and schools. Along with regular bacteria sampling, non-community non-transient systems are required to test for 30 regulated SOCs, 21 VOCs, 11 regulated IOCs (except sodium and fluoride), and radionuclides. Sampling for these parameters is required a minimum of once every three years depending on the levels of contaminants detected. As of this report, there are 582 non-transient non-community systems in Indiana.

• A transient non-community is defined as a non-community water system that does not serve at least the same 25 people for more than six months per year. Examples of transient non-community water systems include restaurants, rest stops and gas stations. Along with regular bacteria sampling, transient non-community systems are required to test for radionuclides. As of this report, there are 2677 transient non-community systems in Indiana.

Statewide Ground Water Monitoring Network

The Ground Water Section of the Drinking Water Branch manages a statewide ground water monitoring network (GWMN) consisting of private residential wells and non-community public water supplies (PWS), including schools, daycares, churches, and businesses. Sampling for the GWMN has been conducted annually since it was established. Seven complete rounds of sampling have been conducted to date. Although many of the sampling sites were revisited during multiple sampling rounds, the number of sites sampled each year varies based on site suitability, participant interest, availability of resources, and previous sampling results. Sites sampled for the sixth round of monitoring, which occurred between May 2013 and August 2016 are shown in Figure 15 (Appendix B).

The Indiana Geological Survey (IGS) has divided the state into hydrogeologic settings to "provide a conceptual model to help interpret the occurrence, movement, and sensitivity to contamination of ground water in relation to ... the surface and subsurface environment" (Fleming, 1995). The IGS has identified more than 240 individual hydrogeologic settings across the state based largely on glacial activity. IGS and IDEM scientists then grouped these hydrogeologic settings into 20 generalized settings that are common throughout Indiana.

IDEM determined based on the 20 generalized hydrogeologic settings that 398 samples are needed to accurately represent ambient ground water quality across the state for each sampling round in the GWMN. These sampling sites were proportionally distributed throughout the 20 lumped hydrogeologic settings using a weighting procedure (also known as stratified sampling) based on the percentage of located wells in that setting. The weighted number of samples in the generalized settings ranged from 1 to 154 samples. Appendix I provides the descriptions of the 20 generalized hydrogeologic settings monitored and summary results for each.

Protocols and Methods

As part of its implementation of the GWMN, IDEM's Ground Water Section staff:

- Statistically analyzed previous study designs employed in earlier iterations of the GWMN.
- Randomly selected sampling sites in each general hydrogeologic setting.
- Collected ground water samples from drinking water wells for analysis at IDEM's contract laboratories.
- Reviewed analytical sampling results.
- Distributed sampling results to GWMN participants.
- Developed a program report.

IDEM's Ground Water Section collects most samples from April to August. Samples are generally collected from outdoor spigots that have not been treated or from source water sample taps in the case of public water supplies. Samples are analyzed for more than 200 parameters; including alkalinity, anions/cations, metals, nitrogen as nitrate-nitrite (N+N), synthetic organic compounds, volatile organic compounds and pesticide degradates.

Summary of Results

Table 31 (Appendix A) shows summary statistics for the analytical parameters that were detected in the ground water samples collected during the most recent round of sampling (with the exception of disinfection byproducts and plasticizers, which are not included in this analysis). If a particular analyte was not detected, it was not included in the table. Applicable U.S. EPA Maximum Contaminant Levels (MCLs), Secondary Maximum Contaminant Levels (SMCLs), or Recommended Levels are provided where applicable.

For all samples collected in the most recent round, analytes that had the most occurrences above a MCL included arsenic and nitrogen as nitrate-nitrite (hereafter referred to as simply "nitrogen") Parameters for with there were occurrences above the SMCL or U.S. EPA Recommended Level included iron, sulfate, and strontium. Several VOCs were detected, including methyl tert-butyl ether, tetrachloroethylene, toluene, and atrazine. These VOCs occurred in one sample each, at concentrations that did not exceed or approach an MCL. Appendix K provides the descriptions of the 20 generalized hydrogeologic settings and ground water quality summary results for each.

In the most recent round of sampling, 139 samples (about 36 percent) contained detectable levels of nitrogen. Nine of those samples exceeded the MCL of 10 milligrams per liter, and the highest reported concentration was 22 milligrams per liter. The locations of the sites sampled for nitrogen are displayed with their corresponding hydrogeologic sensitivity developed by Fleming *et al* (Figure 16, Appendix B) and aquifer sensitivity developed by Letsinger (2015) (Figure 17, Appendix B). Fleming's hydrogeologic sensitivity map is qualitative based on typical characteristics for the individual hydrogeologic settings, while the Letsinger aquifer sensitivities were quantitatively calculated from factors including slope, sand thickness, surficial clay thickness, percentage clay in soil, land cover, and vegetation. In highly sensitive areas, ground

water can be rapidly recharged by surficial infiltration, allowing potential contaminants (including nitrates and pesticides) found at the ground surface or shallow subsurface to be transported into the aquifer. Summary statistics were calculated for the nitrogen data for Indiana's generalized hydrogeologic settings (Table 32, Appendix A).

Average nitrogen concentrations for each hydrogeologic setting were also calculated for different well type and depth, aquifer conditions and aquifer sensitivity (Table 33, Appendix A). Oxidizing aquifers had significantly greater nitrogen levels and higher average concentrations than reducing aquifers. Previous studies (Freeze & Cherry, 1979) have shown that the distribution and mobility of nitrogen within aquifers can be influenced by groundwater redox conditions.

Additionally, 12 of the 19 general hydrogeologic settings had their highest average nitrogen concentrations in wells less than 100 feet deep. The averages calculated for this study suggest that nitrogen concentrations tend to be higher in shallow, unconsolidated wells in highly-sensitive, oxidizing aquifers. Additional geochemical and statistical analyses are needed to evaluate the causal relationship between these parameters.

Arsenic

Arsenic is a naturally occurring element found primarily in rocks, soil, water, and plants in many areas of the United States, including Indiana. Natural events, such as infiltration of water, dissolution of minerals from clay, and erosion of rocks, can release arsenic into water. Arsenic can also be released into the environment as a byproduct of industrial activities, such as wood preservation, mining, and smelting (IDEM, 2015).

In the most recent round of sampling, 147 samples (around 38%) contained detectable levels of arsenic. Forty-three of those samples (11%) contained arsenic concentrations above the MCL (10 micrograms per liter). The highest reported concentration was 68 micrograms per liter. Figure 18 (Appendix B) shows the location of the arsenic samples by hydrogeologic setting. Table 34 (Appendix A) shows summary statistics for arsenic samples by hydrogeologic setting, and Table 35 (Appendix A) provides an intra-setting comparison.

Reducing aquifers had significantly greater arsenic levels and higher averages concentrations than oxidizing aquifers. Geochemical modeling is needed to determine the species of arsenic found in Indiana ground water, and additional geochemical and statistical analyses are needed to evaluate the causal relationship between these parameters.

REFERENCES

- Cowardin, et al. (1979). Classification of Wetlands and Deepwater Habitats of the United States (1992 Reprint). Washington, D.C.: U. S Department of the Interior Fish and Wildlife Service. Retrieved from: http://www.fws.gov/wetlands/Documents/Classification-of-Wetlands-and-Deepwater-Habitats-of-the-United-States.pdf.
- Fleming, A. H., Bonneau, P., Brown, S. E., Grove, G., Harper, D., Herring, W., Lewis, E. S., Moeller, A. J., Powell, R., Reehling, P., et al. (1995). *Open-File Report 95-7: Atlas of hydrogeologic terrains and settings of Indiana, Final Report to the Office of the Indiana State Chemist, Contract No. E005349-95-0.* Bloomington, Indiana: Indiana Geological Survey.
- Freeze, R. A. and John A. Cherry. (1979). *Groundwater*. Englewood Cliffs, NJ: Prentice-Hall.
- Indiana Department of Environmental Management. (1995). *Indiana 305(b) Report 1994-1995*. Indianapolis, Indiana: Indiana Department of Environmental Management.
- Indiana Department of Environmental Management. (2005). Surface Water Quality Monitoring Strategy 2006-2010. Indianapolis, Indiana: Indiana Department of Environmental Management.
- Indiana Department of Environmental Management. (2010). *Indiana Water Quality Monitoring Strategy 2011-2019*. Indianapolis, Indiana: Indiana Department of Environmental Management.
- Indiana Department of Environmental Management. (2015). *Arsenic Fact Sheet*. Indianapolis, Indiana: Indiana Department of Environmental Management. Retrieved from: http://www.state.in.us/idem/files/factsheet_arsenic.pdf.
- Indiana Legislative Services Agency, Office of Code Revision. (1997). Title 327 Water Pollution Control Board. Indiana Register 20: 1347-1480.
- Letsinger, S.L., Clark, J.C., Olyphant, G.A., and T. Branam. (2012). *IDEM Ground Water Monitoring Network a review and evaluation*. Bloomington, Indiana: Center for Geospatial Data Analysis.
- U.S. Census Bureau. (2010). *Census 2010 Summary File Table DP-1 Profile of General Population and Housing Characteristics: 2010*. Retrieved March 21, 2016 from: http://www.stats.indiana.edu/c2010/dp1/FactfinderINandUS.pdf.
- U. S. Environmental Protection Agency. (1997a). Guidelines for Preparation of the State Water Quality Assessments (305[b] Reports) and Electronic Updates: Supplement. Washington, DC: U. S. Environmental Protection Agency.

- U. S. Environmental Protection Agency. (1997b). Guidelines for Preparation of the State Water Quality Assessments (305[b] Reports) and Electronic Updates: Report Contents. Washington, DC: U. S. Environmental Protection Agency.
- U. S. Environmental Protection Agency. (2002). *Guidance for Quality Assurance Project Plans*. Washington, DC: U. S. Environmental Protection Agency.
- U. S. Environmental Protection Agency. (2005). Guidance for 2006 Assessment, Listing and Reporting Requirements Pursuant to Sections 303(d), 305(b) and 314 of the Clean Water Act: Public Review Draft. Washington, DC: U. S. Environmental Protection Agency.
- U. S. Environmental Protection Agency. (2006a). *Memorandum to Regions 1-10 Water Division Directors Regarding Information Concerning 2008 Clean Water Act Sections 303(d), 305(b), and 314 Integrated Reporting and Listing Decisions.* Washington, D.C.: U.S. Environmental Protection Agency.
- U. S. Environmental Protection Agency. (2006b). *Draft Regulatory Determinations Support Document for Selected Contaminants from the Second Drinking Water Contaminant Candidate List (CCL 2)*. Washington DC: U.S. Environmental Protection Agency.
- U. S. Environmental Protection Agency. (2009a). *Contaminant Candidate List 3-CCL 3*. Washington, DC: U. S. Environmental Protection Agency. Retrieved from: https://www.epa.gov/ccl/contaminant-candidate-list-3-ccl-3.
- U.S. Environmental Protection Agency. (2009b). *Information Concerning 2010 Clean Water Act Sections 303(d), 305(b), and 314 Integrated Reporting and Listing Decisions*. Washington, DC: U. S. Environmental Protection Agency.
- U.S. Environmental Protection Agency. (2011). *Information Concerning 2012 Clean Water Act Sections 303(d), 305(b), and 314 Integrated Reporting and Listing Decisions*. Washington, DC: U.S. Environmental Protection Agency.
- U.S. Environmental Protection Agency. (2013). *Information Concerning 2014 Clean Water Act Sections 303(d), 305(b), and 314 Integrated Reporting and Listing Decisions*. Washington, DC: U.S. Environmental Protection Agency.
- U.S. Environmental Protection Agency. (2015). *Information Concerning 2016 Clean Water Act Sections 303(d), 305(b), and 314 Integrated Reporting and Listing Decisions*. Washington, DC: U.S. Environmental Protection Agency.
- United States Environmental Protection Agency. (2015). *Basic Information about Nitrate in Drinking Water*. Retrieved from: http://water.epa.gov/drink/contaminants/basicinformation/nitrate.cfm.

United States Geological Survey. (2014). National Hydrography Dataset: High Resolution Dataset for Hydrologic Unit Codes 0404, 0405, 0410, 0508, 0509, 0512, 0514, 0712. U.S. Geological Survey database available online at http://nhd.usgs.gov/. Retrieved in March, 2014.

APPENDIX A: INTEGRATED REPORT TABLES

Table 1: Summary of designated use support by waterbody type.

Designated Beneficial Use	Total Size	Size Assessed	Size Fully Supporting	Size Not Supporting	Size Not Attainable	
Rivers and Streams (Miles)						
Full Body Contact (Recreational Use)	63,130	31,683	8,122	23,561	0	
Human Health and Wildlife (Fishable Use)	63,130	8,873	3,418	5,455	0	
Public Water Supply ¹	365	25	0	25	0	
Warm Water Aquatic Life (Aquatic Life Use)	63,130	37,693	25,793	11,900	122	
Lake Michigan Shoreline (Miles)						
Full Body Contact (Recreational Use)	59	59	4	55	0	
Human Health and Wildlife (Fishable Use)	59	59	0	59	0	
Public Water Supply	31	31	31	0	0	
Warm Water Aquatic Life (Aquatic Life Use)	59	59	59	0	0	
	L	ake Michigan (Acr	es)			
Human Health and Wildlife (Fishable Use)	154,176	154,176	0	154,176	0	
<u>.</u>	Lake	s and Reservoirs ((Acres)			
Full Body Contact (Recreational Use)	127,539	37,041	29,035	8,006	0	
Human Health and Wildlife (Fishable Use)	127,539	77,845	27,290	50,555	0	
Public Water Supply	29,541	16,615	230	16,385	0	
Warm Water Aquatic Life (Aquatic Life Use)	127,539	10,379	3,754	6,625	0	

Source: IDEM's assessment database

¹While all waterbodies in Indiana are designated for aquatic life and recreational uses, not all are designated for public water supply. There are a total of 29,541 lake acres and 111 stream miles (including 35 miles of shoreline) designated for drinking water in Indiana.

Table 2: Atlas information.

Description	Value	Units
Indiana population ¹	6,483,802	People
Indiana surface area ²	36,291	Square Miles
Total miles of rivers and streams ³	63,130	Miles
Number of publicly-owned lakes, reservoirs and ponds ⁴	575+	-
Publicly-owned lakes, reservoirs, and ponds ⁴	106,205	Acres
Great Lakes ⁴	154,176	Acres
Great Lakes shoreline ⁵	59	Miles
Fresh water wetlands ⁶	813,000	Acres

¹U.S. Census Bureau, 2010 census ²State Information Center ³2014 Reach Index ⁴U.S. EPA (1993) ⁵Indiana Reach Index ⁶Rolley (1991)

Table 3: 205(j) and 319(h) Investments in SFY 2003-2013. Table does not include an additional \$434,328 from the

American Recovery and Reinvestment Act of 2009, which was awarded through the SRF Program.

205(j)			319(h)			
FFY	Number of Projects	Amount Awarded	FFY	Number of Projects	Amount Awarded	
2003	6	\$507,054	2003*	34	\$4,544,480	
2004	6	\$497,220	2004**	27	\$4,159,332	
2005	3	\$254,430	2005***	21	\$3,747,145	
2006	2	\$251,310	2006	18	\$3,374,538	
2007	2	\$148,915	2007	12	\$3,022,961	
2008	0	0	2008	8	\$2,967,181	
2009	2	\$271,432	2009	9	\$2,759,609	
2010	2	\$293,753	2010	11	\$3,653,209	
2011	4	\$699,775	2011	8	\$2,457,215	
2012	2	\$331,250	2012	8	\$2,221,471	
2013	2	\$337,750	2013	7	\$2,276,973	
2014	3	\$341,000	2014	9	\$2,628,234	
2015	2	\$340,000	2015	9	\$2,317,768	

Table 4: Reductions in sediment, phosphorus, and nitrogen reaching Indiana waters.

FFY(s)	Sediment Reduction (tons/year)	Phosphorus Reduction (lbs/year)	Nitrogen Reduction (lbs/year)
2000-2003	35,870	42,662	85,710
2004	18,561	21,993	44,527
2005	33,415	39,347	79,349
2006	25,831	40,538	99,434
2007	23,279	126,529	125,848
2008	18,119	25,400	65,367
2009	7,965	15,479	15,319
2010	33,420	31,374	66,400
2011	28,880	33,434	70,450
2012	47,616	94,980	141,709
2013	54,507	92,360	170,376
2014	67,403	168,542	168,710
2015	97,212	132,737	228,334

Source: IDEM OWQ nonpoint source project tracking database

^{*} includes 2 in-house projects totaling \$526,122
** includes 2 in-house projects totaling \$248,792
*** includes 1 in-house project totaling \$155,686

Table 5: Water quality improvements in Indiana watersheds reported to U.S. EPA for measures SP-12 and WQ-10.

Stream Name	Watershed Hydrologic Unit Code	Stream Miles Improved	Impairment Removed	Year Removed from 303(d) List
Pigeon	05140202	32	Chlordane	2002
Lower Clifty Creek	051202060107	8.12	E. coli	2010
West Fork Big Walnut	051202030104	34.64	E. coli	2010
East Fork Big Walnut	051202030102	15.76	E. coli	2010
Bull Run	071200011308	25.09	Impaired biotic communities	2012
Metcalf Ditch	041000030504	14.33	Impaired biotic communities	2012
North Prong Stotts Cr	051202011404	1.25	Impaired biotic communities	2012
South Prong Stotts Cr	051202011405	13.23	Impaired biotic communities	2012
Mill Creek	051201011404	13.14	Impaired biotic communities	2012
Jenkins Ditch	051201070308	2.13	Impaired biotic communities	2012
Emma Creek	040500011201	38.2	Ammonia	2014
Devils Backbone Indian Cr	051401040502	21	Impaired biotic communities	2015

Table: 6: Binational phosphorus load reduction targets for Lake Erie under the Great Lakes Water Quality Agreement, Annex 4.

Great Lakes Water Quality Agreement Lake Ecosystem Objectives	Annex 4 Phosphoru	us Reduction Goals
Minimize the extent of hypoxic zones in the Waters of the Great Lakes associated with excessive phosphorus loading, with particular emphasis on Lake Erie	40 percent reduction in total phosphorus entering the Western Basin and Central Basin of Lake Erie – from the United States and from Canada – to achieve 600 metric-ton Central Basin load	
	40 percent reduction spring total and sol the following watersheds where localized	
	Western Basin of Lake Erie	Central Basin of Lake Erie
Maintain algal species consistent with healthy aquatic ecosystems in the nearshore Waters of the Great Lakes	 Thames River (Canada) Maumee River (U.S.) River Raisin (U.S.). Portage River (U.S.) Toussaint Creek (U.S.) Leamington Tributaries (Canada) 	Sandusky River (U.S.)Huron River (U.S.)
Maintain cyanobacteria biomass at levels that do not produce concentrations of toxins that pose a threat to human or ecosystem health in the Waters of the Great Lakes	40 percent reduction in spring total (860 metric tons) and soluble reactive phosphorus (186 metric tons) loads from the Maumee River (U.S.)	N/A

Table 7. SRF investments in SFY 2014 and 2015.

SRF Program	Number of Projects	Loan Amount	Savings Realized
Clean Water	34	\$297,390,310	\$64,582,500
Drinking Water	22	\$39,657,401	\$19,243,179

Source: SRF tracking database

Table 8. A comparison of means for selected nonpoint source pollution-related parameters at two sites on Emma Creek, before (2007–2008) and after (2009–2010) BMP implementation. All parameters expressed as milligrams per liter unles otherwise noted.

Parameter		Site 1 (Tributary of Emma Creek)		Site 13 (Mouth of Emma Creek)		
	2007–2008	2009–2010	2007-2008	2009-2010		
Turbidity (nephelometric turbidity units)	13	8.8	74	56		
Total Suspended Solids	23.4	17.2	107	27		
Nitrate	1.1	1.1	3.1	2.8		
Total Phosphorus	0.497	0.287	2.01	0.57		
Biological Oxygen Demand	1.31	0.72	2.05	1.15		
Ammonia	0.15	0.11	0.11	0.09		
E. coli (colony-forming units per 100 milliliters)	1,147	750	17,109	16,483		

Table 9. Pathogen concentrations in colony-forming units per 100 milliters (cfu/100mL) and dissolved oxygen levels in milligrams per liter (mg/L) in the Devils Backbone segment of Indian Creek, 2000 and 2010. Values in bolded red font indicate exceedances of state water quality criteria.

Pre-project E. coli Data			Pre-projec	t Dissolved Oxyge	n (DO) Data
Sample Date	Site Number	E. coli (cfu/100 mL)	Sample Date	Site Number	DO (mg/L)
7/12/2000	OBS100-0006	243	5/16/2000	OBS100-0001	9.87
7/19/2000	OBS100-0006	708	7/12/2000	OBS100-0006	7.83
7/26/2000	OBS100-0006	40	7/19/2000	OBS100-0006	3.98
8/2/2000	OBS100-0006	20	7/26/2000	OBS100-0006	4
8/9/2000	OBS100-0006	833	8/2/2000	OBS100-0006	2.52
	Geometric Mean:	162.88	8/9/2000	OBS100-0006	3.06
Po	ost-project E. coli D	ata	Post-project Dissolved Oxygen Data		
Sample Date	Site Number	E. coli (cfu/100 mL)	Sample Date	Site Number	DO (mg/L)
5/17/2010	OBS100-0010	35.5	5/17/2010	OBS100-0010	9.16
5/24/2010	OBS100-0010	142.1	6/1/2010	OBS100-0010	8.72
6/1/2010	OBS100-0010	20.9	6/7/2010	OBS100-0010	7.63
6/7/2010	OBS100-0010	12	6/14/2010	OBS100-0010	7.16
6/14/2010	OBS100-0010	16.9	7/28/2010	OBS100-0010	7.46
	Geometric Mean:	29.24			

Table 10: OWQ's primary water quality monitoring objectives and the monitoring approaches needed to meet them.

Key	Monitoring Objective	Probabilistic	Targeted	Priority Rationale
А	Conduct water quality assessments pursuant to CWA Section 305(b) to support the development of Indiana's Integrated Report to U.S. EPA	Х	Х	Required for CWA Section 106 funding to meet CWA goals
В	Development of Indiana's CWA Section 303(d) List of Impaired Waters for Indiana's Integrated Report	Х	Х	Required for CWA Section 106 funding to meet CWA goals
С	Develop Total Maximum Daily Loads to address impairments identified on Indiana's 303(d) list	X	Х	Required for CWA Section 106 funding to meet CWA goals
D	Determine trends and trophic status of Indiana's lakes and reservoirs under CWA Section 314		Х	Required for CWA Section 106 funding to meet CWA goals
Е	Develop water quality criteria, including nutrient criteria for lakes and reservoirs, rivers and streams	X	Х	Required for CWA Section 106 funding to meet CWA goals
F	Support watershed planning and restoration efforts	Х	Х	Required for to CWA Section 319 funding and to meet performance measures in U.S. EPA's Strategic Plan
G	Identify water quality improvements accomplished by watershed restoration efforts funded through CWA programs		Х	Required to meet performance measures in U.S. EPA's Strategic Plan
Н	Support the development of public health advisories related to the use of Indiana's water resources, including fish consumption advisories and recreational use advisories		Х	Supports protection of human health
ı	Determine ambient ground water quality and extent of contaminated areas		Х	Supports protection of human health
J	Support source water protection including both ground water and surface source water supplies		Х	Supports protection of human health
К	Support development of National Pollutant Discharge Elimination System permit limits	Х	Х	Required for CWA Section 106 funding to meet CWA goals
L	Develop environmental indicators, including indices of biological integrity, for use in making water quality assessments	Х		Supports primary monitoring objectives (A-C, E)
М	Responding to citizen complaints about activities that may be impacting private wells		Х	Mandated by State Statute

Modified from IDEM OWQ's Surface Water Monitoring Strategy, 2011-2019.

Table 11: External data sets that met the data quality requirements for the 305(b) and 303(d) assessment and listing processes under the draft External Data Framework.

Source	Type of Assessment
American Water Company	Drinking water use support
City of Elkhart	Aquatic life use support; Fishable use support
City of Indianapolis	Recreational use support; Drinking water use support; Aquatic life use support
City of Muncie	Recreational use support; Drinking water use support; Aquatic life use support
City of South Bend	Recreational use support
City of Valparaiso	Recreational use support; Drinking water use support; Aquatic life use support
Marion County Health Department	Recreational use support; Drinking water use support; Aquatic life use support

Table 12: Summary of water quality assessment methodology for determining designated use support.

	Aquatic Life Use Support -	, ,		
Toxicants	Dissolved metals, pesticides, polynuclear aromatic hydrocarbons (PAHs), free cyanide, ammonia we evaluated on a site-by-site basis and judged according to the magnitude of the exceedance(s) of Indiana's WQS and the number of times the exceedance(s) occurred. For any one pollutant (grab or composite samples), the following assessment criteria are applied to data sets consisting of three or measurements.			
. Gracaine	Fully Supporting	Not Supporting		
	No more than one exceedance of the acute or chronic criteria for aquatic life within a three-year period.	More than one exceedance of the acute or chronic criteria for aquatic life within a three-year period.		
	Dissolved oxygen, pH, sulfates, chlorides were evaluated for the exceedance(s) of Indiana's WQS. For any one pollutant, the following assessment criteria are applied to data sets consisting of three or more measurements.			
Conventional inorganics	Fully Supporting	Not Supporting		
	Criteria are exceeded in <10% of measurements.	Criteria are exceeded in >10% of measurements.		
Nutrients	Nutrient conditions were evaluated on a site by site basis using the benchmarks described below. In most cases, two or more of these conditions must be met on the same date in order to classify a waterbody as impaired. This methodology assumes a minimum of three sampling events: • Total Phosphorus One or more measurements >0.3 mg/L • Nitrogen (measured as NO3 + NO2) – One or more measurements >10.0 mg/L • Dissolved Oxygen (DO) – One or more measurements below the water quality standard of 4.0 mg/l or measurements that are consistently at/close to the standard, in the range of 4.0-5.0 mg/L • pH measurements – One or more measurements above the water quality standard of 9.0 or measurements that are consistently at/close to the standard, in the range of 8.7- 9.0 • Algal Conditions Algae are described as "excessive" based on field observations by IDEM scientists.			

Benthic aquatic	Fully Supporting	Not Supporting	
macroinvertebrate Index of Biotic Integrity (mIBI) Scores (Range of possible scores is 12-60)	mIBI ≥36	mIBI <36	
Fish community (IBI) Scores (Range of possible scores is 0-60)	IBI ≥36	IBI <36	
Qualitative habitat use evaluation (QHEI) (Range of possible scores is 0-100)	The Qualitative Habitat Evaluation Index (QHEI) is not used to determine aquatic life use support. Rather, the QHEI is an index designed to evaluate the lotic habitat quality important to aquatic communities and is used in conjunction with mIBI or IBI data, or both to evaluate the role that habitat plays in waterbodies where impaired biotic communities (IBC) have been identified. QHEI scores are calculated using six metrics: substrate, instream cover, channel morphology, riparian zone, pool/riffle quality, and gradient. A higher QHEI score represents a more diverse habitat for colonization of aquatic organisms. IDEM has determined that a QHEI total score of <51 indicates poor habitat. For streams where the macroinvertebrate community (mIBI or mHab) or fish community (IBI) scores indicate IBC, QHEI scores are evaluated to determine if habitat is the primary stressor on the aquatic communities or if there may be other stressors/pollutants causing the IBC.		
	Aquatic Life Use Support – L	akes and Reservoirs	
Indiana Department of	Fully Supporting	Not Supporting	
Natural Resources surveys of the status of sport fish communities in lakes and information on trout stocking.	Supports cold water fishery, including native Cisco and stocked trout, or both.	Native Cisco population is gone or lake unable to support stocked trout and lake attributes, or both, appear to contribute to warm water fishery condition.	
Temperature and pH		caused an adverse effect on aquatic life and lakes that do not sessed as not supporting of aquatic life use.	
	Fish Consumption Use Support (F	luman Health) – All Waters	
Available fish tissue data for the most recent 12 years of data collection are evaluated. Only waters for which sufficient fish tissue dowere available were assessed for fish consumption All results from sampling locations considered representative of a given assessment unit (lake or reservoir; stream or stream reach) must be below the benchmarks for mercury and PCBs in order to be assessed as fully supporting. For mercury, all waters with a trophic level weighted arithmetic mean result (calculated with all the samples collected during the same sampling event) that exceeds the applicable benchmark are classified as impaired. For PCBs, a waters with a single sample result for a given species exceeding the applicable benchmark are classified as impaired.			
	Fully Supporting	Not Supporting	
Mercury in Fish Tissue	Trophic level weighted arithmetic mean concentration values for all sampling events are <0.3 mg/kg wet weight	Trophic level weighted arithmetic mean concentration values for one or more sampling events are >0.3 mg/kg wet weight	
	Fully Supporting	Not Supporting	
PCBs in Fish Tissue	Actual concentration values for all samples are <0.02 mg/kg wet weight	Actual concentration values for one/more samples are >0.02 mg/kg wet weight	

Recreational Use Support (Human Health) - All Waters

IDEM has two different methods for determining recreational use support depending on the type of data set being used in making the assessment. For data sets consisting of five equally spaced samples over a 30-day period, IDEM applies two tests, both of which are based on the U.S. EPA's Ambient Water Quality Criteria for Bacteria - 1986 (U.S. EPA, 1986), which provides the foundation for Indiana's WQS for recreational use. For data sets with 10 or more grab samples but without the five samples equally spaced over the 30 days required to calculate a geometric mean, the 10% rule is applied. When both types of data sets are available, the assessment decision is based on the data set consisting of five samples equally spaced over a 30-day period.

Bacteria (E. coli): at least	Fully Supporting	Not Supporting
five equally spaced samples over 30 days. (cfu = colony forming units)	Geometric mean does not exceed 125 cfu/100mL	Geometric mean exceeds 125 cfu/100mL.
Bacteria (E. <i>coli</i>): grab samples (cfu = colony forming units)	Not more than 10% of measurements are >576 cfu/100mL* (for waters infrequently used for full body contact) or 235 cfu/100mL (for bathing beaches). And Not more than one sample is >2,400 cfu/100mL.	More than 10% of samples are >576 cfu/100mL* or more than one sample is >2,400 cfu/100mL.

^{*}The value of 576 cfu/100mL comes from U.S. EPA's Ambient Water Quality Criteria for Bacteria - 1986 (U.S. EPA, 1986) and represents the single sample maximum applicable to waters infrequently used for full body recreation. For data collected from bathing beaches, the single day maximum value of 235 cfu/100mL is applied.

Drinking Water Use Support – Rivers and Streams

River and stream segments are designated for drinking water uses if a community water supply has a drinking water intake somewhere along the segment. When IDEM has data for a segment with a drinking water intake, those data are compared to the applicable ambient water quality criteria in Indiana's WQS to determine if the drinking water use is met. The appropriate water quality criteria are applied for specific substances identified in the WQS. Information regarding non-naturally occurring taste and odor producing substances not specifically identified in the WQS are reviewed within the context of a water treatment facility's ability to meet Indiana's drinking WQS using conventional treatment.

difficility was using conventional treatment.				
	Dissolved metals, pesticides, PCBs, free cyanide were evaluated on a site by site basis and judged according to magnitude of the exceedance(s) of Indiana's WQS for point of water intake and the number of times exceedance(s) occurred. For any one pollutant (grab or composite samples), the following assessment criteria are applied.			
Toxicants	Fully Supporting	Not Supporting		
	Not more than one exceedance of the acute or chronic criteria** for human health within a three year period.	More than one exceedance of the acute or chronic criteria** for human health within a three year period.		
	Total dissolved solids, specific conductance, sulfate, chloride, nitrite-N and nitrogen (mea NO ₂) were evaluated for the exceedance(s) of Indiana's WQS for point of water intake at times the exceedance(s) occurred. For any single pollutant (grab or composite samples), assessment criteria are applied to data sets consisting of three or more measurements.			
Conventional inorganics	Fully Supporting	Not Supporting		
	Lacute or chronic criteria for human health	More than one exceedance of the acute or chronic criteria for human health within a three year period.		

^{**}For Indiana waters within the Great Lakes Basin, acute aquatic criteria refer to the "criterion maximum concentration (CMC) identified in 327 IAC 2-1.5, and the chronic aquatic criteria refers to the criterion continuous concentration (CCC) also described therein. For downstate waters (those located outside of the Great Lakes Basin, the acute aquatic criteria refer to the "AAC" values shown in 327 IAC 2-1 and the chronic aquatic criteria are shown as the "CAC" values.

	Recreational Use Support (Aesthet	ics) – Lakes and Reservoirs	
	Fully Supporting	Not Supporting	
		Less than 10% of all TP values are >54 ug/L but their associated Chlorophyll <i>a</i> values are >20 ug/L, and the TSI score for the lake indicates eutrophic (32-46) or hypereutrophic (>47) conditions	
Natural Lakes	Not more than 10% of all TP values >54	Or	
	ug/L and their associated Chlorophyll a values are <20 ug/L	More than 10% of all TP values are >54 ug/L with associated Chlorophyll <i>a</i> values <4 ug/L, but the TSI score for the lake indicates eutrophic (32-46) or hypereutrophic (>47) conditions	
		Or	
		More than 10% of all TP values are >54 ug/L with associated Chlorophyll a values >4 ug/L	
	Fully Supporting	Not Supporting	
		Less than 10% of all TP values are >51 ug/L but their associated Chlorophyll <i>a</i> values are >25 ug/L and the TSI score for the lake indicates eutrophic (32-46) or hypereutrophic (>47) conditions	
Reservoirs	Not more than 10% of all TP values >51 ug/L and their associated Chlorophyll a values are <25 ug/L	Or	
INESERVOIIS		More than 10% of all TP values are >51 ug/L with associated Chlorophyll <i>a</i> values <2ug/L, but the TSI score for the lake indicates eutrophic (32-46) or hypereutrophic (>47) conditions	
		Or	
		More than 10% of all TP values are >51 ug/L with associated Chlorophyll a values >2 ug/L	
	Drinking Water Use Support -	Lakes and Reservoirs	
	Fully Supporting	Not Supporting	
Taste and odor producing substances	Taste and odor substances not present in quantities sufficient to interfere with production of drinking water by conventional treatment	Taste and odor substances present in quantities requiring additional treatment by the public water supply to prevent taste and odor problems	
Information on the application of pesticides to surface drinking water reservoirs	Reservoirs or lakes that serve as source water for public water supplies that received pesticide (algaecide) application permits for algae were classified as not supporting because additional treatment by the public water supply was required to prevent taste and odor problems.		
Other Assessments – Lakes and Reservoirs			
Indiana Trophic State Index (TSI)	Nutrients, ammonia, dissolved oxygen, light transmission and light penetration in the water column turbidity, and algae growth were used to determine TSI scores. Trophic scores were used to classify lakes according to their trophic state. Lake trends were also assessed for lakes with two or more trophic scores if at least one of the scores was less than five years old. Trophic scores and lake trends are not used to determine use support status. These assessments are conducted to fulfill Clean Water Act Section 314 reporting requirements for publicly owned lakes and reservoirs.		

Source: IDEM OWQ 2016 Consolidated Assessment and Listing Methodology

Table 13: Individual use support summary for Indiana streams.

Designated Beneficial Uses						
Designated Beneficial Use	Total Size (Miles)	Size Assessed (Miles)	Percent Assessed	Size Fully Supporting (Miles)	Size Not Supporting (Miles)	Size Not Attainable* (Miles)
Full Body Contact (Recreational Use)	63,130	31,683	50%	8,122	23,561	0
Human Health and Wildlife (Fishable Use)	63,130	8,873	14%	3,418	5,455	0
Public Water Supply	365	25	7%	0	25	0
Warm Water Aquatic Life (Aquatic Life Use)	63,130	37,693	60%	25,793	11,900	122

^{*&}quot;Size Not Attainable" refers to limited use waters as designated in Indiana's Water Quality Standards. See 327 IAC 2-1-11 and 2-1.5-8. Source: IDEM 305(b) assessment database

Table 14: Summary of national and state causes impairing Indiana streams.

Causes of Impairment	Total Size (miles)				
Pathogens					
Escherichia coli	23,460				
Oxygen Depletion					
Oxygen, Dissolved	2,744				
Flow Alterations					
Low flow alterations	91				
Habitat alterations (Including Wetlands)					
Physical substrate habitat alterations	195				
Thermal Impacts					
Temperature, water	105				
Nutrients (Macronutrients/Growth Factors)					
Nutrient/Eutrophication Biological Indicators	2,868				
Organic Enrichment (Sewage) Biological Indicators	91				
Toxic Inorganics					
Ammonia (Un-ionized)	135				
Chloride	183				
Cyanide (as free cyanide)	183				
Sulfates	439				
Toxic Organics					
Dioxin (including 2,3,7,8-TCDD)	364				
Hexachlorocyclohexane (mixture)	52				
Polycyclic Aromatic Hydrocarbons (PAHs) (Aquatic Ecosystems)	20				
PCB (Fish Tissue)	4,913				
PCB (Water)	364				

Causes of Impairment	Total Size (miles)				
Metals					
Mercury (Fish Tissue)	760				
Mercury (Water)	343				
Pesticides					
Atrazine	7				
pH/Acidity/Caustic Comditions					
рН	321				
Sedimentation					
Sedimentation/Siltation	292				
Oil and Grease					
Oil and Grease	22				
Algae					
Chlorophyll-a	111				
Biological Integrity (Bioassessme	ents)				
Impaired Biotic Communities	8,290				

Table 15: Summary of national and state sources impairing Indiana streams.

Sources of Impairment	Total Size (miles)					
Agriculture – Animal Feeding/Handling Operations (Nonpoint Source – Not Regulated)						
Animal Feeding Operations (NPS)	9,746					
Managed Pasture Grazing	36					
Permitted Runoff from Confined Animal Feeding Operations (CAFOs)	1,942					
Agriculture	2,049					
Livestock (Grazing or Feeding Operations)	6,207					
Unrestricted Cattle Access	751					
Agriculture – Crop Production						
Crop Production with Subsurface Drainage	2,702					
Crop Production (Crop Land or Dry Land)	247					
Construction						
Site Clearance (Land Development or Redevelopment)	49					
Ground Water Loadings						
Contaminated Ground Water	13					
Habitat Alterations (Not Directly Related to Hydromodification)						
Impacts from Hydrostructure Flow Regulation/modification	511					
Loss of Riparian Habitat	1,368					
Streambank Modifications/destabilization	488					
Upstream Impoundments (e.g., PI-566 NRCS Structures)	15					

Sources of Impairment	Total Size (miles)					
Hydromodification						
Channelization	233					
Dam Construction (Other than Upstream Flood Control Projects)	21					
Industrial Permitted Discharge						
Industrial Point Source Discharge	342					
RCRA Hazardous Waste Sites	3					
Wet Weather Discharges (Point Source and Combination of Stormwater, SSO or CSO)	33					
Land Application Waste Sites						
Illegal Dumps or Other Inappropriate Waste Disposal	651					
On-site Treatment Systems (Septic Systems and Similar Decentralized Systems)	1,228					
Legacy/Historical Pollutants						
Acid Mine Drainage	406					
Contaminated Sediments	301					
Historic Bottom Deposits (Not Sediment)	65					
Impacts from Abandoned Mine Lands (Inactive)	18					
Municipal Permitted Discharges (Direct and Indir	rect)					
Combined Sewer Overflows	1,570					
Municipal Point Source Discharges	3,139					
Package Plant or Other Permitted Small Flows Discharges	2,858					
Sanitary Sewer Overflows (Collection System Failures)	20					
Stormwater Permitted Discharges (Direct and Indirect)						
Unspecified Urban Stormwater	1,053					
Natural Sources						
Waterfowl	3,836					
Wildlife Other than Waterfowl	3,815					
Upstream/Downstream Source	391					
Natural Sources	1,335					
Resource Extraction						
Dredge Mining	43					
Reclamation of Inactive Mining	195					
Spills and Unpermitted Discharges	Spills and Unpermitted Discharges					
Sewage Discharges in Unsewered Areas	6,976					

Sources of Impairment	Total Size (miles)				
Urban-related Runoff/Stormwater (Other than Regulated Discharges)					
Golf Courses	60				
Highways, Roads, Bridges, Infrastructure (New Construction)	14				
Post-development Erosion and Sedimentation	19				
Wastes from Pets	190				
Impervious Surface/Parking Lot Runoff	524				
Urban Runoff/Storm Sewers	205				
Other Sources					
Source Unknown	9,899				
Non-Point Source	16,040				

Table 16: Individual use support summary for Indiana's Great Lakes shoreline.

Designated Beneficial Uses						
Designated Beneficial Use	Total Size (Miles)	Size Assessed (Miles)	Percent Assessed	Size Fully Supporting (Miles)	Size Not Supporting (Miles)	Size Not Attainable (Miles)
Full Body Contact (Recreational Use)	59	59	100%	4	55	0
Human Health and Wildlife (Fishable Use)	59	59	100%	0	59	0
Public Water Supply	31	31	100%	31	0	0
Warm Water Aquatic Life (Aquatic Life Use)	59	59	100%	59	0	0

Source: IDEM 305(b) assessment database

Table 17: Summary of national and state causes impairing Indiana's Great Lakes shoreline.

Causes of Impairment	Total Size (Miles)				
Pathogens					
Escherichia coli	55				
Toxic Organics					
PCB (Fish Tissue)	59				
Metals					
Mercury (Fish Tissue)	59				

Table 18: Summary of National and State Sources Impairing Great Lakes Shoreline.

Sources of Impairment	Total Size (Miles)				
Land Application Waste Sites					
On-site Treatment Systems (Septic Systems and Similar Decentralized Systems)	19				
Municipal Permitted Discharges (Direct and Indirect)					
Illicit Connections/Hook-ups to Storm Sewers	19				
Other Sources					
Source Unknown	59				
Non-Point Source	5				

Table 19: Individual use support summary for Lake Michigan.

Designated Beneficial Uses						
Designated Beneficial Use	Total Size (Acres)	Size Assessed (Acres)	Percent Assessed	Size Fully Supporting (Acres)	Size Not Supporting (Acres)	Size Not Attainable (Acres)
Aquatic life use	-	-	-	-	-	-
Fishable uses	154,176	154,176	100%	0	154,176	0
Drinking water supply	-	-	-	-	-	-
Recreational use (human health)	-	-	-	-	-	-

Source: IDEM 305(b) assessment database

Table 20: Summary of national and state causes impairing Lake Michigan.

Causes of Impairment	Total Size (Acres)			
Bioaccumulative Chemicals of Concern				
PCBs (Fish Tissue)	154,176			
Mercury (Fish Tissue)	154,176			

Source: IDEM 305(b) assessment database

Table 21: Summary of national and state sources impairing Lake Michigan.

Sources of Impairment	Total Size (Acres)
Source Unknown (Applied to Fish Tissue Impairments)	154,176

Table 22: Individual use support summary for Indiana lakes.

Designated Beneficial Uses											
Designated Beneficial Use	Total Size (Acres)	Size Assessed (Acres)	Percent Assessed	Size Fully Supporting (Acres)	Size Not Supporting (Acres)	Size Not Attainable (Acres)					
Full Body Contact (Recreational Use)	127,539	37,041	29%	29,035	8,006	0					
Human Health and Wildlife (Fishable Use)	127,539	77,845	61%	27,290	50,555	0					
Public Water Supply Supply	29,541	16,615	56%	230	16,385	0					
Warm Water Aquatic Life (Aquatic Life Use)	127,539	10,379	8%	3,754	6,625	0					

Table 23: Summary of national and state causes impairing lakes and reservoirs.

Causes of Impairment	Total Size (Acres)									
Pathogens										
Escherichia coli	983									
Thermal Impacts										
Temperature, water	1,556									
Nutrients (Macronutrients/Growth Factor	ors)									
Phosphorus (Total)	7,023									
Toxic Organics										
PCB (Fish Tissue)	38,290									
Metals										
Mercury (Fish Tissue)	14,736									
Mineralization										
Taste and Odor	16,385									
pH/Acidity/Caustic Conditions										
рН	105									
Algae										
Chlorophyll-a	16,385									
Other Causes										
Cause Unknown	6,520									

Table 24: Summary of national and state sources impairing lakes and reservoirs.

Sources of Impairment	Total Size (Acres)									
Agriculture – Animal Feeding Operations (Nonpoint Source – Not Regulated)										
Agriculture	30									
Industrial Permitted Discharges										
Industrial Point Source Discharge	1,556									
Legacy/Historical Pollutants										
Acid Mine Drainage	105									
Municipal Permitted Discharges (Direct and	I Indirect)									
Combined Sewer Overflows	30									
Urban-related Runoff/Stormwater (Other than Regu	lated Discharges)									
Impervious Surface/Parking Lot Runoff	30									
Other Sources										
Source Unknown	52,202									
Nonpoint Source	7,054									

Table 25: Lake classification scheme for Indiana.

	Trophic State	Indian Trophic State Index (ITSI) Score					
tion	Oligotrophic	Less than 15 points on the Indiana TSI scale					
ncreasing eutrophication	Mesotrophic	16-31 TSI points					
asing eu	Eutrophic	32-46 TSI points					
Increa	Hypereutrophic	Greater than 47 TSI points					
•	Dystrophic	Lakes with little plant growth despite the presence of nutrients; usually due to high hum conditions					

Table 26: Trophic status of lakes assessed 2005-2013.

Trophic Status	Number of Lakes	Total Size (Acres)
Oligotrophic	77	13,629
Mesotrophic	186	64,681
Eutrophic	100	16,378
Hypereutrophic	36	3,058
Dystrophic	0	0
Unknown	5	193

Table 27: Trends in the trophic status of lakes assessed 2005-2013.

Trend	Number of Lakes	Total Size (Acres)			
Improving	6	3,489			
Stable	13	6,840			
Fluctuating	35	12,672			
Degrading	3	469			

Source: IDEM 305(b) assessment database

Table 28: Calls, spills and fish kills reported from 1998 to 2016.

Year	Calls	Spills	Fish Kills
1998	2,649	1,393	28
1999	2,507	1,246	41
2000	2,930	1,491	43
2001	3,093	1,591	51
2002	3,043	1,666	55
2003	3,026	1,551	30
2004	2,829	1,406	37
2005	3,319	1,271	40
2006	3,319	1,368	31
2007	2,852	1,354	36
2008	3,250	1,588	39
2009	2,889	1,226	39
2010	2,411	1,035	47
2011	2,160	934	10
2012	2,163	665	11
2013	2,162	653	38
2014	2026	788	9
2015	1931	1755	11
2016	206	170	

Source: IDEM TEMPO database

Table 29: Major sources of ground water contamination.

Contaminant Source	Highest Priority	Risk Factors*	Type of Contaminant**
Agric	cultural Activities		
Agricultural chemical facilities		A,C,H,I	5
Commercial fertilizer applications	Х	A, C, D, E	5
Confined animal feeding operations	Х	A, D, E	5, 9
Farmstead agricultural mixing and loading procedures			
Irrigation practices		A,C,H,I	1,2,5,8,9
Animal manure applications	Х	A,C,H,I	5, 9
Pesticide applications		A,C,H,I	1,2
Storage ar	nd Treatment Activi	ties	
Land application		A,C,H,I	5,9
Domestic and industrial residual applications		A,C,H,I	5,9
Material stockpiles		A,C,H,I	5,9
Storage tanks (above ground)		A,C,H,I	
Storage tanks (underground)	Х	A, B, C, D, E, F	2, 3, 4
Surface impoundments			
Waste piles		A,C,H,I	5,9
Dis	posal Activities		
Deep injection wells			
Landfills (constructed prior to 1989)	X	A, B, C, D, E, F	1, 2, 3, 4, 5, 6, 7, 8, 9
Permitted landfills (constructed 1989- present)			
Septic systems	Х	A, C, D, E, F, G	1, 2, 3, 4, 5, 7, 9
Shallow (Class V) injection wells	X	A, B, C, D, E, I	1, 2, 3, 4, 5, 7, 9
	Other		
Hazardous waste generators		Α	
Hazardous waste sites		Α	
Industrial facilities	X	A, B, C, D, E, F	1, 2, 3, 4, 5, 7, 8, 9
Liquid transport pipelines (including sewer)		Α	8
Materials spills (including during transport)	X	A, B, C, D, E, F	1, 2, 3, 4, 5, 7, 8, 9
Material transfer operations		Α	
Small-scale manufacturing and repair shops		A, I	8
Mining and mine drainage		Α	7,8
Salt storage (state and nonstate facilities) and road salting	Х	A, C, D, E, F	6
Urban runoff		A, C, H, I	1, 2, 4, 5, 7, 8, 9

Source: U.S. EPA 2006a; 2007

^{*}Factors considered in selecting the contaminant source: (A) human health and/or environmental risk (toxicity); (B) size of the population at risk; (C) location of source relative to drinking water source; (D) number and/or size of contaminant sources; (E) hydrogeologic sensitivity; (F) documented state findings, other findings; (G) high to very high priority in localized areas, but not over majority of Indiana; (H) geographic distribution/occurrence; and, (I) lack of information.

^{**}Classes of contaminants associated with contamination source: (1) Inorganic pesticides; (2) Organic pesticides; (3) Halogenated solvents; (4) Petroleum compounds; (5) Nitrate; (6) Salinity/brine; (7) Metals; (8) Radionuclides; and, (9) Bacteria, protozoa and viruses.

Table 30: Ground water protection programs and activities currently established or under development in Indiana.

Status	State Agency/Organization
Fully established	IDEM-OLQ ¹
Under development	IDEM-OWQ
Fully established	IDEM-OWQ, IDNR, IGS ² , OISC ³
Under development	IDNR, IDEM-OWQ
Fully established	IGS, IDEM-OWQ, IDNR
Fully established	OISC
Under development	IDEM-OWQ
Fully established	IDEM-OWQ
Fully established	IDEM-OWQ
Under development	IDEM-OWQ
Under development	OISC*, IDEM-OWQ
Fully established	IDEM, IDNR, OISC, ISDH
Fully established	IDEM-OWQ
Fully established	IDEM-OWQ
Fully established	IDEM-OLQ
Under development	IDEM-OWQ
Fully established	IDNR
Pending	OISC*, IDEM-OWQ, IDNR, IGS
Fully established	IDEM-OPPTA ⁴
Fully established	IDNR
Fully established	IDEM-OLQ
Fully established	IGS, IDEM-OWQ
Fully established	IDEM-OWQ
Fully established	IDEM-OLQ
Fully established	IDEM-OLQ
Fully established	ISDH
Fully established	IDEM-OLQ
Fully established	IDEM-OLQ
Fully established	IDEM-OLQ
Fully established for Class II wells	IDNR
	IDND
Fully established	IDNR
Fully established Fully established	IDEM-OWQ
	Fully established Under development Fully established Under development Fully established Fully established Under development Fully established Fully established Under development Under development Fully established

^{*}Indicates lead agency involved in enforcement or implementation.

[&]quot;Pending" is used to describe those programs that have a written draft policy; "under development" is used to describe those programs still in the planning stage.

OLQ, Office of Land Quality; ²IGS, Indiana Geological Survey; ³OISC, Office of the Indiana State Chemist; ⁴OPPTA, Office of Pollution Prevention and Technical Assistance (IDEM).

Table 31: Indiana Ground Water Monitoring Network analytical results, 2012.

Analyte Measured as Milligrams per Liter (mg/L) or Micrograms per Liter (ug/L)	Number of Samples (n)	n Below Detection Limit (BDL)		DL	Median	Mean	Min	Max	Standard Deviation	EPA Maximum Contaminant Level (MCL)	EPA Secondary Maximum Contaminant Level (SMCL) or Recommendation (REC)	n > MCL or SMCL	% > MCL or SMCL
	•				•	Alkalinity	and Anior	ns/Cation	5			·	
Alkalinity (mg/L)	326	0	0.00	1	273	267.30	21.6	767	82.75				
Calcium (mg/L)	326	8	2.50	0.1	80	79.68	0.1	300	39.55				
Chloride (mg/L)	326	37	11.30	2	12	23.63	2	400	39.75				
Magnesium (mg/L)	326	12	3.70	0.1	28	28.94	0.1	200	19.37				
Potassium (mg/L)	326	4	1.20	0.2	1.4	2.06	0.2	40	3.01				
Sodium (mg/L)	326	0	0.00	0.1	11	35.62	1.3	660	66.90		200 mg/L (rec)	11	3.37
Sulfate (mg/L)	326	46	14.10	5	34	69.46	5	1500	159.28		250 mg/L	15	4.60
						Metal	s and Min	erals					
Arsenic (ug/L)	326	211	64.70	2	2	4.18	2	69	6.79	10 ug/L		23	7.06
Barium (ug/L)	326	14	4.30	2	82.5	129.25	2	1100	148.30	2000 ug/L		0	0.00
Boron (ug/L)	326	3	0.90	5	28	102.24	5	1400	193.09				
Bromide (mg/L)	326	20	6.10	10	27	65.98	10	4000	257.81				
Chromium (ug/L)	326	324	99.40	2	2	2.02	2	6.2	0.26	100 ug/L		0	0.00
Copper (ug/L)	326	147	45.10	1	1.3	4.11	1	97	8.65	1300 ug/L		0	0.00
Iron (mg/L)	326	104	31.90	0.02	0.49	0.91	0.02	7.2	1.15		0.3 mg/L	180	55.21
Lead (ug/L)	326	323	99.10	1	1	1.05	1	10	0.59	15 ug/L		0	0.00
Nickel (ug/L)	326	91	27.90	1	1.6	2.07	1	19	1.71		100 ug/L (rec)	0	0.00
Silicon (mg/L)	326	0	0.00	0.1	14	14.69	6.7	36	4.36				
Strontium (mg/L)	326	10	3.10	2	0.18	1.68	0.002	37	4.20		4 mg/L (rec)	35	10.74
Zinc (ug/L)	326	106	32.50	5	11	32.67	5	600	71.03		5000 ug/L	0	0.00

Analyte Measured as Milligrams per Liter (mg/L) or Micrograms per Liter (ug/L)	Number of Samples (n)	n Below Detection Limit (BDL)	% BDL	DL	Median	Mean	Min	Max	Standard Deviation	EPA Maximum Contaminant Level (MCL)	EPA Secondary Maximum Contaminant Level (SMCL) or Recommendation (REC)	n > MCL or SMCL	% > MCL or SMCL
Nitrogen, Nitrate-Nitrite													
Nitrogen, Nitrate- Nitrite (mg/L)	326	167	51.20	0.1	0.1	2.02	0.01	27	4.30	10 mg/L		17	5.21
Pesticides and Breakdown Products													
Acetochlor ESA (ug/L)	50	46	92.00	0.1	0.1	0.21	0.1	3.8	0.57				
Acetochlor OA (ug/L)	51	48	94.10	0.1	0.1	0.13	0.1	1.6	0.21				
Alachlor ESA (ug/L)	43	40	93.00	0.1	0.1	0.14	0.1	1.2	0.19				
Atrazine (ug/L)	325	324	99.70	0.1	0.1	0.10	0.1	0.3	0.01	3 ug/L		0	0.00
Metolochlor ESA (ug/L)	46	39	84.80	0.1	0.1	0.21	0.1	2	0.34				
Metolochlor OA (ug/L)	47	44	93.60	0.1	0.1	0.12	0.1	0.6	0.08				
						Volatile O	rganic Co	mpounds					
Benzo(a)pyrene (ug/L)	326	325	99.70	0.02	0.02	0.02	0.02	0.03	0.0005	0.2 ug/L		0	0.00
Methyl-t-butyl ether (MTBE) (ug/L)	325	324	99.70	0.5	0.5	0.51	0.5	3.8	0.18		20 ug/L	0	0.00
Tetrachloroethylene (ug/L)	325	324	99.70	0.5	0.5	0.51	0.5	4.7	0.23	5 ug/L		0	0.00
Toluene (ug/L)	325	324	99.70	0.6	0.5	0.50	0.5	0.6	0.01	1000 ug/L		0	0.00

^{***}Disinfection Byproducts and plasticizers have been omitted from this list until further analysis and sampling can be conducted to determine the source

Table 32: Summary statistics calculated from nitrogen concentrations measured as milligrams per liter (mg/L) nitrate-nitrite for Indiana's generalized hydrogeologic settings.

Hydrogeologic Setting	Number of Samples (n)	n Above Detection Limit (ADL)	% ADL	n Above Maximum Contaminant Level (MCL)	% Above MCL	Median	Mean	Min	Max	Standard Deviation
Ablation Sequence	5	0	0	0	0	0.005	0.005	0.005	0.01	0.00
Alluvial Valley	5	2	40	0	0	0.005	0.473	0.005	1.60	0.71
Dissected Bedrock	4	2	50	0	0	0.068	0.070	0.005	0.14	80.0
Dissected Bedrock Thin Till	17	11	65	1	6	0.170	1.736	0.005	13.00	3.28
Fan Head Complex	5	1	20	0	0	0.005	0.080	0.005	0.38	0.17
Ice Contact Deposits	2	1	50	1	50	7.003	7.003	0.005	14.00	9.90
Karst Plain and Escarpment	9	7	78	0	0	0.530	2.235	0.005	7.90	2.92
Lake Deposits	5	3	60	0	0	0.051	1.610	0.005	7.70	3.41
Meltwater Channel	1	0	0	0	0	0.005	0.005	0.005	0.01	
Outwash Complex	6	2	33	0	0	0.005	0.127	0.005	0.45	0.20
Outwash Plain	22	8	36	2	9	0.005	2.627	0.005	22.00	5.47
Sand Plains and Loess Sands	30	17	57	1	3	0.012	1.638	0.005	16.00	3.54
Sluiceway or Discrete Channel	34	15	44	2	6	0.005	1.802	0.005	15.00	3.69
Till Capped Fan	9	4	44	0	0	0.005	0.467	0.005	4.00	1.33
Till Cored Moraine	44	9	20	0	0	0.005	0.088	0.005	2.80	0.42
Till Plain	151	40	26	0	0	0.005	0.180	0.005	6.40	0.79
Trough System	4	1	25	0	0	0.005	0.379	0.005	1.50	0.75
Tunnel Valley	10	3	30	0	0	0.005	0.532	0.005	4.30	1.35
Unconfined Outwash Fan	16	6	38	0	0	0.005	0.344	0.005	1.90	0.71
Wabash River Valley	11	7	64	2	18	1.100	5.023	0.005	17.00	6.57

Table 33 Average nitrogen concentrations measured as milligrams per liter (mg/L) nitrate-nitrite for each hydrogeologic setting calculated for different well type and depth, aquifer conditions and aquifer sensitivity.

Hydrogeologic Setting	Well Type		Well Depth				Aquifer C	onditions	Aquifer Conditions					
	Bedrock	Unconsolidated	0-50	50-100	100-150	>150	Oxidizing	Oxidizing	High	Moderate	Low	Variable	Low , High	
Ablation Sequence	ND	ND	ND	ND	ND		ND	ND	ND		ŀ		1	
Alluvial Valley	0.473			0.803		0.253	1.175	1.175	0.473					
Dissected Bedrock	0.092	0.070			0.130	0.050	0.092	0.092	0.070		1		-	
Dissected Bedrock Thin Till	0.447	3.576	4.972	0.045	1.104	0.279	3.130	3.130	0.869	0.038	4.410		0.280	
Fan Head Complex	0.193	ND		0.130	ND		ND	ND	0.380	ND		ND		
Ice Contact Deposits		7.003		14.000	ND				ND	14.000				
Karst Plain and Escarpment	2.472	0.340		6.000	1.762	1.770	2.152	2.152	2.235					
Lake Deposits	ND	2.012	ND	7.700	0.115		0.115	0.115	ND	ND	2.680		1	
Outwash Complex	0.370	ND		ND	0.148	0.450	0.370	0.370	0.127		ı		1	
Outwash Plain	ND	2.752	4.038	1.332	ND	ND	9.140	9.140	2.627		1		-	
Sand Plains and Loess Sands	3.041	0.825	0.829	1.760	2.683	1.965	3.473	3.473	0.485	2.923	6.800			
Sluiceway or Discrete Channel	0.017	2.184	3.869	1.594	0.610	0.038	4.699	4.699	1.856	ND				
Till Capped Fan		0.467		0.008	1.040		1.385	1.385	ND	ND	0.078	0.807		
Till Cored Moraine	0.050	0.096	1.403	0.036	0.030	0.006	0.135	0.135	ND	0.034	0.119	ND		
Till Plain	0.139	0.203	0.595	0.177	0.148	0.085	0.975	0.975	0.219	0.047	0.244	ND		
Trough System		0.379	ND	0.503			1.500	1.500	0.379					
Tunnel Valley	1.735	0.016	0.303	0.873	0.021		1.735	1.735	ND		-	0.663		
Unconfined Outwash Fan		0.344	0.006	0.345	0.624	0.011	0.855	0.855	0.240	1.900	1		-1	
Wabash River Valley	0.007	6.904	8.515	3.376	6.179	ND	6.368	6.368	5.525			ND		

Note: ND = not detected. Detailed averages were not compiled for the Meltwater Channel Setting, which consisted of only one sample.

Table 34: Summary statistics calculated from arsenic concentrations in micrograms per liter (ug/L) for Indiana's generalized hydrogeologic settings.

Hydrogeologic Setting	Number of Samples (n)	n Above Detection Limit (ADL)	% ADL	n Above Maximum Contaminant Level (MCL)	% Above MCL	Median (ug/L)	Mean (ug/L)	Minimum (ug/L)	Maximum (ug/L)	Standard Deviation (ug/L)
Ablation Sequence	5	3	60	1	20	2.5	5.3	1.0	16.0	6.32
Alluvial Valley	5	1	20	1	20	1.0	6.6	1.0	29.0	12.52
Dissected Bedrock	4	1	25	0	0	1.0	1.8	1.0	4.2	1.60
Dissected Bedrock Thin Till	17	3	18	0	0	1.0	1.3	1.0	3.8	0.74
Fan Head Complex	5	1	20	0	0	1.0	1.4	1.0	3.2	0.98
Ice Contact Deposits	2	1	50	1	50	6.5	6.5	1.0	12.0	7.78
Karst Plain and Escarpment	9	0	0	0	0	1.0	1.0	1.0	1.0	0.00
Lake Deposits	5	2	40	1	20	1.0	5.9	1.0	21.0	8.66
Meltwater Channel	1	1	100	0	0	6.1	6.1	6.1	6.1	
Outwash Complex	6	2	33	0	0	1.0	2.4	1.0	8.0	2.80
Outwash Plain	22	7	32	2	9	1.0	3.1	1.0	19.0	4.51
Sand Plains and Loess Sands	30	7	23	3	10	1.0	4.4	1.0	63.0	11.61
Sluiceway or Discrete Channel	34	13	38	3	9	1.0	5.9	1.0	68.0	13.99
Till Capped Fan	9	3	33	1	11	1.0	4.7	1.0	28.0	8.90
Till Cored Moraine	44	20	45	2	5	1.0	3.2	1.0	16.0	3.44
Till Plain	151	67	44	25	17	1.0	5.2	1.0	65.0	7.81
Trough System	4	1	25	0	0	1.0	1.4	1.0	2.7	0.85
Tunnel Valley	10	4	40	1	10	1.0	4.1	1.0	21.0	6.41
Unconfined Outwash Fan	16	8	50	1	6	1.8	4.5	1.0	17.0	4.64
Wabash River Valley	11	2	18	1	9	1.0	3.6	1.0	27.0	7.80

Table 35: Average arsenic concentrations in micrograms per liter (ug/L) for each hydrogeologic setting calculated for different well type and depth, aquifer conditions and aquifer sensitivity.

Hydrogeologic Setting	V	Vell Type	Aquifer Conditions		Hydrogeologic Sensitivity						Well Depth			
	Bedrock	Unconsolidated	Oxidizing	Reducing	High	Moderate	Low	Variable	Low , High	0-50	50- 100	100- 150	>150	
Ablation Sequence	16.00	2.65	6.10	5.13	2.50					1.00	3.55	9.25		
Alluvial Valley	6.60		ND	10.33	ND						ND		10.33	
Dissected Bedrock	2.07	ND	ND	4.20	1.80							ND	2.07	
Dissected Bedrock Thin Till	1.11	1.56	1.12	1.49	ND	1.78	ND		ND	1.22	1.78	ND	1.00	
Fan Head Complex	ND	1.73	ND	1.55	ND	ND		2.10			1.73	ND		
Ice Contact Deposits		6.50		6.50	12.00	ND					ND	12.00		
Karst Plain and Escarpment	ND	ND	ND	ND	ND						ND	ND	ND	
Lake Deposits	ND	7.18	9.23	ND	21.00	1.00	2.57			ND	ND	9.23		
Outwash Complex	ND	3.15	ND	3.15	2.43						3.87	ND	ND	
Outwash Plain	ND	3.23	ND	3.75	3.13					1.55	4.73	8.05	ND	
Sand Plains and Loess Sands	ND	6.29	1.74	5.86	6.29	ND	ND			3.06	2.98	11.33	ND	
Sluiceway or Discrete Channel	2.10	6.67	ND	8.87	5.85	6.40				1.61	9.68	2.26	2.65	
Till Capped Fan		4.74	1.43	6.40	ND	ND	15.15	2.08			2.08	8.08		
Till Cored Moraine	2.01	3.49	1.58	3.43	2.10	3.25	3.25	3.15		3.15	2.66	3.11	4.10	
Till Plain	3.93	5.88	1.24	5.89	3.67	3.81	5.63	6.59		5.08	4.61	8.49	3.60	
Trough System		1.43	ND	1.57	1.43					2.70	ND			
Tunnel Valley	1.67	5.11	ND	5.40	4.85			3.89		3.57	5.62	ND		
Unconfined Outwash Fan		4.47	ND	4.96	4.32	6.70				2.75	5.66	5.20	ND	
Wabash River Valley	10.43	ND	1.38	6.20	1.23			27.00		ND	ND	1.58	1.58	

Note: ND = not detected

APPENDIX B: INTEGRATED REPORT FIGURES

Figure 1: IDEM's surface water monitoring sites sampled 2010-2015.

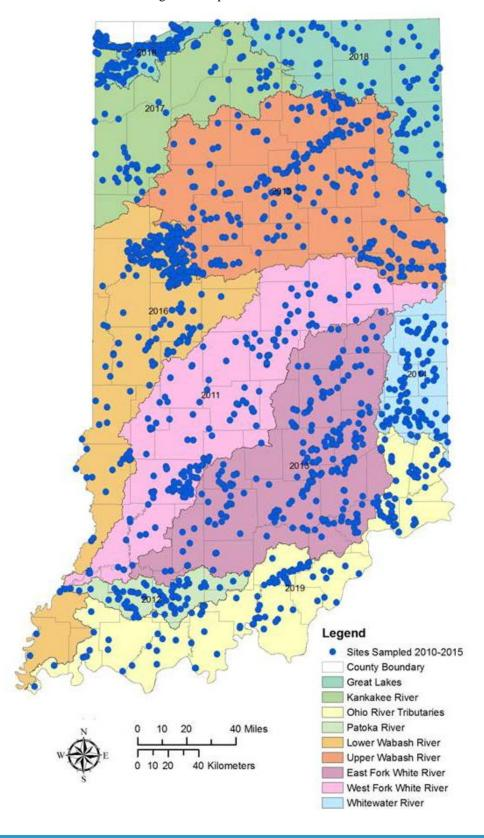


Figure 2: State Revolving Fund Clean Water Program projects, 1992-2016.

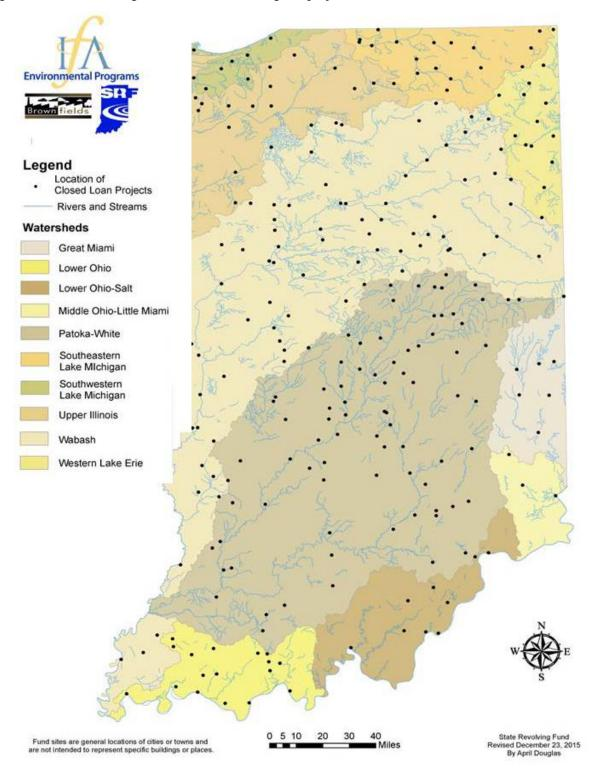
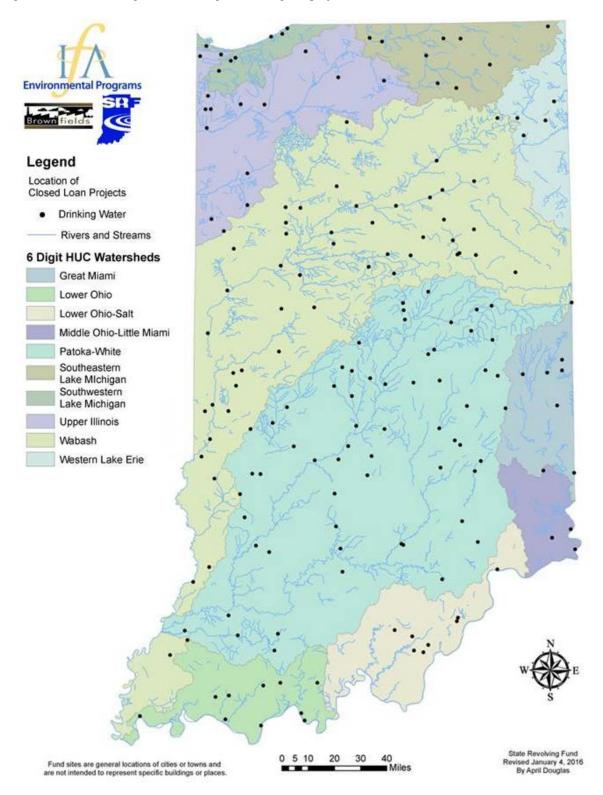


Figure 3: State Revolving Fund Drinking Water Program projects, 1999-2016.



Emma Creek Watershed Little Elkhart River Watershed (HUC 040500011201) INDIANA 5 Emma Creek Control ine than the Emma Lake Treatment Legend 2011 Biological Monitoring Site **Paired Watershed Monitoring Sites** 2002 303(d) Listed Impaired Waters Waterbodies Highways HUC 12 0.5 HUC 14 Kilometers 04050001140010 0 0.5 1 04050001140020

Figure 4: Paired watersheds used to measure water quality improvements in the Emma Creek watershed.

Figure 5: Water quality monitoring in the Devils Backbone section of Indian Creek.

Devils Backbone in the Lower Indian Creek Watershed (HUC 0514010405)

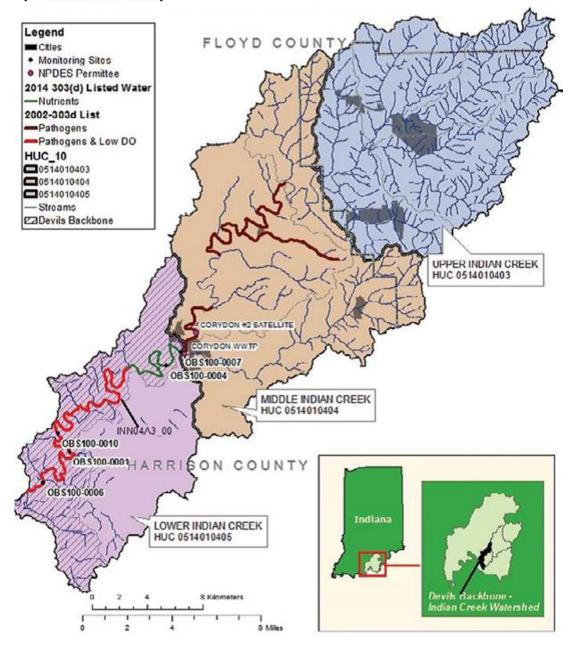


Figure 6: IDEM's nine-year rotating basin monitoring schedule for 2011-2019.

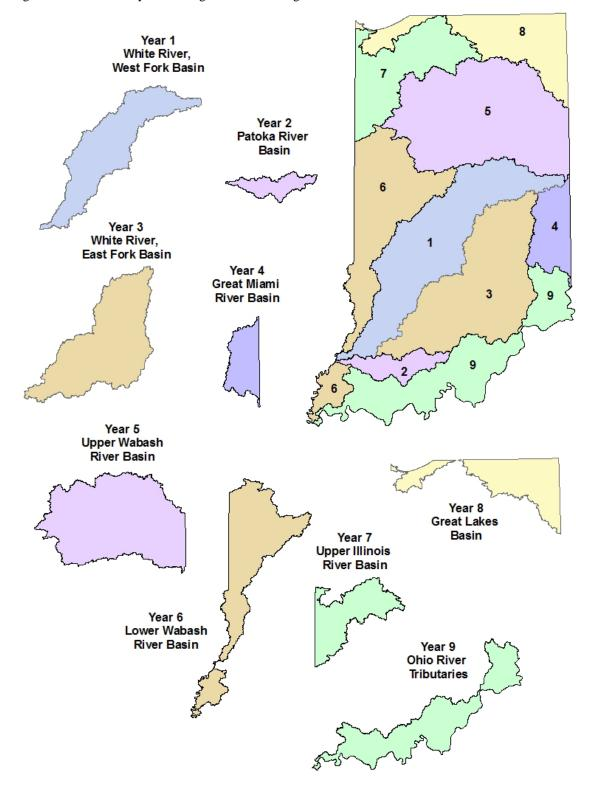
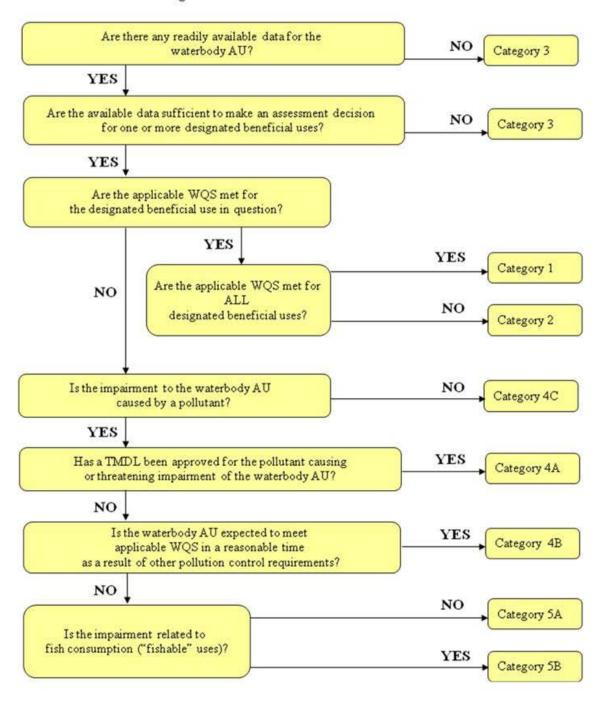


Figure 7: Decision-making process for determining Consolidated List categories for Indiana waters.

Water quality assessments and Consolidated Listing decisions are made for each beneficial use designated in Indiana's water quality standards (WQS). Assessments for each beneficial use are made by comparing the available data against the applicable narrative and numeric criteria expressed in the WQS. Waterbody assessment units (AU) are then placed in the appropriate category of Indiana's Consolidated List for the beneficial use assessed as shown below. A waterbody AU may appear in different categories depending on the information available for a given beneficial use.



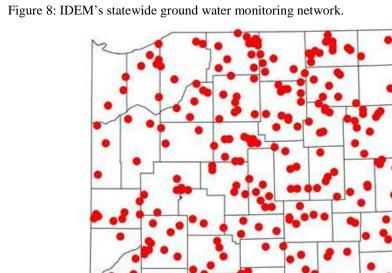






Figure 9: Ground water monitoring results for nitrogen (as nitrate-nitrite), sampled from May 2013 to August 2014, shown within areas of hydrologic sensitivity identified by Fleming *et al* (1995).

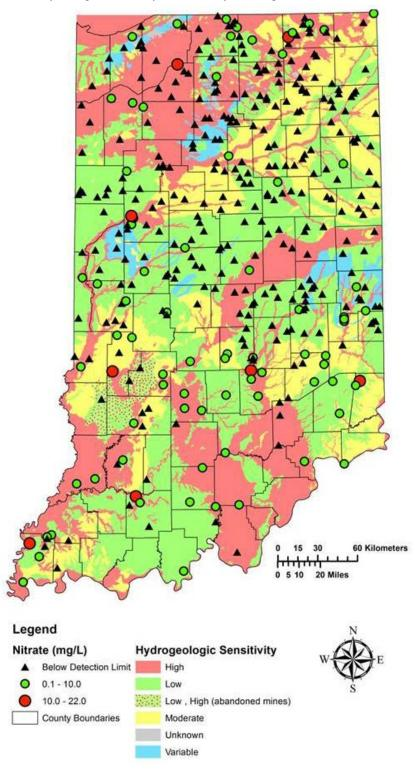


Figure 10: Ground water moitoring results for nitrogen (as nitrate-nitrite), sampled from May 2013 to August 2014, shown within the context of aquifer sensitivity as determined by Letsinger (2015).

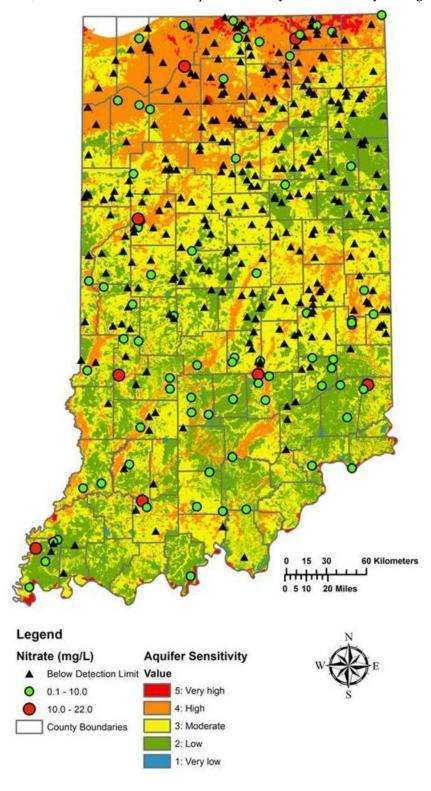
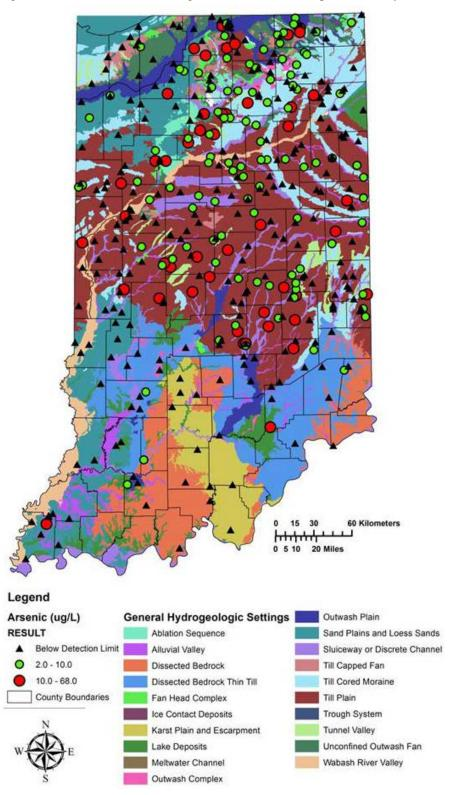


Figure 11: Ground water monitoring results for arsenic, sampled from May 2013 to August 2014.



APPENDIX C: METADATA AND DEFINITIONS

DATABASE MANAGER

Jody Arthur, Technical Environmental Specialist Indiana Department of Environmental Management Phone: 317-308-3179

Fax: 317-308-3219

Email: jarthur@idem.in.gov

Table C-1: Files included with Indiana's Integrated Report submittal.

File Name	Description
In_ADB_2016_20160401.mdb	MS Access file containing IDEM's 305(b) Assessment Database Version 2.3.1
IR2016_Narrative.docx	Adobe Acrobat file containing IDEM's Narrative Integrated Report
IR2016_AppA_Tables.docx	MS Word file containing the tables for the Integrated Report
IR2016_AppB_Figures.docx	MS Word file containing figures for the Integrated Report
IR2016_AppC_Metadata.docx	MS Word file containing filenames of all attachments and appendices and metadata needed to translate ADB information
IR2016_AppD_Status ofCat4Waters.docx	MS Word file containing information regarding impairment status of Category 4 waters
IR2014_Appendix C_Figures.pdf	MS Word file containing figures for the Integrated Report
IR2016_AppE_TMDLSchedule_ST.docx	MS Word file containing IDEM's short term TMDL development schedule
IR2016_AppF_TMDLSchedule_LT.docx	MS Word file containing IDEM's long term TMDL development schedule
IR2016_AppG_ListingSchedule.docx	MS Word file containing IDEM's 305(b)/303(d) Monitoring, Assessment, Reporting and Listing Schedule
IR2016_AppH_CompALUS&RECR.docx	MS Word file containing IDEM's comprehensive statewide water quality assessments based on probabilistic monitoring results. Intended for section 106 funding calculations and section 305(a) aquatic life use support reporting
IR2016_Appl_ConsolidatedList.xlsx	MS Excel file containing Indiana's Consolidated List Categories 1-5
IR2016_AppJ_Trend&TrophicStatus.docx	MS Word file containing IDEM's Clean Water Act Section 314 assessments of lake trends and tropic state
IR2016_AppK_HyrogeologicSettings.docx	MS Word file containing summaries of Indiana's hydrogeologic settings and groundwater monitoring results
IR2016_AppL_303dNOC&CALM_Cover.docx	MS Word file containing the cover page for Appendix L (IR2016_AppL_303dNOC&CALM.docx)
IR2016_AppL_303dNOC&CALM.docx	MS Word file containing Indiana's Notice of Comment Period, which describes all changes made to Indiana's 303(d) List of Impaired Waters since IDEM''s September 25, 2015 submittal of its 2014 IR Addendum, which included a revised 303(d) List of Impaired Waters to U.S. EPA.

The IN305B in the ADB and the Entity_ID in the Indiana Reach Index are the same, providing for GIS table joins and links.

Table C-2: User-defined fields in the database.

Flag	Description
Partial	A relict impairment transferred from the ADBv1; Flag will be eliminated when questionable assessment is resolved through database QAQC.
Not Attainable	Applies to aquatic life use assessments on limited use waters.
IIFA – PCB	Used to indicate where data are available but insufficient for assessment; Applied only to fish tissue data.
IIFA – Hg	Used to indicate where data are available but insufficient for assessment; Applied only to fish tissue data.
Aesthetics	Used to distinguish recreational use for aesthetics (chlorophyll a, phosphorus, etc.) versus recreational use for human health (<i>E. coli</i>).
QAQC-RI	Need to map verify that this reach exists. May have been reindexed and not properly retired.
QAQC	QAQC needed for one/more assessments related to this AUID

Table C-3: Codes used in the Assessment Database (ADB) to describe causes of water quality impairments.

ADB Cause ID	ADB Cause Name	IDEM Cause Definition
91	Ammonia (Un-ionized)	Exceeds 1999 U. S. EPA ammonia criteria. USEPA's 1999 Update of Ambient Water Quality Criteria for Ammonia (EPA-822-R-99-014). Although Indiana's water quality standards contain criteria for ammonia, the narrative language in the standards gives IDEM the authority to use the most up-to-date criteria. Because the 1999 U.S. EPA criteria are more current than those in the state's standards, Indiana uses the U.S. EPA criteria instead of state standards for ammonia in water quality assessments.
99	Atrazine	Atrazine exceeds U. S. EPA 2001 aquatic life chronic criterion. (From U. S. EPA's Notice of Availability of Draft Aquatic Life Criteria Document for Atrazine published in the Federal Register, September 26, 2001 (Vol. 66, No. 187, pages 49186-49188)).
138	Chloride	Chloride anion concentration exceeds Indiana's water quality standards
150	Chlorophyll-a	Chlorophyll-a. CAS Registry Number: 479-61-8.
168	Cyanide	Free cyanide in waterbodies within the Great Lakes watersheds; Total cyanide in other Indiana waterbodies
203	Dioxin (including 2,3,7,8-TCDD)	Exceeds ORSANCO 2003 criterion for human health protection for the Ohio River ³ (From ORSANCO's 2003 Revision of its Pollution Control Standards for Discharges to the Ohio River. This standard was taken from U.S. EPA's recommended criteria for priority pollutants.)
217	Bacteria, Escherichia coli	E. coli concentration exceeds Indiana's water quality standards
270	Low flow alterations	Low flow alterations (anthropogenic sources, e.g., diversions or subsurface drainage). Federal Interagency Stream Restoration Working Group (ISRWG). 1998 (Updated 2001). Stream Corridor Restoration: Principles, Processes, and Practices.
274	Mercury in Water Column	More than one result in three-year period exceeds chronic aquatic criterion (CAC) defined in Indiana's water quality standards.
317	Oil and Grease	A legacy code no longer used to indicate impairment; PAH and Priority Organics are used instead when data is available
322	Oxygen, Dissolved	Oxygen, Dissolved. CAS Registry Number: 7782-44-7. Code a Clean Water Act Non-Priority Pollutant. Code commonly used in CWA NPDES permitting.
344	Other Habitat Alterations	Physical substrate habitat alterations
371	Sedimentation/Siltation	Imbeddedness and smothering of substrate in streams; Loss of depth in lakes
385	Sulfates	Sulfate anion concentration exceeds Indiana's water quality standards
388	Temperature, water	Water temperature conditions do not meet Indiana's water quality standards
410	PCBs in Water Column	Polychlorinated biphenyls
441	pH	Parameter is outside criteria range defined in Indiana's water quality standards
447	Polycyclic Aromatic Hydrocarbons (PAHs) (Aquatic Ecosystems)	Polycyclic aromatic hydrocarbons
448	Nutrient/Eutrophication Biological Indicators	Inorganic nutrients driving physico/chemical stream imbalance
449	Organic Enrichment (Sewage) Biological Indicators	Biological assessment or measured parameters indicate sewage or manure inputs
459	Taste and Odor	Algae growth in drinking water reservoirs that requires additional treatment of raw water
462	Phosphorus (Total)	Total Phosphorus. Total Phoshporus measured excluding Orthophosphate.
10	Cause Unknown	Cause Unknown. Non-Attainment was identified, but a specific cause of impairment could not be identified.

ADB Cause ID	ADB Cause Name	IDEM Cause Definition
467		More than one result in three-year period exceeds chronic aquatic criterion (CAC) defined in Indiana's water quality standards
472	PCB in Fish Tissue	Polychlorinated biphenyls in fish tissue

Table C-4: Codes used in the Assessment Database to describe sources of water quality impairments.

ADB Source ID	ADB Source Name	IDEM Source Definition
2	Acid Mine Drainage	Low pH, high total dissolved solids and/or sulfates
4	Animal Feeding Operations (NPS)	When linked to E. coli impairments, this source is used in conjunction with 1050 to indicate nonpoint source pollution related to manure application from intensive animal feeding operations.
20	Channelization	Straightening channel; destroying instream habitat
23	Combined Sewer Overflows	Within CSO community or observed discharge
28	Contaminated Sediments	Legacy contaminants in sediments; no associated point source
30	Crop Production with Subsurface Drainage	Dryland agriculture with subsurface drains or other water level adjustment technologies involving crops from SIC Group 01 (Agricultural Production – Crops); see sections on agriculture from CZARA management measure guidance (EPA-840-B-92-002B); Profile of the Agricultural Crop Production Industry (EPA/310-R-00-001).
32	Dam Construction (Other than Upstream Flood Control Projects)	Pollution impacts on larger mainstem rivers in patterns in flood pulses, channel incision trends, water temperatures, or substrate particle size distribution related to construction of dams on mainstems or larger tributaries.
33	Discharges from Biosolids (SLUDGE) Storage, Application or Disposal	Land application of sludge
37	Dredge Mining	Not Used
45	Golf Courses	Pollution effects from operation of golf course facilities. See background information in CZARA management measure guidance (EPA-840-B-92-002B); A Sourcebook for Natural Landscaping for Public Officials. Northeastern Illinois Planning Commission for EPA
50	Highways, Roads, Bridges, Infrasturcture (New Construction)	Road construction, including bridges
51	Historic Bottom Deposits (Not Sediment)	Indicates human activities that have altered the stream bottom
54	Illegal Dumps or Other Inappropriate Waste Disposal	Unpermitted landfill or disposal site
55	Illicit Connections/Hook-ups to Storm Sewers	Straight pipes, unpermitted discharges
56	Impacts from Abandoned Mine Lands (Inactive)	Inactive mine is source
58	Impacts from Hydrostructure Flow Regulation/modification	Impacts from flow regime alterations (anthropogenic sources, e.g., decrease in flood pulses due to hydrostructures). See background information in Federal Interagency Stream Restoration Working Group (ISRWG). 1998 (Updated 2001).
62	Industrial Point Source Discharge	NPDES-permitted industrial facility
69	Landfills	Permitted landfill
72	Loss of Riparian Habitat	Indicates human activities resulting in removal of riparian vegetation (bushes, trees) including legal drain maintenance; also used to indicate row crops to bank edge or bare soil on banks
73	Managed Pasture Grazing	Livestock production using managed grasslands that will usually be mown for hay. See sections in CZARA management measure guidance (EPA-840-B-92-002B); Profile of the Agricultural Crop Production Industry (EPA/310-R-00-001.)

ADB Source ID	ADB Source Name	IDEM Source Definition
92	On-site Treatment Systems (Septic Systems and Similar Decencentralized Systems)	Leaking septic tanks; When linked to E. coli impaimrenbt, this source is used to indicate point source pollution related to septic tanks; Source applicable only in rural, unsewered areas.
99	Package Plant or Other Permitted Small Flows Discharges	NPDES semi-public facility
100	Permitted Runoff from Confined Animal Feeding operations (CAFOs)	Supplemental feeding of livestock that can lead to major nutrient and other pollution concerns as animal unit densities increase. EPA, in cooperation with the USDA, is developing regulations for concentrated animal feeding operations (CAFOs).
107	Post-development Erosion and Sedimentation	Post-construction impacts from land development in cities or urbanized areas. See information in CZARA management measure guidance (EPA-840-B-92-002B); (NURP) Nationwide Urban Runoff Program (EPA-841-S-83-109); and Storm Water Phase II Final Rule
109	RCRA Hazardous Waste Sites	Pollution releases to receiving waters from RCRA Treatment Storage and Disposal Facilities (TSDFs). Handbook of Groundwater Protection and Cleanup Policies For RCRA Corrective Action (EPA530-F-01-021); Municipal Solid Waste Generation, Recycling and Disposal
115	Sanitary Sewer Overflows (Collection System Failures)	Pump OR lift station overflow; sewer line break
122	Site Clearance (Land Development or Redevelopment)	Residential or industrial construction acitivities
125	Streambank Modifications/destablization	Indicates human activities resutling in bank erosion and/or undercutting, including legal drain maintenance
133	Waste from Pets	Pet wastes are of particular concern in urbanized areas, where contaminants can enter storm sewers or otherwise introduce pollutants into receiving waters. See materials in CZARA management measure guidance (EPA-840-B-92-002B).
134	Waterfowl	Pollution impacts (often pathogen indicators – related) from waterfowl (e.g., ducks, geese, swans, etc.). See background information in Protocol for Developing Pathogen TMDLs (EPA 841-R-00-002).
135	Wet Weather Discharges (Point Source and Combination of Stormwater, SSO or CSO)	Complex situation involving combinations of receiving water impacts from point source end-of-pipe discharges with wet weather contributions from CSOs, SSOs or storm sewer inputs this combined with other diffuse (nonpoint source) wet weather pollutant
136	Wildlife Other than Waterfowl	Naturally occurring sources/stressors; When linked to E. coli, indicates wildlife sources
140	Source Unknown	Associated with fish consumption advisories and lake impairments
141	Non-Point Source	Nonpoint sources; When used without point source codes, this source indicates that there are no permitted facilities upstream and that nonpoint source is most likely source
143	Livestock (Grazing or Feeding Operations)	Land use is grazing, animal feeding; when linked to E. coli impairments, this source is used in conjunction with with 1640 to indicate nonpoint source manure application from intensive animal feeding operations.
144	Crop Production (Crop Land or Dry Land)	Land use is row crops as indicated by land use data; when linked to E. coli impairments, this source is used in conjunction with 1640 to indicate nonpoint source manure application from intensive animal feeding operations.

ADB Source ID	ADB Source Name	IDEM Source Definition
155	Natural Sources	Naturally occurring sources/stressors; When linked to E. coli, indicates wildlife sources
156	Agriculture	Major category included with farming activities (1050 and 1060); When used with or without additional agricultural source codes, source indicates that land use data show dominant land use is agriculture but more specific agricultural sources cannot be distinguished.
159	Reclamation of Inactive Mining	Reclamation in progress in the watershed may be the source of temporary water quality impairments.
164	Impervious Surface/Parking Lot Runoff	Impervious Surface/Parking Lot Runoff. Runoff from a paved or impervious surface.
168	Sewage Discharges in Unsewered Areas	Impacts from both failing septic systems and straight pipes.
169	Unspecified Urban Stormwater	Overland and unknown residential; urban source
174	Unrestricted Cattle Access	Land use is grazing, animal feeding; when linked to E. coli impairments, this source is used to indicate nonpoint source pollution from pastured areas in/near riparian zone as indicated by land use data and/or observations of livestock in stream.
175	Contaminated Groundwater	Contaminated Groundwater. Contaminants from the underlying groundwater leaching into the surface water.
176	Rural (Residential Areas)	Rural (Residential Areas). Houses and surrounding land disturbances cause a water to not meet its uses

APPENDIX D: STATUS OF CATEGORY 4 WATERS

CATEGORY 4A IMPAIRMENTS

In accordance with USEPA guidance Indiana's Category 4 waters are identified in Indiana's Consolidated List, which is included in Indiana's 2016 Integrated Monitoring and Assessment Report Appendix I. Category 4 consists of impairments for which a Total Maximum Daily Load (TMDL) is not required. The subcategories of Indiana's Category 4 list are described below:

- Category 4A consists of impairments for which a TMDL has been approved by U.S. EPA and is expected to result in attainment of all applicable WQS.
- Category 4B consists of impairments for which other pollution control requirements are expected to result in the attainment of the WQS in a reasonable period of time.
- Category 4C consists of impairments that are not caused by a pollutant and as such, do not require a TMDL.
- Categories 4 and 5 of IDEM's Consolidated List together provide the most comprehensive assessment of impairment of Indiana waters to date. With each 303(d) listing cycle, U.S. EPA requests an update on the status of Indiana's Category 4 waters to facilitate tracking of all known impairments. These impairments and their current status are discussed in the following sections.

Category 4A Impairments

Category 4A consists of impairments for which a TMDL has been approved by U.S. EPA and is expected to result in attainment of all applicable WQS. IDEM's progress in TMDL development since the 2014 cycle is discussed in the Notice of Comment Period (in publication) and the narrative accompanying IDEM's 2014 303(d) list submission. The discussion in this appendix is intended to provide a comprehensive update on all TMDLs approved to date and the impairments they cover. Table D-1 provides a list of all TMDLs approved to date and a key for their corresponding impairments in Table D-2. Table D-2 also identifies any assessment units in Category 4A that have changed due to resegmentation since the TMDL was approved in order to facilitate tracking within U.S. EPA's National TMDL Tracking System. This information appears in the columns with updated assessment unit IDs and names where applicable. For this addendum, IDEM reviewed the segmentation tracking for a number of previously approved TMDLs to identify any impairments inadvertently relisted in Category 5 under their new AUIDs. Table D-2 has been updated with segmentation tracking information for those TMDLs reviewed. Table 3 provides a list of Category 4A impairments for which the applicable water quality criteria are now being met and which as a result have been removed from Category 4A.

With the April 1, 2016 Integrated Report submittal, IDEM has developed more than one thousand six hundred (1,600) TMDLs that have been approved by U.S. EPA for impaired waters in Indiana (Table D-1).

TMDL Key	Approval Date	TMDL Document Title
1	3/5/2001	Dissolved Oxygen and Ammonia TMDL Development for Kokomo Creek, Indiana: Final
2	3/1/2004	Trail Creek Escherichia Coli TMDL Report
3	3/31/2004	Fall Creek TMDL Study
4	3/31/2004	Pleasant Run and Bean Creek TMDL Study
5	3/31/2004	White River TMDL Study
6	4/9/2004	West Fork White River, Muncie to Hamilton-Marion County Line TMDL for E. coli Bacteria: TMDL Report
7	7/21/2004	Total Maximum Daily Load for Escherichia coli (E. coli) for the St. Joseph River, Elkhart and St. Joseph Counties
8	9/1/2004	Lake Michigan Shoreline TMDL for <i>E. coli</i> Bacteria
9	9/27/2004	Salt Creek E. coli TMDL
10	12/13/2004	Total Maximum Daily Load (TMDL) for Escherichia coli (E. coli) for the Prairie Creek Watershed, Daviess County
11	1/28/2005	Little Calumet and Portage Burns Waterway TMDL for E. coli Bacteria
12	3/28/2005	Total Maximum Daily Load for Escherichia coli (E. coli) for the Lower Eel River Watershed Clay, Owen, Greene, Vigo, and Sullivan Counties
13	3/31/2005	Total Maximum Daily Load for Escherichia coli (E. coli) For the Upper Mill Creek Watershed, Hendricks, Putnam, Morgan, and Owen Counties
14	4/5/2005	Total Maximum Daily Load for Escherichia coli (E. coli) for the Kessinger Ditch Watershed, Knox County
15	4/29/2005	Total Maximum Daily Load (TMDL) for Escherichia coli (E. coli) for the First Creek Watershed, Martin, Daviess, and Greene Counties
16	7/19/2005	Total Maximum Daily Load for Escherichia coli (E. coli) for the Indian Creek Watershed, Morgan and Johnson County
17	7/21/2005	Total Maximum Daily Load for Escherichia coli (E. coli) for the Middle West Fork White River Watershed, Morgan, Owen, and Greene Counties
18	9/22/2005	Total Maximum Daily Load for Escherichia coli (E. coli) for the Flatrock-Haw Creek Watershed in Henry, Fayette, Rush, Decatur, Shelby, and Bartholomew Counties
19	3/1/2006	Total Maximum Daily Load for Escherichia coli (E. coli) for the Lambs Creek Watershed, Morgan County
20	4/2/2006	Total Maximum Daily Load for Escherichia coli (E. coli) for the Beanblossom Creek Watershed, Brown and Monroe Counties
21	6/8/2006	Total Maximum Daily Load for Escherichia coli (E. coli) For the Plummer Creek Watershed, Greene County
22	7/31/2006	Total Maximum Daily Load for E. coli Impairment Big Blue River Watershed, Henry and Rush Counties
23	8/3/2006	Total Maximum Daily Load for Escherichia coli (E. coli) for the Richland Creek Watershed, Greene, Monroe, and Owen Counties
24	8/21/2006	Total Maximum Daily Load for E. coli Impairment St. Marys River Watershed and Maumee River, Adams and Allen Counties
25	9/22/2006	Total Maximum Daily Load for Impaired Biotic Communities and Nutrients for the Blue Creek/Habegger Ditch and Yellow Creek Watersheds, Adams County

TMDL Key	Approval Date	TMDL Document Title
26	9/22/2006	Wabash River Nutrient and Pathogen TMDL Development: Public Review Draft
27	5/14/2007	Total Maximum Daily Load for Escherichia coli (E. coli) for the Sugar Creek Watershed, Hancock, Henry, Johnson, Madison, and Shelby Counties
28	7/16/2007	Limberlost Creek Watershed Sediment and Nutrient TMDL Development: Public Review Draft
29	7/26/2007	Total Maximum Daily Load for Escherichia coli (E. coli) for the East Fork Whitewater River Watershed, Wayne, Union, Fayette, and Franklin Counties
30	8/16/2007	Total Maximum Daily Load for Escherichia coli (E. coli) West Fork White River (WFWR) Owen County Tributary Watershed - Owen, Greene, and Monroe Counties
31	4/23/2008	Duck Creek, Pipe Creek, Killbuck Creek, and Stony Creek TMDLs for <i>E. coli</i> Bacteria: Final TMDL Report
32	7/31/2008	South Fork Wildcat Creek Watershed Pathogen, Sediment, and Nutrient TMDL Development
33	4/2/2009	Final Total Maximum Daily Load for <i>Escherichia coli</i> (<i>E. coli</i>) For the West Fork Whitewater Watershed, Randolph, Wayne, Fayette, Henry, and Franklin Counties
34	9/29/2009	Total Maximum Daily Load Report for the Kankakee/Iroquois Watershed: Final
35	9/24/2010	Total Maximum Daily Load for Escherichia coli (E. coli) for the Upper Wildcat Creek Watershed, Howard, Tipton, Grant, and Madison Counties
36	9/24/2010	Total Maximum Daily Load for Escherichia coli (E. coli) for the Middle Fork Wildcat Creek Watershed, Clinton, Carroll, Tippecanoe, and Howard Counties
37	9/24/2010	Total Maximum Daily Load for Escherichia coli (E. coli) for the Lower Wildcat Creek Watershed, Carroll, Clinton, Howard, Tippecanoe, and Tipton Counties
38	9/20/2010	Total Maximum Daily Load for Escherichia coli (E. coli) for the Galena River Watershed, La Porte and St. Joseph Counties
39	9/7/2011	Total Maximum Daily Load for <i>Escherichia coli (E. coli)</i> in the Highland-Pigeon Creek Watershed and Total Phosphorous for Hurricane Creek, Gibson, Pike, Vanderburgh, Posey, and Warrick Counties
40	9/30/2011	Total Maximum Daily Load for Escherichia coli (E. coli) in the Cicero Creek Watershed, Hamilton, Tipton, Boone and Clinton Counties
41	9/20/2011	Total Maximum Daily Load for Escherichia coli (E. coli) in the Upper White River Headwaters Watershed in Randolph, Delaware, and Henry Counties
42	9/7/2012	Total Maximum Daily Load for Escherichia coli (E. coli) and Impaired Biotic Communities (IBC) in the Salt Creek Watershed in Porter County
43	9/20/2012	Pigeon River Watershed Total Maximum Daily Load Study for E. Coli and Impaired Biotic Community (IBC)
44	9/20/2013	Escherichia coli and Impaired Biotic Community Total Maximum Daily Load Report for the Big Raccoon Creek Watershed
45	9/20/2013	Escherichia coli (E. coli) Total Maximum Daily Load Report for the Otter Creek Watershed
46	7/14/2014	Escherichia coli (E. coli) Total Maximum Daily Load Report for the Lower Big Blue River Watershed
47	9/26/2014	Total Maximum Daily Load Report for the Deep River-Portage Burns Watershed
48	9/30/2015	Total Maximum Daily Load for the Southern Whitewater River Watershed

BASIN	Hydrologic Unit Code	COUNTY	Assessment Unit ID (Approved TMDL)	Assessment Unit Name (Approved TMDL)	Assessment Unit ID (Updated)	Assessment Unit Name (Updated)	Cause of Impairment	IR Cycle	TMDL Key
UPPER WABASH RIVER	51201070108	HOWARD	INB071B_T1007	KOKOMO CREEK - HEADWATERS	INB0718_01	KOKOMO CREEK	AMMONIA	2006	1
UPPER WABASH RIVER	51201070108	HOWARD	INB071B_T1007	KOKOMO CREEK - HEADWATERS	INB0718_01	KOKOMO CREEK	DISSOLVED OXYGEN	2006	1
UPPER WABASH RIVER	51201070108	HOWARD	INB071B_T1007	KOKOMO CREEK - HEADWATERS	INB0718_02	KOKOMO CREEK	AMMONIA	2002	1
UPPER WABASH RIVER	51201070108	HOWARD	INB071B_T1007	KOKOMO CREEK - HEADWATERS	INB0718_02	KOKOMO CREEK	DISSOLVED OXYGEN	2002	1
GREAT LAKES	40400010103	LAPORTE	INC0172_00	WEST BRANCH TRAIL CREEK AND OTHER TRIBS	INC0113_01	TRAIL CREEK, WEST BRANCH	E. COLI	2006	2
GREAT LAKES	40400010103	LAPORTE	INC0172_T1073	West Branch Trail Creek - Waterford Cr	INC0113_02	TRAIL CREEK, WEST BRANCH	E. COLI	2006	2
GREAT LAKES	40400010103	LAPORTE	INC0172_00	WEST BRANCH TRAIL CREEK AND OTHER TRIBS	INC0113_T1001	NORRIS DITCH	E. COLI	2006	2
GREAT LAKES	40400010103	LAPORTE	INC0172_00	WEST BRANCH TRAIL CREEK AND OTHER TRIBS	INC0113_T1002	KEIFFER DITCH	E. COLI	2006	2
GREAT LAKES	40400010103	LAPORTE	INC0172_00	WEST BRANCH TRAIL CREEK AND OTHER TRIBS	INC0113_T1003	TRAIL CREEK, WEST BRANCH - UNNAMED TRIBUTARY	E. COLI	2006	2
GREAT LAKES	40400010103	LAPORTE	INC0172_00	WEST BRANCH TRAIL CREEK AND OTHER TRIBS	INC0113_T1004	TRAIL CREEK, WEST BRANCH - UNNAMED TRIBUTARY	E. COLI	2006	2
GREAT LAKES	40400010103	LAPORTE	INC0172_T1073	West Branch Trail Creek - Waterford Cr	INC0113_T1005	WATERFORD CREEK	E. COLI	2006	2
GREAT LAKES	40400010103	LAPORTE	INC0172_00	WEST BRANCH TRAIL CREEK AND OTHER TRIBS	INC0113_T1006	WOLF RUN	E. COLI	2006	2
GREAT LAKES	40400010104	LAPORTE	INC0171_T1004	BERLIEN DITCH	INC0114_01	BERLIEN DITCH	E. COLI	2006	2
GREAT LAKES	40400010104	LAPORTE	INC0171_T1011	TRAIL CREEK, EB (OUTLET STREAMS FROM DINGLER AND OHMS LAKES)	INC0114_01	TRAIL CREEK, EAST BRANCH	E. COLI	2006	2
GREAT LAKES	40400010104	LAPORTE	INC0171_T1008	TRAIL CREEK, EAST BRANCH - UNNAMED TRIBUTARY	INC0114_01	TRAIL CREEK, EAST BRANCH	E. COLI	2006	2

BASIN	Hydrologic Unit Code	COUNTY	Assessment Unit ID (Approved TMDL)	Assessment Unit Name (Approved TMDL)	Assessment Unit ID (Updated)	Assessment Unit Name (Updated)	Cause of Impairment	IR Cycle	TMDL Key
GREAT LAKES	40400010104	LAPORTE	INC0171_T1005	TRAIL CREEK, EAST BRANCH - UNNAMED TRIBUTARY	INC0114_01	TRAIL CREEK, EAST BRANCH	E. COLI	2006	2
GREAT LAKES	40400010104	LAPORTE	INC0171_02	TRAIL CREEK, EAST BRANCH (DOWNSTREAM OF BULL DITCH)	INC0114_01	TRAIL CREEK, EAST BRANCH	E. COLI	2006	2
GREAT LAKES	40400010104	LAPORTE	INC0171_01	TRAIL CREEK, EAST BRANCH - UNNAMED TRIBUTARY	INC0114_01	TRAIL CREEK, EAST BRANCH	E. COLI	2006	2
GREAT LAKES	40400010104	LAPORTE	INC0171_T1072	EAST BRANCH TRAIL CREEK	INC0114_01	TRAIL CREEK, EAST BRANCH	E. COLI	2006	2
GREAT LAKES	40400010105	LAPORTE	INC0173_T1020	TRAIL CREEK	INC0115_01	TRAIL CREEK	E. COLI	2006	2
WHITE RIVER, WEST FORK	51202010901	HAMILTON	INW01B3_00	MUD CREEK-HEADWATERS	INW0191_01	MUD CREEK	E. COLI	2004	3
WHITE RIVER, WEST FORK	51202010903	HAMILTON	INW01B4_00	CICERO CREEK-CAMPBELL DITCH	INW0193_T1001	SAND CREEK	E. COLI	2004	3
WHITE RIVER, WEST FORK	51202010903	MARION	INW01B4_00	CICERO CREEK-CAMPBELL DITCH	INW0193_01	MUD CREEK	E. COLI	2004	3
WHITE RIVER, WEST FORK	51202010904	MARION	INW01B2_T1049	FALL CREEK	INW0194_01	FALL CREEK	E. COLI	2006	3
WHITE RIVER, WEST FORK	51202010904	MARION	INW01B5_T1050	FALL CREEK-DEVON CREEK	INW0194_02	FALL CREEK	E. COLI	2006	3
WHITE RIVER, WEST FORK	51202010904	MARION	INW01B6_T1051	FALL CREEK	INW0194_03	FALL CREEK	E. COLI	2006	3
WHITE RIVER, WEST FORK	51202010904	MARION	INW01D2_T1058	INDIANAPOLIS TRIBUTARYS	INW0194_03	FALL CREEK	E. COLI	2004	3
WHITE RIVER, WEST FORK	51202010904	MARION	INW01B2_00	INDIAN LAKE/LAWRENCE CREEK	INW0194_T1001	LAWRENCE CREEK	E. COLI	2004	3
WHITE RIVER, WEST FORK	51202010904	MARION	INW01B2_00	INDIAN LAKE/LAWRENCE CREEK	INW0194_T1003	DEVON CREEK	E. COLI	2004	3
WHITE RIVER, WEST FORK	51202011202	MARION	INW01D3_T1062	PLEASANT RUN	INW01C2_01	PLEASANT RUN	E. COLI	2006	4
WHITE RIVER, WEST FORK	51202011202	MARION	INW01D4_T1063	PLEASANT RUN	INW01C2_02	PLEASANT RUN	E. COLI	2006	4

BASIN	Hydrologic Unit Code	COUNTY	Assessment Unit ID (Approved TMDL)	Assessment Unit Name (Approved TMDL)	Assessment Unit ID (Updated)	Assessment Unit Name (Updated)	Cause of Impairment	IR Cycle	TMDL Key
WHITE RIVER, WEST FORK	51202011202	MARION	INW01D3_T1062	PLEASANT RUN	INW01C2_02	PLEASANT RUN	E. COLI	2006	4
WHITE RIVER, WEST FORK	51202011003	MARION	INW0194_M1053	WHITE RIVER	INW01A3_01	WHITE RIVER	E. COLI	2004	5
WHITE RIVER, WEST FORK	51202011006	MARION	INW0195_M1054	WHITE RIVER-HAVERSTICK CREEK/HOWLAND DITCH TRIBUTARYS	INW01A6_01	WHITE RIVER	E. COLI	2006	5
WHITE RIVER, WEST FORK	51202011006	MARION	INW0198_M1055	WHITE RIVER	INW01A6_02	WHITE RIVER	E. COLI	2004	5
WHITE RIVER, WEST FORK	51202011006	MARION	INW0198_M1118	WHITE RIVER	INW01A6_02	WHITE RIVER	E. COLI	2006	5
WHITE RIVER, WEST FORK	51202011201	MARION	INW01D2_M1059	WHITE RIVER	INW01C1_01	WHITE RIVER	E. COLI	2006	5
WHITE RIVER, WEST FORK	51202011205	MARION	INW01DA_M1077	WHITE RIVER-MANN CREEK/HARNESS DITCH	INW01C5_01	WHITE RIVER	E. COLI	2006	5
WHITE RIVER, WEST FORK	51202011205	MARION	INW01D6_M1075	WHITE RIVER	INW01C5_01	WHITE RIVER	E. COLI	2006	5
WHITE RIVER, WEST FORK	51202011205	MARION	INW01D4_M1060	WHITE RIVER	INW01C5_01	WHITE RIVER	E. COLI	2006	5
WHITE RIVER, WEST FORK	51202011205	MARION	INW01D8_M1076	WHITE RIVER	INW01C5_02	WHITE RIVER	E. COLI	2006	5
WHITE RIVER, WEST FORK	51202010111	DELAWARE	INW011D_T1009	WHITE RIVER	INW011B_01	WHITE RIVER	E. COLI	2006	6
WHITE RIVER, WEST FORK	51202010305	DELAWARE	INW0126_T1010	WHITE RIVER	INW0135_01	WHITE RIVER	E. COLI	2006	6
WHITE RIVER, WEST FORK	51202010305	DELAWARE	INW0131_T1013	WHITE RIVER	INW0135_01	WHITE RIVER	E. COLI	2006	6
WHITE RIVER, WEST FORK	51202010306	MADISON	INW0132_T1014	WHITE RIVER	INW0136_01	WHITE RIVER	E. COLI	2006	6
WHITE RIVER, WEST FORK	51202010308	MADISON	INW0133_T1015	White River - Chesterfield to Anderson	INW0138_01	WHITE RIVER	E. COLI	2006	6

BASIN	Hydrologic Unit Code	COUNTY	Assessment Unit ID (Approved TMDL)	Assessment Unit Name (Approved TMDL)	Assessment Unit ID (Updated)	Assessment Unit Name (Updated)	Cause of Impairment	IR Cycle	TMDL Key
WHITE RIVER, WEST FORK	51202010310	HAMILTON	INW014A_T1019	WHITE RIVER-PERKINSVILLE	INW013A_02	WHITE RIVER	E. COLI	2006	6
WHITE RIVER, WEST FORK	51202010310	MADISON	INW0148_T1018	WHITE RIVER	INW013A_01	WHITE RIVER	E. COLI	2006	6
WHITE RIVER, WEST FORK	51202010701	HAMILTON	INW0172_T1032	WHITE RIVER - Duck Cr to Riverwood	INW0171_02	WHITE RIVER	E. COLI	2006	6
WHITE RIVER, WEST FORK	51202010705	HAMILTON	INW0173_T1033	WHITE RIVER	INW0175_01	WHITE RIVER	E. COLI	2006	6
WHITE RIVER, WEST FORK	51202010705	HAMILTON	INW0191_M1038	WHITE RIVER	INW0175_02	WHITE RIVER	E. COLI	2006	6
WHITE RIVER, WEST FORK	51202011002	HAMILTON	INW0192_M1052	WHITE RIVER	INW01A2_01	WHITE RIVER	E. COLI	2006	6
WHITE RIVER, WEST FORK	51202020701	HAMILTON	INW0171_T1027	WHITE RIVER - Pipe Cr to Duck Cr	INW0171_01	WHITE RIVER	E. COLI	2006	6
GREAT LAKES	40500012202	ELKHART	INJ01P1_M1007	ST. JOSEPH RIVER	INJ01N2_04	ST. JOSEPH RIVER	E. COLI	2006	7
GREAT LAKES	40500012203	ST. JOSEPH	INJ01T1_M1006	ST. JOSEPH RIVER	INJ01N3_01	ST. JOSEPH RIVER	E. COLI	2006	7
GREAT LAKES	40500012204	ST. JOSEPH	INJ01T2_M1005	ST. JOSEPH RIVER	INJ01N4_01	ST. JOSEPH RIVER	E. COLI	2006	7
GREAT LAKES	40500012205	ST. JOSEPH	INJ01T3_M1004	ST. JOSEPH RIVER	INJ01N5_01	ST. JOSEPH RIVER	E. COLI	2006	7
GREAT LAKES	40500012207	ST. JOSEPH	INJ01T4_M1003	ST. JOSEPH RIVER	INJ01N7_01	ST. JOSEPH RIVER	E. COLI	2006	7
GREAT LAKES	40500012208	ST. JOSEPH	INJ01T6_M1001	ST. JOSEPH RIVER	INJ01N8_01	ST. JOSEPH RIVER	E. COLI	2006	7
GREAT LAKES	40400010102	LAPORTE	INC0191G_G1092	LAKE MICHIGAN SHORELINE- LAPORTE	INC0112G_G1092	MICHIGAN, LAKE	E. COLI	2006	8
GREAT LAKES	40400010603	LAKE	INC0121G_G1074	LAKE MICHIGAN SHORELINE EAST OF IHC	INC0163G_G1074	MICHIGAN, LAKE	E. COLI	2006	8
GREAT LAKES	40400010603	LAKE	INC0121G_G1075	LAKE MICHIGAN SHORELINE WEST OF IHC	INC0163G_G1075	MICHIGAN, LAKE	E. COLI	2006	8
GREAT LAKES	40400010603	PORTER	INC0181G_G1093	LAKE MICHIGAN SHORELINE- DUNES	INC0163G_G1093	MICHIGAN, LAKE	E. COLI	2006	8
GREAT LAKES	40400010301	PORTER	INC0151_T1012	SALT CREEK	INC0131_01	SALT CREEK	E. COLI	2006	9
GREAT LAKES	40400010301	PORTER	INC0151_T1012	SALT CREEK	INC0131_02	SALT CREEK	E. COLI	2006	9

BASIN	Hydrologic Unit Code	COUNTY	Assessment Unit ID (Approved TMDL)	Assessment Unit Name (Approved TMDL)	Assessment Unit ID (Updated)	Assessment Unit Name (Updated)	Cause of Impairment	IR Cycle	TMDL Key
GREAT LAKES	40400010302	PORTER	INC0152_T1013	SALT CREEK	INC0132_01	SALT CREEK	E. COLI	2006	9
GREAT LAKES	40400010302	PORTER	INC0152_T1100	SALT CREEK	INC0132_02	SALT CREEK	E. COLI	2006	9
GREAT LAKES	40400010302	PORTER	INC0152_T1013	SALT CREEK	INC0132_03	SALT CREEK	E. COLI	2006	9
GREAT LAKES	40400010303	PORTER	INC0155_T1017	SALT CREEK	INC0133_T1031	SALT CREEK	E. COLI	2006	9
GREAT LAKES	40400010303	PORTER	INC0153_T1015	SALT CREEK	INC0133_T1030	SALT CREEK	E. COLI	2006	9
GREAT LAKES	40400010303	PORTER	INC0155_T1088	SALT CREEK	INC0133_T1033	SALT CREEK	E. COLI	2006	9
WHITE RIVER, WEST FORK	51202020701	DAVIESS	INW0284_T1049	PRAIRIE CREEK	INW0271_01	PRAIRIE CREEK	E. COLI	2006	10
WHITE RIVER, WEST FORK	51202020701	DAVIESS	INW0284_00	FLAT CREEK	INW0271_02	FLAT CREEK	E. COLI	2006	10
WHITE RIVER, WEST FORK	51202020701	DAVIESS	INW0284_00	FLAT CREEK	INW0271_T1003	FLAT CREEK	E. COLI	2006	10
WHITE RIVER, WEST FORK	51202020702	DAVIESS	INW0281_T1044	PRAIRIE CREEK	INW0272_02	PRAIRIE CREEK	E. COLI	2006	10
WHITE RIVER, WEST FORK	51202020702	DAVIESS	INW0281_00	PRAIRIE CREEK - UNNAMED TRIBUTARY	INW0272_T1004	PRAIRIE CREEK - UNNAMED TRIBUTARY	E. COLI	2006	10
WHITE RIVER, WEST FORK	51202020703	DAVIESS	INW0285_T1050	PRAIRIE CREEK, SOUTH FORK	INW0273_01	PRAIRIE CREEK, SOUTH FORK	E. COLI	2006	10
WHITE RIVER, WEST FORK	51202020703	DAVIESS	INW0285_00	DRINKEN CREEK	INW0273_02	DRINKEN CREEK	E. COLI	2006	10
WHITE RIVER, WEST FORK	51202020704	DAVIESS	INW0282_T1046	PRAIRIE CREEK, NORTH FORK	INW0274_01	PRAIRIE CREEK, NORTH FORK	E. COLI	2006	10
WHITE RIVER, WEST FORK	51202020704	DAVIESS	INW0282_00	PRAIRIE CREEK, NORTH FORK	INW0274_01	PRAIRIE CREEK, NORTH FORK	E. COLI	2006	10
WHITE RIVER, WEST FORK	51202020704	DAVIESS	INW0282_00	PRAIRIE CREEK - UNNAMED TRIBUTARY	INW0274_T1003	PRAIRIE CREEK - UNNAMED TRIBUTARY	E. COLI	2006	10
WHITE RIVER, WEST FORK	51202020704	DAVIESS	INW0282_00	BARNES BRANCH	INW0274_T1005	BARNES BRANCH	E. COLI	2006	10
WHITE RIVER, WEST FORK	51202020705	DAVIESS	INW0286_T1051	PRAIRIE CREEK, SOUTH FORK	INW0275_01	PRAIRIE CREEK, SOUTH FORK	E. COLI	2006	10

BASIN	Hydrologic Unit Code	COUNTY	Assessment Unit ID (Approved TMDL)	Assessment Unit Name (Approved TMDL)	Assessment Unit ID (Updated)	Assessment Unit Name (Updated)	Cause of Impairment	IR Cycle	TMDL Key
WHITE RIVER, WEST FORK	51202020705	DAVIESS	INW0286_T1051	PRAIRIE CREEK, SOUTH FORK	INW0275_02	PRAIRIE CREEK, SOUTH FORK	E. COLI	2006	10
WHITE RIVER, WEST FORK	51202020705	DAVIESS	INW0286_T1166	ANTIOCH CREEK	INW0275_T1001	ANTIOCH CREEK	E. COLI	2006	10
WHITE RIVER, WEST FORK	51202020705	DAVIESS	INW0286_T1167	EAGEN DITCH	INW0275_T1002	EAGEN DITCH	E. COLI	2006	10
WHITE RIVER, WEST FORK	51202020706	DAVIESS	INW0283_T1047	PRAIRIE CREEK, NORTH FORK	INW0276_01	PRAIRIE CREEK, NORTH FORK	E. COLI	2006	10
WHITE RIVER, WEST FORK	51202020706	DAVIESS	INW0283_00	PRAIRIE CREEK, NORTH FORK	INW0276_01	PRAIRIE CREEK, NORTH FORK	E. COLI	2006	10
WHITE RIVER, WEST FORK	51202020706	DAVIESS	INW0283_T1047	PRAIRIE CREEK, NORTH FORK	INW0276_02	PRAIRIE CREEK, NORTH FORK	E. COLI	2006	10
WHITE RIVER, WEST FORK	51202020706	DAVIESS	INW0283_00	PRAIRIE CREEK, NORTH FORK - UNNAMED TRIBUTARY	INW0276_T1001	PRAIRIE CREEK, NORTH FORK - UNNAMED TRIBUTARY	E. COLI	2006	10
WHITE RIVER, WEST FORK	51202020707	DAVIESS	INW0287_T1063	PRAIRIE CREEK	INW0277_01	PRAIRIE CREEK	E. COLI	2006	10
WHITE RIVER, WEST FORK	51202020707	DAVIESS	INW0288_T1064	PRAIRIE CREEK	INW0277_01	PRAIRIE CREEK	E. COLI	2006	10
WHITE RIVER, WEST FORK	51202020707	DAVIESS	INW0287_00	PRAIRIE CREEK - UNNAMED TRIBUTARY	INW0277_T1001	PRAIRIE CREEK - UNNAMED TRIBUTARY	E. COLI	2006	10
WHITE RIVER, WEST FORK	51202020707	DAVIESS	INW0287_00	PRAIRIE CREEK - UNNAMED TRIBUTARY	INW0277_T1002	PRAIRIE CREEK - UNNAMED TRIBUTARY	E. COLI	2006	10
WHITE RIVER, WEST FORK	51202020707	DAVIESS	INW0287_00	PRAIRIE CREEK - UNNAMED TRIBUTARY	INW0277_T1003	PRAIRIE CREEK - UNNAMED TRIBUTARY	E. COLI	2006	10
GREAT LAKES	40400010401	LAPORTE	INC0161_T1023	LITTLE CALUMET RIVER HEADWATERS	INC0141_01	LITTLE CALUMET RIVER, EAST ARM	E. COLI	2006	11
GREAT LAKES	40400010401	PORTER	INC0161_T1023	LITTLE CALUMET RIVER HEADWATERS	INC0141_T1002	LITTLE CALUMET RIVER, EAST ARM - UNNAMED TRIBUTARY	E. COLI	2006	11
GREAT LAKES	40400010402	PORTER	INC0162_00	KEMPER DITCH AND OTHER TRIBS	INC0142_01	LITTLE CALUMET RIVER, EAST ARM	E. COLI	2006	11

BASIN	Hydrologic Unit Code	COUNTY	Assessment Unit ID (Approved TMDL)	Assessment Unit Name (Approved TMDL)	Assessment Unit ID (Updated)	Assessment Unit Name (Updated)	Cause of Impairment	IR Cycle	TMDL Key
GREAT LAKES	40400010402	PORTER	INC0162_T1082	LITTLE CALUMET RIVER	INC0142_01	LITTLE CALUMET RIVER, EAST ARM	E. COLI	2006	11
GREAT LAKES	40400010402	PORTER	INC0162_T1060	LITTLE CALUMET RIVER	INC0142_01	LITTLE CALUMET RIVER, EAST ARM	E. COLI	2006	11
GREAT LAKES	40400010403	PORTER	INC0163_T1106	SAND CREEK	INC0143_04	LITTLE CALUMET RIVER, EAST ARM	E. COLI	2006	11
GREAT LAKES	40400010403	PORTER	INC0164_T1108	Portage Burns Waterway	INC0143_04	LITTLE CALUMET RIVER, EAST ARM	E. COLI	2006	11
GREAT LAKES	40400010403	PORTER	INC0164_T1086	LITTLE CALUMET RIVER	INC0143_04	LITTLE CALUMET RIVER, EAST ARM	E. COLI	2006	11
GREAT LAKES	40400010403	PORTER	INC0164_T1018	Little Calumet River - East Arm	INC0143_04	LITTLE CALUMET RIVER, EAST ARM	E. COLI	2006	11
GREAT LAKES	40400010403	PORTER	INC0163_T1061	LITTLE CALUMET RIVER	INC0143_04	LITTLE CALUMET RIVER, EAST ARM	E. COLI	2006	11
GREAT LAKES	40400010508	LAKE	INC0142_T1009	Little Calumet River	INC0158_T1005	LITTLE CALUMET RIVER	E. COLI	2006	11
GREAT LAKES	40400010509	LAKE	INC0143_T1090	BURNS DITCH	INC0143_02	BURNS DITCH (OSRW)	E. COLI	2006	11
GREAT LAKES	40400010509	LAKE	INC0143_T1010	BURNS DITCH	INC0143_03	BURNS DITCH	E. COLI	2006	11
GREAT LAKES	40400010509	LAKE	INC0143_T1001	BURNS DITCH - UNNAMED TRIBUTARY	INC0159_01	LITTLE CALUMET RIVER	E. COLI	2006	11
GREAT LAKES	40400010509	LAKE	INC0143_03	BURNS DITCH	INC0159_01	LITTLE CALUMET RIVER	E. COLI	2006	11
GREAT LAKES	40400010509	LAKE	INC0143_02	BURNS DITCH (OSRW)	INC0159_01	LITTLE CALUMET RIVER	E. COLI	2006	11
GREAT LAKES	40400010509	LAKE	INC0143_01	BURNS DITCH	INC0159_01	LITTLE CALUMET RIVER	E. COLI	2006	11
GREAT LAKES	40400010509	PORTER	INC0164_T1108	PORTAGE BURNS WATERWAY	INC0159_02	LITTLE CALUMET RIVER	E. COLI	2006	11
UPPER ILLINOIS RIVER	71200030305	LAKE	INK0335_T1004	LITTLE CALUMET RIVER	INK0335_01	LITTLE CALUMET RIVER	E. COLI	2006	11
UPPER ILLINOIS RIVER	71200030305	LAKE	INK0335_T1005	LITTLE CALUMET RIVER	INK0335_02	LITTLE CALUMET RIVER	E. COLI	2006	11
UPPER ILLINOIS RIVER	71200030305	LAKE	INK0336_T1002	LITTLE CALUMET RIVER	INK0335_03	LITTLE CALUMET RIVER	E. COLI	2006	11
WHITE RIVER, WEST FORK	51202030601	CLAY	INW0384_00	BIRCH CREEK-LITTLE BIRCH CREEK	INW0361_01	BIRCH CREEK	E. COLI	2006	12

BASIN	Hydrologic Unit Code	COUNTY	Assessment Unit ID (Approved TMDL)	Assessment Unit Name (Approved TMDL)	Assessment Unit ID (Updated)	Assessment Unit Name (Updated)	Cause of Impairment	IR Cycle	TMDL Key
WHITE RIVER, WEST FORK	51202030601	CLAY	INW0384_00	BIRCH CREEK-LITTLE BIRCH CREEK	INW0361_T1001	LITTLE BIRCH CREEK	E. COLI	2006	12
WHITE RIVER, WEST FORK	51202030601	CLAY	INW0385_00	EAST FORK BIRCH CREEK	INW0361_T1002	BIRCH CREEK, EAST FORK	E. COLI	2006	12
WHITE RIVER, WEST FORK	51202030601	CLAY	INW0385_00	EAST FORK BIRCH CREEK	INW0361_T1004	BIRCH CREEK, EAST FORK - UNNAMED TRIBUTARY	E. COLI	2006	12
WHITE RIVER, WEST FORK	51202030602	CLAY	INW0386_00	BIRCH CREEK-PRAIRIE CREEK	INW0362_01	BIRCH CREEK	E. COLI	2006	12
WHITE RIVER, WEST FORK	51202030602	CLAY	INW0388_00	BIRCH CREEK-OUTLET (ZION CHURCH)	INW0362_01	BIRCH CREEK	E. COLI	2006	12
WHITE RIVER, WEST FORK	51202030602	CLAY	INW0386_00	BIRCH CREEK-PRAIRIE CREEK	INW0362_T1001	PRAIRIE CREEK	E. COLI	2006	12
WHITE RIVER, WEST FORK	51202030602	CLAY	INW0387_00	BRUSH CREEK-CROOKED CREEK	INW0362_T1002	CROOKED CREEK	E. COLI	2006	12
WHITE RIVER, WEST FORK	51202030602	CLAY	INW0387_00	BRUSH CREEK-CROOKED CREEK	INW0362_T1003	BRUSH CREEK	E. COLI	2006	12
WHITE RIVER, WEST FORK	51202030802	CLAY	INW0392_00	SPLUNGE CREEK- CUTOFF/LITTLE SLOUGH	INW0382_01	SPLUNGE CREEK	E. COLI	2006	12
WHITE RIVER, WEST FORK	51202030802	CLAY	INW0392_00	SPLUNGE CREEK- CUTOFF/LITTLE SLOUGH	INW0382_T1001	BIG SLOUGH	E. COLI	2006	12
WHITE RIVER, WEST FORK	51202030802	CLAY	INW0392_00	SPLUNGE CREEK- CUTOFF/LITTLE SLOUGH	INW0382_T1003	CLEAR BRANCH	E. COLI	2006	12
WHITE RIVER, WEST FORK	51202030802	CLAY	INW0392_00	SPLUNGE CREEK- CUTOFF/LITTLE SLOUGH	INW0382_T1004	SPLUNGE CREEK - UNNAMED TRIBUTARY	E. COLI	2006	12
WHITE RIVER, WEST FORK	51202030802	CLAY	INW0392_00	SPLUNGE CREEK- CUTOFF/LITTLE SLOUGH	INW0382_T1005	SPLUNGE CREEK - UNNAMED TRIBUTARY	E. COLI	2006	12
WHITE RIVER, WEST FORK	51202030803	CLAY	INW0392_00	SPLUNGE CREEK- CUTOFF/LITTLE SLOUGH	INW0383_01	EEL RIVER	E. COLI	2006	12
WHITE RIVER, WEST FORK	51202030803	CLAY	INW0393_T1014	EEL RIVER	INW0383_01	EEL RIVER	E. COLI	2006	12

BASIN	Hydrologic Unit Code	COUNTY	Assessment Unit ID (Approved TMDL)	Assessment Unit Name (Approved TMDL)	Assessment Unit ID (Updated)	Assessment Unit Name (Updated)	Cause of Impairment	IR Cycle	TMDL Key
WHITE RIVER, WEST FORK	51202030804	CLAY	INW0395_T1019	CONNELLY DITCH- HEADWATERS	INW0384_01	EEL RIVER - UNNAMED TRIBUTARY	E. COLI	2006	12
WHITE RIVER, WEST FORK	51202030804	CLAY	INW0396_T1020	CONNELLY DITCH	INW0384_01	EEL RIVER - UNNAMED TRIBUTARY	E. COLI	2006	12
WHITE RIVER, WEST FORK	51202030804	CLAY	INW0396_00	CLAY CITY TRIB	INW0384_T1004	EEL RIVER - UNNAMED TRIBUTARY	E. COLI	2006	12
WHITE RIVER, WEST FORK	51202030805	CLAY	INW0394_T1016	EEL RIVER	INW0385_01	EEL RIVER	E. COLI	2006	12
WHITE RIVER, WEST FORK	51202030805	CLAY	INW0397_T1018	EEL RIVER	INW0385_01	EEL RIVER	E. COLI	2006	12
WHITE RIVER, WEST FORK	51202030806	OWEN	INW039A_T1021	LICK CREEK	INW0386_01	LICK CREEK	E. COLI	2006	12
WHITE RIVER, WEST FORK	51202030807	OWEN	INW039B_T1022	LICK CREEK	INW0387_01	LICK CREEK	E. COLI	2006	12
WHITE RIVER, WEST FORK	51202030808	GREENE	INW0399_00	LAGOON CREEK-HOWESVILLE DITCH	INW0388_01	LAGOON CREEK	E. COLI	2006	12
WHITE RIVER, WEST FORK	51202030808	GREENE	INW0399_00	LAGOON CREEK-HOWESVILLE DITCH	INW0388_T1001	HOWESVILLE DITCH	E. COLI	2006	12
WHITE RIVER, WEST FORK	51202030808	GREENE	INW0399_00	LAGOON CREEK-HOWESVILLE DITCH	INW0388_T1005	HOWESVILLE DITCH - UNNAMED TRIBUTARY	E. COLI	2006	12
WHITE RIVER, WEST FORK	51202030809	CLAY	INW0398_T1015	EEL RIVER	INW0389_01	EEL RIVER	E. COLI	2006	12
WHITE RIVER, WEST FORK	51202030809	CLAY	INW0398_T1017	WABASH & ERIE CANAL	INW0389_02	EEL RIVER	E. COLI	2006	12
WHITE RIVER, WEST FORK	51202030810	GREENE	INW039C_T1023	LICK CREEK	INW038A_02	LICK CREEK	E. COLI	2006	12
WHITE RIVER, WEST FORK	51202030810	OWEN	INW039C_00	NEED/BRUSH CREEK AND OTHER TRIBUTARYS	INW038A_T1002	EEL RIVER	E. COLI	2006	12
WHITE RIVER, WEST FORK	51202030810	OWEN	INW039C_00	NEED/BRUSH CREEK AND OTHER TRIBUTARYS	INW038A_T1003	BEECH CREEK	E. COLI	2006	12

BASIN	Hydrologic Unit Code	COUNTY	Assessment Unit ID (Approved TMDL)	Assessment Unit Name (Approved TMDL)	Assessment Unit ID (Updated)	Assessment Unit Name (Updated)	Cause of Impairment	IR Cycle	TMDL Key
WHITE RIVER, WEST FORK	51202030810	OWEN	INW039C_00	NEED/BRUSH CREEK AND OTHER TRIBUTARYS	INW038A_T1004	BRUSH CREEK	E. COLI	2006	12
WHITE RIVER, WEST FORK	51202030810	OWEN	INW039C_T1024	EEL RIVER	INW038A_01	EEL RIVER	E. COLI	2006	12
WHITE RIVER, WEST FORK	51202030811	GREENE	INW039D_T1025	EEL RIVER	INW038B_01	EEL RIVER	E. COLI	2006	12
WHITE RIVER, WEST FORK	51202030501	HENDRICKS	INW0363_00	EAST FORK MILL CREEK- HEADWATERS	INW0351_01	MILL CREEK, EAST FORK	E. COLI	2006	13
WHITE RIVER, WEST FORK	51202030501	HENDRICKS	INW0364_00	EAST FORK MILL CREEK-LOWER	INW0351_02	MILL CREEK, EAST FORK	E. COLI	2006	13
WHITE RIVER, WEST FORK	51202030502	HENDRICKS	INW0361_T1010	MILL CREEK-HEADWATERS (HENDRICKS)	INW0352_01	MILL CREEK	E. COLI	2006	13
WHITE RIVER, WEST FORK	51202030502	HENDRICKS	INW0362_T1011	MILL CREEK	INW0352_01	MILL CREEK	E. COLI	2006	13
WHITE RIVER, WEST FORK	51202030502	HENDRICKS	INW0362_00	CRITTENDEN CREEK	INW0352_T1002	CRITTENDEN CREEK	E. COLI	2006	13
WHITE RIVER, WEST FORK	51202030503	HENDRICKS	INW0365_T1012	MILL CREEK	INW0353_01	MILL CREEK	E. COLI	2006	13
WHITE RIVER, WEST FORK	51202030503	HENDRICKS	INW0365_00	SALLUST BRANCH TRIBUTARYS	INW0353_01	MILL CREEK	E. COLI	2006	13
WHITE RIVER, WEST FORK	51202030503	HENDRICKS	INW0365_00	SALLUST BRANCH TRIBUTARYS	INW0353_T1001	MILL CREEK - UNNAMED TRIBUTARY	E. COLI	2006	13
WHITE RIVER, WEST FORK	51202030503	HENDRICKS	INW0365_00	SALLUST BRANCH TRIBUTARYS	INW0353_T1002	MILL CREEK - UNNAMED TRIBUTARY	E. COLI	2006	13
WHITE RIVER, WEST FORK	51202030503	HENDRICKS	INW0365_00	SALLUST BRANCH TRIBUTARYS	INW0353_T1003	MILL CREEK - UNNAMED TRIBUTARY	E. COLI	2006	13
WHITE RIVER, WEST FORK	51202030503	HENDRICKS	INW0365_00	SALLUST BRANCH TRIBUTARYS	INW0353_T1004	MILL CREEK - UNNAMED TRIBUTARY	E. COLI	2006	13
WHITE RIVER, WEST FORK	51202030503	PUTNAM	INW0365_00	SALLUST BRANCH TRIBUTARYS	INW0353_T1005	MILL CREEK - UNNAMED TRIBUTARY	E. COLI	2006	13

BASIN	Hydrologic Unit Code	COUNTY	Assessment Unit ID (Approved TMDL)	Assessment Unit Name (Approved TMDL)	Assessment Unit ID (Updated)	Assessment Unit Name (Updated)	Cause of Impairment	IR Cycle	TMDL Key
WHITE RIVER, WEST FORK	51202030504	HENDRICKS	INW0366_00	MUD CREEK-HEADWATERS (HENDRICKS)	INW0354_01	MUD CREEK	E. COLI	2006	13
WHITE RIVER, WEST FORK	51202030504	MORGAN	INW0367_00	MUD CREEK-LOWER (HENDRICKS)	INW0354_02	MUD CREEK	E. COLI	2006	13
WHITE RIVER, WEST FORK	51202030511	OWEN	INW036G_00	DOE CREEK-FERGUSON BRANCH	INW035B_T1005	DOE CREEK - UNNAMED TRIBUTARY	E. COLI	2006	13
WHITE RIVER, WEST FORK	51202030511	PUTNAM	INW036G_00	DOE CREEK-FERGUSON BRANCH	INW035B_01	DOE CREEK	E. COLI	2006	13
WHITE RIVER, WEST FORK	51202030511	PUTNAM	INW036G_00	DOE CREEK-FERGUSON BRANCH	INW035B_T1002	FERGUSON BRANCH	E. COLI	2006	13
WHITE RIVER, WEST FORK	51202030511	PUTNAM	INW036G_00	DOE CREEK-FERGUSON BRANCH	INW035B_T1003	FERGUSON BRANCH - UNNAMED TRIBUTARY	E. COLI	2006	13
WHITE RIVER, WEST FORK	51202030512	OWEN	INW036F_00	MILL CREEK-UPSTREAM CAGLES MILL LAKE	INW035C_01	MILL CREEK	E. COLI	2006	13
WHITE RIVER, WEST FORK	51202020904	KNOX	INW0295_00	ROBERSON DITCH WITH INDIAN AND FLAT CREEK TRIBUTARIES	INW0294_01	ROBERSON DITCH	E. COLI	2006	14
WHITE RIVER, WEST FORK	51202020904	KNOX	INW0295_00	ROBERSON DITCH WITH INDIAN AND FLAT CREEK TRIBUTARIES	INW0294_T1001	FLAT CREEK	E. COLI	2006	14
WHITE RIVER, WEST FORK	51202020905	KNOX	INW0294_T1041	KESSINGER DITCH	INW0295_01	KESSINGER DITCH	E. COLI	2006	14
WHITE RIVER, WEST FORK	51202020906	KNOX	INW0297_T1043	KESSINGER DITCH	INW0296_01	POND CREEK	E. COLI	2006	14
WHITE RIVER, WEST FORK	51202020906	KNOX	INW0296_00	OPOSSUM BRANCH/STEEN DT/REEL CR	INW0296_T1001	OPOSSUM BRANCH	E. COLI	2006	14
WHITE RIVER, WEST FORK	51202020906	KNOX	IWN0296_T1042	KESSINGER DITCH	INW0296_01	POND CREEK	E. COLI	2006	14
WHITE RIVER, WEST FORK	51202020501	MARTIN	INW0256_T1030	FIRST CREEK	INW0251_01	FIRST CREEK	E. COLI	2005	15
WHITE RIVER, WEST FORK	51202020501	MARTIN	INW0255_00	FIRST CREEK-LAKE GREENWOOD INLET STREAMS	INW0251_T1001	FIRST CREEK	E. COLI	2005	15

BASIN	Hydrologic Unit Code	COUNTY	Assessment Unit ID (Approved TMDL)	Assessment Unit Name (Approved TMDL)	Assessment Unit ID (Updated)	Assessment Unit Name (Updated)	Cause of Impairment	IR Cycle	TMDL Key
WHITE RIVER, WEST FORK	51202020501	MARTIN	INW0255_00	FIRST CREEK-LAKE GREENWOOD INLET STREAMS	INW0251_T1002	INLET TO GREENWOOD LAKE	E. COLI	2005	15
WHITE RIVER, WEST FORK	51202020501	MARTIN	INW0256_00	FIRST CREEK-UNNAMED TRIBUTARY	INW0251_T1004	FIRST CREEK - UNNAMED TRIBUTARY	E. COLI	2005	15
WHITE RIVER, WEST FORK	51202020503	DAVIESS	INW0257_T1031	FIRST CREEK	INW0253_01	FIRST CREEK	E. COLI	2005	15
WHITE RIVER, WEST FORK	51202020503	DAVIESS	INW0257_T1030	FIRST CREEK-ROCKY BRANCH AND OTHER TRIBUTARIES	INW0253_02	FIRST CREEK	E. COLI	2005	15
WHITE RIVER, WEST FORK	51202020503	DAVIESS	INW0257_T1031	FIRST CREEK	INW0253_02	FIRST CREEK	E. COLI	2005	15
WHITE RIVER, WEST FORK	51202020503	DAVIESS	INW0257_00	FIRST CREEK-UNNAMED TRIBUTARYS	INW0253_T1001	FIRST CREEK - UNNAMED TRIBUTARY	E. COLI	2005	15
WHITE RIVER, WEST FORK	51202020503	GREENE	INW0257_T1030	FIRST CREEK-ROCKY BRANCH AND OTHER TRIBUTARIES	INW0253_03	FIRST CREEK	E. COLI	2005	15
WHITE RIVER, WEST FORK	51202020503	GREENE	INW0257_T1031	FIRST CREEK-ROCKY BRANCH AND OTHER TRIBUTARIES	INW0253_03	FIRST CREEK	E. COLI	2005	15
WHITE RIVER, WEST FORK	51202020503	GREENE	INW0257_T1030	FIRST CREEK-ROCKY BRANCH AND OTHER TRIBUTARIES	INW0253_T1003	FIRST CREEK - UNNAMED TRIBUTARY	E. COLI	2005	15
WHITE RIVER, WEST FORK	51202011601	JOHNSON	INW01H3_T1098	BEAR CREEK	INW01G1_T1005	BEAR CREEK	E. COLI	2006	16
WHITE RIVER, WEST FORK	51202011601	JOHNSON	INW01H1_T1098	INDIAN CREEK - UNNAMED TRIBUTARIES	INW01G1_01	INDIAN CREEK	E. COLI	2006	16
WHITE RIVER, WEST FORK	51202011601	JOHNSON	INW01H1_T1096	LICK CREEK AND UNNAME TRIBUTARIES TO INDIAN CREE	INW01G1_01	INDIAN CREEK	E. COLI	2006	16
WHITE RIVER, WEST FORK	51202011601	JOHNSON	INW01H1_T1097	INDIAN CREEK ABOVE LAMB LAKE	INW01G1_01	INDIAN CREEK	E. COLI	2006	16
WHITE RIVER, WEST FORK	51202011601	JOHNSON	INW01H1_T1099	INDIAN CREEK BELOW LAMB LAKE	INW01G1_01	INDIAN CREEK	E. COLI	2006	16
WHITE RIVER, WEST FORK	51202011601	JOHNSON	INW01H2_00	GOOSE CREEK	INW01G1_T1003	GOOSE CREEK	E. COLI	2006	16

BASIN	Hydrologic Unit Code	COUNTY	Assessment Unit ID (Approved TMDL)	Assessment Unit Name (Approved TMDL)	Assessment Unit ID (Updated)	Assessment Unit Name (Updated)	Cause of Impairment	IR Cycle	TMDL Key
WHITE RIVER, WEST FORK	51202011601	JOHNSON	INW01H2_T1097	BARNES CREEK AND UNNAMED TRIBUTARY TO INDIAN CREEK	INW01G1_T1004	BARNES CREEK	E. COLI	2006	16
WHITE RIVER, WEST FORK	51202011601	MORGAN	INW01H3_T1099	INDIAN CREEK	INW01G1_02	INDIAN CREEK	E. COLI	2006	16
WHITE RIVER, WEST FORK	51202011601	MORGAN	INW01H3_T1096	INDIAN CREEK - UNNAMED TRIBUTARIES	INW01G1_02	INDIAN CREEK	E. COLI	2006	16
WHITE RIVER, WEST FORK	51202011601	MORGAN	INW01H2_T1098	INDIAN CREEK	INW01G1_02	INDIAN CREEK	E. COLI	2006	16
WHITE RIVER, WEST FORK	51202011601	MORGAN	INW01H3_T1097	LONG RUN CREEK	INW01G1_T1006	LONG RUN	E. COLI	2006	16
WHITE RIVER, WEST FORK	51202011602	MORGAN	INW01H5_T1101	INDIAN CREEK	INW01G2_01	INDIAN CREEK	E. COLI	2006	16
WHITE RIVER, WEST FORK	51202011602	MORGAN	INW01H4_T1100	INDIAN CREEK	INW01G2_01	INDIAN CREEK	E. COLI	2006	16
WHITE RIVER, WEST FORK	51202011602	MORGAN	INW01H4_T1101	CROOKED CREEK	INW01G2_01	INDIAN CREEK	E. COLI	2006	16
WHITE RIVER, WEST FORK	51202011602	MORGAN	INW01H4_T1102	PIKE CREEK	INW01G2_T1003	PIKE CREEK	E. COLI	2006	16
WHITE RIVER, WEST FORK	51202011602	MORGAN	INW01H4_00	OLIVER CREEK AND UNNAMED TRIBUTARY	INW01G2_T1004	OLIVER CREEK	E. COLI	2006	16
WHITE RIVER, WEST FORK	51202011602	MORGAN	INW01H5_T1103	SEDWICK DITCH	INW01G2_T1006	INDIAN TRACE CREEK	E. COLI	2006	16
WHITE RIVER, WEST FORK	51202011602	MORGAN	INW01H5_00	CAMP CREEK	INW01G2_T1007	CAMP CREEK	E. COLI	2006	16
WHITE RIVER, WEST FORK	51202011603	MONROE	INW01H6_T1101	ROBERTSON CREEK	INW01G3_T1002	ROBERTSON CREEK	E. COLI	2006	16
WHITE RIVER, WEST FORK	51202011603	MORGAN	INW01H6_T1102	INDIAN CREEK	INW01G3_01	INDIAN CREEK	E. COLI	2006	16
WHITE RIVER, WEST FORK	51202011603	MORGAN	INW01H6_T1103	INDIAN CREEK - UNNAMED TRIBUTARIES	INW01G3_01	INDIAN CREEK	E. COLI	2006	16

BASIN	Hydrologic Unit Code	COUNTY	Assessment Unit ID (Approved TMDL)	Assessment Unit Name (Approved TMDL)	Assessment Unit ID (Updated)	Assessment Unit Name (Updated)	Cause of Impairment	IR Cycle	TMDL Key
WHITE RIVER, WEST FORK	51202011603	MORGAN	INW01H7_T1101	INDIAN CREEK - UNNAMED TRIBUTARIES	INW01G3_02	INDIAN CREEK	E. COLI	2006	16
WHITE RIVER, WEST FORK	51202011603	MORGAN	INW01H7_T1103	INDIAN CREEK	INW01G3_02	INDIAN CREEK	E. COLI	2006	16
WHITE RIVER, WEST FORK	51202011603	MORGAN	INW01H6_T1103	INDIAN CREEK - UNNAMED TRIBUTARIES	INW01G3_T1001	INDIAN TRACE CREEK - UNNAMED TRIBUTARY	E. COLI	2006	16
WHITE RIVER, WEST FORK	51202011603	MORGAN	INW01H7_00	SAND CREEK AND UNNAMED TRIBUTARY	INW01G3_T1003	SAND CREEK	E. COLI	2006	16
WHITE RIVER, WEST FORK	51202011603	MORGAN	INW01H7_T1102	SARTOR DITCH	INW01G3_T1004	SARTOR DITCH	E. COLI	2006	16
WHITE RIVER, WEST FORK	51202011402	JOHNSON	INW01E3_M1079	WHITE RIVER	INW01C6_02	PLEASANT RUN CREEK	E. COLI	2006	17
WHITE RIVER, WEST FORK	51202011402	JOHNSON	INW01E3_M1079	WHITE RIVER	INW01E2_01	WHITE RIVER	E. COLI	2006	17
WHITE RIVER, WEST FORK	51202011402	MARION	INW01E3_M1079	WHITE RIVER	INW01C5_03	WHITE RIVER	E. COLI	2006	17
WHITE RIVER, WEST FORK	51202011402	MORGAN	INW01E3_M1079	WHITE RIVER	INW01E2_02	WHITE RIVER	E. COLI	2006	17
WHITE RIVER, WEST FORK	51202011406	MORGAN	INW01EE_00	CLEAR CREEK- EAST/WEST/GRASSY FORKS	INW01E6_01	CLEAR CREEK	E. COLI	2006	17
WHITE RIVER, WEST FORK	51202011406	MORGAN	INW01EE_00	CLEAR CREEK- EAST/WEST/GRASSY FORKS	INW01E6_T1001	CLEAR CREEK, EAST FORK	E. COLI	2006	17
WHITE RIVER, WEST FORK	51202011406	MORGAN	INW01EE_00	CLEAR CREEK- EAST/WEST/GRASSY FORKS	INW01E6_T1003	GRASSY FORK	E. COLI	2006	17
WHITE RIVER, WEST FORK	51202011407	MORGAN	INW01E6_M1081	WHITE RIVER	INW01E7_02	WHITE RIVER	E. COLI	2006	17
WHITE RIVER, WEST FORK	51202011407	MORGAN	INW01E4_M1080	WHITE RIVER	INW01E7_02	WHITE RIVER	E. COLI	2006	17
WHITE RIVER, WEST FORK	51202011407	MORGAN	INW01ED_M1082	WHITE RIVER-HENDERSON BRIDGE	INW01E7_03	WHITE RIVER	E. COLI	2006	17

BASIN	Hydrologic Unit Code	COUNTY	Assessment Unit ID (Approved TMDL)	Assessment Unit Name (Approved TMDL)	Assessment Unit ID (Updated)	Assessment Unit Name (Updated)	Cause of Impairment	IR Cycle	TMDL Key
WHITE RIVER, WEST FORK	51202011501	MORGAN	INW01G2_00	SYCAMORE CREEK	INW01F1_01	SYCAMORE CREEK	E. COLI	2006	17
WHITE RIVER, WEST FORK	51202011501	MORGAN	INW01G2_00	SYCAMORE CREEK	INW01F1_02	SYCAMORE CREEK	E. COLI	2006	17
WHITE RIVER, WEST FORK	51202011501	MORGAN	INW01G2_00	SYCAMORE CREEK	INW01F1_03	SYCAMORE CREEK	E. COLI	2006	17
WHITE RIVER, WEST FORK	51202011501	MORGAN	INW01G2_00	SYCAMORE CREEK	INW01F1_T1002	DRY FORK	E. COLI	2006	17
WHITE RIVER, WEST FORK	51202011503	MORGAN	INW01G1_M1092	WHITE RIVER	INW01F3_01	WHITE RIVER	E. COLI	2006	17
WHITE RIVER, WEST FORK	51202011503	MORGAN	INW01G3_M1093	WHITE RIVER	INW01F3_02	WHITE RIVER	E. COLI	2006	17
WHITE RIVER, WEST FORK	51202011503	MORGAN	INW01G6_M1094	WHITE RIVER	INW01F3_02	WHITE RIVER	E. COLI	2006	17
WHITE RIVER, WEST FORK	51202011503	MORGAN	INW01G6_M1094	WHITE RIVER	INW01F3_03	WHITE RIVER	E. COLI	2006	17
WHITE RIVER, WEST FORK	51202011503	MORGAN	INW01G3_00	HIGHLAND CREEK	INW01F3_T1002	HIGHLAND CREEK	E. COLI	2006	17
WHITE RIVER, WEST FORK	51202011702	MORGAN	INW01J3_M1104	WHITE RIVER-PARAGON BRIDGE	INW01H2_01	WHITE RIVER	E. COLI	2006	17
WHITE RIVER, WEST FORK	51202011703	MORGAN	INW01J6_M1105	WHITE RIVER	INW01H3_01	WHITE RIVER	E. COLI	2006	17
WHITE RIVER, WEST FORK	51202011704	MONROE	INW01J9_M1106	WHITE RIVER	INW01H4_01	WHITE RIVER	E. COLI	2006	17
WHITE RIVER, WEST FORK	51202020202	OWEN	INW0221_M1009	WEST FORK WHITE RIVER	INW0222_01	WHITE RIVER	E. COLI	2006	17
WHITE RIVER, WEST FORK	51202020203	OWEN	INW0223_M1010	WHITE RIVER - FALL CREEK/MCCORMICKS CREEK	INW0223_01	WHITE RIVER	E. COLI	2006	17
WHITE RIVER, WEST FORK	51202020203	OWEN	INW0223_T1018	MCCORMICKS CREEK	INW0223_T1003	MCCORMICKS CREEK	E. COLI	2006	17

BASIN	Hydrologic Unit Code	COUNTY	Assessment Unit ID (Approved TMDL)	Assessment Unit Name (Approved TMDL)	Assessment Unit ID (Updated)	Assessment Unit Name (Updated)	Cause of Impairment	IR Cycle	TMDL Key
WHITE RIVER, WEST FORK	51202020204	OWEN	INW0225_00	RATTLESNAKE CREEK	INW0224_01	RATTLESNAKE CREEK	E. COLI	2006	17
WHITE RIVER, WEST FORK	51202020204	OWEN	INW0225_T1059	RATTLESNAKE CREEK	INW0224_02	RATTLESNAKE CREEK	E. COLI	2006	17
WHITE RIVER, WEST FORK	51202020204	OWEN	INW0225_00	RATTLESNAKE CREEK	INW0224_02	RATTLESNAKE CREEK	E. COLI	2006	17
WHITE RIVER, WEST FORK	51202020205	OWEN	INW0224_M1011	WEST FORK WHITE RIVER	INW0225_01	WHITE RIVER	E. COLI	2006	17
WHITE RIVER, WEST FORK	51202020206	OWEN	INW0227_00	RACCOON CREEK - LITTLE RACCOON CREEK	INW0226_02	LITTLE RACCOON CREEK	E. COLI	2006	17
WHITE RIVER, WEST FORK	51202020206	OWEN	INW0227_00	RACCOON CREEK - LITTLE RACCOON CREEK	INW0226_01	RACCOON CREEK	E. COLI	2006	17
WHITE RIVER, WEST FORK	51202020207	GREENE	INW0228_00	RACCOON CREEK - LICK CREEK	INW0227_T1001	LICK CREEK	E. COLI	2006	17
WHITE RIVER, WEST FORK	51202020207	OWEN	INW0228_00	RACCOON CREEK - LICK CREEK	INW0227_01	RACCOON CREEK	E. COLI	2006	17
WHITE RIVER, WEST FORK	51202020207	OWEN	INW0228_00	RACCOON CREEK - LICK CREEK	INW0227_02	RACCOON CREEK	E. COLI	2006	17
WHITE RIVER, WEST FORK	51202020208	OWEN	INW022A_T1025	EAST FORK FISH CREEK	INW0228_01	FISH CREEK, EAST FORK	E. COLI	2006	17
WHITE RIVER, WEST FORK	51202020208	OWEN	INW022A_00	EAST FORK FISH CREEK	INW0228_01	FISH CREEK, EAST FORK	E. COLI	2006	17
WHITE RIVER, WEST FORK	51202020209	OWEN	INW022C_00	FISH CREEK	INW0229_01	FISH CREEK	E. COLI	2006	17
WHITE RIVER, WEST FORK	51202020209	OWEN	INW022E_00	FISH CREEK	INW0229_02	FISH CREEK	E. COLI	2006	17
WHITE RIVER, WEST FORK	51202020209	OWEN	INW022D_00	FISH CREEK	INW0229_02	FISH CREEK	E. COLI	2006	17
WHITE RIVER, WEST FORK	51202020209	OWEN	INW022C_00	FISH CREEK	INW0229_T1001	LICK CREEK	E. COLI	2006	17

BASIN	Hydrologic Unit Code	COUNTY	Assessment Unit ID (Approved TMDL)	Assessment Unit Name (Approved TMDL)	Assessment Unit ID (Updated)	Assessment Unit Name (Updated)	Cause of Impairment	IR Cycle	TMDL Key
WHITE RIVER, WEST FORK	51202020209	OWEN	INW022D_00	FISH CREEK	INW0229_T1002	FISH CREEK - UNNAMED TRIBUTARY	E. COLI	2006	17
WHITE RIVER, WEST FORK	51202020209	OWEN	INW022E_00	FISH CREEK	INW0229_T1004	MACK CREEK	E. COLI	2006	17
WHITE RIVER, WEST FORK	51202020210	OWEN	INW0226_M1012	WHITE RIVER - MILL CREEK/GOOSE CREEK	INW022A_01	WHITE RIVER	E. COLI	2006	17
WHITE RIVER, WEST FORK	51202020210	OWEN	INW0229_M1013	WHITE RIVER - JACK CREEK	INW022A_01	WHITE RIVER	E. COLI	2006	17
WHITE RIVER, WEST FORK	51202020211	GREENE	INW022F_M1061	WHITE RIVER - BUCKHALL CREEK/GOOSE CREEK	INW022B_01	WHITE RIVER	E. COLI	2006	17
WHITE RIVER, EAST FORK	51202050101	HENRY	INW0512_00	FLATROCK RIVER-ARMS NO. 1 & 2	INW0511_01	FLATROCK RIVER	E. COLI	2006	18
WHITE RIVER, EAST FORK	51202050101	HENRY	INW0511_00	FLATROCK RIVER-WILBUR WRIGHT CREEK	INW0511_01	FLATROCK RIVER	E. COLI	2006	18
WHITE RIVER, EAST FORK	51202050101	HENRY	INW0513_00	FLATROCK RIVER-MUD RUN	INW0511_01	FLATROCK RIVER	E. COLI	2006	18
WHITE RIVER, EAST FORK	51202050101	HENRY	INW0513_00	FLATROCK RIVER-MUD RUN	INW0511_T1003	MUD RUN	E. COLI	2006	18
WHITE RIVER, EAST FORK	51202050102	HENRY	INW0514_00	FLATROCK RIVER-ROCK BRANCH	INW0512_01	FLATROCK RIVER	E. COLI	2006	18
WHITE RIVER, EAST FORK	51202050102	HENRY	INW0516_T1001	FLATROCK RIVER-APPLEBUTTER CREEK	INW0512_01	FLATROCK RIVER	E. COLI	2006	18
WHITE RIVER, EAST FORK	51202050102	HENRY	INW0515_00	FLATROCK RIVER-ABOVE US40	INW0512_01	FLATROCK RIVER	E. COLI	2006	18
WHITE RIVER, EAST FORK	51202050102	HENRY	INW0514_00	FLATROCK RIVER-ROCK BRANCH	INW0512_T1001	MERCER DITCH	E. COLI	2006	18
WHITE RIVER, EAST FORK	51202050102	RUSH	INW0517_00	NORTHEAST TRIBUTARY (LEWISVILLE)	INW0512_T1002	FLATROCK RIVER - UNNAMED TRIBUTARY	E. COLI	2006	18
WHITE RIVER, EAST FORK	51202050103	RUSH	INW051C_00	SHAWNEE CREEK-LOWER	INW0513_01	SHAWNEE, NORTH FORK	E. COLI	2006	18

BASIN	Hydrologic Unit Code	COUNTY	Assessment Unit ID (Approved TMDL)	Assessment Unit Name (Approved TMDL)	Assessment Unit ID (Updated)	Assessment Unit Name (Updated)	Cause of Impairment	IR Cycle	TMDL Key
WHITE RIVER, EAST FORK	51202050103	RUSH	INW051C_00	SHAWNEE CREEK-LOWER	INW0513_T1002	KIRKPATRICK DITCH	E. COLI	2006	18
WHITE RIVER, EAST FORK	51202050104	RUSH	INW0518_T1002	FLATROCK RIVER	INW0514_02	FLATROCK RIVER	E. COLI	2006	18
WHITE RIVER, EAST FORK	51202050104	RUSH	INW051D_T1003	FLATROCK RIVER-PLUM CREEK CHURCH	INW0514_02	FLATROCK RIVER	E. COLI	2006	18
WHITE RIVER, EAST FORK	51202050104	RUSH	INW0518_00	MILLS DITCH AND OTHER TRIBUTARYS	INW0514_T1002	PRINE DITCH	E. COLI	2006	18
WHITE RIVER, EAST FORK	51202050104	RUSH	INW0519_00	WIKOFF DITCH	INW0514_T1003	WIKOFF DITCH	E. COLI	2006	18
WHITE RIVER, EAST FORK	51202050104	RUSH	INW0518_T1002	FLATROCK RIVER	INW0514_01	FLATROCK RIVER	E. COLI	2006	18
WHITE RIVER, EAST FORK	51202050303	SHELBY	INW054E_00	CONNS CREEK-MOUTH (VALLEY CHURCH)	INW0533_01	CONNS CREEK	E. COLI	2006	18
WHITE RIVER, EAST FORK	51202050401	RUSH	INW0524_00	BEN DAVIS CREEK	INW0541_01	DAVIS CREEK	E. COLI	2006	18
WHITE RIVER, EAST FORK	51202050401	RUSH	INW0524_00	BEN DAVIS CREEK	INW0541_T1001	DAVIS CREEK - UNNAMED TRIBUTARY	E. COLI	2006	18
WHITE RIVER, EAST FORK	51202050401	RUSH	INW0524_00	BEN DAVIS CREEK	INW0541_T1002	DAVIS CREEK, NORTH BRANCH	E. COLI	2006	18
WHITE RIVER, EAST FORK	51202050402	RUSH	INW0523_T1005	FLATROCK RIVER-COVERED BRIDGES	INW0542_01	FLATROCK RIVER	E. COLI	2006	18
WHITE RIVER, EAST FORK	51202050402	RUSH	INW0521_T1004	FLATROCK RIVER-GRAVEL PITS	INW0542_01	FLATROCK RIVER	E. COLI	2006	18
WHITE RIVER, EAST FORK	51202050402	RUSH	INW0525_T1006	FLATROCK RIVER	INW0542_02	FLATROCK RIVER	E. COLI	2006	18
WHITE RIVER, EAST FORK	51202050402	RUSH	INW0522_00	TURKEY CREEK (RUSH)	INW0542_T1001	TURKEY CREEK	E. COLI	2006	18
WHITE RIVER, EAST FORK	51202050402	RUSH	INW0525_00	ABOVE US52 TRIBUTARYS	INW0542_T1002	FLATROCK RIVER - UNNAMED TRIBUTARY	E. COLI	2006	18

BASIN	Hydrologic Unit Code	COUNTY	Assessment Unit ID (Approved TMDL)	Assessment Unit Name (Approved TMDL)	Assessment Unit ID (Updated)	Assessment Unit Name (Updated)	Cause of Impairment	IR Cycle	TMDL Key
WHITE RIVER, EAST FORK	51202050403	RUSH	INW0526_T1007	FLATROCK RIVER	INW0542_02	FLATROCK RIVER	E. COLI	2006	18
WHITE RIVER, EAST FORK	51202050403	RUSH	INW0526_T1007	FLATROCK RIVER	INW0543_01	FLATROCK RIVER	E. COLI	2006	18
WHITE RIVER, EAST FORK	51202050403	RUSH	INW0526_00	RUSHVILLE TRIBUTARYS	INW0543_T1002	FLATROCK RIVER - UNNAMED TRIBUTARY	E. COLI	2006	18
WHITE RIVER, EAST FORK	51202050403	RUSH	INW0526_00	RUSHVILLE TRIBUTARYS	INW0543_T1003	FLATROCK RIVER - UNNAMED TRIBUTARY	E. COLI	2006	18
WHITE RIVER, EAST FORK	51202050403	RUSH	INW0527_00	EAST TRIBUTARY FLATROCK RIVER	INW0543_T1004	HARRIGAN BRANCH	E. COLI	2006	18
WHITE RIVER, EAST FORK	51202050404	RUSH	INW0528_T1008	FLATROCK RIVER-GAS WELLS	INW0544_01	FLATROCK RIVER	E. COLI	2006	18
WHITE RIVER, EAST FORK	51202050404	RUSH	INW052A_T1009	FLATROCK RIVER	INW0544_01	FLATROCK RIVER	E. COLI	2006	18
WHITE RIVER, EAST FORK	51202050404	RUSH	INW0529_00	BOB CREEK	INW0544_T1001	BOB CREEK	E. COLI	2006	18
WHITE RIVER, EAST FORK	51202050405	DECATUR	INW0543_T1011	FLATROCK RIVER- GERMANTOWN (GAGE)	INW0544_01	FLATROCK RIVER	E. COLI	2006	18
WHITE RIVER, EAST FORK	51202050405	DECATUR	INW0541_T1010	FLATROCK RIVER-ST. OMER	INW0545_01	FLATROCK RIVER	E. COLI	2006	18
WHITE RIVER, EAST FORK	51202050503	SHELBY	INW055E_00	LEWIS CREEK-AT MOUTH	INW0553_02	LEWIS CREEK	E. COLI	2006	18
WHITE RIVER, EAST FORK	51202050601	SHELBY	INW0552_T1013	FLATROCK RIVER-WILLOW PARK	INW0561_01	FLATROCK RIVER	E. COLI	2006	18
WHITE RIVER, EAST FORK	51202050601	SHELBY	INW0551_T1012	FLATROCK RIVER-GENEVA	INW0561_01	FLATROCK RIVER	E. COLI	2006	18
WHITE RIVER, EAST FORK	51202050602	BARTHOLOMEW	INW055H_T1016	FLATROCK RIVER-SEC 9	INW0562_01	FLATROCK RIVER	E. COLI	2006	18
WHITE RIVER, EAST FORK	51202050602	BARTHOLOMEW	INW055G_00	SIDNEY BRANCH	INW0562_T1002	SIDNEY BRANCH	E. COLI	2006	18

BASIN	Hydrologic Unit Code	COUNTY	Assessment Unit ID (Approved TMDL)	Assessment Unit Name (Approved TMDL)	Assessment Unit ID (Updated)	Assessment Unit Name (Updated)	Cause of Impairment	IR Cycle	TMDL Key
WHITE RIVER, EAST FORK	51202050602	BARTHOLOMEW	INW055F_T1014	FLATROCK RIVER-FLATROCK	INW0562_01	FLATROCK RIVER	E. COLI	2006	18
WHITE RIVER, EAST FORK	51202050602	SHELBY	INW055J_00	ENSLEY DITCH	INW0562_T1003	ENSLEY DITCH	E. COLI	2006	18
WHITE RIVER, EAST FORK	51202050603	BARTHOLOMEW	INW055M_00	BIG SLOUGH	INW0563_01	BIG SLOUGH	E. COLI	2006	18
WHITE RIVER, EAST FORK	51202050605	BARTHOLOMEW	INW0568_00	HAW CREEK-COLUMBUS	INW0565_01	HAW CREEK	E. COLI	2006	18
WHITE RIVER, EAST FORK	51202050606	BARTHOLOMEW	INW055K_T1017	FLATROCK RIVER-NORTHCLIFF	INW0566_01	FLATROCK RIVER	E. COLI	2006	18
WHITE RIVER, EAST FORK	51202050606	BARTHOLOMEW	INW055N_T1018	FLATROCK RIVER	INW0566_02	FLATROCK RIVER	E. COLI	2006	18
WHITE RIVER, EAST FORK	51202050606	BARTHOLOMEW	INW055N_00	FLATROCK RIVER-COLUMBUS TRIBUTARYS	INW0566_02	FLATROCK RIVER	E. COLI	2006	18
WHITE RIVER, EAST FORK	51202050606	BARTHOLOMEW	INW055N_00	FLATROCK RIVER-COLUMBUS TRIBUTARYS	INW0566_T1001	FLATROCK RIVER - UNNAMED TRIBUTARY	E. COLI	2006	18
WHITE RIVER, WEST FORK	51202011502	MORGAN	INW01G4_T1095	LAMBS CREEK	INW01F2_01	LAMBS CREEK	E. COLI	2006	19
WHITE RIVER, WEST FORK	51202011502	MORGAN	INW01G5_T1096	LAMBS CREEK	INW01F2_02	LAMBS CREEK	E. COLI	2006	19
WHITE RIVER, WEST FORK	51202011502	MORGAN	INW01G5_00	GOOSE CREEK	INW01F2_T1004	GOOSE CREEK	E. COLI	2006	19
WHITE RIVER, WEST FORK	51202020101	BROWN	INW0211_T1001	BEANBLOSSOM CREEK	INW0211_02	BEANBLOSSOM CREEK	E. COLI	2008	20
WHITE RIVER, WEST FORK	51202020101	BROWN	INW0211_T1001	BEANBLOSSOM CREEK	INW0211_T1003	BEANBLOSSOM CREEK, EAST FORK	E. COLI	2008	20
WHITE RIVER, WEST FORK	51202020101	BROWN	INW0212_00	NORTH BEAR FORK	INW0211_T1005	DUNNAWAY CREEK	E. COLI	2008	20
WHITE RIVER, WEST FORK	51202020101	BROWN	INW0212_00	NORTH BEAR FORK	INW0211_03	BEANBLOSSOM CREEK, NORTH FORK	E. COLI	2008	20

BASIN	Hydrologic Unit Code	COUNTY	Assessment Unit ID (Approved TMDL)	Assessment Unit Name (Approved TMDL)	Assessment Unit ID (Updated)	Assessment Unit Name (Updated)	Cause of Impairment	IR Cycle	TMDL Key
WHITE RIVER, WEST FORK	51202020102	BROWN	INW0213_00	BEANBLOSSUM CREEK	INW0212_01	BEANBLOSSOM CREEK	E. COLI	2008	20
WHITE RIVER, WEST FORK	51202020102	BROWN	INW0213_T1001	LICK CREEK	INW0212_T1001	LICK CREEK	E. COLI	2008	20
WHITE RIVER, WEST FORK	51202020102	BROWN	INW0213_T1002	BELL CREEK (UPSTREAM OF EDWARD LEWIS LAKE)	INW0212_T1001	LICK CREEK	E. COLI	2008	20
WHITE RIVER, WEST FORK	51202020102	BROWN	INW0213_T1004	BEAR CREEK	INW0212_T1003	BEAR CREEK	E. COLI	2008	20
WHITE RIVER, WEST FORK	51202020103	BROWN	INW0214_T1053	BEANBLOSSOM CREEK	INW0213_01	BEANBLOSSOM CREEK	E. COLI	2008	20
WHITE RIVER, WEST FORK	51202020103	MONROE	INW0214_T1053	BEANBLOSSOM CREEK	INW0213_02	BEANBLOSSOM CREEK	E. COLI	2008	20
WHITE RIVER, WEST FORK	51202020104	MONROE	INW0215_T1004	BEANBLOSSOM CREEK	INW0214_01	BEANBLOSSOM CREEK	E. COLI	2008	20
WHITE RIVER, WEST FORK	51202020104	MONROE	INW0215_00	HONEY CREEK	INW0214_T1001	HONEY CREEK	E. COLI	2008	20
WHITE RIVER, WEST FORK	51202020104	MONROE	INW0215_00	HONEY CREEK	INW0214_T1002	HONEY CREEK, EAST FORK	E. COLI	2008	20
WHITE RIVER, WEST FORK	51202020105	MONROE	INW0216_T1005	BEANBLOSSOM CREEK	INW0215_01	BEANBLOSSOM CREEK	E. COLI	2008	20
WHITE RIVER, WEST FORK	51202020106	MONROE	INW0218_T1006	BEANBLOSSOM CREEK	INW0216_01	BEANBLOSSOM CREEK	E. COLI	2008	20
WHITE RIVER, WEST FORK	51202020106	MONROE	INW0218_T1006	BEANBLOSSOM CREEK	INW0216_T1006	STOUT CREEK	E. COLI	2008	20
WHITE RIVER, WEST FORK	51202020107	MONROE	INW0219_T1007	BEANBLOSSOM CREEK	INW0217_01	BEANBLOSSOM CREEK	E. COLI	2008	20
WHITE RIVER, WEST FORK	51202020107	MONROE	INW0219_00	INDIAN CREEK	INW0217_T1001	INDIAN CREEK	E. COLI	2008	20
WHITE RIVER, WEST FORK	51202020108	MONROE	INW021A_T1008	BEANBLOSSOM CREEK	INW0218_01	BEANBLOSSOM CREEK	E. COLI	2008	20

BASIN	Hydrologic Unit Code	COUNTY	Assessment Unit ID (Approved TMDL)	Assessment Unit Name (Approved TMDL)	Assessment Unit ID (Updated)	Assessment Unit Name (Updated)	Cause of Impairment	IR Cycle	TMDL Key
WHITE RIVER, WEST FORK	51202020108	MONROE	INW021A_T1017	JACKS DEFEAT CREEK	INW0218_T1008	JACKS DEFEAT CREEK	E. COLI	2008	20
WHITE RIVER, WEST FORK	51202020202	MONROE	INW0221_00	BIG CREEK/LIMESTONE CREEK TRIBUTARYS	INW0222_T1001	BIG CREEK	E. COLI	2008	20
WHITE RIVER, WEST FORK	51202020202	OWEN	INW0221_00	BIG CREEK/LIMESTONE CREEK TRIBUTARYS	INW0222_T1002	LIMESTONE CREEK	E. COLI	2008	20
WHITE RIVER, WEST FORK	51202020307	GREENE	INW0246_T1023	PLUMMER CREEK	INW0237_01	PLUMMER CREEK	E. COLI	2008	21
WHITE RIVER, WEST FORK	51202020307	GREENE	INW0246_T1023	PLUMMER CREEK	INW0237_02	PLUMMER CREEK	E. COLI	2008	21
WHITE RIVER, WEST FORK	51202020307	GREENE	INW0246_00	BLACK ANKLE CREEK	INW0237_T1001	DRY BRANCH	E. COLI	2008	21
WHITE RIVER, WEST FORK	51202020307	GREENE	INW0246_00	BLACK ANKLE CREEK	INW0237_T1002	BLACK ANKLE CREEK	E. COLI	2008	21
WHITE RIVER, WEST FORK	51202020307	GREENE	INW0246_00	BLACK ANKLE CREEK	INW0237_T1003	BLACK ANKLE CREEK - UNNAMED TRIBUTARY	E. COLI	2008	21
WHITE RIVER, WEST FORK	51202020309	GREENE	INW0249_T1024	PLUMMER CREEK	INW0239_01	PLUMMER CREEK	E. COLI	2008	21
WHITE RIVER, WEST FORK	51202020309	GREENE	INW0249_00	FLYBLOW BR - BURCHAM BR	INW0239_T1001	FLYBLOW BRANCH	E. COLI	2008	21
WHITE RIVER, WEST FORK	51202020309	GREENE	INW0249_00	FLYBLOW BR - BURCHAM BR	INW0239_T1004	LETSINGER BRANCH	E. COLI	2008	21
WHITE RIVER, WEST FORK	51202020309	GREENE	INW0249_00	FLYBLOW BR - BURCHAM BR	INW0239_T1006	BURCHAM BRANCH	E. COLI	2008	21
WHITE RIVER, WEST FORK	51202020309	GREENE	INW0249_00	FLYBLOW BR - BURCHAM BR	INW0239_T1007	PLUMMER CREEK - UNNAMED TRIBUTARY	E. COLI	2008	21
WHITE RIVER, EAST FORK	51202040101	HENRY	INW0413_00	LITTLE BLUE RIVER	INW0411_01	BLUE RIVER	E. COLI	2008	22
WHITE RIVER, EAST FORK	51202040101	HENRY	INW0413_00	LITTLE BLUE RIVER	INW0411_T1004	COLONY CREEK	E. COLI	2008	22

BASIN	Hydrologic Unit Code	COUNTY	Assessment Unit ID (Approved TMDL)	Assessment Unit Name (Approved TMDL)	Assessment Unit ID (Updated)	Assessment Unit Name (Updated)	Cause of Impairment	IR Cycle	TMDL Key
WHITE RIVER, EAST FORK	51202040102	HENRY	INW0412_T1002	BIG BLUE RIVER	INW0412_01	BIG BLUE RIVER	E. COLI	2008	22
WHITE RIVER, EAST FORK	51202040102	HENRY	INW0411_T1001	BIG BLUE RIVER	INW0412_T1003	BIG BLUE RIVER	E. COLI	2008	22
WHITE RIVER, EAST FORK	51202040103	HENRY	INW0414_T1003	BIG BLUE RIVER	INW0413_01	BIG BLUE RIVER	E. COLI	2008	22
WHITE RIVER, EAST FORK	51202040104	HENRY	INW0417_00	DUCK CREEK-DRY FORK	INW0414_01	DUCK CREEK	E. COLI	2008	22
WHITE RIVER, EAST FORK	51202040104	HENRY	INW0417_00	DUCK CREEK-DRY FORK	INW0414_T1005	DRY FORK	E. COLI	2008	22
WHITE RIVER, EAST FORK	51202040104	HENRY	INW0417_00	DUCK CREEK-DRY FORK	INW0414_T1006	GOSLIN CREEK	E. COLI	2008	22
WHITE RIVER, EAST FORK	51202040105	HENRY	INW0419_01	BUCK CREEK (DOWNSTREAM OF BIG BLUE RESERVOIR)1.66	INW0415_01	BUCK CREEK	E. COLI	2008	22
WHITE RIVER, EAST FORK	51202040105	HENRY	INW0419_01	BUCK CREEK (DOWNSTREAM OF BIG BLUE RESERVOIR)1.66	INW0415_02	BUCK CREEK	E. COLI	2008	22
WHITE RIVER, EAST FORK	51202040106	HENRY	INW0415_T1004	BIG BLUE RIVER	INW0416_01	BIG BLUE RIVER	E. COLI	2008	22
WHITE RIVER, EAST FORK	51202040106	HENRY	INW0418_T1005	BIG BLUE RIVER	INW0416_02	BIG BLUE RIVER	E. COLI	2008	22
WHITE RIVER, EAST FORK	51202040107	HENRY	INW041B_00	MONTGOMERY CREEK	INW0417_01	MONTGOMERY CREEK	E. COLI	2008	22
WHITE RIVER, EAST FORK	51202040107	HENRY	INW041B_00	MONTGOMERY CREEK	INW0417_T1001	CENTRAL CREEK	E. COLI	2008	22
WHITE RIVER, EAST FORK	51202040108	HENRY	INW041B_T1006	BIG BLUE RIVER	INW0418_01	BIG BLUE RIVER	E. COLI	2008	22
WHITE RIVER, EAST FORK	51202040108	RUSH	INW041D_T1008	BIG BLUE RIVER	INW0418_02	BIG BLUE RIVER	E. COLI	2008	22
WHITE RIVER, EAST FORK	51202040108	RUSH	INW041C_T1007	BIG BLUE RIVER	INW0418_02	BIG BLUE RIVER	E. COLI	2008	22

BASIN	Hydrologic Unit Code	COUNTY	Assessment Unit ID (Approved TMDL)	Assessment Unit Name (Approved TMDL)	Assessment Unit ID (Updated)	Assessment Unit Name (Updated)	Cause of Impairment	IR Cycle	TMDL Key
WHITE RIVER, EAST FORK	51202040108	RUSH	INW041E_T1009	BIG BLUE RIVER	INW0418_02	BIG BLUE RIVER	E. COLI	2008	22
WHITE RIVER, WEST FORK	51202020301	GREENE	INW0241_T1019	RICHLAND CREEK	INW0231_02	RICHLAND CREEK	E. COLI	2008	23
WHITE RIVER, WEST FORK	51202020301	MONROE	INW0241_T1019	RICHLAND CREEK	INW0231_01	RICHLAND CREEK	E. COLI	2008	23
WHITE RIVER, WEST FORK	51202020301	MONROE	INW0241_T1164	LITTLE RICHLAND CREEK	INW0231_T1002	LITTLE RICHLAND CREEK	E. COLI	2008	23
WHITE RIVER, WEST FORK	51202020302	GREENE	INW0242_T1020	RICHLAND CREEK	INW0232_01	RICHLAND CREEK	E. COLI	2008	23
WHITE RIVER, WEST FORK	51202020302	GREENE	INW0242_T1020	RICHLAND CREEK	INW0232_02	RICHLAND CREEK	E. COLI	2008	23
WHITE RIVER, WEST FORK	51202020304	GREENE	INW0244_00	BEECH CREEK	INW0234_01	BEECH CREEK	E. COLI	2008	23
WHITE RIVER, WEST FORK	51202020304	GREENE	INW0244_00	BEECH CREEK	INW0234_02	BEECH CREEK	E. COLI	2008	23
WHITE RIVER, WEST FORK	51202020305	GREENE	INW0243_T1021	RICHLAND CREEK	INW0235_01	RICHLAND CREEK	E. COLI	2008	23
WHITE RIVER, WEST FORK	51202020308	GREENE	INW0245_T1022	RICHLAND CREEK	INW0238_01	RICHLAND CREEK	E. COLI	2008	23
WHITE RIVER, WEST FORK	51202020308	GREENE	INW0245_01	RITTER BRANCH	INW0238_T1005	RITTER BRANCH	E. COLI	2008	23
WHITE RIVER, WEST FORK	51202020308	GREENE	INW0245_00	ORE BRANCH	INW0238_T1006	ORE BRANCH	E. COLI	2008	23
GREAT LAKES	41000040304	ADAMS	INA0434_00	ST. MARYS RIVER-WILLSHIRE	INA0435_01	ST. MARYS RIVER	E. COLI	2008	24
GREAT LAKES	41000040305	ADAMS	INA0434_00	ST. MARYS RIVER-WILLSHIRE	INA0435_T1001	ST. MARYS RIVER - UNNAMED TRIBUTARY	E. COLI	2008	24
GREAT LAKES	41000040402	ADAMS	INA0443_T1014	GATES DITCH	INA0442_01	GATES DITCH	E. COLI	2008	24
GREAT LAKES	41000040402	ADAMS	INA0443_T1020	WITTMER NO 1 DITCH	INA0442_T1004	HABEGGER DITCH	E. COLI	2008	24
GREAT LAKES	41000040402	ADAMS	INA0443_T1008	HABEGGER DITCH	INA0442_T1004	HABEGGER DITCH	E. COLI	2008	24

BASIN	Hydrologic Unit Code	COUNTY	Assessment Unit ID (Approved TMDL)	Assessment Unit Name (Approved TMDL)	Assessment Unit ID (Updated)	Assessment Unit Name (Updated)	Cause of Impairment	IR Cycle	TMDL Key
GREAT LAKES	41000040402	ADAMS	INA0443_T1019	FARLOW DITCH AND TRIBS	INA0442_T1005	FARLOW DITCH	E. COLI	2008	24
GREAT LAKES	41000040402	ADAMS	INA0443_T1019	FARLOW DITCH AND TRIBS	INA0442_T1006	PEEL DITCH	E. COLI	2008	24
GREAT LAKES	41000040403	ADAMS	INA0442_T1007	BLUE CREEK	INA0443_01	BLUE CREEK	E. COLI	2008	24
GREAT LAKES	41000040403	ADAMS	INA0442_00	BLUE CREEK HEADWATERS (ADAMS)	INA0443_01	BLUE CREEK	E. COLI	2008	24
GREAT LAKES	41000040403	ADAMS	INA0442_00	BLUE CREEK HEADWATERS (ADAMS)	INA0443_T1001	FUCH DITCH	E. COLI	2008	24
GREAT LAKES	41000040404	ADAMS	INA0444_00	LITTLE BLUE CREEK	INA0444_01	LITTLE BLUE CREEK	E. COLI	2008	24
GREAT LAKES	41000040404	ADAMS	INA0444_00	LITTLE BLUE CREEK	INA0444_02	LITTLE BLUE CREEK	E. COLI	2008	24
GREAT LAKES	41000040404	ADAMS	INA0444_00	LITTLE BLUE CREEK	INA0444_T1001	LITTLE BLUE CREEK - UNNAMED TRIBUTARY	E. COLI	2008	24
GREAT LAKES	41000040405	ADAMS	INA0445_T1006	BLUE CREEK	INA0445_01	BLUE CREEK	E. COLI	2008	24
GREAT LAKES	41000040405	ADAMS	INA0445_00	DUER DITCH (ADAMS) AND OTHER TRIBS	INA0445_01	BLUE CREEK	E. COLI	2008	24
GREAT LAKES	41000040405	ADAMS	INA0445_00	DUER DITCH (ADAMS) AND OTHER TRIBS	INA0445_T1001	BLUE CREEK - UNNAMED TRIBUTARY	E. COLI	2008	24
GREAT LAKES	41000040405	ADAMS	INA0445_00	DUER DITCH (ADAMS) AND OTHER TRIBS	INA0445_T1002	DUER DITCH	E. COLI	2008	24
GREAT LAKES	41000040405	ADAMS	INA0445_00	DUER DITCH (ADAMS) AND OTHER TRIBS	INA0445_T1003	BLUE CREEK - UNNAMED TRIBUTARY	E. COLI	2008	24
GREAT LAKES	41000040406	ADAMS	INA0447_00	YELLOW CREEK	INA0446_01	YELLOW CREEK	E. COLI	2008	24
GREAT LAKES	41000040406	ADAMS	INA0447_00	YELLOW CREEK	INA0446_02	YELLOW CREEK	E. COLI	2008	24
GREAT LAKES	41000040406	ADAMS	INA0447_T1002	MARTZ CREEK-RUPPERT DITCH AND UNNAMED TRIBUTARY	INA0446_T1004	MARTZ CREEK	E. COLI	2008	24
GREAT LAKES	41000040406	ADAMS	INA0447_T1002	MARTZ CREEK-RUPPERT DITCH AND UNNAMED TRIBUTARY	INA0446_T1005	RUPPERT DITCH	E. COLI	2008	24
GREAT LAKES	41000040407	ADAMS	INA0448_00	BORUM RUN AND TRIBS	INA0447_01	BORUM RUN	E. COLI	2008	24
GREAT LAKES	41000040407	ADAMS	INA0448_00	BORUM RUN AND TRIBS	INA0447_T1004	BLUHM DITCH	E. COLI	2008	24
GREAT LAKES	41000040407	ADAMS	INA0448_00	BORUM RUN AND TRIBS	INA0447_T1005	HAHNERT DITCH	E. COLI	2008	24

BASIN	Hydrologic Unit Code	COUNTY	Assessment Unit ID (Approved TMDL)	Assessment Unit Name (Approved TMDL)	Assessment Unit ID (Updated)	Assessment Unit Name (Updated)	Cause of Impairment	IR Cycle	TMDL Key
GREAT LAKES	41000040407	ADAMS	INA0448_00	BORUM RUN AND TRIBS	INA0447_T1006	HESSLER DITCH	E. COLI	2008	24
GREAT LAKES	41000040407	ADAMS	INA0448_00	BORUM RUN AND TRIBS	INA0447_T1007	MILLER DITCH	E. COLI	2008	24
GREAT LAKES	41000040408	ADAMS	INA0441_00	ST. MARYS RIVER	INA0448_01	ST. MARYS RIVER	E. COLI	2008	24
GREAT LAKES	41000040408	ADAMS	INA0446_T1015	ST. MARYS RIVER	INA0448_02	ST. MARYS RIVER	E. COLI	2008	24
GREAT LAKES	41000040408	ADAMS	INA0448_T1016	ST. MARYS RIVER	INA0448_03	ST. MARYS RIVER	E. COLI	2008	24
GREAT LAKES	41000040408	ADAMS	INA0449_T1017	ST. MARYS RIVER	INA0448_04	ST. MARYS RIVER	E. COLI	2008	24
GREAT LAKES	41000040408	ADAMS	INA0446_00	PLEASANT MILLS AND TRIBS	INA0448_T1001	ST. MARYS RIVER - UNNAMED TRIBUTARY	E. COLI	2008	24
GREAT LAKES	41000040408	ADAMS	INA0446_00	PLEASANT MILLS AND TRIBS	INA0448_T1002	ST. MARYS RIVER - UNNAMED TRIBUTARY	E. COLI	2008	24
GREAT LAKES	41000040408	ADAMS	INA0446_00	PLEASANT MILLS AND TRIBS	INA0448_T1003	ST. MARYS RIVER - UNNAMED TRIBUTARY	E. COLI	2008	24
GREAT LAKES	41000040408	ADAMS	INA0446_00	PLEASANT MILLS AND TRIBS	INA0448_T1004	ST. MARYS RIVER - UNNAMED TRIBUTARY	E. COLI	2008	24
GREAT LAKES	41000040408	ADAMS	INA0446_00	PLEASANT MILLS AND TRIBS	INA0448_T1005	ST. MARYS RIVER - UNNAMED TRIBUTARY	E. COLI	2008	24
GREAT LAKES	41000040408	ADAMS	INA0448_00	BORUM RUN AND TRIBS	INA0448_T1006	AYERS DITCH	E. COLI	2008	24
GREAT LAKES	41000040408	ADAMS	INA0448_00	BORUM RUN AND TRIBS	INA0448_T1007	BROWN DITCH	E. COLI	2008	24
GREAT LAKES	41000040408	ADAMS	INA0449_00	DECATUR TRIBS	INA0448_T1008	KOOS DITCH	E. COLI	2008	24
GREAT LAKES	41000040408	ADAMS	INA0449_00	DECATUR TRIBS	INA0448_T1009	ST. MARYS RIVER - UNNAMED TRIBUTARY	E. COLI	2008	24
GREAT LAKES	41000040501	ADAMS	INA0452_00	HOLTHOUSE DITCH-KOHNE DITCH	INA0451_01	HOLTHOUSE DITCH	E. COLI	2008	24
GREAT LAKES	41000040501	ADAMS	INA0452_00	HOLTHOUSE DITCH-KOHNE DITCH	INA0451_T1003	KOHNE NUMBER TWO DITCH	E. COLI	2008	24
GREAT LAKES	41000040502	ADAMS	INA0453_T1018	ST. MARYS RIVER	INA0452_01	ST. MARYS RIVER	E. COLI	2008	24
GREAT LAKES	41000040502	ADAMS	INA0453_00	GERKE/WEBER DITCH AND TRIBS	INA0452_T1001	GERKE DITCH	E. COLI	2008	24

BASIN	Hydrologic Unit Code	COUNTY	Assessment Unit ID (Approved TMDL)	Assessment Unit Name (Approved TMDL)	Assessment Unit ID (Updated)	Assessment Unit Name (Updated)	Cause of Impairment	IR Cycle	TMDL Key
GREAT LAKES	41000040502	ADAMS	INA0453_00	GERKE/WEBER DITCH AND TRIBS	INA0452_T1002	WAGNER NUMBER ONE DITCH	E. COLI	2008	24
GREAT LAKES	41000040502	ADAMS	INA0453_00	GERKE/WEBER DITCH AND TRIBS	INA0452_T1003	OHLER BRANCH	E. COLI	2008	24
GREAT LAKES	41000040502	ADAMS	INA0453_00	GERKE/WEBER DITCH AND TRIBS	INA0452_T1004	HOLBROCK DITCH	E. COLI	2008	24
GREAT LAKES	41000040502	ADAMS	INA0453_00	GERKE/WEBER DITCH AND TRIBS	INA0452_T1005	OHLER DITCH	E. COLI	2008	24
GREAT LAKES	41000040502	ADAMS	INA0453_00	GERKE/WEBER DITCH AND TRIBS	INA0452_T1006	GERKE DITCH	E. COLI	2008	24
GREAT LAKES	41000040502	ADAMS	INA0453_00	GERKE/WEBER DITCH AND TRIBS	INA0452_T1007	WEBER DITCH	E. COLI	2008	24
GREAT LAKES	41000040504	ADAMS	INA0454_T1021	ST. MARYS RIVER	INA0454_01	ST. MARYS RIVER	E. COLI	2008	24
GREAT LAKES	41000040504	ALLEN	INA0454_T1012	ST. MARYS RIVER TRIB	INA0454_T1006	ST. MARYS RIVER - UNNAMED TRIBUTARY	E. COLI	2008	24
GREAT LAKES	41000040602	ALLEN	INA0461_T1004	ST. MARYS RIVER	INA0462_01	ST. MARYS RIVER	E. COLI	2008	24
GREAT LAKES	41000040604	ALLEN	INA0463_T1003	ST. MARYS RIVER	INA0464_01	ST. MARYS RIVER	E. COLI	2008	24
GREAT LAKES	41000040604	ALLEN	INA0463_T1003	ST. MARYS RIVER	INA0464_02	ST. MARYS RIVER	E. COLI	2008	24
GREAT LAKES	41000040604	ALLEN	INA0463_00	SNYDER DITCH AND OTHER TRIBS	INA0464_02	ST. MARYS RIVER	E. COLI	2008	24
GREAT LAKES	41000040604	ALLEN	INA0463_T1003	ST. MARYS RIVER	INA0464_03	ST. MARYS RIVER	E. COLI	2008	24
GREAT LAKES	41000040604	ALLEN	INA0463_00	SNYDER DITCH AND OTHER TRIBS	INA0464_T1001	SNYDER DITCH	E. COLI	2008	24
GREAT LAKES	41000040604	ALLEN	INA0463_00	SNYDER DITCH AND OTHER TRIBS	INA0464_T1002	ST. MARYS RIVER - UNNAMED TRIBUTARY	E. COLI	2008	24
GREAT LAKES	41000040604	ALLEN	INA0463_00	SNYDER DITCH AND OTHER TRIBS	INA0464_T1004	ST. MARYS RIVER - UNNAMED TRIBUTARY	E. COLI	2008	24
GREAT LAKES	41000040604	ALLEN	INA0463_00	SNYDER DITCH AND OTHER TRIBS	INA0464_T1005	ST. MARYS RIVER - UNNAMED TRIBUTARY	E. COLI	2008	24

BASIN	Hydrologic Unit Code	COUNTY	Assessment Unit ID (Approved TMDL)	Assessment Unit Name (Approved TMDL)	Assessment Unit ID (Updated)	Assessment Unit Name (Updated)	Cause of Impairment	IR Cycle	TMDL Key
GREAT LAKES	41000040604	ALLEN	INA0463_00	SNYDER DITCH AND OTHER TRIBS	INA0464_T1006	ST. MARYS RIVER - UNNAMED TRIBUTARY	E. COLI	2008	24
GREAT LAKES	41000040605	ALLEN	INA0466_T1011	SPY RUN CREEK	INA0465_01	SPY RUN CREEK	E. COLI	2008	24
GREAT LAKES	41000040605	ALLEN	INA0466_T1012	SPY RUN CREEK-UNNAMED TRIBUTARIES	INA0465_01	SPY RUN CREEK	E. COLI	2008	24
GREAT LAKES	41000040605	ALLEN	INA0466_T1011	SPY RUN CREEK	INA0465_02	SPY RUN CREEK	E. COLI	2008	24
GREAT LAKES	41000040605	ALLEN	INA0466_T1013	LOWTHER NEUHAUS DITCH	INA0465_03	SPY RUN CREEK	E. COLI	2008	24
GREAT LAKES	41000040605	ALLEN	INA0466_T1011	SPY RUN CREEK	INA0465_03	SPY RUN CREEK	E. COLI	2008	24
GREAT LAKES	41000040605	ALLEN	INA0466_T1012	SPY RUN CREEK-UNNAMED TRIBUTARIES	INA0465_T1001	SPY RUN CREEK - UNNAMED TRIBUTARY	E. COLI	2008	24
GREAT LAKES	41000040605	ALLEN	INA0466_T1013	LOWTHER NEUHAUS DITCH	INA0465_T1003	LOWTHER NEUHAUS DITCH	E. COLI	2008	24
GREAT LAKES	41000040605	ALLEN	INA0466_T1014	LOWTHER NEUHAUS DITCH- UNNAMED TRIBUTARY	INA0465_T1003	LOWTHER NEUHAUS DITCH	E. COLI	2008	24
GREAT LAKES	41000040605	ALLEN	INA0466_T1022	ST. MARYS RIVER	INA0466_08	ST. MARYS RIVER	E. COLI	2008	24
GREAT LAKES	41000040606	ALLEN	INA0465_T1002	ST. MARYS RIVER	INA0466_01	ST. MARYS RIVER (FOSTER PARK)	E. COLI	2008	24
GREAT LAKES	41000040606	ALLEN	INA0465_T1002	ST. MARYS RIVER	INA0466_02	ST. MARYS RIVER	E. COLI	2008	24
GREAT LAKES	41000040606	ALLEN	INA0465_T1002	ST. MARYS RIVER	INA0466_03	ST. MARYS RIVER	E. COLI	2008	24
GREAT LAKES	41000040606	ALLEN	INA0465_T1002	ST. MARYS RIVER	INA0466_04	ST. MARYS RIVER	E. COLI	2008	24
GREAT LAKES	41000040606	ALLEN	INA0465_T1002	ST. MARYS RIVER	INA0466_05	ST. MARYS RIVER	E. COLI	2008	24
GREAT LAKES	41000040606	ALLEN	INA0465_T1002	ST. MARYS RIVER	INA0466_06	ST. MARYS RIVER	E. COLI	2008	24
GREAT LAKES	41000040606	ALLEN	INA0465_T1002	ST. MARYS RIVER	INA0466_07	ST. MARYS RIVER	E. COLI	2008	24
GREAT LAKES	41000040606	ALLEN	INA0465_T1002	ST. MARYS RIVER	INA0466_08	ST. MARYS RIVER	E. COLI	2008	24
GREAT LAKES	41000040606	ALLEN	INA0465_00	JUNK DITCH AND OTHER TRIBS	INA0466_T1001	JUNK DITCH	E. COLI	2008	24
GREAT LAKES	41000040606	ALLEN	INA0465_00	JUNK DITCH AND OTHER TRIBS	INA0466_T1003	JUNK DITCH	E. COLI	2008	24
GREAT LAKES	41000050102	ALLEN	INA0511_M1007	MAUMEE RIVER	INA0512_01	MAUMEE RIVER	E. COLI	2008	24
GREAT LAKES	41000050102	ALLEN	INA0511_M1007	MAUMEE RIVER	INA0512_02	MAUMEE RIVER	E. COLI	2008	24
GREAT LAKES	41000050102	ALLEN	INA0511_M1007	MAUMEE RIVER	INA0512_03	MAUMEE RIVER	E. COLI	2008	24

BASIN	Hydrologic Unit Code	COUNTY	Assessment Unit ID (Approved TMDL)	Assessment Unit Name (Approved TMDL)	Assessment Unit ID (Updated)	Assessment Unit Name (Updated)	Cause of Impairment	IR Cycle	TMDL Key
GREAT LAKES	41000050102	ALLEN	INA0514_M1006	MAUMEE RIVER	INA0512_04	MAUMEE RIVER	E. COLI	2008	24
GREAT LAKES	41000050102	ALLEN	INA0514_M1006	MAUMEE RIVER	INA0512_05	MAUMEE RIVER	E. COLI	2008	24
GREAT LAKES	41000050103	ALLEN	INA0516_M1005	MAUMEE RIVER	INA0513_01	MAUMEE RIVER	E. COLI	2008	24
GREAT LAKES	41000050105	ALLEN	INA0518_M1004	MAUMEE RIVER	INA0515_01	MAUMEE RIVER	E. COLI	2008	24
GREAT LAKES	41000050105	ALLEN	INA051A_M1003	MAUMEE RIVER	INA0515_02	MAUMEE RIVER	E. COLI	2008	24
GREAT LAKES	41000050106	ALLEN	INA051C_M1002	MAUMEE RIVER	INA0516_01	MAUMEE RIVER	E. COLI	2008	24
GREAT LAKES	41000050202	ALLEN	INA051D_M1001	MAUMEE RIVER	INA0522_01	MAUMEE RIVER	E. COLI	2008	24
GREAT LAKES	41000040402	ADAMS	INA0443_T1008	HABEGGER DITCH	INA0442_T1004	HABEGGER DITCH	IMPAIRED BIOTIC COMMUNITIES	2008	25
GREAT LAKES	41000040402	ADAMS	INA0443_T1008	HABEGGER DITCH	INA0442_T1004	HABEGGER DITCH	NUTRIENTS	2008	25
GREAT LAKES	41000040405	ADAMS	INA0445_T1006	BLUE CREEK	INA0445_01	BLUE CREEK	NUTRIENTS	2008	25
GREAT LAKES	41000040405	ADAMS	INA0445_T1006	BLUE CREEK	INA0445_01	BLUE CREEK	IMPAIRED BIOTIC COMMUNITIES	2008	25
GREAT LAKES	41000040406	ADAMS	INA0447_00	YELLOW CREEK	INA0446_01	YELLOW CREEK	IMPAIRED BIOTIC COMMUNITIES	2008	25
GREAT LAKES	41000040406	ADAMS	INA0447_00	YELLOW CREEK	INA0446_01	YELLOW CREEK	IMPAIRED BIOTIC COMMUNITIES	2008	25
GREAT LAKES	41000040406	ADAMS	INA0447_00	YELLOW CREEK	INA0446_02	YELLOW CREEK	NUTRIENTS	2008	25
GREAT LAKES	41000040406	ADAMS	INA0447_00	YELLOW CREEK	INA0446_02	YELLOW CREEK	NUTRIENTS	2008	25
GREAT LAKES	41000040504	ALLEN	INA0454_T1012	ST. MARYS RIVER TRIB	INA0454_T1006	ST. MARYS RIVER - UNNAMED TRIBUTARY	IMPAIRED BIOTIC COMMUNITIES	2008	25
UPPER WABASH RIVER	51201010405	JAY	INB0141_T1023	WABASH RIVER	INB0151_02	WABASH RIVER	NUTRIENTS	2008	26
UPPER WABASH RIVER	51201010405	JAY	INB0141_T1023	WABASH RIVER	INB0151_02	WABASH RIVER	E. COLI	2008	26
UPPER WABASH RIVER	51201010502	ADAMS	INB0161_T1025	WABASH RIVER	INB0161_01	WABASH RIVER	NUTRIENTS	2008	26
UPPER WABASH RIVER	51201010502	ADAMS	INB0161_T1025	WABASH RIVER	INB0161_01	WABASH RIVER	IMPAIRED BIOTIC COMMUNITIES	2008	26
UPPER WABASH RIVER	51201010502	ADAMS	INB0161_T1025	WABASH RIVER	INB0161_01	WABASH RIVER	E. COLI	2008	26
UPPER WABASH RIVER	51201010601	ADAMS	INB0162_00	WABASH RIVER	INB0161_02	WABASH RIVER	NUTRIENTS	2008	26

BASIN	Hydrologic Unit Code	COUNTY	Assessment Unit ID (Approved TMDL)	Assessment Unit Name (Approved TMDL)	Assessment Unit ID (Updated)	Assessment Unit Name (Updated)	Cause of Impairment	IR Cycle	TMDL Key
UPPER WABASH RIVER	51201010601	ADAMS	INB0162_00	WABASH RIVER	INB0161_02	WABASH RIVER	E. COLI	2008	26
UPPER WABASH RIVER	51201010602	ADAMS	INB0163_00	WABASH RIVER - THREEMILE CREEK	INB0162_01	WABASH RIVER	NUTRIENTS	2008	26
UPPER WABASH RIVER	51201010602	ADAMS	INB0163_00	WABASH RIVER - THREEMILE CREEK	INB0162_01	WABASH RIVER	E. COLI	2008	26
UPPER WABASH RIVER	51201010604	WELLS	INB0164_00	WABASH RIVER AND TRIBUTARY	INB0164_01	WABASH RIVER	E. COLI	2008	26
UPPER WABASH RIVER	51201010604	WELLS	INB0164_T1001	WABASH RIVER	INB0164_01	WABASH RIVER	NUTRIENTS	2008	26
UPPER WABASH RIVER	51201010604	WELLS	INB0164_T1001	WABASH RIVER	INB0164_01	WABASH RIVER	E. COLI	2008	26
UPPER WABASH RIVER	51201010604	WELLS	INB0164_00	WABASH RIVER AND TRIBUTARY	INB0164_01	WABASH RIVER	NUTRIENTS	2008	26
UPPER WABASH RIVER	51201010801	WELLS	INB0171_T1002	WABASH RIVER	INB0181_01	WABASH RIVER	NUTRIENTS	2008	26
UPPER WABASH RIVER	51201010801	WELLS	INB0172_T1003	WABASH RIVER MAINSTEM	INB0181_01	WABASH RIVER	E. COLI	2008	26
UPPER WABASH RIVER	51201010801	WELLS	INB0171_T1002	WABASH RIVER	INB0181_01	WABASH RIVER	E. COLI	2008	26
UPPER WABASH RIVER	51201010801	WELLS	INB0172_T1003	WABASH RIVER MAINSTEM	INB0181_01	WABASH RIVER	NUTRIENTS	2008	26
UPPER WABASH RIVER	51201010802	WELLS	INB0173_T1004	WABASH RIVER MAINSTEM	INB0182_01	WABASH RIVER	E. COLI	2008	26
UPPER WABASH RIVER	51201010802	WELLS	INB0174_T1005	WABASH RIVER MAINSTEM	INB0182_01	WABASH RIVER	NUTRIENTS	2008	26
UPPER WABASH RIVER	51201010802	WELLS	INB0174_T1005	WABASH RIVER MAINSTEM	INB0182_01	WABASH RIVER	E. COLI	2008	26
UPPER WABASH RIVER	51201010802	WELLS	INB0173_T1004	WABASH RIVER MAINSTEM	INB0182_01	WABASH RIVER	NUTRIENTS	2008	26
UPPER WABASH RIVER	51201010803	WELLS	INB0175_T1006	WABASH RIVER MAINSTEM	INB0183_03	WABASH RIVER	NUTRIENTS	2008	26
UPPER WABASH RIVER	51201010803	WELLS	INB0175_T1006	WABASH RIVER MAINSTEM	INB0183_03	WABASH RIVER	E. COLI	2008	26
UPPER WABASH RIVER	51201010804	HUNTINGTON	INB0176_T1007	WABASH RIVER MAINSTEM	INB0184_01	WABASH RIVER	NUTRIENTS	2008	26
UPPER WABASH RIVER	51201010804	HUNTINGTON	INB0176_T1007	WABASH RIVER MAINSTEM	INB0184_01	WABASH RIVER	E. COLI	2008	26
UPPER WABASH RIVER	51201011303	HUNTINGTON	INB0192_T1009	WABASH RIVER - BELOW HUNTINGTON LAKE DAM	INB01D3_01	WABASH RIVER	NUTRIENTS	2008	26
UPPER WABASH RIVER	51201011303	HUNTINGTON	INB0192_T1009	WABASH RIVER - BELOW HUNTINGTON LAKE DAM	INB01D3_01	WABASH RIVER	E. COLI	2008	26
UPPER WABASH RIVER	51201011303	HUNTINGTON	INB01E1_M1010	WABASH RIVER	INB01D3_02	WABASH RIVER	NUTRIENTS	2008	26

BASIN	Hydrologic Unit Code	COUNTY	Assessment Unit ID (Approved TMDL)	Assessment Unit Name (Approved TMDL)	Assessment Unit ID (Updated)	Assessment Unit Name (Updated)	Cause of Impairment	IR Cycle	TMDL Key
UPPER WABASH RIVER	51201011303	HUNTINGTON	INB01E1_M1010	WABASH RIVER	INB01D3_02	WABASH RIVER	E. COLI	2008	26
UPPER WABASH RIVER	51201011303	HUNTINGTON	INB01E1_M1010	WABASH RIVER	INB01D3_03	WABASH RIVER	NUTRIENTS	2008	26
UPPER WABASH RIVER	51201011303	HUNTINGTON	INB01E1_M1010	WABASH RIVER	INB01D3_03	WABASH RIVER	E. COLI	2008	26
UPPER WABASH RIVER	51201011305	WABASH	INB01E3_M1011	WABASH RIVER	INB01D5_01	WABASH RIVER	NUTRIENTS	2008	26
UPPER WABASH RIVER	51201011305	WABASH	INB01E3_M1029	WABASH RIVER	INB01D5_01	WABASH RIVER	E. COLI	2008	26
UPPER WABASH RIVER	51201011305	WABASH	INB01E3_M1011	WABASH RIVER	INB01D5_01	WABASH RIVER	E. COLI	2008	26
UPPER WABASH RIVER	51201011305	WABASH	INB01E3_M1029	WABASH RIVER	INB01D5_01	WABASH RIVER	NUTRIENTS	2008	26
UPPER WABASH RIVER	51201011401	WABASH	INB01F1_M1012	WABASH RIVER	INB01E1_01	WABASH RIVER	E. COLI	2008	26
UPPER WABASH RIVER	51201011401	WABASH	INB01F1_M1012	WABASH RIVER	INB01E1_01	WABASH RIVER	NUTRIENTS	2008	26
UPPER WABASH RIVER	51201011403	WABASH	INB01F2_M1013	WABASH RIVER	INB01E3_01	WABASH RIVER	E. COLI	2008	26
UPPER WABASH RIVER	51201011403	WABASH	INB01F2_M1013	WABASH RIVER	INB01E3_01	WABASH RIVER	NUTRIENTS	2008	26
UPPER WABASH RIVER	51201011405	WABASH	INB01F5_M1014	WABASH RIVER	INB01E5_01	WABASH RIVER	E. COLI	2008	26
UPPER WABASH RIVER	51201011405	WABASH	INB01F5_M1014	WABASH RIVER	INB01E5_01	WABASH RIVER	NUTRIENTS	2008	26
UPPER WABASH RIVER	51201011405	WABASH	INB01F8_M1015	WABASH RIVER	INB01E5_01	WABASH RIVER	E. COLI	2008	26
UPPER WABASH RIVER	51201011405	WABASH	INB01F8_M1015	WABASH RIVER	INB01E5_01	WABASH RIVER	NUTRIENTS	2008	26
UPPER WABASH RIVER	51201011406	MIAMI	INB01F8_M1015	WABASH RIVER	INB01E6_01	WABASH RIVER	E. COLI	2008	26
UPPER WABASH RIVER	51201011406	MIAMI	INB01F8_M1015	WABASH RIVER	INB01E6_01	WABASH RIVER	NUTRIENTS	2008	26
UPPER WABASH RIVER	51201011407	MIAMI	INB01F9_M1016	WABASH RIVER	INB01E7_01	WABASH RIVER	NUTRIENTS	2008	26
UPPER WABASH RIVER	51201011407	MIAMI	INB01FA_M1017	WABASH RIVER	INB01E7_01	WABASH RIVER	NUTRIENTS	2008	26
UPPER WABASH RIVER	51201011407	MIAMI	INB01F9_M1016	WABASH RIVER	INB01E7_01	WABASH RIVER	E. COLI	2008	26
UPPER WABASH RIVER	51201011407	MIAMI	INB01FA_M1017	WABASH RIVER	INB01E7_01	WABASH RIVER	E. COLI	2008	26
UPPER WABASH RIVER	51201011602	MIAMI	INB01G1_M1018	WABASH RIVER	INB01G2_02	WABASH RIVER	E. COLI	2008	26
UPPER WABASH RIVER	51201011602	MIAMI	INB01G1_M1018	WABASH RIVER	INB01G2_02	WABASH RIVER	NUTRIENTS	2008	26
UPPER WABASH RIVER	51201011602	MIAMI	INB01G3_M1019	WABASH RIVER	INB01G2_03	WABASH RIVER	NUTRIENTS	2008	26
UPPER WABASH RIVER	51201011602	MIAMI	INB01G3_M1019	WABASH RIVER	INB01G2_03	WABASH RIVER	E. COLI	2008	26
UPPER WABASH RIVER	51201011603	CASS	INB01G4_M1020	WABASH RIVER	INB01G3_01	WABASH RIVER	NUTRIENTS	2008	26

BASIN	Hydrologic Unit Code	COUNTY	Assessment Unit ID (Approved TMDL)	Assessment Unit Name (Approved TMDL)	Assessment Unit ID (Updated)	Assessment Unit Name (Updated)	Cause of Impairment	IR Cycle	TMDL Key
UPPER WABASH RIVER	51201011603	CASS	INB01G4_M1020	WABASH RIVER	INB01G3_01	WABASH RIVER	E. COLI	2008	26
UPPER WABASH RIVER	51201011603	CASS	INB01J2_M1021	WABASH RIVER	INB01G3_02	WABASH RIVER	E. COLI	2008	26
UPPER WABASH RIVER	51201011603	CASS	INB01J2_M1021	WABASH RIVER	INB01G3_02	WABASH RIVER	NUTRIENTS	2008	26
UPPER WABASH RIVER	51201011603	CASS	INB01J4_M1022	WABASH RIVER	INB01G3_03	WABASH RIVER	E. COLI	2008	26
UPPER WABASH RIVER	51201011603	CASS	INB01J4_M1022	WABASH RIVER	INB01G3_03	WABASH RIVER	NUTRIENTS	2008	26
UPPER WABASH RIVER	51201050104	CASS	INB0511_M1001	WABASH RIVER	INB0514_02	WABASH RIVER	E. COLI	2008	26
UPPER WABASH RIVER	51201050104	CASS	INB0511_M1001	WABASH RIVER	INB0514_02	WABASH RIVER	NUTRIENTS	2008	26
UPPER WABASH RIVER	51201050206	CARROLL	INB0521_M1002	WABASH RIVER	INB0526_01	WABASH RIVER	NUTRIENTS	2008	26
UPPER WABASH RIVER	51201050206	CARROLL	INB0521_M1002	WABASH RIVER	INB0526_01	WABASH RIVER	E. COLI	2008	26
UPPER WABASH RIVER	51201050303	CARROLL	INB0532_M1003	WABASH RIVER	INB0533_01	WABASH RIVER	E. COLI	2008	26
UPPER WABASH RIVER	51201050303	CARROLL	INB0532_M1003	WABASH RIVER	INB0533_01	WABASH RIVER	NUTRIENTS	2008	26
UPPER WABASH RIVER	51201050303	CARROLL	INB0533_M1004	WABASH RIVER	INB0533_01	WABASH RIVER	E. COLI	2008	26
UPPER WABASH RIVER	51201050303	CARROLL	INB0533_M1004	WABASH RIVER	INB0533_01	WABASH RIVER	NUTRIENTS	2008	26
UPPER WABASH RIVER	51201050303	CARROLL	INB0534_M1005	WABASH RIVER	INB0533_01	WABASH RIVER	NUTRIENTS	2008	26
UPPER WABASH RIVER	51201050303	CARROLL	INB0534_M1005	WABASH RIVER	INB0533_01	WABASH RIVER	E. COLI	2008	26
UPPER WABASH RIVER	51201050602	TIPPECANOE	INB0562_M1011	WABASH RIVER MAINSTEM	INB0562_01	WABASH RIVER	E. COLI	2008	26
UPPER WABASH RIVER	51201050602	TIPPECANOE	INB0561_M1010	WABASH RIVER MAINSTEM	INB0562_01	WABASH RIVER	NUTRIENTS	2008	26
UPPER WABASH RIVER	51201050602	TIPPECANOE	INB0562_M1011	WABASH RIVER MAINSTEM	INB0562_01	WABASH RIVER	NUTRIENTS	2008	26
UPPER WABASH RIVER	51201050602	TIPPECANOE	INB0561_M1010	WABASH RIVER MAINSTEM	INB0562_01	WABASH RIVER	E. COLI	2008	26
UPPER WABASH RIVER	51201050602	TIPPECANOE	INB0573_M1012	WABASH RIVER	INB0563_01	WABASH RIVER	NUTRIENTS	2008	26
UPPER WABASH RIVER	51201050602	TIPPECANOE	INB0573_M1012	WABASH RIVER	INB0563_01	WABASH RIVER	E. COLI	2008	26
LOWER WABASH RIVER	51201080203	TIPPECANOE	INB0814_M1002	WABASH RIVER	INB0823_01	WABASH RIVER	NUTRIENTS	2008	26
LOWER WABASH RIVER	51201080203	TIPPECANOE	INB0814_M1002	WABASH RIVER	INB0823_01	WABASH RIVER	E. COLI	2008	26
LOWER WABASH RIVER	51201080203	TIPPECANOE	INB0813_M1001	WABASH RIVER	INB0823_01	WABASH RIVER	NUTRIENTS	2008	26
LOWER WABASH RIVER	51201080203	TIPPECANOE	INB0813_M1001	WABASH RIVER	INB0823_01	WABASH RIVER	E. COLI	2008	26

BASIN	Hydrologic Unit Code	COUNTY	Assessment Unit ID (Approved TMDL)	Assessment Unit Name (Approved TMDL)	Assessment Unit ID (Updated)	Assessment Unit Name (Updated)	Cause of Impairment	IR Cycle	TMDL Key
LOWER WABASH RIVER	51201080203	TIPPECANOE	INB0813_M1001	WABASH RIVER	INB0823_01	WABASH RIVER	IMPAIRED BIOTIC COMMUNITIES	2008	26
LOWER WABASH RIVER	51201080502	TIPPECANOE	INB0831_M1003	WABASH RIVER D/S OF WEA CREEK	INB0852_01	WABASH RIVER	E. COLI	2008	26
LOWER WABASH RIVER	51201080502	TIPPECANOE	INB0831_M1003	WABASH RIVER D/S OF WEA CREEK	INB0852_01	WABASH RIVER	NUTRIENTS	2008	26
LOWER WABASH RIVER	51201080503	TIPPECANOE	INB0833_M1004	WABASH RIVER - GRANVILLE BRDG TO FLINT CREEK	INB0853_01	WABASH RIVER	E. COLI	2008	26
LOWER WABASH RIVER	51201080503	TIPPECANOE	INB0833_M1004	WABASH RIVER - GRANVILLE BRDG TO FLINT CREEK	INB0853_01	WABASH RIVER	NUTRIENTS	2008	26
LOWER WABASH RIVER	51201080507	FOUNTAIN	INB0835_M1005	WABASH RIVER - COUNTY LINE TO LITTLE PINE CREEK	INB0857_01	WABASH RIVER	E. COLI	2008	26
LOWER WABASH RIVER	51201080507	FOUNTAIN	INB0835_M1005	WABASH RIVER - COUNTY LINE TO LITTLE PINE CREEK	INB0857_01	WABASH RIVER	NUTRIENTS	2008	26
LOWER WABASH RIVER	51201080510	FOUNTAIN	INB083B_M1007	WABASH RIVER - BELOW INDEPENDENCE	INB085A_01	WABASH RIVER	NUTRIENTS	2008	26
LOWER WABASH RIVER	51201080510	FOUNTAIN	INB0839_M1006	WABASH RIVER	INB085A_01	WABASH RIVER	E. COLI	2008	26
LOWER WABASH RIVER	51201080510	FOUNTAIN	INB0839_M1006	WABASH RIVER	INB085A_01	WABASH RIVER	NUTRIENTS	2008	26
LOWER WABASH RIVER	51201080510	FOUNTAIN	INB083B_M1007	WABASH RIVER - BELOW INDEPENDENCE	INB085A_01	WABASH RIVER	E. COLI	2008	26
LOWER WABASH RIVER	51201080603	WARREN	INB0871_M1014	WABASH RIVER - ATTICA	INB0863_01	WABASH RIVER	E. COLI	2008	26
LOWER WABASH RIVER	51201080603	WARREN	INB0871_M1014	WABASH RIVER - ATTICA	INB0863_01	WABASH RIVER	NUTRIENTS	2008	26
LOWER WABASH RIVER	51201080603	WARREN	INB0871_M1014	WABASH RIVER - ATTICA	INB0863_01	WABASH RIVER	DISSOLVED OXYGEN	2008	26
LOWER WABASH RIVER	51201080603	WARREN	INB0871_M1014	WABASH RIVER - ATTICA	INB0863_01	WABASH RIVER	PH	2008	26
LOWER WABASH RIVER	51201080604	WARREN	INB0881_M1015	WABASH RIVER	INB0864_01	WABASH RIVER	DISSOLVED OXYGEN	2008	26
LOWER WABASH RIVER	51201080604	WARREN	INB0881_M1015	WABASH RIVER	INB0864_01	WABASH RIVER	E. COLI	2008	26
LOWER WABASH RIVER	51201080604	WARREN	INB0881_M1015	WABASH RIVER	INB0864_01	WABASH RIVER	NUTRIENTS	2008	26
LOWER WABASH RIVER	51201080604	WARREN	INB0881_M1015	WABASH RIVER	INB0864_01	WABASH RIVER	РН	2008	26

BASIN	Hydrologic Unit Code	COUNTY	Assessment Unit ID (Approved TMDL)	Assessment Unit Name (Approved TMDL)	Assessment Unit ID (Updated)	Assessment Unit Name (Updated)	Cause of Impairment	IR Cycle	TMDL Key
LOWER WABASH RIVER	51201080607	FOUNTAIN	INB0884_M1017	WABASH RIVER	INB0867_01	WABASH RIVER	NUTRIENTS	2008	26
LOWER WABASH RIVER	51201080607	FOUNTAIN	INB0884_M1017	WABASH RIVER	INB0867_01	WABASH RIVER	PH	2008	26
LOWER WABASH RIVER	51201080607	FOUNTAIN	INB0882_M1016	WABASH RIVER	INB0867_01	WABASH RIVER	E. COLI	2008	26
LOWER WABASH RIVER	51201080607	FOUNTAIN	INB0884_M1017	WABASH RIVER	INB0867_01	WABASH RIVER	E. COLI	2008	26
LOWER WABASH RIVER	51201080607	FOUNTAIN	INB0882_M1016	WABASH RIVER	INB0867_01	WABASH RIVER	NUTRIENTS	2008	26
LOWER WABASH RIVER	51201080608	FOUNTAIN	INB0886_M1018	WABASH RIVER	INB0868_01	WABASH RIVER	PH	2008	26
LOWER WABASH RIVER	51201080608	FOUNTAIN	INB0886_M1018	WABASH RIVER	INB0868_01	WABASH RIVER	NUTRIENTS	2008	26
LOWER WABASH RIVER	51201080608	FOUNTAIN	INB0886_M1018	WABASH RIVER	INB0868_01	WABASH RIVER	E. COLI	2008	26
LOWER WABASH RIVER	51201080803	FOUNTAIN	INB0894_M1020	WABASH RIVER	INB0883_01	WABASH RIVER	E. COLI	2008	26
LOWER WABASH RIVER	51201080803	FOUNTAIN	INB0891_M1019	WABASH RIVER	INB0883_01	WABASH RIVER	NUTRIENTS	2008	26
LOWER WABASH RIVER	51201080803	FOUNTAIN	INB0891_M1019	WABASH RIVER	INB0883_01	WABASH RIVER	E. COLI	2008	26
LOWER WABASH RIVER	51201080803	FOUNTAIN	INB0894_M1020	WABASH RIVER	INB0883_01	WABASH RIVER	NUTRIENTS	2008	26
LOWER WABASH RIVER	51201080803	FOUNTAIN	INB0891_M1019	WABASH RIVER	INB0883_01	WABASH RIVER	PH	2008	26
LOWER WABASH RIVER	51201081602	VERMILLION	INB08E1_M1050	WABASH RIVER - CAYUGA GEN STA TO MILL CR	INB08G2_01	WABASH RIVER	E. COLI	2008	26
LOWER WABASH RIVER	51201081602	VERMILLION	INB08E1_M1021	WABASH RIVER - VERMILION R TO CAYUGA GEN STA	INB08G2_01	WABASH RIVER	NUTRIENTS	2008	26
LOWER WABASH RIVER	51201081602	VERMILLION	INB08E1_M1050	WABASH RIVER - CAYUGA GEN STA TO MILL CR	INB08G2_01	WABASH RIVER	NUTRIENTS	2008	26
LOWER WABASH RIVER	51201081602	VERMILLION	INB08E1_M1021	WABASH RIVER - VERMILION R TO CAYUGA GEN STA	INB08G2_01	WABASH RIVER	E. COLI	2008	26
LOWER WABASH RIVER	51201081603	VERMILLION	INB08E6_M1022	WABASH RIVER - MILL CR TO BELOW LTL VERMILION R	INB08G3_01	WABASH RIVER	E. COLI	2008	26
LOWER WABASH RIVER	51201081603	VERMILLION	INB08E6_M1051	WABASH RIVER - LTL VERMILION R TO SUGAR CR	INB08G3_01	WABASH RIVER	E. COLI	2008	26
LOWER WABASH RIVER	51201081603	VERMILLION	INB08E6_M1051	WABASH RIVER - LTL VERMILION R TO SUGAR CR	INB08G3_01	WABASH RIVER	NUTRIENTS	2008	26
LOWER WABASH RIVER	51201081603	VERMILLION	INB08E6_M1022	WABASH RIVER - MILL CR TO BELOW LTL VERMILION R	INB08G3_01	WABASH RIVER	NUTRIENTS	2008	26

BASIN	Hydrologic Unit Code	COUNTY	Assessment Unit ID (Approved TMDL)	Assessment Unit Name (Approved TMDL)	Assessment Unit ID (Updated)	Assessment Unit Name (Updated)	Cause of Impairment	IR Cycle	TMDL Key
LOWER WABASH RIVER	51201081605	VERMILLION	INB08F1_M1023	WABASH RIVER - SUGAR CR TO LTL RACCOON CR (VERMILLION)	INB08G5_03	WABASH RIVER	NUTRIENTS	2008	26
LOWER WABASH RIVER	51201081605	VERMILLION	INB08F1_M1023	WABASH RIVER - SUGAR CR TO LTL RACCOON CR (VERMILLION)	INB08G5_03	WABASH RIVER	E. COLI	2008	26
LOWER WABASH RIVER	51201081607	VERMILLION	INB08M3_M1032	WABASH RIVER	INB08G7_01	WABASH RIVER	NUTRIENTS	2008	26
LOWER WABASH RIVER	51201081607	VERMILLION	INB08M4_M1033	WABASH RIVER	INB08G7_01	WABASH RIVER	NUTRIENTS	2008	26
LOWER WABASH RIVER	51201081607	VERMILLION	INB08M4_M1033	WABASH RIVER	INB08G7_01	WABASH RIVER	E. COLI	2008	26
LOWER WABASH RIVER	51201081607	VERMILLION	INB08M1_M1031	WABASH RIVER	INB08G7_01	WABASH RIVER	E. COLI	2008	26
LOWER WABASH RIVER	51201081607	VERMILLION	INB08M3_M1032	WABASH RIVER	INB08G7_01	WABASH RIVER	E. COLI	2008	26
LOWER WABASH RIVER	51201081607	VERMILLION	INB08M1_M1031	WABASH RIVER	INB08G7_01	WABASH RIVER	NUTRIENTS	2008	26
LOWER WABASH RIVER	51201081607	VERMILLION	INB08F2_M1024	WABASH RIVER	INB08G7_01	WABASH RIVER	E. COLI	2008	26
LOWER WABASH RIVER	51201081607	VERMILLION	INB08F2_M1024	WABASH RIVER	INB08G7_01	WABASH RIVER	NUTRIENTS	2008	26
LOWER WABASH RIVER	51201110406	VIGO	INB1138_M1001	WABASH RIVER - SPRING CREEK TO OTTER CREEK	INB1164_01	WABASH RIVER	E. COLI	2008	26
LOWER WABASH RIVER	51201110604	VIGO	INB1142_M1002	WABASH RIVER - OTTER CREEK TO ABOVE WABASH GEN STA OUTFALL	INB1164_02	WABASH RIVER	E. COLI	2008	26
LOWER WABASH RIVER	51201110604	VIGO	INB1142_M1025	WABASH RIVER - WABASH GEN STA TO LOST CREEK	INB1164_02	WABASH RIVER	E. COLI	2008	26
LOWER WABASH RIVER	51201110605	VIGO	INB1145_M1003	WABASH RIVER	INB1165_03	WABASH RIVER	E. COLI	2008	26
LOWER WABASH RIVER	51201110605	VIGO	INB1156_M1004	WABASH RIVER-TERRE HAUTE AREA	INB1165_03	WABASH RIVER	E. COLI	2008	26
LOWER WABASH RIVER	51201110904	VIGO	INB1176_M1006	WABASH RIVER-ASHMORE CREEK (ILL)	INB1194_01	WABASH RIVER	E. COLI	2008	26
LOWER WABASH RIVER	51201110904	VIGO	INB1174_M1005	WABASH RIVER	INB1194_01	WABASH RIVER	E. COLI	2008	26
LOWER WABASH RIVER	51201111103	SULLIVAN	INB1194_M1007	WABASH RIVER	INB11B3_01	WABASH RIVER	E. COLI	2008	26
LOWER WABASH RIVER	51201111106	SULLIVAN	INB11A5_M1008	WABASH RIVER-RIVERVIEW	INB11B6_01	WABASH RIVER	E. COLI	2008	26
LOWER WABASH RIVER	51201111303	SULLIVAN	INB11C4_M1009	WABASH RIVER	INB11D3_01	WABASH RIVER	E. COLI	2008	26
LOWER WABASH RIVER	51201111602	SULLIVAN	INB11F3_M1011	WABASH RIVER	INB11G2_05	WABASH RIVER	E. COLI	2008	26

BASIN	Hydrologic Unit Code	COUNTY	Assessment Unit ID (Approved TMDL)	Assessment Unit Name (Approved TMDL)	Assessment Unit ID (Updated)	Assessment Unit Name (Updated)	Cause of Impairment	IR Cycle	TMDL Key
LOWER WABASH RIVER	51201111602	SULLIVAN	INB11F1_M1010	WABASH RIVER	INB11G2_05	WABASH RIVER	E. COLI	2008	26
LOWER WABASH RIVER	51201111603	SULLIVAN	INB11F4_M1012	WABASH RIVER-BUZZARD POND	INB11G3_07	WABASH RIVER	E. COLI	2008	26
LOWER WABASH RIVER	51201111701	KNOX	INB11H1_M1014	WABASH RIVER	INB11H1_01	WABASH RIVER	E. COLI	2008	26
LOWER WABASH RIVER	51201111701	KNOX	INB11H2_M1015	WABASH RIVER	INB11H1_01	WABASH RIVER	E. COLI	2008	26
LOWER WABASH RIVER	51201111703	KNOX	INB11J1_M1017	WABASH RIVER	INB11H3_01	WABASH RIVER	E. COLI	2008	26
LOWER WABASH RIVER	51201111901	KNOX	INB11M1_M1019	WABASH RIVER	INB11K1_03	WABASH RIVER	E. COLI	2008	26
LOWER WABASH RIVER	51201111901	KNOX	INB11K4_M1018	WABASH RIVER	INB11K1_03	WABASH RIVER	E. COLI	2008	26
LOWER WABASH RIVER	51201111903	KNOX	INB11M3_M1020	WABASH RIVER	INB11K3_01	WABASH RIVER	E. COLI	2008	26
LOWER WABASH RIVER	51201130201	KNOX	INB1311_M1001	WABASH RIVER	INB1321_01	WABASH RIVER	E. COLI	2008	26
LOWER WABASH RIVER	51201130204	KNOX	INB1316_M1003	WABASH RIVER	INB1324_01	WABASH RIVER	E. COLI	2008	26
LOWER WABASH RIVER	51201130204	KNOX	INB1315_M1002	WABASH RIVER	INB1324_01	WABASH RIVER	E. COLI	2008	26
LOWER WABASH RIVER	51201130206	KNOX	INB1333_M1005	WABASH RIVER	INB1326_01	WABASH RIVER	E. COLI	2008	26
LOWER WABASH RIVER	51201130206	KNOX	INB1331_M1004	WABASH RIVER	INB1326_01	WABASH RIVER	E. COLI	2008	26
LOWER WABASH RIVER	51201130304	GIBSON	INB1341_M1006	WABASH RIVER-GREATHOUSE CREEK (ILL)	INB1334_01	WABASH RIVER	E. COLI	2008	26
LOWER WABASH RIVER	51201130305	GIBSON	INB1354_M1007	WABASH RIVER	INB1335_03	WABASH RIVER	E. COLI	2008	26
LOWER WABASH RIVER	51201130601	GIBSON	INB1361_M1008	WABASH RIVER	INB1361_01	WABASH RIVER	E. COLI	2008	26
LOWER WABASH RIVER	51201130602	POSEY	INB1381_M1009	WABASH RIVER	INB1362_01	WABASH RIVER	E. COLI	2008	26
LOWER WABASH RIVER	51201130603	POSEY	INB1382_M1010	WABASH RIVER	INB1363_02	WABASH RIVER	E. COLI	2008	26
LOWER WABASH RIVER	51201130801	POSEY	INB13A1_M1011	WABASH RIVER	INB1381_01	WABASH RIVER	E. COLI	2008	26
LOWER WABASH RIVER	51201130803	POSEY	INB13A3_M1012	WABASH RIVER	INB1383_01	WABASH RIVER	E. COLI	2008	26
LOWER WABASH RIVER	51201130804	POSEY	INB13A4_M1013	WABASH RIVER	INB1384_01	WABASH RIVER	E. COLI	2008	26
LOWER WABASH RIVER	51201130805	POSEY	INB13A5_M1014	WABASH RIVER-WABASH LEVEE DITCH (ILL)	INB1385_01	WABASH RIVER	E. COLI	2008	26
LOWER WABASH RIVER	51201130901	POSEY	INB13C1_M1015	WABASH RIVER	INB1391_01	WABASH RIVER	E. COLI	2008	26
LOWER WABASH RIVER	51201130902	POSEY	INB13C2_M1016	WABASH RIVER	INB1392_01	WABASH RIVER	E. COLI	2008	26

BASIN	Hydrologic Unit Code	COUNTY	Assessment Unit ID (Approved TMDL)	Assessment Unit Name (Approved TMDL)	Assessment Unit ID (Updated)	Assessment Unit Name (Updated)	Cause of Impairment	IR Cycle	TMDL Key
LOWER WABASH RIVER	51201130903	POSEY	INB13D1_M1017	WABASH RIVER	INB1393_01	WABASH RIVER	E. COLI	2008	26
LOWER WABASH RIVER	51201130904	POSEY	INB13D2_M1018	WABASH RIVER	INB1394_01	WABASH RIVER	E. COLI	2008	26
WHITE RIVER, EAST FORK	51202040402	HANCOCK	INW0461_T1029	SUGAR CREEK (DOWNSTREAM OF GRAIN DITCH)	INW0442_01	SUGAR CREEK	E. COLI	2008	27
WHITE RIVER, EAST FORK	51202040403	HANCOCK	INW0463_T1030	SUGAR CREEK	INW0443_01	SUGAR CREEK	E. COLI	2008	27
WHITE RIVER, EAST FORK	51202040405	HANCOCK	INW0464_T1003	KIRKHOFF DITCH	INW0445_01	SUGAR CREEK	E. COLI	2008	27
WHITE RIVER, EAST FORK	51202040405	HANCOCK	INW0465_T1032	SUGAR CREEK SMITH-JOHNSON DITCH	INW0445_02	SUGAR CREEK	E. COLI	2008	27
WHITE RIVER, EAST FORK	51202040405	HANCOCK	INW0464_T1031	SUGAR CREEK	INW0445_T1003	KIRKHOFF DITCH	E. COLI	2008	27
WHITE RIVER, EAST FORK	51202040702	JOHNSON	INW0488_00	LITTLE SUGAR CREEK- CUTSINGER DITCH	INW0472_01	LITTLE SUGAR CREEK	E. COLI	2008	27
WHITE RIVER, EAST FORK	51202040702	JOHNSON	INW0488_00	LITTLE SUGAR CREEK- CUTSINGER DITCH	INW0472_T1004	CUTSINGER DITCH	E. COLI	2008	27
WHITE RIVER, EAST FORK	51202040703	JOHNSON	INW0481_T1034	SUGAR CREEK-BROAD RIPPLE CAMP	INW0473_01	SUGAR CREEK	E. COLI	2008	27
WHITE RIVER, EAST FORK	51202040703	SHELBY	INW0485_T1035	SUGAR CREEK-NEEDHAM	INW0473_01	SUGAR CREEK	E. COLI	2008	27
WHITE RIVER, EAST FORK	51202040704	JOHNSON	INW0489_T1036	SUGAR CREEK	INW0474_01	SUGAR CREEK	E. COLI	2008	27
WHITE RIVER, EAST FORK	51202040704	SHELBY	INW048A_T1037	SUGAR CREEK	INW0474_01	SUGAR CREEK	E. COLI	2008	27
WHITE RIVER, EAST FORK	51202040705	JOHNSON	INW0498_T1038	SUGAR CREEK	INW0475_01	SUGAR CREEK	E. COLI	2008	27
WHITE RIVER, EAST FORK	51202040705	JOHNSON	INW0498_00	HERRIOTTS CREEK (UPSTREAM OF PISGAH LAKE)	INW0475_01	SUGAR CREEK	E. COLI	2008	27
WHITE RIVER, EAST FORK	51202040705	JOHNSON	INW0498_00	HERRIOTTS CREEK (UPSTREAM OF PISGAH LAKE)	INW0475_T1005	SUGAR CREEK	E. COLI	2008	27

BASIN	Hydrologic Unit Code	COUNTY	Assessment Unit ID (Approved TMDL)	Assessment Unit Name (Approved TMDL)	Assessment Unit ID (Updated)	Assessment Unit Name (Updated)	Cause of Impairment	IR Cycle	TMDL Key
UPPER WABASH RIVER	51201010401	JAY	INB0155_01	LIMBERLOST CREEK (FLOWING OUT OF OH)	INB0141_01	LIMBERLOST CREEK	IMPAIRED BIOTIC COMMUNITIES	2008	28
UPPER WABASH RIVER	51201010401	JAY	INB0155_00	LIMBERLOST CREEK (FLOWING INTO OH)	INB0141_T1006	LIMBERLOST CREEK	IMPAIRED BIOTIC COMMUNITIES	2008	28
UPPER WABASH RIVER	51201010401	JAY	INB0155_T1002	WILSON CREEK-UNNAMED TRIBUTARY	INB0141_T1007	WILSON CREEK	IMPAIRED BIOTIC COMMUNITIES	2008	28
UPPER WABASH RIVER	51201010401	JAY	INB0155_T1003	WILSON CREEK	INB0141_T1007	WILSON CREEK	IMPAIRED BIOTIC COMMUNITIES	2008	28
UPPER WABASH RIVER	51201010401	JAY	INB0155_T1008	WEST PRONG-UNNAMED TRIBUTARY	INB0141_T1008	FRANKS DRAIN	IMPAIRED BIOTIC COMMUNITIES	2008	28
UPPER WABASH RIVER	51201010401	JAY	INB0155_T1007	GRISSOM DITCH (NORTH OF CR 930S)	INB0141_T1008	FRANKS DRAIN	IMPAIRED BIOTIC COMMUNITIES	2008	28
UPPER WABASH RIVER	51201010401	JAY	INB0155_T1009	YOUNG DITCH	INB0141_T1008	FRANKS DRAIN	IMPAIRED BIOTIC COMMUNITIES	2008	28
UPPER WABASH RIVER	51201010401	JAY	INB0155_T1010	HARTZEL DITCH	INB0141_T1008	FRANKS DRAIN	IMPAIRED BIOTIC COMMUNITIES	2008	28
UPPER WABASH RIVER	51201010401	JAY	INB0155_T1011	EAST PRONG	INB0141_T1008	FRANKS DRAIN	IMPAIRED BIOTIC COMMUNITIES	2008	28
UPPER WABASH RIVER	51201010401	JAY	INB0155_T1012	FRANKS DRAIN	INB0141_T1008	FRANKS DRAIN	IMPAIRED BIOTIC COMMUNITIES	2008	28
UPPER WABASH RIVER	51201010401	JAY	INB0155_T1005	WEST PRONG	INB0141_T1008	FRANKS DRAIN	IMPAIRED BIOTIC COMMUNITIES	2008	28
UPPER WABASH RIVER	51201010404	JAY	INB0156_01	LIMBERLOST CREEK (DOWNSTREAM OF PERRY DITCH)	INB0144_01	LIMBERLOST CREEK	IMPAIRED BIOTIC COMMUNITIES	2008	28
UPPER WABASH RIVER	51201010404	JAY	INB0156_00	LIMBERLOST CREEK (UPSTREAM OF PERRY DITCH)	INB0144_01	LIMBERLOST CREEK	IMPAIRED BIOTIC COMMUNITIES	2008	28
UPPER WABASH RIVER	51201010404	JAY	INB0156_T1005	MONTGOMERY DITCH	INB0144_01	LIMBERLOST CREEK	IMPAIRED BIOTIC COMMUNITIES	2008	28
UPPER WABASH RIVER	51201010404	JAY	INB0156_T1002	HAFFNER DITCH-UNNAMED TRIBUTARY	INB0144_T1001	HAFFNER DITCH	IMPAIRED BIOTIC COMMUNITIES	2008	28

BASIN	Hydrologic Unit Code	COUNTY	Assessment Unit ID (Approved TMDL)	Assessment Unit Name (Approved TMDL)	Assessment Unit ID (Updated)	Assessment Unit Name (Updated)	Cause of Impairment	IR Cycle	TMDL Key
UPPER WABASH RIVER	51201010404	JAY	INB0156_T1003	HAFFNER DITCH	INB0144_T1001	HAFFNER DITCH	IMPAIRED BIOTIC COMMUNITIES	2008	28
UPPER WABASH RIVER	51201010404	JAY	INB0156_T1004	DAVISON DITCH-GLENZTER DITCH	INB0144_T1002	DAVIDSON DITCH	IMPAIRED BIOTIC COMMUNITIES	2008	28
UPPER WABASH RIVER	51201010404	JAY	INB0156_T1008	WHEELER DITCH	INB0144_T1003	PERRY DITCH	IMPAIRED BIOTIC COMMUNITIES	2008	28
UPPER WABASH RIVER	51201010404	JAY	INB0156_T1007	METZNER DITCH	INB0144_T1003	PERRY DITCH	IMPAIRED BIOTIC COMMUNITIES	2008	28
UPPER WABASH RIVER	51201010404	JAY	INB0156_T1009	PERRY DITCH	INB0144_T1003	PERRY DITCH	IMPAIRED BIOTIC COMMUNITIES	2008	28
GREAT MIAMI RIVER	50800030703	WAYNE	ING0374_00	MIDDLE FORK EAST FORK WHITEWATER RIVER (UPSTREAM)	ING0373_01	WHITEWATER RIVER, MIDDLE FORK OF EAST FORK	E. COLI	2008	29
GREAT MIAMI RIVER	50800030703	WAYNE	ING0374_01	MIDDLE FORK EAST FORK WHITEWATER RIVER (DOWNSTREAM)	ING0373_02	WHITEWATER RIVER, MIDDLE FORK OF EAST FORK	E. COLI	2008	29
GREAT MIAMI RIVER	50800030705	WAYNE	ING0375_00	WEST FORK EAST FORK WHITEWATER RIVER	ING0375_02	WHITEWATER RIVER, WEST FORK OF EAST FORK	E. COLI	2008	29
GREAT MIAMI RIVER	50800030708	WAYNE	ING0378_01	ELKHORN CREEK	ING0378_03	ELKHORN CREEK	E. COLI	2008	29
GREAT MIAMI RIVER	50800030709	WAYNE	ING0379_T1001	WHITE RIVER, EAST FORK- UNNAMED TRIBUTARIES (HUNT ROAD)	ING0379_T1015	WHITEWATER RIVER, EAST FORK - UNNAMED TRIBUTARY	E. COLI	2008	29
GREAT MIAMI RIVER	50800030712	UNION	ING037D_00	SILVER CREEK - WHITEWATER LAKE	ING037C_02	SILVER CREEK	E. COLI	2008	29
GREAT MIAMI RIVER	50800030712	UNION	ING037D_00	SILVER CREEK - WHITEWATER LAKE	ING037C_03	SILVER CREEK	E. COLI	2008	29
GREAT MIAMI RIVER	50800030712	UNION	ING037D_00	SILVER CREEK - WHITEWATER LAKE	ING037C_T1010	SILVER CREEK - UNNAMED TRIBUTARY	E. COLI	2008	29
GREAT MIAMI RIVER	50800030712	UNION	ING037D_00	SILVER CREEK - WHITEWATER LAKE	ING037C_T1011	SILVER CREEK - UNNAMED TRIBUTARY	E. COLI	2008	29
GREAT MIAMI RIVER	50800030712	UNION	ING037D_00	SILVER CREEK - WHITEWATER LAKE	ING037C_T1012	SILVER CREEK - UNNAMED TRIBUTARY	E. COLI	2008	29

BASIN	Hydrologic Unit Code	COUNTY	Assessment Unit ID (Approved TMDL)	Assessment Unit Name (Approved TMDL)	Assessment Unit ID (Updated)	Assessment Unit Name (Updated)	Cause of Impairment	IR Cycle	TMDL Key
GREAT MIAMI RIVER	50800030712	UNION	ING037D_00	SILVER CREEK - WHITEWATER LAKE	ING037C_T1013	WHITEWATER LAKE INLET	E. COLI	2008	29
GREAT MIAMI RIVER	50800030714	UNION	ING037F_00	HANNA CREEK - DUBOIS CREEK	ING037E_06	HANNA CREEK	E. COLI	2008	29
WHITE RIVER, WEST FORK	51202020201	OWEN	INW0222_00	MILL CREEK-LITTLE MILL CREEK	INW0221_01	MILL CREEK	E. COLI	2006	30
WHITE RIVER, WEST FORK	51202020201	OWEN	INW0222_00	MILL CREEK-LITTLE MILL CREEK	INW0221_T1001	NAANS BRANCH	E. COLI	2006	30
WHITE RIVER, WEST FORK	51202020201	OWEN	INW0222_00	MILL CREEK-LITTLE MILL CREEK	INW0221_T1002	LITTLE MILL CREEK	E. COLI	2006	30
WHITE RIVER, WEST FORK	51202020202	MONROE	INW0221_00	BIG CREEK/LIMESTONE CREEK TRIBUTARIES	INW0222_T1001	BIG CREEK	E. COLI	2006	30
WHITE RIVER, WEST FORK	51202020202	OWEN	INW0221_00	BIG CREEK/LIMESTONE CREEK TRIBUTARIES	INW0222_T1002	LIMESTONE CREEK	E. COLI	2006	30
WHITE RIVER, WEST FORK	51202020203	OWEN	INW0223_00	FALL CREEK AND OTHER TRIBUTARYS	INW0223_T1002	FALL CREEK	E. COLI	2006	30
WHITE RIVER, WEST FORK	51202020203	OWEN	INW0223_T1018	MCCORMICKS CREEK	INW0223_T1003	MCCORMICKS CREEK	E. COLI	2006	30
WHITE RIVER, WEST FORK	51202020204	OWEN	INW0225_T1059	RATTLESNAKE CREEK	INW0224_02	RATTLESNAKE CREEK	E. COLI	2006	30
WHITE RIVER, WEST FORK	51202020205	OWEN	INW0224_00	SPENCER TRIBUTARYS	INW0225_T1001	ELLISTON CREEK	E. COLI	2006	30
WHITE RIVER, WEST FORK	51202020205	OWEN	INW0225_00	RATTLESNAKE CREEK	INW0225_T1003	MCBRIDE BRANCH	E. COLI	2006	30
WHITE RIVER, WEST FORK	51202020206	OWEN	INW0227_00	RACCOON CREEK-LITTLE RACCOON CREEK	INW0226_01	RACCOON CREEK	E. COLI	2006	30
WHITE RIVER, WEST FORK	51202020206	OWEN	INW0227_00	RACCOON CREEK-LITTLE RACCOON CREEK	INW0226_02	LITTLE RACCOON CREEK	E. COLI	2006	30
WHITE RIVER, WEST FORK	51202020207	GREENE	INW0228_00	RACCOON CREEK-LICK CREEK	INW0227_T1001	LICK CREEK	E. COLI	2006	30
WHITE RIVER, WEST FORK	51202020207	OWEN	INW0228_00	RACCOON CREEK-LICK CREEK	INW0227_01	RACCOON CREEK	E. COLI	2006	30

BASIN	Hydrologic Unit Code	COUNTY	Assessment Unit ID (Approved TMDL)	Assessment Unit Name (Approved TMDL)	Assessment Unit ID (Updated)	Assessment Unit Name (Updated)	Cause of Impairment	IR Cycle	TMDL Key
WHITE RIVER, WEST FORK	51202020207	OWEN	INW0228_00	RACCOON CREEK-LICK CREEK	INW0227_02	RACCOON CREEK	E. COLI	2006	30
WHITE RIVER, WEST FORK	51202020208	OWEN	INW022A_T1025	EAST FORK FISH CREEK	INW0228_01	FISH CREEK, EAST FORK	E. COLI	2006	30
WHITE RIVER, WEST FORK	51202020208	OWEN	INW022A_00	EAST FORK FISH CREEK	INW0228_01	FISH CREEK, EAST FORK	E. COLI	2006	30
WHITE RIVER, WEST FORK	51202020208	OWEN	INW022B_00	WEST FORK FISH CREEK	INW0228_T1002	FISH CREEK, WEST FORK	E. COLI	2006	30
WHITE RIVER, WEST FORK	51202020209	OWEN	INW022C_00	FISH CREEK	INW0229_01	FISH CREEK	E. COLI	2006	30
WHITE RIVER, WEST FORK	51202020209	OWEN	INW022E_00	FISH CREEK	INW0229_02	FISH CREEK	E. COLI	2006	30
WHITE RIVER, WEST FORK	51202020209	OWEN	INW022D_00	FISH CREEK	INW0229_02	FISH CREEK	E. COLI	2006	30
WHITE RIVER, WEST FORK	51202020209	OWEN	INW022C_T1001	SAND LICK CREEK	INW0229_T1001	LICK CREEK	E. COLI	2006	30
WHITE RIVER, WEST FORK	51202020209	OWEN	INW022D_T1002	FISH CREEK-UNNAMED TRIBUTARY	INW0229_T1002	FISH CREEK - UNNAMED TRIBUTARY	E. COLI	2006	30
WHITE RIVER, WEST FORK	51202020209	OWEN	INW022D_T1001	WEST FORK CREEK	INW0229_T1003	WEST FORK CREEK	E. COLI	2006	30
WHITE RIVER, WEST FORK	51202020209	OWEN	INW022E_T1001	MACK CREEK	INW0229_T1004	MACK CREEK	E. COLI	2006	30
WHITE RIVER, WEST FORK	51202020210	GREENE	INW0229_00	JACK CREEK	INW022A_T1004	JACK CREEK	E. COLI	2006	30
WHITE RIVER, WEST FORK	51202020210	OWEN	INW0226_00	MILLS CREEK/GOOSE CREEK TRIBUTARYS	INW022A_T1001	MILLS CREEK	E. COLI	2006	30
WHITE RIVER, WEST FORK	51202020210	OWEN	INW0226_00	MILLS CREEK/GOOSE CREEK TRIBUTARYS	INW022A_T1003	GOOSE CREEK	E. COLI	2006	30
WHITE RIVER, WEST FORK	51202020211	GREENE	INW022F_00	BUCKHALL CREEK/GOOSE CREEK TRIBUTARYS	INW022B_T1003	GOOSE CREEK	E. COLI	2006	30

BASIN	Hydrologic Unit Code	COUNTY	Assessment Unit ID (Approved TMDL)	Assessment Unit Name (Approved TMDL)	Assessment Unit ID (Updated)	Assessment Unit Name (Updated)	Cause of Impairment	IR Cycle	TMDL Key
WHITE RIVER, WEST FORK	51202020211	GREENE	INW022F_00	BUCKHALL CREEK/GOOSE CREEK TRIBUTARYS	INW022B_T1004	CLARK CREEK	E. COLI	2006	30
WHITE RIVER, WEST FORK	51202020211	OWEN	INW022F_00	BUCKHALL CREEK/GOOSE CREEK TRIBUTARYS	INW022B_T1002	BUCKHALL CREEK	E. COLI	2006	30
UPPER WABASH RIVER	51201010703	HAMILTON	INW0175_T1039	Stony Creek	INW0173_01	STONY CREEK	E. COLI	2010	31
WHITE RIVER, WEST FORK	51202010301	DELAWARE	INW0141_00	Killbuck Creek	INW0131_01	KILLBUCK CREEK	E. COLI	2010	31
WHITE RIVER, WEST FORK	51202010302	DELAWARE	INW0143_00	Jakes Creek - Eagle Branch	INW0132_01	JAKES CREEK	E. COLI	2010	31
WHITE RIVER, WEST FORK	51202010303	DELAWARE	INW0142_00	Killbuck Creek - Thurston Ditch	INW0133_01	KILLBUCK CREEK	E. COLI	2010	31
WHITE RIVER, WEST FORK	51202010303	DELAWARE	INW0144_00	Killbuck Creek - Pleasant Run Creek	INW0133_T1001	PLEASANT RUN CREEK	E. COLI	2010	31
WHITE RIVER, WEST FORK	51202010304	MADISON	INW0146_00	Little Killbuck Creek - Nelson Brook	INW0134_01	LITTLE KILLBUCK CREEK	E. COLI	2010	31
WHITE RIVER, WEST FORK	51202010307	MADISON	INW0145_00	Killbuck Creek	INW0137_01	KILLBUCK CREEK	E. COLI	2010	31
WHITE RIVER, WEST FORK	51202010307	MADISON	INW0145_T1016	Killbuck Creek	INW0137_01	KILLBUCK CREEK	E. COLI	2010	31
WHITE RIVER, WEST FORK	51202010307	MADISON	INW0147_T1017	Killbuck Creek - to mouth	INW0137_02	KILLBUCK CREEK	E. COLI	2010	31
WHITE RIVER, WEST FORK	51202010309	MADISON	INW0149_00	Indian Creek (Madison)	INW0139_01	INDIAN CREEK	E. COLI	2010	31
WHITE RIVER, WEST FORK	51202010401	DELAWARE	INW0151_00	Pipe Creek - Yeager Finley Menard Ditch	INW0141_01	PIPE CREEK	E. COLI	2010	31
WHITE RIVER, WEST FORK	51202010402	MADISON	INW0152_T1020	Pipe Creek	INW0142_01	PIPE CREEK	E. COLI	2010	31
WHITE RIVER, WEST FORK	51202010402	MADISON	INW0152_00	Pipe Creek	INW0142_01	PIPE CREEK	E. COLI	2010	31
WHITE RIVER, WEST FORK	51202010404	MADISON	INW0153_T1021	Pipe Creek	INW0144_01	PIPE CREEK	E. COLI	2010	31

BASIN	Hydrologic Unit Code	COUNTY	Assessment Unit ID (Approved TMDL)	Assessment Unit Name (Approved TMDL)	Assessment Unit ID (Updated)	Assessment Unit Name (Updated)	Cause of Impairment	IR Cycle	TMDL Key
WHITE RIVER, WEST FORK	51202010404	MADISON	INW0154_T1022	Pipe Creek	INW0144_02	PIPE CREEK	E. COLI	2010	31
WHITE RIVER, WEST FORK	51202010405	MADISON	INW0156_T1023	Pipe Creek	INW0145_01	PIPE CREEK	E. COLI	2010	31
WHITE RIVER, WEST FORK	51202010405	MADISON	INW0157_T1024	Pipe Creek	INW0145_01	PIPE CREEK	E. COLI	2010	31
WHITE RIVER, WEST FORK	51202010406	MADISON	INW0158_T1025	Pipe Creek	INW0146_01	PIPE CREEK	E. COLI	2010	31
WHITE RIVER, WEST FORK	51202010407	MADISON	INW0159_00	Pipe Creek - Hamilton County	INW0147_01	PIPE CREEK	E. COLI	2010	31
WHITE RIVER, WEST FORK	51202010407	MADISON	INW0159_T1026	Pipe Creek - Swanfelt Ditch to County Line	INW0147_01	PIPE CREEK	E. COLI	2010	31
WHITE RIVER, WEST FORK	51202010501	MADISON	INW0161_00	Duck Creek - Todd Ditch	INW0151_01	BIG DUCK CREEK	E. COLI	2010	31
WHITE RIVER, WEST FORK	51202010502	MADISON	INW0162_T1228	Big Duck Creek	INW0152_01	BIG DUCK CREEK	E. COLI	2010	31
WHITE RIVER, WEST FORK	51202010502	MADISON	INW0162_T1028	Duck Creek - Elwood to Little Duck Creek	INW0152_01	BIG DUCK CREEK	E. COLI	2010	31
WHITE RIVER, WEST FORK	51202010502	MADISON	INW0162_00	Little Duck Creek Basin	INW0152_02	LITTLE DUCK CREEK	E. COLI	2010	31
WHITE RIVER, WEST FORK	51202010503	MADISON	INW0163_T1029	Duck Creek - Little Duck Creek to Polywog Creek	INW0153_01	DUCK CREEK	E. COLI	2010	31
WHITE RIVER, WEST FORK	51202010503	TIPTON	INW0163_00	Polywog Creek	INW0153_T1001	POLYWOG CREEK	E. COLI	2010	31
WHITE RIVER, WEST FORK	51202010504	HAMILTON	INW0165_00	Bear Creek - West Fork Bear Creek	INW0154_01	BEAR CREEK	E. COLI	2010	31
WHITE RIVER, WEST FORK	51202010505	HAMILTON	INW0166_T1031	Duck Creek	INW0155_01	DUCK CREEK	E. COLI	2010	31
WHITE RIVER, WEST FORK	51202010505	HAMILTON	INW0164_T1030	Duck Creek	INW0155_01	DUCK CREEK	E. COLI	2010	31

BASIN	Hydrologic Unit Code	COUNTY	Assessment Unit ID (Approved TMDL)	Assessment Unit Name (Approved TMDL)	Assessment Unit ID (Updated)	Assessment Unit Name (Updated)	Cause of Impairment	IR Cycle	TMDL Key
WHITE RIVER, WEST FORK	51202010505	HAMILTON	INW0166_00	Duck Creek	INW0155_01	DUCK CREEK	E. COLI	2010	31
WHITE RIVER, WEST FORK	51202010505	HAMILTON	INW0166_T1227	Long Branch	INW0155_T1002	LONG BRANCH	E. COLI	2010	31
WHITE RIVER, WEST FORK	51202010701	HAMILTON	INW0172_00	Sugar Run and other Tributaries	INW0171_T1002	SUGAR RUN	E. COLI	2010	31
WHITE RIVER, WEST FORK	51202010702	MADISON	INW0174_00	Stony Creek - Headwaters	INW0172_01	STONY CREEK	E. COLI	2010	31
WHITE RIVER, WEST FORK	51202010703	HAMILTON	INW0175_00	Stony Creek - William Lock Ditch Tributaries	INW0173_T1001	LOCK DITCH	E. COLI	2010	31
WHITE RIVER, WEST FORK	51202010704	HAMILTON	INW0176_00	William Lehr Ditch and other tributaries	INW0174_T1001	LEHR DITCH	E. COLI	2010	31
WHITE RIVER, WEST FORK	51202010704	HAMILTON	INW0177_00	North Trib - Noblesville	INW0174_T1002	STONY CREEK - UNNAMED TRIBUTARY	E. COLI	2010	31
WHITE RIVER, WEST FORK	51202020704	HAMILTON	INW0176_T1040	Stony Creek	INW0174_01	STONY CREEK	E. COLI	2010	31
WHITE RIVER, WEST FORK	51202020704	HAMILTON	INW0177_T1041	Stony Creek	INW0174_01	STONY CREEK	E. COLI	2010	31
UPPER WABASH RIVER	51201070301	CLINTON	INB0746_01	SWAMP CREEK-MOTT DITCH	INB0731_01	SWAMP CREEK AND MOTT DITCH	IMPAIRED BIOTIC COMMUNITIES	2010	32
UPPER WABASH RIVER	51201070301	CLINTON	INB0746_T1001	FLOYD DITCH-PARIS DITCH	INB0731_T1001	PARIS AND FLOYD DITCHES	IMPAIRED BIOTIC COMMUNITIES	2010	32
UPPER WABASH RIVER	51201070302	CLINTON	INB0745_T1001A	CARTER DITCH	INB0732_01	KILMORE CREEK	IMPAIRED BIOTIC COMMUNITIES	2010	32
UPPER WABASH RIVER	51201070302	CLINTON	INB0745_T1001	COLLIER DITCH	INB0732_01	KILMORE CREEK	IMPAIRED BIOTIC COMMUNITIES	2010	32
UPPER WABASH RIVER	51201070302	CLINTON	INB0745_03	KILMORE CREEK	INB0732_01	KILMORE CREEK	IMPAIRED BIOTIC COMMUNITIES	2010	32
UPPER WABASH RIVER	51201070302	CLINTON	INB0745_02	SHANTY CREEK	INB0732_01	KILMORE CREEK	IMPAIRED BIOTIC COMMUNITIES	2010	32

BASIN	Hydrologic Unit Code	COUNTY	Assessment Unit ID (Approved TMDL)	Assessment Unit Name (Approved TMDL)	Assessment Unit ID (Updated)	Assessment Unit Name (Updated)	Cause of Impairment	IR Cycle	TMDL Key
UPPER WABASH RIVER	51201070302	TIPTON	INB0745_T1002	LYDY-FILLERWORTH DITCH	INB0732_T1002	LYDY-FILLERWORTH DITCH	IMPAIRED BIOTIC COMMUNITIES	2010	32
UPPER WABASH RIVER	51201070303	CLINTON	INB0747_T1001	DAVIS DITCH	INB0733_T1002	DAVIS DITCH	IMPAIRED BIOTIC COMMUNITIES	2010	32
UPPER WABASH RIVER	51201070303	CLINTON	INB0747_T1002	STUMP DITCH	INB0733_T1003	STUMP DITCH	IMPAIRED BIOTIC COMMUNITIES	2010	32
UPPER WABASH RIVER	51201070304	CLINTON	INB0741_T1002	DUNN DITCH-CRIPE-DITCH	INB0734_03	WILDCAT CREEK, SOUTH FORK	IMPAIRED BIOTIC COMMUNITIES	2010	32
UPPER WABASH RIVER	51201070304	CLINTON	INB0741_T1004	SOUTH FORK WILDCAT CREEK	INB0734_04	TALBERT DITCH	IMPAIRED BIOTIC COMMUNITIES	2010	32
UPPER WABASH RIVER	51201070305	CLINTON	INB0743_T1002	MANN DITCH	INB0735_T1002	MANN DITCH	IMPAIRED BIOTIC COMMUNITIES	2010	32
UPPER WABASH RIVER	51201070305	CLINTON	INB0743_00	PRAIRIE CREEK (HEADWATER)	INB0735_T1003	PRAIRIE CREEK - UNNAMED TRIBUTARY	IMPAIRED BIOTIC COMMUNITIES	2010	32
UPPER WABASH RIVER	51201070306	CLINTON	INB0749_00	KILMORE CREEK	INB0736_04	KILMORE CREEK	E. COLI	2010	32
UPPER WABASH RIVER	51201070306	CLINTON	INB0749_T1002	BOYLES DITCH	INB0736_T1005	BOYLES DITCH	IMPAIRED BIOTIC COMMUNITIES	2010	32
UPPER WABASH RIVER	51201070306	CLINTON	INB0749_T1002	BOYLES DITCH	INB0736_T1005	BOYLES DITCH	E. COLI	2010	32
UPPER WABASH RIVER	51201070306	CLINTON	INB0749_T1001	BOYLES DITCH-UNNAMED TRIBUTARY	INB0736_T1005	BOYLES DITCH	E. COLI	2010	32
UPPER WABASH RIVER	51201070306	CLINTON	INB0749_T1001	BOYLES DITCH-UNNAMED TRIBUTARY	INB0736_T1005	BOYLES DITCH	IMPAIRED BIOTIC COMMUNITIES	2010	32
UPPER WABASH RIVER	51201070307	CLINTON	INB074A_T1048	Heavilon Ditch - headwater	INB0737_T1003	HEAVILON DITCH	E. COLI	2010	32
UPPER WABASH RIVER	51201070307	CLINTON	INB074A_T1048	Heavilon Ditch - headwater	INB0737_T1003	HEAVILON DITCH	DISSOLVED OXYGEN	2010	32
UPPER WABASH RIVER	51201070308	CLINTON	INB0744_T1019	SOUTH FORK WILDCAT CREEK - MAINSTEM	INB0738_02	WILDCAT CREEK, SOUTH FORK	E. COLI	2010	32
UPPER WABASH RIVER	51201070308	CLINTON	INB074A_T1020	South Fork Wildcat Creek - mainstem	INB0738_03	WILDCAT CREEK, SOUTH FORK - UNNAMED TRIBUTARY	E. COLI	2010	32
UPPER WABASH RIVER	51201070308	CLINTON	INB0742_T1047	WILDCAT CREEK, SOUTH FORK- UNNAMED TRIBUTARY	INB0738_T1002	WILDCAT CREEK, SOUTH FORK - UNNAMED TRIBUTARY	IMPAIRED BIOTIC COMMUNITIES	2010	32

BASIN	Hydrologic Unit Code	COUNTY	Assessment Unit ID (Approved TMDL)	Assessment Unit Name (Approved TMDL)	Assessment Unit ID (Updated)	Assessment Unit Name (Updated)	Cause of Impairment	IR Cycle	TMDL Key
UPPER WABASH RIVER	51201070309	CLINTON	INB074C_00	LAURAMIE CREEK (CLINTON CO)	INB0739_01	LAURAMIE CREEK	E. COLI	2010	32
UPPER WABASH RIVER	51201070309	CLINTON	INB074C_01	LAURAMIE CREEK (TIPPECANOE CO)	INB0739_01	LAURAMIE CREEK	E. COLI	2010	32
UPPER WABASH RIVER	51201070309	CLINTON	INB074C_00	LAURAMIE CREEK (CLINTON CO)	INB0739_01	LAURAMIE CREEK	IMPAIRED BIOTIC COMMUNITIES	2010	32
UPPER WABASH RIVER	51201070309	CLINTON	INB074C_T1001	MCCLELLEN FICKLE DITCH	INB0739_T1001	MCCLELLEN FICKLE DITCH	IMPAIRED BIOTIC COMMUNITIES	2010	32
UPPER WABASH RIVER	51201070309	CLINTON	INB074C_T1001	MCCLELLEN FICKLE DITCH	INB0739_T1001	MCCLELLEN FICKLE DITCH	E. COLI	2010	32
UPPER WABASH RIVER	51201070309	TIPPECANOE	INB074C_T1002	HENTZ DITCH	INB0739_T1002	HENTZ DITCH	E. COLI	2010	32
UPPER WABASH RIVER	51201070309	TIPPECANOE	INB074C_T1003	ANDERSON DITCH	INB0739_T1003	ANDERSON DITCH	E. COLI	2010	32
UPPER WABASH RIVER	51201070311	TIPPECANOE	INB074D_T1022	SOUTH FORK WILDCAT CREEK	INB073B_01	WILDCAT CREEK, SOUTH FORK	E. COLI	2010	32
UPPER WABASH RIVER	51201070311	TIPPECANOE	INB074E_00	SOUTH FORK WILDCAT CREEK - CARY CAMP	INB073B_02	WILDCAT CREEK, SOUTH FORK	E. COLI	2010	32
UPPER WABASH RIVER	51201070311	TIPPECANOE	INB074E_T1023	SOUTH FORK WILDCAT CREEK	INB073B_02	WILDCAT CREEK, SOUTH FORK	E. COLI	2010	32
UPPER WABASH RIVER	51201070311	TIPPECANOE	INB074D_T1050	Unnamed tributary basin	INB073B_T1001	WILDCAT CREEK, SOUTH FORK - UNNAMED TRIBUTARY	IMPAIRED BIOTIC COMMUNITIES	2010	32
GREAT MIAMI RIVER	50800030103	FAYETTE	ING0335_00*	DEETZ DITCH	ING0335_01	DEETZ DITCH	E. COLI	2010	33
GREAT MIAMI RIVER	50800030103	RANDOLPH	ING0313_00*	NETTLE CREEK	ING0313_06	NETTLE CREEK	E. COLI	2010	33
GREAT MIAMI RIVER	50800030104	RANDOLPH	ING0312_T1002*	Whitewater River, West Fork	ING0314_04	WHITEWATER RIVER	E. COLI	2010	33
GREAT MIAMI RIVER	50800030104	RANDOLPH	ING0311_T1001*	Whitewater River, WF	ING0314_04	WHITEWATER RIVER	E. COLI	2010	33
GREAT MIAMI RIVER	50800030106	FAYETTE	ING0318_00*	SIMON CREEK - ROY RUN	ING0316_T1006	ROY RUN	E. COLI	2010	33
GREAT MIAMI RIVER	50800030108	HENRY	ING0314_00*	WHITEWATER RIVER - PRONGHORN RUN	ING0318_T1003	BEAR CREEK	E. COLI	2010	33
GREAT MIAMI RIVER	50800030108	WAYNE	ING0314_T1003*	Whitewater River, West Fork	ING0318_01	WHITEWATER RIVER	E. COLI	2010	33
GREAT MIAMI RIVER	50800030108	WAYNE	ING031E_T1005*	WHITEWATER RIVER - MILTON	ING0318_02	WHITEWATER RIVER	E. COLI	2010	33
GREAT MIAMI RIVER	50800030108	WAYNE	ING0316_T1004*	Whitewater River, West Fork	ING0318_02	WHITEWATER RIVER	E. COLI	2010	33
GREAT MIAMI RIVER	50800030108	WAYNE	ING0314_00*	WHITEWATER RIVER - PRONGHORN RUN	ING0318_T1002	NETTLE CREEK	E. COLI	2010	33

BASIN	Hydrologic Unit Code	COUNTY	Assessment Unit ID (Approved TMDL)	Assessment Unit Name (Approved TMDL)	Assessment Unit ID (Updated)	Assessment Unit Name (Updated)	Cause of Impairment	IR Cycle	TMDL Key
GREAT MIAMI RIVER	50800030108	WAYNE	ING0316_00*	WHITEWATER RIVER - CRIETZ CREEK	ING0318_T1007	CRIETZ CREEK	E. COLI	2010	33
GREAT MIAMI RIVER	50800030201	FAYETTE	ING0347_00*	MUD CREEK - UNNAMED TRIBUTARY	ING0343_02	MUD CREEK - UNNAMED TRIBUTARY	E. COLI	2010	33
GREAT MIAMI RIVER	50800030202	RANDOLPH	ING0323_00*	GREENS FORK CREEK MORGAN CREEK	ING0322_01	GREENS FORK	E. COLI	2010	33
GREAT MIAMI RIVER	50800030202	RANDOLPH	ING0323_T1002*	MUD CREEK	ING0322_T1012	MUD CREEK	E. COLI	2010	33
GREAT MIAMI RIVER	50800030202	RANDOLPH	ING0323_T1001*	BLOOMINGPORT CREEK AND UNNAMED TRIBUTARIES	ING0322_T1012	BLOOMINGPORT CREEK	E. COLI	2010	33
GREAT MIAMI RIVER	50800030203	WAYNE	ING0324_00*	PIGEON CREEK	ING0323_01	PIGEON CREEK	E. COLI	2010	33
GREAT MIAMI RIVER	50800030204	WAYNE	ING0326_00*	PIGEON CREEK - UNNAMED TRIBUTARY	ING0324_01	PIGEON CREEK - UNNAMED TRIBUTARY	E. COLI	2010	33
GREAT MIAMI RIVER	50800030204	WAYNE	ING0325_00*	PIGEON CREEK - UNNAMED TRIBUTARY	ING0324_01	PIGEON CREEK - UNNAMED TRIBUTARY	E. COLI	2010	33
GREAT MIAMI RIVER	50800030301	RANDOLPH	ING0331_00*	JOHNSON DITCH	ING0331_01	NOLANDS FORK	E. COLI	2010	33
GREAT MIAMI RIVER	50800030301	RANDOLPH	ING0331_00*	JOHNSON DITCH	ING0331_T1010	BOWEN DITCH	E. COLI	2010	33
GREAT MIAMI RIVER	50800030301	RANDOLPH	ING0331_00*	JOHNSON DITCH	ING0331_T1011	CRETE DRAIN	E. COLI	2010	33
GREAT MIAMI RIVER	50800030301	RANDOLPH	ING0331_00*	JOHNSON DITCH	ING0331_T1012	KELLY DITCH	E. COLI	2010	33
GREAT MIAMI RIVER	50800030301	RANDOLPH	ING0331_00*	JOHNSON DITCH	ING0331_T1013	NOLANDS FORK - UNNAMED TRIBUTARY	E. COLI	2010	33
GREAT MIAMI RIVER	50800030301	WAYNE	ING0331_00*	JOHNSON DITCH	ING0331_T1014	POLE CREEK	E. COLI	2010	33
GREAT MIAMI RIVER	50800030301	WAYNE	ING0331_00*	JOHNSON DITCH	ING0331_T1015	SLOW RUN	E. COLI	2010	33
GREAT MIAMI RIVER	50800030301	WAYNE	ING0331_00*	JOHNSON DITCH	ING0331_T1016	YOUNGS BRANCH	E. COLI	2010	33
GREAT MIAMI RIVER	50800030302	WAYNE	ING0332_01*	JOHNSON DITCH - UNNAMED TRIBUTARY	ING0332_02	JOHNSON DITCH - UNNAMED TRIBUTARY	E. COLI	2010	33
GREAT MIAMI RIVER	50800030303	WAYNE	ING0333_00*	TURKEY CREEK	ING0333_01	TURKEY CREEK	E. COLI	2010	33
GREAT MIAMI RIVER	50800030304	WAYNE	ING0334_00*	TURKEY CREEK - UNNAMED TRIBUTARY	ING0334_01	TURKEY CREEK - UNNAMED TRIBUTARY	E. COLI	2010	33
GREAT MIAMI RIVER	50800030403	FAYETTE	ING0347_01*	MUD CREEK	ING0343_01	MUD CREEK	E. COLI	2010	33

BASIN	Hydrologic Unit Code	COUNTY	Assessment Unit ID (Approved TMDL)	Assessment Unit Name (Approved TMDL)	Assessment Unit ID (Updated)	Assessment Unit Name (Updated)	Cause of Impairment	IR Cycle	TMDL Key
GREAT MIAMI RIVER	50800030403	FAYETTE	ING0346_00*	TURKEY CREEK	ING0343_01	TURKEY CREEK	E. COLI	2010	33
GREAT MIAMI RIVER	50800030408	FAYETTE	ING0349_00*	INLET TO GOLDEN LAKE	ING0348_T1003	INLET TO GOLDEN LAKE	E. COLI	2010	33
UPPER ILLINOIS RIVER	71200010102	ST. JOSEPH	INK0123_00	YELLOW BANK CREEK - JORDAN CREEK	INK0112_01	JORDANS CREEK	E. COLI	2010	34
UPPER ILLINOIS RIVER	71200010102	ST. JOSEPH	INK0123_00	YELLOW BANK CREEK - JORDAN CREEK	INK0112_02	YELLOW BANK CREEK	E. COLI	2010	34
UPPER ILLINOIS RIVER	71200010102	ST. JOSEPH	NA	NA - New reach indexed at high resolution	INK0112_02A	YELLOW BANK CREEK	E. COLI	2010	34
UPPER ILLINOIS RIVER	71200010103	LAPORTE	INK0122_00	PINE CREEK - PETER SARBER DITCH	INK0113_T1002	PINE CREEK - UNNAMED TRIBUTARY	E. COLI	2010	34
UPPER ILLINOIS RIVER	71200010103	MARSHALL	INK0122_00	PINE CREEK - PETER SARBER DITCH	INK0113_T1001	LEMERT DITCH	E. COLI	2010	34
UPPER ILLINOIS RIVER	71200010103	ST. JOSEPH	INK0122_00	PINE CREEK - PETER SARBER DITCH	INK0113_01	PINE CREEK	E. COLI	2010	34
UPPER ILLINOIS RIVER	71200010105	ST. JOSEPH	INK0125_00	KARLOFFEL CREEK	INK0115_01	POTATO CREEK	E. COLI	2010	34
UPPER ILLINOIS RIVER	71200010105	ST. JOSEPH	INK0125_00	KARLOFFEL CREEK	INK0115_T1001	KANE DITCH	E. COLI	2010	34
UPPER ILLINOIS RIVER	71200010105	ST. JOSEPH	INK0125_00	KARLOFFEL CREEK	INK0115_T1002	KARLOFFEL CREEK (UPSTREAM OF RUPET LAKE)	E. COLI	2010	34
UPPER ILLINOIS RIVER	71200010105	ST. JOSEPH	INK0125_00	KARLOFFEL CREEK	INK0115_T1003	RUPEL LAKE - UNNAMED TRIBUTARY DITCH	E. COLI	2010	34
UPPER ILLINOIS RIVER	71200010105	ST. JOSEPH	INK0125_00	KARLOFFEL CREEK	INK0115_T1004	KARLOFFEL CREEK (NORTH LIBERTY)	E. COLI	2010	34
UPPER ILLINOIS RIVER	71200010106	LAPORTE	INK0126_00	PINE CREEK-HORACE MILLER DITCH	INK0116_01	CANAL DITCH - UNNAMED TRIBUTARY	E. COLI	2010	34
UPPER ILLINOIS RIVER	71200010106	LAPORTE	NA	NA - New reach indexed at high resolution	INK0116_01A	CANAL DITCH - UNNAMED TRIBUTARY	E. COLI	2010	34
UPPER ILLINOIS RIVER	71200010106	LAPORTE	INK0126_00	PINE CREEK-HORACE MILLER DITCH	INK0116_T1001	CANAL DITCH - UNNAMED TRIBUTARY	E. COLI	2010	34
UPPER ILLINOIS RIVER	71200010106	LAPORTE	INK0126_00	PINE CREEK-HORACE MILLER DITCH	INK0116_T1002	CANAL DITCH - UNNAMED TRIBUTARY	E. COLI	2010	34

BASIN	Hydrologic Unit Code	COUNTY	Assessment Unit ID (Approved TMDL)	Assessment Unit Name (Approved TMDL)	Assessment Unit ID (Updated)	Assessment Unit Name (Updated)	Cause of Impairment	IR Cycle	TMDL Key
UPPER ILLINOIS RIVER	71200010106	LAPORTE	INK0126_00	PINE CREEK-HORACE MILLER DITCH	INK0116_T1004	CANAL DITCH - UNNAMED TRIBUTARY	E. COLI	2010	34
UPPER ILLINOIS RIVER	71200010106	ST. JOSEPH	NA	NA - New reach indexed at high resolution	INK0116_T1002A	CANAL DITCH - UNNAMED TRIBUTARY	E. COLI	2010	34
UPPER ILLINOIS RIVER	71200010106	ST. JOSEPH	INK0126_00	PINE CREEK-HORACE MILLER DITCH	INK0116_T1003	CANAL DITCH - UNNAMED TRIBUTARY	E. COLI	2010	34
UPPER ILLINOIS RIVER	71200010203	ST. JOSEPH	INK0116_00	GEYER DITCH - GORDON AIRPORT/ CRUMSTOWN	INK0123_01	GEYER DITCH	E. COLI	2010	34
UPPER ILLINOIS RIVER	71200010203	ST. JOSEPH	NA	NA - New reach indexed at high resolution	INK0123_01A	GEYER DITCH - UNNAMED TRIBUTARY	E. COLI	2010	34
UPPER ILLINOIS RIVER	71200010203	ST. JOSEPH	NA	NA - New reach indexed at high resolution	INK0123_01B	GEYER DITCH - UNNAMED TRIBUTARY	E. COLI	2010	34
UPPER ILLINOIS RIVER	71200010203	ST. JOSEPH	NA	NA - New reach indexed at high resolution	INK0123_01C	GEYER DITCH - UNNAMED TRIBUTARY	E. COLI	2010	34
UPPER ILLINOIS RIVER	71200010203	ST. JOSEPH	INK0116_00	GEYER DITCH - GORDON AIRPORT/ CRUMSTOWN	INK0123_T1001	GEYER DITCH - UNNAMED TRIBUTARY	E. COLI	2010	34
UPPER ILLINOIS RIVER	71200010203	ST. JOSEPH	INK0116_00	GEYER DITCH - GORDON AIRPORT/ CRUMSTOWN	INK0123_T1002	GEYER DITCH - UNNAMED TRIBUTARY	E. COLI	2010	34
UPPER ILLINOIS RIVER	71200010203	ST. JOSEPH	INK0116_00	GEYER DITCH - GORDON AIRPORT/ CRUMSTOWN	INK0123_T1003	GEYER DITCH - UNNAMED TRIBUTARY	E. COLI	2010	34
UPPER ILLINOIS RIVER	71200010203	ST. JOSEPH	INK0116_00	GEYER DITCH - GORDON AIRPORT/ CRUMSTOWN	INK0123_T1004	GEYER DITCH - UNNAMED TRIBUTARY	E. COLI	2010	34
UPPER ILLINOIS RIVER	71200010204	ST. JOSEPH	INK0117_00	LASKOWSKI/NIESPODZIANY DITCHES	INK0124_03	NIESPODZIANY DITCH	E. COLI	2010	34
UPPER ILLINOIS RIVER	71200010204	ST. JOSEPH	NA	NA - New reach indexed at high resolution	INK0124_03A	NIESPODZIANY DITCH - UNNAMED TRIBUTARY	E. COLI	2010	34
UPPER ILLINOIS RIVER	71200010204	ST. JOSEPH	NA	NA - New reach indexed at high resolution	INK0124_03B	NIESPODZIANY DITCH - UNNAMED TRIBUTARY	E. COLI	2010	34
UPPER ILLINOIS RIVER	71200010204	ST. JOSEPH	INK0117_00	LASKOWSKI/NIESPODZIANY DITCHES	INK0124_03C	NIESPODZIANY DITCH - UNNAMED TRIBUTARY	E. COLI	2010	34

BASIN	Hydrologic Unit Code	COUNTY	Assessment Unit ID (Approved TMDL)	Assessment Unit Name (Approved TMDL)	Assessment Unit ID (Updated)	Assessment Unit Name (Updated)	Cause of Impairment	IR Cycle	TMDL Key
UPPER ILLINOIS RIVER	71200010204	ST. JOSEPH	NA	NA - New reach indexed at high resolution	INK0124_03D	NIESPODZIANY DITCH - UNNAMED TRIBUTARY	E. COLI	2010	34
UPPER ILLINOIS RIVER	71200010204	ST. JOSEPH	NA	NA - New reach indexed at high resolution	INK0124_03E	NIESPODZIANY DITCH - UNNAMED TRIBUTARY	E. COLI	2010	34
UPPER ILLINOIS RIVER	71200010204	ST. JOSEPH	INK0117_00	LASKOWSKI/NIESPODZIANY DITCHES	INK0124_T1005	NIESPODZIANY DITCH - UNNAMED TRIBUTARY	E. COLI	2010	34
UPPER ILLINOIS RIVER	71200010206	ST. JOSEPH	INK0112_00	ALDRICH DITCH - SCHANG DITCH	INK0126_01	KANKAKEE RIVER CANAL	E. COLI	2010	34
UPPER ILLINOIS RIVER	71200010206	ST. JOSEPH	INK0112_00	ALDRICH DITCH - SCHANG DITCH	INK0126_02	KANKAKEE RIVER - UNNAMED TRIBUTARY	E. COLI	2010	34
UPPER ILLINOIS RIVER	71200010206	ST. JOSEPH	INK0112_00	ALDRICH DITCH - SCHANG DITCH	INK0126_02A	KANKAKEE RIVER - UNNAMED TRIBUTARY	E. COLI	2010	34
UPPER ILLINOIS RIVER	71200010208	LAPORTE	INK011B_00	COLLINS DITCH	INK0128_01	LITTLE KANKAKEE RIVER	E. COLI	2010	34
UPPER ILLINOIS RIVER	71200010208	LAPORTE	NA	NA - New reach indexed at high resolution	INK0128_01A	LITTLE KANKAKEE RIVER	E. COLI	2010	34
UPPER ILLINOIS RIVER	71200010208	LAPORTE	INK011C_00	LITTLE KANKAKEE RIVER-BYRON	INK0128_02	LITTLE KANKAKEE RIVER	E. COLI	2010	34
UPPER ILLINOIS RIVER	71200010208	LAPORTE	INK011C_00	LITTLE KANKAKEE RIVER-BYRON	INK0128_02A	LITTLE KANKAKEE RIVER - UNNAMED TRIBUTARY	E. COLI	2010	34
UPPER ILLINOIS RIVER	71200010208	LAPORTE	INK011D_00	LITTLE KANKAKEE RIVER-MILL CREEK-FISH LAKES	INK0128_02B	MILL CREEK	E. COLI	2010	34
UPPER ILLINOIS RIVER	71200010208	LAPORTE	INK011C_00	LITTLE KANKAKEE RIVER-BYRON	INK0128_T1001	COLLINS DITCH	E. COLI	2010	34
UPPER ILLINOIS RIVER	71200010208	LAPORTE	INK011C_00	LITTLE KANKAKEE RIVER-BYRON	INK0128_T1002	LITTLE KANKAKEE RIVER - UNNAMED TRIBUTARY	E. COLI	2010	34
UPPER ILLINOIS RIVER	71200010209	LAPORTE	INK011D_T1002	KANKAKEE RIVER	INK0129_M1001	KANKAKEE RIVER	E. COLI	2010	34
UPPER ILLINOIS RIVER	71200010209	LAPORTE	INK011A_T1001	KANKAKEE RIVER-MAINSTEM	INK0129_M1001	KANKAKEE RIVER	E. COLI	2010	34
UPPER ILLINOIS RIVER	71200010209	LAPORTE	NA	NA - New reach indexed at high resolution	INK0129_M1001C	KANKAKEE RIVER - UNNAMED TRIBUTARY	E. COLI	2010	34
UPPER ILLINOIS RIVER	71200010209	LAPORTE	NA	NA - New reach indexed at high resolution	INK0129_M1001D	KANKAKEE RIVER - UNNAMED TRIBUTARY	E. COLI	2010	34

BASIN	Hydrologic Unit Code	COUNTY	Assessment Unit ID (Approved TMDL)	Assessment Unit Name (Approved TMDL)	Assessment Unit ID (Updated)	Assessment Unit Name (Updated)	Cause of Impairment	IR Cycle	TMDL Key
UPPER ILLINOIS RIVER	71200010209	LAPORTE	NA	NA - New reach indexed at high resolution	INK0129_M1001E	KANKAKEE RIVER - UNNAMED TRIBUTARY	E. COLI	2010	34
UPPER ILLINOIS RIVER	71200010209	LAPORTE	NA	NA - New reach indexed at high resolution	INK0129_M1001F	KANKAKEE RIVER - UNNAMED TRIBUTARY	E. COLI	2010	34
UPPER ILLINOIS RIVER	71200010209	LAPORTE	NA	NA - New reach indexed at high resolution	INK0129_M1001G	KANKAKEE RIVER - UNNAMED TRIBUTARY	E. COLI	2010	34
UPPER ILLINOIS RIVER	71200010209	LAPORTE	NA	NA - New reach indexed at high resolution	INK0129_M1001H	KANKAKEE RIVER - UNNAMED TRIBUTARY	E. COLI	2010	34
UPPER ILLINOIS RIVER	71200010209	LAPORTE	NA	NA - New reach indexed at high resolution	INK0129_M1001I	KANKAKEE RIVER - UNNAMED TRIBUTARY	E. COLI	2010	34
UPPER ILLINOIS RIVER	71200010209	LAPORTE	INK0119_00	COUNTY LINE DITCH	INK0129_T1001	RHODA DITCH	E. COLI	2010	34
UPPER ILLINOIS RIVER	71200010209	LAPORTE	NA	NA - New reach indexed at high resolution	INK0129_T1001A	RHODA DITCH - UNNAMED TRIBUTARY	E. COLI	2010	34
UPPER ILLINOIS RIVER	71200010209	LAPORTE	INK011D_00	LITTLE KANKAKEE RIVER-MILL CREEK-FISH LAKES	INK0129_T1002	BARRINGER DITCH	E. COLI	2010	34
UPPER ILLINOIS RIVER	71200010209	ST. JOSEPH	INK011A_00	KANKAKEE RIVER-SOUSLEY LAKE-TASCHER DT	INK0129_M1001A	KANKAKEE RIVER CANAL - UNNAMED DITCH	E. COLI	2010	34
UPPER ILLINOIS RIVER	71200010209	ST. JOSEPH	INK011A_00	KANKAKEE RIVER-SOUSLEY LAKE-TASCHER DT	INK0129_M1001B	KANKAKEE RIVER - UNNAMED TRIBUTARY	E. COLI	2010	34
UPPER ILLINOIS RIVER	71200010209	ST. JOSEPH	NA	NA - New reach indexed at high resolution	INK0129_T1003	KALE LAKE INLET	E. COLI	2010	34
UPPER ILLINOIS RIVER	71200010302	MARSHALL	INK0152_00	YELLOW RIVER - NEWCOMER/ HERSCHBERGER DITCHES	INK0132_01	YELLOW RIVER	E. COLI	2010	34
UPPER ILLINOIS RIVER	71200010302	MARSHALL	INK0152_00	YELLOW RIVER - NEWCOMER/ HERSCHBERGER DITCHES	INK0132_T1001	SARAH HERSHBERGER DITCH	E. COLI	2010	34
UPPER ILLINOIS RIVER	71200010302	ST. JOSEPH	INK0152_00	YELLOW RIVER - NEWCOMER/ HERSCHBERGER DITCHES	INK0132_T1002	YELLOW RIVER - UNNAMED TRIBUTARY	E. COLI	2010	34
UPPER ILLINOIS RIVER	71200010303	KOSCIUSKO	INK0154_00	ARMEY DITCH	INK0133_01	ARMEY DITCH	E. COLI	2010	34
UPPER ILLINOIS RIVER	71200010303	KOSCIUSKO	INK0155_00	ARMEY DITCH	INK0133_T1001	ZEIGER DITCH	E. COLI	2010	34
UPPER ILLINOIS RIVER	71200010305	ST. JOSEPH	INK0157_T1114	BUNCH DITCH, WEST BRANCH	INK0135_01	BUNCH DITCH, WEST BRANCH	E. COLI	2010	34

BASIN	Hydrologic Unit Code	COUNTY	Assessment Unit ID (Approved TMDL)	Assessment Unit Name (Approved TMDL)	Assessment Unit ID (Updated)	Assessment Unit Name (Updated)	Cause of Impairment	IR Cycle	TMDL Key
UPPER ILLINOIS RIVER	71200010305	ST. JOSEPH	NA	NA - New reach indexed at high resolution	INK0135_01A	BUNCH DITCH, WEST BRANCH - UNNAMED TRIBUTARY	E. COLI	2010	34
UPPER ILLINOIS RIVER	71200010305	ST. JOSEPH	INK0157_00	STOCK DITCH	INK0135_02	BUNCH DITCH, EAST BRANCH	E. COLI	2010	34
UPPER ILLINOIS RIVER	71200010305	ST. JOSEPH	INK0157_T1114	BUNCH DITCH, WEST BRANCH	INK0135_T1001	MATTINGLY DITCH	E. COLI	2010	34
UPPER ILLINOIS RIVER	71200010307	KOSCIUSKO	INK015B_00	DAUSMAN DITCH - LEMLER DITCH	INK0137_01	KINNEY DITCH	E. COLI	2010	34
UPPER ILLINOIS RIVER	71200010307	KOSCIUSKO	INK015B_00	DAUSMAN DITCH - LEMLER DITCH	INK0137_T1001	SECHRIST DITCH	E. COLI	2010	34
UPPER ILLINOIS RIVER	71200010309	MARSHALL	INK0155_00	ARMEY DITCH	INK0139_01	YELLOW RIVER	E. COLI	2010	34
UPPER ILLINOIS RIVER	71200010309	MARSHALL	INK0158_00	YELLOW RIVER	INK0139_02	YELLOW RIVER	E. COLI	2010	34
UPPER ILLINOIS RIVER	71200010309	MARSHALL	INK0159_00	SELLS DITCH	INK0139_T1002	SELLS DITCH	E. COLI	2010	34
UPPER ILLINOIS RIVER	71200010311	JASPER	INK015G_00	YELLOW RIVER - ELMER SELTENRIGHT DITCH	INK01B3_T1005	BROWN LEVEE DITCH	E. COLI	2010	34
UPPER ILLINOIS RIVER	71200010311	MARSHALL	INK015G_00	YELLOW RIVER - ELMER SELTENRIGHT DITCH	INK013B_04	SELLENRIGHT DITCH	E. COLI	2010	34
UPPER ILLINOIS RIVER	71200010311	MARSHALL	INK015G_T1101	ELMER-SELLENRIGHT DITCH HEADWATERS	INK013B_04	SELLENRIGHT DITCH	E. COLI	2010	34
UPPER ILLINOIS RIVER	71200010311	NEWTON	INK015G_00	YELLOW RIVER - ELMER SELTENRIGHT DITCH	INK01B3_T1004	BROWN LEVEE DITCH - UNNAMED TRIBUTARY	E. COLI	2010	34
UPPER ILLINOIS RIVER	71200010312	MARSHALL	INK015F_00	YELLOW RIVER	INK013C_01	YELLOW RIVER	E. COLI	2010	34
UPPER ILLINOIS RIVER	71200010312	MARSHALL	INK015F_00	YELLOW RIVER	INK013C_T1001	DANIELS DITCH	E. COLI	2010	34
UPPER ILLINOIS RIVER	71200010312	MARSHALL	INK015F_00	YELLOW RIVER	INK013C_T1002	YELLOW RIVER - UNNAMED TRIBUTARY	E. COLI	2010	34
UPPER ILLINOIS RIVER	71200010312	MARSHALL	INK015F_00	YELLOW RIVER	INK013C_T1003	SELTENRIGHT DITCH	E. COLI	2010	34
UPPER ILLINOIS RIVER	71200010312	MARSHALL	INK015F_00	YELLOW RIVER	INK013C_T1004	GREER DITCH	E. COLI	2010	34
UPPER ILLINOIS RIVER	71200010312	MARSHALL	INK015F_00	YELLOW RIVER	INK013C_T1005	ZIMMER DITCH	E. COLI	2010	34
UPPER ILLINOIS RIVER	71200010405	LAPORTE	INK0131_T1003	KANKAKEE RIVER-MAINSTEM	INK0145_M1002	KANKAKEE RIVER	E. COLI	2010	34
UPPER ILLINOIS RIVER	71200010405	LAPORTE	INK0133_T1004	KANKAKEE RIVER-MAINSTEM	INK0145_M1002	KANKAKEE RIVER	E. COLI	2010	34
UPPER ILLINOIS RIVER	71200010405	LAPORTE	INK0134_T1005	KANKAKEE RIVER-MAINSTEM	INK0145_M1002	KANKAKEE RIVER	E. COLI	2010	34

BASIN	Hydrologic Unit Code	COUNTY	Assessment Unit ID (Approved TMDL)	Assessment Unit Name (Approved TMDL)	Assessment Unit ID (Updated)	Assessment Unit Name (Updated)	Cause of Impairment	IR Cycle	TMDL Key
UPPER ILLINOIS RIVER	71200010405	LAPORTE	INK0138_T1006	KANKAKEE RIVER-MAINSTEM	INK0145_M1002	KANKAKEE RIVER	E. COLI	2010	34
UPPER ILLINOIS RIVER	71200010405	LAPORTE	NA	NA - New reach indexed at high resolution	INK0145_M1002A	KANKAKEE RIVER - UNNAMED TRIBUTARY	E. COLI	2010	34
UPPER ILLINOIS RIVER	71200010405	LAPORTE	NA	NA - New reach indexed at high resolution	INK0145_M1002B	KANKAKEE RIVER - UNNAMED TRIBUTARY	E. COLI	2010	34
UPPER ILLINOIS RIVER	71200010405	LAPORTE	NA	NA - New reach indexed at high resolution	INK0145_M1002C	KANKAKEE RIVER - UNNAMED TRIBUTARY	E. COLI	2010	34
UPPER ILLINOIS RIVER	71200010405	LAPORTE	INK0131_00	DEWAELE DITCH	INK0145_T1001	KANKAKEE RIVER - UNNAMED TRIBUTARY	E. COLI	2010	34
UPPER ILLINOIS RIVER	71200010405	LAPORTE	INK0133_00	KANKAKEE RIVER- JOHNANI/WINCHELL DITCHES	INK0145_T1002	KANKAKEE RIVER - UNNAMED TRIBUTARY	E. COLI	2010	34
UPPER ILLINOIS RIVER	71200010405	LAPORTE	NA	NA - New reach indexed at high resolution	INK0145_T1002A	KANKAKEE RIVER - UNNAMED TRIBUTARY	E. COLI	2010	34
UPPER ILLINOIS RIVER	71200010405	LAPORTE	INK0133_00	KANKAKEE RIVER- JOHNANI/WINCHELL DITCHES	INK0145_T1003	KANKAKEE RIVER - UNNAMED TRIBUTARY	E. COLI	2010	34
UPPER ILLINOIS RIVER	71200010405	LAPORTE	NA	NA - New reach indexed at high resolution	INK0145_T1003A	KANKAKEE RIVER - UNNAMED TRIBUTARY	E. COLI	2010	34
UPPER ILLINOIS RIVER	71200010405	LAPORTE	INK0133_00	KANKAKEE RIVER- JOHNANI/WINCHELL DITCHES	INK0145_T1004	KANKAKEE RIVER - UNNAMED TRIBUTARY	E. COLI	2010	34
UPPER ILLINOIS RIVER	71200010405	LAPORTE	NA	NA - New reach indexed at high resolution	INK0145_T1004A	KANKAKEE RIVER - UNNAMED TRIBUTARY	E. COLI	2010	34
UPPER ILLINOIS RIVER	71200010405	LAPORTE	INK0134_00	JENSEN/PLACE DITCHES AND OTHER TRIBS	INK0145_T1005	JENSEN DITCH	E. COLI	2010	34
UPPER ILLINOIS RIVER	71200010405	LAPORTE	INK0134_00	JENSEN/PLACE DITCHES AND OTHER TRIBS	INK0145_T1006	KYLE DITCH	E. COLI	2010	34
UPPER ILLINOIS RIVER	71200010405	LAPORTE	INK0134_00	JENSEN/PLACE DITCHES AND OTHER TRIBS	INK0145_T1007	KANKAKEE RIVER - UNNAMED TRIBUTARY	E. COLI	2010	34
UPPER ILLINOIS RIVER	71200010405	LAPORTE	INK0138_00	KANKAKEE RIVER-LONG DITCH	INK0145_T1009	LONG DITCH	E. COLI	2010	34
UPPER ILLINOIS RIVER	71200010405	LAPORTE	INK0138_00	KANKAKEE RIVER-LONG DITCH	INK0145_T1010	KANKAKEE RIVER - UNNAMED TRIBUTARY	E. COLI	2010	34

BASIN	Hydrologic Unit Code	COUNTY	Assessment Unit ID (Approved TMDL)	Assessment Unit Name (Approved TMDL)	Assessment Unit ID (Updated)	Assessment Unit Name (Updated)	Cause of Impairment	IR Cycle	TMDL Key
UPPER ILLINOIS RIVER	71200010405	LAPORTE	INK0138_00	KANKAKEE RIVER-LONG DITCH	INK0145_T1011	KANKAKEE RIVER - UNNAMED TRIBUTARY	E. COLI	2010	34
UPPER ILLINOIS RIVER	71200010405	STARKE	INK0134_00	JENSEN/PLACE DITCHES AND OTHER TRIBS	INK0145_T1008	KANKAKEE RIVER - UNNAMED TRIBUTARY	E. COLI	2010	34
UPPER ILLINOIS RIVER	71200010408	STARKE	INK013C_T1007	KANKAKEE RIVER-MAINSTEM	INK0148_M1003	KANKAKEE RIVER	E. COLI	2010	34
UPPER ILLINOIS RIVER	71200010501	MARSHALL	INK0164_00	WOLF CREEK (MARSHALL)	INK0151_01	WOLF CREEK	E. COLI	2010	34
UPPER ILLINOIS RIVER	71200010501	MARSHALL	NA	NA - New reach indexed at high resolution	INK0151_01A	WOLF CREEK - UNNAMED TRIBUTARY	E. COLI	2010	34
UPPER ILLINOIS RIVER	71200010501	MARSHALL	INK0164_00	WOLF CREEK (MARSHALL)	INK0151_T1001	WOLF CREEK - UNNAMED TRIBUTARY	E. COLI	2010	34
UPPER ILLINOIS RIVER	71200010501	MARSHALL	INK0164_T1102	MEYERS DITCH BASIN	INK0151_T1002	MYERS DITCH	E. COLI	2010	34
UPPER ILLINOIS RIVER	71200010501	MARSHALL	INK0164_00	WOLF CREEK (MARSHALL)	INK0151_T1003	LEFFERT DITCH	E. COLI	2010	34
UPPER ILLINOIS RIVER	71200010501	MARSHALL	INK0164_00	WOLF CREEK (MARSHALL)	INK0151_T1004	WOLF CREEK - UNNAMED TRIBUTARY	E. COLI	2010	34
UPPER ILLINOIS RIVER	71200010501	MARSHALL	INK0164_00	WOLF CREEK (MARSHALL)	INK0151_T1005	HARTMAN DITCH	E. COLI	2010	34
UPPER ILLINOIS RIVER	71200010503	MARSHALL	INK0165_00	YELLOW RIVER - LISTENBERGER/CLIFFTON DITCHES	INK0153_01	YELLOW RIVER	E. COLI	2010	34
UPPER ILLINOIS RIVER	71200010503	MARSHALL	INK0165_00	YELLOW RIVER - LISTENBERGER/CLIFFTON DITCHES	INK0153_T1001	CLIFTON BRANCH	E. COLI	2010	34
UPPER ILLINOIS RIVER	71200010503	MARSHALL	INK0165_00	YELLOW RIVER - LISTENBERGER/CLIFFTON DITCHES	INK0153_T1002	LOWRY DITCH	E. COLI	2010	34
UPPER ILLINOIS RIVER	71200010504	MARSHALL	INK0167_00	GUNARD ANDERSON - CARL GJEMRE DITCHES	INK0154_01	EAGLE CREEK	E. COLI	2010	34
UPPER ILLINOIS RIVER	71200010504	MARSHALL	INK0168_00	EAGLE LAKE - HARRY COOL CREEK	INK0154_T1001	COOL DITCH - UNNAMED TRIBUTARY	E. COLI	2010	34
UPPER ILLINOIS RIVER	71200010504	MARSHALL	INK0167_00	GUNARD ANDERSON - CARL GJEMRE DITCHES	INK0154_T1002	EAGLE CREEK - UNNAMED TRIBUTARY	E. COLI	2010	34

BASIN	Hydrologic Unit Code	COUNTY	Assessment Unit ID (Approved TMDL)	Assessment Unit Name (Approved TMDL)	Assessment Unit ID (Updated)	Assessment Unit Name (Updated)	Cause of Impairment	IR Cycle	TMDL Key
UPPER ILLINOIS RIVER	71200010504	STARKE	INK0169_00	EAGLE CREEK	INK0154_02	EAGLE CREEK (DOWNSTREAM OF CRABB DITCH)	E. COLI	2010	34
UPPER ILLINOIS RIVER	71200010504	STARKE	INK0169_00	EAGLE CREEK	INK0154_T1003	ANDERSON DITCH	E. COLI	2010	34
UPPER ILLINOIS RIVER	71200010504	STARKE	INK0169_00	EAGLE CREEK	INK0154_T1004	CRABB DITCH	E. COLI	2010	34
UPPER ILLINOIS RIVER	71200010504	STARKE	INK0169_00	EAGLE CREEK	INK0154_T1005	EAGLE CREEK - UNNAMED TRIBUTARY	E. COLI	2010	34
UPPER ILLINOIS RIVER	71200010504	STARKE	INK0169_00	EAGLE CREEK	INK0154_T1006	HOWARD DITCH	E. COLI	2010	34
UPPER ILLINOIS RIVER	71200010505	STARKE	INK0166_00	YELLOW RIVER	INK0155_03	YELLOW RIVER	E. COLI	2010	34
UPPER ILLINOIS RIVER	71200010505	STARKE	INK0166_00	YELLOW RIVER	INK0155_03A	YELLOW RIVER - UNNAMED DITCH (OAK GROVE, IN)	E. COLI	2010	34
UPPER ILLINOIS RIVER	71200010505	STARKE	INK0166_00	YELLOW RIVER	INK0155_T1004	YELLOW RIVER - UNNAMED TRIBUTARY DITCH	E. COLI	2010	34
UPPER ILLINOIS RIVER	71200010505	STARKE	INK0166_00	YELLOW RIVER	INK0155_T1005	BOLEN DITCH	E. COLI	2010	34
UPPER ILLINOIS RIVER	71200010505	STARKE	INK0166_00	YELLOW RIVER	INK0155_T1006	YELLOW RIVER - UNNAMED TRIBUTARY	E. COLI	2010	34
UPPER ILLINOIS RIVER	71200010506	STARKE	INK016A_00	YELLOW RIVER-KNOX	INK0156_01	YELLOW RIVER	E. COLI	2010	34
UPPER ILLINOIS RIVER	71200010506	STARKE	INK016A_00	YELLOW RIVER-KNOX	INK0156_T1001	YELLOW RIVER - UNNAMED TRIBUTARY	E. COLI	2010	34
UPPER ILLINOIS RIVER	71200010506	STARKE	INK016A_00	YELLOW RIVER-KNOX	INK0156_T1002	CANNON DITCH	E. COLI	2010	34
UPPER ILLINOIS RIVER	71200010506	STARKE	INK016A_00	YELLOW RIVER-KNOX	INK0156_T1003	CAVANAUGH DITCH	E. COLI	2010	34
UPPER ILLINOIS RIVER	71200010506	STARKE	INK0143_00	JAIN DITCH	INK0171_T1001	BOOTS DITCH	E. COLI	2010	34
UPPER ILLINOIS RIVER	71200010506	STARKE	INK0143_00	JAIN DITCH	INK0171_T1002	ROBBINS DITCH - UNNAMED TRIBUTARY	E. COLI	2010	34
UPPER ILLINOIS RIVER	71200010601	PULASKI	INK0174_00	BOGUS RUN-HOOK DITCH	INK0161_01	BOGUS RUN	E. COLI	2010	34
UPPER ILLINOIS RIVER	71200010601	PULASKI	INK0174_00	BOGUS RUN-HOOK DITCH	INK0161_T1001	LOUGIS DITCH	E. COLI	2010	34
UPPER ILLINOIS RIVER	71200010601	PULASKI	INK0174_00	BOGUS RUN-HOOK DITCH	INK0161_T1002	JAMES DITCH	E. COLI	2010	34
UPPER ILLINOIS RIVER	71200010601	PULASKI	NA	NA - New reach indexed at high resolution	INK0161_T1002A	BOGUS RUN - UNNAMED TRIBUTARY	E. COLI	2010	34
UPPER ILLINOIS RIVER	71200010601	PULASKI	INK0174_00	BOGUS RUN-HOOK DITCH	INK0161_T1003	BEEBE DITCH	E. COLI	2010	34

BASIN	Hydrologic Unit Code	COUNTY	Assessment Unit ID (Approved TMDL)	Assessment Unit Name (Approved TMDL)	Assessment Unit ID (Updated)	Assessment Unit Name (Updated)	Cause of Impairment	IR Cycle	TMDL Key
UPPER ILLINOIS RIVER	71200010601	PULASKI	INK0174_00	BOGUS RUN-HOOK DITCH	INK0161_T1004	BOGUS RUN - UNNAMED TRIBUTARY	E. COLI	2010	34
UPPER ILLINOIS RIVER	71200010603	STARKE	INK0172_00	CRAIGMILE DITCH-WILLIAMS DITCH	INK0163_01	KANKAKEE RIVER - UNNAMED TRIBUTARY	E. COLI	2010	34
UPPER ILLINOIS RIVER	71200010603	STARKE	INK0173_00	KLINE ARM-CRAIGMILE DITCH	INK0163_02	KANKAKEE RIVER - UNNAMED DITCH	E. COLI	2010	34
UPPER ILLINOIS RIVER	71200010603	STARKE	INK0172_00	CRAIGMILE DITCH-WILLIAMS DITCH	INK0163_T1001	KANKAKEE RIVER - UNNAMED TRIBUTARY	E. COLI	2010	34
UPPER ILLINOIS RIVER	71200010603	STARKE	INK0172_00	CRAIGMILE DITCH-WILLIAMS DITCH	INK0163_T1002	COTTONWOOD DITCH	E. COLI	2010	34
UPPER ILLINOIS RIVER	71200010603	STARKE	INK0172_00	CRAIGMILE DITCH-WILLIAMS DITCH	INK0163_T1003	KANKAKEE RIVER - UNNAMED TRIBUTARY	E. COLI	2010	34
UPPER ILLINOIS RIVER	71200010603	STARKE	INK0173_00	KLINE ARM-CRAIGMILE DITCH	INK0163_T1004	PRETTYMAN DITCH	E. COLI	2010	34
UPPER ILLINOIS RIVER	71200010603	STARKE	INK0173_00	KLINE ARM-CRAIGMILE DITCH	INK0163_T1005	KANKAKEE RIVER - UNNAMED DITCH	E. COLI	2010	34
UPPER ILLINOIS RIVER	71200010604	STARKE	INK0175_00	BOGUS RUN	INK0164_01	BOGUS RUN	E. COLI	2010	34
UPPER ILLINOIS RIVER	71200010604	STARKE	INK0175_T1010	PINE CREEK (STARKE)	INK0164_T1001	PINE CREEK	E. COLI	2010	34
UPPER ILLINOIS RIVER	71200010604	STARKE	NA	NA - New reach indexed at high resolution	INK0164_T1001A	PINE CREEK - UNNAMED TRIBUTARY	E. COLI	2010	34
UPPER ILLINOIS RIVER	71200010604	STARKE	INK0175_00	BOGUS RUN	INK0164_T1002	PINE CREEK - UNNAMED TRIBUTARY	E. COLI	2010	34
UPPER ILLINOIS RIVER	71200010701	MARSHALL	INK0143_00	JAIN DITCH	INK0171_01	MORSE DITCH	E. COLI	2010	34
UPPER ILLINOIS RIVER	71200010701	STARKE	INK0143_00	JAIN DITCH	INK0171_T1001	BOOTS DITCH	E. COLI	2010	34
UPPER ILLINOIS RIVER	71200010701	STARKE	INK0143_00	JAIN DITCH	INK0171_T1002	ROBBINS DITCH - UNNAMED TRIBUTARY	E. COLI	2010	34
UPPER ILLINOIS RIVER	71200010702	LAPORTE	INK0141_00	ROBBINS DITCH - KOONTZ LAKE	INK0172_01	ROBBINS DITCH - UNNAMED TRIBUTARY	E. COLI	2010	34
UPPER ILLINOIS RIVER	71200010702	LAPORTE	INK0142_00	ROBBINS DITCH - AMY KELLY DITCH	INK0172_01	ROBBINS DITCH - UNNAMED TRIBUTARY	E. COLI	2010	34

BASIN	Hydrologic Unit Code	COUNTY	Assessment Unit ID (Approved TMDL)	Assessment Unit Name (Approved TMDL)	Assessment Unit ID (Updated)	Assessment Unit Name (Updated)	Cause of Impairment	IR Cycle	TMDL Key
UPPER ILLINOIS RIVER	71200010702	LAPORTE	INK0142_00	ROBBINS DITCH - AMY KELLY DITCH	INK0172_T1001	CARLSON DITCH	E. COLI	2010	34
UPPER ILLINOIS RIVER	71200010702	LAPORTE	INK0141_00	ROBBINS DITCH - KOONTZ LAKE	INK0172_T1001	CARLSON DITCH	E. COLI	2010	34
UPPER ILLINOIS RIVER	71200010702	LAPORTE	INK0142_00	ROBBINS DITCH - AMY KELLY DITCH	INK0172_T1003	ROBBINS BRANCH - UNNAMED TRIBUTARY	E. COLI	2010	34
UPPER ILLINOIS RIVER	71200010702	STARKE	INK0142_00	ROBBINS DITCH - AMY KELLY DITCH	INK0172_T1004	ROBBINS BRANCH - UNNAMED TRIBUTARY	E. COLI	2010	34
UPPER ILLINOIS RIVER	71200010702	STARKE	INK0142_00	ROBBINS DITCH - AMY KELLY DITCH	INK0172_T1005	AMY KELLY DITCH	E. COLI	2010	34
UPPER ILLINOIS RIVER	71200010703	STARKE	INK0145_00	ROBBINS DITCH - SHEARIN DITCH	INK0173_01	ROBBINS DITCH	E. COLI	2010	34
UPPER ILLINOIS RIVER	71200010703	STARKE	INK0146_00	KANKAKEE RIVER - BAILEY DITCH	INK0173_01	ROBBINS DITCH	E. COLI	2010	34
UPPER ILLINOIS RIVER	71200010703	STARKE	INK0145_00	ROBBINS DITCH - SHEARIN DITCH	INK0173_T1001	BENNINGHOFF DITCH	E. COLI	2010	34
UPPER ILLINOIS RIVER	71200010703	STARKE	INK0145_00	ROBBINS DITCH - SHEARIN DITCH	INK0173_T1002	GROSHANS DITCH	E. COLI	2010	34
UPPER ILLINOIS RIVER	71200010703	STARKE	INK0145_00	ROBBINS DITCH - SHEARIN DITCH	INK0173_T1003	ROBBINS DITCH - UNNAMED TRIBUTARY	E. COLI	2010	34
UPPER ILLINOIS RIVER	71200010703	STARKE	INK0145_00	ROBBINS DITCH - SHEARIN DITCH	INK0173_T1004	DANIELSON DITCH	E. COLI	2010	34
UPPER ILLINOIS RIVER	71200010703	STARKE	INK0146_00	KANKAKEE RIVER - BAILEY DITCH	INK0173_T1005	KANKAKEE RIVER - UNNAMED TRIBUTARY	E. COLI	2010	34
UPPER ILLINOIS RIVER	71200010703	STARKE	INK0146_00	KANKAKEE RIVER - BAILEY DITCH	INK0173_T1006	SHEARIN DITCH	E. COLI	2010	34
UPPER ILLINOIS RIVER	71200010704	STARKE	INK0146_00	KANKAKEE RIVER - BAILEY DITCH	INK0174_01	NEWTSON DITCH	E. COLI	2010	34
UPPER ILLINOIS RIVER	71200010704	STARKE	INK0146_00	KANKAKEE RIVER - BAILEY DITCH	INK0174_T1001	COX DITCH	E. COLI	2010	34
UPPER ILLINOIS RIVER	71200010704	STARKE	INK0146_00	KANKAKEE RIVER - BAILEY DITCH	INK0174_T1002	BAILY DITCH	E. COLI	2010	34

BASIN	Hydrologic Unit Code	COUNTY	Assessment Unit ID (Approved TMDL)	Assessment Unit Name (Approved TMDL)	Assessment Unit ID (Updated)	Assessment Unit Name (Updated)	Cause of Impairment	IR Cycle	TMDL Key
UPPER ILLINOIS RIVER	71200010704	STARKE	INK0146_00	KANKAKEE RIVER - BAILEY DITCH	INK0174_T1003	KANKAKEE RIVER - UNNAMED TRIBUTARY	E. COLI	2010	34
UPPER ILLINOIS RIVER	71200010705	LAPORTE	NA	NA - New reach indexed at high resolution	INK0175_M1005A	KANKAKEE RIVER - UNNAMED TRIBUTARY	E. COLI	2010	34
UPPER ILLINOIS RIVER	71200010705	STARKE	INK0146_T1008	KANKAKEE RIVER	INK0174_M1004	KANKAKEE RIVER	E. COLI	2010	34
UPPER ILLINOIS RIVER	71200010705	STARKE	INK0147_T1009	KANKAKEE RIVER	INK0175_M1005	KANKAKEE RIVER	E. COLI	2010	34
UPPER ILLINOIS RIVER	71200010705	STARKE	INK0146_00	KANKAKEE RIVER - BAILEY DITCH	INK0175_T1001	KANKAKEE RIVER - UNNAMED TRIBUTARY	E. COLI	2010	34
UPPER ILLINOIS RIVER	71200010705	STARKE	INK0147_00	KANKAKEE RIVER - LARAMORE DITCH	INK0175_T1001	KANKAKEE RIVER - UNNAMED TRIBUTARY	E. COLI	2010	34
UPPER ILLINOIS RIVER	71200010802	LAPORTE	INK0182_00	TUESBURG DITCH HANNA ARM-WILLIAMS ARM	INK0182_01	HANNA ARM OF TUESBURG DITCH	E. COLI	2010	34
UPPER ILLINOIS RIVER	71200010802	LAPORTE	INK0182_00	TUESBURG DITCH HANNA ARM-WILLIAMS ARM	INK0182_02	KANKAKEE RIVER - UNNAMED TRIBUTARY	E. COLI	2010	34
UPPER ILLINOIS RIVER	71200010802	LAPORTE	INK0182_00	TUESBURG DITCH HANNA ARM-WILLIAMS ARM	INK0182_T1001	DAVIDSON DRAIN	E. COLI	2010	34
UPPER ILLINOIS RIVER	71200010802	LAPORTE	INK0182_00	TUESBURG DITCH HANNA ARM-WILLIAMS ARM	INK0182_T1002	HANNA ARM OF TUESBURG DITCH	E. COLI	2010	34
UPPER ILLINOIS RIVER	71200010802	LAPORTE	INK0182_00	TUESBURG DITCH HANNA ARM-WILLIAMS ARM	INK0182_T1003	WILLIAM ARM OF TUESBURG DITCH	E. COLI	2010	34
UPPER ILLINOIS RIVER	71200010806	LAPORTE	INK0183_M1011	KANKAKEE RIVER-ENGLISH LAKE	INK0186_M1006	KANKAKEE RIVER	E. COLI	2010	34
UPPER ILLINOIS RIVER	71200010806	LAPORTE	INK0183_00	KANKAKEE RIVER-ORIGER DITCH	INK0186_T1003	KANKAKEE RIVER - UNNAMED TRIBUTARY	E. COLI	2010	34
UPPER ILLINOIS RIVER	71200010806	LAPORTE	INK0183_00	KANKAKEE RIVER-ORIGER DITCH	INK0186_T1004	KANKAKEE RIVER - UNNAMED TRIBUTARY	E. COLI	2010	34
UPPER ILLINOIS RIVER	71200010806	LAPORTE	INK0183_00	KANKAKEE RIVER-ORIGER DITCH	INK0186_T1007	KANKAKEE RIVER - UNNAMED TRIBUTARY	E. COLI	2010	34
UPPER ILLINOIS RIVER	71200010806	STARKE	INK0183_00	KANKAKEE RIVER-ORIGER DITCH	INK0186_T1001	GREEN DITCH	E. COLI	2010	34

BASIN	Hydrologic Unit Code	COUNTY	Assessment Unit ID (Approved TMDL)	Assessment Unit Name (Approved TMDL)	Assessment Unit ID (Updated)	Assessment Unit Name (Updated)	Cause of Impairment	IR Cycle	TMDL Key
UPPER ILLINOIS RIVER	71200010806	STARKE	INK0183_00	KANKAKEE RIVER-ORIGER DITCH	INK0186_T1002	ORIGER DITCH	E. COLI	2010	34
UPPER ILLINOIS RIVER	71200010806	STARKE	INK0183_00	KANKAKEE RIVER-ORIGER DITCH	INK0186_T1005	KANKAKEE RIVER - UNNAMED TRIBUTARY	E. COLI	2010	34
UPPER ILLINOIS RIVER	71200010806	STARKE	INK0183_00	KANKAKEE RIVER-ORIGER DITCH	INK0186_T1006	KANKAKEE RIVER - UNNAMED TRIBUTARY	E. COLI	2010	34
UPPER ILLINOIS RIVER	71200010806	STARKE	INK0183_00	KANKAKEE RIVER-ORIGER DITCH	INK0186_T1008	KANKAKEE RIVER - UNNAMED TRIBUTARY	E. COLI	2010	34
UPPER ILLINOIS RIVER	71200010806	STARKE	NA	NA - New reach indexed at high resolution	INK0186_T1009	KANKAKEE RIVER - UNNAMED TRIBUTARY	E. COLI	2010	34
UPPER ILLINOIS RIVER	71200010807	JASPER	INK0187_M1012	KANKAKEE RIVER	INK0187_M1007	KANKAKEE RIVER	E. COLI	2010	34
UPPER ILLINOIS RIVER	71200010807	JASPER	INK0187_M1112	KANKAKEE RIVER	INK0187_M1007	KANKAKEE RIVER	E. COLI	2010	34
UPPER ILLINOIS RIVER	71200010807	JASPER	INK0187_00	KANKAKEE RIVER-PAYNE DITCH/RASMUSSEN DITCH	INK0187_M1007B	KANKAKEE RIVER - UNNAMED DITCH	E. COLI	2010	34
UPPER ILLINOIS RIVER	71200010807	JASPER	INK0187_00	KANKAKEE RIVER-PAYNE DITCH/RASMUSSEN DITCH	INK0187_M1007D	KANKAKEE RIVER - UNNAMED DITCH	E. COLI	2010	34
UPPER ILLINOIS RIVER	71200010807	JASPER	INK0187_00	KANKAKEE RIVER-PAYNE DITCH/RASMUSSEN DITCH	INK0187_T1004	KANKAKEE RIVER - UNNAMED DITCH	E. COLI	2010	34
UPPER ILLINOIS RIVER	71200010807	JASPER	INK0187_00	KANKAKEE RIVER-PAYNE DITCH/RASMUSSEN DITCH	INK0187_T1005	RASSMUSSEN DITCH	E. COLI	2010	34
UPPER ILLINOIS RIVER	71200010807	JASPER	INK0187_00	KANKAKEE RIVER-PAYNE DITCH/RASMUSSEN DITCH	INK0187_T1006	KANKAKEE RIVER - UNNAMED DITCH	E. COLI	2010	34
UPPER ILLINOIS RIVER	71200010807	LAPORTE	NA	NA - New reach indexed at high resolution	INK0187_M1007A	KANKAKEE RIVER - UNNAMED DITCH	E. COLI	2010	34
UPPER ILLINOIS RIVER	71200010807	PORTER	INK0187_00	KANKAKEE RIVER-PAYNE DITCH/RASMUSSEN DITCH	INK0187_M1007C	KANKAKEE RIVER - UNNAMED DITCH	E. COLI	2010	34
UPPER ILLINOIS RIVER	71200010807	STARKE	INK0187_00	KANKAKEE RIVER-PAYNE DITCH/RASMUSSEN DITCH	INK0187_T1001	PAYNE DITCH	E. COLI	2010	34
UPPER ILLINOIS RIVER	71200010807	STARKE	INK0187_00	KANKAKEE RIVER-PAYNE DITCH/RASMUSSEN DITCH	INK0187_T1001A	PAYNE DITCH, WEST ARM - UNNAMED DITCH	E. COLI	2010	34

BASIN	Hydrologic Unit Code	COUNTY	Assessment Unit ID (Approved TMDL)	Assessment Unit Name (Approved TMDL)	Assessment Unit ID (Updated)	Assessment Unit Name (Updated)	Cause of Impairment	IR Cycle	TMDL Key
UPPER ILLINOIS RIVER	71200010807	STARKE	INK0187_00	KANKAKEE RIVER-PAYNE DITCH/RASMUSSEN DITCH	INK0187_T1002	ELKHEIM DITCH	E. COLI	2010	34
UPPER ILLINOIS RIVER	71200010807	STARKE	INK0187_00	KANKAKEE RIVER-PAYNE DITCH/RASMUSSEN DITCH	INK0187_T1003	KANKAKEE RIVER - UNNAMED DITCH	E. COLI	2010	34
UPPER ILLINOIS RIVER	71200010902	JASPER	INK01A2_00	WOLF CREEK-HICKAM LATERAL	INK0192_01	WOLF CREEK	E. COLI	2010	34
UPPER ILLINOIS RIVER	71200010902	JASPER	INK01A2_00	WOLF CREEK-HICKAM LATERAL	INK0192_T1001	WOLF CREEK	E. COLI	2010	34
UPPER ILLINOIS RIVER	71200010902	JASPER	INK01A2_00	WOLF CREEK-HICKAM LATERAL	INK0192_T1002	WOLF CREEK	E. COLI	2010	34
UPPER ILLINOIS RIVER	71200010904	JASPER	INK01A4_00	HODGE DITCH-COOK DITCH	INK0194_01	HODGE DITCH	E. COLI	2010	34
UPPER ILLINOIS RIVER	71200011001	LAPORTE	INK0191_00	TOPPER DITCH	INK01A1_T1001	SLOCUM DITCH - UNNAMED DITCH	E. COLI	2010	34
UPPER ILLINOIS RIVER	71200011001	PORTER	INK0192_00	SLOCUM DITCH	INK01A1_03	SLOCUM DITCH	E. COLI	2010	34
UPPER ILLINOIS RIVER	71200011005	PORTER	INK0194_00	REEVES DITCH	INK01A5_01	GREIGER DITCH	E. COLI	2010	34
UPPER ILLINOIS RIVER	71200011005	PORTER	INK0193_00	GREIGER DTICH	INK01A5_T1001	GREIGER DITCH - UNNAMED DITCH	E. COLI	2010	34
UPPER ILLINOIS RIVER	71200011006	PORTER	INK0199_T1015	CROOKED CREEK	INK01A6_01	HEINOLD DITCH - UNNAMED TRIBUTARY	E. COLI	2010	34
UPPER ILLINOIS RIVER	71200011006	PORTER	INK0199_00	CROOKED CREEK-HANNON DITCH	INK01A6_T1001	HANNON DITCH	E. COLI	2010	34
UPPER ILLINOIS RIVER	71200011006	PORTER	INK0199_00	CROOKED CREEK-HANNON DITCH	INK01A6_T1002	HEINOLD DITCH	E. COLI	2010	34
UPPER ILLINOIS RIVER	71200011009	PORTER	NA	NA - New reach indexed at high resolution	INK01A9_01A	CORNELL DITCH	E. COLI	2010	34
UPPER ILLINOIS RIVER	71200011009	PORTER	INK019E_00	PHILLIPS DITCH-CORNELL DITCH	INK01A9_T1001	CORNELL DITCH	E. COLI	2010	34
UPPER ILLINOIS RIVER	71200011009	PORTER	INK019E_00	PHILLIPS DITCH-CORNELL DITCH	INK01A9_T1002	PHILLIPS DITCH	E. COLI	2010	34
UPPER ILLINOIS RIVER	71200011009	PORTER	INK019E_00	PHILLIPS DITCH-CORNELL DITCH	INK01A9_01	CORNELL DITCH	E. COLI	2010	34
UPPER ILLINOIS RIVER	71200011010	PORTER	INK019D_M1105	KANKAKEE RIVER	INK01AA_M1009	KANKAKEE RIVER	E. COLI	2010	34
UPPER ILLINOIS RIVER	71200011010	PORTER	INK019F_M1104	KANKAKEE RIVER	INK01AA_M1009	KANKAKEE RIVER	E. COLI	2010	34
UPPER ILLINOIS RIVER	71200011010	PORTER	INK019F_M1113	KANKAKEE RIVER	INK01AA_M1009	KANKAKEE RIVER	E. COLI	2010	34
UPPER ILLINOIS RIVER	71200011101	JASPER	INK01B1_00	DEHAAN DITCH	INK01B1_01	TYLER DITCH	E. COLI	2010	34

BASIN	Hydrologic Unit Code	COUNTY	Assessment Unit ID (Approved TMDL)	Assessment Unit Name (Approved TMDL)	Assessment Unit ID (Updated)	Assessment Unit Name (Updated)	Cause of Impairment	IR Cycle	TMDL Key
UPPER ILLINOIS RIVER	71200011103	NEWTON	INK01B2_M1019	KANKAKEE RIVER	INK01B3_M1010	KANKAKEE RIVER	E. COLI	2010	34
UPPER ILLINOIS RIVER	71200011103	NEWTON	INK01B3_M1020	KANKAKEE RIVER	INK01B3_M1010	KANKAKEE RIVER	E. COLI	2010	34
UPPER ILLINOIS RIVER	71200011203	NEWTON	INK01C3_00	BOGUS ISLAND DITCH	INK01C3_03	BOGUS ISLAND DITCH	E. COLI	2010	34
UPPER ILLINOIS RIVER	71200011203	NEWTON	INK01C3_00	BOGUS ISLAND DITCH	INK01C3_04	BOGUS ISLAND DITCH	E. COLI	2010	34
UPPER ILLINOIS RIVER	71200011203	NEWTON	INK01C3_00	BOGUS ISLAND DITCH	INK01C3_05	LAWLER DITCH	E. COLI	2010	34
UPPER ILLINOIS RIVER	71200011203	NEWTON	INK01C3_00	BOGUS ISLAND DITCH	INK01C3_T1001	BOGUS ISLAND DITCH - UNNAMED TRIBUTARY	E. COLI	2010	34
UPPER ILLINOIS RIVER	71200011203	NEWTON	INK01C3_00	BOGUS ISLAND DITCH	INK01C3_T1002	REDDEN DITCH	E. COLI	2010	34
UPPER ILLINOIS RIVER	71200011203	NEWTON	INK01C3_00	BOGUS ISLAND DITCH	INK01C3_T1003	BOGUS ISLAND DITCH - UNNAMED TRIBUTARY SYSTEM	E. COLI	2010	34
UPPER ILLINOIS RIVER	71200011205	LAKE	INK01C4_M1021	KANKAKEE RIVER	INK01C5_M1011	KANKAKEE RIVER	E. COLI	2010	34
UPPER ILLINOIS RIVER	71200011205	NEWTON	INK01C4_00	BOGUS ISLAND DITCH	INK01C5_T1003	BOGUS ISLAND DITCH	E. COLI	2010	34
UPPER ILLINOIS RIVER	71200011302	LAKE	INK01D2_00	STONY RUN HEADWATER	INK01D2_03	STONY RUN HEADWATER	E. COLI	2010	34
UPPER ILLINOIS RIVER	71200011302	LAKE	INK01D2_00	STONY RUN HEADWATER	INK01D2_04	STONY RUN	E. COLI	2010	34
UPPER ILLINOIS RIVER	71200011302	LAKE	INK01D2_00	STONY RUN HEADWATER	INK01D2_T1007	STONY RUN - UNNAMED TRIBUTARY	E. COLI	2010	34
UPPER ILLINOIS RIVER	71200011302	LAKE	INK01D2_00	STONY RUN HEADWATER	INK01D2_T1008	STONY RUN - UNNAMED TRIBUTARY	E. COLI	2010	34
UPPER ILLINOIS RIVER	71200011304	LAKE	INK01D5_00	GREISEL DITCH	INK01D4_T1005	GRIESEL DITCH	E. COLI	2010	34
UPPER ILLINOIS RIVER	71200011305	LAKE	INK01D3_00	SINGLETON DITCH	INK01D5_01	SINGLETON DITCH	E. COLI	2010	34
UPPER ILLINOIS RIVER	71200011305	LAKE	INK01D3_00	SINGLETON DITCH	INK01D5_T1001	LITTLE DITCH	E. COLI	2010	34
UPPER ILLINOIS RIVER	71200011305	LAKE	INK01D3_00	SINGLETON DITCH	INK01D5_T1002	BRYANT DITCH	E. COLI	2010	34
UPPER ILLINOIS RIVER	71200011305	LAKE	INK01D3_00	SINGLETON DITCH	INK01D5_T1003	VANNATTI DITCH	E. COLI	2010	34
UPPER ILLINOIS RIVER	71200011306	LAKE	NA	NA - New reach indexed at high resolution	INK01D6_02A	CEDAR LAKE - UNNAMED INLET STREAM	E. COLI	2010	34
UPPER ILLINOIS RIVER	71200011306	LAKE	INK01D6_00	CEDAR CREEK	INK01D6_04	CEDAR CREEK UPSTREAM OF CEDAR LAKE	E. COLI	2010	34

BASIN	Hydrologic Unit Code	COUNTY	Assessment Unit ID (Approved TMDL)	Assessment Unit Name (Approved TMDL)	Assessment Unit ID (Updated)	Assessment Unit Name (Updated)	Cause of Impairment	IR Cycle	TMDL Key
UPPER ILLINOIS RIVER	71200011306	LAKE	NA	NA - New reach indexed at high resolution	INK01D6_04A	CEDAR CREEK UPSTREAM OF CEDAR LAKE	E. COLI	2010	34
UPPER ILLINOIS RIVER	71200011306	LAKE	NA	NA - New reach indexed at high resolution	INK01D6_04B	CEDAR CREEK UPSTREAM OF CEDAR LAKE	E. COLI	2010	34
UPPER ILLINOIS RIVER	71200011306	LAKE	INK01D6_T1023	CEDAR CREEK (DOWNSTREAM OF CEDAR LAKE)	INK01D6_05	CEDAR CREEK (DOWNSTREAM OF CEDAR LAKE)	E. COLI	2010	34
UPPER ILLINOIS RIVER	71200011306	LAKE	INK01D6_00	CEDAR CREEK	INK01D6_05	CEDAR CREEK (DOWNSTREAM OF CEDAR LAKE)	E. COLI	2010	34
UPPER ILLINOIS RIVER	71200011306	LAKE	NA	NA - New reach indexed at high resolution	INK01D6_05A	CEDAR CREEK	E. COLI	2010	34
UPPER ILLINOIS RIVER	71200011306	LAKE	INK01D7_T1025	CEDAR CREEK	INK01D6_07	CEDAR CREEK	E. COLI	2010	34
UPPER ILLINOIS RIVER	71200011306	LAKE	INK01D6_00	CEDAR CREEK	INK01D6_T1004	FOSS DITCH	E. COLI	2010	34
UPPER ILLINOIS RIVER	71200011306	LAKE	INK01D7_00	CEDAR CREEK	INK01D6_T1005	BIG BASS LAKE UNNAMED INLET	E. COLI	2010	34
UPPER ILLINOIS RIVER	71200011306	LAKE	INK01D7_00	CEDAR CREEK	INK01D6_T1006	MCCONNELL DITCH	E. COLI	2010	34
UPPER ILLINOIS RIVER	71200011308	LAKE	INK01E1_00	WEST CREEK-BULL RUN	INK01D8_01	WEST CREEK	E. COLI	2010	34
UPPER ILLINOIS RIVER	71200011308	LAKE	NA	NA - New reach indexed at high resolution	INK01D8_01A	WEST CREEK - UNNAMED TRIBUTARY	E. COLI	2010	34
UPPER ILLINOIS RIVER	71200011308	LAKE	NA	NA - New reach indexed at high resolution	INK01D8_01B	WEST CREEK - UNNAMED TRIBUTARY	E. COLI	2010	34
UPPER ILLINOIS RIVER	71200011308	LAKE	INK01E1_T1108	BULL RUN BASIN	INK01D8_T1006	BULL RUN	E. COLI	2010	34
UPPER ILLINOIS RIVER	71200011308	LAKE	INK01E1_00	WEST CREEK-BULL RUN	INK01D8_T1007	WEST CREEK - UNNAMED TRIBUTARY	E. COLI	2010	34
UPPER ILLINOIS RIVER	71200011308	LAKE	INK01E1_00	WEST CREEK-BULL RUN	INK01D8_T1008	WEST CREEK - UNNAMED TRIBUTARY	E. COLI	2010	34
UPPER ILLINOIS RIVER	71200011308	LAKE	INK01E1_00	WEST CREEK-BULL RUN	INK01D8_T1009	WEST CREEK - UNNAMED TRIBUTARY	E. COLI	2010	34
UPPER ILLINOIS RIVER	71200011308	LAKE	INK01E1_00	WEST CREEK-BULL RUN	INK01D8_T1010	WEST CREEK - UNNAMED TRIBUTARY	E. COLI	2010	34
UPPER ILLINOIS RIVER	71200011310	LAKE	INK01E3_00	WEST CREEK	INK01DA_01	WEST CREEK	E. COLI	2010	34

BASIN	Hydrologic Unit Code	COUNTY	Assessment Unit ID (Approved TMDL)	Assessment Unit Name (Approved TMDL)	Assessment Unit ID (Updated)	Assessment Unit Name (Updated)	Cause of Impairment	IR Cycle	TMDL Key
UPPER ILLINOIS RIVER	71200011310	LAKE	INK01E3_00	WEST CREEK	INK01DA_T1001	WEST CREEK - UNNAMED TRIBUTARY	E. COLI	2010	34
UPPER ILLINOIS RIVER	71200011311	LAKE	INK01D7_00	CEDAR CREEK	INK01DB_01	SINGLETON DITCH	E. COLI	2010	34
UPPER ILLINOIS RIVER	71200011311	LAKE	INK01D8_00	BRUCE DITCH	INK01DB_02	SINGLETON DITCH	E. COLI	2010	34
UPPER ILLINOIS RIVER	71200011311	LAKE	INK01D8_00	BRUCE DITCH	INK01DB_03	SINGLETON DITCH	E. COLI	2010	34
UPPER ILLINOIS RIVER	71200011311	LAKE	INK01D8_00	BRUCE DITCH	INK01DB_T1001	BRUCE DITCH	E. COLI	2010	34
UPPER ILLINOIS RIVER	71200011311	LAKE	INK01D8_00	BRUCE DITCH	INK01DB_T1002	BRUCE DITCH - UNNAMED TRIBUTARY	E. COLI	2010	34
UPPER ILLINOIS RIVER	71200011311	LAKE	INK01D8_00	BRUCE DITCH	INK01DB_T1003	BAILEY DITCH	E. COLI	2010	34
UPPER ILLINOIS RIVER	71200020103	JASPER	INK0213_00	OLIVER DITCH- GRIGGS/CALLAHAN/FOLGER DITCHES	INK0213_01	OLIVER DITCH	E. COLI	2010	34
UPPER ILLINOIS RIVER	71200020103	JASPER	INK0213_00	OLIVER DITCH- GRIGGS/CALLAHAN/FOLGER DITCHES	INK0213_T1002	GRIGGS DITCH	E. COLI	2010	34
UPPER ILLINOIS RIVER	71200020103	JASPER	INK0213_00	OLIVER DITCH- GRIGGS/CALLAHAN/FOLGER DITCHES	INK0213_T1003	CALLAHAN DITCH	E. COLI	2010	34
UPPER ILLINOIS RIVER	71200020103	JASPER	INK0213_00	OLIVER DITCH- GRIGGS/CALLAHAN/FOLGER DITCHES	INK0213_T1004	SLOUGH LATERAL	E. COLI	2010	34
UPPER ILLINOIS RIVER	71200020103	JASPER	INK0213_00	OLIVER DITCH- GRIGGS/CALLAHAN/FOLGER DITCHES	INK0213_T1005	JUNGLES DITCH	E. COLI	2010	34
UPPER ILLINOIS RIVER	71200020103	JASPER	INK0213_00	OLIVER DITCH- GRIGGS/CALLAHAN/FOLGER DITCHES	INK0213_T1006	PULLIN DITCH	E. COLI	2010	34
UPPER ILLINOIS RIVER	71200020204	BENTON	INK0236_00	CARPENTER CREEK (HEADWATER)	INK0224_T1001	CARPENTER CREEK	E. COLI	2010	34
UPPER ILLINOIS RIVER	71200020204	BENTON	INK0236_T1003	LAMBERT LATERAL	INK0224_T1001	CARPENTER CREEK	E. COLI	2010	34

BASIN	Hydrologic Unit Code	COUNTY	Assessment Unit ID (Approved TMDL)	Assessment Unit Name (Approved TMDL)	Assessment Unit ID (Updated)	Assessment Unit Name (Updated)	Cause of Impairment	IR Cycle	TMDL Key
UPPER ILLINOIS RIVER	71200020204	BENTON	INK0236_T1002	CARPENTER CREEK - UNNAMED HEADWATER TRIBUTARY	INK0224_T1001	CARPENTER CREEK	E. COLI	2010	34
UPPER ILLINOIS RIVER	71200020204	BENTON	INK0236_T1001	CARPENTER CREEK - UNNAMED HEADWATER TRIBUTARY	INK0224_T1001	CARPENTER CREEK	E. COLI	2010	34
UPPER ILLINOIS RIVER	71200020204	JASPER	INK0236_02	CARPENTER CREEK (DOWNSTREAM OF REMINGTON, IN)	INK0224_01	CARPENTER CREEK	E. COLI	2010	34
UPPER ILLINOIS RIVER	71200020204	JASPER	INK0236_T1004	BIDDLE DITCH	INK0224_01	CARPENTER CREEK	E. COLI	2010	34
UPPER ILLINOIS RIVER	71200020204	JASPER	INK0236_01	CARPENTER CREEK (REMINGTON, IN)	INK0224_01	CARPENTER CREEK	E. COLI	2010	34
UPPER ILLINOIS RIVER	71200020204	JASPER	INK0236_T1005	MAY DITCH	INK0224_T1002	MAY DITCH	E. COLI	2010	34
UPPER ILLINOIS RIVER	71200020205	JASPER	INK0237_00	CARPENTER CREEK	INK0225_02	CARPENTER CREEK	E. COLI	2010	34
UPPER ILLINOIS RIVER	71200020205	JASPER	INK0237_T1001	CARPENTER CREEK - UNNAMED TRIBUTARY	INK0225_02	CARPENTER CREEK	E. COLI	2010	34
UPPER ILLINOIS RIVER	71200020205	JASPER	INK0238_00	SLOUGH CREEK-CARPENTER CREEK (LOWER)	INK0225_02	CARPENTER CREEK	E. COLI	2010	34
UPPER ILLINOIS RIVER	71200020205	JASPER	INK0237_T1002	CARPENTER CREEK - UNNAMED TRIBUTARY	INK0225_T1010	CARPENTER CREEK - UNNAMED TRIBUTARY	E. COLI	2010	34
UPPER ILLINOIS RIVER	71200020205	JASPER	INK0237_T1003	MAY DITCH	INK0225_T1011	MAY DITCH	E. COLI	2010	34
UPPER ILLINOIS RIVER	71200020205	JASPER	NA	NA - New reach indexed at high resolution	INK0225_T1012	CARPENTER CREEK - UNNAMED TRIBUTARY	E. COLI	2010	34
UPPER ILLINOIS RIVER	71200020205	JASPER	INK0237_T1004	CARPENTER CREEK - UNNAMED TRIBUTARY	INK0225_T1013	CARPENTER CREEK - UNNAMED TRIBUTARY	E. COLI	2010	34
UPPER ILLINOIS RIVER	71200020205	JASPER	INK0237_T1005	CARPENTER CREEK - UNNAMED TRIBUTARY	INK0225_T1014	CARPENTER CREEK - UNNAMED TRIBUTARY	E. COLI	2010	34
UPPER ILLINOIS RIVER	71200020205	JASPER	INK0237_T1006	CARPENTER CREEK - UNNAMED TRIBUTARY	INK0225_T1015	CARPENTER CREEK - UNNAMED TRIBUTARY	E. COLI	2010	34
UPPER ILLINOIS RIVER	71200020205	JASPER	INK0238_00	SLOUGH CREEK-CARPENTER CREEK (LOWER)	INK0225_T1016	CARPENTER CREEK - UNNAMED TRIBUTARY	E. COLI	2010	34
UPPER ILLINOIS RIVER	71200020205	JASPER	INK0238_00	SLOUGH CREEK-CARPENTER CREEK (LOWER)	INK0225_T1017	CARPENTER CREEK - UNNAMED TRIBUTARY	E. COLI	2010	34

BASIN	Hydrologic Unit Code	COUNTY	Assessment Unit ID (Approved TMDL)	Assessment Unit Name (Approved TMDL)	Assessment Unit ID (Updated)	Assessment Unit Name (Updated)	Cause of Impairment	IR Cycle	TMDL Key
UPPER ILLINOIS RIVER	71200020205	JASPER	INK0238_00	SLOUGH CREEK-CARPENTER CREEK (LOWER)	INK0225_T1018	CARPENTER CREEK - UNNAMED TRIBUTARY	E. COLI	2010	34
UPPER ILLINOIS RIVER	71200020206	JASPER	INK0235_T1019	SLOUGH CREEK	INK0226_05	SLOUGH CREEK	E. COLI	2010	34
UPPER ILLINOIS RIVER	71200020206	JASPER	INK0235_00	BICE DITCH (LOWER) - OTHER TRIBUTARIES	INK0226_T1001	SLOUGH CREEK	E. COLI	2010	34
UPPER ILLINOIS RIVER	71200020206	JASPER	INK0235_00	BICE DITCH (LOWER) - OTHER TRIBUTARIES	INK0226_T1002	BICE DITCH	E. COLI	2010	34
UPPER ILLINOIS RIVER	71200020206	JASPER	INK0235_00	BICE DITCH (LOWER) - OTHER TRIBUTARIES	INK0226_T1003	SLOUGH CREEK - UNNAMED TRIBUTARY	E. COLI	2010	34
UPPER ILLINOIS RIVER	71200020206	JASPER	INK0235_00	BICE DITCH (LOWER) - OTHER TRIBUTARIES	INK0226_T1004	SLOUGH CREEK - UNNAMED TRIBUTARY	E. COLI	2010	34
UPPER ILLINOIS RIVER	71200020206	JASPER	INK0235_00	BICE DITCH (LOWER) - OTHER TRIBUTARIES	INK0226_T1005	SLOUGH CREEK - UNNAMED TRIBUTARY	E. COLI	2010	34
UPPER ILLINOIS RIVER	71200020303	JASPER	INK0223_T1003	IROQUOIS RIVER	INK0233_02	IROQUOIS RIVER	E. COLI	2010	34
UPPER ILLINOIS RIVER	71200020303	JASPER	INK0222_T1002	IROQUOIS RIVER	INK0233_02	IROQUOIS RIVER	E. COLI	2010	34
UPPER ILLINOIS RIVER	71200020304	JASPER	INK0225_00	RYAN DITCH	INK0234_01	RYAN DITCH	E. COLI	2010	34
UPPER ILLINOIS RIVER	71200020304	JASPER	INK0225_00	RYAN DITCH	INK0234_T1001	RYAN DITCH - UNNAMED TRIBUTARY	E. COLI	2010	34
UPPER ILLINOIS RIVER	71200020304	JASPER	INK0225_00	RYAN DITCH	INK0234_T1002	MAKEEVER HUFF DITCH	E. COLI	2010	34
UPPER ILLINOIS RIVER	71200020304	JASPER	INK0225_00	RYAN DITCH	INK0234_T1003	RYAN DITCH - UNNAMED TRIBUTARY	E. COLI	2010	34
UPPER ILLINOIS RIVER	71200020304	JASPER	INK0225_00	RYAN DITCH	INK0234_T1004	SAGE DITCH	E. COLI	2010	34
UPPER ILLINOIS RIVER	71200020304	JASPER	INK0225_00	RYAN DITCH	INK0234_T1005	RYAN DITCH - UNNAMED DITCH	E. COLI	2010	34
UPPER ILLINOIS RIVER	71200020305	JASPER	INK0226_T1004	IROQUOIS RIVER	INK0235_01	IROQUOIS RIVER	E. COLI	2010	34
UPPER ILLINOIS RIVER	71200020305	JASPER	INK0226_T1004	IROQUOIS RIVER	INK0235_02	IROQUOIS RIVER	E. COLI	2010	34
UPPER ILLINOIS RIVER	71200020305	JASPER	INK0226_00	MOORE DITCH	INK0235_T1001	MOORE DITCH	E. COLI	2010	34
UPPER ILLINOIS RIVER	71200020401	JASPER	INK0242_00	CURTIS CREEK-LONG DITCH (MOUNT AYR)	INK0241_01	CURTIS CREEK	E. COLI	2010	34

BASIN	Hydrologic Unit Code	COUNTY	Assessment Unit ID (Approved TMDL)	Assessment Unit Name (Approved TMDL)	Assessment Unit ID (Updated)	Assessment Unit Name (Updated)	Cause of Impairment	IR Cycle	TMDL Key
UPPER ILLINOIS RIVER	71200020401	JASPER	INK0241_00	CURTIS CREEK-HEADWATERS	INK0241_01	CURTIS CREEK	E. COLI	2010	34
UPPER ILLINOIS RIVER	71200020401	JASPER	INK0243_00	CURTIS CREEK-YEOMAN DITCH	INK0241_T1004	YEOMAN DITCH	E. COLI	2010	34
UPPER ILLINOIS RIVER	71200020401	NEWTON	INK2042_00	CURTIS CREEK-LONG DITCH (MOUNT AYR)	INK0241_T1001	CURTIS CREEK - UNNAMED TRIBUTARY	E. COLI	2010	34
UPPER ILLINOIS RIVER	71200020401	NEWTON	INK2042_00	CURTIS CREEK-LONG DITCH (MOUNT AYR)	INK0241_T1002	ELIJAH DITCH	E. COLI	2010	34
UPPER ILLINOIS RIVER	71200020401	NEWTON	INK2042_00	CURTIS CREEK-LONG DITCH (MOUNT AYR)	INK0241_T1003	LONG DITCH	E. COLI	2010	34
UPPER ILLINOIS RIVER	71200020403	JASPER	INK0245_00	GUSHWA DITCH-HUNTER DITCH	INK0243_02	GUSHWA DITCH	E. COLI	2010	34
UPPER ILLINOIS RIVER	71200020403	JASPER	INK0245_00	GUSHWA DITCH-HUNTER DITCH	INK0243_T1004	HUNTER DITCH	E. COLI	2010	34
UPPER ILLINOIS RIVER	71200020403	NEWTON	INK0249_00	NETTLE CREEK	INK0243_01	HUNTER DITCH	E. COLI	2010	34
UPPER ILLINOIS RIVER	71200020403	NEWTON	NA	NA - New reach indexed at high resolution	INK0243_01A	HUNTER DITCH - UNNAMED TRIBUTARY	E. COLI	2010	34
UPPER ILLINOIS RIVER	71200020403	NEWTON	INK0249_00	HUNTER DITCH	INK0243_T1001	HUNTER DITCH - UNNAMED TRIBUTARY	E. COLI	2010	34
UPPER ILLINOIS RIVER	71200020403	NEWTON	INK0249_00	HUNTER DITCH	INK0243_T1002	MORAN DITCH	E. COLI	2010	34
UPPER ILLINOIS RIVER	71200020403	NEWTON	INK0249_00	HUNTER DITCH	INK0243_T1003	WEIS DITCH	E. COLI	2010	34
UPPER ILLINOIS RIVER	71200020404	NEWTON	INK024A_00	DARROCH DITCH-BOWER DITCH	INK0244_01	DARROCH DITCH	E. COLI	2010	34
UPPER ILLINOIS RIVER	71200020404	NEWTON	INK024A_00	DARROCH DITCH-BOWER DITCH	INK0244_T1001	BOWER DITCH	E. COLI	2010	34
UPPER ILLINOIS RIVER	71200020405	JASPER	INK0246_00	MOSQUITO CREEK-SIMONIN DITCH	INK0245_T1002	SIMONIN DITCH	E. COLI	2010	34
UPPER ILLINOIS RIVER	71200020405	NEWTON	INK0247_T1008	IROQUOIS RIVER	INK0245_01	IROQUOIS RIVER	E. COLI	2010	34
UPPER ILLINOIS RIVER	71200020405	NEWTON	INK0246_T1007	IROQUOIS RIVER	INK0245_01	IROQUOIS RIVER	E. COLI	2010	34
UPPER ILLINOIS RIVER	71200020405	NEWTON	INK0248_T1009	IROQUOIS RIVER	INK0245_01	IROQUOIS RIVER	E. COLI	2010	34
UPPER ILLINOIS RIVER	71200020405	NEWTON	INK0246_00	MOSQUITO CREEK-SIMONIN DITCH	INK0245_T1001	MOSQUITO CREEK	E. COLI	2010	34

BASIN	Hydrologic Unit Code	COUNTY	Assessment Unit ID (Approved TMDL)	Assessment Unit Name (Approved TMDL)	Assessment Unit ID (Updated)	Assessment Unit Name (Updated)	Cause of Impairment	IR Cycle	TMDL Key
UPPER ILLINOIS RIVER	71200020405	NEWTON	INK0247_00	HICKORY BRANCH BASIN AND OTHER TRIB	INK0245_T1003	IROQUOIS RIVER - UNNAMED TRIBUTARY	E. COLI	2010	34
UPPER ILLINOIS RIVER	71200020405	NEWTON	INK0247_00	HICKORY BRANCH BASIN AND OTHER TRIB	INK0245_T1004	HICKORY BRANCH	E. COLI	2010	34
UPPER ILLINOIS RIVER	71200020405	NEWTON	INK0248_00	BARTEN DITCH-JONES DITCH	INK0245_T1005	JONES DITCH	E. COLI	2010	34
UPPER ILLINOIS RIVER	71200020405	NEWTON	INK0248_00	BARTEN DITCH-JONES DITCH	INK0245_T1006	BARTEN DITCH	E. COLI	2010	34
UPPER ILLINOIS RIVER	71200020502	NEWTON	INK0253_00	THOMPSON DITCH- HAMBRIDGE DITCH	INK0252_03	HAMBRIDGE DITCH	E. COLI	2010	34
UPPER ILLINOIS RIVER	71200020502	NEWTON	INK0254_00	WHALEY DITCH-WHALEY DITCH	INK0252_04	WHALEY DITCH	E. COLI	2010	34
UPPER ILLINOIS RIVER	71200020503	NEWTON	INK0251_T1010	IROQUOIS RIVER	INK0253_01	IROQUOIS RIVER - UNNAMED TRIBUTARY	E. COLI	2010	34
UPPER ILLINOIS RIVER	71200020505	NEWTON	INK0257_00	MONTGOMERY DITCH	INK0255_04	MONTGOMERY DITCH	E. COLI	2010	34
UPPER ILLINOIS RIVER	71200020505	NEWTON	INK0256_00	MONTGOMERY DITCH	INK0255_T1005	TALLEY DITCH	E. COLI	2010	34
UPPER ILLINOIS RIVER	71200020505	NEWTON	INK0256_T1021	KENT DITCH	INK0255_T1006	KENT DITCH	E. COLI	2010	34
UPPER ILLINOIS RIVER	71200020505	NEWTON	INK0257_T1016	MONTGOMERY DITCH	INK0255_T1007	MONTGOMERY DITCH	E. COLI	2010	34
UPPER ILLINOIS RIVER	71200020505	NEWTON	INK0257_00	MONTGOMERY DITCH - UNNAMED TRIBUTARY (KENTLAND, IN)	INK0255_T1007	MONTGOMERY DITCH	E. COLI	2010	34
UPPER ILLINOIS RIVER	71200020505	NEWTON	INK0257_00	MONTGOMERY DITCH - UNNAMED TRIBUTARY (KENTLAND, IN)	INK0255_T1008	MORRISON DITCH	E. COLI	2010	34
UPPER ILLINOIS RIVER	71200020506	NEWTON	INK0258_00	BONHAM DITCH	INK0256_01	MONTGOMERY DITCH	E. COLI	2010	34
UPPER ILLINOIS RIVER	71200020506	NEWTON	INK0259_00	MONTGOMERY DITCH- SHELDON NO. 1 DITCH	INK0256_01	MONTGOMERY DITCH	E. COLI	2010	34
UPPER ILLINOIS RIVER	71200020506	NEWTON	INK0258_00	BONHAM DITCH	INK0256_T1003	BONHAM DITCH	E. COLI	2010	34
UPPER ILLINOIS RIVER	71200020506	NEWTON	INK0259_00	MONTGOMERY DITCH- SHELDON NO. 1 DITCH	INK0256_T1004	SHELDON CREEK	E. COLI	2010	34
UPPER ILLINOIS RIVER	71200020702	BENTON	INK0274_00	MUD CREEK-COON CREEK/GRETENCORD DITCH	INK0272_03	MUD CREEK	E. COLI	2010	34

BASIN	Hydrologic Unit Code	COUNTY	Assessment Unit ID (Approved TMDL)	Assessment Unit Name (Approved TMDL)	Assessment Unit ID (Updated)	Assessment Unit Name (Updated)	Cause of Impairment	IR Cycle	TMDL Key
UPPER ILLINOIS RIVER	71200020702	BENTON	NA	NA - New reach indexed at high resolution	INK0272_03A	MUD CREEK - UNNAMED TRIBUTARY	E. COLI	2010	34
UPPER ILLINOIS RIVER	71200020702	BENTON	INK0273_00	MUD CREEK-HEADWATERS (BENTON)	INK0272_T1007	MUD CREEK - UNNAMED TRIBUTARY	E. COLI	2010	34
UPPER ILLINOIS RIVER	71200020702	BENTON	INK0273_00	MUD CREEK-HEADWATERS (BENTON)	INK0272_T1008	MUD CREEK - UNNAMED TRIBUTARY	E. COLI	2010	34
UPPER ILLINOIS RIVER	71200020702	BENTON	INK0273_00	MUD CREEK-HEADWATERS (BENTON)	INK0272_T1009	MUD CREEK - UNNAMED TRIBUTARY	E. COLI	2010	34
UPPER ILLINOIS RIVER	71200020702	BENTON	INK0274_00	MUD CREEK-COON CREEK/GRETENCORD DITCH	INK0272_T1010	COON CREEK	E. COLI	2010	34
UPPER ILLINOIS RIVER	71200020702	BENTON	INK0274_00	MUD CREEK-COON CREEK/GRETENCORD DITCH	INK0272_T1011	GRETENCORD DITCH	E. COLI	2010	34
UPPER ILLINOIS RIVER	71200020703	BENTON	INK0276_00	FINIGAN DITCH-KULT DITCH	INK0273_01	FINIGAN DITCH	E. COLI	2010	34
UPPER ILLINOIS RIVER	71200020703	BENTON	INK0276_00	FINIGAN DITCH-KULT DITCH	INK0273_02	MUD CREEK	E. COLI	2010	34
UPPER ILLINOIS RIVER	71200020705	BENTON	INK0275_00	SUGAR CREEK- INDIANA/ILLINOIS	INK0275_01	SUGAR CREEK	E. COLI	2010	34
UPPER ILLINOIS RIVER	71200020705	BENTON	INK0272_00	SUGAR CREEK	INK0275_01	SUGAR CREEK	E. COLI	2010	34
UPPER ILLINOIS RIVER	71200020705	BENTON	INK0272_00	SUGAR CREEK	INK0275_T1001	SUGAR CREEK - UNNAMED TRIBUTARY	E. COLI	2010	34
UPPER ILLINOIS RIVER	71200020705	BENTON	INK0272_00	SUGAR CREEK	INK0275_T1002	SUGAR CREEK - UNNAMED TRIBUTARY	E. COLI	2010	34
UPPER ILLINOIS RIVER	71200020705	BENTON	INK0272_00	SUGAR CREEK	INK0275_T1003	SUGAR CREEK - UNNAMED TRIBUTARY	E. COLI	2010	34
UPPER ILLINOIS RIVER	71200020705	BENTON	INK0272_00	SUGAR CREEK	INK0275_T1004	SUGAR CREEK - UNNAMED TRIBUTARY	E. COLI	2010	34
UPPER ILLINOIS RIVER	71200020705	BENTON	INK0272_00	SUGAR CREEK	INK0275_T1005	SUGAR CREEK - UNNAMED TRIBUTARY	E. COLI	2010	34
UPPER ILLINOIS RIVER	71200020705	BENTON	INK0272_00	SUGAR CREEK	INK0275_T1006	SUGAR CREEK - UNNAMED TRIBUTARY	E. COLI	2010	34
UPPER ILLINOIS RIVER	71200021302	NEWTON	INK02F3_T1014	BEAVER CREEK	INK02D2_01	BEAVER CREEK	E. COLI	2010	34

BASIN	Hydrologic Unit Code	COUNTY	Assessment Unit ID (Approved TMDL)	Assessment Unit Name (Approved TMDL)	Assessment Unit ID (Updated)	Assessment Unit Name (Updated)	Cause of Impairment	IR Cycle	TMDL Key
UPPER ILLINOIS RIVER	71200021302	NEWTON	NA	NA - New reach indexed at high resolution	INK02D2_01A	BEAVER CREEK - UNNAMED TRIBUTARY	E. COLI	2010	34
UPPER ILLINOIS RIVER	71200021302	NEWTON	INK02F3_00	DEARDURFF DITCH AND OTHER TRIBUTARYS	INK02D2_T1001	SHEEP DITCH	E. COLI	2010	34
UPPER ILLINOIS RIVER	71200021302	NEWTON	INK02F3_00	DEARDURFF DITCH AND OTHER TRIBUTARYS	INK02D2_T1002	BEAVER CREEK - UNNAMED TRIBUTARY	E. COLI	2010	34
UPPER ILLINOIS RIVER	71200021302	NEWTON	INK02F3_00	DEARDURFF DITCH AND OTHER TRIBUTARYS	INK02D2_T1003	BEAVER CREEK - UNNAMED TRIBUTARY	E. COLI	2010	34
UPPER ILLINOIS RIVER	71200021302	NEWTON	INK02F3_00	DEARDURFF DITCH AND OTHER TRIBUTARYS	INK02D2_T1004	DEARDRUFF DITCH	E. COLI	2010	34
UPPER ILLINOIS RIVER	71200021302	NEWTON	NA	NA - New reach indexed at high resolution	INK02D2_T1005	BEAVER CREEK - UNNAMED TRIBUTARY	E. COLI	2010	34
UPPER ILLINOIS RIVER	71200021302	NEWTON	NA	NA - New reach indexed at high resolution	INK02D2_T1006	BEAVER CREEK - UNNAMED TRIBUTARY	E. COLI	2010	34
UPPER ILLINOIS RIVER	71200021303	NEWTON	INK02F4_T1015	BEAVER CREEK	INK02D3_01	BEAVER CREEK	E. COLI	2010	34
UPPER ILLINOIS RIVER	71200021303	NEWTON	INK02F4_00	SALISBURY DITCH	INK02D3_T1001	SALISBURY DITCH	E. COLI	2010	34
UPPER ILLINOIS RIVER	71200021303	NEWTON	INK02F4_00	SALISBURY DITCH	INK02D3_T1002	CARLSON DITCH	E. COLI	2010	34
UPPER WABASH RIVER	51201070101	TIPTON	INB0715_00	TURKEY CREEK (TIPTON)	INB0711_02	TURKEY CREEK	E. COLI	2012	35
UPPER WABASH RIVER	51201070102	TIPTON	INB0714_00	MUD CREEK	INB0712_02	BROAD CREEK	E. COLI	2012	35
UPPER WABASH RIVER	51201070102	TIPTON	INB0713_00	MUD CREEK - HEADWATERS (TIPTON)	INB0712_02	BROAD CREEK	E. COLI	2012	35
UPPER WABASH RIVER	51201070102	TIPTON	INB0714_T1004	POLE DITCH	INB0712_T1001	NORTH CREEK	E. COLI	2012	35
UPPER WABASH RIVER	51201070102	TIPTON	INB0714_T1002	NORTH CREEK	INB0712_T1001	NORTH CREEK	E. COLI	2012	35
UPPER WABASH RIVER	51201070102	TIPTON	INB0714_T1003	OFF DITCH	INB0712_T1001	NORTH CREEK	E. COLI	2012	35
UPPER WABASH RIVER	51201070102	TIPTON	INB0714_T1001	ROSS DITCH	INB0712_T1002	BROAD CREEK - UNNAMED TRIBUTARY	E. COLI	2012	35
UPPER WABASH RIVER	51201070103	TIPTON	INB0716_T1030	TURKEY CREEK	INB0713_01	TURKEY CREEK	E. COLI	2012	35
UPPER WABASH RIVER	51201070103	TIPTON	INB0716_T1030	TURKEY CREEK	INB0713_T1004	TURKEY CREEK - UNNAMED TRIBUTARY	E. COLI	2012	35

BASIN	Hydrologic Unit Code	COUNTY	Assessment Unit ID (Approved TMDL)	Assessment Unit Name (Approved TMDL)	Assessment Unit ID (Updated)	Assessment Unit Name (Updated)	Cause of Impairment	IR Cycle	TMDL Key
UPPER WABASH RIVER	51201070104	GRANT	INB0712_00	MIDDLE FORK DITCH	INB0714_01	WILDCAT CREEK	E. COLI	2012	35
UPPER WABASH RIVER	51201070104	GRANT	INB0712_00	MIDDLE FORK DITCH	INB0714_T1006	POLEY WALK	E. COLI	2012	35
UPPER WABASH RIVER	51201070105	GRANT	INB0711_00	GRASSY FORK DITCH - HARPER DITCH	INB0715_02	GRASSY FORK	E. COLI	2012	35
UPPER WABASH RIVER	51201070105	GRANT	INB0711_00D	PRAIRIE RUN - UNNAMED TRIBUTARY	INB0715_02	GRASSY FORK	E. COLI	2012	35
UPPER WABASH RIVER	51201070105	GRANT	INB0711_01	PRAIRIE RUN	INB0715_T1002	PRAIRIE RUN	E. COLI	2012	35
UPPER WABASH RIVER	51201070106	HOWARD	INB0717_00	MUD CREEK	INB0716_04	MUD CREEK	E. COLI	2012	35
UPPER WABASH RIVER	51201070106	HOWARD	INB0717_T1032	WILDCAT CREEK - UNNAMED TRIBUTARY	INB0716_04	MUD CREEK	E. COLI	2012	35
UPPER WABASH RIVER	51201070106	HOWARD	INB0717_T1031	MUD CREEK - IRWIN CREEK	INB0716_T1001	IRWIN CREEK	E. COLI	2012	35
UPPER WABASH RIVER	51201070107	HOWARD	INB0718_T1002	WILDCAT CREEK - JEROME	INB0717_01	WILDCAT CREEK	E. COLI	2012	35
UPPER WABASH RIVER	51201070107	HOWARD	INB0717_T1001	WILDCAT CREEK	INB0717_01	WILDCAT CREEK	E. COLI	2012	35
UPPER WABASH RIVER	51201070108	HOWARD	INB071B_T1007	KOKOMO CREEK - HEADWATERS	INB0718_01	KOKOMO CREEK	E. COLI	2012	35
UPPER WABASH RIVER	51201070108	HOWARD	INB071B_00	FINN DTICH AND OTHER TRIBUTARIES	INB0718_01	KOKOMO CREEK	E. COLI	2012	35
UPPER WABASH RIVER	51201070108	HOWARD	INB071C_T1026	KOKOMO CREEK	INB0718_02	KOKOMO CREEK	E. COLI	2012	35
UPPER WABASH RIVER	51201070108	HOWARD	INB071B_00	FINN DTICH AND OTHER TRIBUTARIES	INB0718_T1005	KOKOMO CREEK - UNNAMED TRIBUTARY	E. COLI	2012	35
UPPER WABASH RIVER	51201070108	HOWARD	INB071B_00	FINN DTICH AND OTHER TRIBUTARIES	INB0718_T1007	KOKOMO CREEK - UNNAMED TRIBUTARY	E. COLI	2012	35
UPPER WABASH RIVER	51201070108	HOWARD	INB071C_01	MARTIN-YOUNGMAN DITCH	INB0718_T1008	MARTIN-YOUNGMAN DITCH	E. COLI	2012	35
UPPER WABASH RIVER	51201070109	HOWARD	INB071A_T1034	WILDCAT CREEK - MAINSTEM	INB0719_01	WILDCAT CREEK	E. COLI	2012	35
UPPER WABASH RIVER	51201070109	HOWARD	INB071A_T1025	WILDCAT CREEK - UPSTREAM OF WATER INTAKE	INB0719_01	WILDCAT CREEK	E. COLI	2012	35
UPPER WABASH RIVER	51201070109	HOWARD	INB071A_T1006	WILDCAT CREEK - MAINSTEM	INB0719_01	WILDCAT CREEK	E. COLI	2012	35
UPPER WABASH RIVER	51201070109	HOWARD	INB071A_00	STAHL DITCH	INB0719_T1001	WILDCAT CREEK - UNNAMED TRIBUTARY	E. COLI	2012	35

BASIN	Hydrologic Unit Code	COUNTY	Assessment Unit ID (Approved TMDL)	Assessment Unit Name (Approved TMDL)	Assessment Unit ID (Updated)	Assessment Unit Name (Updated)	Cause of Impairment	IR Cycle	TMDL Key
UPPER WABASH RIVER	51201070109	HOWARD	INB071A_T1032	PRAIRIE CREEK DITCH - LOWER	INB0719_T1002	WILDCAT CREEK - UNNAMED TRIBUTARY	E. COLI	2012	35
UPPER WABASH RIVER	51201070109	HOWARD	INB071A_T1005	PRAIRIE CREEK DITCH - UPPER	INB0719_T1002	WILDCAT CREEK - UNNAMED TRIBUTARY	E. COLI	2012	35
UPPER WABASH RIVER	51201070109	HOWARD	INB071A_T1033	CANNON-GOYER DITCH	INB0719_T1003	WILDCAT CREEK - UNNAMED TRIBUTARY	E. COLI	2012	35
UPPER WABASH RIVER	51201070201	CLINTON	INB0731_T1041	WILDCAT CREEK, MIDDLE FORK HEADWATERS	INB0721_01	WILDCAT CREEK, MIDDLE FORK	E. COLI	2012	36
UPPER WABASH RIVER	51201070201	CLINTON	INB0731_T1041	WILDCAT CREEK, MIDDLE FORK HEADWATERS	INB0721_T1012	WILDCAT CREEK, MIDDLE FORK - UNNAMED TRIBUTARY	E. COLI	2012	36
UPPER WABASH RIVER	51201070201	CLINTON	INB0731_00	WILDCAT CREEK, MIDDLE FORK	INB0721_T1013	WHITEMAN DITCH	E. COLI	2012	36
UPPER WABASH RIVER	51201070201	CLINTON	INB0731_00	WILDCAT CREEK, MIDDLE FORK	INB0721_T1013	WHITEMAN DITCH	E. COLI	2012	36
UPPER WABASH RIVER	51201070201	CLINTON	INB0731_00	WILDCAT CREEK, MIDDLE FORK	INB0721_T1014	HARNESS DITCH	E. COLI	2012	36
UPPER WABASH RIVER	51201070202	CARROLL	INB0732_00	WILDCAT CREEK, MIDDLE FORK	INB0722_01	WILDCAT CREEK, MIDDLE FORK	E. COLI	2012	36
UPPER WABASH RIVER	51201070202	CARROLL	INB0732_T1042	WILDCAT CREEK, MIDDLE FORK	INB0722_01	WILDCAT CREEK, MIDDLE FORK	E. COLI	2012	36
UPPER WABASH RIVER	51201070202	CARROLL	INB0732_T1043	MIDDLE FORK BRANCH- SCOFIELD DITCH	INB0722_01A	UNNAMED STREAM (CLINTON-CARROLL COUNTY LINE)	E. COLI	2012	36
UPPER WABASH RIVER	51201070202	CARROLL	INB0732_00	WILDCAT CREEK, MIDDLE FORK	INB0722_T1010	WILDCAT CREEK, MIDDLE FORK - UNNAMED TRIBUTARY	E. COLI	2012	36
UPPER WABASH RIVER	51201070202	CARROLL	INB0732_T1043	MIDDLE FORK BRANCH- SCOFIELD DITCH	INB0722_T1011	WILDCAT CREEK, MIDDLE FORK - UNNAMED TRIBUTARY	E. COLI	2012	36
UPPER WABASH RIVER	51201070202	CARROLL	INB0732_T1040	WILDCAT CREEK, MIDDLE FORK-UNNAMED TRIBUTARY	INB0722_T1012	WILDCAT CREEK, MIDDLE FORK - UNNAMED TRIBUTARY	E. COLI	2012	36
UPPER WABASH RIVER	51201070202	CARROLL	INB0732_T1043	MIDDLE FORK BRANCH- SCOFIELD DITCH	INB0722_T1012	WILDCAT CREEK, MIDDLE FORK - UNNAMED TRIBUTARY	E. COLI	2012	36
UPPER WABASH RIVER	51201070202	CARROLL	INB0732_T1043	MIDDLE FORK BRANCH- SCOFIELD DITCH	INB0722_T1013	MIDDLE FORK BRANCH - SCOFIELD DITCH	E. COLI	2012	36
UPPER WABASH RIVER	51201070202	CARROLL	INB0732_00	WILDCAT CREEK, MIDDLE FORK	INB0722_T1014	ROBINSON BRANCH	E. COLI	2012	36

BASIN	Hydrologic Unit Code	COUNTY	Assessment Unit ID (Approved TMDL)	Assessment Unit Name (Approved TMDL)	Assessment Unit ID (Updated)	Assessment Unit Name (Updated)	Cause of Impairment	IR Cycle	TMDL Key
UPPER WABASH RIVER	51201070202	CLINTON	INB0732_T1044	ROBERTSON BRANCH	INB0722_T1014	ROBINSON BRANCH	E. COLI	2012	36
UPPER WABASH RIVER	51201070203	CLINTON	INB0734_01	CAMPBELLS RUN	INB0723_01	CAMPBELLS RUN	E. COLI	2012	36
UPPER WABASH RIVER	51201070203	CLINTON	INB0735_T1046	CAMPBELLS RUN	INB0723_02	CAMPBELLS RUN	E. COLI	2012	36
UPPER WABASH RIVER	51201070203	CLINTON	INB0734_T1045	CAMPBELLS RUN - MAINSTEM	INB0723_02	CAMPBELLS RUN	E. COLI	2012	36
UPPER WABASH RIVER	51201070203	CLINTON	INB0735_00	CRIPE RUN	INB0723_02	CAMPBELLS RUN	E. COLI	2012	36
UPPER WABASH RIVER	51201070203	CLINTON	INB0735_T1045	CAMPBELLS RUN-UNNAMED TRIBUTARY	INB0723_T1012	CRIPE RUN	E. COLI	2012	36
UPPER WABASH RIVER	51201070204	CARROLL	INB0733_01	WILDCAT CREEK MIDDLE FORK	INB0724_01	WILDCAT CREEK, MIDDLE FORK	E. COLI	2012	36
UPPER WABASH RIVER	51201070204	CARROLL	INB0733_02	WILDCAT CREEK MIDDLE FORK	INB0724_01	WILDCAT CREEK, MIDDLE FORK	E. COLI	2012	36
UPPER WABASH RIVER	51201070204	CARROLL	INB0733_02	WILDCAT CREEK MIDDLE FORK	INB0724_T1003	WILDCAT CREEK, MIDDLE FORK - UNNAMED TRIBUTARY	E. COLI	2012	36
UPPER WABASH RIVER	51201070204	CLINTON	INB0733_T1027	SILVERTHORN BRANCH DOWNSTREAM OF ROSSVILLE STP	INB0724_T1002	WILDCAT CREEK, MIDDLE FORK - UNNAMED TRIBUTARY	E. COLI	2012	36
UPPER WABASH RIVER	51201070204	CLINTON	INB0733_T1001	WILDCAT CREEK, MIDDLE FORK - UNNAMED TRIBUTARY	INB0724_T1002	WILDCAT CREEK, MIDDLE FORK - UNNAMED TRIBUTARY	E. COLI	2012	36
UPPER WABASH RIVER	51201070205	CARROLL	INB0736_00	WILDCAT CREEK (UPSTREAM OF TRIBUTARIES)	INB0725_01	WILDCAT CREEK, MIDDLE FORK	E. COLI	2012	36
UPPER WABASH RIVER	51201070205	CARROLL	INB0736_01	WILDCAT CREEK (DOWNSTREAM OF TRIBUTARIES)	INB0725_01	WILDCAT CREEK, MIDDLE FORK	E. COLI	2012	36
UPPER WABASH RIVER	51201070205	CARROLL	INB0737_01	WILDCAT CREEK - MIDDLE FORK	INB0725_02	WILDCAT CREEK, MIDDLE FORK	E. COLI	2012	36
UPPER WABASH RIVER	51201070205	CARROLL	INB0736_00	WILDCAT CREEK (UPSTREAM OF TRIBUTARIES)	INB0725_T1012	WILDCAT CREEK - UNNAMED TRIBUTARY	E. COLI	2012	36
UPPER WABASH RIVER	51201070205	CARROLL	INB0736_00	WILDCAT CREEK (UPSTREAM OF TRIBUTARIES)	INB0725_T1013	DUNK CREEK	E. COLI	2012	36
UPPER WABASH RIVER	51201070205	CARROLL	INB0736_00	WILDCAT CREEK (UPSTREAM OF TRIBUTARIES)	INB0725_T1014	HOG RUN	E. COLI	2012	36

BASIN	Hydrologic Unit Code	COUNTY	Assessment Unit ID (Approved TMDL)	Assessment Unit Name (Approved TMDL)	Assessment Unit ID (Updated)	Assessment Unit Name (Updated)	Cause of Impairment	IR Cycle	TMDL Key
UPPER WABASH RIVER	51201070205	CLINTON	INB0736_T1004	HOG RUN	INB0725_T1014	HOG RUN	E. COLI	2012	36
UPPER WABASH RIVER	51201070401	HOWARD	INB0722_00	LITTLE WILDCAT CREEK - EAST FORK	INB0741_03	WILDCAT CREEK, LITTLE, EAST FORK	E. COLI	2012	37
UPPER WABASH RIVER	51201070401	HOWARD	INB0722_T1036	LITTLE WILDCAT CREEK - WEST FORK	INB0741_04	WILDCAT CREEK, LITTLE, WEST FORK	E. COLI	2012	37
UPPER WABASH RIVER	51201070401	TIPTON	INB0722_T1009	KELLY WEST DITCH	INB0741_T1006	KELLY DITCH	E. COLI	2012	37
UPPER WABASH RIVER	51201070402	HOWARD	INB0723_T1010	LITTLE WILDCAT CREEK (UPSTREAM OF VOGUS DITCH)	INB0742_04	WILDCAT CREEK, LITTLE	E. COLI	2012	37
UPPER WABASH RIVER	51201070402	HOWARD	INB0723_00	VOGUS DITCH	INB0742_T1006	VOGUS DITCH	E. COLI	2012	37
UPPER WABASH RIVER	51201070403	HOWARD	INB0721_T1008	WILDCAT CREEK (UPSTREAM OF SPRING RUN)	INB0743_04	WILDCAT CREEK	E. COLI	2012	37
UPPER WABASH RIVER	51201070403	HOWARD	INB0721_T1011	HALIHAN DITCH	INB0743_T1010	HALIHAN DITCH	E. COLI	2012	37
UPPER WABASH RIVER	51201070404	HOWARD	INB0725_00	HONEY CREEK	INB0744_01	HONEY CREEK	E. COLI	2012	37
UPPER WABASH RIVER	51201070404	HOWARD	INB0724_00	WEST HONEY CREEK	INB0744_02	HONEY CREEK, WEST	E. COLI	2012	37
UPPER WABASH RIVER	51201070404	HOWARD	INB0725_00	HONEY CREEK	INB0744_T1001	HONEY CREEK - UNNAMED TRIBUTARY	E. COLI	2012	37
UPPER WABASH RIVER	51201070405	HOWARD	INB0725_T1011	WILDCAT CREEK - MAINSTEM	INB0745_04	WILDCAT CREEK	E. COLI	2012	37
UPPER WABASH RIVER	51201070405	HOWARD	INB0726_T1012	DEARINGER DITCH-KIDDLE DITCH	INB0745_04	WILDCAT CREEK	E. COLI	2012	37
UPPER WABASH RIVER	51201070405	HOWARD	INB0726_T1040	WILDCAT CREEK-UNNAMED TRIBUTARY	INB0745_T1012	WILDCAT CREEK - UNNAMED TRIBUTARY	E. COLI	2012	37
UPPER WABASH RIVER	51201070405	HOWARD	INB0726_T1039	WILDCAT CREEK-UNNAMED TRIBUTARIES	INB0745_T1013	WILDCAT CREEK - UNNAMED TRIBUTARY	E. COLI	2012	37
UPPER WABASH RIVER	51201070405	HOWARD	INB0726_T1038	WILDCAT CREEK-UNNAMED TRIBUTARY	INB0745_T1014	WILDCAT CREEK - UNNAMED TRIBUTARY	E. COLI	2012	37
UPPER WABASH RIVER	51201070406	HOWARD	INB0727_T1013	WILDCAT CREEK	INB0746_03	WILDCAT CREEK	E. COLI	2012	37
UPPER WABASH RIVER	51201070406	HOWARD	INB0727_00	PETES RUN	INB0746_T1005	PETES RUN	E. COLI	2012	37
UPPER WABASH RIVER	51201070407	CARROLL	INB0728_T1014	WILDCAT CREEK - MAINSTEM	INB0747_01	WILDCAT CREEK	E. COLI	2012	37
UPPER WABASH RIVER	51201070407	CARROLL	INB0728_T1003	HURRICANE CREEK	INB0747_T1004	HURRICANE CREEK	E. COLI	2012	37

BASIN	Hydrologic Unit Code	COUNTY	Assessment Unit ID (Approved TMDL)	Assessment Unit Name (Approved TMDL)	Assessment Unit ID (Updated)	Assessment Unit Name (Updated)	Cause of Impairment	IR Cycle	TMDL Key
UPPER WABASH RIVER	51201070408	CARROLL	INB0729_T1015	WILDCAT CREEK (UPSTREAM OF PRINCE WILLIAM ROAD)	INB0748_01	WILDCAT CREEK	E. COLI	2012	37
UPPER WABASH RIVER	51201070408	CARROLL	INB0729_T1016	WILDCAT CREEK (D/S OF UNNAMED TRIBUTARY AT PRINCE WM RD)	INB0748_01	WILDCAT CREEK	E. COLI	2012	37
UPPER WABASH RIVER	51201070408	CARROLL	INB0729_T1002	WILDCAT CREEK (PRINCE WM RD)-UNNAMED TRIBUTARY	INB0748_T1002	WILDCAT CREEK - UNNAMED TRIBUTARY	E. COLI	2012	37
UPPER WABASH RIVER	51201070408	CARROLL	INB0729_T1003	WILDCAT CREEK-UNNAMED TRIBUTARY	INB0748_T1003	WILDCAT CREEK - UNNAMED TRIBUTARY	E. COLI	2012	37
UPPER WABASH RIVER	51201070409	TIPPECANOE	INB072A_T1012	WILDCAT CREEK - UNNAMED TRIBUTARY	INB0749_01	WILDCAT CREEK	E. COLI	2012	37
UPPER WABASH RIVER	51201070409	TIPPECANOE	INB072A_T1016	WILDCAT CREEK - MAINSTEM	INB0749_01	WILDCAT CREEK	E. COLI	2012	37
UPPER WABASH RIVER	51201070409	TIPPECANOE	INB072A_T1003	WILDCAT CREEK - UNNAMED TRIBUTARY	INB0749_01	WILDCAT CREEK	E. COLI	2012	37
UPPER WABASH RIVER	51201070409	TIPPECANOE	INB0751_T1024	WILDCAT CREEK - OSRW	INB0749_02	WILDCAT CREEK	E. COLI	2012	37
UPPER WABASH RIVER	51201070409	TIPPECANOE	INB0751_T1028	WILDCAT CREEK	INB0749_03	WILDCAT CREEK	E. COLI	2012	37
UPPER WABASH RIVER	51201070409	TIPPECANOE	INB0751_T1004	WILDCAT CREEK - UNNAMED TRIBUTARY	INB0749_T1006	DRY RUN	E. COLI	2012	37
GREAT LAKES	40400010204	LAPORTE	INC0124_T1002	SPRING CREEK - UNNAMED TRIBUTARY	INC0124_T1002	SPRING CREEK - UNNAMED TRIBUTARY	E. COLI	2012	38
GREAT LAKES	40400010204	LAPORTE	INC0124_T1004	SPRING CREEK	INC0124_T1004	SPRING CREEK	E. COLI	2012	38
GREAT LAKES	40400010205	LAPORTE	INC0125_01	GALENA RIVER	INC0125_01	GALENA RIVER	E. COLI	2012	38
GREAT LAKES	40400010205	LAPORTE	INC0125_T1001	GALENA RIVER - UNNAMED TRIBUTARY	INC0125_T1001	GALENA RIVER - UNNAMED TRIBUTARY	E. COLI	2012	38
GREAT LAKES	40400010205	LAPORTE	INC0125_02	GALENA RIVER	INC0125_02	GALENA RIVER	E. COLI	2012	38
GREAT LAKES	40400010205	LAPORTE	INC0125_03	GALENA RIVER	INC0125_03	GALENA RIVER	E. COLI	2012	38
GREAT LAKES	40400010205	LAPORTE	INC0125_T1002	GALENA RIVER - UNNAMED TRIBUTARY	INC0125_T1002	GALENA RIVER - UNNAMED TRIBUTARY	E. COLI	2012	38
GREAT LAKES	40400010205	LAPORTE	INC0125_T1006	GALENA RIVER - UNNAMED TRIBUTARY	INC0125_T1006	GALENA RIVER - UNNAMED TRIBUTARY	E. COLI	2012	38

BASIN	Hydrologic Unit Code	COUNTY	Assessment Unit ID (Approved TMDL)	Assessment Unit Name (Approved TMDL)	Assessment Unit ID (Updated)	Assessment Unit Name (Updated)	Cause of Impairment	IR Cycle	TMDL Key
OHIO RIVER TRIBUTARIES	51402020101	GIBSON	INE0223_01	PIGEON CREEK	INE0223_01	PIGEON CREEK	E. COLI	2012	39
OHIO RIVER TRIBUTARIES	51402020101	GIBSON	INE0211_02	HURRICANE CREEK	INE0211_02	HURRICANE CREEK	NUTRIENTS	2012	39
OHIO RIVER TRIBUTARIES	51402020101	GIBSON	INE0211_02	HURRICANE CREEK	INE0211_02	HURRICANE CREEK	E. COLI	2012	39
OHIO RIVER TRIBUTARIES	51402020101	GIBSON	INE0211_T1001	HURRICANE CREEK - UNNAMED TRIBUTARY	INE0211_T1001	HURRICANE CREEK - UNNAMED TRIBUTARY	E. COLI	2012	39
OHIO RIVER TRIBUTARIES	51402020101	GIBSON	INE0211_T1001	HURRICANE CREEK - UNNAMED TRIBUTARY	INE0211_T1001	HURRICANE CREEK - UNNAMED TRIBUTARY	NUTRIENTS	2012	39
OHIO RIVER TRIBUTARIES	51402020101	GIBSON	INE0211_T1003	HURRICANE CREEK - UNNAMED TRIBUTARY	INE0211_T1003	HURRICANE CREEK - UNNAMED TRIBUTARY	E. COLI	2012	39
OHIO RIVER TRIBUTARIES	51402020101	GIBSON	INE0211_T1003	HURRICANE CREEK - UNNAMED TRIBUTARY	INE0211_T1003	HURRICANE CREEK - UNNAMED TRIBUTARY	NUTRIENTS	2012	39
OHIO RIVER TRIBUTARIES	51402020102	GIBSON	INE0212_01	SAND CREEK	INE0212_01	SAND CREEK	E. COLI	2012	39
OHIO RIVER TRIBUTARIES	51402020102	GIBSON	INE0212_01A	SAND CREEK - UNNAMED TRIBUTARY	INE0212_01A	SAND CREEK - UNNAMED TRIBUTARY	E. COLI	2012	39
OHIO RIVER TRIBUTARIES	51402020102	GIBSON	INE0212_02	WABASH AND ERIE CANAL	INE0212_02	WABASH AND ERIE CANAL	E. COLI	2012	39
OHIO RIVER TRIBUTARIES	51402020102	GIBSON	INE0212_02A	WABASH AND ERIE CANAL - UNNAMED TRIBUTARY	INE0212_02A	WABASH AND ERIE CANAL - UNNAMED TRIBUTARY	E. COLI	2012	39
OHIO RIVER TRIBUTARIES	51402020102	GIBSON	INE0212_T1001	MUDDY FORK DITCH	INE0212_T1001	MUDDY FORK DITCH	E. COLI	2012	39
OHIO RIVER TRIBUTARIES	51402020102	GIBSON	INE0212_T1002	SAND CREEK - UNNAMED TRIBUTARY	INE0212_T1002	SAND CREEK - UNNAMED TRIBUTARY	E. COLI	2012	39
OHIO RIVER TRIBUTARIES	51402020102	GIBSON	INE0212_T1002A	SAND CREEK - UNNAMED TRIBUTARY	INE0212_T1002A	SAND CREEK - UNNAMED TRIBUTARY	E. COLI	2012	39
OHIO RIVER TRIBUTARIES	51402020103	GIBSON	INE0213_01	PIGEON CREEK, WEST FORK	INE0213_01	PIGEON CREEK, WEST FORK	E. COLI	2012	39

BASIN	Hydrologic Unit Code	COUNTY	Assessment Unit ID (Approved TMDL)	Assessment Unit Name (Approved TMDL)	Assessment Unit ID (Updated)	Assessment Unit Name (Updated)	Cause of Impairment	IR Cycle	TMDL Key
OHIO RIVER TRIBUTARIES	51402020103	GIBSON	INE0213_02	PIGEON CREEK, WEST FORK	INE0213_02	PIGEON CREEK, WEST FORK	E. COLI	2012	39
OHIO RIVER TRIBUTARIES	51402020103	GIBSON	INE0213_T1001	PIGEON CREEK, WEST FORK - UNNAMED TRIBUTARY	INE0213_T1001	PIGEON CREEK, WEST FORK - UNNAMED TRIBUTARY	E. COLI	2012	39
OHIO RIVER TRIBUTARIES	51402020103	GIBSON	INE0213_T1002	MCGARY DITCH	INE0213_T1002	MCGARY DITCH	E. COLI	2012	39
OHIO RIVER TRIBUTARIES	51402020103	GIBSON	INE0213_T1003	PIGEON CREEK, WEST FORK - UNNAMED TRIBUTARY	INE0213_T1003	PIGEON CREEK, WEST FORK - UNNAMED TRIBUTARY	E. COLI	2012	39
OHIO RIVER TRIBUTARIES	51402020103	GIBSON	INE0213_T1004	SANDY CREEK	INE0213_T1004	SANDY CREEK	E. COLI	2012	39
OHIO RIVER TRIBUTARIES	51402020103	GIBSON	INE0213_T1005	PIGEON CREEK, WEST FORK - UNNAMED TRIBUTARY	INE0213_T1005	PIGEON CREEK, WEST FORK - UNNAMED TRIBUTARY	E. COLI	2012	39
OHIO RIVER TRIBUTARIES	51402020104	GIBSON	INE0214_02	PIGEON CREEK	INE0214_02	PIGEON CREEK	E. COLI	2012	39
OHIO RIVER TRIBUTARIES	51402020106	GIBSON	INE0216_01	PIGEON CREEK	INE0216_01	PIGEON CREEK	E. COLI	2012	39
OHIO RIVER TRIBUTARIES	51402020107	GIBSON	INE0217_01	SMITH FORK	INE0217_01	SMITH FORK	E. COLI	2012	39
OHIO RIVER TRIBUTARIES	51402020107	GIBSON	INE0217_02	SMITH FORK	INE0217_02	SMITH FORK	E. COLI	2012	39
OHIO RIVER TRIBUTARIES	51402020107	GIBSON	INE0217_T1001	HALFMOON CREEK	INE0217_T1001	HALFMOON CREEK	E. COLI	2012	39
OHIO RIVER TRIBUTARIES	51402020107	GIBSON	INE0217_T1002	HALFMOON CREEK - UNNAMED TRIBUTARY	INE0217_T1002	HALFMOON CREEK - UNNAMED TRIBUTARY	E. COLI	2012	39
OHIO RIVER TRIBUTARIES	51402020107	GIBSON	INE0217_T1005	SMITH FORK - UNNAMED TRIBUTARY	INE0217_T1005	SMITH FORK - UNNAMED TRIBUTARY	E. COLI	2012	39
OHIO RIVER TRIBUTARIES	51402020201	GIBSON	INE0222_T1002	BIG CREEK - UNNAMED TRIBUTARY	INE0222_T1002	BIG CREEK - UNNAMED TRIBUTARY	E. COLI	2012	39
OHIO RIVER TRIBUTARIES	51402020203	GIBSON	INE0223_03	PIGEON CREEK	INE0223_03	PIGEON CREEK	E. COLI	2012	39

BASIN	Hydrologic Unit Code	COUNTY	Assessment Unit ID (Approved TMDL)	Assessment Unit Name (Approved TMDL)	Assessment Unit ID (Updated)	Assessment Unit Name (Updated)	Cause of Impairment	IR Cycle	TMDL Key
OHIO RIVER TRIBUTARIES	51402020204	WARRICK	INE0224_01	PIGEON CREEK	INE0224_01	PIGEON CREEK	E. COLI	2012	39
OHIO RIVER TRIBUTARIES	51402020204	WARRICK	INE0224_T1002	WHITTAKER DITCH	INE0224_T1002	WHITTAKER DITCH	E. COLI	2012	39
OHIO RIVER TRIBUTARIES	51402020301	VANDERBURGH	INE0231_02	BLUEGRASS CREEK - UNNAMED TRIBUTARY	INE0231_02	BLUEGRASS CREEK - UNNAMED TRIBUTARY	E. COLI	2012	39
OHIO RIVER TRIBUTARIES	51402020301	WARRICK	INE0231_T1001	BLUEGRASS CREEK - UNNAMED TRIBUTARY	INE0231_T1001	BLUEGRASS CREEK - UNNAMED TRIBUTARY	E. COLI	2012	39
OHIO RIVER TRIBUTARIES	51402020302	VANDERBURGH	INE0232_01	BLUEGRASS CREEK	INE0232_01	BLUEGRASS CREEK	E. COLI	2012	39
OHIO RIVER TRIBUTARIES	51402020304	VANDERBURGH	INE0234_01	LOCUST CREEK	INE0234_01	LOCUST CREEK	E. COLI	2012	39
OHIO RIVER TRIBUTARIES	51402020304	VANDERBURGH	INE0234_T1001	LOCUST CREEK - UNNAMED TRIBUTARY	INE0234_T1001	LOCUST CREEK - UNNAMED TRIBUTARY	E. COLI	2012	39
OHIO RIVER TRIBUTARIES	51402020304	VANDERBURGH	INE0234_T1002	LOCUST CREEK - UNNAMED TRIBUTARY	INE0234_T1002	LOCUST CREEK - UNNAMED TRIBUTARY	E. COLI	2012	39
OHIO RIVER TRIBUTARIES	51402020304	VANDERBURGH	INE0234_T1003	LOCUST CREEK - UNNAMED TRIBUTARY	INE0234_T1003	LOCUST CREEK - UNNAMED TRIBUTARY	E. COLI	2012	39
OHIO RIVER TRIBUTARIES	51402020304	VANDERBURGH	INE0234_T1004	LOCUST CREEK - UNNAMED TRIBUTARY	INE0234_T1004	LOCUST CREEK - UNNAMED TRIBUTARY	E. COLI	2012	39
OHIO RIVER TRIBUTARIES	51402020304	VANDERBURGH	INE0234_T1005	LOCUST CREEK - UNNAMED TRIBUTARY	INE0234_T1005	LOCUST CREEK - UNNAMED TRIBUTARY	E. COLI	2012	39
OHIO RIVER TRIBUTARIES	51402020304	VANDERBURGH	INE0234_T1006	LOCUST CREEK - UNNAMED TRIBUTARY	INE0234_T1006	LOCUST CREEK - UNNAMED TRIBUTARY	E. COLI	2012	39
OHIO RIVER TRIBUTARIES	51402020304	VANDERBURGH	INE0234_T1007	LOCUST CREEK - UNNAMED TRIBUTARY	INE0234_T1007	LOCUST CREEK - UNNAMED TRIBUTARY	E. COLI	2012	39
OHIO RIVER TRIBUTARIES	51402020305	VANDERBURGH	INE0235_01	LOCUST CREEK	INE0235_01	LOCUST CREEK	E. COLI	2012	39
OHIO RIVER TRIBUTARIES	51402020401	VANDERBURGH	INE0241_T1003	CARPENTIER CREEK - UNNAMED TRIBUTARY	INE0241_T1003	CARPENTIER CREEK - UNNAMED TRIBUTARY	E. COLI	2012	39

BASIN	Hydrologic Unit Code	COUNTY	Assessment Unit ID (Approved TMDL)	Assessment Unit Name (Approved TMDL)	Assessment Unit ID (Updated)	Assessment Unit Name (Updated)	Cause of Impairment	IR Cycle	TMDL Key
OHIO RIVER TRIBUTARIES	51402020401	VANDERBURGH	INE0241_T1004	CARPENTIER CREEK - UNNAMED TRIBUTARY	INE0241_T1004	CARPENTIER CREEK - UNNAMED TRIBUTARY	E. COLI	2012	39
OHIO RIVER TRIBUTARIES	51402020601	VANDERBURGH	INE0261_01	BAYOU CREEK	INE0261_01	BAYOU CREEK	E. COLI	2012	39
OHIO RIVER TRIBUTARIES	51402020601	VANDERBURGH	INE0261_T1003	BAYOU CREEK - UNNAMED TRIBUTARY	INE0261_T1003	BAYOU CREEK - UNNAMED TRIBUTARY	E. COLI	2012	39
OHIO RIVER TRIBUTARIES	51402020603	POSEY	INE0263_01	CASTLEBERRY CREEK	INE0263_01	CASTLEBERRY CREEK	E. COLI	2012	39
OHIO RIVER TRIBUTARIES	51402020603	POSEY	INE0263_02	CYPRESS SLOUGH	INE0263_02	CYPRESS SLOUGH	E. COLI	2012	39
OHIO RIVER TRIBUTARIES	51402020603	POSEY	INE0263_T1001	CASTLEBERRY CREEK - UNNAMED TRIBUTARY	INE0263_T1001	CASTLEBERRY CREEK - UNNAMED TRIBUTARY	E. COLI	2012	39
OHIO RIVER TRIBUTARIES	51402020603	POSEY	INE0263_T1002	DIXON DITCH	INE0263_T1002	DIXON DITCH	E. COLI	2012	39
OHIO RIVER TRIBUTARIES	51402020603	POSEY	INE0263_T1005	DIXON AND LEWIS DITCH	INE0263_T1005	DIXON AND LEWIS DITCH	E. COLI	2012	39
OHIO RIVER TRIBUTARIES	51402020604	POSEY	INE0264_01	MCFADDEN CREEK	INE0264_01	MCFADDEN CREEK	E. COLI	2012	39
OHIO RIVER TRIBUTARIES	51402020605	POSEY	INE0265_T1008	BAYOU CREEK	INE0265_T1008	BAYOU CREEK	E. COLI	2012	39
WHITE RIVER, WEST FORK	51202010602	HAMILTON	INW0161_01	PRAIRIE CREEK	INW0161_01	PRAIRIE CREEK	E. COLI	2012	40
WHITE RIVER, WEST FORK	51202010602	TIPTON	INW0162_01	CICERO CREEK	INW0162_01	CICERO CREEK	E. COLI	2012	40
WHITE RIVER, WEST FORK	51202010602	TIPTON	INW0162_01A	CICERO CREEK - UNNAMED TRIBUTARY	INW0162_01A	CICERO CREEK - UNNAMED TRIBUTARY	E. COLI	2012	40
WHITE RIVER, WEST FORK	51202010603	TIPTON	INW0163_01	CICERO CREEK	INW0163_01	CICERO CREEK	E. COLI	2012	40
WHITE RIVER, WEST FORK	51202010603	TIPTON	INW0163_T1001	DIXON CREEK	INW0163_T1001	DIXON CREEK	E. COLI	2012	40

BASIN	Hydrologic Unit Code	COUNTY	Assessment Unit ID (Approved TMDL)	Assessment Unit Name (Approved TMDL)	Assessment Unit ID (Updated)	Assessment Unit Name (Updated)	Cause of Impairment	IR Cycle	TMDL Key
WHITE RIVER, WEST FORK	51202010604	TIPTON	INW0164_01	CICERO CREEK	INW0164_01	CICERO CREEK	E. COLI	2012	40
WHITE RIVER, WEST FORK	51202010604	TIPTON	INW0164_T1001	CICERO CREEK - UNNAMED TRIBUTARY	INW0164_T1001	CICERO CREEK - UNNAMED TRIBUTARY	E. COLI	2012	40
WHITE RIVER, WEST FORK	51202010604	TIPTON	INW0164_T1002	BUCK CREEK	INW0164_T1002	BUCK CREEK	E. COLI	2012	40
WHITE RIVER, WEST FORK	51202010605	HAMILTON	INW0165_T1003	BUSCHER DITCH	INW0165_T1003	BUSCHER DITCH	E. COLI	2012	40
WHITE RIVER, WEST FORK	51202010605	TIPTON	INW0165_01	CICERO CREEK	INW0165_01	CICERO CREEK	E. COLI	2012	40
WHITE RIVER, WEST FORK	51202010605	TIPTON	INW0165_01A	CICERO CREEK - UNNAMED TRIBUTARY	INW0165_01A	CICERO CREEK - UNNAMED TRIBUTARY	E. COLI	2012	40
WHITE RIVER, WEST FORK	51202010605	TIPTON	INW0165_T1002	BACON PRAIRIE CREEK	INW0165_T1002	BACON PRAIRIE CREEK	E. COLI	2012	40
WHITE RIVER, WEST FORK	51202010606	HAMILTON	INW0166_01	CICERO CREEK	INW0166_01	CICERO CREEK	E. COLI	2012	40
WHITE RIVER, WEST FORK	51202010606	HAMILTON	INW0166_T1001	SLOAN DITCH	INW0166_T1001	SLOAN DITCH	E. COLI	2012	40
WHITE RIVER, WEST FORK	51202010606	HAMILTON	INW0166_T1002	WEASEL CREEK	INW0166_T1002	WEASEL CREEK	E. COLI	2012	40
WHITE RIVER, WEST FORK	51202010607	HAMILTON	INW0167_01	LITTLE CICERO CREEK	INW0167_01	LITTLE CICERO CREEK	E. COLI	2012	40
WHITE RIVER, WEST FORK	51202010607	HAMILTON	INW0167_T1001	TETER BRANCH	INW0167_T1001	TETER BRANCH	E. COLI	2012	40
WHITE RIVER, WEST FORK	51202010608	HAMILTON	INW0168_01	LITTLE CICERO CREEK	INW0168_01	LITTLE CICERO CREEK	E. COLI	2012	40
WHITE RIVER, WEST FORK	51202010608	HAMILTON	INW0168_T1001	BENNETT DITCH	INW0168_T1001	BENNETT DITCH	E. COLI	2012	40
WHITE RIVER, WEST FORK	51202010608	HAMILTON	INW0168_T1002	TALYOR CREEK	INW0168_T1002	TALYOR CREEK	E. COLI	2012	40

BASIN	Hydrologic Unit Code	COUNTY	Assessment Unit ID (Approved TMDL)	Assessment Unit Name (Approved TMDL)	Assessment Unit ID (Updated)	Assessment Unit Name (Updated)	Cause of Impairment	IR Cycle	TMDL Key
WHITE RIVER, WEST FORK	51202010609	HAMILTON	INW0169_01	HINKLE CREEK	INW0169_01	HINKLE CREEK	E. COLI	2012	40
WHITE RIVER, WEST FORK	51202010609	HAMILTON	INW0169_T1001	JONES DITCH	INW0169_T1001	JONES DITCH	E. COLI	2012	40
WHITE RIVER, WEST FORK	51202010610	HAMILTON	INW016A_01	CICERO CREEK	INW016A_01	CICERO CREEK	E. COLI	2012	40
WHITE RIVER, WEST FORK	51202010610	HAMILTON	INW016A_T1001	BEAR SLIDE CREEK	INW016A_T1001	BEAR SLIDE CREEK	E. COLI	2012	40
WHITE RIVER, WEST FORK	51202010610	HAMILTON	INW016A_T1002	MORSE RESERVOIR INLET	INW016A_T1002	MORSE RESERVOIR INLET	E. COLI	2012	40
WHITE RIVER, WEST FORK	51202010610	HAMILTON	INW016A_T1003	SLY RUN	INW016A_T1003	SLY RUN	E. COLI	2012	40
WHITE RIVER, WEST FORK	51202010101	RANDOLPH	INW0111_01	WHITE RIVER	INW0111_01	WHITE RIVER	E. COLI	2012	41
WHITE RIVER, WEST FORK	51202010101	RANDOLPH	INW0111_02	OWL CREEK	INW0111_02	OWL CREEK	E. COLI	2012	41
WHITE RIVER, WEST FORK	51202010102	RANDOLPH	INW0112_01	WHITE RIVER	INW0112_01	WHITE RIVER	E. COLI	2012	41
WHITE RIVER, WEST FORK	51202010102	RANDOLPH	INW0112_T1003	WHITE RIVER - UNNAMED TRIBUTARY	INW0112_T1003	WHITE RIVER - UNNAMED TRIBUTARY	E. COLI	2012	41
WHITE RIVER, WEST FORK	51202010102	RANDOLPH	INW0112_T1004	PEACH CREEK	INW0112_T1004	PEACH CREEK	E. COLI	2012	41
WHITE RIVER, WEST FORK	51202010102	RANDOLPH	INW0112_T1005	SALT CREEK	INW0112_T1005	SALT CREEK	E. COLI	2012	41
WHITE RIVER, WEST FORK	51202010102	RANDOLPH	INW0112_T1006	SUGAR CREEK	INW0112_T1006	SUGAR CREEK	E. COLI	2012	41
WHITE RIVER, WEST FORK	51202010103	RANDOLPH	INW0113_01	WHITE RIVER	INW0113_01	WHITE RIVER	E. COLI	2012	41
WHITE RIVER, WEST FORK	51202010104	RANDOLPH	INW0114_01	CABIN CREEK	INW0114_01	CABIN CREEK	E. COLI	2012	41

BASIN	Hydrologic Unit Code	COUNTY	Assessment Unit ID (Approved TMDL)	Assessment Unit Name (Approved TMDL)	Assessment Unit ID (Updated)	Assessment Unit Name (Updated)	Cause of Impairment	IR Cycle	TMDL Key
WHITE RIVER, WEST FORK	51202010105	RANDOLPH	INW0115_01	WHITE RIVER	INW0115_01	WHITE RIVER	E. COLI	2012	41
WHITE RIVER, WEST FORK	51202010105	RANDOLPH	INW0115_T1006	SPARROW CREEK	INW0115_T1006	LAMB DITCH	E. COLI	2012	41
WHITE RIVER, WEST FORK	51202010106	RANDOLPH	INW0116_01	LITTLE WHITE RIVER	INW0116_01	LITTLE WHITE RIVER	E. COLI	2012	41
WHITE RIVER, WEST FORK	51202010106	RANDOLPH	INW0116_T1001	POPLAR RUN	INW0116_T1001	POPLAR RUN	E. COLI	2012	41
WHITE RIVER, WEST FORK	51202010107	DELAWARE	INW0117_T1001	LITTLE STONEY CREEK	INW0117_T1001	LITTLE STONEY CREEK	E. COLI	2012	41
WHITE RIVER, WEST FORK	51202010107	RANDOLPH	INW0117_01	STONEY CREEK	INW0117_01	STONEY CREEK	E. COLI	2012	41
WHITE RIVER, WEST FORK	51202010109	DELAWARE	INW0119_T1008	MUD CREEK	INW0119_T1008	MUD CREEK	E. COLI	2012	41
WHITE RIVER, WEST FORK	51202010109	RANDOLPH	INW0119_01	WHITE RIVER	INW0119_01	WHITE RIVER	E. COLI	2012	41
WHITE RIVER, WEST FORK	51202010110	DELAWARE	INW011A_01	WHITE RIVER	INW011A_01	WHITE RIVER	E. COLI	2012	41
WHITE RIVER, WEST FORK	51202010110	DELAWARE	INW011A_T1008	MEDFORD DRAIN	INW011A_T1008	MEDFORD DRAIN	E. COLI	2012	41
WHITE RIVER, WEST FORK	51202010111	DELAWARE	INW011B_01	WHITE RIVER	INW011B_01	WHITE RIVER	E. COLI	2012	41
WHITE RIVER, WEST FORK	51202010111	DELAWARE	INW011B_T1001	MUNCIE CREEK	INW011B_T1001	MUNCIE CREEK	E. COLI	2012	41
WHITE RIVER, WEST FORK	51202020103	RANDOLPH	INW0113_T1004	EIGHTMILE CREEK	INW0113_T1004	EIGHTMILE CREEK	E. COLI	2012	41
GREAT LAKES	40400010301	PORTER	INC0131_01	SALT CREEK	INC0131_01	SALT CREEK	IMPAIRED BIOTIC COMMUNITIES	2012	42
GREAT LAKES	40400010301	PORTER	INC0131_02	SALT CREEK	INC0131_02	SALT CREEK	IMPAIRED BIOTIC COMMUNITIES	2012	42

BASIN	Hydrologic Unit Code	COUNTY	Assessment Unit ID (Approved TMDL)	Assessment Unit Name (Approved TMDL)	Assessment Unit ID (Updated)	Assessment Unit Name (Updated)	Cause of Impairment	IR Cycle	TMDL Key
GREAT LAKES	40400010301	PORTER	INC0131_T1001	SAGERS LAKE	INC0131_T1001	SAGERS LAKE	IMPAIRED BIOTIC COMMUNITIES	2012	42
GREAT LAKES	40400010301	PORTER	INC0131_T1002	SAGERS LAKE	INC0131_T1002	SAGERS LAKE	IMPAIRED BIOTIC COMMUNITIES	2012	42
GREAT LAKES	40400010302	PORTER	INC0132_T1010	CLARK DITCH	INC0132_T1010	CLARK DITCH	IMPAIRED BIOTIC COMMUNITIES	2012	42
GREAT LAKES	40400010302	PORTER	INC0132_T1010	CLARK DITCH	INC0132_T1010	CLARK DITCH	E. COLI	2012	42
GREAT LAKES	40400010302	PORTER	INC0132_01	SALT CREEK	INC0132_01	SALT CREEK	IMPAIRED BIOTIC COMMUNITIES	2012	42
GREAT LAKES	40400010302	PORTER	INC0132_02	SALT CREEK	INC0132_02	SALT CREEK	IMPAIRED BIOTIC COMMUNITIES	2012	42
GREAT LAKES	40400010302	PORTER	INC0132_03	SALT CREEK	INC0132_03	SALT CREEK	IMPAIRED BIOTIC COMMUNITIES	2012	42
GREAT LAKES	40400010302	PORTER	INC0132_T1007	BEAUTY CREEK	INC0132_T1007	BEAUTY CREEK	IMPAIRED BIOTIC COMMUNITIES	2012	42
GREAT LAKES	40400010302	PORTER	INC0132_T1009	CLARK DITCH	INC0132_T1009	CLARK DITCH	E. COLI	2012	42
GREAT LAKES	40400010302	PORTER	INC0132_T1011	LAKE LOUISE OUTLET	INC0132_T1011	LAKE LOUISE OUTLET	E. COLI	2012	42
GREAT LAKES	40400010302	PORTER	INC0132_T1011	LAKE LOUISE OUTLET	INC0132_T1011	LAKE LOUISE OUTLET	IMPAIRED BIOTIC COMMUNITIES	2012	42
GREAT LAKES	40400010302	PORTER	INC0132_T1012	SALT CREEK - UNNAMED TRIBUTARY	INC0132_T1012	SALT CREEK - UNNAMED TRIBUTARY	E. COLI	2012	42
GREAT LAKES	40400010302	PORTER	INC0132_T1012	SALT CREEK - UNNAMED TRIBUTARY	INC0132_T1012	SALT CREEK - UNNAMED TRIBUTARY	IMPAIRED BIOTIC COMMUNITIES	2012	42
GREAT LAKES	40400010303	PORTER	INC0133_T1021	MALLARDS LANDING	INC0133_T1021	MALLARDS LANDING	E. COLI	2012	42
GREAT LAKES	40400010303	PORTER	INC0133_T1022	DAMON RUN	INC0133_T1022	DAMON RUN	E. COLI	2012	42
GREAT LAKES	40400010303	PORTER	INC0133_T1023	SWANSON LAMPORTE DITCH	INC0133_T1023	SWANSON LAMPORTE DITCH	E. COLI	2012	42
GREAT LAKES	40400010303	PORTER	INC0133_T1024	DAMON RUN - SOUTH BRANCH	INC0133_T1024	DAMON RUN - SOUTH BRANCH	E. COLI	2012	42
GREAT LAKES	40400010303	PORTER	INC0133_T1025	DAMON RUN - EAST BRANCH	INC0133_T1025	DAMON RUN - EAST BRANCH	E. COLI	2012	42
GREAT LAKES	40400010303	PORTER	INC0133_T1026	SQUIRREL CREEK	INC0133_T1026	SQUIRREL CREEK	E. COLI	2012	42

BASIN	Hydrologic Unit Code	COUNTY	Assessment Unit ID (Approved TMDL)	Assessment Unit Name (Approved TMDL)	Assessment Unit ID (Updated)	Assessment Unit Name (Updated)	Cause of Impairment	IR Cycle	TMDL Key
GREAT LAKES	40400010303	PORTER	INC0133_T1026	SQUIRREL CREEK	INC0133_T1026	SQUIRREL CREEK	IMPAIRED BIOTIC COMMUNITIES	2012	42
GREAT LAKES	40400010303	PORTER	INC0133_T1027	SALT CREEK - UNNAMED TRIBUTARY	INC0133_T1027	SALT CREEK - UNNAMED TRIBUTARY	E. COLI	2012	42
GREAT LAKES	40400010303	PORTER	INC0133_T1027	SALT CREEK - UNNAMED TRIBUTARY	INC0133_T1027	SALT CREEK - UNNAMED TRIBUTARY	IMPAIRED BIOTIC COMMUNITIES	2012	42
GREAT LAKES	40400010303	PORTER	INC0133_T1028	GUSTAFSON DITCH	INC0133_T1028	GUSTAFSON DITCH	E. COLI	2012	42
GREAT LAKES	40400010303	PORTER	INC0133_T1028	GUSTAFSON DITCH	INC0133_T1028	GUSTAFSON DITCH	IMPAIRED BIOTIC COMMUNITIES	2012	42
GREAT LAKES	40400010303	PORTER	INC0133_T1029	ROBBINS DITCH	INC0133_T1029	ROBBINS DITCH	IMPAIRED BIOTIC COMMUNITIES	2012	42
GREAT LAKES	40400010303	PORTER	INC0133_T1030	SALT CREEK	INC0133_T1030	SALT CREEK	IMPAIRED BIOTIC COMMUNITIES	2012	42
GREAT LAKES	40500011001	STEUBEN	INJ01A1_T1001	RYAN DITCH	INJ01A1_T1001	RYAN DITCH	E. COLI	2012	43
GREAT LAKES	40500011001	STEUBEN	INJ01A1_01	PIGEON CREEK	INJ01A1_01	PIGEON CREEK	E. COLI	2012	43
GREAT LAKES	40500011001	STEUBEN	INJ01A1_T1002	METZ DITCH	INJ01A1_T1002	METZ DITCH	E. COLI	2012	43
GREAT LAKES	40500011001	STEUBEN	INJ01A1_T1004	BERLIEN DITCH	INJ01A1_T1004	BERLIEN DITCH	E. COLI	2012	43
GREAT LAKES	40500011002	STEUBEN	INJ01A2_01	PIGEON CREEK	INJ01A2_01	PIGEON CREEK	E. COLI	2012	43
GREAT LAKES	40500011002	STEUBEN	INJ01A2_T1001	JACK DITCH	INJ01A2_T1001	JACK DITCH	E. COLI	2012	43
GREAT LAKES	40500011002	STEUBEN	INJ01A2_T1003	PIGEON CREEK - UNNAMED TRIBUTARY	INJ01A2_T1003	PIGEON CREEK - UNNAMED TRIBUTARY	E. COLI	2012	43
GREAT LAKES	40500011002	STEUBEN	INJ01A2_T1004	MUD CREEK	INJ01A2_T1004	MUD CREEK	IMPAIRED BIOTIC COMMUNITIES	2012	43
GREAT LAKES	40500011002	STEUBEN	INJ01A2_T1004	MUD CREEK	INJ01A2_T1004	MUD CREEK	E. COLI	2012	43
GREAT LAKES	40500011003	LAGRANGE	INJ01B3_03	PIGEON RIVER	INJ01B3_03	PIGEON RIVER	E. COLI	2012	43
GREAT LAKES	40500011003	STEUBEN	INJ01A3_01	PIGEON CREEK	INJ01A3_01	PIGEON CREEK	E. COLI	2012	43
GREAT LAKES	40500011003	STEUBEN	INJ01A3_T1001	PIGEON CREEK - UNNAMED TRIBUTARY	INJ01A3_T1001	PIGEON CREEK - UNNAMED TRIBUTARY	E. COLI	2012	43

BASIN	Hydrologic Unit Code	COUNTY	Assessment Unit ID (Approved TMDL)	Assessment Unit Name (Approved TMDL)	Assessment Unit ID (Updated)	Assessment Unit Name (Updated)	Cause of Impairment	IR Cycle	TMDL Key
GREAT LAKES	40500011003	STEUBEN	INJ01A3_T1003	PIGEON CREEK - UNNAMED TRIBUTARY	INJ01A3_T1003	PIGEON CREEK - UNNAMED TRIBUTARY	E. COLI	2012	43
GREAT LAKES	40500011003	STEUBEN	INJ01A3_T1004	JOHNSON DITCH	INJ01A3_T1004	JOHNSON DITCH	E. COLI	2012	43
GREAT LAKES	40500011003	STEUBEN	INJ01A3_T1005	JOHNSON DITCH - UNNAMED TRIBUTARY	INJ01A3_T1005	JOHNSON DITCH - UNNAMED TRIBUTARY	E. COLI	2012	43
GREAT LAKES	40500011004	STEUBEN	INJ01A4_02	TURKEY CREEK	INJ01A4_02	TURKEY CREEK	E. COLI	2012	43
GREAT LAKES	40500011004	STEUBEN	INJ01A4_T1003	TURKEY CREEK - UNNAMED TRIBUTARY	INJ01A4_T1003	TURKEY CREEK - UNNAMED TRIBUTARY	E. COLI	2012	43
GREAT LAKES	40500011004	STEUBEN	INJ01A4_T1005	DEETZ DITCH	INJ01A4_T1005	DEETZ DITCH	E. COLI	2012	43
GREAT LAKES	40500011005	LAGRANGE	INJ01A5_T1001	MUD CREEK	INJ01A5_T1001	MUD CREEK	E. COLI	2012	43
GREAT LAKES	40500011005	STEUBEN	INJ01A5_01	TURKEY CREEK	INJ01A5_01	TURKEY CREEK	E. COLI	2012	43
GREAT LAKES	40500011005	STEUBEN	INJ01A5_T1002	MUD CREEK - UNNAMED TRIBUTARY	INJ01A5_T1002	MUD CREEK - UNNAMED TRIBUTARY	E. COLI	2012	43
GREAT LAKES	40500011006	STEUBEN	INJ01A6_T1002	INLET TO GOLDEN LAKE	INJ01A6_T1002	INLET TO GOLDEN LAKE	E. COLI	2012	43
GREAT LAKES	40500011007	STEUBEN	INJ01A7_01	PIGEON CREEK	INJ01A7_01	PIGEON CREEK	E. COLI	2012	43
GREAT LAKES	40500011007	STEUBEN	INJ01A7_T1001	INLET TO OTTER LAKE	INJ01A7_T1001	INLET TO OTTER LAKE	E. COLI	2012	43
GREAT LAKES	40500011008	LAGRANGE	INJ01A8_T1001	MAUMEE DITCH	INJ01A8_T1001	MAUMEE DITCH	E. COLI	2012	43
GREAT LAKES	40500011008	LAGRANGE	INJ01A8_T1002	INLET TO MUD LAKE	INJ01A8_T1002	INLET TO MUD LAKE	E. COLI	2012	43
GREAT LAKES	40500011008	LAGRANGE	INJ01A8_T1002A	INLET TO TAYLOR LAKE	INJ01A8_T1002A	INLET TO TAYLOR LAKE	E. COLI	2012	43
GREAT LAKES	40500011008	LAGRANGE	INJ01A8_T1008	INLET TO LITTLE TURKEY LAKE	INJ01A8_T1008	INLET TO LITTLE TURKEY LAKE	E. COLI	2012	43
GREAT LAKES	40500011009	LAGRANGE	INJ01A9_01	PIGEON CREEK	INJ01A9_01	PIGEON CREEK	E. COLI	2012	43
GREAT LAKES	40500011010	LAGRANGE	INJ01AA_02	TURKEY CREEK	INJ01AA_02	TURKEY CREEK	E. COLI	2012	43
GREAT LAKES	40500011010	LAGRANGE	INJ01AA_03	TURKEY CREEK	INJ01AA_03	TURKEY CREEK	E. COLI	2012	43
GREAT LAKES	40500011101	LAGRANGE	INJ01B1_02	FLY CREEK, EAST	INJ01B1_02	FLY CREEK, EAST	E. COLI	2012	43
GREAT LAKES	40500011101	LAGRANGE	INJ01B1_T1004	STONER DITCH	INJ01B1_T1004	STONER DITCH	E. COLI	2012	43
GREAT LAKES	40500011102	LAGRANGE	INJ01B2_01	FLY CREEK	INJ01B2_01	FLY CREEK	E. COLI	2012	43
GREAT LAKES	40500011102	LAGRANGE	INJ01B2_02	FLY CREEK	INJ01B2_02	FLY CREEK	E. COLI	2012	43

BASIN	Hydrologic Unit Code	COUNTY	Assessment Unit ID (Approved TMDL)	Assessment Unit Name (Approved TMDL)	Assessment Unit ID (Updated)	Assessment Unit Name (Updated)	Cause of Impairment	IR Cycle	TMDL Key
GREAT LAKES	40500011103	LAGRANGE	INJ01B3_01	PIGEON RIVER	INJ01B3_01	PIGEON RIVER	E. COLI	2012	43
GREAT LAKES	40500011103	LAGRANGE	INJ01B3_02	PIGEON RIVER	INJ01B3_02	PIGEON RIVER	E. COLI	2012	43
GREAT LAKES	40500011103	LAGRANGE	INJ01B3_T1002	PIGEON RIVER - UNNAMED TRIBUTARY	INJ01B3_T1002	PIGEON RIVER - UNNAMED TRIBUTARY	E. COLI	2012	43
GREAT LAKES	40500011103	LAGRANGE	INJ01B3_T1005	ONTARIO MILLPOND INLET	INJ01B3_T1005	ONTARIO MILLPOND INLET	E. COLI	2012	43
GREAT LAKES	40500011104	LAGRANGE	INJ01B4_01	BUCK CREEK	INJ01B4_01	BUCK CREEK	E. COLI	2012	43
GREAT LAKES	40500011104	LAGRANGE	INJ01B4_T1002	BUCK CREEK DITCH, EAST	INJ01B4_T1002	BUCK CREEK DITCH, EAST	E. COLI	2012	43
GREAT LAKES	40500011104	LAGRANGE	INJ01B4_T1003	BUCK CREEK DITCH, EAST	INJ01B4_T1003	BUCK CREEK DITCH, EAST	E. COLI	2012	43
GREAT LAKES	40500011105	LAGRANGE	INJ01B5_01	PAGE DITCH	INJ01B5_01	PAGE DITCH	E. COLI	2012	43
GREAT LAKES	40500011105	LAGRANGE	INJ01B5_T1002	PAGE DITCH - UNNAMED TRIBUTARY	INJ01B5_T1002	PAGE DITCH - UNNAMED TRIBUTARY	E. COLI	2012	43
GREAT LAKES	40500011105	LAGRANGE	INJ01B5_T1003	TRUSDALE DITCH	INJ01B5_T1003	TRUSDALE DITCH	E. COLI	2012	43
GREAT LAKES	40500011106	LAGRANGE	INJ01B6_01	PIGEON RIVER	INJ01B6_01	PIGEON RIVER	E. COLI	2012	43
GREAT LAKES	40500011106	LAGRANGE	INJ01B6_02	PIGEON RIVER	INJ01B6_02	PIGEON RIVER	E. COLI	2012	43
GREAT LAKES	40500011106	LAGRANGE	INJ01B6_T1002	VAN NATTA DITCH	INJ01B6_T1002	VAN NATTA DITCH	E. COLI	2012	43
GREAT LAKES	40500011107	LAGRANGE	INJ01B7_T1001	FETCH DITCH	INJ01B7_T1001	FETCH DITCH	E. COLI	2012	43
LOWER WABASH RIVER	51201081201	BOONE	INB08G1_T1034	BIG RACCOON CREEK	INB08C1_01	BIG RACCOON CREEK	E. COLI	2014	44
LOWER WABASH RIVER	51201081201	BOONE	INB08G1_T1001	BIG RACCOON CREEK- UNNAMED TRIBUTARY	INB08C1_T1001	BIG RACCOON CREEK- UNNAMED TRIBUTARY	E. COLI	2014	44
LOWER WABASH RIVER	51201081201	BOONE	INB08G1_01A	BIG RACCOON CREEK- UNNAMED TRIBUTARY	INB08C1_T1002	DICKEY DITCH	E. COLI	2014	44
LOWER WABASH RIVER	51201081201	BOONE	NA	NA	INB08C1_T1003	COOK DITCH	E. COLI	2014	44
LOWER WABASH RIVER	51201081201	BOONE	INB08G1_00	RACCOON CREEK TRIBUTARIES	INB08C1_T1004	WELLS DITCH	IMPAIRED BIOTIC COMMUNITIES	2014	44
LOWER WABASH RIVER	51201081201	BOONE	INB08G1_00	RACCOON CREEK TRIBUTARIES	INB08C1_T1004	WELLS DITCH	E. COLI	2014	44
LOWER WABASH RIVER	51201081202	BOONE	NA	NA	INB08C2_T1011	BIG RACCOON CREEK - UNNAMED TRIBUTARY	E. COLI	2014	44

BASIN	Hydrologic Unit Code	COUNTY	Assessment Unit ID (Approved TMDL)	Assessment Unit Name (Approved TMDL)	Assessment Unit ID (Updated)	Assessment Unit Name (Updated)	Cause of Impairment	IR Cycle	TMDL Key
LOWER WABASH RIVER	51201081202	MONTGOMERY	INB08G2_T1035	BIG RACCOON CREEK-NEW ROSS	INB08C2_02	BIG RACCOON CREEK	E. COLI	2014	44
LOWER WABASH RIVER	51201081202	MONTGOMERY	NA	NA	INB08C2_T1012	BIG RACCOON CREEK - UNNAMED TRIBUTARY	E. COLI	2014	44
LOWER WABASH RIVER	51201081202	MONTGOMERY	NA	NA	INB08C2_T1013	BIG RACCOON CREEK - UNNAMED TRIBUTARY	E. COLI	2014	44
LOWER WABASH RIVER	51201081203	MONTGOMERY	INB08G4_00	HAW CREEK-LICK CREEK- MUDDY RUN	INB08C3_01	HAW CREEK	E. COLI	2014	44
LOWER WABASH RIVER	51201081203	MONTGOMERY	NA	NA	INB08C3_T1001	HAW CREEK - UNNAMED TRIBUTARY	E. COLI	2014	44
LOWER WABASH RIVER	51201081203	MONTGOMERY	NA	NA	INB08C3_T1002	HAW CREEK - UNNAMED TRIBUTARY	E. COLI	2014	44
LOWER WABASH RIVER	51201081203	MONTGOMERY	NA	NA	INB08C3_T1003	HAW CREEK - UNNAMED TRIBUTARY	E. COLI	2014	44
LOWER WABASH RIVER	51201081203	MONTGOMERY	NA	NA	INB08C3_T1004	HAW CREEK - UNNAMED TRIBUTARY	E. COLI	2014	44
LOWER WABASH RIVER	51201081203	PUTNAM	INB08G4_00	HAW CREEK-LICK CREEK- MUDDY RUN	INB08C3_02	LICK CREEK	E. COLI	2014	44
LOWER WABASH RIVER	51201081203	PUTNAM	NA	NA	INB08C3_T1005	LICK CREEK - UNNAMED TRIBUTARY	E. COLI	2014	44
LOWER WABASH RIVER	51201081204	MONTGOMERY	INB08G5_02	CORNSTALK CREEK (DOWNSTREAM OF CR 500 E)	INB08C4_01	CORNSTALK CREEK	E. COLI	2014	44
LOWER WABASH RIVER	51201081204	MONTGOMERY	INB08G5_01	CORNSTALK CREEK (UPSTREAM OF CR 500 E)	INB08C4_01	CORNSTALK CREEK	E. COLI	2014	44
LOWER WABASH RIVER	51201081204	MONTGOMERY	NA	NA	INB08C4_T1001	CORNSTALK CREEK - UNNAMED TRIBUTARY	E. COLI	2014	44
LOWER WABASH RIVER	51201081204	MONTGOMERY	NA	NA	INB08C4_T1002	CORNSTALK CREEK - UNNAMED TRIBUTARY	E. COLI	2014	44
LOWER WABASH RIVER	51201081204	MONTGOMERY	NA	NA	INB08C4_T1003	CORNSTALK CREEK - UNNAMED TRIBUTARY	E. COLI	2014	44

BASIN	Hydrologic Unit Code	COUNTY	Assessment Unit ID (Approved TMDL)	Assessment Unit Name (Approved TMDL)	Assessment Unit ID (Updated)	Assessment Unit Name (Updated)	Cause of Impairment	IR Cycle	TMDL Key
LOWER WABASH RIVER	51201081204	MONTGOMERY	NA	NA	INB08C4_T1004	CORNSTALK CREEK - UNNAMED TRIBUTARY	E. COLI	2014	44
LOWER WABASH RIVER	51201081205	PUTNAM	INB08G8_T1041	NORTH RAMP CREEK	INB08C5_01	RAMP CREEK, NORTH	E. COLI	2014	44
LOWER WABASH RIVER	51201081205	PUTNAM	INB08G9_01	RAMP CREEK (UPSTREAM OF PETERS CREEK)	INB08C5_02	RAMP CREEK	E. COLI	2014	44
LOWER WABASH RIVER	51201081205	PUTNAM	NA	NA	INB08C5_T1001	RAMP CREEK, NORTH - UNNAMED TRIBUTARY	E. COLI	2014	44
LOWER WABASH RIVER	51201081205	PUTNAM	NA	NA	INB08C5_T1002	RAMP CREEK, NORTH - UNNAMED TRIBUTARY	E. COLI	2014	44
LOWER WABASH RIVER	51201081205	PUTNAM	NA	NA	INB08C5_T1003	RAMP CREEK, NORTH - UNNAMED TRIBUTARY	E. COLI	2014	44
LOWER WABASH RIVER	51201081205	PUTNAM	NA	NA	INB08C5_T1004	RAMP CREEK, NORTH - UNNAMED TRIBUTARY	E. COLI	2014	44
LOWER WABASH RIVER	51201081205	PUTNAM	NA	NA	INB08C5_T1005	RAMP CREEK, NORTH - UNNAMED TRIBUTARY	E. COLI	2014	44
LOWER WABASH RIVER	51201081205	PUTNAM	NA	NA	INB08C5_T1006	RAMP CREEK, NORTH - UNNAMED TRIBUTARY	E. COLI	2014	44
LOWER WABASH RIVER	51201081205	PUTNAM	NA	NA	INB08C5_T1007	RAMP CREEK, NORTH - UNNAMED TRIBUTARY	E. COLI	2014	44
LOWER WABASH RIVER	51201081205	PUTNAM	INB08G9_T1042	SOUTH RAMP CREEK	INB08C5_T1008	RAMP CREEK, SOUTH	E. COLI	2014	44
LOWER WABASH RIVER	51201081205	PUTNAM	INB08G9_T1001	PETERS CREEK	INB08C5_T1009	PETERS CREEK	E. COLI	2014	44
LOWER WABASH RIVER	51201081205	PUTNAM	NA	NA	INB08C5_T1010	RAMP CREEK - UNNAMED TRIBUTARY	E. COLI	2014	44
LOWER WABASH RIVER	51201081206	MONTGOMERY	INB08G3_T1036	BIG RACCOON CREEK	INB08C6_01	BIG RACCOON CREEK	E. COLI	2014	44
LOWER WABASH RIVER	51201081206	MONTGOMERY	INB08G3_00	LITTLE RACCOON CREEK (MONTGOMERY)	INB08C6_T1001	LITTLE RACCOON CREEK	E. COLI	2014	44
LOWER WABASH RIVER	51201081206	MONTGOMERY	INB08G6_T1002	BIG RACCOON CREEK - UNNAMED TRIBUTARY	INB08C6_T1003	CLINE CREEK	IMPAIRED BIOTIC COMMUNITIES	2014	44
LOWER WABASH RIVER	51201081206	MONTGOMERY	INB08G6_T1002	BIG RACCOON CREEK - UNNAMED TRIBUTARY	INB08C6_T1003	CLINE CREEK	E. COLI	2014	44

BASIN	Hydrologic Unit Code	COUNTY	Assessment Unit ID (Approved TMDL)	Assessment Unit Name (Approved TMDL)	Assessment Unit ID (Updated)	Assessment Unit Name (Updated)	Cause of Impairment	IR Cycle	TMDL Key
LOWER WABASH RIVER	51201081206	PUTNAM	INB08G6_01	BIG RACCOON CREEK	INB08C6_02	BIG RACCOON CREEK	E. COLI	2014	44
LOWER WABASH RIVER	51201081206	PUTNAM	INB08G6_01	BIG RACCOON CREEK	INB08C6_03	BIG RACCOON CREEK	E. COLI	2014	44
LOWER WABASH RIVER	51201081206	PUTNAM	INB08G7_T1040	BIG RACCOON CREEK	INB08C6_03	BIG RACCOON CREEK	E. COLI	2014	44
LOWER WABASH RIVER	51201081206	PUTNAM	INB08G6_T1001	CLINE CREEK	INB08C6_T1002	CLINE CREEK	E. COLI	2014	44
LOWER WABASH RIVER	51201081206	PUTNAM	NA	NA	INB08C6_T1004	BIG RACCOON CREEK - UNNAMED TRIBUTARY	E. COLI	2014	44
LOWER WABASH RIVER	51201081206	PUTNAM	NA	NA	INB08C6_T1005	BIG RACCOON CREEK - UNNAMED TRIBUTARY	E. COLI	2014	44
LOWER WABASH RIVER	51201081206	PUTNAM	NA	NA	INB08C6_T1006	BIG RACCOON CREEK - UNNAMED TRIBUTARY	E. COLI	2014	44
LOWER WABASH RIVER	51201081206	PUTNAM	NA	NA	INB08C6_T1007	BIG RACCOON CREEK - UNNAMED TRIBUTARY	E. COLI	2014	44
LOWER WABASH RIVER	51201081207	PUTNAM	INB08GA_00	BYRK BRANCH AND UNNAMED TRIBUTARIES	INB08C7_01	BIG RACCOON CREEK	E. COLI	2014	44
LOWER WABASH RIVER	51201081207	PUTNAM	INB08GA_T1043	BIG RACCOON CREEK	INB08C7_01	BIG RACCOON CREEK	E. COLI	2014	44
LOWER WABASH RIVER	51201081207	PUTNAM	NA	NA	INB08C7_02	BYRD BRANCH	E. COLI	2014	44
LOWER WABASH RIVER	51201081207	PUTNAM	NA	NA	INB08C7_T1001	BIG RACCOON CREEK - UNNAMED TRIBUTARY	E. COLI	2014	44
LOWER WABASH RIVER	51201081207	PUTNAM	NA	NA	INB08C7_T1002	BIG RACCOON CREEK - UNNAMED TRIBUTARY	E. COLI	2014	44
LOWER WABASH RIVER	51201081207	PUTNAM	NA	NA	INB08C7_T1003	BIG RACCOON CREEK - UNNAMED TRIBUTARY	E. COLI	2014	44
LOWER WABASH RIVER	51201081207	PUTNAM	NA	NA	INB08C7_T1004	BIG RACCOON CREEK - UNNAMED TRIBUTARY	E. COLI	2014	44
LOWER WABASH RIVER	51201081207	PUTNAM	NA	NA	INB08C7_T1005	BIG RACCOON CREEK - UNNAMED TRIBUTARY	E. COLI	2014	44
LOWER WABASH RIVER	51201081207	PUTNAM	NA	NA	INB08C7_T1006	BIG RACCOON CREEK - UNNAMED TRIBUTARY	E. COLI	2014	44
LOWER WABASH RIVER	51201081207	PUTNAM	NA	NA	INB08C7_T1007	BYRD BRANCH - UNNAMED TRIBUTARY	E. COLI	2014	44

BASIN	Hydrologic Unit Code	COUNTY	Assessment Unit ID (Approved TMDL)	Assessment Unit Name (Approved TMDL)	Assessment Unit ID (Updated)	Assessment Unit Name (Updated)	Cause of Impairment	IR Cycle	TMDL Key
LOWER WABASH RIVER	51201081207	PUTNAM	NA	NA	INB08C7_T1008	BYRD BRANCH - UNNAMED TRIBUTARY	E. COLI	2014	44
LOWER WABASH RIVER	51201110401	CLAY	INB1132_T1021	OTTER CREEK	INB1141_01	OTTER CREEK	E. COLI	2014	45
LOWER WABASH RIVER	51201110402	CLAY	INB1134_02	OTTER CREEK, NORTH BRANCH (DOWNSTREAM OF SMOCKVILLE, IN)	INB1142_01	OTTER CREEK	E. COLI	2014	45
LOWER WABASH RIVER	51201110402	CLAY	NA	NA	INB1142_01A	OTTER CREEK - UNNAMED TRIBUTARY	E. COLI	2014	45
LOWER WABASH RIVER	51201110402	CLAY	INB1134_02	OTTER CREEK, NORTH BRANCH (DOWNSTREAM OF SMOCKVILLE, IN)	INB1142_T1003	ORCHARD RUN	E. COLI	2014	45
LOWER WABASH RIVER	51201110402	CLAY	INB1134_T1006	DIAMOND CREEK	INB1142_T1004	DIAMOND CREEK	E. COLI	2014	45
LOWER WABASH RIVER	51201110402	PARKE	NA	NA	INB1142_01B	OTTER CREEK - UNNAMED TRIBUTARY	E. COLI	2014	45
LOWER WABASH RIVER	51201110402	PARKE	NA	NA	INB1142_01C	OTTER CREEK - UNNAMED TRIBUTARY	E. COLI	2014	45
LOWER WABASH RIVER	51201110402	PARKE	INB1134_T1002	OTTER CREEK, NORTH BRANCH - UNNAMED TRIBUTARY	INB1142_T1001	EBENEZER CREEK	E. COLI	2014	45
LOWER WABASH RIVER	51201110402	VIGO	INB1134_02	OTTER CREEK, NORTH BRANCH (DOWNSTREAM OF SMOCKVILLE, IN)	INB1142_T1005	GREEN BROOK - BLUE BROOK	E. COLI	2014	45
LOWER WABASH RIVER	51201110403	CLAY	NA	NA	INB1143_T1001A	LITTLE CREEK - UNNAMED TRIBUTARY	E. COLI	2014	45
LOWER WABASH RIVER	51201110403	VIGO	INB1135_T1032	OTTER CREEK, NORTH BRANCH (UPSTREAM OF BARNETT, IN)	INB1143_01	NORTH BRANCH	E. COLI	2014	45
LOWER WABASH RIVER	51201110403	VIGO	INB1135_T1001	LITTLE CREEK	INB1143_T1001	LITTLE CREEK	E. COLI	2014	45
LOWER WABASH RIVER	51201110403	VIGO	INB1135_T1003	OTTER CREEK, NORTH BRANCH - UNNAMED TRIBUTARY	INB1143_T1002	NORTH BRANCH - UNNAMED TRIBUTARY	E. COLI	2014	45
LOWER WABASH RIVER	51201110404	CLAY	INB1136_T1033	SULPHER CREEK UNNAMED TRIBUATRY BASIN 2	INB1144_T1001	SULPHUR CREEK - UNNAMED TRIBUTARY	E. COLI	2014	45

BASIN	Hydrologic Unit Code	COUNTY	Assessment Unit ID (Approved TMDL)	Assessment Unit Name (Approved TMDL)	Assessment Unit ID (Updated)	Assessment Unit Name (Updated)	Cause of Impairment	IR Cycle	TMDL Key
LOWER WABASH RIVER	51201110404	CLAY	NA	NA	INB1144_T1001A	SULPHUR CREEK - UNNAMED TRIBUTARY	E. COLI	2014	45
LOWER WABASH RIVER	51201110404	VIGO	INB1136_00	SULPHER CREEK-SOUTH TRIBUTARY (STAUTON)	INB1144_01	SULPHUR CREEK	E. COLI	2014	45
LOWER WABASH RIVER	51201110405	VIGO	INB1137_00	GUNDY CREEK	INB1145_01	OTTER CREEK	E. COLI	2014	45
LOWER WABASH RIVER	51201110405	VIGO	INB1137_00	GUNDY CREEK	INB1145_T1001	SWOPE DITCH	E. COLI	2014	45
LOWER WABASH RIVER	51201110405	VIGO	INB1137_00	GUNDY CREEK	INB1145_T1002	OTTER CREEK - UNNAMED TRIBUTARY	E. COLI	2014	45
LOWER WABASH RIVER	51201110406	CLAY	NA	NA	INB1146_T1001	OTTER CREEK - UNNAMED TRIBUTARY	E. COLI	2014	45
LOWER WABASH RIVER	51201110406	VIGO	INB1133_T1002	OTTER CREEK	INB1146_01	OTTER CREEK	E. COLI	2014	45
LOWER WABASH RIVER	51201110406	VIGO	INB1138_T1023	OTTER CREEK	INB1146_02	OTTER CREEK	E. COLI	2014	45
LOWER WABASH RIVER	51201110406	VIGO	INB1138_T1023	OTTER CREEK	INB1146_03	OTTER CREEK	E. COLI	2014	45
WHITE RIVER, EAST FORK	51202040201	RUSH	INW0431_00	LITTLE BLUE RIVER- HEADWATERS	INW0421_01	LITTLE BLUE RIVER	E. COLI	2014	46
WHITE RIVER, EAST FORK	51202040202	RUSH	INW0434_00	BEAVER MEADOW CREEK-LINN CREEK	INW0422_01	BEAVER MEADOW CREEK	E. COLI	2014	46
WHITE RIVER, EAST FORK	51202040202	RUSH	INW0434_00	BEAVER MEADOW CREEK-LINN CREEK	INW0422_T1001	LINN CREEK	E. COLI	2014	46
WHITE RIVER, EAST FORK	51202040203	RUSH	INW0433_00	LITTLE BLUE RIVER-FARMERS STREAM	INW0423_01	LITTLE BLUE RIVER	E. COLI	2014	46
WHITE RIVER, EAST FORK	51202040203	RUSH	INW0432_00	LITTLE BLUE RIVER-GILSON CREEK	INW0423_01	LITTLE BLUE RIVER	E. COLI	2014	46
WHITE RIVER, EAST FORK	51202040203	RUSH	INW0433_T1001	FARMERS STREAM	INW0423_01	LITTLE BLUE RIVER	E. COLI	2014	46
WHITE RIVER, EAST FORK	51202040203	RUSH	NA	NA	INW0423_T1001A	GILSON CREEK - UNNAMED TRIBUTARY	E. COLI	2014	46
WHITE RIVER, EAST FORK	51202040203	RUSH	INW0432_00	LITTLE BLUE RIVER-GILSON CREEK	INW0423_T1002	GILSON CREEK	E. COLI	2014	46

BASIN	Hydrologic Unit Code	COUNTY	Assessment Unit ID (Approved TMDL)	Assessment Unit Name (Approved TMDL)	Assessment Unit ID (Updated)	Assessment Unit Name (Updated)	Cause of Impairment	IR Cycle	TMDL Key
WHITE RIVER, EAST FORK	51202040205	SHELBY	INW0436_T1015	LITTLE BLUE RIVER	INW0425_01	LITTLE BLUE RIVER	E. COLI	2014	46
WHITE RIVER, EAST FORK	51202040205	SHELBY	INW0436_00	RAYS CROSSING TRIBUTARYS	INW0425_T1001	LITTLE BLUE RIVER - UNNAMED TRIBUTARY	E. COLI	2014	46
WHITE RIVER, EAST FORK	51202040802	HANCOCK	INW0423_00	SIXMILE CREEK	INW0482_01	SIXMILE CREEK	E. COLI	2014	46
WHITE RIVER, EAST FORK	51202040802	HANCOCK	INW0422_00	SIX MILE CREEK-ANTHONY CREEK	INW0482_T1001	ANTHONY CREEK	E. COLI	2014	46
WHITE RIVER, EAST FORK	51202040802	HANCOCK	INW0423_T1001	DILLY CREEK	INW0482_T1002	DILLLY CREEK	E. COLI	2014	46
WHITE RIVER, EAST FORK	51202040802	RUSH	INW0422_00	SIX MILE CREEK-ANTHONY CREEK	INW0482_01	SIXMILE CREEK	E. COLI	2014	46
WHITE RIVER, EAST FORK	51202040802	RUSH	NA	NA	INW0482_01A	RIDGE RUN	E. COLI	2014	46
WHITE RIVER, EAST FORK	51202040803	HANCOCK	INW0424_00	NAMELESS CREEK	INW0483_01	NAMELESS CREEK	E. COLI	2014	46
WHITE RIVER, EAST FORK	51202040804	HANCOCK	INW0423_T1010	BIG BLUE RIVER	INW0484_01	BIG BLUE RIVER	E. COLI	2014	46
WHITE RIVER, EAST FORK	51202040804	HANCOCK	INW0425_T1011	BIG BLUE RIVER	INW0484_01	BIG BLUE RIVER	E. COLI	2014	46
WHITE RIVER, EAST FORK	51202040804	HANCOCK	NA	NA	INW0484_T1001	BIG BLUE RIVER - UNNAMED TRIBUTARY	E. COLI	2014	46
WHITE RIVER, EAST FORK	51202040804	HANCOCK	INW0425_00	PRAIRIE BRANCH (HANCOCK) TIBUTARYS	INW0484_T1003	PRAIRIE BRANCH	E. COLI	2014	46
WHITE RIVER, EAST FORK	51202040804	SHELBY	INW0425_00	PRAIRIE BRANCH (HANCOCK) TIBUTARYS	INW0484_T1002	BIG BLUE RIVER - UNNAMED TRIBUTARY	E. COLI	2014	46
WHITE RIVER, EAST FORK	51202040805	SHELBY	INW0426_T1012	BIG BLUE RIVER-PRAIRE BRANCH (SHELBY)	INW0485_01	BIG BLUE RIVER	E. COLI	2014	46
WHITE RIVER, EAST FORK	51202040805	SHELBY	INW0427_T1013	BIG BLUE RIVER-BASS DITCH	INW0485_01	BIG BLUE RIVER	E. COLI	2014	46

BASIN	Hydrologic Unit Code	COUNTY	Assessment Unit ID (Approved TMDL)	Assessment Unit Name (Approved TMDL)	Assessment Unit ID (Updated)	Assessment Unit Name (Updated)	Cause of Impairment	IR Cycle	TMDL Key
WHITE RIVER, EAST FORK	51202040805	SHELBY	INW0427_T1013	BIG BLUE RIVER-BASS DITCH	INW0485_02	BIG BLUE RIVER	E. COLI	2014	46
WHITE RIVER, EAST FORK	51202040805	SHELBY	NA	NA	INW0485_T1001	BIG BLUE RIVER - UNNAMED TRIBUTARY	E. COLI	2014	46
WHITE RIVER, EAST FORK	51202040806	SHELBY	INW0437_T1017	BIG BLUE RIVER	INW0486_01	BIG BLUE RIVER	E. COLI	2014	46
WHITE RIVER, EAST FORK	51202040806	SHELBY	INW0451_T1018	BIG BLUE RIVER-SR44	INW0486_02	BIG BLUE RIVER	E. COLI	2014	46
WHITE RIVER, EAST FORK	51202040806	SHELBY	INW0437_00	DUPREZ DITCH AND OTHER TRIBUTARYS	INW0486_T1001	BIG BLUE RIVER - UNNAMED TRIBUTARY	E. COLI	2014	46
WHITE RIVER, EAST FORK	51202040806	SHELBY	NA	NA	INW0486_T1002	BIG BLUE RIVER - UNNAMED TRIBUTARY	E. COLI	2014	46
WHITE RIVER, EAST FORK	51202040806	SHELBY	INW0452_00	LOWELL DITCH	INW0486_T1003	HOWELL DITCH	E. COLI	2014	46
WHITE RIVER, EAST FORK	51202040807	SHELBY	NA	NA	INW0485_T1001A	SHAW DITCH - UNNAMED TRIBUTARY	E. COLI	2014	46
GREAT LAKES	40400010501	LAKE	INC0133_00	MAIN BEAVER DAM DT - TRIBUTARIES	INC0151_01	MAIN BEAVER DAM DITCH	DISSOLVED OXYGEN	2014	47
GREAT LAKES	40400010501	LAKE	INC0133_00	MAIN BEAVER DAM DT - TRIBUTARIES	INC0151_01	MAIN BEAVER DAM DITCH	IMPAIRED BIOTIC COMMUNITIES	2014	47
GREAT LAKES	40400010501	LAKE	INC0133_00	MAIN BEAVER DAM DT - TRIBUTARIES	INC0151_01	MAIN BEAVER DAM DITCH	E. COLI	2014	47
GREAT LAKES	40400010501	LAKE	INC0133_00	MAIN BEAVER DAM DT - TRIBUTARIES	INC0151_01	MAIN BEAVER DAM DITCH	NUTRIENTS	2014	47
GREAT LAKES	40400010501	LAKE	INC0133_00	MAIN BEAVER DAM DT - TRIBUTARIES	INC0151_T1001	MAIN BEAVER DAM DITCH - UNNAMED TRIBUTARY	DISSOLVED OXYGEN	2014	47
GREAT LAKES	40400010501	LAKE	INC0133_00	MAIN BEAVER DAM DT - TRIBUTARIES	INC0151_T1001	MAIN BEAVER DAM DITCH - UNNAMED TRIBUTARY	E. COLI	2014	47
GREAT LAKES	40400010501	LAKE	INC0133_00	MAIN BEAVER DAM DT - TRIBUTARIES	INC0151_T1001	MAIN BEAVER DAM DITCH - UNNAMED TRIBUTARY	IMPAIRED BIOTIC COMMUNITIES	2014	47

BASIN	Hydrologic Unit Code	COUNTY	Assessment Unit ID (Approved TMDL)	Assessment Unit Name (Approved TMDL)	Assessment Unit ID (Updated)	Assessment Unit Name (Updated)	Cause of Impairment	IR Cycle	TMDL Key
GREAT LAKES	40400010501	LAKE	INC0133	NA - New reach indexed at high resolution	INC0151_T1003	MAIN BEAVER DAM DITCH - UNNAMED TRIBUTARY	NUTRIENTS	2014	47
GREAT LAKES	40400010501	LAKE	INC0133	NA - New reach indexed at high resolution	INC0151_T1003	MAIN BEAVER DAM DITCH - UNNAMED TRIBUTARY	E. COLI	2014	47
GREAT LAKES	40400010501	LAKE	INC0133	NA - New reach indexed at high resolution	INC0151_T1003	MAIN BEAVER DAM DITCH - UNNAMED TRIBUTARY	IMPAIRED BIOTIC COMMUNITIES	2014	47
GREAT LAKES	40400010501	LAKE	INC0133	NA - New reach indexed at high resolution	INC0151_T1003	MAIN BEAVER DAM DITCH - UNNAMED TRIBUTARY	DISSOLVED OXYGEN	2014	47
GREAT LAKES	40400010501	LAKE	INC0133_T1005	MAIN BEAVER DAM DT - ABOVE CROWN POINT WWTP	INC0151_01	MAIN BEAVER DAM DITCH	DISSOLVED OXYGEN	2014	47
GREAT LAKES	40400010501	LAKE	INC0133_T1005	MAIN BEAVER DAM DT - ABOVE CROWN POINT WWTP	INC0151_01	MAIN BEAVER DAM DITCH	IMPAIRED BIOTIC COMMUNITIES	2014	47
GREAT LAKES	40400010501	LAKE	INC0133_T1005	MAIN BEAVER DAM DT - ABOVE CROWN POINT WWTP	INC0151_01	MAIN BEAVER DAM DITCH	E. COLI	2014	47
GREAT LAKES	40400010501	LAKE	INC0133_T1005	MAIN BEAVER DAM DT - ABOVE CROWN POINT WWTP	INC0151_01	MAIN BEAVER DAM DITCH	NUTRIENTS	2014	47
GREAT LAKES	40400010502	LAKE	INC0134_T1006	MAIN BEAVER DAM DT ABOVE NILES DT	INC0152_04	MAIN BEAVER DAM DITCH	NUTRIENTS	2014	47
GREAT LAKES	40400010502	LAKE	INC0134_00	MAIN BEAVER DAM DT AND TRIBUTARIES	INC0152_04	MAIN BEAVER DAM DITCH	E. COLI	2014	47
GREAT LAKES	40400010502	LAKE	INC0134_T1006	MAIN BEAVER DAM DT ABOVE NILES DT	INC0152_04	MAIN BEAVER DAM DITCH	E. COLI	2014	47
GREAT LAKES	40400010502	LAKE	INC0134_00	MAIN BEAVER DAM DT AND TRIBUTARIES	INC0152_04	MAIN BEAVER DAM DITCH	NUTRIENTS	2014	47
GREAT LAKES	40400010502	LAKE	INC0134_T1006	MAIN BEAVER DAM DT ABOVE NILES DT	INC0152_04	MAIN BEAVER DAM DITCH	IMPAIRED BIOTIC COMMUNITIES	2014	47
GREAT LAKES	40400010502	LAKE	INC0134_00	MAIN BEAVER DAM DT AND TRIBUTARIES	INC0152_04	MAIN BEAVER DAM DITCH	IMPAIRED BIOTIC COMMUNITIES	2014	47
GREAT LAKES	40400010502	LAKE	INC0134_00	MAIN BEAVER DAM DT AND TRIBUTARIES	INC0152_T1008	LITTLE CALUMET RIVER	DISSOLVED OXYGEN	2014	47

BASIN	Hydrologic Unit Code	COUNTY	Assessment Unit ID (Approved TMDL)	Assessment Unit Name (Approved TMDL)	Assessment Unit ID (Updated)	Assessment Unit Name (Updated)	Cause of Impairment	IR Cycle	TMDL Key
GREAT LAKES	40400010502	LAKE	INC0134_00	MAIN BEAVER DAM DT AND TRIBUTARIES	INC0152_T1008	LITTLE CALUMET RIVER	E. COLI	2014	47
GREAT LAKES	40400010502	LAKE	INC0134_00	MAIN BEAVER DAM DT AND TRIBUTARIES	INC0152_T1009	NILES DITCH	E. COLI	2014	47
GREAT LAKES	40400010502	LAKE	INC0134_T1068	NILES DITCH	INC0152_T1009	NILES DITCH	DISSOLVED OXYGEN	2014	47
GREAT LAKES	40400010502	LAKE	INC0134_00	MAIN BEAVER DAM DT AND TRIBUTARIES	INC0152_T1009	NILES DITCH	NUTRIENTS	2014	47
GREAT LAKES	40400010502	LAKE	INC0134_00	MAIN BEAVER DAM DT AND TRIBUTARIES	INC0152_T1009	NILES DITCH	DISSOLVED OXYGEN	2014	47
GREAT LAKES	40400010502	LAKE	INC0134_T1068	NILES DITCH	INC0152_T1009	NILES DITCH	IMPAIRED BIOTIC COMMUNITIES	2014	47
GREAT LAKES	40400010502	LAKE	INC0134_00	MAIN BEAVER DAM DT AND TRIBUTARIES	INC0152_T1009	NILES DITCH	IMPAIRED BIOTIC COMMUNITIES	2014	47
GREAT LAKES	40400010502	LAKE	INC0134_T1068	NILES DITCH	INC0152_T1009	NILES DITCH	E. COLI	2014	47
GREAT LAKES	40400010502	LAKE	INC0134_T1068	NILES DITCH	INC0152_T1009	NILES DITCH	NUTRIENTS	2014	47
GREAT LAKES	40400010503	LAKE	INC0131_00	TURKEY CREEK HEADWATER TRIBUTARIES	INC0153_01	TURKEY CREEK	E. COLI	2014	47
GREAT LAKES	40400010503	LAKE	INC0131_00	TURKEY CREEK HEADWATER TRIBUTARIES	INC0153_01	TURKEY CREEK	IMPAIRED BIOTIC COMMUNITIES	2014	47
GREAT LAKES	40400010503	LAKE	INC0131_T1003	TURKEY CREEK MAINSTEM	INC0153_01	TURKEY CREEK	E. COLI	2014	47
GREAT LAKES	40400010503	LAKE	INC0131_T1003	TURKEY CREEK MAINSTEM	INC0153_01	TURKEY CREEK	IMPAIRED BIOTIC COMMUNITIES	2014	47
GREAT LAKES	40400010503	LAKE	INC0131_00	TURKEY CREEK HEADWATER TRIBUTARIES	INC0153_T1001	TURKEY CREEK - UNNAMED TRIBUTARY	IMPAIRED BIOTIC COMMUNITIES	2014	47
GREAT LAKES	40400010503	LAKE	INC0131_00	TURKEY CREEK HEADWATER TRIBUTARIES	INC0153_T1001	TURKEY CREEK - UNNAMED TRIBUTARY	NUTRIENTS	2014	47
GREAT LAKES	40400010503	LAKE	INC0131_00	TURKEY CREEK HEADWATER TRIBUTARIES	INC0153_T1001	TURKEY CREEK - UNNAMED TRIBUTARY	DISSOLVED OXYGEN	2014	47
GREAT LAKES	40400010503	LAKE	INC0131_00	TURKEY CREEK HEADWATER TRIBUTARIES	INC0153_T1003	TURKEY CREEK - UNNAMED TRIBUTARY	E. COLI	2014	47

BASIN	Hydrologic Unit Code	COUNTY	Assessment Unit ID (Approved TMDL)	Assessment Unit Name (Approved TMDL)	Assessment Unit ID (Updated)	Assessment Unit Name (Updated)	Cause of Impairment	IR Cycle	TMDL Key
GREAT LAKES	40400010503	LAKE	INC0131_00	TURKEY CREEK HEADWATER TRIBUTARIES	INC0153_T1003	TURKEY CREEK - UNNAMED TRIBUTARY	DISSOLVED OXYGEN	2014	47
GREAT LAKES	40400010503	LAKE	INC0131_00	TURKEY CREEK HEADWATER TRIBUTARIES	INC0153_T1003	TURKEY CREEK - UNNAMED TRIBUTARY	IMPAIRED BIOTIC COMMUNITIES	2014	47
GREAT LAKES	40400010503	LAKE	INC0131_00	TURKEY CREEK HEADWATER TRIBUTARIES	INC0153_T1004	TURKEY CREEK - UNNAMED TRIBUTARY	IMPAIRED BIOTIC COMMUNITIES	2014	47
GREAT LAKES	40400010503	LAKE	INC0131_00	TURKEY CREEK HEADWATER TRIBUTARIES	INC0153_T1005	TURKEY CREEK - UNNAMED TRIBUTARY	IMPAIRED BIOTIC COMMUNITIES	2014	47
GREAT LAKES	40400010503	LAKE	INC0131_00	TURKEY CREEK HEADWATER TRIBUTARIES	INC0153_T1005	TURKEY CREEK - UNNAMED TRIBUTARY	DISSOLVED OXYGEN	2014	47
GREAT LAKES	40400010504	LAKE	INC0131_00	TURKEY CREEK HEADWATER TRIBUTARIES	INC0153_T1005	TURKEY CREEK - UNNAMED TRIBUTARY	E. COLI	2014	47
GREAT LAKES	40400010504	LAKE	INC0135_00	DEER CREEK AND OTHER TRIBUTARIES	INC0154_01	DEEP RIVER	IMPAIRED BIOTIC COMMUNITIES	2014	47
GREAT LAKES	40400010504	LAKE	INC0135_T1069	DEEP RIVER U/S US30	INC0154_01	DEEP RIVER	E. COLI	2014	47
GREAT LAKES	40400010504	LAKE	INC0135_T1069	DEEP RIVER U/S US30	INC0154_01	DEEP RIVER	IMPAIRED BIOTIC COMMUNITIES	2014	47
GREAT LAKES	40400010504	LAKE	INC0135_00	DEER CREEK AND OTHER TRIBUTARIES	INC0154_01	DEEP RIVER	E. COLI	2014	47
GREAT LAKES	40400010504	LAKE	INC0135_00	DEER CREEK AND OTHER TRIBUTARIES	INC0154_T1001	DEER CREEK	E. COLI	2014	47
GREAT LAKES	40400010504	LAKE	INC0135_00	DEER CREEK AND OTHER TRIBUTARIES	INC0154_T1001	DEER CREEK	NUTRIENTS	2014	47
GREAT LAKES	40400010504	LAKE	INC0135_00	DEER CREEK AND OTHER TRIBUTARIES	INC0154_T1001	DEER CREEK	DISSOLVED OXYGEN	2014	47
GREAT LAKES	40400010504	LAKE	INC0135_00	DEER CREEK AND OTHER TRIBUTARIES	INC0154_T1001	DEER CREEK	IMPAIRED BIOTIC COMMUNITIES	2014	47
GREAT LAKES	40400010504	LAKE	INC0135_00	DEER CREEK AND OTHER TRIBUTARIES	INC0154_T1003	DEEP RIVER TRIBUTARY MERRILLVILLE	E. COLI	2014	47
GREAT LAKES	40400010504	LAKE	INC0135_00	DEER CREEK AND OTHER TRIBUTARIES	INC0154_T1003	DEEP RIVER TRIBUTARY MERRILLVILLE	IMPAIRED BIOTIC COMMUNITIES	2014	47

BASIN	Hydrologic Unit Code	COUNTY	Assessment Unit ID (Approved TMDL)	Assessment Unit Name (Approved TMDL)	Assessment Unit ID (Updated)	Assessment Unit Name (Updated)	Cause of Impairment	IR Cycle	TMDL Key
GREAT LAKES	40400010504	LAKE	INC0135_T1094	DEEP RIVER TRIBUTARY MERRILLVILLE	INC0154_T1003	DEEP RIVER TRIBUTARY MERRILLVILLE	IMPAIRED BIOTIC COMMUNITIES	2014	47
GREAT LAKES	40400010504	LAKE	INC0135_T1094	DEEP RIVER TRIBUTARY MERRILLVILLE	INC0154_T1003	DEEP RIVER TRIBUTARY MERRILLVILLE	E. COLI	2014	47
GREAT LAKES	40400010504	LAKE	INC0135_T1094	DEEP RIVER TRIBUTARY MERRILLVILLE	INC0154_T1003	DEEP RIVER TRIBUTARY MERRILLVILLE	SILTATION	2014	47
GREAT LAKES	40400010504	LAKE	INC0135_00	DEER CREEK AND OTHER TRIBUTARIES	INC0154_T1003	DEEP RIVER TRIBUTARY MERRILLVILLE	SILTATION	2014	47
GREAT LAKES	40400010504	LAKE	INC0135_00	DEER CREEK AND OTHER TRIBUTARIES	INC0154_T1004	DEEP RIVER - UNNAMED TRIBUTARY	E. COLI	2014	47
GREAT LAKES	40400010504	LAKE	INC0135_00	DEER CREEK AND OTHER TRIBUTARIES	INC0154_T1004	DEEP RIVER - UNNAMED TRIBUTARY	IMPAIRED BIOTIC COMMUNITIES	2014	47
GREAT LAKES	40400010504	LAKE	INC0135_00	DEER CREEK AND OTHER TRIBUTARIES	INC0154_T1005	DEEP RIVER - UNNAMED TRIBUTARY	IMPAIRED BIOTIC COMMUNITIES	2014	47
GREAT LAKES	40400010504	LAKE	INC0135_00	DEER CREEK AND OTHER TRIBUTARIES	INC0154_T1005	DEEP RIVER - UNNAMED TRIBUTARY	E. COLI	2014	47
GREAT LAKES	40400010505	LAKE	INC0132_00	TURKEY CREEK TRIBUTARIES - MERRILLVILLE	INC0155_T1002	TURKEY CREEK - UNNAMED TRIBUTARY	IMPAIRED BIOTIC COMMUNITIES	2014	47
GREAT LAKES	40400010505	LAKE	INC0132_00	TURKEY CREEK TRIBUTARIES - MERRILLVILLE	INC0155_T1002	TURKEY CREEK - UNNAMED TRIBUTARY	E. COLI	2014	47
GREAT LAKES	40400010505	LAKE	INC0132_00	TURKEY CREEK TRIBUTARIES - MERRILLVILLE	INC0155_T1003	TURKEY CREEK - UNNAMED TRIBUTARY	NUTRIENTS	2014	47
GREAT LAKES	40400010505	LAKE	INC0132_00	TURKEY CREEK TRIBUTARIES - MERRILLVILLE	INC0155_T1003	TURKEY CREEK - UNNAMED TRIBUTARY	IMPAIRED BIOTIC COMMUNITIES	2014	47
GREAT LAKES	40400010505	LAKE	INC0132_00	TURKEY CREEK TRIBUTARIES - MERRILLVILLE	INC0155_T1003	TURKEY CREEK - UNNAMED TRIBUTARY	DISSOLVED OXYGEN	2014	47
GREAT LAKES	40400010505	LAKE	INC0132_00	TURKEY CREEK TRIBUTARIES - MERRILLVILLE	INC0155_T1003	TURKEY CREEK - UNNAMED TRIBUTARY	E. COLI	2014	47
GREAT LAKES	40400010505	LAKE	INC0132_T1004	TURKEY CREEK	INC0155_01	TURKEY CREEK	DISSOLVED OXYGEN	2014	47

BASIN	Hydrologic Unit Code	COUNTY	Assessment Unit ID (Approved TMDL)	Assessment Unit Name (Approved TMDL)	Assessment Unit ID (Updated)	Assessment Unit Name (Updated)	Cause of Impairment	IR Cycle	TMDL Key
GREAT LAKES	40400010505	LAKE	INC0132	TURKEY CREEK	INC0155_01	TURKEY CREEK	IMPAIRED BIOTIC COMMUNITIES	2014	47
GREAT LAKES	40400010505	LAKE	INC0132	TURKEY CREEK	INC0155_01	TURKEY CREEK	DISSOLVED OXYGEN	2014	47
GREAT LAKES	40400010505	LAKE	INC0132_T1004	TURKEY CREEK	INC0155_01	TURKEY CREEK	E. COLI	2014	47
GREAT LAKES	40400010505	LAKE	INC0132	TURKEY CREEK	INC0155_01	TURKEY CREEK	E. COLI	2014	47
GREAT LAKES	40400010505	LAKE	INC0132_T1004	TURKEY CREEK	INC0155_01	TURKEY CREEK	IMPAIRED BIOTIC COMMUNITIES	2014	47
GREAT LAKES	40400010506	LAKE	INC0141_00	DUCK CREEK AND TRIBUTARIES	INC0156_01	DUCK CREEK	IMPAIRED BIOTIC COMMUNITIES	2014	47
GREAT LAKES	40400010506	LAKE	INC0141_00	DUCK CREEK AND TRIBUTARIES	INC0156_01	DUCK CREEK	E. COLI	2014	47
GREAT LAKES	40400010506	LAKE	INC0141_00	DUCK CREEK AND TRIBUTARIES	INC0156_01	DUCK CREEK	NUTRIENTS	2014	47
GREAT LAKES	40400010506	LAKE	INC0141_00	DUCK CREEK AND TRIBUTARIES	INC0156_01	DUCK CREEK	DISSOLVED OXYGEN	2014	47
GREAT LAKES	40400010506	LAKE	INC0141_00	DUCK CREEK AND TRIBUTARIES	INC0156_T1003	DUCK CREEK - UNNAMED TRIBUTARY	E. COLI	2014	47
GREAT LAKES	40400010506	LAKE	INC0141_00	DUCK CREEK AND TRIBUTARIES	INC0156_T1003	DUCK CREEK - UNNAMED TRIBUTARY	IMPAIRED BIOTIC COMMUNITIES	2014	47
GREAT LAKES	40400010507	LAKE	INC0136_P1070	GEORGE, LAKE - ARTIFICIAL PATH	INC0157_01	DEEP RIVER	IMPAIRED BIOTIC COMMUNITIES	2014	47
GREAT LAKES	40400010507	LAKE	INC0136_00	DEER CREEK AND OTHER TRIBUTARIES	INC0157_01	DEEP RIVER	E. COLI	2014	47
GREAT LAKES	40400010507	LAKE	INC0136_00	DEER CREEK AND OTHER TRIBUTARIES	INC0157_01	DEEP RIVER	IMPAIRED BIOTIC COMMUNITIES	2014	47
GREAT LAKES	40400010507	LAKE	INC0136_P1070	GEORGE, LAKE - ARTIFICIAL PATH	INC0157_01	DEEP RIVER	E. COLI	2014	47
GREAT LAKES	40400010507	LAKE	INC0136_P1007	LAKE GEORGE	INC0157_P1001	GEORGE, LAKE	DISSOLVED OXYGEN	2014	47
GREAT LAKES	40400010507	LAKE	INC0136_P1007	LAKE GEORGE	INC0157_P1001	GEORGE, LAKE	E. COLI	2014	47

BASIN	Hydrologic Unit Code	COUNTY	Assessment Unit ID (Approved TMDL)	Assessment Unit Name (Approved TMDL)	Assessment Unit ID (Updated)	Assessment Unit Name (Updated)	Cause of Impairment	IR Cycle	TMDL Key
GREAT LAKES	40400010507	LAKE	INC0136_P1007	LAKE GEORGE	INC0157_P1001	GEORGE, LAKE	IMPAIRED BIOTIC COMMUNITIES	2014	47
GREAT LAKES	40400010507	LAKE	INC0136_00	DEER CREEK AND OTHER TRIBUTARIES	INC0157_T1002	SPROUT DITCH	E. COLI	2014	47
GREAT LAKES	40400010507	LAKE	INC0136_00	DEER CREEK AND OTHER TRIBUTARIES	INC0157_T1002	SPROUT DITCH	IMPAIRED BIOTIC COMMUNITIES	2014	47
GREAT LAKES	40400010508	LAKE	INC0142_T1008	DEEP RIVER - BURNS DITCH	INC0158_01	DEEP RIVER	IMPAIRED BIOTIC COMMUNITIES	2014	47
GREAT LAKES	40400010508	LAKE	INC0142_00	TRIBUTARIES OF DEEP R	INC0158_T1002	DEEP RIVER - UNNAMED TRIBUTARY	E. COLI	2014	47
GREAT LAKES	40400010508	LAKE	INC0142_00	TRIBUTARIES OF DEEP R	INC0158_T1002	DEEP RIVER - UNNAMED TRIBUTARY	IMPAIRED BIOTIC COMMUNITIES	2014	47
GREAT LAKES	40400010508	LAKE	INC0142_T1009	Little Calumet River	INC0158_T1005	LITTLE CALUMET RIVER	IMPAIRED BIOTIC COMMUNITIES	2014	47
GREAT LAKES	40400010509	LAKE	INC0143_02	BURNS DITCH (OSRW)	INC0159_01	LITTLE CALUMET RIVER	DISSOLVED OXYGEN	2014	47
GREAT LAKES	40400010509	LAKE	INC0143_03	BURNS DITCH	INC0159_01	LITTLE CALUMET RIVER	E. COLI	2014	47
GREAT LAKES	40400010509	LAKE	INC0143_01	BURNS DITCH	INC0159_01	LITTLE CALUMET RIVER	IMPAIRED BIOTIC COMMUNITIES	2014	47
GREAT LAKES	40400010509	LAKE	INC0143_01	BURNS DITCH	INC0159_01	LITTLE CALUMET RIVER	E. COLI	2014	47
GREAT LAKES	40400010509	LAKE	INC0143_01	BURNS DITCH	INC0159_01	LITTLE CALUMET RIVER	DISSOLVED OXYGEN	2014	47
GREAT LAKES	40400010509	LAKE	INC0143_02	BURNS DITCH (OSRW)	INC0159_01	LITTLE CALUMET RIVER	IMPAIRED BIOTIC COMMUNITIES	2014	47
GREAT LAKES	40400010509	LAKE	INC0143_02	BURNS DITCH (OSRW)	INC0159_01	LITTLE CALUMET RIVER	E. COLI	2014	47
GREAT LAKES	40400010509	LAKE	INC0143_03	BURNS DITCH	INC0159_01	LITTLE CALUMET RIVER	IMPAIRED BIOTIC COMMUNITIES	2014	47
GREAT LAKES	40400010509	LAKE	INC0143_T1001	BURNS DITCH - UNNAMED TRIBUTARY	INC0159_01	LITTLE CALUMET RIVER	DISSOLVED OXYGEN	2014	47
GREAT LAKES	40400010509	LAKE	INC0143_03	BURNS DITCH	INC0159_01	LITTLE CALUMET RIVER	DISSOLVED OXYGEN	2014	47

BASIN	Hydrologic Unit Code	COUNTY	Assessment Unit ID (Approved TMDL)	Assessment Unit Name (Approved TMDL)	Assessment Unit ID (Updated)	Assessment Unit Name (Updated)	Cause of Impairment	IR Cycle	TMDL Key
GREAT LAKES	40400010509	LAKE	INC0143_T1001	BURNS DITCH - UNNAMED TRIBUTARY	INC0159_01	LITTLE CALUMET RIVER	IMPAIRED BIOTIC COMMUNITIES	2014	47
GREAT LAKES	40400010509	LAKE	INC0143_T1001	BURNS DITCH - UNNAMED TRIBUTARY	INC0159_01	LITTLE CALUMET RIVER	E. COLI	2014	47
GREAT LAKES	40400010509	PORTER	INC0164_T1108	PORTAGE BURNS WATERWAY	INC0159_02	LITTLE CALUMET RIVER	E. COLI	2014	47
GREAT LAKES	40400010509	PORTER	INC0164_T1108	PORTAGE BURNS WATERWAY	INC0159_02	LITTLE CALUMET RIVER	IMPAIRED BIOTIC COMMUNITIES	2014	47
GREAT LAKES	40400010509	PORTER	INC0143_00	WILLOW CREEK BASIN	INC0159_T1001	WILLOW CREEK	E. COLI	2014	47
GREAT LAKES	40400010509	PORTER	INC0143_00	WILLOW CREEK BASIN	INC0159_T1001	WILLOW CREEK	IMPAIRED BIOTIC COMMUNITIES	2014	47



IDEM'S SHORT TERM SCHEDULE FOR TOTAL MAXIMUM DAILY LOAD DEVELOPMENT

Table E-1 provides a list of total maximum daily load (TMDL) reports planned for 2016-2018 as of April 1, 2016. Table E-2 provides the list of known impairments that these TMDLs will likely address. This list is not comprehensive as additional impairments are commonly identified as a result of the additional sampling and reassessment that occurs as part of the TMDL development process.

Table E-1: TMDLs planned for 2016-2018 as of April 1, 2016.

TMDL Key	TMDL
А	Blue River, South Fork
В	Missinewa River, Upper
С	Salt Creek, Lower

Table E-2: Impairments to be included in TMDLs developed for 2016-2018.

Basin	Hydrologic Unit Code	County	Assessment Unit ID	Assessment Unit Name	Cause of Impairment	TMDL
OHIO TRIBUTARIES	WASHINGTON	051401040601	INN0461_02	POPLAR BRANCH	IMPAIRED BIOTIC COMMUNITIES	А
OHIO TRIBUTARIES	WASHINGTON	051401040601	INN0461_02	POPLAR BRANCH	E. COLI	А
OHIO TRIBUTARIES	WASHINGTON	051401040601	INN0461_04	SOUTH FORK BLUE RIVER	E. COLI	А
OHIO TRIBUTARIES	WASHINGTON	051401040601	INN0461_04	SOUTH FORK BLUE RIVER	IMPAIRED BIOTIC COMMUNITIES	А
OHIO TRIBUTARIES	WASHINGTON	051401040601	INN0461_T1006	SPRINGLE CREEK	E. COLI	А
OHIO TRIBUTARIES	WASHINGTON	051401040601	INN0461_T1012	HONEY RUN	E. COLI	А
OHIO TRIBUTARIES	WASHINGTON	051401040601	INN0461_T1018	JEFF BRANCH	E. COLI	А
OHIO TRIBUTARIES	WASHINGTON	051401040601	INN0461_T1018	JEFF BRANCH	DISSOLVED OXYGEN	А
OHIO TRIBUTARIES	WASHINGTON	051401040602	INN0462_02	SOUTH FORK BLUE RIVER	E. COLI	А

Basin	Hydrologic Unit Code	County	Assessment Unit ID	Assessment Unit Name	Cause of Impairment	TMDL
OHIO TRIBUTARIES	WASHINGTON	051401040602	INN0462_T1009	SOUTH FORK BLUE RIVER - UNNAMED TRIBUTARY	E. COLI	А
OHIO TRIBUTARIES	WASHINGTON	051401040602	INN0462_T1013	SOUTH FORK BLUE RIVER - UNNAMED TRIBUTARY	E. COLI	А
OHIO TRIBUTARIES	WASHINGTON	051401040603	INN0463_01	BEAR CREEK	E. COLI	А
OHIO TRIBUTARIES	WASHINGTON	051401040603	INN0463_02	BEAR CREEK	IMPAIRED BIOTIC COMMUNITIES	А
OHIO TRIBUTARIES	WASHINGTON	051401040603	INN0463_02	BEAR CREEK	E. COLI	А
OHIO TRIBUTARIES	WASHINGTON	051401040603	INN0463_03	BEAR CREEK	E. COLI	А
OHIO TRIBUTARIES	WASHINGTON	051401040603	INN0463_04	BEAR CREEK	E. COLI	А
OHIO TRIBUTARIES	WASHINGTON	051401040603	INN0463_T1004	LITTLE BEAR CREEK	E. COLI	А
OHIO TRIBUTARIES	WASHINGTON	051401040603	INN0463_T1005	LITTLE BEAR CREEK	E. COLI	А
OHIO TRIBUTARIES	WASHINGTON	051401040604	INN0464_01	SOUTH FORK BLUE RIVER	E. COLI	А
OHIO TRIBUTARIES	WASHINGTON	051401040604	INN0464_03	SOUTH FORK BLUE RIVER	E. COLI	А
OHIO TRIBUTARIES	WASHINGTON	051401040604	INN0464_T1004	DUTCH CREEK	IMPAIRED BIOTIC COMMUNITIES	А
OHIO TRIBUTARIES	WASHINGTON	051401040604	INN0464_T1006	PUNCH RUN	E. COLI	А
OHIO TRIBUTARIES	WASHINGTON	051401040606	INN0466_01	SOUTH FORK BLUE RIVER	E. COLI	А
OHIO TRIBUTARIES	WASHINGTON	051401040606	INN0466_03	SOUTH FORK BLUE RIVER	E. COLI	А

Basin	Hydrologic Unit Code	County	Assessment Unit ID	Assessment Unit Name	Cause of Impairment	TMDL
OHIO TRIBUTARIES	WASHINGTON	051401040606	INN0466_03	SOUTH FORK BLUE RIVER	DISSOLVED OXYGEN	А
OHIO TRIBUTARIES	WASHINGTON	051401040606	INN0466_04	SOUTH FORK BLUE RIVER	IMPAIRED BIOTIC COMMUNITIES	Α
OHIO TRIBUTARIES	WASHINGTON	051401040606	INN0466_08	SOUTH FORK BLUE RIVER	E. COLI	Α
OHIO TRIBUTARIES	WASHINGTON	051401040606	INN0466_T1004	LICKING CREEK	E. COLI	А
OHIO TRIBUTARIES	WASHINGTON	051401040606	INN0466_T1004	LICKING CREEK	IMPAIRED BIOTIC COMMUNITIES	А
UPPER WABASH	RANDOLPH	051201030202	INB0322_01	BEAR CREEK	E. COLI	В
UPPER WABASH	RANDOLPH	051201030202	INB0322_01	BEAR CREEK	IMPAIRED BIOTIC COMMUNITIES	В
UPPER WABASH	RANDOLPH	051201030202	INB0322_01	BEAR CREEK	NUTRIENTS	В
UPPER WABASH	RANDOLPH	051201030202	INB0322_T1002	BEAR CREEK - UNNAMED TRIBUTARY	E. COLI	В
UPPER WABASH	RANDOLPH	051201030203	INB0323_01	MISSISSINEWA RIVER	E. COLI	В
UPPER WABASH	RANDOLPH	051201030203	INB0323_01	MISSISSINEWA RIVER	E. COLI	В
UPPER WABASH	RANDOLPH	051201030203	INB0323_01	MISSISSINEWA RIVER	E. COLI	В
UPPER WABASH	RANDOLPH	051201030203	INB0323_01	MISSISSINEWA RIVER	NUTRIENTS	В
UPPER WABASH	RANDOLPH	051201030203	INB0323_01	MISSISSINEWA RIVER	NUTRIENTS	В
UPPER WABASH	RANDOLPH	051201030203	INB0323_02	MISSISSINEWA RIVER	E. COLI	В
UPPER WABASH	RANDOLPH	051201030203	INB0323_02	MISSISSINEWA RIVER	IMPAIRED BIOTIC COMMUNITIES	В
UPPER WABASH	RANDOLPH	051201030203	INB0323_02	MISSISSINEWA RIVER	NUTRIENTS	В
UPPER WABASH	RANDOLPH	051201030203	INB0323_T1001	RANK RUN	E. COLI	В

Basin	Hydrologic Unit Code	County	Assessment Unit ID	Assessment Unit Name	Cause of Impairment	TMDL
UPPER WABASH	RANDOLPH	051201030203	INB0323_T1002	FETID CREEK	DISSOLVED OXYGEN	В
UPPER WABASH	RANDOLPH	051201030203	INB0323_T1002	FETID CREEK	E. COLI	В
UPPER WABASH	RANDOLPH	051201030203	INB0323_T1002	FETID CREEK	IMPAIRED BIOTIC COMMUNITIES	В
UPPER WABASH	RANDOLPH	051201030203	INB0323_T1002	FETID CREEK	NUTRIENTS	В
UPPER WABASH	RANDOLPH	051201030203	INB0323_T1003	RIDGE RUN	E. COLI	В
UPPER WABASH	RANDOLPH	051201020302	INB0323_T1004	DE ARMOND DITCH	E. COLI	В
UPPER WABASH	RANDOLPH	051201030203	INB0323_T1005	HEUSS DITCH	E. COLI	В
UPPER WABASH	RANDOLPH	051201030203	INB0323_T1005	HEUSS DITCH	NUTRIENTS	В
UPPER WABASH	RANDOLPH	051201030204	INB0324_01	BUSH CREEK	E. COLI	В
UPPER WABASH	RANDOLPH	051201030204	INB0324_01	BUSH CREEK	NUTRIENTS	В
UPPER WABASH	RANDOLPH	051201030204	INB0324_T1001	BUSH CREEK - UNNAMED TRIBUTARY	DISSOLVED OXYGEN	В
UPPER WABASH	RANDOLPH	051201030204	INB0324_T1001	BUSH CREEK - UNNAMED TRIBUTARY	E. COLI	В
UPPER WABASH	RANDOLPH	051201030204	INB0324_T1001	BUSH CREEK - UNNAMED TRIBUTARY	NUTRIENTS	В
UPPER WABASH	RANDOLPH	051201030204	INB0324_T1002	ELKHORN CREEK	E. COLI	В
UPPER WABASH	RANDOLPH	051201030204	INB0324_T1002	ELKHORN CREEK	E. COLI	В
UPPER WABASH	RANDOLPH	051201030204	INB0324_T1002	ELKHORN CREEK	E. COLI	В
UPPER WABASH	RANDOLPH	051201030204	INB0324_T1002	ELKHORN CREEK	IMPAIRED BIOTIC COMMUNITIES	В
UPPER WABASH	RANDOLPH	051201030204	INB0324_T1002	ELKHORN CREEK	NUTRIENTS	В
UPPER WABASH	RANDOLPH	051201030204	INB0324_T1002	ELKHORN CREEK	NUTRIENTS	В

Basin	Hydrologic Unit Code	County	Assessment Unit ID	Assessment Unit Name	Cause of Impairment	TMDL
UPPER WABASH	RANDOLPH	051201030206	INB0326_01	MISSISSINEWA RIVER	E. COLI	В
UPPER WABASH	RANDOLPH	051201030206	INB0326_01	MISSISSINEWA RIVER	NUTRIENTS	В
UPPER WABASH	RANDOLPH	051201030206	INB0326_T1001	DINNER CREEK	E. COLI	В
UPPER WABASH	RANDOLPH	051201030206	INB0326_T1001	DINNER CREEK	IMPAIRED BIOTIC COMMUNITIES	В
UPPER WABASH	RANDOLPH	051201030206	INB0326_T1001	DINNER CREEK	NUTRIENTS	В
UPPER WABASH	DELAWARE	051201030206	INB0326_T1002	MUD CREEK	E. COLI	В
UPPER WABASH	DELAWARE	051201030206	INB0326_T1002	MUD CREEK	IMPAIRED BIOTIC COMMUNITIES	В
UPPER WABASH	BLACKFORD	051201030302	INB0332_01	BIG LICK CREEK	E. COLI	В
UPPER WABASH	BLACKFORD	051201030302	INB0332_01	BIG LICK CREEK	E. COLI	В
UPPER WABASH	BLACKFORD	051201030302	INB0332_01	BIG LICK CREEK	E. COLI	В
UPPER WABASH	BLACKFORD	051201030302	INB0332_01	BIG LICK CREEK	IMPAIRED BIOTIC COMMUNITIES	В
UPPER WABASH	BLACKFORD	051201030302	INB0332_01	BIG LICK CREEK	NUTRIENTS	В
UPPER WABASH	BLACKFORD	051202030302	INB0332_02	BIG LICK CREEK	DISSOLVED OXYGEN	В
UPPER WABASH	BLACKFORD	051202030302	INB0332_02	BIG LICK CREEK	E. COLI	В
UPPER WABASH	BLACKFORD	051202030302	INB0332_02	BIG LICK CREEK	E. COLI	В
UPPER WABASH	BLACKFORD	051202030302	INB0332_02	BIG LICK CREEK	E. COLI	В
UPPER WABASH	BLACKFORD	051202030302	INB0332_02	BIG LICK CREEK	E. COLI	В
UPPER WABASH	BLACKFORD	051202030302	INB0332_02	BIG LICK CREEK	E. COLI	В
UPPER WABASH	BLACKFORD	051202030302	INB0332_02	BIG LICK CREEK	IMPAIRED BIOTIC COMMUNITIES	В
UPPER WABASH	BLACKFORD	051202030302	INB0332_02	BIG LICK CREEK	NUTRIENTS	В

Basin	Hydrologic Unit Code	County	Assessment Unit ID	Assessment Unit Name	Cause of Impairment	TMDL
UPPER WABASH	BLACKFORD	051201030302	INB0332_T1002	LITTLE JOE CREEK	E. COLI	В
UPPER WABASH	BLACKFORD	051202030302	INB0332_T1003	TOWNSEND LUCAS DITCH	DISSOLVED OXYGEN	В
UPPER WABASH	BLACKFORD	051202030302	INB0332_T1003	TOWNSEND LUCAS DITCH	E. COLI	В
UPPER WABASH	BLACKFORD	051202030302	INB0332_T1003	TOWNSEND LUCAS DITCH	E. COLI	В
UPPER WABASH	BLACKFORD	051202030302	INB0332_T1003	TOWNSEND LUCAS DITCH	E. COLI	В
UPPER WABASH	BLACKFORD	051202030302	INB0332_T1003	TOWNSEND LUCAS DITCH	IMPAIRED BIOTIC COMMUNITIES	В
UPPER WABASH	BLACKFORD	051202030302	INB0332_T1004	FIDDLER DITCH	E. COLI	В
UPPER WABASH	RANDOLPH	051201030401	INB0341_01	CAMPBELL CREEK	E. COLI	В
UPPER WABASH	RANDOLPH	051201030401	INB0341_01	CAMPBELL CREEK	NUTRIENTS	В
UPPER WABASH	DELAWARE	051201030401	INB0341_T1001	CAMPBELL CREEK - UNNAMED TRIBUTARY	DISSOLVED OXYGEN	В
UPPER WABASH	DELAWARE	051201030401	INB0341_T1001	CAMPBELL CREEK - UNNAMED TRIBUTARY	E. COLI	В
UPPER WABASH	DELAWARE	051201030402	INB0342_01A	MISSISSINEWA RIVER - UNNAMED TRIBUTARY	E. COLI	В
UPPER WABASH	DELAWARE	051201030402	INB0342_T1001	BOSMAN DITCH	E. COLI	В
UPPER WABASH	DELAWARE	051201030402	INB0342_T1001	BOSMAN DITCH	IMPAIRED BIOTIC COMMUNITIES	В
UPPER WABASH	DELAWARE	051201030402	INB0342_T1002	REES DITCH	DISSOLVED OXYGEN	В
UPPER WABASH	DELAWARE	051201030402	INB0342_T1002	REES DITCH	E. COLI	В
UPPER WABASH	DELAWARE	051201030402	INB0342_T1002	REES DITCH	IMPAIRED BIOTIC COMMUNITIES	В
UPPER WABASH	DELAWARE	051201030403	INB0343_01	STUDEBAKER DITCH	E. COLI	В
UPPER WABASH	DELAWARE	051201030403	INB0343_T1001	PACKARD RUN	E. COLI	В

Basin	Hydrologic Unit Code	County	Assessment Unit ID	Assessment Unit Name	Cause of Impairment	TMDL
UPPER WABASH	DELAWARE	051201030403	INB0343_T1002	HAYDEN DITCH	E. COLI	В
UPPER WABASH	DELAWARE	051201030403	INB0343_T1003	LOVE DITCH	E. COLI	В
UPPER WABASH	DELAWARE	051201030403	INB0343_T1003	LOVE DITCH	IMPAIRED BIOTIC COMMUNITIES	В
UPPER WABASH	DELAWARE	051201030404	INB0344_01A	SWEARENGEN DITCH	E. COLI	В
UPPER WABASH	DELAWARE	051201030404	INB0344_T1002	HOLDREN DITCH	E. COLI	В
UPPER WABASH	DELAWARE	051201030404	INB0344_T1003	DODGE CREEK	E. COLI	В
EAST FORK WHITE	LAWRENCE	051202080804	INW0884_T1002	HENDERSON CREEK	IMPAIRED BIOTIC COMMUNITIES	С
EAST FORK WHITE	LAWRENCE	051202080806	INW0886_T1004	WOLF CREEK	IMPAIRED BIOTIC COMMUNITIES	С
EAST FORK WHITE	LAWRENCE	051202080806	INW0886_T1007	PLEASANT RUN	IMPAIRED BIOTIC COMMUNITIES	С

APPENDIX F:

IDEM'S LONG TERM SCHEDULE FOR TOTAL MAXIMUM DAILY LOAD DEVELOPMENT

Table 1: IDEM's long term TMDL development schedule, 2016-2022.

HUC_CD	STATION_NAME	WATERBODY_NAME	COUNTY_NAME	AUID	TMDL	WMP	OTHER LISTINGS?	Drinking water source in 10- digit?	WS Group in 10-digit/Watershed Specialist Comments	ETR?	Influence Lake?	Trophic State of Lake	Priority for TMDL
051201040104	WAE020-0038	Blue Babe Branch	Whitley	INB0414_T1003	NONE	NONE	NONE	NO	Middle Eel	NO	N		HIGH
051202011003	WWU-10-0002	Carmel Creek	Hamilton	INW01A3_T1004	NONE	NONE	E COLI	YES	City of Carmel/MS4	NO	Y - Lk Woodland	No data available	HIGH
4	T T	Vernon Fork Muscatatuck			-		DO, NUTRIENTS,		There is no active watershed group, but the SWCD expressed				
051202070701	WEM-07-0004	River	Jennings	INW0771_01	NONE	NONE	PH, MERCURY (FT)	YES	interest in this watershed and the HUC10 upstream.	Y (mussels)	N		HIGH
051202080202	WEL030-0004	Guthri e Creek	Lawrence	INW0822 01	NONE	NONE	NONE	NO	Lawrence Co. is partnering with Monroe Co. on the Salt Creek project. I haven't heard back from them on whether they have interest in Guthrie Creek.	NO	N		HIGH
051202081502	WEL170-0014	East Fork White River	Dubois	INW08F2 01	NONE	NONE	PCBS	NO	Pike Co expressed interest	Y (mussels)	Y - Dogwood Lk	Mesotrophic	HIGH
050902030506	OML060-0019	Laughery Creek		INV0356_01	NONE	NONE	NONE	YES	There is no active watershed group in Laughery Creek, but Historic Hoosier Hills RC&D and the SWCD expressed interest in working in this watershed. It sounds like there may stakeholder interest in this watershed as well.	NO	Y - Versailles	Hypereutrophic	MEDIUM
051201011601	WUW160-0007	Little Pipe Creek	Miami	INB01G1_01	NONE	NONE	NONE	NO	TNC priority area	? - maybe m	N		MEDIUM
051201030606	WMI060-0008 WBU190-0002	Mississinewa River Maria Creek	Miami	INB0366_01		NONE	E COLI, PCBS	NO NO	NO CONTRACTOR OF THE PROPERTY	NO NO	Y - Mississinewa Reservoir		MEDIUM MEDIUM
051201111801	CONTRACTOR OF STREET	AND THE PERSON NAMED OF TH	Knox	INB11J1_01		NONE	Contract of the Contract of th		One of counties interested WRA		N .		MEDIUM
051202011206	WWU130-0039	Pleasant Run Creek	Marion	INW01C6_02	-	NONE	PLOUD NO.	NO	WRA	NO NO	N		AND DESCRIPTION OF THE PARTY OF
051202011206 051401040205	WWU130-0048 OBS050-0001	Pleasant Run Creek Buck Creek	Johnson Harrison	INW01C6_02		NONE		NO NO	WKA There is no active group in this watershed. The SWCD expressed interest in working in this watershed, just not in the immediate future.	NAME OF TAXABLE PARTY.	N		MEDIUM
051201060902	WTI080-0004	Mud Creek	Pulaski	INB0692_01	NONE	NONE	NONE	NO	To my knowledge, there are no active watershed groups in this area. Pulaski Co SWCD has attended a few meetings, but hasn't expressed any interest in starting a watershed group yet.	Y (mussels)	N		LOW
1									To my knowledge, there are no active watershed groups in this		Y - Shafer	Eutrophic	
051201061207	WTI120-0005	Honey Creek	White	INB06C7_01	NONE	NONE	MERCURY	NO		Y (mussels)	Y - Freeman	No data available	LOW
051201081606	WL\/200-0002	Tributary of Norton Creek	Vermillion	INB08G6_T1006	NONE	NONE	DO, E COLI	NO	To my knowledge, there are no active watershed groups in this area. Vermillion Co SW CD has historically focused in the Vermillion watershed (HUC 051 20109) and is now interested in the Busseron watershed.	NO	N		LOW
051201111902	WBU200-0019	Tributary of Snapp Creek	Knox	INB11K2_T1001	NONE	NONE	DO, E COLI	NO	Knox Co?	NO	N		LOW
051402010102	OLP040-0006	Tributary of Neglie Creek	Perry	INE0112_T1007	NONE	NONE	DO	NO	Maybe Spencer Co	NO	N		LOW

APPENDIX G:

IDEM'S 305(B)/303(D) MONITORING, ASSESSMENT, REPORTING AND LISTING SCHEDULE

Sequence in IDEM's Rotating Basin Monitoring Strategy ^a	Basin(s)	Basin Monitored	Results for the Basin Assessed	Draft 303(d) List Revised Based on Assessment Results and Published for Public Comment Period ^b	Assessment Results Published in Indiana's Integrated Report	Draft 303(d) List Submitted to U.S. EPA for Approval
1	White River, West Fork Basin and Patoka River Basin	2006	2007	2009	2010	2010
2	White River, East Fork Basin and Whitewater River Basin	2007	2008	2009	2010	2010
3	Upper Wabash River Basin	2008	2009	2012	2012	2012
4	Lower Wabash River Basin and Kankakee River Basin	2009	2010	2012	2012	2012
5	Great Lakes Basin and Ohio River Basin	2010	2013	2013	2014	2014
1	White River, West Fork Basin	2011	2013	2013	2014	2014
2	Patoka River Basin	2012	2014	2015	2016	2016
3	White River, East Fork Basin	2013	2014	2013	2010	2010
4	Great Miami River Basin	2014	2015	2047	2048	2048
5	Upper Wabash River Basin	2015	2016	2017	2018	2018

Sequence in IDEM's Rotating Basin Monitoring Strategy ^a	Basin(s)	Basin Monitored	Results for the Basin Assessed	Draft 303(d) List Revised Based on Assessment Results and Published for Public Comment Period ^b	Assessment Results Published in Indiana's Integrated Report	Draft 303(d) List Submitted to U.S. EPA for Approval
6	Lower Wabash River Basin	2016	2017	2019	2020	2020
7	Upper Illinois River Basin	2017	2018	2019	2020	2020
8	Great Lakes Basin	2018	2019	2024	2022	2022
9	Ohio River Tributaries	2019	2020	2021	2022	2022

^aIn accordance with IDEM's rotating basin monitoring strategy, probabilistic monitoring is conducted in one major river basin each year so that comprehensive monitoring and assessments can be completed for the entire state ^bAll impairments identified through IDEM's rotating basin assessments are placed on Indiana's draft 303(d) List of Impaired Waters are made available for 90-day public comment period prior to submission of the 303(d) list to U.S. EPA. Because basin assessments made during a listing year occur after the draft 303(d) list is published for public comment, any impairments identified are held for the next listing cycle in order to ensure the public an opportunity for review and comment. Therefore, assessments made during a listing year are reported in the Integrated Report and placed on the draft 303(d) List of Impaired Waters during the next scheduled reporting cycle.

APPENDIX H:

COMPREHENSIVE AQUATIC LIFE USE AND RECREATIONAL USE ASSESSMENTS

Comprehensive aquatic life use and recreational use assessments are made with data collected through IDEM's Probabilistic Monitoring Program.

This report provides IDEM's comprehensive basin aquatic life use assessments, which are based on site-specific assessments using chemical results in combination with fish and macroinvertebrate community data (Table 1). Comprehensive aquatic assessments for each basin were calculated from site-specific assessment results in the following manner:

- Percent attaining = biological assessment results indicating full support (IBI>35 and/or mHab>35) and no corresponding chemical parameter violations;
- Percent not attaining = biological assessment results indicating non-support (i.e. impairment) (IBI<35 and/or mHab<35) and/or corresponding chemical parameter violations.

IDEM uses independent applicability in its comprehensive basin aquatic life use assessments. Therefore, either biological or chemical results indicating impairment were treated as non-supporting in determining attainment for the basin.

Updated comprehensive basin recreational use assessment results are also provided (Table 2) and were calculated using site-specific assessments results in a similar manner.

- Percent attaining = E. *coli* assessment results indicating full support (geometric mean <125 colony forming units per 100 milliliters);
- Percent not attaining = E. *coli* assessment results indicating non-support (i.e. impairment) (geometric mean >125 colony forming units per 100 milliliters);

Percent attainment and percent non-attainment values are calculated by IDEM staff using commands provided by U.S. EPA National Health and Environmental Effects Research Laboratory, Corvallis, Oregon (www.epa.gov/nheerl/arm/analysispages/techinfoanalysis.htm) as well as the R Development Core Team (2005). R: A language and environment for statistical computing. R Foundation for Statistical Computing, Vienna, Austria. ISBN 3-900051-07-0, URL http://www.R-project.org.

Table H-1: Comprehensive basin aquatic life use assessments showing attainment results calculated using the probabilistic monitoring design.

BASIN	TARGET POPULATION	BASIN SIZE (MILES) (Updated)	BASIN SIZE (MILES) (Original)	YEAR SAMPLED	YEAR ASSESSED	DATA	n	% ATTAINING	% NOT ATTAINING	CONFIDENCE LEVEL (%)	CONFIDENCE INTERVAL (%)
GREAT LAKES	04040001; 04050001; 04100003; 04100004;	3560	NA	2010	2013	Biological	37	18%	82%	95%	11%
LAKES	04100004, 04100005; 04100007					Chemical					
GREAT MIAMI	05080001; 05080002;	1448	NA	2007	2009	Biological	38	70%	30%	95%	14%
RIVER BASIN	05080002,	1440	IVA	2007	2009	Chemical	36	70%	30 %	93 /6	1470
UPPER	05120101	0455	NIA	0000	0040	Biological	00	000/	740/	059/	400/
WABASH RIVER BASIN	through 05120107	6155	NA	2008	2010	Chemical	36	29%	71%	95%	13%
LOWER	05120108	4700		0000	0044	Biological	00	500/	440/	050/	470/
WABASH RIVER BASIN	through 05120113	4738	NA	2009	2011	Chemical	38	59%	41%	95%	17%
WHITE RIVER,	05120201	0775		0044	0040	Biological	00	740/	000/	2524	450/
WEST FORK BASIN	through 05120203	3775	NA	2011	2013	Chemical	38	71%	29%	95%	15%

BASIN	TARGET POPULATION	BASIN SIZE (MILES) (Updated)	BASIN SIZE (MILES) (Original)	YEAR SAMPLED	YEAR ASSESSED	DATA	n	% ATTAINING	% NOT ATTAINING	CONFIDENCE LEVEL (%)	CONFIDENCE INTERVAL (%)
WHITE RIVER, EAST FORK	05120204 through	4325	NA	2013	2014	Biological	32			95%	
BASIN	05120208					Chemical					
РАТОКА	0540000	744		2042	0044	Biological	0.7			050/	
RIVER BASIN	05120209	714	NA	2012	2014	Chemical	37			95%	
UPPER	07120001;	0504		0000	0044	Biological	00	4007	500/	0594	040/
LLINOIS RIVER ASIN	07120002; 07120003	3584	NA	2009	2011	Chemical	38	42%	58%	95%	21%
OHIO RIVER	05090203; 05140101;	0707	NIA	0005	0007	Biological	07	0.407	700/	059/	440/
TRIBUTARIES	05140104; 05140201; 05140202	3707	NA	2005	2007	Chemical	37	24%	76%	95%	11%

Table H-2: Comprehensive basin recreational use assessments showing attainment results calculated using the probabilistic monitoring design.

BASIN	TARGET POPULATION	BASIN SIZE (MILES) (Updated)	YEAR MONITORED	YEAR ASSESSED	DATA	n	% ATTAINING	% NOT ATTAINING	CONFIDENCE LEVEL (%)	CONFIDENCE INTERVAL (%)
OHIO RIVER TRIBUTARIES	05090203; 05140101; 05140104; 05140201; 05140202	3707	2010	2012	Bacteriological	38	15.38%	84.62%	95%	11.47%
UPPER ILLINOIS RIVER BASIN	07120001; 07120002	3584	2009	2011	Bacteriological	38	23.75%	76.25%	95%	13.53%
PATOKA RIVER BASIN	05120209	714	2012	2014	Bacteriological	38	44.99%	55.01%	95%	15.82%
WHITE RIVER, EAST FORK BASIN	05120204 through 05120208	4325	2013	2014	Bacteriological	38	15.00%	85.00%	95%	11.35%
WHITE RIVER, WEST FORK BASIN	05120201 through 05120203	3775	2011	2013	Bacteriological	38	12.51%	87.49%	95%	10.52%
LOWER WABASH RIVER BASIN	05120108 through 05120113	4738	2009	2011	Bacteriological	38	8.84%	91.16%	95%	9.03%
UPPER WABASH RIVER BASIN	05120101 through 05120107	6155	2008	2010	Bacteriological	38	12.60%	87.40%	95%	10.55%
GREAT MIAMI RIVER BASIN	05080001; 05080002; 05080003	1448	2014	2015	Bacteriological	38	5.16%	94.84%	95%	7.04%
GREAT LAKES BASIN	04040001; 04050001; 04100003; 04100004; 04100005; 04100007	3560	2010	2012	Bacteriological	38	22.50%	77.50%	95%	13.28%

Note: Blank values indicat	te information missing fro	m the ADB.																					$\overline{}$
								///		//		//	//	//	///	15/	/./	//		//	//	//	////
									//		//	//	//	//			/ /sit/		//	//	///	/3//	
								////	3/	/ /	&/ /	/ /	//	///	/ mm		MERCURALINA MERCURALINA MERCURALINA	&/ /	(/ je)	/5/	//	5 ⁸⁷	
BASIN	COUNTY	HYDROLOGIC UNIT CODE	ASSESSMENT UNIT ID	ASSESSMENT UNIT NAME			/&/.	54/104/18	Y /	/33	Y / s	&/ /		//	1,6/3	9/38/	\\ \sqrt{\text{in}}	/\\$\	/WAIL	d) d	*/**		xi/xi/50/
						/ K		St 10th 38	/./	18/	/89/			\$/ /			/ 2 ¹ / 54/	[3]			\. z\. \. \. \.	\\\ 5\\\ 5\\\	Land Col
								2 2 / E/	OMIL VII	en sigh	£ 12		\ CAPS	1 to 1 de			ME GRE	&/		//å	&/ /	~//	\\\\\\\\\\\\\\\\\\\\\\\\\\\\\\\\\\\\\\
					/ 6	3)/ ⁴ 6)	Serior C	SABY MOR V		CK) C	3/35/	8/6	/ <i>&</i> /\$	EGI MEK	May Loth	\$ ⁵ \$5		7 /	//		///	///	
GREAT LAKES	STEUBEN CO	41000030203	INA0323_01	CLEAR LAKE - UNNAMED INLET	3		3																
GREAT LAKES	STEUBEN CO	41000030203	INA0323_01A	CLEAR LAKE - UNNAMED INLET	3																		
GREAT LAKES	STEUBEN CO	41000030203		ROUND LAKE OUTLET	3					_		+	_			+ +		_					
GREAT LAKES GREAT LAKES	STEUBEN CO STEUBEN CO	41000030203 41000030301	INA0323_T1002A INA0331_T1001A	CLEAR LAKE - UNNAMED TRIBUTARY NETTLE CREEK	3					+		+ +	+		+ +	1				+	1		
GREAT LAKES	STEUBEN CO	41000030301	INA0331_T1001A	MILL STREAM DRAIN	3							+ +											_
GREAT LAKES	STEUBEN CO	41000030301	INA0331_T1002B	MILL STREAM DRAIN	_	3																	
GREAT LAKES	STEUBEN CO	41000030301	INA0331_T1002C	MILL STREAM DRAIN	3		3																
GREAT LAKES	STEUBEN CO	41000030301		MILL STREAM DRAIN	3					\perp		\perp		\vdash			\perp			\perp			
GREAT LAKES	STEUBEN CO STEUBEN CO	41000030305 41000030401	INA0335_01A INA0341 01	BEAR CREEK FISH CREEK, WEST BRANCH	3	3 5A				+		5A	-	5A	+ +	+ +				+ +	+	+	
GREAT LAKES GREAT LAKES	STEUBEN CO	41000030401	INA0341_01 INA0341_01A	COVELL DITCH	3 3		3			+		JA	+	JA		+ +				++			
GREAT LAKES	STEUBEN CO	41000030401	INA0341_02	FISH CREEK, WEST BRANCH		5A						5A		5A		1 1							
GREAT LAKES	STEUBEN CO	41000030401	INA0341_02A	FISH CREEK, WEST BRANCH	3		3																
GREAT LAKES	STEUBEN CO	41000030401	INA0341_03	FISH CREEK, WEST BRANCH	3		3																
GREAT LAKES	STEUBEN CO	41000030401	INA0341_T1001	FISH CREEK, WEST BRANCH - UNNAMED TRIBUTARY			3					5A		$\vdash \vdash$	+	+	+	_		+	+		
GREAT LAKES	STEUBEN CO STEUBEN CO	41000030401 41000030401	INA0341_T1002 INA0341_T1003	HANSELMAN BRANCH	2		3			+		5A 5A	_	 	+	+		\dashv		+	++		_
GREAT LAKES GREAT LAKES	STEUBEN CO	41000030401	INA0341_T1003	FISH CREEK - UNNAMED TRIBUTARY FISH CREEK - UNNAMED TRIBUTARY		5A						5A 5A	_	 	++-	++	++	+		++	++	++	
GREAT LAKES	RIPLEY CO	41000030401	INA0341_T1003A	FISH CREEK, WEST BRANCH - UNNAMED TRIBUTARY	2		3					5A	_		+ +	+ +	+			+ +	++		1
GREAT LAKES	STEUBEN CO	41000030401	INA0341_T1005	KUNKLE DITCH	3		3																
GREAT LAKES	STEUBEN CO	41000030402	INA0342_01	FISH CREEK		5A						5A											
GREAT LAKES	STEUBEN CO	41000030402		FISH CREEK	3					\perp		\perp	_		+		\perp			\perp			
GREAT LAKES GREAT LAKES	STEUBEN CO STEUBEN CO	41000030402 41000030402	INA0342_T1002 INA0342_T1003	FISH CREEK - UNNAMED TRIBUTARY FISH CREEK - UNNAMED TRIBUTARY	3	3 5A				+		5A	-		+ +	+ +				+ +	+	+	
GREAT LAKES	STEUBEN CO	41000030402	INA0342_T1003	FISH CREEK - UNNAMED TRIBUTARY	2	-				+		5A	+			+ +				++			
GREAT LAKES	STEUBEN CO	41000030402	INA0343 01	BLACK CREEK	2							34			1 1	1							
GREAT LAKES	STEUBEN CO	41000030403	INA0343_02	BLACK CREEK	3	3	3																
GREAT LAKES	STEUBEN CO	41000030403	INA0343_T1001	BLACK CREEK - UNNAMED TRIBUTARY	2																		
GREAT LAKES	STEUBEN CO	41000030403	INA0343_T1002	METZ DITCH	3					_		+			+	+				+			
GREAT LAKES GREAT LAKES	STEUBEN CO STEUBEN CO	41000030403 41000030403	INA0343_T1003 INA0343_T1004	BLACK CREEK - UNNAMED TRIBUTARIES HAUGHEY DITCH	3	3				+		+	_	-	+	+		-		+	++++		
GREAT LAKES	STEUBEN CO	41000030403	INA0343_T1004	HAMILTON LAKE - UNNAMED INLET	3					+	_	+ +	_			+ +				+++			-
GREAT LAKES	STEUBEN CO	41000030403	INA0343_T1006A	HAMILTON LAKE - UNNAMED INLET	3																		
GREAT LAKES	STEUBEN CO	41000030403	INA0343_T1006B	HAMILTON LAKE - UNNAMED INLET	3	3	3																
GREAT LAKES	STEUBEN CO	41000030404	INA0343_T1007A	HAMILTON LAKE -UNNAMED INLET	3		3			\perp		\perp		\vdash			\perp			\perp			
GREAT LAKES	STEUBEN CO	41000030404	INA0344_01	HIRAM SWEET DITCH	2		3			+		+ +	-		+					+			
GREAT LAKES GREAT LAKES	STEUBEN CO DE KALB CO	41000030404 41000030404	INA0344_02 INA0344_03	HIRAM SWEET DITCH HERMAN SWEET DITCH	3		3			+		5A	_		+ +	1				+	1		
GREAT LAKES	STEUBEN CO	41000030404		HIRAM SWEET DITCH		3				+		3/1				1 1							
GREAT LAKES	STEUBEN CO	41000030404	INA0344_T1001B	HIRAM SWEET DITCH		3																	
GREAT LAKES	DE KALB CO	41000030404	INA0344_T1002	MYERS DITCH		3																	
GREAT LAKES	DE KALB CO	41000030404	INA0344_T1002A	MYERS DITCH		3				_													
GREAT LAKES GREAT LAKES	DE KALB CO DE KALB CO	41000030404 41000030404	INA0344_T1003 INA0344_T1008	HIRAM SWEET DITCH - UNNAMED TRIBUTARY HIRAM SWEET DITCH - UNNAMED TRIBUTARY		2				+		+ +	-		+					+			
GREAT LAKES	STEUBEN CO	41000030404	INA0344_11008 INA0344_T1009	BAKERS DITCH		3				+		+ +	+			+ +				++			
GREAT LAKES	STEUBEN CO	41000030405	INA0345_01	FISH CREEK		5A						5A	\dashv	5A	+ +	+ +				+ +	+ +		
GREAT LAKES	STEUBEN CO	41000030405	INA0345_T1001	FISH CREEK - UNNAMED TRIBUTARY		5A						5A											
GREAT LAKES	STEUBEN CO	41000030405	INA0345_T1002	FISH CREEK - UNNAMED TRIBUTARY		5A						5A		$\perp \perp$	\perp	$+ \mathbb{T}$	\bot			$+ \top$	\bot		
GREAT LAKES	STEUBEN CO	41000030405	INA0345_T1003	FISH CREEK - UNNAMED TRIBUTARY	_	5A			\vdash	_		5A	-	\vdash	+	++	++	-		+	+	+	_
GREAT LAKES GREAT LAKES	STEUBEN CO STEUBEN CO	41000030405 41000030405	INA0345_T1006 INA0345_T1008	FISH CREEK - UNNAMED TRIBUTARY FISH CREEK - UNNAMED TRIBUTARY		5A 5A			\vdash		-	5A 5A	-	 	+ + -	+ +	+	\dashv		+ +	+	++	-
GREAT LAKES	DE KALB CO	41000030405	INA0345_11008	FISH CREEK		5A						5A	+	 	+ +	+ +				+ +	++		
GREAT LAKES	DE KALB CO	41000030406	INA0346_02	FISH CREEK		5A						5A				<u> </u>							
GREAT LAKES	DE KALB CO	41000030406	INA0346_T1001	FISH CREEK - UNNAMED TRIBUTARY		5A						5A											
GREAT LAKES	DE KALB CO	41000030406	INA0346_T1002	FISH CREEK - UNNAMED TRIBUTARY	_	5A				\perp		5A	_	\vdash	+	+		-		+	\perp		
GREAT LAKES GREAT LAKES	DE KALB CO DE KALB CO	41000030406 41000030406	INA0346_T1003 INA0346_T1004	FISH CREEK - UNNAMED TRIBUTARY FISH CREEK - UNNAMED TRIBUTARY		3 5A			\vdash			5A	-	\vdash	+	++	+			+	+	+	_
GREAT LAKES	DE KALB CO	41000030406	INA0346_11004 INA0346_T1007	FISH CREEK - UNNAMED TRIBUTARY		5A					_	5A	+	 	+ +	+ +	++			+ +	++	++	
GREAT LAKES	DE KALB CO	41000030406	INA0346_T1008	CORNELL DITCH	3		3						\dashv		+ +	+ +				+ +	+ +		
GREAT LAKES	DE KALB CO	41000030502	INA0352_03	BIG RUN		5A						5A											
GREAT LAKES	DE KALB CO	41000030502	INA0352_04	BIG RUN		5A						5A		5A	\perp	$\perp \perp $	\perp	\Box		$\perp \perp \perp$			
GREAT LAKES	DE KALB CO	41000030502 41000030502	INA0352_05	BIG RUN	_	3			\vdash	_		+	-	5A	+	+	+	-		+	+	+	
GREAT LAKES GREAT LAKES	DE KALB CO DE KALB CO	41000030502 41000030502	INA0352_T1002A INA0352_T1005	SMITH DITCH HAVERSTOCK DITCH		3			\vdash		-	+	-	 	+ + -	+ +	+	\dashv		+ +	+	++	-
SILAT LAKES	DE RALD CO	-1000030302	MU0337 11003	PRIVENSTOCK DITCH	3	3	,												\Box				

BASIN	COUNTY	HYDROLOGIC UNIT CODE	ASSESSMENT UNIT ID		/,	durite ut	state of the control	PUBLIC PL	A SIGN	A COUNTY TO SOLUTION OF THE COUNTY OF THE CO	Solito Contraction	SOU SE	20160 (4)	et dans	S. J.	Consultation of the second		ALTER LES	26 46 46	Tildie 2pt	* * * * * * * * * * *		THE GESCHEO
GREAT LAKES GREAT LAKES	DE KALB CO DE KALB CO	41000030502 41000030502	INA0352_T1006 INA0352_T1007	TEUTSCH DITCH TEUTSCH DITCH	3	3	3		\vdash		-	-		+ +				+ +	+				
GREAT LAKES	DE KALB CO	41000030804	INA0352_T1007 INA0352_T1008	PRAUL DITCH	3	3	3		H	++	+	+ +		+ +		+		+ +	+		 		
GREAT LAKES	DE KALB CO	41000030804	INA0352_T1009	AYFORD DITCH	_	3	3							1 1									
GREAT LAKES	DE KALB CO	41000030804	INA0352_T1009A	AYFORD DITCH	3	3	3																
GREAT LAKES	DE KALB CO	41000030504	INA0354_01	METCALF DITCH		3	3								5A								
GREAT LAKES	DE KALB CO	41000030504	INA0354_02	METCALF DITCH	2	3	3		\vdash	+				+		+		 	\rightarrow				
GREAT LAKES GREAT LAKES	DE KALB CO DE KALB CO	41000030504 41000030504	INA0354_03 INA0354_T1001	BUCK CREEK HARWOOD DITCH	3 5A	3	3		\vdash	+	-	+	_	+	5A	+	++-	+	+		 	+++	
GREAT LAKES	DE KALB CO	41000030504	INA0354_T1001	MASON DITCH	3	3	3		H	+		1 1			JA .			1 1					
GREAT LAKES	DE KALB CO	41000030504	INA0354_T1003	BUCK CREEK - UNNAMED TRIBUTARY	3	3	3																
GREAT LAKES	DE KALB CO	41000030504	INA0354_T1004	SMITH DITCH	3	3	3																
GREAT LAKES	DE KALB CO	41000030504	INA0355_01	ST. JOSEPH RIVER		_	5B		\vdash	+				+		+	5B	 	\rightarrow				
GREAT LAKES GREAT LAKES	DE KALB CO DE KALB CO	41000030505 41000030505	INA0355_T1001A INA0355_T1002	GRUBE DITCH CHRISTOFFEL DITCH	3	3	3		\vdash	+	-	+	_	+		+	++-	+	+		 	+++	
GREAT LAKES	DE KALB CO	41000030505	INA0355_11002	ST. JOSEPH RIVER		_	5B		\vdash	++	-	+ +		+		+	5B	+ +			 		
GREAT LAKES	DE KALB CO	41000030506	INA0356_04	SOL SHANK DITCH	3	_											1 1 32	1 1		<u> </u>			
GREAT LAKES	DE KALB CO	41000030506	INA0356_T1007	MELISSA DITCH	3	3	3																
GREAT LAKES	DE KALB CO	41000030506	INA0356_T1008	SOL SHANK DITCH - UNNAMED TRIBUTARY		3			\sqcup														
GREAT LAKES	DE KALB CO	41000030506	INA0356_T1009	WINGARD DITCH		3			\vdash	+	_	+		+		+		+	+				
GREAT LAKES GREAT LAKES	DE KALB CO DE KALB CO	41000030506 41000030506	INA0356_T1010 INA0356_T1011	WINGARD DITCH SOL SHANK DITCH AND TRIBS	3		3		\vdash	-+		+ +		+		+	++-	+ +	+		 		
GREAT LAKES	DE KALB CO	41000030506	INA0356_T1012	VARNER DITCH	3		3							1 1									
GREAT LAKES	DE KALB CO	41000030506	INA0356_T1013	SOL SHANK DITCH - UNNAMED TRIBUTARY	3	3	3																
GREAT LAKES	DE KALB CO	41000030506	INA0356_T1014	WEICHT DITCH	_	1 -	3		\sqcup														
GREAT LAKES	DE KALB CO	41000030506	INA0356_T1015	SOL SHANK DITCH AND TRIBS	3	_	3		\vdash	+	_	+		+		+		+	+				
GREAT LAKES GREAT LAKES	DE KALB CO DE KALB CO	41000030506 41000030506	INA0356_T1016 INA0356_T1017	SOL SHANK DITCH AND TRIBS SOL SHANK DITCH - UNNAMED TRIBUTARY	3	3	3		\vdash	+	-	+ +		+ +			++-	+ +	+	-	 		
GREAT LAKES	DE KALB CO	41000030500	INA0361_01	MCCULOUGH DITCH	3	_	3				+	1 1	5A			+	+ +	1 1	++		1 1 1		
GREAT LAKES	DE KALB CO	41000030601	INA0361_01A	MCCULLOUGH DITCH - UPSTREAM INDIAN LAKE	3	5A	3						5A										
GREAT LAKES	DE KALB CO	41000030505	INA0361_02	LEINS DITCH	2		3						5A										
GREAT LAKES	DE KALB CO	41000030505	INA0361_03	CEDAR CREEK	2	5A	3		\vdash	+	_	+	5A 5A	+		+		+ +	+				
GREAT LAKES GREAT LAKES	DE KALB CO DE KALB CO	41000030505 41000030601	INA0361_04 INA0361_T1001	CEDAR CREEK MCCULLOUGH DITCH - UNNAMED TRIBUTARY	3	5A 5A	3		H	++	+	+ +	5A	+ +		+		+ +	+		 		
GREAT LAKES	DE KALB CO	41000030602	INA0361_T1002	MCCULLOUGH DITCH - UNNAMED TRIBUTARY	2	5A	3						5A					1 1					
GREAT LAKES	DE KALB CO	41000030601	INA0361_T1004A	CEDAR LAKE - UNNAMED INLET	3	3	3																
GREAT LAKES	DE KALB CO	41000030601	INA0361_T1005	CEDAR CREEK - UNNAMED TRIBUTARY	_	3	3			\rightarrow		\perp						\perp	\rightarrow				
GREAT LAKES GREAT LAKES	DE KALB CO DE KALB CO	41000030602 41000030602	INA0362_01 INA0362_02	DIBBLING DITCH CEDAR CREEK	2	3 5A	3		\vdash	++		-	5A			+ -		+ +	+				
GREAT LAKES GREAT LAKES	DE KALB CO	41000030602	INA0362_02 INA0362_03	CEDAR CREEK	2	_	3		H	++	+	+ +	5A	+ +		+		+ +	+		 		
GREAT LAKES	DE KALB CO	41000030602	INA0362_04	CEDAR CREEK	2	5A	3						5A					1 1					
GREAT LAKES	DE KALB CO	41000030602	INA0362_T1001	MATSON DITCH	3	3	3																
GREAT LAKES	DE KALB CO	41000030602	INA0362_T1002	HOFFEIDER DITCH	_	3					_			\perp				 					
GREAT LAKES GREAT LAKES	DE KALB CO DE KALB CO	41000030602 41000030602	INA0362_T1003 INA0362_T1004	DIBBLING DITCH - UNNAMED TRIBUTARY SWARTZ DITCH		3 5A			\vdash	+	+	+	5A	+	++	+	+	+	+	+	+ + + +	+	
GREAT LAKES	DE KALB CO	41000030603	INA0363_01	MATSON DITCH		3				++	+	+	371	+ +	- -	+		+	++	_	 	++	
GREAT LAKES	DE KALB CO	41000030603	INA0363_03	CEDAR CREEK	2	5A	3				工		5A										
GREAT LAKES	DE KALB CO	41000030603	INA0363_T1001			5A			Щ	\Box			5A		5A	$\perp \Box$		$\perp T$					
GREAT LAKES	DE KALB CO	41000030604	INA0364_01	CEDAR CREEK		5A			\vdash	+	-		5A 5A	+	5A	+	5B 5B		++		 	\dashv	
GREAT LAKES GREAT LAKES	DE KALB CO DE KALB CO	41000030604 41000030604	INA0364_02 INA0364_03		_	5A 5A			\vdash		_		5A 5A	+	- - 	+	5B 5B		+		+ + +	+	
GREAT LAKES	DE KALB CO	41000030604	INA0364_04		_	5A				++	+		5A	+	- 	+	5B		++		 	++	
GREAT LAKES	DE KALB CO	41000030604	INA0364_05		_	5A					丄		5A				5B						
GREAT LAKES	DE KALB CO	41000030604	INA0364_06		_	5A			Щ	\bot			5A	$oxed{\Box}$		$\perp \Box$	5B	$oxed{\Box}$	\bot			\Box	
GREAT LAKES	DE KALB CO	41000030604	INA0364_T1001	SMITH DITCH		5A				+	_	+	5A 5A	+	5A	+		++	++	_	 	+	
GREAT LAKES GREAT LAKES	DE KALB CO DE KALB CO	41000030604 41000030604	INA0364_T1002 INA0364_T1003	SMITH DITCH SMITH DITCH - UNNAMED TRIBUTARY	_	5A 3			\vdash		_	+	ЭА	+	- - 	+	- 	+	+		+ + +	+	
GREAT LAKES	DE KALB CO	41000030604	INA0364_T1003	METCALF DITCH	_	3			\vdash	++	_	+	-	+ +	- 	+	- -	+	++	_	 	++	
GREAT LAKES	DE KALB CO	41000030604	INA0364_T1005	METCALF DITCH	3	3	3				丄												
GREAT LAKES	DE KALB CO	41000030604	INA0364_T1006	CEDAR CREEK - UNNAMED TRIBUTARY	_	3						\Box											
GREAT LAKES	ADAMS CO	41000040402	INA0442_T1004	HABEGGER DITCH		4A			$\vdash \vdash$	+		+	4A		4A	4A	-+-	+	\rightarrow		+		
GREAT LAKES GREAT LAKES	ADAMS CO DE KALB CO	41000040405 41000030701	INA0445_01 INA0371 03	BLUE CREEK DIEHL DITCH	_	4A 3			\vdash	+	_	+	4A	+	4A	4A	-+-	++	++		+ + + +		
GREAT LAKES GREAT LAKES	DE KALB CO	41000030701	INA0371_03 INA0371 T1001	DIEHL DITCH - UNNAMED TRIBUTARY		3				++	+	+		+		+	-+-	+	+		+ + +		
GREAT LAKES	ALLEN CO	41000040504	INA0454_T1006	ST. MARYS RIVER - UNNAMED TRIBUTARY	_	4A				++		1 1	4A	1 1	4A	\dagger			++		 		
UPPER WABASH	JAY CO	51201010401	INB0141_01	LIMBERLOST CREEK	4A	3	3								4A								

BASIN	COUNTY	HYDROLOGIC UNIT CODE	ASSESSMENT UNIT ID		/,	our sec	St S	Supprior	Zagari Zagari	de de de la constante de la co	sidir si	30 (8) (8) (8) (8) (8) (8) (8) (8) (8) (8)	er com	A STEP SEE	County Str. County Str. County		Judicie /	Zes de la serie de	Clair 2 AN	ing the state of t	St. Links and Secretary Children and Childre
GREAT LAKES GREAT LAKES	DE KALB CO DE KALB CO	41000030702 41000030701	INA0372_01 INA0372_02	PECKHART DITCH DIEHL DITCH	3	5A 5A	3	\vdash		\vdash		5A 5A	+ -		+		+ +				
GREAT LAKES	DE KALB CO	41000030701	INA0372_02 INA0372_T1001	PECKHART DITCH	3	2	3					JA	+			+ + +					
GREAT LAKES	DE KALB CO	41000030702	INA0372_T1002	OBER DITCH	3	5A	3					5A									
GREAT LAKES	DE KALB CO	41000030702	INA0372_T1002A	OBER DITCH	3	5A	3					5A									
GREAT LAKES	DE KALB CO	41000030702	INA0372_T1003		3	5A	3					5A									
GREAT LAKES	DE KALB CO	41000030702	INA0373_01 INA0373_02	LITTLE CEDAR CREEK	3	3	3	\vdash		\vdash			+	\rightarrow			+ +		_		
GREAT LAKES GREAT LAKES	DE KALB CO NOBLE CO	41000030703 41000030703	INA0373_02 INA0373 T1001	LITTLE CEDAR CREEK SYCAMORE CREEK	3	3	3						+	++			+ +				
GREAT LAKES	NOBLE CO	41000030703	INA0373_T1001	SYCAMORE CREEK	3	3	3														
GREAT LAKES	NOBLE CO	41000030703	INA0373_T1003	SYCAMORE CREEK - UNNAMED TRIBUTARY	3	3	3														
GREAT LAKES	NOBLE CO	41000030703	INA0373_T1004	SYCAMORE CREEK	3	3	3														
GREAT LAKES	NOBLE CO	41000030703	INA0373_T1005	YARDE DITCH	3	3	3	\vdash	-	\vdash	_	F.A.	+	\rightarrow	_		+				
GREAT LAKES GREAT LAKES	NOBLE CO	41000030704 41000030704	INA0374_03 INA0374_04	BLACK CREEK BLACK CREEK	3	5A 5A	3			\vdash		5A 5A	+		-	+ + +	+ +				
GREAT LAKES	DE KALB CO	41000030704	INA0374_04 INA0374 05	BLACK CREEK	5A		3	1		\vdash		5A 5A	+	5A	+	+ + +	+ +	++			
GREAT LAKES	NOBLE CO	41000030704	INA0374_T1008	BILGER DITCH	3	5A	3					5A									
GREAT LAKES	NOBLE CO	41000030704	INA0374_T1009	WAHN DITCH	3	5A						5A									
GREAT LAKES	NOBLE CO	41000030704	INA0374_T1010	BLACK CREEK - UNNAMED TRIBUTARY	3	5A				\vdash		5A	_								
GREAT LAKES GREAT LAKES	DE KALB CO DE KALB CO	41000030705 41000030705	INA0375_01 INA0375_02	LITTLE CEDAR CREEK LITTLE CEDAR CREEK	2	5A 5A				\vdash	_	5A 5A	+	++		+ + +	+++				
GREAT LAKES	DE KALB CO	41000030705	INA0375_02 INA0375_03	LITTLE CEDAR CREEK	2		3				_	5A	+	++	-	+ + +	+ +		-		
GREAT LAKES	DE KALB CO	41000030705	INA0375_04	LITTLE CEDAR CREEK	2	5A	3					5A									
GREAT LAKES	DE KALB CO	41000030705	INA0375_05	LITTLE CEDAR CREEK	5A	5A	3					5A		5A							
GREAT LAKES	ALLEN CO	41000030705	INA0375_06	LITTLE CEDAR CREEK	_		3			\vdash		5A	_	5A							
GREAT LAKES GREAT LAKES	NOBLE CO	41000030705 41000030705	INA0375_T1001 INA0375_T1004	LITTLE CEDAR CREEK - UNNAMED TRIBUTARY HINKLEY DITCH	3	3	3			\vdash	_		+	++		+ + +	+++				
GREAT LAKES	NOBLE CO	41000030705	INA0375_T1004 INA0375_T1005	LITTLE CEDAR CREEK - UNNAMED TRIBUTARY	_		3				_		+	++	-	+ + +	+ +		-		
GREAT LAKES	DE KALB CO	41000030705	INA0375_T1007	LITTLE CEDAR CREEK - UNNAMED TRIBUTARY	_		3							5A							
GREAT LAKES	DE KALB CO	41000030705	INA0375_T1008	LITTLE CEDAR CREEK - UNNAMED TRIBUTARY	3	3	3														
GREAT LAKES	NOBLE CO	41000030706	INA0376_01	WILLOW CREEK	_	3	3	\vdash	-	\vdash	_	F.A.	+	\rightarrow	_		+				
GREAT LAKES GREAT LAKES	ALLEN CO ALLEN CO	41000030706 41000030706	INA0376_02 INA0376_03	WILLOW CREEK WILLOW CREEK	2	5A 5A	3			\vdash		5A 5A	+ +	+	+	+ + + -	+ +				
GREAT LAKES	ALLEN CO	41000030706	INA0376_03	WILLOW CREEK	3	3	3					3A				1 1 1					
GREAT LAKES	ALLEN CO	41000030706	INA0376_05	WILLOW CREEK	3	3	3														
GREAT LAKES	ALLEN CO	41000030706	INA0376_T1001	YANT DITCH	3	3	3														
GREAT LAKES GREAT LAKES	ALLEN CO ALLEN CO	41000030706 41000030706	INA0376_T1002 INA0376_T1003	WAPPES DITCH	3	3	3			\vdash			+			+ + +	+ +				
GREAT LAKES	ALLEN CO	41000030706	INA0376_T1003	KRUMLAUF BRANCH	2	5A	3				_	5A	+	++	-	+ + +	+ +		-		
GREAT LAKES	ALLEN CO	41000030706	INA0376_T1005	WILLOW CREEK DITCH	3		3														
GREAT LAKES	ALLEN CO	41000030706		WILLOW CREEK DITCH		3															
GREAT LAKES	ALLEN CO	41000030706		WILLOW CREEK BRANCH		3				\vdash			_								
GREAT LAKES GREAT LAKES	ALLEN CO ALLEN CO	41000030706 41000030706		KELL DITCH WILLOW CREEK-UNNAMED TRIBUTARY	_	3				\vdash	_		+	++	-	+ + +	+		-		
GREAT LAKES	DE KALB CO	41000030707		CEDAR CREEK	_	5A						5A				+ + + + + + + + + + + + + + + + + + + +					
GREAT LAKES	DE KALB CO	41000030707	INA0377_02	CEDAR CREEK	3	5A	2					5A			土				\perp		
GREAT LAKES	DE KALB CO	41000030707	INA0377_03	CEDAR CREEK	_	5A		$oxed{\Box}$	\Box	$oxed{\Box}$	\bot	5A	\perp	5A		5B		$+$ \top			
GREAT LAKES	DE KALB CO	41000030707 41000030707	INA0377_04	CEDAR CREEK GARRETT CITY DITCH	_	5A 5A		+	-	\vdash	-	5A 5A	+		+	5B	1	+	-		
GREAT LAKES GREAT LAKES	DE KALB CO DE KALB CO	41000030707		DOSCH DITCH	_	3 3		++	+	\vdash	+	JA	+	5A	+	+ + +	+ +	++	+	 	
GREAT LAKES	DE KALB CO	41000030707	INA0377_T1002	SCHMADEL DITCH	_	3							\dagger			 	+ +	+			
GREAT LAKES	DE KALB CO	41000030707	INA0377_T1004		_	3															
GREAT LAKES	ALLEN CO	41000030707		CEDAR CREEK - UNNAMED TRIBUTARY	_	3															
GREAT LAKES GREAT LAKES	ALLEN CO ALLEN CO	41000030707 41000030707	INA0377_T1006 INA0377_T1007	CEDAR CREEK - UNNAMED TRIBUTARY CEDAR CREEK - UNNAMED TRIBUTARY	_	3		\vdash		\vdash	-		+		+	+++	+	+	-		
GREAT LAKES GREAT LAKES	ALLEN CO	41000030707	INA0377_11007 INA0377_T1008	CEDAR CREEK - UNNAMED TRIBUTARY		3		+ +		\vdash	_		+	++	+	+ + +	+	++	+	 	
GREAT LAKES	DE KALB CO	41000030801	INA0381_05	HURSEY DITCHES, SOUTH BRANCH		3							1 1	_ _		 	1 1	+		 	
GREAT LAKES	DE KALB CO	41000030801	INA0381_06	HURSEY DITCH, NORTH BRANCH	_	3															
GREAT LAKES	DE KALB CO	41000030801	INA0381_07	BEAR CREEK		3		$oxed{\Box}$	\Box	$oxed{\Box}$	\bot		\perp	\bot \bot \top		+ $+$ $+$	$+$ \top	$+$ \top			
GREAT LAKES	DE KALB CO	41000030801	INA0381_T1003	SWANDER DITCH	_	3		\vdash	+	\vdash	-		+	++	+	+ + +	+	++	-		
GREAT LAKES GREAT LAKES	DE KALB CO DE KALB CO	41000030801 41000030801	INA0381_T1004 INA0382 01	HINDMAN DITCH ST. JOSEPH RIVER		3 5A		++	+	\vdash	+	5A	+	++	+	5B	. 	++	+	 	
GREAT LAKES	DE KALB CO	41000030801		DAVIS DITCH	_	3				\vdash		5.1	1 1	++	+	5B		++	+	 	
GREAT LAKES	ALLEN CO	41000030803		ST JOSEPH RIVER	_	5A						5A			土				\perp		
GREAT LAKES	ALLEN CO	41000030803		FISHER DITCH	_	3		$\perp \top$		\Box			\bot			+	$+$ \mp	\bot			
GREAT LAKES	ALLEN CO	41000030803	INA0383_T1002	METCALF DITCH	2	3	3														

BASIN	COUNTY	HYDROLOGIC UNIT CODE	ASSESSMENT UNIT ID	ASSESSMENT UNIT NAME		atility of	to de de la companya	CMATE C	Junit Louis	study 10155		outed out	Street	A RHICK TO A	okili ki	COMMUN COMMUN		Sitil Ling		A SE WALES	16 20 ANS	indicated of the state of the s	St. Company of the control of the co
					P	\$/ &E/	42/ 41/2	40	Prays, Car		0g/ vg/			HUB	Why Mice	10)/ X	\$\f\\\\\\\\\\\\\\\\\\\\\\\\\\\\\\\\\\\	91, 50	/ /	//	/ /	/////	
GREAT LAKES GREAT LAKES	ALLEN CO ALLEN CO	41000030803 41000030803	INA0383_T1003 INA0383_T1004	BOGER DITCH SWARTZ-CARNAHAN DITCH		5A 2 3 3		+	-	_	+	5A	++	_	++	-	++	+++			+		
GREAT LAKES	DE KALB CO	41000030803	INA0383_T1004	SWARTZ-CARNATIAN DITCH		3 3					+ +				1 1			+ +					
GREAT LAKES	DE KALB CO	41000030803	INA0383_T1005A	HILKEY DITCH		3 3																	
GREAT LAKES	DE KALB CO	41000030803	INA0383_T1006	HILKEY DITCH - UNNAMED TRIBUTARY		3 3					\perp												
GREAT LAKES	ALLEN CO	41000030803	INA0383_T1007	SWARTZ-CARNAHAN DITCH	_	3 3					+	_	+		+	_	+						
GREAT LAKES GREAT LAKES	ALLEN CO ALLEN CO	41000030804 41000030804	INA0384_02 INA0384_T1002	ST. JOSEPH RIVER ST. JOSEPH RIVER - UNNAMED TRIBUTARY		3 2			+ +		+ +		+ +		+ +		+ +	+ +					
GREAT LAKES	ALLEN CO	41000030804	INA0384 T1003	WITMER DITCH	_	3 3					1 1					+	1 1						
GREAT LAKES	ALLEN CO	41000030804	INA0384_T1004	WITMER DITCH	3	3 3																	
GREAT LAKES	ALLEN CO	41000030804	INA0384_T1005	WITMER DITCH	_	3 3					\perp												
GREAT LAKES	ALLEN CO	41000030804	INA0384_T1006	HAIFLEY DITCH		3 3		_			+		\perp				 						
GREAT LAKES GREAT LAKES	ALLEN CO ALLEN CO	41000030804 41000030804	INA0384_T1007 INA0384_T1008	WARNER DITCH CEDARVILLE RESERVOIR - UNNMED INLET		3 3		_	-		+	_	+	_	+	-	+	+			+		
GREAT LAKES	ALLEN CO	41000030804	INA0384_T1008	NETTLEHORST DITCH	_	3 3					+ +				1 1								
GREAT LAKES	ALLEN CO	41000030804	INA0384_T1010			3 3					1 1												
GREAT LAKES	ALLEN CO	41000030804	INA0384_T1011		_	3 3																	
GREAT LAKES	ALLEN CO	41000030804	INA0384_T1012			3 3																	
GREAT LAKES	ALLEN CO	41000030805	INA0385_01 INA0385_02	ST. JOSEPH RIVER ST. JOSEPH RIVER		3 2		-	-	_	+	_	+	-	+ +	-	+ +	-			+ +		
GREAT LAKES GREAT LAKES	ALLEN CO ALLEN CO	41000030805 41000030805	INA0385_02 INA0385_03	ST. JOSEPH RIVER		3 2		+	+ +	_	+		+	+	+ +	_	+ +	+++			+		
GREAT LAKES	ALLEN CO	41000030805	INA0385_03	ST. JOSEPH RIVER - UNNAMED TRIBUTARY	_	3 3					1 1					+	1 1						
GREAT LAKES	ALLEN CO	41000030805	INA0385_T1003	ELY RUN	3	3 3																	
GREAT LAKES	ALLEN CO	41000030805	INA0385_T1004	TIERNAN DITCH	_	3 3								5A									
GREAT LAKES	ALLEN CO	41000030805	INA0385_T1005	MARTIN DITCH		3 3		_		_	+		+	_	+	-	1	+			+ +		
GREAT LAKES GREAT LAKES	ALLEN CO ALLEN CO	41000030805 41000030805	INA0385_T1006 INA0385_T1008	ST. JOSEPH RIVER - UNNAMED TRIBUTARY SWIFT DITCH	_	3 3		+	+ +	_	+		+	+	+ +	_	+ +	+++			+		
GREAT LAKES	ALLEN CO	41000030805	INA0385_T1009	ST. JOSEPH RIVER - UNNAMED TRIBUTARY		3 3			1 1		1 1		1 1										
GREAT LAKES	ALLEN CO	41000030806	INA0386_01	ST. JOSEPH RIVER	5A	2 5B	3							5A				5B					
GREAT LAKES	ALLEN CO	41000030806	INA0386_02	ST. JOSEPH RIVER		3 5B					\perp							5B					
GREAT LAKES	ALLEN CO	41000030806	INA0386_03	ST. JOSEPH RIVER	_	3 5B		_		_	+		\vdash					5B					
GREAT LAKES GREAT LAKES	ALLEN CO ALLEN CO	41000030806 41000030806	INA0386_T1001 INA0386_T1002	BECKETTS RUN BECKETTS RUN - UNNAMED TRIBUTARY		3 3		-	+	-	+	_	+	5A	+ +	+	+ +	+		+ +	+		
GREAT LAKES	ALLEN CO	41000030806	INA0386_T1002	ST. JOSEPH RIVER		3 3					+ +				1 1								
GREAT LAKES	ALLEN CO	41000030806	INA0386_T1004	PRIVATE CANAL	_	3 3					1 1												
GREAT LAKES	ALLEN CO	41000030806	INA0386_T1005	SHOPPMAN DRAIN	3	3 3																	
GREAT LAKES	ALLEN CO	41000030806	INA0386_T1006	ST. JOSEPH RIVER - UNNAMED TRIBUTARY		3 3		_			+		\perp				 						
GREAT LAKES GREAT LAKES	ALLEN CO STEUBEN CO	41000030806 4100003020010	INA0386_T1007 INA03P1001 00	SCHOPPMAN DITCH\SPY RUN CR AND OTHER TRIBS ANNE, LAKE		3 3		_	-		+	_	+	_	+	-	+	+			+		
GREAT LAKES	STEUBEN CO	4100003020010	INA03P1001_00	CLEAR LAKE		2 5B	3	+		_	+	_	+	-	5	В	+ +	5B			+ +		
GREAT LAKES	STEUBEN CO	4100003020020	INA03P1003_00	ROUND LAKE		3 3					1 1				1 1			1					
GREAT LAKES	STEUBEN CO	4100003020020	INA03P1004_00	MUD LAKE		3 3																	
GREAT LAKES	STEUBEN CO	4100003030020	INA03P1006_00	LONG LAKE	_	3 3		_			+		\perp				 						
GREAT LAKES GREAT LAKES	STEUBEN CO STEUBEN CO	4100003030020 4100003030020	INA03P1007_00 INA03P1008 00	MIRROR LAKE HANDY LAKE	_	3 3		_	-		+	_	+	_	+	-	+	+			+		
GREAT LAKES	STEUBEN CO	4100003050020	INA03P1010 00	ROUND LAKE	_	3 3		+		_	+ +	_	+	-	+ +	+	+ +	+++			+ +		
GREAT LAKES	STEUBEN CO	4100003050040	INA03P1011_00	HAMILTON LAKE		3 5B									<u> </u>			5B			5A		
GREAT LAKES	STEUBEN CO	4100003050050	INA03P1012_00	PERFECT LAKE		3 3							$oxed{\Box}$		$\perp \perp \perp$		$\perp \perp \Gamma$	\bot \top					
GREAT LAKES	STEUBEN CO	4100003050050	INA03P1013_00	BALL LAKE	_	3 2		_	+	-	++		++		++	+	++	++	_	+	+	-+-+-+	
GREAT LAKES GREAT LAKES	DE KALB CO STEUBEN CO	4100003050050 4100003050050	INA03P1014_00 INA03P1016 00	TERRY LAKE JACKSON LAKE		3 3		+	+	+	+	-	++	+	++	+	+	+	+	+ +	+	- 	
GREAT LAKES	DE KALB CO	4100003050050	INA03P1016_00	DUNTON LAKE		3 3		+	+	+	+	_	++	+	++	+	++	++	\dashv	+ +	+	- 	
GREAT LAKES	ALLEN CO	4100003070050	INA03P1024_00	CEDARVILLE RESERVOIR	3	5A 5B	3					5A			<u> </u>			5B					
GREAT LAKES	DE KALB CO	4100003080010	INA03P1026_00	INDIAN LAKE	_	3 3																	
GREAT LAKES	DE KALB CO	4100003080010	INA03P1027_00	CEDAR LAKE		3 3		\perp	+	-	+		++		++	+	+	++	_	+	+	-	
GREAT LAKES GREAT LAKES	DE KALB CO DE KALB CO	4100003090020 4100003090030	INA03P1030_00 INA03P1031_00	LINTZ LAKE ST. ANTHONY CENTER LAKE		3 3		-	+		++		+		++	+	+	++	_	+ +	+		
GREAT LAKES	NOBLE CO	4100003090030	INA03P1031_00 INA03P1035_00	KING LAKE		3 3		+	+		++	_	+	_	++		+ +	++		+ +	+	- 	
GREAT LAKES	ALLEN CO	4100003100030	INA03P1041_00	DAUS ADDITION LAKE	_	3 3		+			+		+ +		++	\top		+ +			† †		
GREAT LAKES	ALLEN CO	4100003100040	INA03P1044_00	ST. JOSEPH RESERVOIR	3	5A 5B	5 5A	5A				5A						5B				5A	
GREAT LAKES	DE KALB CO	4100003090040	INA03P1045_00	HAYNES LAKE		3 3			\bot		$oxed{\Box}$		$\perp \perp$		$+ \top$		$\perp \perp$	$+$ \top			$\perp \Box$		
GREAT LAKES	NOBLE CO	4100003090060	INA03P1046_00	ROUNDY LAKE		3 3		+	+	-+	+		+	_	+	+	+	++	_	+ +	+		
GREAT LAKES GREAT LAKES	ALLEN CO ALLEN CO	4100003090070 4100003090070	INA03P1047_00 INA03P1048 00	FULK LAKE WHITE LAKE	_	3 3		+	+	-+	+	-	+ +	_	+ +	+	+ +	+	-	+ + -	+ +	- 	
GREAT LAKES	ALLEN CO	4100003070050	INA03P1049_00	POE LAKE		3 3		+	+	\dashv	+		+		+ +	+	+ +	+ +		+ + -	+ +	- 	
GREAT LAKES	ALLEN CO	4100003070050	INA03P1050_00	BEEDY LAKE	3	3 3																	

BASIN	COUNTY	HYDROLOGIC UNIT CODE	ASSESSMENT UNIT ID	ASSESSMENT UNIT NAME		, ti	ST S	et /			30,100		//	ACCONTRACTOR	Harlish C		IS JE CE IN	LE COL SER	ar areas	itirida d	SOR THE SORE SORE SORE SORE SORE SORE SORE SOR	diffed
							STORY SELVERY	INOMIA CH	IN ORID	Set Str		oti dani	TAT OFFE	Still still still	ST ALME		///	///	2HO] /	''//		
CDEATLAKES	ALLENICO	4100003070050	INA02010E1 00	MULTICLANE		3	18 18 48 4		(Chi) (3/30/	8/4/	KKK, M	/ Mr/	<u> </u>	40), Q)	/ &/		///			//	_
GREAT LAKES GREAT LAKES	ALLEN CO DE KALB CO	4100003070050 4100003090060	INA03P1051_00 INA03P1052_00	VIBERG LAKE HOLIDAY LAKES		-	3	+	+		+		_	+ + +	+							+
GREAT LAKES	DE KALB CO	4100003050060		MCNAMARA CORPORATION LAKE		3	3															
GREAT LAKES	DE KALB CO	4100003080010	INA03P1054_00	FLOYD TROYER LAKE			3															
GREAT LAKES	DE KALB CO	4100003090010	_	GREY STONE LAKE			3	+			+		_					\vdash				
GREAT LAKES GREAT LAKES	ADAMS CO ADAMS CO	41000040304 41000040305	INA0434_T1001A INA0435 01	DUCK CREEK ST. MARYS RIVER		-	3	+ +			4A	+++	5A	+ + +				 				_
GREAT LAKES	ADAMS CO	41000040305	INA0435_T1001	ST. MARYS RIVER - UNNAMED TRIBUTARY			3	1 1			 "` 		5A									
GREAT LAKES	ADAMS CO	41000040402	INA0441_01	TWENTY-SEVEN MILE CREEK	3	3	3															
GREAT LAKES	ADAMS CO	41000040401	INA0441_T1002	TWENTYSEVEN MILE CREEK (OH) - UNNAMED TRIBUTARY (IN)		3	3	\perp			l							\vdash				
GREAT LAKES GREAT LAKES	ADAMS CO ADAMS CO	41000040402 41000040402	INA0442_00 INA0442_01	BLUE CREEK HEADWATERS (ADAMS) GATES DITCH		5A 4A	3	+	-		5A 4A		_	5A	+ -			+++				
GREAT LAKES	ADAMS CO	41000040402	INA0442_01 INA0442_T1001C	UNNAMED STREAM		_	3	++	_	 	7/1	+ +	_	JA	+			 	\dashv			+ 1
UPPER WABASH	JAY CO	51201010401	INB0141_T1006	LIMBERLOST CREEK			3						4A									
GREAT LAKES	ADAMS CO	41000040402	INA0442_T1005	FARLOW DITCH		_	3				4A	\Box			$\perp \Box$							$\perp \perp \perp \perp$
GREAT LAKES	ADAMS CO	41000040402	INA0442_T1006	PEEL DITCH		_	3	+	_	\vdash	4A	\dashv	-	+	+	-	\vdash	++	-			
GREAT LAKES GREAT LAKES	ADAMS CO	41000040403 41000040403	INA0443_01 INA0443_T1001	BLUE CREEK			3	+ +	-	 	4A 4A	++	5A	+ + +	+			 				+
GREAT LAKES	ADAMS CO	41000040403	INA0443_T1001A	FUCH DITCH			3	 		 	 "` 	+ +		1	+			 				
GREAT LAKES	ADAMS CO	41000040404	INA0444_01	LITTLE BLUE CREEK	2		3				4A											
GREAT LAKES		41000040404	INA0444_02			_	3			$oxed{\Box}$	4A	\dashv		+	\perp			\Box	-			
GREAT LAKES	JAY CO	41000040404 51201010401	INA0444_T1001	WILSON CREEK		4A 3	3	+ +	-		4A		4A	+				+				
UPPER WABASH GREAT LAKES	ADAMS CO	41000040405	INB0141_T1007 INA0445 T1001	BLUE CREEK - UNNAMED TRIBUTARY			3	+ +			4A		44	5A								
GREAT LAKES	ADAMS CO	41000040405	INA0445_T1002	DUER DITCH		_	3				4A			5A								
GREAT LAKES	ADAMS CO	41000040405	INA0445_T1003	BLUE CREEK - UNNAMED TRIBUTARY	5A	4A	3				4A			5A								
GREAT LAKES	ADAMS CO	41000040406	INA0446_01	YELLOW CREEK			3	$\perp \perp$			4A		4A	5A				$\sqcup \sqcup$				
GREAT LAKES GREAT LAKES	ADAMS CO ADAMS CO	41000040406 41000040406	INA0446_02 INA0446_T1001	YELLOW CREEK SMITH DITCH			3	+			4A		5A 5A	4A 5A								
GREAT LAKES	ADAMS CO	41000040406	INA0446_T1001	STRAIGHT BRANCH			3	 					5A	5A								
GREAT LAKES	ADAMS CO	41000040406	INA0446_T1003	HENDRICKS DITCH		3	3						5A	5A								
GREAT LAKES	ADAMS CO	41000040406	INA0446_T1004	MARTZ CREEK			3				4A		5A	5A								
GREAT LAKES	ADAMS CO	41000040406	INA0446_T1005	RUPPERT DITCH		4A	3	\vdash			4A		5A	5A								
GREAT LAKES GREAT LAKES	ADAMS CO ADAMS CO	41000040407 41000040407	INA0447_01 INA0447_T1004	BORUM RUN BLUHM DITCH		4A 4A	3	+ +			4A 4A	+++	5A 5A	+ + +				 				+
GREAT LAKES	ADAMS CO	41000040407	INA0447_T1005	HAHNERT DITCH			3	1 1			4A		5A									
GREAT LAKES	ADAMS CO	41000040407	INA0447_T1006	HESSLER DITCH	5A	4A	3				4A		5A									
GREAT LAKES	ADAMS CO	41000040407	INA0447_T1007	MILLER DITCH			3	\perp	_		4A	\perp	5A		+			$\sqcup \sqcup$				
GREAT LAKES GREAT LAKES	ADAMS CO ADAMS CO	41000040407 41000040408	INA0448_01 INA0448_02	ST. MARYS RIVER ST. MARYS RIVER			3	+ +	-		4A 4A	+ +	-	5A 5A	+ +			+				+
GREAT LAKES	ADAMS CO	41000040408	INA0448_02	ST. MARYS RIVER	2	_		+ +			4A			JA JA								
GREAT LAKES	ADAMS CO	41000040408	INA0448_04	ST. MARYS RIVER	2	_					4A											
GREAT LAKES	ADAMS CO	41000040408		ST. MARYS RIVER - UNNAMED TRIBUTARY	3						4A											
GREAT LAKES GREAT LAKES	ADAMS CO ADAMS CO	41000040408 41000040408	INA0448_T1002	ST. MARYS RIVER - UNNAMED TRIBUTARY PLEASANT MILLS AND TRIBS	3			+	_	\vdash	4A 4A	\dashv	-+	+ + +	+		\vdash	++	-			+
GREAT LAKES GREAT LAKES	ADAMS CO	41000040408	INA0448_T1003 INA0448_T1004	ST MARYS RIVER - UNNAMED TRIBUTARY	3	_		+ +	-	 	4A 4A	+ +	-	+ + +	+			 				+
GREAT LAKES	ADAMS CO	41000040408	INA0448_T1005	ST. MARYS RIVER - UNNAMED TRIBUTARY	3						4A	\dashv		1 1 1	+							
GREAT LAKES	ADAMS CO	41000040408	INA0448_T1006	AYERS DITCH	5A						4A		5A									
GREAT LAKES	ADAMS CO	41000040408	INA0448_T1007	BROWN DITCH	5A			+		\vdash	4A	+	5A	+	+			\Box	-			\perp
GREAT LAKES GREAT LAKES	ADAMS CO ADAMS CO	41000040408 41000040408	INA0448_T1008 INA0448_T1009	KOOS DITCH ST. MARYS RIVER - UNNAMED TRIBUTARY	3			\vdash	+	\vdash	4A 4A	+	_	+	+	-	\vdash	++	\dashv	_		+
GREAT LAKES	ADAMS CO	41000040408	INA0448_11009	HOLTHOUSE DITCH	2			+ +			4A	+ +	-	+ + +	+							+
GREAT LAKES	ADAMS CO	41000040501	INA0451_T1001	BRACHT DITCH	3	3	3															
GREAT LAKES	ADAMS CO	41000040501	INA0451_T1002	BERRY DITCH	3			$\perp \Gamma$			$\perp \Gamma$	\bot		\bot \bot \bot	$\perp \Box$			\Box	\bot			\perp
GREAT LAKES	ADAMS CO ADAMS CO	41000040408	INA0451_T1003	KOHNE NUMBER TWO DITCH	2			+	_	\vdash	4A	\dashv	-	+	+	-	\vdash	++	-			
GREAT LAKES GREAT LAKES	ADAMS CO	41000040501 41000040501	INA0451_T1004 INA0451 T1005	KOHNE NUMBER TWO DITCH KOHNE NUMBER ONE DITCH	3			+ +	+	 	+ +	+ +	+	+ + +	+			 	++			+
GREAT LAKES	ADAMS CO	41000040501	INA0451_T1006	KOHNE NUMBER ONE DITCH	3	_			\top			\dashv		 	+ +			 	+			
GREAT LAKES	ADAMS CO	41000040502	INA0452_01	ST. MARYS RIVER	2	4A	3				4A											
GREAT LAKES	ADAMS CO	41000040502		GERKE DITCH	3	_		$\perp \perp$		$oxed{\Box}$	4A	\bot			\perp			\Box	\Box			$\perp \perp \perp \downarrow$
GREAT LAKES GREAT LAKES	ADAMS CO ADAMS CO	41000040502 41000040502	INA0452_T1002 INA0452_T1003	WAGNER NUMBER ONE DITCH OHLER BRANCH	3	4A 4A		+	+	\vdash	4A 4A	\dashv	-	+	+			+				+
GREAT LAKES	ADAMS CO	41000040502	INA0452_11003 INA0452_T1004	HOLBROCK DITCH	3	_		++	+	 	4A 4A	\dashv		+ + +	+	_	- -	 	\dashv	-		
GREAT LAKES	ADAMS CO	41000040502	INA0452_T1005	OHLER DITCH	3				\top		4A	\dashv		 	+ +			 	+			
GREAT LAKES	ADAMS CO	41000040502	INA0452_T1006	GERKE DITCH	3						4A											
GREAT LAKES	ADAMS CO	41000040502	INA0452_T1007	WEBER DITCH	3	4A	3				4A											

BASIN	COUNTY	HYDROLOGIC UNIT CODE	ASSESSMENT UNIT ID		_	A COUNTY RES		Super Mar	A STATE OF S	disdute disdute delate	\$		et druit	i de la como de la com	Conni Conni Con M		ARTER SE		CODE PAR		St. Life of the control of the contr
GREAT LAKES GREAT LAKES	ALLEN CO ALLEN CO	41000040502 41000040503	INA0453_01 INA0453 T1001	NICKELSEN CREEK LAMBERT DITCH	3		3				-	5A	+	\rightarrow				+			
GREAT LAKES GREAT LAKES	ALLEN CO	41000040503	INA0453_11001 INA0454 01	ST. MARYS RIVER	5A		3					4A	+ +	5A	5A			++	+		
GREAT LAKES	ALLEN CO	41000040504	INA0454_01	SELKING DITCH	3		3					7/	1 1	JA	JA.						
GREAT LAKES	ALLEN CO	41000040504	INA0454_T1003	BULHMAN SCHODER DITCH	3	3	3														
UPPER WABASH	JAY CO	51201010401	INB0141_T1008	FRANKS DRAIN	_	3	3							4A							
GREAT LAKES	ALLEN CO	41000040504	INA0461_01	HOUK DITCH	3		3						+	\rightarrow	_			\perp			
GREAT LAKES	ALLEN CO	41000040504	INA0461_02	HOUK DITCH	3		3	\vdash					+ +	+++	-			++			
GREAT LAKES GREAT LAKES	ALLEN CO ALLEN CO	41000040601 41000040601	INA0461_T1001 INA0461_T1002	HOUK DITCH MUNCH DITCH	3		3						+ +	++	-			++			
GREAT LAKES	ALLEN CO	41000040601	INA0461 T1003	HOUK DITCH - UNNAMED TRIBUTARY	3		3						1 1		_						
GREAT LAKES	ALLEN CO	41000040601	INA0461_T1004	ST. MARYS RIVER	3	5A	3					5A									
GREAT LAKES	ALLEN CO	41000040601	INA0461_T1005	HOUK DITCH - UNNAMED TRIBUTARY	3	3	3														
GREAT LAKES	ALLEN CO	41000040504	INA0461_T1006	PAUL TRIER DITCH	3		3						+	\rightarrow	_			\perp			
GREAT LAKES	ALLEN CO	41000040601	INA0461_T1007	ST. MARYS RIVER - UNNAMED TRIBUTARY	3		3	\vdash		\vdash	_	\vdash	++	+	+			+	_		
GREAT LAKES GREAT LAKES	ALLEN CO ALLEN CO	41000040602 41000040602	INA0462_T1006 INA0463 01	ST. MARYS RIVER - UNNAMED TRIBUTARY HARBER DITCH	3		3	 	- - 	\vdash	-	 	++	+	+	 		++-	+	+ + + -	
GREAT LAKES	ALLEN CO	41000040603	INA0463_01	FAIRFIELD DITCH	3		3		- - 				++	++	\dashv	 				 	
GREAT LAKES	ALLEN CO	41000040602	INA0463_T1001	HARBER DITCH		3	3						1 1								
GREAT LAKES	ALLEN CO	41000040602	INA0463_T1002	DEPTMER DITCH	3	3	3														
GREAT LAKES	ALLEN CO	41000040603	INA0463_T1004	HISER DITCH	3		3														
GREAT LAKES	ALLEN CO	41000040604	INA0463_T1005	THIELE DITCH	3		3				_		+	\rightarrow	_				_		
GREAT LAKES GREAT LAKES	ALLEN CO ALLEN CO	41000040603 41000040603	INA0463_T1006 INA0463_T1007	HARBER DITCH BRADBURY DTICH	3		3	\vdash			-		+	+	-			+			
GREAT LAKES	ALLEN CO	41000040603	INA0463_T1007	HARBOR DITCH							-		+ +	\rightarrow	-			++			
GREAT LAKES	ALLEN CO	41000040604	INA0464_01	ST. MARYS RIVER	5.4		3				5A	4A	1 1		5A						
GREAT LAKES	ALLEN CO	41000040604	INA0464_02	ST. MARYS RIVER	5 <i>A</i>	4A	3				5A	4A			5A						
GREAT LAKES	ALLEN CO	41000040604	INA0464_03	ST. MARYS RIVER	5A		3				5A	4A			5A						
GREAT LAKES	ALLEN CO	41000040604	INA0464_T1001	SNYDER DITCH	3		3				_	4A	+	\rightarrow	_				_		
GREAT LAKES GREAT LAKES	ALLEN CO ALLEN CO	41000040604 41000040604	INA0464_T1002 INA0464_T1003	ST. MARYS RIVER - UNNAMED TRIBUTARY ST. MARYS RIVER - UNNAMED TRIBUTARY	3		3	\vdash				4A	+ +	+++	-			+			
GREAT LAKES	ALLEN CO	41000040604	INA0464_T1003	ST. MARYS RIVER - UNNAMED TRIBUTARY	3		3					4A	+ +	++	-			++	+		
GREAT LAKES	ALLEN CO	41000040604	INA0464 T1005	ST. MARYS RIVER - UNNAMED TRIBUTARY	3		3					4A			1						
GREAT LAKES	ALLEN CO	41000040604	INA0464_T1006	ST. MARYS RIVER - UNNAMED TRIBUTARY	3	4A	3					4A									
GREAT LAKES	ALLEN CO	41000040604	INA0464_T1007	ST. MARYS RIVER - UNNAMED TRIBUTARY	3		3														
GREAT LAKES	ALLEN CO	41000040604	INA0465_01	SPY RUN CREEK	5A		3				_	4A		5A	_				_		
GREAT LAKES GREAT LAKES	ALLEN CO ALLEN CO	41000040604 41000040605	INA0465_02 INA0465_03	SPY RUN CREEK SPY RUN CREEK	5A		3	\vdash			-	4A 4A		5A 5A	5A			+			
GREAT LAKES	ALLEN CO	41000040605	INA0465 T1001	SPY RUN CREEK-UNNAMED TRIBUTARY	3	4A	3					4A	1 1	JA	34						
GREAT LAKES	ALLEN CO	41000040605	INA0465_T1003	SPY RUN CREEK - UNNAMED TRIBUTARY	5A		3					4A	1 1	5A	5A						
GREAT LAKES	ALLEN CO	41000040606	INA0466_01	ST. MARYS RIVER (FOSTER PARK)		4A						4A			5B 5A						
GREAT LAKES	ALLEN CO	41000040606		St. Marys River		4A						4A			5A						
GREAT LAKES GREAT LAKES	ALLEN CO ALLEN CO	41000040606 41000040606	INA0466_03 INA0466_04	ST. MARYS RIVER ST. MARYS RIVER		4A 4A		\vdash				4A 4A	+	\rightarrow	5A 5A			+			
GREAT LAKES GREAT LAKES	ALLEN CO	41000040606	INA0466_04 INA0466_05	ST. MARYS RIVER		4A 4A			- - 	\vdash	_	4A 4A	++	++	5A 5A			++		 	
GREAT LAKES	ALLEN CO	41000040606	INA0466_06	ST. MARYS RIVER		4A			 	\vdash		4A	+	++	5A				+	 	
GREAT LAKES	ALLEN CO	41000040606	INA0466_07	ST. MARYS RIVER		4A						4A			5A						
GREAT LAKES	ALLEN CO	41000040606	INA0466_08	ST. MARYS RIVER		4A			\perp			4A	\perp		5A			\perp			
GREAT LAKES	ALLEN CO	41000040606	INA0466_T1001	JUNK DITCH	_	4A				\vdash	_	4A	++	+	+	5B		+			
GREAT LAKES GREAT LAKES	ALLEN CO ALLEN CO	41000040606 41000040606	INA0466_T1001A INA0466 T1002	JUNK DITCH JUNK DITCH	_	3		 	- - - 	\vdash	-	 	+	+	+	 		++-	+	+ + + -	
GREAT LAKES	ALLEN CO	41000040606	INA0466 T1002A	JUNK DITCH		3			- - 				+	++	\dashv	 		++			
GREAT LAKES	ALLEN CO	41000040606	INA0466_T1003	JUNK DITCH		4A						4A				5B					
GREAT LAKES	ALLEN CO	41000040606	INA0466_T1004	WILLOWDALE CREEK		3															
GREAT LAKES	ALLEN CO	4100004060060	INA04P1009_00	SHOAFF LAKE		3		\vdash		$\vdash \vdash$		$\vdash \vdash$	+	\perp	\bot			\perp	_		
GREAT LAKES GREAT LAKES	ALLEN CO ADAMS CO	4100004060050 4100004040090	INA04P1010_00 INA04P1011 00	MIRROR LAKE SADDLE LAKE		3		\vdash			_	\vdash	++		+			++			
GREAT LAKES GREAT LAKES	ALLEN CO	4100004040090	INA04P1011_00 INA0511 01	TRIER DITCH	_	3			- - 			 	++	++	+	 		++-			
GREAT LAKES	ALLEN CO	41000050101	INA0511_01	TRIER DITCH	_	3							+	++	+	 		++		 	
GREAT LAKES	ALLEN CO	41000050101	INA0511_03	TRIER DITCH (UPSTREAM CSO)	_	3															
GREAT LAKES	ALLEN CO	41000050101	INA0511_04	TRIER DITCH (DOWNSTREAM CSO)		3															
GREAT LAKES	ALLEN CO	41000050101	INA0511_T1001	DOCTOR DITCH	_	3			-		_	\vdash	++	+	_			+			
GREAT LAKES GREAT LAKES	ALLEN CO ALLEN CO	41000050101 41000050101	INA0511_T1002 INA0511 T1003	CONCHOIT DITCH	_	3		\vdash	-	\vdash	-	\vdash	++	++	+			++	+		
GREAT LAKES	ALLEN CO	41000050101	INA0511_11003 INA0511 T1004	CONCHOIT DITCH	_	3		 	- - 	\vdash	-		++	++	+	 		++	+	 	
GREAT LAKES	ALLEN CO	41000050101		CONCHOIT DITCH	_	3							1 1	1 1							

BASIN	COUNTY	HYDROLOGIC UNIT CODE	ASSESSMENT UNIT ID	ASSESSMENT UNIT NAME		JATIC LE	\$\\\\\\\\\\\\\\\\\\\\\\\\\\\\\\\\\\\\\	STOCKE CHILL	Na Carlos		gould s	Secure 1	de la		STEEL SEEL SEEL SEEL SEEL SEEL SEEL SEEL	ET LEST 25	Jurtei (2)	ki i di	STORY STATE	\$duted)
CDEATLAKEC	ALLENCO	44000050404	INIA 0514 T1004B	CONCUOIT DITCU	_ PO	7 467	1 50 50 50 V	21/ St./	<u>87</u> /87	40/4	\$\f\\\\\\\\\\\\\\\\\\\\\\\\\\\\\\\\\\\	\ 485\ 41	·/ /4/	41/ 10/ 10/ 10	/ 8 / 8 /		///	//	//	
GREAT LAKES GREAT LAKES	ALLEN CO ALLEN CO	41000050101 41000050102	INA0511_T1004B INA0512 01	CONCHOIT DITCH MAUMEE RIVER	3 5A	4A	5B		+		4A		5A	5A	5B					+
GREAT LAKES	ALLEN CO	41000050102	INA0512_02	MAUMEE RIVER		_	5B				4A		5A	5A	5B					
GREAT LAKES	ALLEN CO	41000050102	INA0512_03	MAUMEE RIVER		_	5B			5A				5A	5B					
GREAT LAKES GREAT LAKES	ALLEN CO ALLEN CO	41000050102 41000050102	INA0512_04	MAUMEE RIVER		_	5B 5B	 	+	5A 5A				5A 5A	5B 5B	+++			+ +	_
GREAT LAKES	ALLEN CO	41000050102	INA0512_05 INA0512_06	MAUMEE RIVER WABASH AND ERIE CANAL	3 3	_	3		+	JA.	4A			J JA	36				+ +	
GREAT LAKES	ALLEN CO	41000050102	INA0512_T1001	MAUMEE RIVER - UNNAMED TRIBUTARY	3	3	3													
GREAT LAKES	ALLEN CO	41000050102	INA0512_T1004	BULLERMAN BRANCH	2	3	3		\perp											
GREAT LAKES GREAT LAKES	ALLEN CO ALLEN CO	41000050102 41000050103	INA0512_T1005 INA0513_01	BULLERMAN BRANCH MAUMEE RIVER		3 4A	3 5B	 	+	_	4A		5A	+	5B	+++			+ +	_
GREAT LAKES	ALLEN CO	41000050103	INA0513_01	WABASH AND ERIE CANAL	3	3	3		1 1		44		JA .	+ + + -	36	1 1				+
GREAT LAKES	ALLEN CO	41000050103	INA0513_T1001	KOESTER DITCH		3	3													
GREAT LAKES	ALLEN CO	41000050103	INA0513_T1002	SIXMILE CREEK		_	3		$+$ \top		$+ \top$			+		$+$ \Box	\perp	\perp	$+ \mathbb{T}$	4
GREAT LAKES GREAT LAKES	ALLEN CO ALLEN CO	41000050103 41000050103	INA0513_T1003 INA0513_T1004	MEIER DITCH GAR DITCH		_	3	\vdash	++	+	++			+ + -		+	+	++		+
GREAT LAKES	ALLEN CO	41000050103	INA0513_T1004	MARTIN DITCH		_	3	 	+ +	+	+			+ + +		++		+ +		+ -
GREAT LAKES	ALLEN CO	41000050102	INA0513_T1007	MARTIN DITCH	3	3	3													
GREAT LAKES	ALLEN CO	41000050104	INA0514_01	BLACK CREEK		5A		$+$ \top	$+$ \top		5A		5A	5A		$+$ \Box		\perp	$\perp \Gamma$	
GREAT LAKES GREAT LAKES	ALLEN CO ALLEN CO	41000050104 41000050104	INA0514_T1001 INA0514_T1002	BLACK CREEK BLACK CREEK - UNNAMED TRIBUTARY			3	\vdash	++	+	5A 5A		5A 5A	5A 5A		+		+		
GREAT LAKES	ALLEN CO	41000050104	INA0514_11002 INA0514_T1003	BLACK CREEK - UNNAMED TRIBUTARY			3		+		JA		5A	5A 5A					+ +	
GREAT LAKES	ALLEN CO	41000050104	INA0514_T1004				3						5A	5A						
GREAT LAKES	ALLEN CO	41000050104	INA0514_T1006	SMITH-FRY DITCH	5A		3						5A	5A						
GREAT LAKES	ALLEN CO	41000050104	INA0514_T1007	KILLIAN DITCH			3		+	_	+		5A 5A	5A 5A					-	
GREAT LAKES GREAT LAKES	ALLEN CO ALLEN CO	41000050104 41000050105	INA0514_T1008 INA0515 01	BLACK CREEK - UNNAMED TRIBUTARY MAUMEE RIVER			3 5B		+		4A		5A	J JA	5B				+ +	+
GREAT LAKES	ALLEN CO	41000050105	INA0515_02	MAUMEE RIVER		_	5B		1 1		4A			5A	5B					+
GREAT LAKES	ALLEN CO	41000050105	INA0515_03	WABASH AND ERIE CANAL	_		3													
GREAT LAKES	ALLEN CO	41000050105	INA0515_T1001	SPINDLER DITCH			3		+		+ +			+						
GREAT LAKES GREAT LAKES	ALLEN CO ALLEN CO	41000050105 41000050105	INA0515_T1002 INA0515_T1003	WILBUR DITCH GROVER DITCH	3		3	 	+	-	+			+ + + -		++			1	+
GREAT LAKES	ALLEN CO	41000050105	INA0515_T1005	MARSH DITCH	3	3	3							1 1 1						
GREAT LAKES	ALLEN CO	41000050106	INA0516_01	MAUMEE RIVER	5A	4A	5B			5A	4A			5A	5B					
GREAT LAKES	ALLEN CO	41000050106	INA0516_02	WABASH AND ERIE CANAL	3	3	3	 	+	-	+			+ + + -					1	
GREAT LAKES GREAT LAKES	ALLEN CO ALLEN CO	41000050106 41000050106	INA0516_T1002 INA0516_T1003	MARSH DITCH SHUMACHER DITCH			3		+		+ +									
GREAT LAKES	ALLEN CO	41000050106	INA0516_T1004	HETRICK DITCHMARSH DITCH AND OTHER TRIBS		_	3							1 1 1						
GREAT LAKES	ALLEN CO	41000050106	INA0516_T1005	EDGERTON-CARSON DITCH			3													
GREAT LAKES GREAT LAKES	ALLEN CO	41000050106	INA0516_T1006	IMBACH DITCH MILLER DITCH			3	+	+	_	+								-	
GREAT LAKES	ALLEN CO ALLEN CO	41000050106 41000050106	INA0516_T1007 INA0516_T1008	ROMY-BOBILYA DITCH		3			+		+			+ + +						+
GREAT LAKES	ALLEN CO	41000050202	INA0522_01	MAUMEE RIVER		4A				5A	4A			5A	5B					
GREAT LAKES	ALLEN CO	41000050202	INA0522_T1002	HAMM INTERCEPTOR DITCH		3							5A	5A						
GREAT LAKES	ALLEN CO	41000050202	INA0523_01	HAMM INTERCEPTOR DITCH	_	3		\vdash	++		++		5A 5A	5A 5A	\vdash	+	+	+	+	+
GREAT LAKES GREAT LAKES	ALLEN CO ALLEN CO	41000050202 41000050202	INA0523_T1001 INA0523_T1002	JACKSON NUMBER TWO DITCH		3		+	++	+	+		5A 5A	5A 5A		++	++	+	++	
GREAT LAKES	ALLEN CO	41000050202	INA0523_T1003	JACKSON DITCH		3							5A	5A						
GREAT LAKES	ALLEN CO	41000050202	INA0523_T1004	HAMM DITCH		5A					5A									
GREAT LAKES GREAT LAKES	ALLEN CO ALLEN CO	41000050202 41000050203	INA0523_T1005 INA0523_T1006A	KNAPP DITCH TUSTISON CREEK		3		+	+	+	++		5A	5A		+	+	+	++	
GREAT LAKES	ALLEN CO	41000050203	INA0523_11006A INA0523_T1006B	TUSTISON CITCH		3		++-	++	+	++		\vdash	+ + +		+	++	+	++	
GREAT LAKES	ALLEN CO	41000050204	INA0524_T1001A	SOUTH FORK GORDON CREEK	3	3	3													
GREAT LAKES	ALLEN CO	41000050204	INA0524_T1001B	SOUTH FORK GORDON CREEK		3														
GREAT LAKES	ALLEN CO	41000050204	INA0524_T1002A	SOUTH FORK GORDON CREEK		3		\vdash	++		++			1 1 -	\vdash	+	+	+	+	
GREAT LAKES GREAT LAKES	ALLEN CO ALLEN CO	41000050204 4100003010140	INA0524_T1002B INA05P1008 00	SOUTH FORK GORDON CREEK RICH LAKE		3		+ +	+ +	+	++			+ + +		++		++-		+
GREAT LAKES	ADAMS CO	41000071201	INA07C1_01	FLATROCK CREEK - UNNAMED TRIBUTARY		3					_ 			 						
GREAT LAKES	ADAMS CO	41000071201	INA07C1_T1001A	FLATROCK CREEK	3	3	3													
GREAT LAKES	ALLEN CO	41000071202	INA07C2_03	HOFFMAN DITCH		3		\vdash	++		+			+		+	$\overline{}$	+		+
GREAT LAKES GREAT LAKES	ALLEN CO ALLEN CO	41000071202 41000071202	INA07C2_04 INA07C2_T1002	HOFFMAN DITCH		3 5A		 	+ +	-	5A		5A	5A		++		+ +	1	+
GREAT LAKES	ALLEN CO	41000071202	INA07C2_T1002		_	3		 	+ +	+			5.1	1 3"		++	++	++		+
GREAT LAKES	ALLEN CO	41000071202	INA07C2_T1007		3	3	3													
GREAT LAKES	ALLEN CO	41000071202	INA07C2_T1008	HOLLWAN CALL		3		\vdash	++		+			+		+	$\overline{}$	+		
GREAT LAKES	ALLEN CO	41000071203	INA07C3_01	HOFFMAN CREEK	3	3	3													工

BASIN	COUNTY	HYDROLOGIC UNIT CODE	ASSESSMENT UNIT ID			QUARICUS SEE	ST S	Supercond	A SERVICE OF	child C	RET SOUT			in the state of th	ontunité ontrolles	STI ST ST		gi durigi	062 / SKIP	rice de la	St. Leafer St. Co. St. Co. Co. Co. Co. Co. Co. Co. Co. Co. Co
GREAT LAKES GREAT LAKES	ALLEN CO ALLEN CO	41000071203 41000071203	INA07C3_T1001 INA07C3_T1002	BOHNKE DITCH BELL PECKHAM DITCH	3	3	3	+-+				+ +	+								
GREAT LAKES	ALLEN CO	41000071203	INA07C3_T1002	ELLISON DITCH	3	3	3														
GREAT LAKES	ALLEN CO	41000071203	INA07C3_T1005	RAY DITCH	3	3	3														
GREAT LAKES	ALLEN CO	41000071203	INA07C3_T1006	GROMEAUX DITCH	_	3	3						5	A							
GREAT LAKES	ALLEN CO	41000071203	INA07C3_T1007	HOFFMAN CREEK-BOHNKE DITCH-ELLISON DITCH	3	3	3					+						\perp			
GREAT LAKES GREAT LAKES	ALLEN CO ALLEN CO	41000071204 41000071204	INA07C4_01 INA07C4_02	FLATROCK CREEK FLATROCK CREEK	5A 5A		3					+ +		A A	5A 5A			+++			
GREAT LAKES	ALLEN CO	41000071204	INA07C4_02	FLATROCK CREEK	5A	-	3							A	5A						
GREAT LAKES	ADAMS CO	41000071204	INA07C4_T1002	FLATROCK CREEK - UNNAMED TRIBUTARY	_	2	3							A	5A						
GREAT LAKES	ALLEN CO	41000071204	INA07C4_T1003	BROWN DITCH	5A	_	3				54			A	5A						
GREAT LAKES	ALLEN CO	41000071204	INA07C4_T1004	BROWN DITCH	5A	_	3				5/			Α	5A						
GREAT LAKES GREAT LAKES	ALLEN CO ALLEN CO	41000071204 41000071204	INA07C4_T1005 INA07C4_T1006	BROWN DITCH - UNNAMED TRIBUTAY SCOFF DITCH	_	2	3	+			54	1		A A	5A 5A						
GREAT LAKES GREAT LAKES	ALLEN CO	41000071204	INA07C4_11006	FLATROCK CREEK	3A	3	3	+ +	+	_	 	++	+ + + 3		JA	++-	\vdash	+	+		
GREAT LAKES	ALLEN CO	41000071205	INA07C5_01	MOUREY DITCH	3	_	3		++			++-	+ +								
GREAT LAKES	ALLEN CO	41000071205	INA07C5_T1002A	WHITE DITCH	3	3															
GREAT LAKES	ALLEN CO	41000071205	INA07C5_T1003A	WHITE DITCH	3																
GREAT LAKES	ALLEN CO	41000071205	INA07C5_T1004A	WHITE DITCH		3															
GREAT LAKES GREAT LAKES	ALLEN CO ALLEN CO	41000071205 41000071205	INA07C5_T1005A INA07C5_T1006A	SORGEN DITCH WHITE DITCH - UNNAMED TRIBUTARY	3		3					+ +	+ +		\vdash	 					
GREAT LAKES	ALLEN CO	41000071205	INA07C5_T1000A	LITZENBERG DITCH	3		3					+ +	1 1								
UPPER WABASH	JAY CO	51201010404	INB01_T1004	HOUSER DITCH	5A	3	3						5	A							
UPPER WABASH	JAY CO	51201010102	INB0112_01	STONY CREEK	3	3	3														
UPPER WABASH	JAY CO	51201010102	INB0112_T1001	PEDEN DITCH	_	3	3														
UPPER WABASH UPPER WABASH	JAY CO JAY CO	51201010103 51201010404	INB0113_01 INB0144_01	JUTTE RUN LIMBERLOST CREEK	3	3	3					+ +	1 1	A	\vdash	 					
UPPER WABASH	JAY CO	51201010404	INB0144_01 INB0144 T1001	HAFFNER DITCH	4A		3							A							
UPPER WABASH	JAY CO	51201010404	INB0144_T1002	DAVISON DITCH	4A	3	3							A							
UPPER WABASH	JAY CO	51201010404	INB0144_T1003	PERRY DITCH	4A		3						4	A							
UPPER WABASH	WELLS CO	51201010402	INB0142_01	CAMP RUN	3	1 -	3	+								+					
UPPER WABASH UPPER WABASH	WELLS CO WELLS CO	51201010402 51201010402	INB0142_T1001 INB0142_T1002	MCALLISTER DITCH	3	3	3	+ +				+ +	+								
UPPER WABASH	JAY CO	51201010402	INB0142_T1002	WILLIAMS DITCH	3	3	3					+ +	+ +								
UPPER WABASH	JAY CO	51201010402	INB0142_T1004	VOTAW DITCH	3	3	3														
UPPER WABASH	JAY CO	51201010402	INB0143_01	BEAR CREEK	3	5A	3					5A									
UPPER WABASH	JAY CO	51201010402	INB0143_02	BEAR CREEK	3	5A	3					5A									
UPPER ILLINOIS UPPER WABASH	JAY CO JAY CO	51201010403 51201010403	INB0143_T1001 INB0143_T1002	FREEMEYER DITCH STROUBLE DITCH	3	3	3					+ +	+ +		\vdash	 					
UPPER WABASH	JAY CO	51201010403	INB0143_T1002	TRI RUN	3	_	3														
UPPER WABASH	JAY CO	51201010403	INB0143_T1004	BOCKOVEN DITCH	3	3	3														
UPPER WABASH	JAY CO	51201010403	_	DEER CREEK	_	3															
UPPER WABASH UPPER WABASH	ADAMS CO CLINTON CO	51201010502 51201070301		WABASH RIVER SWAMP CREEK AND MOTT DITCH	_	4A 2		-				4A	4		4A						
UPPER WABASH	CLINTON CO	51201070301	_	FLOYD DITCH-PARIS DITCH	_	2		+ +	\dashv			++-		A	 	++-		++-			
UPPER WABASH		51201070302	INB0732_T1002	LYDY-FILLENWORTH DITCH		3								A							
UPPER WABASH	JAY CO	51201010404	INB0144_T1004	HOUSER DITCH	_	3															
UPPER WABASH	ADAMS CO	51201010405	INB0145_01	LOBLOLLY CREEK	_	3		1	\dashv		$\vdash \vdash$	+	+	+	\vdash	+		+	+		
UPPER WABASH UPPER WABASH	ADAMS CO JAY CO	51201010405 51201010405	INB0145_02 INB0145_T1001	LOBLOLLY CREEK VOTAW DITCH	_	3			++	-	\vdash	+ +	+ +		\vdash	+ + -	\vdash	+ +			
UPPER WABASH	JAY CO	51201010405	INB0145_T1001	WOLF CREEK	_	3			++			+ +	+ +			+ + -		+			
UPPER WABASH	JAY CO	51201010405	INB0151_02	WABASH RIVER		4A						4A	5	A	4A						
UPPER WABASH	JAY CO	51201010501		WABASH RIVER - UNNAMED TRIBUTARY	_	3															
UPPER WABASH	JAY CO	51201010501		WABASH RIVER - UNNAMED TRIBUTARY	_	3			\rightarrow		\vdash	+	+	\perp	$\vdash \vdash$			\perp			
UPPER WABASH UPPER WABASH	JAY CO ADAMS CO	51201010501 51201010501	INB0151_T1007 INB0151_T1008	SCHERMAN DITCH WABASH RIVER - UNNAMED TRIBUTARY		3			+		\vdash	++	+	+	\vdash	+	\vdash	+	+		
UPPER WABASH	ADAMS CO	51201010501	INB0151_11008	WABASH RIVER	_	5A			++			5A	+ +		 	5B		+ + -			
UPPER WABASH	JAY CO	51201010502	INB0152_T1004	WABASH RIVER - UNNAMED TRIBUTARY	_	5A						5A	<u> </u>								
UPPER WABASH	JAY CO	51201010502	INB0152_T1005	SWITZER DITCH	_	5A						5A									
UPPER WABASH	ADAMS CO	51201010502	INB0152_T1006	BREWSTER DITCH		5A			\dashv		$oxed{oxed}$	5A	\bot		$\vdash \vdash$			\bot			
UPPER WABASH UPPER WABASH	JAY CO JAY CO	51201010505 51201010505	INB0155_02 INB0155 T1013	LIMBERLOST CREEK (DOWNSTREAM OF WILSON CREEK) EAST PRONG (HEADWATER)-UNNAMED TRIBUTARY		3			+	_	\vdash	+	+ + -	iA .	\vdash			+	+		
UPPER WABASH	JAY CO	51201010505	INB0155_11013	LIMBERLOST CREEK-UNNAMED TRIBUTARY	_	3			+	_	 	+		A A	\vdash			+			
UPPER WABASH	JAY CO	51201010506		OAKLEY DITCH	_	3			++			+ +		A		+ + -		+			
UPPER WABASH	CLINTON CO	51201070303	INB0733_T1002	DAVIS DITCH	4A	2	3							Α							
UPPER WABASH	ADAMS CO	51201010601	INB0161_02	WABASH RIVER	4A	4A	5B					4A			4A	5B					

BASIN	COUNTY	HYDROLOGIC UNIT CODE	ASSESSMENT UNIT ID	ASSESSMENT UNIT NAME		/3	\$\\\ \\ \\ \\ \\ \\ \\ \\ \\ \\ \\ \\ \\	Or Si			Nation 1	, get /		TIC COMMUN		MATERIA	JE JULIE	COE'S ANS	1 1 25 50 10 1 3 5 5 5 5 5 5 5 5 5 5 5 5 5 5 5 5 5 5	\$ 1 1 1 1 1 1 1 1 1
					/	durit life of	SAL SARI	MATER S	starding Schilder Cont.	CORPT OIO	1	REF N	got areast at		STEP STEP STEP STEP STEP STEP STEP STEP			//		S. Legil Ricol
UPPER WABASH	ADAMS CO	51201010601	INB0161_02A	WABASH RIVER - UNNAMED TRIBUTARY	_	3 3														
UPPER WABASH UPPER WABASH	ADAMS CO ADAMS CO	51201010601 51201010601	INB0161_02B INB0161_02C	WABASH RIVER - UNNAMED TRIBUTARY WABASH RIVER - UNNAMED TRIBUTARY	_	3 3		+		+ +	++	-			++-				 	
UPPER WABASH	ADAMS CO	51201010601	INB0161_02C	ENGLE DITCH BASIN	_	3 3														
UPPER WABASH	ADAMS CO	51201010602	INB0161_T1001A	ENGLE DITCH - UNNAMED TRIBUTARY	_	3 3														
UPPER WABASH	ADAMS CO	51201010601	INB0161_T1002	JAMESTUTZ DITCH	_	3 3		_				_								
UPPER WABASH UPPER WABASH	ADAMS CO ADAMS CO	51201010602 51201010601	INB0161_T1003 INB0161_T1004	GLENDENNING DITCH WABASH RIVER-UNNAMED TRIBUTARY	_	3 3		+	 	+ +	++	-		-	 		+		 	
UPPER WABASH	ADAMS CO	51201010601	INB0161_T1005	WABASH RIVER - UNNAMED TRIBUTARY	_	3 3														
UPPER WABASH	ADAMS CO	51201010601	INB0161_T1006	WABASH RIVER - UNNAMED TRIBUTARY	_	3 3														
UPPER WABASH	ADAMS CO	51201010601	INB0161_T1008	ANDERSON DITCH	_	3 3		_		+		_					\perp			
UPPER WABASH UPPER WABASH	ADAMS CO ADAMS CO	51201010602 51201010602	INB0162_01 INB0162_T1005	WABASH RIVER WABASH RIVER-UNNAMED TRIBUTARY	_	4A 5		+	 	+ +	4A	-		4A	5B		+		 	
UPPER WABASH	ADAMS CO	51201010602	INB0162_T1008	W. B. C. H. L. C.	_	5A 5					5A			5A	5B					
UPPER WABASH	WELLS CO	51201010602	INB0162_T1009	SHOEMAKER DITCH	_	3 3														
UPPER WABASH	ADAMS CO	51201010602	INB0162_T1010	WABASH RIVER - UNNAMED TRIBUTARY	_	3 3						_			\square		\perp			
UPPER WABASH UPPER WABASH	ADAMS CO WELLS CO	51201010602 51201010603	INB0162_T1011 INB0163 01	SHOEMAKER DITCH SIXMILE CREEK	2	3 3 5A 3		+	 	+ +	5A	-		-	 		+		 	
UPPER WABASH	WELLS CO	51201010603	INB0163_T1001	BILLS CREEK	_	3 3					JA .				 				 	
UPPER WABASH	WELLS CO	51201010603	INB0163_T1002	JOHNS CREEK	3	3 3														
UPPER WABASH	WELLS CO	51201010603	INB0163_T1003	JOHNS DITCH	_	3 3		_			\perp	_					\perp			
UPPER WABASH UPPER WABASH	WELLS CO WELLS CO	51201010603 51201010604	INB0163_T1004 INB0164 01	MILLER DITCH WABASH RIVER	_	3 3 4A 5		-			4A	-		4A	5B		++			
UPPER WABASH	ADAMS CO	51201010604	INB0164_01	WABASH RIVER - UNNAMED TRIBUTARY	_	3 3		+			4A	-		4A	36					
UPPER WABASH	WELLS CO	51201010604	INB0164_01B	WABASH RIVER - UNNAMED TRIBUTARY	_	3 3														
UPPER WABASH	ADAMS CO	51201010604	INB0164_T1002	WABASH RIVER - UNNAMED TRIBUTARY		3 3														
UPPER WABASH	WELLS CO	51201010604	INB0164_T1003	RICE DITCH	_	3 3						_			\square		\perp			
UPPER WABASH UPPER WABASH	WELLS CO ADAMS CO	51201010604 51201010604	INB0164_T1004 INB0164_T1005	BREINER JOINT DITCH MOSER DITCH	_	3 3		+	 			-							 	
UPPER WABASH	ADAMS CO	51201010604	INB0164_T1006	MEYER LAKE OUTLET	_	3 3														
UPPER WABASH	ADAMS CO	51201010604	INB0164_T1007	WABASH RIVER - UNNAMED TRIBUTARY	_	3 3														
UPPER WABASH	WELLS CO	51201010604	INB0164_T1008	WABASH RIVER - UNNAMED TRIBUTARY	_	3 3		_				_								
UPPER WABASH UPPER WABASH	WELLS CO WELLS CO	51201010604 51201010604	INB0164_T1009 INB0164_T1010	WABASH RIVER - UNNAMED TRIBUTARY MARKLEY DITCH		3 3		-			++	-					++			
UPPER WABASH	WELLS CO	51201010604	INB0164_T1010	WABASH RIVER - UNNAMED TRIBUTARY	_	3 3														
UPPER WABASH	WELLS CO	51201010701	INB0171_01	ROCK CREEK	5A	5A 3					5A		5A							
UPPER WABASH	WELLS CO	51201010702	INB0172_01	MOSSBURG DITCH	_	3 3														
UPPER WABASH UPPER WABASH	HUNTINGTON CO HUNTINGTON CO	51201010702 51201010702	INB0172_T1004 INB0172_T1004A	STEVENS DITCH STEVENS DITCH - UNNAMED TRIBUTARY	3	3 3		+		+ +	++	-			++-				 	
UPPER WABASH	HUNTINGTON CO	51201010702	INB0172_T1004A	PALMER DITCH		3 3		+		+ +	++	+		-						
UPPER WABASH	WELLS CO	51201010702	INB0172_T1006	CLARK DITCH	3	3 3														
UPPER WABASH	CLINTON CO	51201070303	INB0733_T1003	STUMP DITCH	_	2 3							4A							
UPPER WABASH UPPER WABASH	WELLS CO WELLS CO	51201010703 51201010703	INB0173_01A INB0173_T1005	ROCK CREEK - UNNAMED TRIBUTARY JAMISON DITCH		3 3		+	+	+	++	+		_	++-	\vdash	+	-		
UPPER WABASH	WELLS CO	51201010703	INB0173_T1005	NEFF DITCH	_	3 3		+	 	++	+	+		_	 	++	+	-	 	
UPPER WABASH	WELLS CO	51201010703	INB0173_T1007	STITES DITCH	_	3 3														
UPPER WABASH	WELLS CO	51201010703	INB0173_T1008	SPAKE DITCH	_	3 3														
UPPER WABASH UPPER WABASH	WELLS CO WELLS CO	51201010703 51201010703	INB0173_T1009 INB0173_T1010	ROCK CREEK - UNNAMED TRIBUTARY WYLEY DITCH	_	3 3		+	+	+	++	+		_	++-	\vdash	+	-		
UPPER WABASH	CLINTON CO	51201010703	INB0173_11010 INB0734 03	WILDCAT CREEK, SOUTH FORK		3 5		+	 	+ +	+	+	4A	_	5B	++	++		 	
UPPER WABASH	HUNTINGTON CO	51201010704	INB0174_02	ROCK CREEK	_	3 5									5B					
UPPER WABASH	WELLS CO	51201010704	INB0174_T1006	WHITELOCK DITCH	_	3 3														
UPPER WABASH	WELLS CO	51201010704	INB0174_T1007	REDDING DITCH	_	3 3		_	 	+	++	+	\vdash	-	 	++	+			
UPPER WABASH UPPER WABASH	HUNTINGTON CO HUNTINGTON CO	51201010704 51201010704	INB0174_T1008 INB0174_T1009	RCOK CREEK - UNNAMED TRIBUTARY ELKENBERRY DITCH	_	3 3		+	 	+ +	+	+	 	-	5B	+	+		 	
UPPER WABASH	WELLS CO	51201010704	INB0174_11003	WABASH RIVER	_	4A 5					4A			4A						
UPPER WABASH	WELLS CO	51201010801	INB0181_T1001	WABASH RIVER - UNNAMED TRIBUTARY	_	3 3														
UPPER WABASH	WELLS CO	51201010801	INB0181_T1002	MARKLEY DITCH	_	3 3		_	+	+	+	+	\vdash		+		+			
UPPER WABASH UPPER WABASH	WELLS CO WELLS CO	51201010801 51201010801	INB0181_T1003 INB0181_T1004	WABASH RIVER - UNNAMED TRIBUTARY JOHNS CREEK	_	3 3		+	 	+ +	+	+	 	-	 		+		 	
UPPER WABASH	WELLS CO	51201010801	INB0181_11004	WABASH RIVER		4A 2		+	 	+ +	4A	+		4A	 		++		 	
UPPER WABASH	WELLS CO	51201010802	INB0182_01A		3	3 3														
UPPER WABASH	WELLS CO	51201010802	INB0182_T1001		_	3 3			+	\perp	$\perp \perp \perp$				+		\perp			
UPPER WABASH UPPER WABASH	WELLS CO WELLS CO	51201010802 51201010802	INB0182_T1001A INB0182_T1002	HALLS CREEK	_	3 3		+	+ + +	+	++	+		_	+		+		 	
UPPER WABASH	WELLS CO	51201010802	INB0182_11002 INB0182_T1003	I I I I I I I I I I I I I I I I I I I	_	3 3		+	 	+ +	+	+		-	 		++			
OFFLIN WADASH	WLLL3 CO	21201010002	1114D0105 11002	<u>I</u>	3	J 5				\perp										

BASIN	COUNTY	HYDROLOGIC UNIT CODE	ASSESSMENT UNIT ID	ASSESSMENT UNIT NAME	/,	Suricity see	St. J. S. L.	STANGE OF STANGE	A STREET STREET	A COST OF STATE OF ST	3/ 3/ 3/ 3/ 3/ 3/ 3/ 3/		et conti		COMMUNICATION OF THE PROPERTY		LEST IS OF	Julie Co	ORES PARTS	A SEPTION OF SEPTION O	CA THE CONTROL OF THE
UPPER WABASH	WELLS CO	51201010802	INB0182_T1004		3	3	3			$\perp \perp$	_	\perp									
UPPER WABASH	WELLS CO	51201010802	INB0182_T1005	POWER DITCH	_	3	3	+	-+-	+	_	+ +	+		_			+ + -	+		
UPPER WABASH UPPER WABASH	WELLS CO WELLS CO	51201010802 51201010803	INB0182_T1006 INB0183 03	DOWTY DITCH WABASH RIVER	3	3 4A	2	-	-+-	+	-	4A	+	-+-	4A		_		+		
UPPER WABASH	WELLS CO	51201010803	INB0183_03	FLEMMING DITCH	3	3	3	+ +		+ +	+	44	+ +		44		-	+ +			
UPPER WABASH	WELLS CO	51201010803	INB0183 T1002	BENDER DITCH	3	3	3					1						1 1			
UPPER WABASH	WELLS CO	51201010803	INB0183_T1003	LESH DITCH	3	3	3														
UPPER WABASH	HUNTINGTON CO	51201010804	INB0184_01	WABASH RIVER	4A	4A	2					4A			4A						
UPPER WABASH	WELLS CO	51201010804	INB0184_T1001	GRIFFIN DITCH	2	3	3		\perp						_						
UPPER WABASH	HUNTINGTON CO	51201010804	INB0184_T1002	WABASH RIVER - UNNAMED TRIBUTARY	3	3	3		-			 	+ +		_						
UPPER WABASH	WELLS CO	51201010901	INB0191_01	EIGHTMILE CREEK	3	3	3	-		+	_		+ +	++	-	+	_				
UPPER WABASH UPPER WABASH	WELLS CO WELLS CO	51201010901 51201010901	INB0191_T1001 INB0191_T1002	PIGEON NUMBER TWO DITCH MAPLE CREEK	3	3	3	+		+ +	-	+ + -	+ +		+	 		+ +			
UPPER WABASH	WELLS CO	51201010901	INB0191_T1002	MAPLE CREEK - UNNAMED TRIBUTARY	3		3	+ +		+ +	+	+ +	+ +		+		-	+ +			
UPPER WABASH	WELLS CO	51201010902	INB0192 01	EIGHTMILE CREEK	5A		3					5A	1 1	5A	1						
UPPER WABASH	WELLS CO	51201010902	INB0192_T1001	EIGHTMILE NUMBER TWO DITCH	3	3	3														
UPPER WABASH	WELLS CO	51201010902	INB0192_T1002	MELLOT DITCH	3		3														
UPPER WABASH	WELLS CO	51201010902	INB0192_T1003	HUNTER DRAIN	3	3	3														
UPPER WABASH	WELLS CO	51201010903	INB0193_01	EIGHTMILE CREEK	3			\vdash	\longrightarrow	+	\bot	\vdash	\perp	\bot		+		\bot	1		
UPPER WABASH	WELLS CO	51201010903	INB0193_01A	EIGHTMILE CREEK - UNNAMED TRIBUTARY	_	3		+	-	+	_		+		_		_	+ +	-		
UPPER WABASH	WELLS CO	51201010903	INB0193_01B	EIGHTMILE CREEK - UNNAMED TRIBUTARY	3		3	-	-+-	+	_		+	-+-+	_	+++	_	++-	-		
UPPER WABASH UPPER WABASH	WELLS CO WELLS CO	51201010903 51201010903	INB0193_02 INB0193_T1001	BIG CREEK EIGHTMILE CREEK - UNNAMED TRIBUTARY	3		3		++-	+ +	-	+ +	+ +		+	 		+ +			
UPPER WABASH	WELLS CO	51201010903	INB0193_T1001	EIGHTMILE CREEK - UNNAMED TRIBUTARY	3		3			1 1		1 1	1 1								
UPPER WABASH	WELLS CO	51201010903	INB0193_T1003	EIGHTMILE CREEK - UNNAMED TRIBUTARY			3						1 1		1						
UPPER WABASH	ALLEN CO	51201010904	INB0194_01		5A	3	3							5A							
UPPER WABASH	ALLEN CO	51201010904	INB0194_T1001	JOHNSON DITCH	3	3	3														
UPPER WABASH	ALLEN CO	51201010904	INB0194_T1002	WITZGALL DITCH	_	-	3														
UPPER WABASH	ALLEN CO	51201010904	INB0194_T1003	EIGHTMILE CREEK - UNNAMED TRIBUTARY			3	\vdash		\perp											
UPPER WABASH	ALLEN CO	51201010904	INB0194_T1004	EIGHTMILE CREEK - UNNAMED TRIBUTARY	3	3	3	-	++-		_		+	54	_	+					
UPPER WABASH UPPER WABASH	ALLEN CO ALLEN CO	51201010904 51201010904	INB0194_T1005 INB0194_T1006	EIGHTMILE CREEK - UNNAMED TRIBUTARY	5A	3	3	-	-+-	+	-	+ +	+	5A	+		_		+		
UPPER WABASH	ALLEN CO	51201010904	INB0194_T1007	EIGHTMILE CREEK - UNNAMED TRIBUTARY	3	3	3	+ +		+ +	+	+ +	+ +		+		-	+ +			
UPPER WABASH	ALLEN CO	51201011001	INB01A1_01	SEEGAR DITCH	5A		3				5A	5A	1 1		1						
UPPER WABASH	ALLEN CO	51201011001	INB01A1_T1001	SEEGAR DITCH - UNNAMED TRIBUTARY	3	5A	3					5A									
UPPER WABASH	ALLEN CO	51201011001	INB01A1_T1002	SEEGAR DITCH - UNNAMED TRIBUTARY	3	5A	3					5A									
UPPER WABASH	ALLEN CO	51201011001	INB01A1_T1003	SEEGAR DITCH - UNNAMED TRIBUTARY	3		3		\perp												
UPPER WABASH	ALLEN CO	51201011001	INB01A1_T1004	SEEGAR DITCH - UNNAMED TRIBUTARY	3		3	-	-+-				+	-+-	_	+					
UPPER WABASH	ALLEN CO ALLEN CO	51201011001 51201011002	INB01A1_T1005 INB01A2 02	FELGER DITCH ABOITE CREEK	3	3	3	-		+ +		 	+ +		+			+ +			
UPPER WABASH UPPER WABASH	ALLEN CO	51201011002	INB01A2_02 INB01A2_02A	ABOITE CREEK - UNNAMED TRIBUTARY	_	3	-	-	++-	+ +	-		+ +		+	 		+ +			
UPPER WABASH	ALLEN CO	51201011002	_	BEAL TAYLOR DITCH	_	3				1 1		1 1	1 1								
UPPER WABASH	ALLEN CO	51201011002		ABOITE CREEK - UNNAMED TRIBUTARY	_	3							1 1		+						
UPPER WABASH	ALLEN CO	51201011002		SQUAW CREEK		3															
UPPER WABASH	ALLEN CO	51201011003	INB01A3_02	ROBINSON CREEK	3	3	3														
UPPER WABASH	ALLEN CO	51201011003	INB01A3_T1002	BRINDLE DITCH	_	3			$\bot\bot$	\perp	-	\perp	\perp	\perp		+		\perp			
UPPER WABASH	ALLEN CO	51201011003	INB01A3_T1003	ROBINSON CREEK - UNNAMED TRIBUTARY	_	3		\vdash	-	+	$-\!\!\!\!+\!\!\!\!\!-$	\vdash	+	-+	+-	 		+	+		
UPPER WABASH UPPER WABASH	ALLEN CO ALLEN CO	51201011003 51201011003	INB01A3_T1004 INB01A3_T1005	ROBINSON CREEK - UNNAMED TRIBUTARY ROBINSON CREEK - UNNAMED TRIBUTARY	_	3		\vdash	-+-	++	-	+-	+		+	 		+	+		
UPPER WABASH	ALLEN CO	51201011003	INB01A3_11005	LITTLE RIVER		3		\vdash	++	+ +	+	+ +	+	++	+	+ + +	-	+ +	+		
UPPER WABASH	ALLEN CO	51201011004		MCCULLOUGH DITCH NUMBER FOUR		3			 	+ +	+	 	1 1		+	 	_	+ +	1		
UPPER WABASH	ALLEN CO	51201011004	_	LITTLE RIVER - UNNAMED TRIBUTARY	_	3			 	1 1	\neg		1 1		1	 		1			
UPPER WABASH	ALLEN CO	51201011004	INB01A4_T1008	LITTLE RIVER - UNNAMED TRIBUTARY	3	3	3														
UPPER WABASH	ALLEN CO	51201011004	INB01A4_T1009	FLAUGH DITCH	_	3		\Box		$\perp \top$											
UPPER WABASH	ALLEN CO	51201011004	INB01A4_T1010	DURNELL DITCH		3			$\bot\bot$	\perp	-	\perp	\perp	\perp		+		\perp			
UPPER WABASH	ALLEN CO	51201011004	INB01A4_T1011	MCCULLOUGH DITCH NUMBER ONE - UNNAMED TRIBUTARY	_	3		\vdash	-	+	$-\!\!\!\!+\!\!\!\!-$	+-	+	-+	+	 	-	+	+		
UPPER WABASH	ALLEN CO	51201011004	INB01A4_T1012	MCCULLOUGH DITCH NUMBER ONE	_	3		\vdash	-+-	+ +	-	 	+		+	+ + + +		+	+		
UPPER WABASH UPPER WABASH	ALLEN CO ALLEN CO	51201011004 51201011004	INB01A4_T1012A INB01A4_T1013	MCCULLOUGH DITCH NUMBER ONE - UNNAMED TRIBUTARY MCCULLOUGH DITCH NUMBER ONE - UNNAMED TRIBUTARY	_	3		 	- - 	+ +	-	+ + -	+	++	+	 		+ +	+		
UPPER WABASH	ALLEN CO	51201011004	INB01A4_T1013	MCCULLOUGH DITCH NUMBER ONE - UNNAMED TRIBUTARY	_	3				+ +	\dashv	 	+	- - -	+	 		+ + -	+		
UPPER WABASH	ALLEN CO	51201011004	INB01A4_T1015	MCCULLOUGH DITCH NUMBER ONE - UNNAMED TRIBUTARY	_	3			 	+ +	+	 	1 1		+	 	_	+ +	1		
UPPER WABASH	ALLEN CO	51201011004	INB01A4_T1016	MCCULLOUGH DITCH NUMBER ONE - UNNAMED TRIBUTARY	_	3							1 1								
UPPER WABASH	ALLEN CO	51201011004	INB01A4_T1017	LITTLE RIVER - UNNAMED TRIBUTARY	3	3	3				_1										
UPPER WABASH	HUNTINGTON CO	51201011005	INB01A5_03		_	5A						5A									
UPPER WABASH	HUNTINGTON CO	51201011005		BIG INDIAN CREEK	_	5A		\vdash	\bot	$\perp \perp$		5A	\bot	5A				+	1		
UPPER WABASH	HUNTINGTON CO	51201011005	INB01A5_T1008	LITTLE INDIAN CREEK	3	3	3														

								/ 	st.						COMMUNIT		ATER	\ \\ \tag{kt}	/ \$2/.	240 to	\$\$\\\\\\\\\\\\\\\\\\\\\\\\\\\\\\\\\\\\
BASIN	COUNTY	HYDROLOGIC UNIT CODE	ASSESSMENT UNIT ID	ASSESSMENT UNIT NAME	/	CURTICITE S	St. 131	MATER	Sundand Children Co.	SO SON	SIGNIT OF	2014 ON (estel Has	to and the state of the state o	OF SOLIE	Self OF SE			ich sig		Light Rich Services
UPPER WABASH	HUNTINGTON CO	51201011006	INB01A6_01	LITTLE RIVER	_	3	3														
UPPER WABASH	HUNTINGTON CO	51201011006	INB01A6_T1001	LITTLE RIVER - UNNAMED TRIBUTARY	_	3	3	_	+ + +			FA	+	FA	+				_		
UPPER WABASH UPPER WABASH	HUNTINGTON CO HUNTINGTON CO	51201011006 51201011006	INB01A6_T1002 INB01A6_T1003	CALF CREEK LITTLE RIVER - UNNAMED TRIBUTARY	_	5A 3		-	+ + +	-		5A	+ +	5A	+ +	+ + +				 	
UPPER WABASH	HUNTINGTON CO	51201011006	INB01A6_T1004	COW CREEK	_	3							1 1		1 1						
UPPER WABASH	WELLS CO	51201011101	INB01B1_01	FLAT CREEK	3	3	3														
UPPER WABASH	WELLS CO	51201011101	INB01B1_02		_	3		_						\perp	\perp						
UPPER WABASH	WELLS CO	51201011101	INB01B1_T1001	FLAT CREEK - UNNAMED TRIBUTARY	_	3		-	+ + +	_			+ +	+	+				-		
UPPER WABASH UPPER WABASH	HUNTINGTON CO HUNTINGTON CO	51201011101 51201011101	INB01B1_T1002 INB01B1_T1003	FLAT CREEK - UNNAMED TRIBUTARY FLAT CREEK - UNNAMED TRIBUTARY	_	3		_	+ + +	_			+ +	+	+			+ +			
UPPER WABASH	HUNTINGTON CO	51201011101	INB01B1_T1004	FLAT CREEK - UNNAMED TRIBUTARY	_	3							1 1		1 1						
UPPER WABASH	HUNTINGTON CO	51201011101	INB01B1_T1005	FLAT CREEK - UNNAMED TRIBUTARY	3	3	3														
UPPER WABASH	HUNTINGTON CO	51201011102	INB01B2_01	LITTLE RIVER	_	3															
UPPER WABASH	HUNTINGTON CO	51201011102	INB01B2_02	BULL CREEK	_		3	-	+ + +	_			+ +	+	+				-		
UPPER WABASH UPPER WABASH	HUNTINGTON CO HUNTINGTON CO	51201011102 51201011102	INB01B2_T1001 INB01B2_T1002	LITTLE RIVER - UNNAMED TRIBUTARY LITTLE RIVER - UNNAMED TRIBUTARY		3	3	\dashv	+ + +	\dashv	+	 	+	++	++	- - - 	-+			 	
UPPER WABASH	HUNTINGTON CO	51201011102	INB01B2_T1002	LITTLE RIVER - UNNAMED TRIBUTARY	_	3	-	\dashv	+ + +	$\neg \vdash$			+	++	+	 	_		+	 	
UPPER WABASH	HUNTINGTON CO	51201011102	INB01B2_T1004	BECK DITCH	3	3	3														
UPPER WABASH	HUNTINGTON CO	51201011102	INB01B2_T1005	NORTH BECK DITCH	_	3	3								\perp						
UPPER WABASH	HUNTINGTON CO	51201011103	INB01B3_01	LITTLE RIVER	_	5A	3	_	+			5A	+ +		5A						
UPPER WABASH UPPER WABASH	HUNTINGTON CO HUNTINGTON CO	51201011103 51201011103	INB01B3_T1001 INB01B3_T1002	MUD CREEK LITTLE RIVER - UNNAMED TRIBUTARY	_	5A 3	3	_	+ + +			5A	+	5A	+			+ +	_	 	
UPPER WABASH	HUNTINGTON CO	51201011103	INB01B3_T1002	LITTLE RIVER - UNNAMED TRIBUTARY	_	3		_	+ + +				1 1		+ +			+ +			
UPPER WABASH	HUNTINGTON CO	51201011104	INB01B4_03	LITTLE RIVER	_	3	3						1 1								
UPPER WABASH	HUNTINGTON CO	51201011104	INB01B4_T1001	INLET TO CLAIR LAKE	_	3															
UPPER WABASH	HUNTINGTON CO	51201011104	INB01B4_T1002	RABBIT RUN		3		_	+				+ +	+	+						
UPPER WABASH UPPER WABASH	HUNTINGTON CO HUNTINGTON CO	51201011104 51201011201	INB01B4_T1003 INB01C1 01	FLINT CREEK WEST BRANCH CLEAR CREEK	_	3 5A		_	+	_		5A	+ +	+	5A			+ +			
UPPER WABASH	HUNTINGTON CO	51201011201	INB01C1_01	BROWN DITCH	_	3			+ + +	-		JA	+ +		JA						
UPPER WABASH	WHITLEY CO	51201011201	INB01C1_T1001	LEE DITCH	_	3							1 1								
UPPER WABASH	HUNTINGTON CO	51201011201	INB01C1_T1002	VERDRICK DITCH	3	3	3														
UPPER WABASH	HUNTINGTON CO	51201011202	INB01C2_03	CLEAR CREEK	_	3		_	+	_			+	+	+				_		
UPPER WABASH UPPER WABASH	HUNTINGTON CO HUNTINGTON CO	51201011202 51201011202	INB01C2_04 INB01C2_T1001	CLEAR CREEK CLEAR CREEK - UNNAMED TRIBUTARY		3	3	_	+				+		+++		-		-		
UPPER WABASH	HUNTINGTON CO	51201011202	INB01C2_T1001	CLEAR CREEK - UNNAMED TRIBUTARY	_	3		_	+ + +				1 1		+ +						
UPPER WABASH	HUNTINGTON CO	51201011202	INB01C2_T1003	CLEAR CREEK - UNNAMED TRIBUTARY	_	3							1 1								
UPPER WABASH	HUNTINGTON CO	5120106040080	INB01C2_T1004		_		3														
UPPER WABASH	HUNTINGTON CO	51201011202	INB01C2_T1005	CLEAR CREEK - UNNAMED TRIBUTARY	_		3	_	+	_		-	+	\perp							
UPPER WABASH UPPER WABASH	HUNTINGTON CO HUNTINGTON CO	5120106050070 51201011301	INB01D1_03 INB01D1 T1002	WABASH RIVER - UNNAMED TRIBUTARY	5A	5A 3	3	_	+			5A	+		5A		-		-		
UPPER WABASH	HUNTINGTON CO	51201011301	INB01D1_T1002	WABASH RIVER - UNNAMED TRIBUTARY		3		_	+ + +				1 1		+ +						
UPPER WABASH	HUNTINGTON CO	51201011301	INB01D1_T1004	WABASH RIVER - UNNAMED TRIBUTARY	_	3							1 1		1 1						
UPPER WABASH	HUNTINGTON CO	51201011301	INB01D1_T1005	WABASH RIVER - UNNAMED TRIBUTARY	_	3															
UPPER WABASH	HUNTINGTON CO	51201011301	INB01D1_T1006	TAH KUN WAH CREEK	_	3			+++	_		\vdash	+	+	++	-	-	++		 	
UPPER WABASH UPPER WABASH	HUNTINGTON CO WABASH CO	51201011301 51201011302	INB01D1_T1007 INB01D2 02	WABASH RIVER - UNNAMED TRIBUTARY SILVER CREEK	_	3 5A		+	+ + +	+	+	5A	+	+	++	-+	+	+	+	 	
UPPER WABASH	WABASH CO	51201011302	INB01D2_02 INB01D2_T1003	SILVER CREEK - UNNAMED TRIBUTARY	_	3		\dashv	+ + +	\dashv		JA	+	 	+	- - - 				 	
UPPER WABASH	WABASH CO	51201011302	INB01D2_T1004	SILVER CREEK - UNNAMED TRIBUTARY		3															
UPPER WABASH	WABASH CO	51201011302		SILVER CREEK - UNNAMED TRIBUTARY	_	3															
UPPER WABASH	WABASH CO	51201011302		SILVER CREEK - UNNAMED TRIBUTARY		3		-	++				+	+	+	-		+			
UPPER WABASH UPPER WABASH	WABASH CO HUNTINGTON CO	51201011302 51201011302	INB01D2_T1007 INB01D2_T1008	SILVER CREEK - UNNAMED TRIBUTARY NEIMAN CREEK	_	3 5A		_	+			5A	+		+++		-		-		
UPPER WABASH	HUNTINGTON CO	51201011302	INB01D2_11008	WABASH RIVER	_	4A 5		\dashv	+ + +	-		4A	+	5A	4A	5B	_			 	
UPPER WABASH	HUNTINGTON CO	51201011303	INB01D3_02	WABASH RIVER	_	4A 5						4A	1		4A	5B					
UPPER WABASH	HUNTINGTON CO	51201011303	INB01D3_03	WABASH RIVER	_	. 4A 5						4A			4A	5B					
UPPER WABASH	HUNTINGTON CO	51201011303	INB01D3_T1001	WABASH RIVER - UNNAMED TRIBUTARY	_	3			+++	_		\vdash	+	+	++	-	-	++		 	
UPPER WABASH UPPER WABASH	HUNTINGTON CO HUNTINGTON CO	51201011303 51201011303	INB01D3_T1002 INB01D3_T1003	WABASH RIVER - UNNAMED TRIBUTARY WABASH RIVER - UNNAMED TRIBUTARY	_	3		+	++	_	-	\vdash	++	+	++	-	+	++	+	 	
UPPER WABASH	HUNTINGTON CO	51201011303	INB01D3_11003	WABASH RIVER - UNNAMED TRIBUTARY	_	3		\dashv	+ + +	\dashv			+ +	++	+	- - - 	-+	+ +		 	
UPPER WABASH	HUNTINGTON CO	51201011303	INB01D3_T1005	WABASH RIVER - UNNAMED TRIBUTARY	_	3		\neg	1	\dashv			+ +	\dashv	+ +					 	
UPPER WABASH	HUNTINGTON CO	51201011303	INB01D3_T1006	WABASH RIVER - UNNAMED TRIBUTARY	_	3															
UPPER WABASH	HUNTINGTON CO	51201011304	INB01D4_01	LOON CREEK	_	3		\perp	1 [_	\Box		+	\perp	1				_		
UPPER WABASH UPPER WABASH	WABASH CO HUNTINGTON CO	5120101140030 51201011305	INB01D5_01 INB01D5_T1001	WABASH RIVER - UNNAMED TRIBUTARY		4A 5		+	+ + +	+	+	4A	+	+	4A	5B	-			 	
UPPER WABASH	HUNTINGTON CO	51201011305	INB01D5_11001 INB01D5_T1002	WABASH RIVER - UNNAMED TRIBUTARY	_	3		+	+++	-			+	++	+		-	+	+	 	
UPPER WABASH	HUNTINGTON CO	51201011305	INB01D5_T1003	WABASH RIVER - UNNAMED TRIBUTARY	_	3		\neg	+ + +				1 1		+ +					 	
5 2 17/10/10/1			120225_12003			, ,			1 1 1												

		HYDROLOGIC UNIT CODE	ASSESSMENT UNIT ID	ASSESSMENT UNIT NAME	\ \	divirigité de la	St. 15t St. Out.	SALC MATE	Superit Superit	de Cride C	sed dod		EER LORIN	SY REFERENCE	Control Con	ACT OF SECOND	KIE /		\$2 \ 2\ \ \ \ \ \ \ \ \ \ \ \ \ \ \ \ \		ST LEW
			_	WABASH RIVER - UNNAMED TRIBUTARY	3	3	3								+ +						
	UNTINGTON CO		_	WABASH RIVER - UNNAMED TRIBUTARY	_	3	3			_			-		+ +						
	UNTINGTON CO UNTINGTON CO		_	WABASH RIVER - UNNAMED TRIBUTARY WABASH RIVER - UNNAMED TRIBUTARY	_		3					+ +	+		+ +	+ +					
	UNTINGTON CO		_	WABASH RIVER - UNNAMED TRIBUTARY	3	3	3														
UPPER WABASH WA	ABASH CO	51201011305	INB01D5_T1009	WABASH RIVER - UNNAMED TRIBUTARY	3	3	3														
	UNTINGTON CO			WABASH RIVER - UNNAMED TRIBUTARY	3	3	3														
	UNTINGTON CO		INB01D5_T1010	WABASH RIVER - UNNAMED TRIBUTARY	3	3	3								 						
	ABASH CO ABASH CO		INB01E1_01 INB01E1 T1001	WABASH RIVER RAGER CREEK	4A	4A 5	iB e			_		4A	-		4A	5B				- 	
			INB01E1_T1001	LARGO CREEK	3	3	3						_		+ +				+		
			INB01E1 T1003	WABASH RIVER - UNNAMED TRIBUTARY	3	3	3														
UPPER WABASH WA	ABASH CO	51201011401	INB01E1_T1003A	WABASH RIVER - UNNAMED TRIBUTARY	3	3	3														
			_	WABASH RIVER - UNNAMED TRIBUTARY	3	3	3														
			_	WABASH RIVER - UNNAMED TRIBUTARY	3	3	3						\perp	\vdash	+				\vdash		
			_	ENYEART CREEK TREATY CREEK	3	-	3		+		\vdash	+	+	 	++	++-		+	+ +	- 	
			_	TREATY CREEK - UNNAMED TRIBUTARY	_		3	\vdash	+	_		+	+	 	++	++-	-	++-		+++	
			_	TREATY CREEK - UNNAMED TRIBUTARY		3	_			- -					+ +			+ + -		 	
			_	TREATY CREEK - UNNAMED TRIBUTARY	3	3	3														
UPPER WABASH WA	ABASH CO	51201011402	INB01E2_T1004	TREATY CREEK - UNNAMED TRIBUTARY	3	3	3														
			_	TREATY CREEK - UNNAMED TRIBUTARY		-	3														
			_	TREATY CREEK - UNNAMED TRIBUTARY	3	-	3		\rightarrow	_			_		+						
			_	TREATY CREEK - UNNAMED TRIBUTARY TREATY CREEK - UNNAMED TRIBUTARY	3		3		+	_		+++	-		+				+		
			_	TREATY CREEK - UNNAMED TRIBUTARY		3	3			_		+ +			+ +						
			_	TREATY CREEK - UNNAMED TRIBUTARY	_	3	3														
UPPER WABASH WA			INB01E2_T1011	STONE CREEK	3	3	3														
			_	WABASH RIVER		4A 5	БВ					4A			4A	5B					
			_	ROSS RUN	3	3	3								\perp						
			INB01E3_T1002 INB01E3_T1003	WABASH RIVER - UNNAMED TRIBUTARY WABASH RIVER - UNNAMED TRIBUTARY	3	3	3			_			-		+ +						
			INB01E3_11003	WABASH RIVER - UNNAMED TRIBUTARY	3	3	3								+ +				+		
			INB01E3_T1005	BURR CREEK	3	3	3														
UPPER WABASH WA	ABASH CO	51201011403	INB01E3_T1006	WABASH RIVER - UNNAMED TRIBUTARY	3	3	3														
			INB01E3_T1007	WABASH RIVER - UNNAMED TRIBUTARY	3	3	3														
			_	MILL CREEK		3	3			_			_	54	+						
			INB01E4_T1001 INB01E4 T1002	RIDGEWAY CREEK RIDGEWAY CREEK - UNNAMED TRIBUTARY	5A 5A		3			_				5A 5A	+ +						
				WABASH RIVER	4A		iB .					4A		37	4A	5B					
UPPER WABASH WA	ABASH CO	51201011405	INB01E5_01A	WABASH RIVER - UNNAMED TRIBUTARY	3	3	3														
		51201011405	INB01E5_01B	WABASH RIVER - UNNAMED TRIBUTARY	3	3	3														
				CHARLEY CREEK		3									\perp						
				HELM CREEK WABASH RIVER - UNNAMED TRIBUTARY		3			+			+	+	 	++	++-		++-	+ +	- 	
			_	KOONTZ DITCH		3		-	++	+	 	++			+ +	+ + -	_	+ + -	+ +	 	
				PEEBLES DITCH		3				+					+ +	+ + -		+ + -		 	
				STAUFFER DITCH		3															
				KENTNER CREEK		3									$\perp \perp$				\Box		
				WABASH RIVER		4A 5			-			4A	\perp	\vdash	4A	5B		+	\vdash	-	
			· · · -	CARLIN BRANCH CARLIN BRANCH - UNNAMED TRIBUTARY		3	_			_			+	\vdash	+	+ + -		+ +	+	- 	
				UNGER DITCH		3		-		_		+	+	 	++	++-	-	++-	+	++++	
				ENGLEMAN CREEK		3									1			 		1 1 1	
				ENGLEMAN CREEK - UNNAMED TRIBUTARY		3															
			INB01E6_T1004	WABASH RIVER - UNNAMED TRIBUTARY		3			-		\perp	\perp	\Box	\vdash	+	\perp		\perp		$\overline{}$	
			_	SCHROM CREEK		3			-		\vdash	+	+	 	++	+		+	1		
			INB01E6_T1006 INB01E7 01	GILBERT BRANCH WABASH RIVER		3 4A 5		-	+	_	 	4A	+	 	4A	5B	-+	++-	+	- 	
				ASHER BRANCH		3			+			70		 	-1/1	1 30		+ + -		- 	
				WABASH RIVER - UNNAMED TRIBUTARY		3			_						<u> </u>						
				DANIEL CREEK		3															
				WABASH RIVER - UNNAMED TRIBUTARY		3			\perp	$-\!\!\!\!+\!\!\!\!\!-$	\vdash	\bot	\perp	\vdash	+	\bot		+			
				SCHROCK CREEK		3			-	-	\vdash	+	+		+	+		+ + -	+		
				PIPE CREEK SIMS FRANKLIN DITCH		3				-	 	++-	+	 	+ +	+ + -	-	+ + -		- 	

BASIN	COUNTY	HYDROLOGIC UNIT CODE	ASSESSMENT UNIT ID	ASSESSMENT UNIT NAME		Jet	S. J. 15t.	THOM IS .	1 1 1 1 1 1 1 1 1 1 1 1 1 1 1 1 1 1 1	SOTION OF		, steel	guti Sedi	CONNECT CONTROL		durite /	Sur Indi		* *		\$\\\\\\\\\\\\\\\\\\\\\\\\\\\\\\\\\\\\\
						NATH CRE		S Sty	STRUCKTI STOP		AN SOLAL	>\#\\	AND		The strike of		//	///	/ 2 <u>1</u> /	"////	
UPPER WABASH	GRANT CO	5120104070010	INB01F2 01	PIPE CREEK	5A	3 3	\$\frac{\sqrt{\sq}}}}}}}\sqrt{\sqrt{\sqrt{\sq}}}}}}}}\signtiles}}\sqrt{\sqrt{\sq}}}}}}}}}}}}}}}}}}}}}}}}}}}}}}}}}}}}	by/	×7 07 07	0/ 6	/ 8/ 4/		5A 5A	40/ 4		~ /				f + f + f	
UPPER WABASH	GRANT CO	5120104070070	INB01F2_T1001	TAYLOR CREEK	_	3 3															
UPPER WABASH	HOWARD CO	51201011503	INB01F3_01	LITTLE PIPE CREEK	_	3 3		_	\bot		\rightarrow										
UPPER WABASH UPPER WABASH	HOWARD CO GRANT CO	51201011503 51201011503	INB01F3_02 INB01F3 T1001	LITTLE PIPE CREEK WIMMER DITCH	_	3 3		+	+ + +		+		+ + +		 	1	+ +			 	
UPPER WABASH	MIAMI CO	51201011504	INB01F4_01	HONEY CREEK	_	5A 3					5A		5A								
UPPER WABASH	МІАМІ СО	51201011504	INB01F4_T1001	SUGAR CREEK	_	3 3															
UPPER WABASH	MIAMI CO	51201011505	INB01F5_01	PIPE CREEK	_	3 3 5A 2		+			5A	_	+	_			+		+		
UPPER WABASH UPPER WABASH	MIAMI CO MIAMI CO	51201011505 51201011505	INB01F5_02 INB01F5_T1001	PIPE CREEK POTTER DITCH	_	3 3		-	+ + +		5A	-	+	-		+ +					
UPPER WABASH	MIAMI CO	51201011505	INB01F5_T1002	PIPE CREEK - UNNAMED TRIBUTARY	_	3 3															
UPPER WABASH	MIAMI CO	51201011505	INB01F5_T1003	WALNUT CREEK	_	3 3															
UPPER WABASH UPPER WABASH	MIAMI CO MIAMI CO	51201011506 51201011506	INB01F6_01 INB01F6 T1001	PIPE CREEK GRAFF DITCH	_	5A 2		+			5A 5A	_	+	_			+		+		
UPPER WABASH	MIAMI CO	51201011506	INB01F6_T1001	LESHER DITCH	_	5A 3		+			5A										
UPPER WABASH	MIAMI CO	51201011506	INB01F6_T1003	PIPE CREEK - UNNAMED TRIBUTARY	_	5A 3					5A										
UPPER WABASH	CASS CO	51201011507	INB01F7_01	PIPE CREEK	_	5A 5	В			\Box	5A	\Box	\bot \bot \bot		5B	$+ \top$					
UPPER WABASH UPPER WABASH	CASS CO	51201011507 51201011507	INB01F7_01A INB01F7_02	PIPE CREEK - UNNAMED TRIBUTARY PIPE CREEK	_	3 3	R	-	+ + +	+	+		+++	-	5B	+	+		+	+ + + +	
UPPER WABASH	MIAMI CO	51201011507	INB01F7_02 INB01F7 T1001	PIPE CREEK - UNNAMED TRIBUTARY	_	3 3		+	+ + +		++	-	+++	+	38	+			+	+ + + +	
UPPER WABASH	MIAMI CO	51201011507	INB01F7_T1002	PIPE CREEK - UNNAMED TRIBUTARY	_	3 3															
UPPER WABASH	CASS CO	51201011507	INB01F7_T1003	LITTLE DEER CREEK		3 3															
UPPER WABASH	MIAMI CO	51201011507	INB01F7_T1004	GOVERNMENT DITCH	_	3 3		_	 	\perp	\rightarrow	_	 	_		+			-	 	
UPPER WABASH UPPER WABASH	CASS CO	51201011507 51201011507	INB01F7_T1004A INB01F7_T1005	GOVERNMENT DITCH PIPE CREEK	_	3 3		+	+ + +		+		+ + +		5B	1	+ +			 	
UPPER WABASH	MIAMI CO	51201011601	INB01G1_01	LITTLE PIPE CREEK	_	3 3			1 1 1				5A								
UPPER WABASH	MIAMI CO	51201011601	INB01G1_T1007	LITTLE PIPE CREEK - UNNAMED TRIBUTARY	_	3 3															
UPPER WABASH	MIAMI CO	51201011601	INB01G1_T1008	SALEM DITCH	_	3 3		_			\rightarrow										
UPPER WABASH UPPER WABASH	MIAMI CO MIAMI CO	51201011601 51201011602	INB01G1_T1009 INB01G2 02	LITTLE PIPE CREEK - UNNAMED TRIBUTARY WABASH RIVER	_	3 3 4A 5		+	+ + +	+	4A	-	+ $+$ $+$	4A	5B	+			+	+ + + +	
UPPER WABASH	MIAMI CO	51201011602	INB01G2_02	WABASH RIVER		4A 5		+	 		4A		 	4A						 	
UPPER WABASH	MIAMI CO	51201011602	INB01G2_04	PRAIRIE DITCH	2	3 3	1														
UPPER WABASH	MIAMI CO	51201011602	INB01G2_04A	PRAIRIE DITCH - UNNAMED TRIBUTARY		3 3		_			\rightarrow										
UPPER WABASH UPPER WABASH	MIAMI CO MIAMI CO	51201011602 51201011602	INB01G2_04B INB01G2_T1003	PRAIRIE DITCH - UNNAMED TRIBUTARY WABASH RIVER - UNNAMED TRIBUTARY	_	3 3		+	+ + +		++	_	+++	_		+	-		+-		
UPPER WABASH	MIAMI CO	51201011602	INB01G2_T1003	SCHOOLMAN DITCH	_	3 3		+	 				 	+	1 1 1					 	
UPPER WABASH	MIAMI CO	51201011602	INB01G2_T1005	WABASH RIVER - UNNAMED TRIBUTARY	_	3 3	1														
UPPER WABASH	MIAMI CO	51201011602	INB01G2_T1006	PRAIRIE DITCH	_	3 3			\bot	\perp	\rightarrow										
UPPER WABASH UPPER WABASH	MIAMI CO MIAMI CO	51201011602 51201011602	INB01G2_T1006A INB01G2_T1007	PRAIRIE DITCH - UNNAMED TRIBUTARY PRAIRIE DITCH - UNNAMED TRIBUTARY	_	3 3		-	+ + +		+	_	+	_		+ +					
UPPER WABASH	MIAMI CO	51201011602	INB01G2_T1007	PRAIRIE DITCH - UNNAMED TRIBUTARY	_	3 3		_	+ + +		+		+ + +								
UPPER WABASH	MIAMI CO	51201011602	INB01G2_T1009	PRAIRIE DITCH - UNNAMED TRIBUTARY	_	3 3															
UPPER WABASH	MIAMI CO	51201011601	INB01G2_T1009A	PRAIRIE DITCH - UNNAMED TRIBUTARY	_	3 3															
UPPER WABASH UPPER WABASH	MIAMI CO MIAMI CO	51201011602 51201011602	INB01G2_T1010 INB01G2_T1011	PRAIRIE DITCH - UNNAMED TRIBUTARY PRAIRIE DITCH - UNNAMED TRIBUTARY	_	3 3		+	+++	+	++		+++	+		+	+		+	+ + + +	
UPPER WABASH	MIAMI CO	51201011602	INB01G2_T1011	PRAIRIE DITCH - UNNAMED TRIBUTARY	_	3 3		+	+ + +	+ +	++		+ + +	1	 	+ +	+ +	+	+		
UPPER WABASH	MIAMI CO	51201011602	INB01G2_T1013	PRAIRIE DITCH - UNNAMED TRIBUTARY	3	3 3															
UPPER WABASH	CASS CO	51201011603	INB01G3_01	WABASH RIVER	_	4A 5				-	4A		+	4A			\bot			$+$ $+$ $+$ \top	
UPPER WABASH UPPER WABASH	CASS CO CASS CO	51201011603 51201011603	INB01G3_02 INB01G3_03	WABASH RIVER WABASH RIVER		2 5 4A 5		+	+++	\dashv	4A	_	+ + +	4A 4A			+		+	+ + + +	
UPPER WABASH	MIAMI CO	51201011603	INB01G3_U3	RIFE CREEK	_	3 3		+	+ + +	+	77		+ + +	-t/1		+	+		+	+ + + +	
UPPER WABASH	MIAMI CO	51201011603	INB01G3_T1008	WABASH RIVER - UNNAMED TRIBUTARY	3	3 3	1														
UPPER WABASH	MIAMI CO	51201011603	INB01G3_T1009	LOWE DITCH	_	3 3			\Box	\bot	\Box					$\downarrow \downarrow$	\Box				
UPPER WABASH UPPER WABASH	CASS CO CASS CO	51201011603 51201011603	INB01G3_T1010 INB01G3_T1011	WABASH RIVER - UNNAMED TRIBUTARY WILLIAMS DITCH	_	3 3		+		\dashv	\rightarrow	_	+	+	+	+	-		+	+	
UPPER WABASH	CASS CO	51201011603	INB01G3_T1011 INB01G3_T1012	WABASH RIVER - UNNAMED TRIBUTARY	_	3 3		+	+++	\dashv	++	+	+ + +	+	 	++	+		+	+ + + +	
UPPER WABASH	CASS CO	51201011603	INB01G3_T1013	MINNOW CREEK	3	3 3	1	丄													
UPPER WABASH	CASS CO	51201011603	INB01G3_T1014	WABASH RIVER - UNNAMED TRIBUTARY	_	3 3			+	\bot	\bot \bot		+ $+$ $+$		+ $+$ $+$	+ I	$+\Box$			+ $+$ $+$ $+$ $+$	
UPPER WABASH UPPER WABASH	CASS CO CASS CO	5120106150040 5120106150040	INB01HD_T1001 INB01HD_T1002	CROMEY DITCH SIXBY DITCH	_	3 3		_	+++	+	+		+	-	+++	+	+		+	+ + + +	
UPPER WABASH	HUNTINGTON CO	5120106150040	INB01P1008 00	HUNTINGTON LAKE	_	3 5		+	+++	+	++	-	+ + +	+	5B	++	+		+	+ + + +	
UPPER WABASH	HUNTINGTON CO	5120106150050	INB01P1032_00	CLAIR LAKE	_	3 3		士													
UPPER WABASH	ADAMS CO	5120106150060	INB01P1035_00	RAINBOW LAKE	_	3 3															
UPPER WABASH UPPER WABASH	ADAMS CO ADAMS CO	5120106150060 5120106150080	INB01P1036_00	PINE LAKE MEYER LAKE	_	3 3		+	+	\dashv	+	_	+++	+		++	\dashv		+	+	
UPPER WABASH	WELLS CO	5120106150080	INB01P1037_00 INB01P1038 00	KUNKEL LAKE	_	3 3		+	+ + +	+	++	+	+ + +	+	 	++	++	+	+	+ + + +	
UPPER WABASH	WELLS CO	5120106150080	IIMR0151038 ⁷ 00	KUNKEL LAKE	3	3 2															

BASIN	COUNTY	HYDROLOGIC UNIT CODE	ASSESSMENT UNIT ID		/s	SET SECRET	St. Conf. Conf.	ALCO PROPERTY.	a support	S LANGE				cidulati in	1 1 1 1 1 1 1 1 1 1 1 1 1 1 1 1 1 1 1	ORRIVED SOLVED	E LEGITORE SELECTION OF THE PERSON OF THE PE			ide sky	arighted of	500 0 0 0 0 0 0 0 0 0 0 0 0 0 0 0 0 0 0	Str. Little Grand
UPPER WABASH	WELLS CO	5120106150080	INB01P1039_00	MOSER LAKE	3	3 3	3		_	+			\vdash	+				+ +	+	_			
UPPER WABASH UPPER WABASH	HUNTINGTON CO HUNTINGTON CO	5120106010010 5120106010080	INB01P1040_00 INB01P1041 00	TIMBER LAKE BIG BLUE LAKE	3	3 3	2		_					+					++	-			
UPPER WABASH	ALLEN CO	5120106020040	INB01P1043_00	COOK LOUGHEED WILDLIFE POND	-	3 3	3			+ +													
UPPER WABASH	ALLEN CO	5120106020060	INB01P1044_00	KEKINGO SHORES LAKE	3	3 3	3																
UPPER WABASH	ALLEN CO	5120106020080	INB01P1045_00	COVINGTON LAKE	3	3 3	3																
UPPER WABASH	WABASH CO	5120106050020	INB01P1047_00	FEARNOW LAKE	3	3 3	3							_		 		 	\perp				
UPPER WABASH UPPER WABASH	WABASH CO MIAMI CO	5120106060010 5120106120110	INB01P1048_00 INB01P1049 00	J. CAMBERLAIN POND FOX LAKE	3	3 3	5		_	+	_		 	-	-	\vdash		+ +	+	_			
UPPER WABASH	ADAMS CO	51201060120110	INB01P1050 00	DONNALLY LAKE	3	3 3	3	-	_	+ +					-	+ +		+ +	+	_			
UPPER WABASH	ADAMS CO	5120106010070	INB01P1051_00	LAKE OF THE WOODS	3	3 3	3																
UPPER WABASH	WELLS CO	5120106020050	INB01P1052_00	DECKER LAKE	3	3 3	3																
UPPER WABASH	HUNTINGTON CO	5120106010040	INB01P1053_00	HUNTINGTON COLLEGE LAKE	3	3 3	3		_					_					+	_			
UPPER WABASH UPPER WABASH	JAY CO JAY CO	51201020101 51201020101	INB0211_02 INB0211 T1011	SALAMONIE RIVER MADISON CREEK	3	3 3	2	+	-	++	+		++	\dashv		++		+	++		+ + +		
UPPER WABASH	JAY CO	51201020101	INB0211_11011 INB0211 T1013	MCLAUGHLIN DITCH		3 3	3	+	-	++		- -	+	\dashv	+	+	++-	+	++	+	+++	+	
UPPER WABASH	JAY CO	51201020101	INB0211_T1014	BAILEY DITCH	3	3 3																	
UPPER WABASH	JAY CO	51201020102	INB0212_02	LITTLE SALAMONIE RIVER	5A	3 2	2							5A									
UPPER WABASH	JAY CO	51201020102	INB0212_T1009	LITTLE SALAMONIE RIVER - UNNAMED TRIBUTARY		3 3		_		\perp				-					\perp		+	-	
UPPER WABASH	JAY CO JAY CO	51201020102	INB0212_T1010	LITTLE SALAMONIE RIVER - UNNAMED TRIBUTARY	3	3 3			-	+ +			 	-					+				
UPPER WABASH UPPER WABASH	JAY CO	51201020102 51201020102	INB0212_T1011 INB0212_T1012	BUCKEYE CREEK BUCKEYE CREEK	2				_					+					++	-			
UPPER WABASH	JAY CO	51201020102	INB0212_T1013	GOLF BROOK	3	3 3																	
UPPER WABASH	JAY CO	51201020103	INB0213_02	SALAMONIE RIVER	2	3 3	3																
UPPER WABASH	JAY CO	51201020103	INB0213_03	SALAMONIE RIVER	3		2																
UPPER WABASH	JAY CO	51201020103	INB0213_03A	MILLERS BRANCH	3	3 3	3		_	+				_		\vdash		1	+	_			
UPPER WABASH UPPER WABASH	JAY CO JAY CO	51201020103 51201020103	INB0213_T1011 INB0213 T1012	SCHOLER DITCH SAW RUN	3	3 3	3		_	+ +				+				+ +	+				
UPPER WABASH	JAY CO	51201020103	INB0213_T1013	HODGE DITCH	3		3												+ +				
UPPER WABASH	JAY CO	51201020103	INB0213_T1014	BURKEY DITCH	3	3 3	3																
UPPER WABASH	JAY CO	51201020103	INB0213_T1015	HOUTE DITCH	3		3																
UPPER WABASH	JAY CO	51201020103	INB0213_T1016	RACE RUN	3	3 3	3		_	+				_				1	+				
UPPER WABASH UPPER WABASH	JAY CO JAY CO	51201020103 51201020104	INB0213_T1017 INB0214 04	CARTWRIGHT DITCH SIPE DITCH	3	3 3	2	-	-	+ +				-					+	-			
UPPER WABASH	JAY CO	51201020104	INB0214_04	ALEXANDER DITCH	3	3 3	3																
UPPER WABASH	JAY CO	51201020104	INB0214_T1014	WICKER RUN	3	3 3	3																
UPPER WABASH	JAY CO	51201020104	INB0214_T1015	KINSEY RUN	3		3																
UPPER WABASH	JAY CO	51201020104	INB0214_T1016	SIPE DITCH - UNNAMED TRIBUTARY	3	3 3	3		_	+				_				1	+				
UPPER WABASH UPPER WABASH	JAY CO JAY CO	51201020104 51201020104	INB0214_T1017 INB0214_T1018	LANNING DITCH HAHN DITCH	3	3 3	5		_	+	_		 	-	-	\vdash		+ +	+	_			
UPPER WABASH	JAY CO	5120106020080	INB0215_00	SALAMONIE RIVER - BUTTERNUT CREEK		3 3				+ +													
UPPER WABASH	JAY CO	51201020105	INB0215_02	SALAMONIE RIVER		5A 5I				5A		5A				5A	5B						
UPPER WABASH	JAY CO	51201020105		BUTTERNUT CREEK		3 3																	
UPPER WABASH	JAY CO	51201020105		BUTTERNUT CREEK - UNNAMED TRIBUTARY		3 3		_	-	++	_		\vdash	\dashv		\vdash	-	+	++		++	-+	_
UPPER WABASH UPPER WABASH	JAY CO JAY CO	51201020105 51201020105		BUTTERNUT CREEK - UNNAMED TRIBUTARY ELM BROOK		3 3		+	-	+		 	+	\dashv	-	+	+	+ +	+	+	+ + +	+	
UPPER WABASH	JAY CO	51201020105	INB0215_T1012	CARTWRIGHT DITCH		3 3		+	_	+ +		 	+	\dashv		+	++-		++		+ + +	- 	
UPPER WABASH	JAY CO	51201020106	INB0216_01	BROOKS CREEK		3 3																	
UPPER WABASH	JAY CO	51201020106		NEW MOUNT RUN		3 3				$+ \top$				$\dashv \Box$		$oxed{\Box}$			\perp		\Box		
UPPER WABASH	JAY CO	51201020106	INB0216_T1002	BROOKS CREEK - UNNAMED TRIBUTARY		3 3		+		+ +			\vdash	\dashv		\vdash			+				
UPPER WABASH UPPER WABASH	JAY CO JAY CO	51201020106 51201020106	INB0216_T1003 INB0216_T1004	BROOKS CREEK - UNNAMED TRIBUTARY MCKINLEY DITCH		3 3		+	-	+ +	+	 	+	\dashv		+		+ +	+		 		
UPPER WABASH	JAY CO	51201020106	INB0216_T1004	BROOKS CREEK - UNNAMED TRIBUTARY		3 3		\dashv	1	+ +				\dashv					+ +				
UPPER WABASH	JAY CO	51201020106	INB0216_T1006	STEPHENS RUN	3	3 3	3																
UPPER WABASH	JAY CO	51201020106	INB0216_T1007	COWBOY RUN		3 3				$+ \top$			$\perp \Gamma$	$\dashv \exists$		oxdot	\perp	$\perp \perp \Gamma$	$+$ \top		\Box	\bot	
UPPER WABASH UPPER WABASH	JAY CO JAY CO	51201020106 51201020106	INB0216_T1008 INB0217 03	HARTMAN DITCH BROOKS CREEK		3 3		+	-	+ +	-	 	\vdash	\dashv		\vdash			+		+	+	
UPPER WABASH	JAY CO JAY CO	51201020106	INB0217_03 INB0217 T1010	HARRIS CREEK		3 3		-+	-	+ +		 	\vdash	\dashv		\vdash	++-	+ +	++		+ + +	++	
UPPER WABASH	JAY CO	51201020107	INB0217_T1010	MUD CREEK		3 3		\dashv	+	+ +				+ +					+ +	+	+ + +	++	
UPPER WABASH	JAY CO	51201020107	INB0217_T1012	CROOKED CREEK		3 3																	
UPPER WABASH	JAY CO	51201020108	INB0217_T1013	BALES DITCH		3 3				$+$ \top			$\Box \Box$			oxdot					\Box		
UPPER WABASH	JAY CO	51201020108	INB0218_02	SALAMONIE RIVER		3 51		-	-	++		\vdash	-	\dashv	_	\vdash	5B	+	+	-	+	++	_
UPPER WABASH UPPER WABASH	JAY CO JAY CO	51201020108 51201020108		MYRAN DITCH GLENN MILLER DITCH		3 3		+	-	++		\vdash	\vdash	\dashv	-	++		+	++	+	++	+	
UPPER WABASH	JAY CO	51201020108		FRANKS DITCH		3 3		+	_	+ +		 	+	\dashv		+	++-		++		+ + +	- 	
UPPER WABASH	JAY CO	51201020108		STULTZ DITCH	3	3 3	3																

BASIN	COUNTY	HYDROLOGIC UNIT CODE	ASSESSMENT UNIT ID	ASSESSMENT UNIT NAME	/ k	duric de de	Sty Long to the style of the st	STANDER WAS	id state	Sal Single	Solid Solid		EGI SE	LE CARUTE LA REITE	Manda Marki	COMMUNICO COMMUNICO COSCILIANO COSCILIANO	Tree to the state of the state		er sign	See See	\$2 \ 2\ \ 2\ \ 2\ \ 2\ \ 2\ 2	* 15 5 15 5 5 5 5 5 5	REAL THE CONTROL OF T
UPPER WABASH	JAY CO	51201020108	INB0218_T1012	WALLING DITCH	3	3	3			+	_		+			_							
UPPER WABASH UPPER WABASH	JAY CO JAY CO	51201020108 51201020108	INB0218_T1012A INB0221 04	WALLING DITCH - UNNAMED TRIBUTARY SALAMONIE RIVER	3	3 !	iB	\vdash	-	+	_		+		+ +	-		5B		+ +	\vdash		
UPPER WABASH	BLACKFORD CO	51201020108	INB0221_05	TYNER DITCH	_	3	3		-	+	+		+ +	-	+ +	+		36	+				
UPPER WABASH	BLACKFORD CO	51201020201	INB0221_05A	TYNER DITCH - UNNAMED TRIBUTARY	3	3	3						1 1										
UPPER WABASH	JAY CO	51201020201	INB0221_T1015	LUPTON DITCH	3	3	3																
UPPER WABASH	BLACKFORD CO	51201020201	INB0221_T1016	DEBATTY PRONG	3	3	3			\perp			\perp										
UPPER WABASH	BLACKFORD CO	51201020201	INB0221_T1017	DAILY DITCH	3	3	3			+	_		+			_		+ +					
UPPER WABASH UPPER WABASH	JAY CO	51201020201 51201020201	INB0221_T1018 INB0222 03	ALLMAN DITCH SALAMONIE RIVER	3	3 !	iB .		-	+	-		+ +	-		+		5B					
UPPER WABASH	JAY CO	51201020201	INB0222_03	HICKMAN DITCH	3	3	3			++			1 1			1		35					
UPPER WABASH	JAY CO	51201020202	INB0222_T1010	BEAVER CREEK	3	3	3						1 1										
UPPER WABASH	JAY CO	51201020202	INB0222_T1011	MILL CREEK	3	3	3																
UPPER WABASH	JAY CO	51201020202	INB0222_T1012	HAINES CREEK	3	3	3			\perp	_		\perp			_		\perp					
UPPER WABASH	JAY CO	51201020202	INB0222_T1012A	HAINES CREEK - UNNAMED TRIBUTARY	3	3	3	\vdash		++	_	\vdash	+		+	+	\vdash	+		+ +	\vdash		
UPPER WABASH UPPER WABASH	JAY CO JAY CO	51201020202 51201020202	INB0222_T1013 INB0222_T1014	MILLER PUGH DITCH SHOOK DITCH	3	-	3	 		+		+ +	+	_	+ +	+	 	+ +		+ +	+ +		
UPPER WABASH	BLACKFORD CO	51201020202	INB0222_T1014	SLOCUM DITCH			3	 	\dashv	+	+		+	\dashv		+		+ +		+ + -		 	
UPPER WABASH	BLACKFORD CO	51201020202	INB0222_T1016	JONES DITCH	3	3	3																
UPPER WABASH	BLACKFORD CO	51201020203	INB0223_01	SALAMONIE RIVER	_	5A !	_					5 <i>A</i>	\					5B					
UPPER WABASH	BLACKFORD CO	51201020203	INB0223_01A	SALAMONIE RIVER - UNNAMED TRIBUTARY	3		3			+	_		\perp			_							
UPPER WABASH UPPER WABASH	BLACKFORD CO BLACKFORD CO	51201020203	INB0223_T1005 INB0223_T1007	STONEY CREEK SHINN DITCH	3		3		_	+++	-		+	-	+ +	-				+ +			
UPPER WABASH	BLACKFORD CO	51201020203 51201020203	INB0223_11007 INB0223_T1008	SALAMONIE RIVER - UNNAMED TRIBUTARY	3		3			++	-		+ +			-							
UPPER WABASH	BLACKFORD CO	51201020203	INB0223_T1009	SALAMONIE RIVER - UNNAMED TRIBUTARY			3						+ +										
UPPER WABASH	BLACKFORD CO	51201020203	INB0223_T1010	EAST CREEK	3	3	3																
UPPER WABASH	WELLS CO	51201020301	INB0231_01	SALAMONIE RIVER	_		БВ					5 <i>A</i>	\					5B					
UPPER WABASH	BLACKFORD CO	51201020301	INB0231_T1007	RHOTON DITCH	3	-	3			\perp	_		+			_							
UPPER WABASH UPPER WABASH	WELLS CO WELLS CO	51201020301 51201020301	INB0231_T1008 INB0231_T1009	SCUFFLE CREEK SHARPE DITCH	3	3	3			+	_		+		+ +	-		+	-	+			
UPPER WABASH	WELLS CO	51201020301	INB0231_T1009	SCUFFLE CREEK - UNNAMED TRIBUTARY	_	3	3		-	++	_		+ +	_		+		+++					
UPPER WABASH	WELLS CO	51201020301	INB0231_T1011	SCUFFLE CREEK - UNNAMED TRIBUTARY	3	3	3						1 1										
UPPER WABASH	WELLS CO	51201020301	INB0231_T1012	SCUFFLE CREEK - UNNAMED TRIBUTARY	3	3	3																
UPPER WABASH	WELLS CO	51201020301	INB0231_T1013	SCUFFLE CREEK - UNNAMED TRIBUTARY	3	3	3			+	_		+			_							
UPPER WABASH UPPER WABASH	WELLS CO WELLS CO	51201020301 51201020301	INB0231_T1014 INB0231_T1015	SCUFFLE CREEK - UNNAMED TRIBUTARY SCUFFLE CREEK - UNNAMED TRIBUTARY	3	3	3	\vdash	-	+	-	 	+	-	+ +	+		+ +	-	+ +	\vdash		
UPPER WABASH	BLACKFORD CO	51201020301	INB0231_11013	PRAIRIE CREEK	_	3	3			++			+ +										
UPPER WABASH	WELLS CO	51201020302	INB0232_02	PRAIRIE CREEK	3	3	3						1 1										
UPPER WABASH	BLACKFORD CO	51202020302	INB0232_T1016	HAAG DITCH	3	3	3																
UPPER WABASH	BLACKFORD CO	51201020302	INB0232_T1017	RINARD PRONG	3		3			\perp	_		\perp			_		\perp					
UPPER WABASH UPPER WABASH	BLACKFORD CO BLACKFORD CO	51201020302		BUGH DITCH	_	3	_		_	+++	-		+	-	+ +	-				+ +			
UPPER WABASH	WELLS CO	051201020302 51201020302		GREENLEE DITCH KELLEY DRAIN	_	3	_			++	-		+ +			-							
UPPER WABASH	WELLS CO	51201020303	INB0233_01	SALAMONIE RIVER	_	5A !						5 <i>A</i>	. 			1		5B					
UPPER WABASH	WELLS CO	51201020303	INB0233_T1008	SALAMONIE RIVER - UNNAMED TRIBUTARY	3	3	3																
UPPER WABASH	WELLS CO	51201020303	INB0233_T1009	SALAMONIE RIVER	_	3	_	igspace		$\perp \Box$		$\perp \perp$	$oldsymbol{\perp}$		$\perp \perp$			$\perp \perp$		$\perp \perp$	$oxed{\Box}$		
UPPER WABASH	WELLS CO	51201020303	INB0233_T1010	CARNES NEW CLARK DITCH	_	3		\vdash		++	_	\vdash	+		+	+	\vdash	+		+	\vdash		
UPPER WABASH UPPER WABASH	WELLS CO WELLS CO	51201020303 51201020303	INB0233_T1011 INB0233_T1012	SHADLE DRAIN CUSTARD DRAIN	_	3	_	\vdash	_	+	+	+ +	+	_	+ +	+	 	+ +		+ +	+ +	 	
UPPER WABASH	WELLS CO	51201020303	INB0233_T1012	HAROLD DITCH	_	3	_			++	+	 	+	_	+ +	+		+ +	_	+ +		 	
UPPER WABASH	WELLS CO	51201020303	INB0233_T1014	SALAMONIE RIVER - UNNAMED TRIBUTARY	3	3	3																
UPPER WABASH	GRANT CO	51201020304	INB0234_01	BLACK CREEK	_	3	_																
UPPER WABASH	GRANT CO	51201020304		MADDOX DITCH	_	3	_			+	_		+			_							
UPPER WABASH UPPER WABASH	GRANT CO GRANT CO	51201020305 51201020305	INB0234_T1010 INB0234_T1011	HODSON DITCH DOYLE FERGUSON DITCH	_	3	_	-		++	+	\vdash	+		+	+	$\vdash\vdash$	+	+	+	\vdash	- 	
UPPER WABASH	GRANT CO	51201020305	INB0234_11011 INB0234_11012	MORIARTY DITCH		3		 	_	+	+	 	+ +	\dashv	+ +	+		+ +		+ + -	+ +	- 	
UPPER WABASH	GRANT CO	51201020305	INB0234_T1013	BAKER DITCH	_	3	_																
UPPER WABASH	GRANT CO	51201020306	INB0234_T1014	BAKER DITCH - UNNAMED TRIBUTARY		3																	
UPPER WABASH	GRANT CO	51201020305	INB0235_01	BLACK CREEK		3		\vdash		+	_	\vdash	\bot		+	4	\vdash			+ +	\vdash		
UPPER WABASH UPPER WABASH	GRANT CO GRANT CO	51201020305 51201020305	INB0235_T1007 INB0235_T1008	SWEETSER IMROVEMENT DITCH ROODS RUN	_	3	_	 		+	+	\vdash	+	_	+	+	\vdash	+ +		+ +	+	- 	
UPPER WABASH	GRANT CO	51201020305	INB0235_11008 INB0235_T1009	LITTLE BLACK CREEK	_	3	_	 		++		++	+	_	+	+	\vdash	+		+ + -		- 	
UPPER WABASH	WELLS CO	51201020305		BLACK CREEK - UNNAMED TRIBUTARY	_	3	_			+								1 1		1			
UPPER WABASH	WELLS CO	51201020305	INB0235_T1011	BLACK CREEK - UNNAMED TRIBUTARY	_	3	_																
UPPER WABASH	WELLS CO	51201020306	INB0236_01	SALAMONIE RIVER	_	3 !	_			\perp		\vdash	\perp		\perp	_	$oxedsymbol{oxedsymbol{oxedsymbol{eta}}}$	5B		\perp	igspace	-	
UPPER WABASH	WELLS CO	51201020306	INB0236_T1010	OWL CREEK	3	3	3																

BASIN	COUNTY	HYDROLOGIC UNIT CODE	ASSESSMENT UNIT ID	ASSESSMENT UNIT NAME		site!	TOMP MEN	Re TON	Sugar.	Jra dissi		10 10 10 10 10 10 10 10 10 10 10 10 10 1	Strick		o porticioni	AURITE SEED SEED SEED SEED SEED SEED SEED SE	RECORD	ATER STEELS	de de de la company de la comp	10t ² 21t ⁴⁵	in leight in start	
					N.		(4) 818	NIGHT	DENINO, CAD	My Childry	OPPER SION			ABITA MPAIN	aide Job	WIRK TO		\$\\ \	///	//	"///	
UPPER WABASH	WELLS CO	51201020306	INB0236_T1011	DAVID DRAIN		3 3	3	Í				ÝÝ			Ϋ́							
UPPER WABASH	HUNTINGTON CO	51201020306	INB0236_T1012	MORRISON DITCH		3 :	3							+					+ +			
UPPER WABASH UPPER WABASH	HUNTINGTON CO HUNTINGTON CO	51201020306 51201020401	INB0236_T1013 INB0241 03	SALAMONIE RIVER - UNNAMED TRIBUTARY SALAMONIE RIVER		3 5		_	+	-	+	+	_		+	+	5B		+ +	+		
UPPER WABASH	HUNTINGTON CO	51201020401	INB0241_03A	SALAMONIE RIVER - UNNAMED TRIBUTARY	_	3 3	_							++-			35					
UPPER WABASH	HUNTINGTON CO	51201020401	INB0241_T1014	SALAMONIE RIVER - UNNAMED TRIBUTARY	5A	3 3	3							5A								
UPPER WABASH	HUNTINGTON CO	51201020401	INB0241_T1015	WEASEL CREEK		3 :			\perp		\perp	\perp			\bot				\perp			
UPPER WABASH UPPER WABASH	HUNTINGTON CO HUNTINGTON CO	51201020401	INB0241_T1016 INB0241_T1017	WEARLY DITCH SALMONIE RIVER - UNNAMED TRIBUTARY		3 3	\rightarrow		+++	_	+ +	+			+ +				+++			
UPPER WABASH	HUNTINGTON CO	51201020401 51201020401	INB0241_T1017 INB0241_T1018	SALAMONIE RIVER - UNNAMED TRIBUTARY		3 3		_	+	_	+	+		++	+ +					+		
UPPER WABASH	HUNTINGTON CO	51201020401	INB0241_T1019	DETAMORE DITCH		3 3			1 1						1 1							
UPPER WABASH	HUNTINGTON CO	51201020402	INB0242_02	RICHLAND CREEK	3	3 3	3															
UPPER WABASH	HUNTINGTON CO	51201020402	INB0242_02A	RICHLAND CREEK - UNNAMED TRIBUTARY		3 :			\perp	_	1	\perp							\perp			
UPPER WABASH UPPER WABASH	HUNTINGTON CO HUNTINGTON CO	51201020402 51201020402	INB0242_T1011 INB0242_T1012	PRAIRIE CREEK POND CREEK		3 3		_	+	-	+	+	_		+	+			+ +	+		
UPPER WABASH	HUNTINGTON CO	51201020402	INB0242_11012	RICHALND CREEK - UNNAMED TRIBUTARY	_	3 3	3		+	-	+ +	++	-		+ +				+ +			
UPPER WABASH	HUNTINGTON CO	51201020403	INB0243_00	RICHLAND CREEK - PRAIRIE CR/ POND CR		3	3															
UPPER WABASH	HUNTINGTON CO	51201020403	INB0243_02	MAJENCIA CREEK		3 3	3							5A	į	5A						
UPPER WABASH	HUNTINGTON CO	51201020403	INB0243_T1008	ELLIS DITCH	_	3 :	3		\perp	_	1	\perp							\perp			
UPPER WABASH UPPER WABASH	HUNTINGTON CO HUNTINGTON CO	51201020403 51201020403	INB0243_T1009 INB0243_T1010	DOBLY DITCH MAJENCIA CREEK - UNNAMED TRIBUTARY		3 3	3	_	+	-	+	+	_		+	+			+ +	+		
UPPER WABASH	HUNTINGTON CO	51201020403	INB0243_11010	MAJENCIA CREEK - UNNAMED TRIBUTARY		3 3	3		+	-	+ +	++	-		+ +				+ +			
UPPER WABASH	HUNTINGTON CO	51201020403	INB0243_T1012	LITTLE MAJENCIA CREEK		3	\rightarrow															
UPPER WABASH	HUNTINGTON CO	51201020403	INB0243_T1013	MAJENCIA CREEK - UNNAMED TRIBUTARY		3 3	3															
UPPER WABASH	HUNTINGTON CO	51201020404	INB0244_01	RUSH CREEK		3 :			\perp	_	1	\perp							\perp			
UPPER WABASH UPPER WABASH	HUNTINGTON CO WABASH CO	51201020404 51201020404	INB0244_T1006 INB0244_T1007	LOGAN CREEK SMALL RUSH CREEK		3 3	\rightarrow	_		-	+	-		+	+				+			
UPPER WABASH	WABASH CO	51201020404	INB0244_T1007	BACK CREEK		3 3	_		+	-	+ +	++	-		+ +				+ +			
UPPER WABASH	WABASH CO	51201020404	INB0244_T1009	SALAMONIE RIVER - UNNAMED TRIBUTARY		3																
UPPER WABASH	HUNTINGTON CO	51201020404	INB0244_T1010	SALAMONIE RIVER - UNNAMED TRIBUTARY	3	3 3	3															
UPPER WABASH	WABASH CO	51201020404	INB0244_T1011	SALAMONIE RIVER - UNNAMED TRIBUTARY	_	3 3			+		+ +								+			
UPPER WABASH UPPER WABASH	HUNTINGTON CO HUNTINGTON CO	51201020405 51201020405	INB0245_04 INB0245_04A	SALAMONIE RIVER SALAMONIE RIVER - UNNAMED TRIBUTARY		5A 5	3	_	+	-	+ +	5A					5B		+ +			
UPPER WABASH	HUNTINGTON CO	51201020405	INB0245_04A	SALAMONIE RIVER - UNNAMED TRIBUTARY		3 3			++		1 1								+ +			
UPPER WABASH	HUNTINGTON CO	51201020405	INB0245_T1009	SALAMONIE RIVER - UNNAMED TRIBUTARY	3	3 3	3															
UPPER WABASH	HUNTINGTON CO	51201020405	INB0245_T1010	BROOK CREEK		3 :																
UPPER WABASH	HUNTINGTON CO	51201020405	INB0245_T1011	SALAMONIE RIVER - UNNAMED TRIBUTARY		3 3				_	+ +	\perp							+			
UPPER WABASH UPPER WABASH	HUNTINGTON CO HUNTINGTON CO	51201020405 51201020405	INB0245_T1012 INB0245_T1013	SALAMONIE RIVER - UNNAMED TRIBUTARY SALAMONIE RIVER - UNNAMED TRIBUTARY		3 3	3	_	+	-	+ +	-							+ +			
UPPER WABASH	HUNTINGTON CO	51201020405	INB0245_T1015	SALAMONIE RIVER - UNNAMED TRIBUTARY	-		3								+ +				+ +			
UPPER WABASH	HUNTINGTON CO	51201020405	INB0245_T1015	SALAMONIE RIVER - UNNAMED TRIBUTARY	3	3 3	3															
UPPER WABASH	HUNTINGTON CO	51201020405	INB0245_T1016	SALAMONIE RIVER - UNNAMED TRIBUTARY		3 :																
UPPER WABASH UPPER WABASH	HUNTINGTON CO HUNTINGTON CO	51201020405 51201020405	INB0245_T1017 INB0245_T1018	SALAMONIE RIVER - UNNAMED TRIBUTARY SALAMONIE RIVER - UNNAMED TRIBUTARY	_	3 3		_	-	_	+	-		+ +	+				+	-		
UPPER WABASH	HUNTINGTON CO	51201020405	INB0245_T1019	SALAMONIE RIVER - UNNAMED TRIBUTARY		3 3		_	+++	_	+ +	+			+ +				++-	+		
UPPER WABASH	HUNTINGTON CO	51201020405	INB0245_T1020	SALAMONIE RIVER - UNNAMED TRIBUTARY		3 3					<u> </u>						_					
UPPER WABASH	HUNTINGTON CO	51201020405	INB0245_T1021	SALAMONIE RIVER - UNNAMED TRIBUTARY		3 3			\Box													
UPPER WABASH	HUNTINGTON CO	51201020405	INB0245_T1022	SALAMONIE RIVER - UNNAMED TRIBUTARY		3 3			+		++	\dashv		\vdash	+	\dashv			+	-		
UPPER WABASH UPPER WABASH	WABASH CO WABASH CO	51201020406 51201020406	INB0246_01 INB0246_01A	SALAMONIE RIVER (BELOW DAM) SALAMONIE RIVER - UNNAMED TRIBUTARY		2 5 3 3		-	+	+	++	+		+ +	+	\dashv	5B		+ +	+		
UPPER WABASH	WABASH CO	51201020406	INB0246_T1001	ROCKAWAY CREEK		3 3																
UPPER WABASH		51201020406	INB0246_T1002		3	3 3	3															
UPPER WABASH	WABASH CO	51201020406	INB0246_T1003	INDIAN CREEK		3 :									\perp							
UPPER WABASH	WABASH CO	51201020406	INB0246_T1004	SALAMONIE RIVER - UNNAMED TIBUTARY	_	3 3	_		+	_	++	\dashv	-	+	++	\dashv	\dashv		+	+		
UPPER WABASH UPPER WABASH	WABASH CO WABASH CO	51201020406 51201020406	INB0246_T1005 INB0246_T1006	SALAMONIE RIVER - UNNAMED TRIBUTARY SALAMONIE RIVER - UNNAMED TRIBUTARY		3 3		_	+	+	++	+	_	+ +	+	++	+		+ +	+-		
UPPER WABASH	WABASH CO	51201020406	INB0246_T1007	SALAMONIE RIVER - UNNAMED TRIBUTARY		3 3			+		+	++			1	+ +			 			
UPPER WABASH	WABASH CO	51201020406	INB0246_T1008	SALAMONIE RIVER - UNNAMED TRIBUTARY		3 3																
UPPER WABASH	WABASH CO	51201020406	INB0246_T1009	SALAMONIE RIVER - UNNAMED TRIBUTARY		3 3			\bot		+	-		+		\bot	\Box		\perp			
UPPER WABASH UPPER WABASH	WABASH CO WABASH CO	51201020406 51201020406	INB0246_T1010 INB0246_T1011	SALAMONIE RIVER - UNNAMED TRIBUTARY SALAMONIE RIVER - UNNAMED TRIBUTARY		3 3		-	+	+	++	\dashv		+	+	\dashv	\dashv		+ +	+		
UPPER WABASH	WABASH CO	51201020406	INB0246_11011 INB0246_T1012	SALAMONIE RIVER - UNNAMED TRIBUTARY SALAMONIE RIVER - UNNAMED TRIBUTARY		3 3		\dashv	++	+	++	\dashv	_	++	+	+	\dashv	_	++	+		
UPPER WABASH	WABASH CO	51201020406	INB0246_T1015	SALAMONIE RIVER - UNNAMED TRIBUTARY		3 3			+ +		+	++			1	1 1						
UPPER WABASH	BLACKFORD CO	5120108140010	INB02P1004_00	LAKE BLUE WATER		3 3						\Box										
UPPER WABASH	WELLS CO	5120108180060	INB02P1005_00	SPIKER LAKE		3 3			+	_	++	\dashv		\vdash	+	\dashv	\dashv		+	-		
UPPER WABASH	WELLS CO	5120108160110	INB02P1006_00	LOST LAKE	3	3	5															

BASIN	COUNTY	HYDROLOGIC UNIT CODE	ASSESSMENT UNIT ID		/,		42/ 42/	THE PLANT OF THE PARTY OF THE P	ANGE STREET	1 1 1 1 1 1 1 1 1 1 1 1 1 1 1 1 1 1 1		SER CLO	ati arraidad	Connection of the last		artice		CCIDES PART	# # # # # # # # # #	St. L. Like desided
UPPER WABASH	WABASH CO	5120108160040	INB02P1007_00	SALAMONIE RESERVOIR	3	3 5	3	_	+					\perp	5B					
UPPER WABASH	WABASH CO	5120108180010	INB02P1008_00	DIRK THOMAS POND	3	3 3		-	+	+++			5B	+		+	+			
UPPER WABASH UPPER WABASH	WABASH CO RANDOLPH CO	5120108180020 51201030101	INB02P1009_00 INB0311 02	HOMINY RIDGE LAKE LITTLE MISSISSINEWA RIVER	2	3 5I		-	+ + +	+ +	5A		36	+	5B	+ +	++			
UPPER WABASH	RANDOLPH CO	51201030101	INB0311_T1002	SHELLEY DITCH	2	5A 5			1 1 1		5A		1 1 1		5B					
UPPER WABASH	RANDOLPH CO	51201030101	INB0311_T1003	GETTINGER DITCH	3	3 5	3								5B					
UPPER WABASH	RANDOLPH CO	51201030102	INB0312_01	MISSISSINEWA RIVER	3	3 5	3								5B					
UPPER WABASH	RANDOLPH CO	51201030102	INB0312_T1003	MISSISSINEWA RIVER - UNNAMED TRIBUTARY	3	5A 3			+	+	5A	_	+	\vdash		+ +				
UPPER WABASH UPPER WABASH	RANDOLPH CO RANDOLPH CO	51201030102 51201030102	INB0312_T1004 INB0312_T1005	MITCHELL DITCH MISSISSINEWA RIVER - UNNAMED TRIBUTARY	3	5A 3		+	+ + +	+	5A 5A	-	 	+		+	+			
UPPER WABASH	RANDOLPH CO	51201030102	INB0312_T1006	MISSISSINEWA RIVER - UNNAMED TRIBUTARY	3	5A 3			+ + +		5A	+	 	+		1				
UPPER WABASH	RANDOLPH CO	51201030102	INB0312_T1007	MISSISSINEWA RIVER - UNNAMED TRIBUTARY	3	5A 3			1 1 1		5A		1 1 1							
UPPER WABASH	RANDOLPH CO	51201030103	INB0313_01	MISSISSINEWA RIVER	2	3 2														
UPPER WABASH	RANDOLPH CO	51201030103	INB0313_01A	MISSISSINEWA RIVER - UNNAMED TRIBUTARY	3	3 3		_	+			_	+	\vdash		-	+			
UPPER WABASH UPPER WABASH	JAY CO RANDOLPH CO	51201030103 51201030103	INB0313_T1004 INB0313_T1005	JORDON CREEK HARSHMAN CREEK	2 5Δ	3 3 5A 3		+	+ + +	++	5A	-	5A	+		++	++		 	
UPPER WABASH	RANDOLPH CO	51201030103	INB0313_T1005	LOWS BRANCH	3A	5A 3		+	+++	+	5A		30	+ +		+ +	++-		 	
UPPER WABASH	RANDOLPH CO	51201030104	INB0314_02	MISSISSINEWA RIVER		3 5								ፗᅦ	5B					
UPPER WABASH	JAY CO	51201030104	INB0314_T1004	PORTER CREEK	3	3 3														
UPPER WABASH	RANDOLPH CO	51201030104	INB0314_T1005	MISSISSINEWA RIVER - UNNAMED TRIBUTARY	_	3 3		_	+					\perp						
UPPER WABASH UPPER WABASH	RANDOLPH CO	51201030104	INB0314_T1006 INB0315 01	MILLER CREEK MISSISSINEWA RIVER	3	3 3		_	+	+ +		_	+	+	5B	+ +	+			
UPPER WABASH	RANDOLPH CO RANDOLPH CO	51201030105 51201030105	INB0315_T1005	MISSISSINEWA RIVER - UNNAMED TRIBUTARY	3	3 3		+	+ + +	+++		-	+ + + -	+	36	+ +				
UPPER WABASH	RANDOLPH CO	51201030105	INB0315_T1006	CLEAR CREEK	3	3 3														
UPPER WABASH	RANDOLPH CO	51201030105	INB0315_T1006A	CLEAR CREEK - UNNAMED TRIBUTARY	3	3 3														
UPPER WABASH	JAY CO	51201030105	INB0315_T1007	GOSHEN CREEK	3	3 3			\bot	\perp	\perp		\bot			\perp	\perp			
UPPER WABASH	JAY CO RANDOLPH CO	51201030105 51201030105	INB0315_T1007A INB0315_T1008	GOSHEN CREEK - UNNAMED TRIBUTARY MUD CREEK	3	3 3		_	+	+	+	-	+	\vdash		+	+			
UPPER WABASH UPPER WABASH	JAY CO	51201030103	INB0315_11008	DAYS CREEK	_	3 3		+	+ + +	+++		+	+ + + -	+	++-	+ +	++			
UPPER WABASH	JAY CO	51201030201	INB0321_T1001	FLESHER CREEK	3	3 3			1 1 1				1 1 1			1 1				
UPPER WABASH	RANDOLPH CO	51201030202	INB0322_01	BEAR CREEK	5A	5A 3					5A		5A	5A						
UPPER WABASH	RANDOLPH CO	51201030202	INB0322_T1001	BEAR CREEK - UNNAMED TRIBUTARY	3	5A 3		_	+		5A		+	1		 	+			
UPPER WABASH UPPER WABASH	RANDOLPH CO RANDOLPH CO	51201030202 51201030203	INB0322_T1002 INB0323_01	BEAR CREEK - UNNAMED TRIBUTARY MISSISSINEWA RIVER	3 5A	5A 3	2	-	+++	+	5A 5A	-	 	5A	5B	+ +				
UPPER WABASH	RANDOLPH CO	51201030203	INB0323_01	MISSISSINEWA RIVER	5A				+ + +		5A	+	5A	5A	5B	1				
UPPER WABASH	RANDOLPH CO	51201030203	INB0323_T1001	RANK RUN	3	5A 3			1 1 1		5A		1 1 1							
UPPER WABASH	RANDOLPH CO	51201030203	INB0323_T1002	FETID CREEK	_	5A 3					5A 5A		5A	5A						
UPPER WABASH	RANDOLPH CO	51201030203	INB0323_T1003	RIDGE RUN	3	3 3		_	+	+		-	+	\vdash		+	+			
UPPER WABASH UPPER WABASH	RANDOLPH CO RANDOLPH CO	51201030203 51201030203	INB0323_T1004 INB0323_T1005	DE ARMOND DITCH HEUSS DITCH	3 5A	5A 3		+	+ + +	+ +	5A 5A		 	5A	++-	+ +	++			
UPPER WABASH	RANDOLPH CO	51201030204	INB0324 01	BUSH CREEK		5A 3		+	 		5A		 	5A	1 1					
UPPER WABASH	RANDOLPH CO	51201030204	INB0324_T1001	BUSH CREEK - UNNAMED TRIBUTARY	5A	5A 3					5A 5A			5A						
UPPER WABASH	RANDOLPH CO	51201030204	_	ELKHORN CREEK	_	5A 3			\bot		5A		5A	5A						
UPPER WABASH UPPER WABASH	JAY CO JAY CO	51201030205 51201030205	INB0325_01 INB0325_T1002	HALFWAY CREEK REDKEY RUN		3 3		_	+	+ +		_	+	+		+ +	+			
UPPER WABASH	JAY CO	51201030205	INB0325_T1002	HALFWAY CREEK - UNNAMED TRIBUTARY		3 3		+	+ + +	+++		-	+ + + -	+		+ +				
UPPER WABASH	RANDOLPH CO	51201030206	INB0326_01	MISSISSINEWA RIVER		5A 5					5A			5A	5B					
UPPER WABASH	RANDOLPH CO	51201030206	INB0326_T1001	DINNER CREEK		5A 3					5A		5A	5A						
UPPER WABASH	DELAWARE CO	51201030206	INB0326_T1002	MUD CREEK	_	5A 3		\perp	+ + +	++	5A	_	5A	+	-+	\vdash	+	_		
UPPER WABASH UPPER WABASH	BLACKFORD CO BLACKFORD CO	51201030301 51201030301	INB0331_01 INB0331_02	BIG LICK CREEK BIG LICK CREEK		3 3		+	+ + +	+	++	+	 	+ +	 	+			+ + + -	
UPPER WABASH	BLACKFORD CO	51201030301	INB0331_02	LITTLE LICK CREEK	_	5A 3		+	+ + +	++	5A		 	+ +	- 	+			 	
UPPER WABASH	BLACKFORD CO	51201030302	INB0332_01	BIG LICK CREEK	5A	5A 3		丄			5A	\perp	5A	5A						
UPPER WABASH	BLACKFORD CO	51202030302	INB0332_02	BIG LICK CREEK	_	5A 3			+ $+$ $+$	$+ \mathbb{T}$	5A 5A		5A	5A		$\perp \perp$	\perp			
UPPER WABASH UPPER WABASH	BLACKFORD CO BLACKFORD CO	51201030302 51202030302	INB0332_T1002 INB0332_T1003	LITTLE JOE CREEK TOWNSEND LUCAS DITCH		5A 3		+	+	+	5A 5A	-	5A	+	-+-	\vdash		-	 	
UPPER WABASH	BLACKFORD CO	51202030302	INB0332_11003 INB0332_T1004	FIDDLER DITCH	3	5A 3		+	+ + +	++	5A 5A 5A	+	JA	+	++-	++			+ + + +	
UPPER WABASH	RANDOLPH CO	51201030401	INB0341_01	CAMPBELL CREEK		5A 3		+	 	+	5A		 	5A	1 1	+			 	
UPPER WABASH	DELAWARE CO	51201030401	INB0341_T1001	CAMPBELL CREEK - UNNAMED TRIBUTARY	_	5A 3					5A 5A									
UPPER WABASH	DELAWARE CO	51201030402	INB0342_01	MISSISSINEWA RIVER		5A 5			\perp	\perp	5A		\bot	$oxed{oxed}$	5B					
UPPER WABASH UPPER WABASH	DELAWARE CO DELAWARE CO	51201030402 51201030402	INB0342_01A INB0342_T1001	MISSISSINEWA RIVER - UNNAMED TRIBUTARY BOSMAN DITCH	_	5A 3		+	+	+	5A 5A	-	5A	+	-+-	+		-	 	
UPPER WABASH	DELAWARE CO	51201030402	INB0342_11001 INB0342_T1002	REES DITCH	_	5A 3		+	+ + +	+	5A 5A	+	5A 5A	+	- 	+	++	+	+ + + + -	
UPPER WABASH	DELAWARE CO	51201030402		REES DITCH - UNNAMED TRIBUTARY		3 3		\top	 		 		 	1 1	1 1				 	
UPPER WABASH	DELAWARE CO	51201030403	INB0343_01	STUDEBAKER DITCH	_	5A 3					5A									
UPPER WABASH	DELAWARE CO	51201030403	INB0343_T1001	PACKARD RUN	3	5A 3					5A									

BASIN	COUNTY	HYDROLOGIC UNIT CODE	ASSESSMENT UNIT ID	ASSESSMENT UNIT NAME	/,	Suricité Sur ses	Jet John Co	St. John St.	LE SELECTION OF LECTION OF LECTIO	S LIVE OF SO	1, 10, 10, 10, 10, 10, 10, 10, 10, 10, 1		şt. dağı		Oden Oden Oden				Juniel Co	\$2 xx 2	A STATE STATE OF STAT	St. Legister St. L
UPPER WABASH	DELAWARE CO	51201030403	INB0343_T1002	HAYDEN DITCH	3	5A	3					5A	_	.		\perp		_	\perp			
UPPER WABASH UPPER WABASH	DELAWARE CO DELAWARE CO	51201030403 51201030404	INB0343_T1003 INB0344 01	LOVE DITCH MISSISSINEWA RIVER	5A 2	5A 5A	3 5B	+ 1			+ +	5A 5A	+	5A	_	+	5B	_				
UPPER WABASH	DELAWARE CO	51201030404	INB0344_01 INB0344_01A	SWEARENGEN DITCH	3		3			+ + -	+ +	JA	+	 	-	+ +	36					
UPPER WABASH	DELAWARE CO	51201030404	INB0344_02	MISSISSINEWA RIVER	2		2									1 1						
UPPER WABASH	DELAWARE CO	51201030404	INB0344_T1002	HOLDREN DITCH	3	5A	3					5A										
UPPER WABASH	DELAWARE CO	51201030404	INB0344_T1003	DODGE CREEK	2	5A	3					5A				\bot						
UPPER WABASH	DELAWARE CO	51201030501	INB0351_01	MISSISSINEWA RIVER	_	+ -	5B				1	5A		5A			5B					
UPPER WABASH UPPER WABASH	DELAWARE CO GRANT CO	51201030501 51201030501	INB0351_T1001 INB0351_T1002	VAN DEVENDER DITCH	3	3	3	+ 1			+ +	+	+		_	+	+++	_				
UPPER WABASH	GRANT CO	51201030501	INB0351_T1002	MISSISSINEWA RIVER - UNNAMED TRIBUTARY MISSISSINEWA RIVER - UNNAMED TRIBUTARY	3	3	3						+			+ +			+ + -			
UPPER WABASH	GRANT CO	51201030501	INB0351 T1004	HOPPAS DITCH	3	3	3															
UPPER WABASH	GRANT CO	51201030502	INB0352_01	MISSISSINEWA RIVER	2	5A	5B					5A					5B					
UPPER WABASH	GRANT CO	51201030502	INB0352_T1004	SMITH DITCH	3	3	3															
UPPER WABASH	GRANT CO	51201030502	INB0352_T1005	CRAWFORD CREEK	3	3	3				+	+		\vdash	\perp	+	+		+	\vdash		
UPPER WABASH UPPER WABASH	GRANT CO GRANT CO	51201030502 51201030503	INB0352_T1006 INB0353 01	LAKE BRANCH BARREN CREEK	3		3			+	+	+	+	++	_	+	+		+-	+		
UPPER WABASH	GRANT CO	51201030503	INB0353_01 INB0353 T1001	HOPCUS RUN			3						+			+ +			+ + -			
UPPER WABASH	GRANT CO	51201030503	INB0353_T1001	NEW PRAIRIE CREEK		3	-									+ +						
UPPER WABASH	GRANT CO	51201030503	INB0353_T1003	FOWLERTON DRAIN	3	3	3															
UPPER WABASH	GRANT CO	51201030503	INB0353_T1004	FOWLER DITCH	3	3	3															
UPPER WABASH	MADISON CO	51201030504	INB0354_01	BACK CREEK	3		3				+	+	_	\vdash	_	\perp						
UPPER WABASH	GRANT CO	51201030504	INB0354_02	BACK CREEK	3		3			+ +	+ +	+	+		-	+	+ +		+			
UPPER WABASH UPPER WABASH	GRANT CO BLACKFORD CO	51201030504 51201030505	INB0354_T1001 INB0355 01	LITTLE NEWBY DITCH WALNUT CREEK	_	+ -	3			+ + -	+ +	++	+	 	-	+ +						
UPPER WABASH	BLACKFORD CO	51201030505	INB0355_01	CASTERLINE FORKNER DITCH	3		3									+ +						
UPPER WABASH	GRANT CO	51201030505	INB0355_T1002	LITTLE WALNUT CREEK	2	3	3															
UPPER WABASH	GRANT CO	51201030506	INB0356_01	WALNUT CREEK	_		3															
UPPER WABASH	GRANT CO	51201030506	INB0356_01A	WALNUT CREEK - UNNAMED TRIBUTARY			3				+	+	_	\vdash	_	\perp						
UPPER WABASH	GRANT CO	51201030506	INB0356_T1003	MONROE PRAIRIE CREEK	3	3	3						+			+						
UPPER WABASH UPPER WABASH	GRANT CO GRANT CO	51201030506 51201030506	INB0356_T1004 INB0356_T1005	JOHNSON DITCH WALNUT CREEK - UNNAMED TRIBUTARY	3	3	3			+ + -	+ +	+	+	 	-	+ +	+ +	-	+ + -			
UPPER WABASH	GRANT CO	51201030506	INB0356 T1006	WALNUT CREEK - UNNAMED TRIBUTARY	3	3	3						+			1 1						
UPPER WABASH	GRANT CO	51201030506	INB0356_T1007	LONG BRANCH	3	3	3															
UPPER WABASH	GRANT CO	51201030506	INB0356_T1008	WALNUT CREEK - UNNAMED TRIBUTARY	3	3	3									\bot						
UPPER WABASH	GRANT CO	51201030507	INB0357_02	DEER CREEK	3	3	3					\perp	_			+			\perp			
UPPER WABASH UPPER WABASH	GRANT CO CLINTON CO	51201030507 51201070304	INB0357_T1002 INB0734 04	STUCKY DITCH TALBERT DITCH	_	3	3					+	+-	4A		+		-	+			
UPPER WABASH	GRANT CO	51201070304	INB0357 T1004	LITTLE DEER CREEK	3	3	3			1 1				44								
UPPER WABASH	GRANT CO	51201030508	INB0358_01	DEER CREEK	2		3					5A										
UPPER WABASH	GRANT CO	51201030508	INB0358_02	DEER CREEK	2	5A						5A										
UPPER WABASH	GRANT CO	51201030508		BELL CREEK	_	3	-															
UPPER WABASH UPPER WABASH	GRANT CO GRANT CO	51201030508	_	DRY FORK DITCH		3				+ + -	+	+	-	\vdash	_	+						
UPPER WABASH	GRANT CO	51201030509 51201030509	INB0359_01 INB0359_02	MONROE DITCH LUGAR CREEK		3			-	+ + -	++	+	+	+++	+	++	+		++-		- 	
UPPER WABASH	GRANT CO	51201030509	INB0359_T1001	THOMPSON DITCH		3						++-				+ +	+ +				 	
UPPER WABASH	GRANT CO	51201030509	INB0359_T1002	MONROE CREEK - UNNAMED TRIBUTARY	3	3	3															
UPPER WABASH	GRANT CO	51201030509	INB0359_T1003	TIPPEY DITCH	_	3				\bot	+			$\sqcup \bot \bot$		+			+	\vdash		
UPPER WABASH	GRANT CO	51201030510	INB035A_02	MISSISSINEWA RIVER MISSISSINEWA RIVER - UNNAMED TRIBUTARY	_	5A				+	+	5A	_			+	5B	_	+	\vdash		
UPPER WABASH UPPER WABASH	GRANT CO GRANT CO	51201030510 51201030510	INB035A_02A INB035A_03	MISSISSINEWA RIVER - UNNAMED TRIBUTARY MISSISSINEWA RIVER	_	3 5A				+ + -	+ +	5A	+	 	_	+ +	5B		+ +	+ +	- 	
UPPER WABASH	GRANT CO	51201030510	INB035A_03	BRANCH CREEK		3	_				+ +		+			+ +	1 55	_	 		 	
UPPER WABASH	GRANT CO	51201030510	INB035A_T1002	MISSISSINEWA RIVER - UNNAMED TRIBUTARY	_	3																
UPPER WABASH	GRANT CO	51201030511	INB035B_01	MISSISSINEWA RIVER		5A	_					5A					5B					
UPPER WABASH	GRANT CO	51201030511	INB035B_T1001	MISSISSINEWA RIVER - UNNAMED TRIBUTARY	_	3				+	+	+	_	\vdash		+	+		+-	\vdash	-+-+-	
UPPER WABASH UPPER WABASH	GRANT CO GRANT CO	51201030511 51201030511	INB035B_T1002 INB035B_T1003	MISSISSINEWA RIVER - UNNAMED TRIBUTARY BOOTS CREEK		3				+	+	+	+	5A	_	+	+		+-	+		
UPPER WABASH	GRANT CO	51201030511	INB035B_11003	MASSEY CREEK		3				+ + -	+ +	++-	+	5A 5A	_	+ +	++		+ +	+ +	- 	
UPPER WABASH	GRANT CO	51201030601	INB0361_01	MISSISSINEWA RIVER	_	-						5A	+		\dashv	+ +	5B	+	+ + -	\dagger	 	
UPPER WABASH	GRANT CO	51201030601	INB0361_02	MISSISSINEWA RIVER	_	5A						5A					5B					
UPPER WABASH	GRANT CO	51201030601	INB0361_02A	MISSISSINEWA RIVER - UNNAMED TRIBUTARY	_	3																
UPPER WABASH	GRANT CO	51201030601	INB0361_02B	MISSISSINEWA RIVER - UNNAMED TRIBUTARY	_	3				+	+	+	_	\vdash		+	+	_	\vdash	\vdash	-	
UPPER WABASH UPPER WABASH	GRANT CO GRANT CO	51201030601 51201030601	INB0361_T1001 INB0361_T1002	BUCK RUN DITCH HUMMEL CREEK	_	3				+	++	+	+	++	-+	++	++	-	+-	\vdash	- - - 	
UPPER WABASH	GRANT CO	51201030601		MISSISSINEWA RIVER - UNNAMED TRIBUTARY	_	3				+ + -	+ +	++-	+		\dashv	+ +	+		+ + -	1 1	- 	
UPPER WABASH	GRANT CO	51201030601		LITTLE CRANKE POND DITCH	_	3																

BASIN	COUNTY	HYDROLOGIC UNIT CODE	ASSESSMENT UNIT ID		4	duric de de	St.	Marion Marion	S. L.	A Discourse	a) Reference		get day		COMMUNICONS CONTRACTOR AND THE PARTY OF THE		STEEL		CODES PARS		St. Life St.
UPPER WABASH	WABASH CO	51201030602	INB0362_01	METOCINAH CREEK	2	5A	3		-+-			5A			_						
UPPER WABASH UPPER WABASH	GRANT CO GRANT CO	51201030602 51201030602	INB0362_T1001 INB0362_T1002	JOCINAH CREEK METOCINAH CREEK - UNNAMED TRIBUTARY	3	3	3	-		+	_	+	+		-		-				
UPPER WABASH	GRANT CO	51201030602	INB0362_T1002	METOCINAL CREEK - ONNAMED TRIBUTARY	_	3	3			+ +		+ +	+				-		-		
UPPER WABASH	WABASH CO	51201030603	INB0363_T1001	MISSISSINEWA RIVER - UNNAMED TRIBUTARY	3	3	3														
UPPER WABASH	WABASH CO	51201030603	INB0363_T1002	CART CREEK	3	3	3														
UPPER WABASH	WABASH CO	51201030603	INB0363_T1003	GRANT CREEK	3	3	3														
UPPER WABASH	WABASH CO	51201030603	INB0363_T1004	BADGER CREEK	3	3	3		-	+					_				_		
UPPER WABASH UPPER WABASH	WABASH CO WABASH CO	51201030603 51201030603	INB0363_T1005 INB0363_T1006	GRANT CREEK, NORTH BRANCH PEE DEE CREEK	3	3	3			+ +		+			-				-	 	
UPPER WABASH	WABASH CO	51201030604	INB0364 T1001	MUDDY BRANCH	3	3	3			1 1											
UPPER WABASH	WABASH CO	51201030604	INB0364_T1002	TENMILE CREEK	3	3	3														
UPPER WABASH	WABASH CO	51201030604	INB0364_T1003	MISSISSINEWA RIVER - UNNAMED TRIBUTARY	3	3	3														
UPPER WABASH	WABASH CO	51201030605	INB0365_T1001	ROCK RUN	3	3	3					\perp				$\sqcup \sqcup \sqcup$		\perp		 	
UPPER WABASH	WABASH CO	51201030605	INB0365_T1002	GOOSE CREEK	3	3	3	\vdash		+		+	+		-	 	_	+		 	
UPPER WABASH UPPER WABASH	WABASH CO WABASH CO	51201030605 51201030605	INB0365_T1003 INB0365_T1004	MISSISSINEWA RIVER - UNNAMED TRIBUTARY MISSISSINEWA RIVER - UNNAMED TRIBUTARY	3	-	3	\vdash		+		+ +	+			 		++-	+	 	
UPPER WABASH	WABASH CO	51201030605	INB0365_T1005	LISTON CREEK	3		3	\vdash		+ +		++-				 	$\neg \vdash$	+		 	
UPPER WABASH	WABASH CO	51201030605	INB0365_T1006	MISSISSINEWA RIVER - UNNAMED TRIBUTARY	3	3	3														
UPPER WABASH	WABASH CO	51201030605	INB0365_T1007	MISSISSINEWA RIVER - UNNAMED TRIBUTARY	3	3	3														
UPPER WABASH	WABASH CO	51201030605	INB0365_T1008	MISSISSINEWA RIVER - UNNAMED TRIBUTARY	3		3			+											
UPPER WABASH UPPER WABASH	WABASH CO WABASH CO	51201030605	INB0365_T1009	MISSISSINEWA RIVER - UNNAMED TRIBUTARY MISSISSINEWA RIVER - UNNAMED TRIBUTARY	3		3			+		+ +			-						
UPPER WABASH	MIAMI CO	51201030605 51201030605	INB0365_T1010 INB0365_T1011	MISSISSINEWA RIVER - UNNAMED TRIBUTARY	3		3		+++	+ +	_	+ +	+		-						
UPPER WABASH	MIAMI CO	51201030606	INB0366 01	MISSISSINEWA RIVER		3 !	_									5B					
UPPER WABASH	MIAMI CO	51201030606	INB0366_T1001	MISSISSINEWA RIVER - UNNAMED TRIBUTARY	3	3	3														
UPPER WABASH	MIAMI CO	51201030606	INB0366_T1002	MISSISSINEWA RIVER-UNNAMED TRIBUTARY	3	3	3														
UPPER WABASH	MIAMI CO	51201030606	INB0366_T1003	MISSISSINEWA RIVER-UNNAMED TRIBUTARY	_		3			+											
UPPER WABASH UPPER WABASH	MIAMI CO BLACKFORD CO	5120111160050 5120111160090	INB03P1022_00 INB03P1028 00	MISSISSINEWA RESERVOIR LAKE MOHEE	3	3 !	iB 2			+			_		+-	5B			_		
UPPER WABASH	BLACKFORD CO	5120111160090	INB03P1028_00	CAINS LAKE	_	3	3		+++	+ +	_	+ +	+		-						
UPPER WABASH	DELAWARE CO	5120111160090	INB03P1030_00	JACKSON LAKE	3	3	3														
UPPER WABASH	BLACKFORD CO	5120111160090	INB03P1031_00	PLACID, LAKE	3	3	3														
UPPER WABASH	GRANT CO	5120111160090	INB03P1032_00	DOLLAR LAKE	3	3	3			\perp		\perp									
UPPER WABASH	GRANT CO GRANT CO	5120111160090	INB03P1033_00	SPORTS LAKE TAYLOR LAKE	3	3	3			+		+ +			-						
UPPER WABASH UPPER WABASH	GRANT CO	5120111200010 5120111200010	INB03P1034_00 INB03P1035_00	BROOKHAVEN ADDITION LAKE		3	3		-	+ +		++			+-						
UPPER WABASH	GRANT CO	5120111160080	INB03P1036 00	LINCOLN COUNTRY CLUB LAKE	3	3	3														
UPPER WABASH	GRANT CO	5120111160060	INB03P1037_00	MARION, LAKE	3	3	3														
UPPER WABASH	GRANT CO	5120111160070	INB03P1038_00	WAGNER LAKE	3		3														
UPPER WABASH	GRANT CO	5120113050020	INB03P1039_00	LOEW LAKE NORTH	_	3			-	+					_				_		
UPPER WABASH UPPER WABASH	GRANT CO GRANT CO	5120113050020 5120113050020	INB03P1040_00 INB03P1041 00	LOEW LAKE SOUTH TAYLOR UNIVERSITY LAKE		3		-		+	_	+	+		-		-				
UPPER WABASH	BLACKFORD CO	5120113030020	INB03P1041_00	SHAMROCK LAKES (NORTH)		3				+		+ +	+			 		++	+	 	
UPPER WABASH	BLACKFORD CO	5120113020020	INB03P1043_00	SHAMROCK LAKES (CENTER)	3	3	3														
UPPER WABASH	BLACKFORD CO	5120113020020	INB03P1044_00	SHAMROCK LAKES (SOUTH)		3															
UPPER WABASH	NOBLE CO	51201040101	INB0411_03	BLUE RIVER		3		\vdash		+		+	_	FA	_	++-		+	-		
UPPER WABASH UPPER WABASH	NOBLE CO WHITLEY CO	51201040101 51201040101	INB0411_T1003 INB0411_T1004	HOSLER DITCH GROWCOCK BRANCH		3		\vdash		+	5 <i>A</i>		+-	5A 5A		 		++	+		
UPPER WABASH	NOBLE CO	51201040101	INB0411_T1004	BLUE RIVER - UNNAMED TRIBUTARY		3		\vdash	++-	+ +	- JF	`		5A SA	+	 	_	++	+	 	
UPPER WABASH	WHITLEY CO	51201040101	_	BLUE RIVER - UNNAMED TRIBUTARY		3				+		 		5A		 				 	
UPPER WABASH	WHITLEY CO	51201040102	INB0412_04	BLUE RIVER		3															
UPPER WABASH	WHITLEY CO	51201040102	INB0412_04A	BLUE RIVER - UNNAMED TRIBUTARY		3		$\vdash \vdash$		+		+	_		_			\perp			
UPPER WABASH UPPER WABASH	WHITLEY CO WHITLEY CO	51201040102 51201040102	INB0412_04B	BLUE RIVER - UNNAMED TRIBUTARY MALONEY DITCH		3		\vdash		+	5.4	+	+	5A	5A	 	_	+		 	
UPPER WABASH	WHITLEY CO	51201040102	INB0412_T1006 INB0412_T1007	MUD RUN	_	3		\vdash		++) JF	`	+	5A SA	JA.	 		+		+ + + -	
UPPER WABASH	NOBLE CO	51201040102	INB0412_T1007A	MUD RUN - UNNAMED TRIBUTARY		3				1 1		+ +						++			
UPPER WABASH	WHITLEY CO	51201040102	INB0412_T1008	EMERICK DITCH	2	3	3														
UPPER WABASH	WHITLEY CO	51201040102	INB0412_T1009	BLUE RIVER-UNNAMED TRIBUTARY	_	3															
UPPER WABASH	WHITLEY CO	51201040103	INB0413_01	BLUE RIVER	_	3			+	+		+	+	FA				+	_		
UPPER WABASH UPPER WABASH	WHITLEY CO WHITLEY CO	51201040103 51201040103	INB0413_T1008 INB0413_T1009	THORN CREEK COLE DITCH	_	3		\vdash	++-	+	5 <i>A</i>	` 		5A		 		+		+ + + -	
UPPER WABASH	WHITLEY CO	51201040103	INB0413_11009	ROUCH DITCH		3		\vdash		+		+ +				 		++			
UPPER WABASH	WHITLEY CO	51201040103		RITTENHOUSE DITCH		3				1 +											
UPPER WABASH	WHITLEY CO	51201040104	INB0414_03	MOSSMAN DITCH AND UNNAMED DITCH		3															
UPPER WABASH	WHITLEY CO	51201040104	INB0414_05	BLUE RIVER (DOWNSTREAM OF COLUMBIA CITY)	2	5A	3					5A									

BASIN	COUNTY	HYDROLOGIC UNIT CODE	ASSESSMENT UNIT ID	ASSESSMENT UNIT NAME	/,	dunit if		Sun or	A STATE OF S	de de la				Connection of the control of the con	E SE SE	A SE LEY	LES RE	duried de	PRIK	A LOS COLOR OF THE STATE OF THE	ST LEWISH THE CONTROL OF THE CONTROL
UPPER WABASH	WHITLEY CO	51201040104	INB0414_T1003	BLUE BABE BRANCH	5A		3	\sqcup					5A								
UPPER WABASH	WHITLEY CO	51201040104	INB0414_T1004 INB0421 01	PHILLIPS DITCH EEL RIVER	5A 5A	3	3				-+		5A 5A			-	\vdash			- - - 	
UPPER WABASH UPPER WABASH	ALLEN CO ALLEN CO	51201040201 51201040201	INB0421_01 INB0421 T1001	BENWARD DITCH	_	3	3	\vdash	5A		5A		5A 5A	5A	++	+	 			- - - 	
UPPER WABASH	ALLEN CO	51201040201	INB0421_T1001	SHOAFF DAWSON DITCH	5A		3		3A		37		5A	- JA							
UPPER WABASH	ALLEN CO	51201040202	INB0422_02	EEL RIVER	5A	3	5B						5A		5	В					
UPPER WABASH	ALLEN CO	51201040202	INB0422_T1001	WATTERSON DITCH	3	3	3														
UPPER WABASH	ALLEN CO	51201040202	INB0422_T1002	JOHNSON DITCH	5A		3				5A		5A								
UPPER WABASH	ALLEN CO	51201040202	INB0422_T1003	JOHNSON DITCH	5A		3	\vdash			5A		5A	5A			 				
UPPER WABASH	ALLEN CO	51201040202	INB0422_T1004	JOHNSON DITCH - UNNAMED TRIBUTARY	5A 5A		3	\vdash			5A 5A		5A	5A		-	-				
UPPER WABASH UPPER WABASH	ALLEN CO ALLEN CO	51201040202 51201040202	INB0422_T1005 INB0422_T1005A	JOHNSON DRAIN JOHNSON DRAIN - UNNAMED TRIBUTARY	3A	3	3				JA		JA	5A		-	 				
UPPER WABASH	WHITLEY CO	51201040203	INB0423 01	EEL RIVER	2		5B				5A		1 1 1		5	В					
UPPER WABASH	WHITLEY CO	51201040203	INB0423_T1000	LITTLE CEDAR LAKE OUTLET TO ROUND LAKE	3		3														
UPPER WABASH	WHITLEY CO	51201040203	INB0423_T1010	SMITH DITCH	5A	3	3						5A								
UPPER WABASH	WHITLEY CO	51201040203	INB0423_T1011	EEL RIVER-UNNAMED TRIBUTARY	3		3														
UPPER WABASH	WHITLEY CO	51201040203	INB0423_T1012	KRIDER DITCH	_	3		\sqcup		\vdash	-	\vdash	5A			_			_		
UPPER WABASH	WHITLEY CO	51201040203	_	EEL RIVER-UNNAMED TRIBUTARY	_		3		-		-		5A		-+		-			$\overline{}$	
UPPER WABASH UPPER WABASH	WHITLEY CO WHITLEY CO	51201040203 51201040204	INB0423_T1014 INB0424 04	KRIDER DITCH EEL RIVER		3 5A		 		\vdash	5A	 	5A	+	5	R	+ +	+	+	 	
UPPER WABASH	WHITLEY CO	51201040204	INB0424_04 INB0424 T1001	SOLON DITCH		_	3	\vdash			JA.		5A			-			_		
UPPER WABASH	WHITLEY CO	51201040204	INB0424_T1001	MILLER DITCH	_		3		1 1 1											 	
UPPER WABASH	WHITLEY CO	51201040204	INB0424_T1003	EEL RIVER-UNNAMED TRIBUTARY	3	3	3														
UPPER WABASH	WHITLEY CO	51201040204	INB0424_T1004	MOSSMAN DITCH	5A	5A	3				5A		5A								
UPPER WABASH	WHITLEY CO	51201040205	INB0425_01	GANGWER DITCH	_		3	\sqcup			5A		5A	5A							
UPPER WABASH	WHITLEY CO	51201040205	INB0425_02	GANGWER DITCH	2		3	\vdash	-				+		-+	_	\vdash			+	
UPPER WABASH UPPER WABASH	WHITLEY CO WHITLEY CO	51201040205 51201040205	INB0425_T1001 INB0425_T1002	REHLING DITCH KERCH DITCH		3	3				5A		5A			-	\vdash			- - - 	
UPPER WABASH	WHITLEY CO	51201040205	INB0425_11002 INB0431 03	SPRING CREEK	_	3	3						5A			-	 				
UPPER WABASH	WHITLEY CO	51201040301	INB0431_04	SPRING CREEK	2	3	3		1 1 1											 	
UPPER WABASH	WHITLEY CO	51201040301	INB0431_T1002	DOWELL DITCH	2	3	3														
UPPER WABASH	WHITLEY CO	51201040301	INB0431_T1004	JONES BRANCH	5A	3	3						5A								
UPPER WABASH	WHITLEY CO	51201040301	INB0431_T1005	SPRING CREEK-UNNAMED TRIBUTARY	5A		3	\sqcup			\perp		5A								
UPPER WABASH	WHITLEY CO	51201040301	INB0431_T1006	BROWN DITCH	3	3	3	\vdash			-+-			+		-	\vdash		_		
UPPER WABASH UPPER WABASH	WHITLEY CO WHITLEY CO	51201040301 51201040301	INB0431_T1006A INB0431_T1006B	BROWN DITCH - UNNAMED TRIBUTARY BROWN DITCH - UNNAMED TRIBUTARY	3	3 3	3	\vdash	+ + +				 		++	+			-	- - - 	
UPPER WABASH	WHITLEY CO	51201040301	INB0431_T1000B	SCHUMAN DITCH	_	3	3	\vdash					+++			+			_		
UPPER WABASH	WHITLEY CO	51201040301	INB0431_T1008	SATTISON DITCH	3		3														
UPPER WABASH	WHITLEY CO	51201040301	INB0431_T1009	ELON MAYNARD DITCH	2	3	3														
UPPER WABASH	WHITLEY CO	51201040301	INB0431_T1010	ELON MAYNARD DITCH - UNNAMED TRIBUTARY	3		3														
UPPER WABASH	WHITLEY CO	51201040304	INB0432_05	EEL RIVER - UNNAMED TRIBUTARY	2	5A		\vdash			5A						 				
UPPER WABASH	WHITLEY CO	51201040302	INB0432_06	SPRING CREEK		5A 5A		\vdash			5A 5A 5A 5A		5A 5A			-	-				
UPPER WABASH UPPER WABASH	WHITLEY CO WHITLEY CO	51201040302 51201040302	INB0432_07 INB0432_T1006	SPRING CREEK BETZNER BRANCH	_	3 3		\vdash	+ + +		SA SA		5A		++	+			-	- - - 	
UPPER WABASH	WHITLEY CO	51201040302	INB0432_T1007	KALER BRANCH		3			- - - 		5A	 	5A	+	 				_	- - - 	
UPPER WABASH	WHITLEY CO	51201040302	INB0432_T1008	LINVILLE DITCH	_	3															
UPPER WABASH	WHITLEY CO	51201040302	INB0432_T1009	FORD BRANCH	_	3															
UPPER WABASH	WHITLEY CO	51201040302	INB0432_T1010	KING BRANCH		3					5A		5A								
UPPER WABASH	WHITLEY CO	51201040302	INB0432_T1011	COMPTON DITCH		3		$\vdash \vdash$	-	\vdash	$-\!\!\!+\!\!\!\!-\!\!\!\!-$	\vdash	5A	-	\perp			+		+	
UPPER WABASH UPPER WABASH	WHITLEY CO WHITLEY CO	51201040302 51201040302	INB0432_T1012 INB0432_T1013	SCHONAUER DITCH CLEAR CREEK		3 5A		\vdash			5A 5A		5A 5A			-	-				
UPPER WABASH	WHITLEY CO	51201040302	INB0432_11013	SUGAR CREEK		3 3		\vdash	+ + +		5A 5A		5A		++	+			-	- - - 	
UPPER WABASH	WHITLEY CO	51201040303	INB0433_03	SUGAR CREEK	_	5A					5A		- JA								
UPPER WABASH	WHITLEY CO	51201040303	INB0433_T1004	BROWN DITCH	_	3													\neg		
UPPER WABASH	WHITLEY CO	51201040303	INB0433_T1005	CONNECTING STREAM BETWEEN TWO UNNAMED LAKES		3															
UPPER WABASH	WHITLEY CO	51201040303	INB0433_T1010	KAUFMAN DITCH	_	3		\Box										\bot			
UPPER WABASH	WHITLEY CO	51201040303	INB0433_T1011	HUFFMAN DITCH	_	5A		$\vdash \vdash$	-	\vdash	5A	\vdash	5A	\perp	\perp		\vdash	\rightarrow	\perp		
UPPER WABASH	WHITLEY CO	51201040303 51201040303	INB0433_T1012	GABLE DITCH SUGAR CREEK-UNNAMED TRIBUTARY	3	5A				\vdash	5A 5A	\vdash	+++	+	+		+	+	-		
UPPER WABASH UPPER WABASH	WHITLEY CO WHITLEY CO	51201040303	INB0433_T1013 INB0433_T1014	SUGAR CREEK - UNNAMED TRIBUTARY SUGAR CREEK - UNNAMED TRIBUTARY		5A 5A		 	- - - 	\vdash	5A 5A	 	5A	+	++	_	+ +	+	+	 	
UPPER WABASH	WHITLEY CO	51201040304	INB0434_04	EEL RIVER	_	3		 	 		1 1 5	 	5A		5	В	 		-	+ + +	
UPPER WABASH	WHITLEY CO	51201040304	INB0434_05	EEL RIVER	_	3							5A		5						
UPPER WABASH	WHITLEY CO	51201040304	INB0434_06	EEL RIVER	2	3	5B								5	В					
UPPER WABASH	WHITLEY CO	51201040304	INB0434_T1008	COUNTY FARM DITCH	_	3		╙┪		\Box	\bot	$\perp \perp$	5A	$\perp \perp 1$			oxdot				
UPPER WABASH	WHITLEY CO	51201040304	-	EEL RIVER-UNNAMED TRIBUTARY	_	3		$\vdash \vdash$	-	\vdash	-	\vdash	5A	\perp	\perp		\vdash	\rightarrow	\perp		
UPPER WABASH	WHITLEY CO	51201040304	INB0434_T1010	EEL RIVER-UNNAMED TRIBUTARY	3	3	3										\Box				

BASIN	COUNTY	HYDROLOGIC UNIT CODE	ASSESSMENT UNIT ID		/,	duricular sector	St S	SUMPTON SUMPTION	de sur de la company de la com	on chickey	Leggie OS		A SELECT	de de la constante de la const		AL MERCY		Junicie / Junicie / Junici	Si Si Si		k ki	And Richard	St. Line St.	Saludi
UPPER WABASH	WHITLEY CO	51201040304	INB0434_t1011	STONY CREEK		5A	3	\vdash			+	5A		5A				+						
UPPER WABASH	WHITLEY CO	51201040304	INB0434_T1012 INB0441 01	EEL RIVER - UNNAMED TRIBUTARY	2	5A 5A	3 5B				+	5A 5A	_	+++			5B	++			+			
UPPER WABASH UPPER WABASH	WHITLEY CO WHITLEY CO	51201040401 51201040401	INB0441_01 INB0441 T1007	EEL RIVER EEL RIVER - UNNAMED TRIBUTARY	3	3 3	3				+ +	JA		+ +			35	' 	+					_
UPPER WABASH	KOSCIUSKO CO	51201040401	INB0441_T1008	MISHLER DITCH	3	3	3				1 1							1 1						
UPPER WABASH	KOSCIUSKO CO	51201040401	INB0441_T1008A	MISHLER DITCH - UNNAMED TRIUBTARY	3	3	3																	
UPPER WABASH	KOSCIUSKO CO	51201040401	INB0441_T1008B	MISHLER DITCH - UNNAMED TRIBUTARY	3	3	3																	
UPPER WABASH	KOSCIUSKO CO	51201040401	INB0441_T1008C	MISHLER DITCH - UNNAMED TRIBUTARY	3	3	3				+			\perp			\perp	+						
UPPER WABASH	KOSCIUSKO CO	51201040402	INB0442_01	EEL RIVER	2		5B	\vdash	-		+		_	+	-		5B				-			
UPPER WABASH UPPER WABASH	KOSCIUSKO CO KOSCIUSKO CO	51201040402 51201040402	INB0442_T1008 INB0442_T1009	CRAZY CREEK HURRICANE CREEK	3	3	3				+ +	+		-				+ +		-				
UPPER WABASH	KOSCIUSKO CO	51201040402	INB0442_T1003	HURRICANE CREEK - UNNAMED TRIBUTARY	3	3	3				1 1							+ +						
UPPER WABASH	KOSCIUSKO CO	51201040402	INB0442_T1011	HURRICANE CREEK	3	3	3				1 1													
UPPER WABASH	KOSCIUSKO CO	51201040403	INB0443_00	Plunge/ Wheeler Creeks	2	3	3																	
UPPER WABASH	KOSCIUSKO CO	51201040403	INB0443_01	EEL RIVER	_		5B							$\perp \top$	\Box		5B	$\perp \perp \perp$						
UPPER WABASH	KOSCIUSKO CO	51201040403	INB0443_T1009	PLUNGE CREEK	_	1 -	3	\vdash			+	\rightarrow		+	\dashv	$-\!\!\!\!+$	+	+	\perp		_			\perp
UPPER WABASH	KOSCIUSKO CO	51201040403	INB0443_T1010	PLUNGE CREEK - UNNAMED TRIBUTARY	2	3 5A	3	\vdash	-		+	5A	_	5A	\dashv	+	+	+	+		+			+
UPPER WABASH UPPER WABASH	KOSCIUSKO CO WHITLEY CO	51201040403 51201040403	_	WHEELER CREEK WHEELER CREEK - UNNAMED TRIBUTARY	_	3 3					+	5A	_	5A		_		+ +			+			
UPPER WABASH	WABASH CO	51201040404	INB0444 01	EEL RIVER	_	3					1 1						5B	. 						
UPPER WABASH	KOSCIUSKO CO	51201040404	INB0444 T1001	EEL RIVER - UNNAMED TRIBUTARY	3		3				1 1						1 1 -							
UPPER WABASH	KOSCIUSKO CO	51201040404	INB0444_T1001A	EEL RIVER - UNNAMED TRIBUTARY	3	3	3																	
UPPER WABASH	WABASH CO	51201040404	INB0444_T1002	SIMONTON CREEK	3	3	3																	
UPPER WABASH	WHITLEY CO	51201040404	INB0444_T1003	SYCAMORE CREEK	3		3				+			\perp				+						
UPPER WABASH	WHITLEY CO	51201040404	INB0444_T1004	EEL RIVER - UNNAMED TRIBUTARY	3	3	3				+			-		-	-	+			-			
UPPER WABASH UPPER WABASH	WABASH CO WABASH CO	51201040405 51201040405	INB0445_01 INB0445_01A	PONY CREEK PONY CREEK - UNNAMED TRIBUTARY	3	3	3				+ +			+ +				+	+ +					+
UPPER WABASH	HUNTINGTON CO	51201040405	INB0445_01A	PONY CREEK - UNNAMNED TRIBUTARY	_		3				1 1							+ +						_
UPPER WABASH	WABASH CO	51201040405	INB0445_T1002	PONY CREEK - UNNAMED TRIBUTARY	_	3	3				1 1													
UPPER WABASH	WABASH CO	51201040405	INB0445_T1003	PEABODY DITCH	3	3	3																	
UPPER WABASH	WABASH CO	51201040405	INB0445_T1004	PONY CREEK - UNNAMED TRIBUTARY		3	3																	
UPPER WABASH	WABASH CO	51201040406	INB0446_01	CLEAR CREEK	3	3	3	\vdash			+							+						
UPPER WABASH UPPER WABASH	KOSCIUSKO CO KOSCIUSKO CO	51201040406	INB0446_01A INB0446 T1001	CLEAR CREEK - UNNAMED TRIBUTARY NELSON DITCH	3	3	3				+		_	+++				+			+			
UPPER WABASH	KOSCIUSKO CO	51201040406 51201040406	INB0446_T1001	ARTHUR DITCH	3	3	3				+		-			-		+++			+			_
UPPER WABASH	WABASH CO	51201040406	INB0446 T1003	CLEAR CREEK - UNNAMED TRIBUTARY	3	3	3				1 1													+
UPPER WABASH	WABASH CO	51201040407	INB0447_01	EEL RIVER	3	5A :	5B					5A					5B							
UPPER WABASH	WABASH CO	51201040407	INB0447_01A	EEL RIVER - UNNAMED TRIBUTARY	3	3	3																	
UPPER WABASH	WABASH CO	51201040407	INB0447_02	EEL RIVER	5A		5B				\perp	5A		5A			5B							
UPPER WABASH	WABASH CO	51201040407	INB0447_T1001	SWANK CREEK	2		3	\vdash	-		+	5A	_	+	-		+	+			-			
UPPER WABASH UPPER WABASH	WABASH CO WABASH CO	51201040407 51201040406	INB0447_T1002 INB0448 T1001	SWANK CREEK -UNNAMED TRIBUTARY NELSON DITCH	_	5A 3					+	5A	-	+ +		+		+ +		-	+			
UPPER WABASH	WABASH CO	51201040406	-	ARTHUR DITCH	_	3	-				+ +		-	+ +				+ +			+			
UPPER WABASH	KOSCIUSKO CO	51201040501	-	SILVER CREEK	_	3					1 1													
UPPER WABASH	KOSCIUSKO CO	51201040501	INB0451_01A	SILVER CREEK - UNNAMED TRIBUTARY	3	3	3																	
UPPER WABASH	KOSCIUSKO CO	51201040501	_	SILVER CREEK - UNNAMED TRIBUTARY	_	3		igsquare	\Box		$+$ \Box	\Box		$+$ \top	\bot		\bot	$+$ \top	$\perp \perp \Box$					
UPPER WABASH	KOSCIUSKO CO	51201040501	_	SILVER CREEK - UNNAMED TRIBUTARY	_	3		\vdash	-		++	\rightarrow	_	++	\dashv	_	+	+	+	-+	+			+
UPPER WABASH UPPER WABASH	KOSCIUSKO CO WABASH CO	51201040501 51201040501	INB0451_01D INB0451_02	SILVER CREEK - UNNAMED TRIBUTARY SILVER CREEK	_	3 5A		 	+		+	5A	_	++	\dashv	+	- - -	+ +	+	- -	+	 		+
UPPER WABASH	WABASH CO	51201040501	_	SILVER CREEK - UNNAMED TRIBUTARY	_	3 3		 	++		+	- JA		+	\dashv		 	+ +	++	- -				+
UPPER WABASH	WABASH CO	51201040501		SILVER CREEK - UNNAMED TRIBUARY	_	3					1 1	++		+	++			+ +						
UPPER WABASH	KOSCIUSKO CO	51201040501	INB0451_T1001	FUNK DITCH	3	3	3																	
UPPER WABASH	KOSCIUSKO CO	51201040501	INB0451_T1002	MORRETT DITCH		3					\bot			\bot \top				\bot \top						
UPPER WABASH	WABASH CO	51201040501		SILVER CREEK - UNNAMED TRIBUTARY	_	5A		\vdash			+	5A		+	\dashv		\bot	+			4			
UPPER WABASH	WABASH CO MIAMI CO	51201040501 51201040501	INB0451_T1004 INB0451_T1005	SILVER CREEK - UNNAMED TRIBUTARY SILVER CREEK - UNNAMED TRIBUTARY	_	5A 5A					+	5A 5A		++	\dashv	_	+	+	+	-+		 		+
UPPER WABASH UPPER WABASH	WABASH CO	51201040501	INB0451_11005 INB0451_T1006	NORDMAN DITCH	_	5A 5A			+		+	5A 5A	+	++	+		+	+	++	+	+-			+
UPPER WABASH	WABASH CO	51201040502	_	EEL RIVER		5A :	_				+ +	5A	+	++	++		5B	+ +	+	-				+
UPPER WABASH	WABASH CO	51201040502	INB0452_T1001	OTTER CREEK	_	3					1 1							1 †		†				+
UPPER WABASH	WABASH CO	51201040502	INB0452_T1002	OTTER CREEK	_	3																		
UPPER WABASH	WABASH CO	51201040502	INB0452_T1003	MILLER DITCH	_	3			\Box		\bot	\bot		\bot	\bot		\bot	\perp	\bot					
UPPER WABASH	WABASH CO	51201040502	INB0452_T1004	EEL RIVER - UNNAMED TRIBUTARY	_	3		\vdash	-		+		_	++	\dashv		+	+	+	-+	+			
UPPER WABASH UPPER WABASH	WABASH CO WABASH CO	51201040503 51201040503	INB0453_01 INB0453_02	BEARGRASS CREEK BEARGRASS CREEK	_	5A 5A		 			+	5A 5A		++	\dashv		+	+	+	+		 		
UPPER WABASH	WABASH CO	51201040503	INB0453_02 INB0453_02A	BEARGRASS CREEK - UNNAMED TRIBUTARY	_	3 3					+ +	JA	+	++	+	-+	+	+	+	+	+-			+
UPPER WABASH	WABASH CO	51201040503	-	BEARGRASS CREEK - UNNAMED TRIBUTARY	_	3					+ +		_	++		\dashv		+						+ 1

BASIN	COUNTY	HYDROLOGIC UNIT CODE	ASSESSMENT UNIT ID		/,	our set	JS J	Sing of State	set suppl	String S	Series S			dudit.	Reference of the second	Connection of the last			A SE A SE SE	DE PART	A LEGICAL STATE OF ST	REAL THE STATE OF
UPPER WABASH	WABASH CO	51201040503	_	BEARGRASS CREEK - UNNAMED TRIBUTARY	3	3	3				_		+	_		+	-			-		
UPPER WABASH UPPER WABASH	WABASH CO WABASH CO	51201040503 51201040503	INB0453_T1003 INB0453_T1004	STAVER DITCH BEARGRASS CREEK - UNNAMED TRIBUTARY	3	3	3			++	+		+							+ +		
UPPER WABASH	MIAMI CO	51201040504	INB0454 01	BOLLEY DITCH		3	3						1 1									
UPPER WABASH	FULTON CO	51201040504	INB0454_01A	BOLLEY DITCH - UNNAMED TRIBUTARY	3	3	3															
UPPER WABASH	FULTON CO	51201040504	INB0454_01B	BOLLEY DTICH - UNNAMED TRIBUTARY	3	3	3															
UPPER WABASH	FULTON CO	51201040504	INB0454_T1001	HARSH DITCH	2	3	3						+			+ +						
UPPER WABASH UPPER WABASH	FULTON CO MIAMI CO	51201040504 51201040504	INB0454_T1001A INB0454_T1002	HARSH DITCH - UNNAMED TRIBUTARY CRAIG DITCH	2	3	3			+++	-		+	-		+ +		-		+ +		
UPPER WABASH	MIAMI CO	51201040504	INB0454_T1002	BOLLEY DITCH	3	3	3	+ +		+ +	+		+ +	-		+ +		-				
UPPER WABASH	MIAMI CO	51201040504	INB0454_T1004	BOLLEY DITCH	2	3	3						1 1									
UPPER WABASH	WABASH CO	51201040504	INB0454_T1005	BOLLEY DITCH	3	3	3															
UPPER WABASH	WABASH CO	51201040505	INB0455_01	SQUIRREL CREEK	2		3	\perp		\perp			+									
UPPER WABASH	MIAMI CO MIAMI CO	51201040505 51201040505	INB0455_01A INB0455_02	SQUIRREL CREEK - UNNAMED TRIBUTARY	3	3 5A	3		_	++	_	5A	+	_		+	-		++	+	- 	
UPPER WABASH UPPER WABASH	WABASH CO	51201040505	INB0455_02 INB0455_T1001	SQUIRREL CREEK BERGER DITCH	2		3		+	++	_) JA	+	_		+ +	- - 		++	+ +	- 	
UPPER WABASH	MIAMI CO	51201040505	INB0455_T1002	SQUIRREL CREEK - UNNAMED TRIBUTARY	3	5A	-		\neg	+	\top	5A	+			1 1	 	\dashv	+	1 1		
UPPER WABASH	MIAMI CO	51201040505	INB0455_T1003	SQUIRREL CREEK - UNNAMED TRIBUTARY	3	5A						5A										
UPPER WABASH	WABASH CO	51201040506	INB0456_01	PAW PAW CREEK	3		_						\perp									
UPPER WABASH	WABASH CO	51201040506	INB0456_T1001	PAW PAW CREEK	_	3		-		+	-		+			+ +		_		-		
UPPER WABASH UPPER WABASH	WABASH CO WABASH CO	51201040506 51201040506	INB0456_T1002 INB0456_T1003	PAW PAW CREEK - UNNAMED TRIBUTARY PAW PAW CREEK - UNNAMED TRIBUTARY	3		2			+ +			+ +				- 					
UPPER WABASH	WABASH CO	51201040506	INB0456_T1004	PAW PAW CREEK - UNNAMED TRIBUTARY	3		2						1 1			1 1						
UPPER WABASH	WABASH CO	51201040506	INB0456_T1005	KEAFABER DITCH	3	3	2															
UPPER WABASH	WABASH CO	51201040506	INB0456_T1006	PRAIRIE CREEK	_		3															
UPPER WABASH	WABASH CO	51201040506	INB0456_T1007	SHARP DITCH	3		2	-		+	-		+			+ +		_		-		
UPPER WABASH UPPER WABASH	MIAMI CO WABASH CO	51201040507 51201040507	INB0457_01 INB0457_T1002	BACHELOR CREEK BEAMER DITCH	2	3	3			+	-		+	-		+ +		-				
UPPER WABASH	WABASH CO	51201040508	INB0457_11002	PAW PAW CREEK	_		2						1 1									
UPPER WABASH	MIAMI CO	51201040507	INB0458_02	PAW PAW CREEK	2	3	2															
UPPER WABASH	WABASH CO	51201040508	INB0458_T1001	OREN DITCH	_	3	2						\perp									
UPPER WABASH	WABASH CO	51201040508	INB0458_T1002	PAW PAW CREEK - UNNAMED TRIBUTARY	2	3	2	-		+	-		+			+ +		_		-		
UPPER WABASH UPPER WABASH	WABASH CO WABASH CO	51201040509 51201040509	INB0459_01 INB0459_02	EEL RIVER EEL RIVER	3		5B 5B			+ +		5A 5A					5B 5B					
UPPER WABASH	MIAMI CO	51201040509	INB0459_03	EEL RIVER	3		5B					5A					5B					
UPPER WABASH	MIAMI CO	51201040509	INB0459_T1001	EEL RIVER - UNNAMED TRIBUTARY	3	3	3															
UPPER WABASH	MIAMI CO	51201040601	INB0461_01	EEL RIVER	_		5B										5B					
UPPER WABASH	MIAMI CO MIAMI CO	51201040601	INB0461_01A	EEL RIVER - UNNAMED TRIBUTARY	3	3	3			++-	-		+			+ +						
UPPER WABASH UPPER WABASH	MIAMI CO	51201040601 51201040601	INB0461_T1002 INB0461_T1003	FLOWERS CREEK EEL RIVER - UNNAMED TRIBUTARY	3	3	3			++			+ +			+ +						
UPPER WABASH	MIAMI CO	51201040601	_	EEL RIVER - UNNAMED TRIBUTARY	_	3	-						1 1									
UPPER WABASH	MIAMI CO	51201040601	INB0461_T1005	FLOWERS CREEK	5A	3	3					5A		5A		5A						
UPPER WABASH	MIAMI CO	51201040601	INB0462_01	WEESAU CREEK	_	3		\perp		\perp			+									
UPPER WABASH UPPER WABASH	MIAMI CO MIAMI CO	51201040601 51201040601	INB0462_T1001 INB0462_T1002	ROBBINS DITCH WEESAU CREEK - UNNAMED TRIBUTARY	_	3			+	++	+	\vdash	++	_	\vdash	+		+	++	+	- 	
UPPER WABASH	MIAMI CO	51201040601	INB0462_T1002	WEESAU CREEK, LITTLE	_	3			-+	++	+	 	+ +			+ +	- - - 	+	++-	1		
UPPER WABASH	MIAMI CO	51201040601	INB0462_T1004	WEESAU CREEK - UNNAMED TRIBUTARY	_	3																
UPPER WABASH	MIAMI CO	51201040603	INB0462_T1006	EEL RIVER - UNNAMED TRIBUTARY	_	3							$\perp \Box$			$oxed{\Box}$				$ldsymbol{oxedsymbol{oxedsymbol{\square}}}$		
UPPER WABASH	MIAMI CO	51201040603	-	EEL RIVER	_	5A			_	++	_	5A			$\vdash \vdash$	+	5B	$-\!\!\!\!+$	++	+ -		
UPPER WABASH UPPER WABASH	MIAMI CO MIAMI CO	51201040603 51201040603	INB0463_02 INB0463_02A	EEL RIVER EEL RIVER - UNNAMED TRIBUTARY		5A 3			_	++	+	5A	++	-		+	5B	+	+ +	+ +	- 	
UPPER WABASH	MIAMI CO	5090203	INB0463 02B	EEL RIVER - UNNAMED TRIBUTARY	_	3							1 1			1 1						
UPPER WABASH	MIAMI CO	5090203	INB0463_T1001	WASHONIS CREEK	3	5A	3					5A										
UPPER WABASH	MIAMI CO	5090203	INB0463_T1002	EEL RIVER - UNNAMED TRIBUTARY	_	5A				$+ \top$		5A				$\perp \Box$	\perp		\perp	$oxed{\Box}$		
UPPER WABASH	MIAMI CO MIAMI CO	5090203 5090203	INB0463_T1003 INB0463_T1004	EEL RIVER - UNNAMED TRIBUTARY EEL RIVER - UNNAMED TRIBUTARY	_	5A 3			-+	+	+	5A	+			+	-+-	+	+	+ +		
UPPER WABASH UPPER WABASH	MIAMI CO	5090203	INB0463_11004 INB0463_T1005	EEL RIVER - UNNAMED TRIBUTARY	_	3			+	++	+	 	+	_	\vdash	+ +	- - - 	+	++		- 	
UPPER WABASH	MIAMI CO	5090203	INB0463_T1006	EEL RIVER - UNNAMED TRIBUTARY	_	3			\dashv		\top		+ +			+			++	1 1		
UPPER WABASH	MIAMI CO	5090203	INB0463_T1007	EEL RIVER - UNNAMED TRIBUTARY	3	3	3															
UPPER WABASH	MIAMI CO	5090203	INB0465_T1005	EEL RIVER - UNNAMED TRIBUTARY	_	3				$\perp \perp$			\perp			+	\bot		\perp	$oxed{oxed}$		
UPPER WABASH UPPER WABASH	CASS CO MIAMI CO	5090203 5090203	INB0471_01 INB0471 T1001	TWELVEMILE CREEK, EAST BRANCH EEL RIVER-UNNAMED TRIBUTARY	_	5A 3			_	+	+	5A	+			+	-+-	+	+	+	-+	
UPPER WABASH	MIAMI CO	5140101	INB0471_11001 INB0471 T1002	EEL RIVER-UNNAMED TRIBUTARY EEL RIVER-UNNAMED TRIBUTARY	_	3			+	++	+	 	+	_	\vdash	+ +	- - 	+	++	+	- 	
UPPER WABASH	MIAMI CO	5140101		EEL RIVER UNNAMED TRIBUTARY	_	3			-	++	\top	 	+ +			+ +	 	+	+ +		 	
UPPER WABASH	MIAMI CO	5140101	INB0471_T1004	UNNAMED STREAM (KOONTZ CEMETARY)	_	3								5A								
UPPER WABASH	MIAMI CO	5140101	INB0471_T1005	EEL RIVER-UNNAMED TRIBUTARY	3	3	3															

BASIN	COUNTY	HYDROLOGIC UNIT CODE	ASSESSMENT UNIT ID	ASSESSMENT UNIT NAME		C.URL W	to the state of th	THOR IS	gert Jur	ud so			SET SET		OSO OSO		SKAMATER)	is of	datig life	PAHS	*/ signatural signatura signatural signatural signatura s	\$\\\\\\\\\\\\\\\\\\\\\\\\\\\\\\\\\\\\\
						SUFFICIETY RECRET	Story	Sight/	MINOR ADMI		Ref St		Set of Se	TA RAPELLO		Strict Strict		//,	//	/	××////	/ //
UPPER WABASH	CASS CO	5140101	INB0471_T1006	EEL RIVER-UNNAMED TRIBUTARY	3	3 3		*/					Y / Y /		\\\\\\\\\\\\\\\\\\\\\\\\\\\\\\\\\\\\\\		\ \ \ \ \ \ \ \ \ \ \ \ \ \ \ \ \ \ \					
UPPER WABASH	MIAMI CO	5140101	INB0471_T1007	MILLS DITCH		3 3		_							_							
UPPER WABASH UPPER WABASH	CASS CO	5140101 5140101	INB0471_T1008 INB0471_T1009	MILLS TRIBUTARY NUMBER TWO ULERICH DITCH		3 3		+	+ +			+ +	+ +		+				+++	-		
UPPER WABASH	CASS CO	5140101	INB0472_01	TWELVEMILE CREEK, WEST FORK		3 3																
UPPER WABASH	CASS CO	5140101	INB0472_T1001	STUDEBAKER HIATT DITCH		3 3																
UPPER WABASH UPPER WABASH	CASS CO CASS CO	5140101 5140101	INB0472_T1002 INB0472_T1003	DALZALL DITCH TWELVE MILE CREEK, WEST FORK - UNNAMED TRIBUTARY		3 3		-	+ +	-		+ +	+ +		_	+ + +				-		
UPPER WABASH	CASS CO	5140101	INB0472_T1003	TWELVE MILE CREEK, WEST FORK - UNNAMED TRIBUTARY	_	3 3							1 1									
UPPER WABASH	CASS CO	5140101	INB0472_T1004	TWELVEMILE CREEK, WEST FORK - UNNAMED TRIBUTARY	_	3 3																
UPPER WABASH	CASS CO	5140101	INB0472_T1005	TWELVEMILE CREEK, WEST FORK - UNNAMED TRIBUTARY	_	3 3		_	+			\perp	\perp		_				\perp			
UPPER WABASH UPPER WABASH	CASS CO CASS CO	5140101 5140101	INB0473_01 INB0473_02	TWELVE MILE CREEK TWELVE MILE CREEK		3 3		_	+ +			+ +	+ +			+ + +					- 	
UPPER WABASH	CASS CO	5140101	INB0473_02 INB0473_T1001	GOOSE CREEK		3 3		_	+ +				1 1		-							
UPPER WABASH	CASS CO	51201040703	INB0473_T1002	TWELVE MILE CREEK-UNNAMED TRIBUTARY	3	3 3	3															
UPPER WABASH	CASS CO	51201040704	INB0474_02	EEL RIVER		3 5		_	+			\perp	\perp		_		5B		\perp			
UPPER WABASH UPPER WABASH	MIAMI CO MIAMI CO	51201040704 51201040704	INB0474_02A INB0474 T1004	EEL RIVER - UNNAMED TRIBUTARY EEL RIVER - UNNAMED TRIBUTARY	_	3 3		-	+++			+++	+		-		-					
UPPER WABASH	MIAMI CO	51201040704	INB0474_T1004	EEL RIVER - UNNAMED TRIBUTARY		3 3		_	+ +				1 1		-							
UPPER WABASH	MIAMI CO	51201040704	INB0474_T1006	EEL RIVER - UNNAMED TRIBUTARY	3	3 3	1															
UPPER WABASH	MIAMI CO	51201040704	INB0474_T1007	EEL RIVER - UNNAMED TRIBUTARY	_	3 3																
UPPER WABASH UPPER WABASH	MIAMI CO MIAMI CO	51201040704 51201040704	INB0474_T1008 INB0474_T1009	EEL RIVER - UNNAMED TRIBUTARY EEL RIVER - UNNAMED TRIBUTARY	_	3 3		_	+ +			+ +	+ +			+ + +					- 	
UPPER WABASH	CASS CO	51201040704	INB0474_11009 INB0474_T1010	EEL RIVER - UNNAMED TRIBUTARY		3 3		+	+++			+++	+ +		-					-		
UPPER WABASH	CASS CO	51201040704	INB0474_T1011	EEL RIVER - UNNAMED TRIBUTARY		3 3			1 1													
UPPER WABASH	CASS CO	51201040705	INB0475_01	EEL RIVER	_	5A 5						5A 5	Ą				5B					
UPPER WABASH	CASS CO	51201040705	INB0475_02	EEL RIVER	_	3 5			+				\perp		_		5B	\vdash				
UPPER WABASH UPPER WABASH	CASS CO CASS CO	51201040705 51201040705	INB0475_T1001 INB0475_T1002	MUD BRANCH EEL RIVER - UNNAMED TRIBUTARY		5A 3		-	+++			5A 5A	+ +		-		_	-				
UPPER WABASH	CASS CO	51201040705	INB0475_T1002	SPRING CREEK		5A 3			+ +			5A	+ +									
UPPER WABASH	CASS CO	51201040705	INB0475_T1004	SHACKELFORD DITCH	3	3 3	3															
UPPER WABASH	CASS CO	51201040705	INB0475_T1005	HOWARD DITCH	_	3 3		_	+			\perp	\perp		_				\perp			
UPPER WABASH UPPER WABASH	CASS CO CASS CO	51201040705 51201040705	INB0475_T1006 INB0475_T1007	TICK CREEK EEL RIVER - UNNAMED TRIBUTARY	_	3 3		_	+ +			+ +	+ +			+ + +					- 	
UPPER WABASH	CASS CO	51201040705	INB0475_11007	EEL RIVER - UNNAMED TRIBUTARY	_	3 3		+	+ +						-		-					
UPPER WABASH	CASS CO	51201040705	INB0475_T1009	FORGEY DITCH		3 3	:															
UPPER WABASH	WHITLEY CO	5120104030020	INB04P1029_00	ARNOLDS PIT	_	3 3																
UPPER WABASH	ALLEN CO	5120104010020	INB04P1030_00	EVERETT LAKE	_	3 3		_	+			+	_		_			\vdash		_		
UPPER WABASH UPPER WABASH	WHITLEY CO WHITLEY CO	5120104020030 5120104020020	INB04P1031_00 INB04P1032_00	BIG CEDAR LAKE BLUE LAKE	_	3 3	,	-	+ +	-		+ +	+ +	++		+ + +			+	5A		
UPPER WABASH	WHITLEY CO	5140202	INB04P1033_00	LITTLE CEDAR LAKE		3 3														5A		
UPPER WABASH	WHITLEY CO	5140202	INB04P1034_00	ROUND LAKE	_	2 3																
UPPER WABASH	WHITLEY CO	5140202	INB04P1035_00	SHRINER LAKE	_	2 3		_	+					5A			_					
UPPER WABASH UPPER WABASH	WHITLEY CO WHITLEY CO	5140202 5140202	INB04P1036_00 INB04P1037 00	BLACK LAKE LARWILL LAKE	_	3 3		+	++-		\vdash	+		++	+	+ + +	+	\vdash	+	5A	++++	
UPPER WABASH	WABASH CO	5140202	INB04P1038_00	LONG LAKE	_	3 3																
UPPER WABASH	WABASH CO	5140202	INB04P1039_00	LUKENS LAKE	_	2 3																
UPPER WABASH	KOSCIUSKO CO	5140202	INB04P1040_00	NORTH LITTLE LAKE		3 3		_	++			++	+	\dashv	\perp	+		\vdash	++	5A		
UPPER WABASH UPPER WABASH	NOBLE CO	5140202 5140202	INB04P1041_00 INB04P1042_00	MCHENRY LAKE LINDSEY LAKE	_	3 3		+	+ +	+		++	+	++	+	+ + +	-	\vdash	+	-	 	
UPPER WABASH	NOBLE CO	5140202	INB04P1043_00	KIESTER LAKE		3 3			+ +	\top		++	+ +	++	\dashv	+ + +	_		\dashv			
UPPER WABASH	WHITLEY CO	5140202	INB04P1044_00	KAREN LAKE	_	3 3																
UPPER WABASH	WHITLEY CO	5140202	INB04P1045_00	METZGER POND		3 3			+	+		++	+	\longrightarrow	\perp	+		\vdash	\rightarrow	_	-	
UPPER WABASH UPPER WABASH	WHITLEY CO WHITLEY CO	4050001080010 4050001090050	INB04P1046_00 INB04P1047_00	WILSON LAKE LITTLE WILSON LAKE	_	3 3		-	+++				+ +		-		_	-				
UPPER WABASH	WHITLEY CO	5120104030030	INB04P1047_00	ICE HOUSE LAKE		3 3		_	+ +	+		+ +	+	++	\dashv	+ + +	+	\vdash	+	-	- 	
UPPER WABASH	WHITLEY CO	5120104030030	INB04P1049_00	MENZIE LAKE		3 3		丄							丄							
UPPER WABASH	KOSCIUSKO CO	5120104050020	INB04P1050_00	SILVER LAKE		3 3			$+$ \top	\Box		\bot \top								5A		
UPPER WABASH	KOSCIUSKO CO WABASH CO	5120104050020 5120104040080	INB04P1051_00 INB04P1052 00	SOUTH LITTLE LAKE MUD LAKE	_	3 3		_	++	+	\vdash	++	+	\dashv	+	+	-	\vdash	++			
UPPER WABASH UPPER WABASH	WABASH CO	5120104040080	INB04P1052_00 INB04P1053_00	ROUND LAKE	_	3 3		_	+ +	+	 	++	+	++	+	+ + +	+	\vdash	++	-+	 	
UPPER WABASH	WABASH CO	5120104050050	INB04P1054_00	MCCOLLEY LAKE		3 3		\top	+ +	\top		++	+ +	++	\top	 	+			_	 	
UPPER WABASH	WABASH CO	5120104050050	INB04P1055_00	TWIN LAKES	_	3 3																
UPPER WABASH	WABASH CO	5120104050050	INB04P1056_00	BULL LAKE		3 3			+	+		++	+	\longrightarrow	\perp	+		\vdash	\rightarrow	_	-	
UPPER WABASH UPPER WABASH	WABASH CO WABASH CO	5120104050050 5120104070050	INB04P1057_00 INB04P1058 00	BEAR LAKE BROWN LAKE		3 3		_	+	+		+	+		-		_	\vdash	+	-		
OFFER WARASH	WADASH CU	3120104070050	11/10/14/10/20_00	DUOMIA TAVE	3	3 3									[

BASIN	COUNTY	HYDROLOGIC UNIT CODE	ASSESSMENT UNIT ID		/	duric ut	St Louis Legion Con	Solution of the solution of th	Ser Series	agailai dig	Sel so		SA SECTION SECTION	sudi sagiri	Secretary Secretary	AURICA SO			Julie Co	de Paris	A STATE STATE OF THE STATE OF T	ST THE ST	dured
UPPER WABASH	WABASH CO	5120104050030	INB04P1059_00	LOTZ LAKE	3	3	3				+		_			+							-
UPPER WABASH UPPER WABASH	KOSCIUSKO CO WABASH CO	5120104040080 5120104050030	INB04P1060_00 INB04P1061 00	BEIGH LAKE FLAT LAKE	3	3	3	+ +		+	+		-	+	+ +	+			+ +				_
UPPER WABASH	FULTON CO	5120104050050	INB04P1062_00	SUMMIT LAKE	_	3	3			+ +	+ +		-	+ +	+ +	+ +		-	+ +				
UPPER WABASH	FULTON CO	5120104050050	INB04P1063_00	UPPER SUMMIT LAKE	3	3	3																
UPPER WABASH	FULTON CO	5120104050050	INB04P1064_00	LANDIS LAKE	3	3	3																
UPPER WABASH	MIAMI CO	5120104050050	INB04P1065_00	GAERTE LAKE	3	3	3				\perp												
UPPER WABASH	CASS CO	5120104070050	INB04P1066_00	STUBER LAKE	3	3	3	-			+			+		+							-
UPPER WABASH UPPER WABASH	CASS CO WHITLEY CO	5120104070060 5120104020040	INB04P1067_00 INB04P1068 00	PERRY, LAKE CHARLES SANDERSON LAKE	3	3	3	+ +			+		_	+	+	+++			+ +				
UPPER WABASH	CASS CO	5120104020040	INB0511 01	CROOKED CREEK	3	3	3				+++		-	+ +	+ +	++		-					+
UPPER WABASH	CASS CO	51201050101	INB0511 T1001	RILEY DITCH	3	3	3																
UPPER WABASH	CASS CO	51201050101	INB0511_T1002	CROOKED CREEK - UNNAMED TRIBUTARY	3	3	3																
UPPER WABASH	CASS CO	51201050102	INB0512_01	CROOKED CREEK	3	3	3				\perp												
UPPER WABASH	CASS CO	51201050102	INB0512_T1001	MILLER DITCH	3	3	3			+	+	\longrightarrow		+	+	+			+	+	-		-
UPPER WABASH UPPER WABASH	CASS CO CASS CO	51201050102 51201050102	INB0512_T1002 INB0512_T1003	ROLHAUSEN DITCH BUSARD DITCH	3		3		-+	+	+			+	+	+		_	+	+	- 		-
UPPER WABASH	CASS CO	51201050102	INB0512_11003 INB0512_T1004	CROOKED CREEK - UNNAMED TRIBUTARY			3			++-	+	++	+	+	+	+	++	-	++-	+ +	- 		
UPPER WABASH	CASS CO	51201050102	INB0513 01	CROOKED CREEK		3	-																
UPPER WABASH	CASS CO	51201050103	INB0513_01A	CROOKED CREEK - UNNAMED TRIBUTARY	3	3	3																
UPPER WABASH	CASS CO	51201050103	INB0513_01B	CROOKED CREEK - UNNAMED TRIBUATARY	3	3	3																
UPPER WABASH	CASS CO	51201050103	INB0513_T1001	MYERS DITCH	3		3																
UPPER WABASH	CASS CO	51201050103	INB0513_T1002	GALBREATH DITCH	5A	_	3	-		+	+		_	5A	+	+			+ +				
UPPER WABASH UPPER WABASH	CASS CO CASS CO	51201050103 51201050103	INB0513_T1003 INB0513_T1004	CROOKED CREEK - UNNAMED TRIBUTARY CROOKED CREEK - UNNAMED TRIBUTARY	3		3	+ +			+		_	+	+	+++							_
UPPER WABASH	CASS CO	51201050103	INB0513_T1004	CROOKED CREEK - UNNAMED TRIBUTARY	3	3	3			+ +	+ +		-	+ +	+ +	+ +		-	+ +				
UPPER WABASH	CASS CO	51201050104	INB0514_02	WABASH RIVER		_	5B					4A			1 4	IA A	5B						
UPPER WABASH	CASS CO	51201050104	INB0514_02A	WABASH RIVER - UNNAMED TRIBUTARY	3	3	3																
UPPER WABASH	CASS CO	51201050104	INB0514_T1007	GOOSE CREEK	2	5A	3				\perp	5A											
UPPER WABASH	CASS CO	51201050104	INB0514_T1008	WABASH RIVER - UNNAMED TRIBUTARY	2	5A	3	\perp			+	5A		+	\perp	+							
UPPER WABASH UPPER WABASH	CASS CO CASS CO	51201050104 51201050104	INB0514_T1009 INB0514_T1010	WABASH RIVER - UNNAMED TRIBUTARY WABASH RIVER - UNNAMED TRIBUTARY	2	5A 5A	3				+++	5A 5A	_	+	+ +	+++							-
UPPER WABASH	CASS CO	51201050104	INB0514_T1010	WADASH RIVER - ORIVAIVIED TRIBOTART	3	3	3			+ +	+ +	JA.	-	+ +	+ +	+ +		-	+ +				
UPPER WABASH	CASS CO	51201050104	INB0514_T1012	WABASH RIVER - UNNAMED TRIBUTARY	2	5A	3					5A											
UPPER WABASH	CASS CO	51201050104	INB0514_T1012A	WABASH RIVER - UNNAMED TRIBUTARY	2	5A	3					5A											
UPPER WABASH	CASS CO	51201050104	INB0514_T1013	WABASH RIVER - UNNAMED TRIBUTARY	2	5A	3					5A											
UPPER WABASH	CASS CO	51201050104	INB0514_T1014	WABASH RIVER - UNNAMED TRIBUTARY	2	5A	3	-		+	+	5A	_	+	+	+			+ +				
UPPER WABASH UPPER WABASH	CASS CO CASS CO	51201050104 51201050104	INB0514_T1014A INB0514_T1015	WABASH RIVER - UNNAMED TRIBUTARY GRANTS RUN	2	5A 5A	3		-		+	5A 5A	-	+ + -	+	+		-	+ +				_
UPPER WABASH	CASS CO	51201050104	INB0514_T1016	FITZERS DITCH	3		3				+ +	3/1		+ + -		+ +							_
UPPER WABASH	CASS CO	51201050201	INB0521_01	ROCK CREEK	3	3	3																
UPPER WABASH	CASS CO	51201050201	INB0521_T1001	PHILLIPS DITCH	3	3	3																
UPPER WABASH	CASS CO	51201050201	INB0521_T1002	ROCK CREEK - UNNAMED TRIBUTARY	_	3					\perp			+		\rightarrow							
UPPER WABASH UPPER WABASH	CASS CO CARROLL CO	4100003050060 51201050202	INB0521_T1003 INB0522 01	TONEY DITCH LITTLE ROCK CREEK	_	3					+ +			+ +	+ +	+++			+ +				
UPPER WABASH	CARROLL CO	51201050202	INB0522_01 INB0522_T1008	DRY RUN DITCH		3			-	+ +	+	++	+	+ +	+	+	++		+ +	+			
UPPER WABASH	CARROLL CO	51201050202	INB0522_T1009	HOMBURG DITCH	_	3				+ +	+			+ +	+ +	++			+ +		 		
UPPER WABASH	CARROLL CO	51201050203	INB0523_01	ROCK CREEK	3	3	3																
UPPER WABASH	CARROLL CO	51201050203	INB0523_T1001	MARTIN DITCH		3																	
UPPER WABASH	CARROLL CO	51201050203	INB0523_T1002	ROCK CREEK - UNNAMED TRIBUTARY	_	3				+	+	\longrightarrow		+	+	\dashv	-		+	+			$\perp \perp \perp \mid$
UPPER WABASH	CARROLL CO	51201050203	INB0523_T1003	ANSBERRY BIRD DITCH	_	3		-			+			+		+			+ +				
UPPER WABASH UPPER WABASH	WHITE CO CARROLL CO	51201050204 51201050204	INB0524_01 INB0524_02	BURNETTS CREEK BURNETTS CREEK	_	3			_	+ +	+ +	++		+ +	+ +	++	++		+ +	+ +	- 		+
UPPER WABASH	CASS CO	51201050204	INB0524_02	BURNNETS CREEK - UNNAMED TRIBUTARY	_	3			_	+ +	+ +	++	_	+ +	+ +	++	++		+ +		 		+
UPPER WABASH	CARROLL CO	51201050204	INB0524_T1002	BURNETTS CREEK - UNNAMED TRIBUTARY		3																	
UPPER WABASH	CARROLL CO	51201050204	INB0524_T1003	BURNETTS CREEK - UNNAMED TRIBUTARY	_	3																	
UPPER WABASH	CARROLL CO	51201050204	INB0524_T1004	BUNRETTS CREEK - UNNAMED TRIBUTARY	_	3			_	$\bot\bot$	\bot	\perp		\bot	+	\bot	\perp		\bot	$\downarrow \downarrow \downarrow$			\perp
UPPER WABASH	CARROLL CO	51201050204	INB0524_T1005	BURNETTS CREEK - UNNAMED TRIBUTARY	_	3	_		-+	+	+			+	++	+	\dashv		+	+			
UPPER WABASH UPPER WABASH	CARROLL CO CARROLL CO	51201050205 51201050205	INB0525_01 INB0525_T1001	ROCK CREEK SLUSSER DITCH	_	5A 3			-+	+	+	5A	-+	+	+	+	\dashv	_	+ +	+	 		+
UPPER WABASH	CARROLL CO	51201050205	INB0525_T1001	APPLETON DITCH	_	3			_	+ +	+ +		_	+ +	+ +	+ +	++		+ + -	+			+
UPPER WABASH	CARROLL CO	51201050205	INB0525_T1003	ROCK CREEK - UNNAMED TRIBUTARY	_	3	_				1 1				1 1				1 1		- 		
UPPER WABASH	CARROLL CO	51201050205	INB0525_T1004	ROCK CREEK - UNNAMED TRIBUTARY	_	5A						5A											
UPPER WABASH	CARROLL CO	51201050205	INB0525_T1005	ROCK CREEK - UNNAMED TRIBUTARY	_	3			_	\perp	+	-		+	+	\dashv	\perp		\bot				\perp
UPPER WABASH	CARROLL CO	51201050205	INB0525_T1006	ROCK CREEK - UNNAMED TRIBUTARY	_	3			-+	+	+	\dashv		+	+	+	-		+ +	+	- 		+
UPPER WABASH	CARROLL CO	51201050205	INB0525_T1007	ROCK CREEK - UNNAMED TRIBUTARY	_	3																	上

BASIN	COUNTY	HYDROLOGIC UNIT CODE	ASSESSMENT UNIT ID	ASSESSMENT UNIT NAME		S. Str. Jo	K SK SK	THOM SE			district	io ordis	Luci	1 Jagge	Connection	E SE	Set late la	, rissir)	SE THE SET OF SET OF	ST PARTS	A State Stat	Soft it light	is solved
						Mr. Cell	St Str	J.GR.	WHOLE STAIRS		OLIVE S		et Net	o' ne die	5 RIX				//		*////		
UPPER WABASH	CARROLL CO	51201050206	INB0526_01	WABASH RIVER	4A	2 5B		*/				/ \ \ \ \ \	7 87		4A		5B	1 1					
UPPER WABASH	CARROLL CO	51201050206	INB0526_T1008	WABASH RIVER UNNAMED TRIBUTARY	_	3 3																	
UPPER WABASH UPPER WABASH	CASS CO CARROLL CO	51201050206 51201050206	INB0526_T1009 INB0526_T1010	KEEPS CREEK WABASH RIVER - UNNAMED TRIBUTARY	_	3 3									+	++		+ +					
UPPER WABASH	CASS CO	51201050206	INB0526_T1011	BENNER DITCH	_	3 3				+					+ +			1 1					
UPPER WABASH	CARROLL CO	51201050206	INB0526_T1012	WABASH RIVER - UNNAMED TRIBUTARY		3 3																	
UPPER WABASH	CARROLL CO	51201050206	INB0526_T1013	WABASH RIVER - UNNAMED TRIBUTARY	_	3 3				_					+	\rightarrow		+ +					
UPPER WABASH UPPER WABASH	CARROLL CO CARROLL CO	51201050206 51201050206	INB0526_T1014 INB0526_T1015	WABASH RIVER - UNNAMED TRIBUTARY LITTLE ROCK CREEK		3 3		+		+					+	++		+					
UPPER WABASH	CARROLL CO	51201050206	INB0531_01	RATTTLESHAKE CREEK	_	3 3																	
UPPER WABASH	CARROLL CO	51201050301	INB0531_T1001	BECK WARD DITCH	_	3 3							\vdash	\perp		\rightarrow							
UPPER WABASH UPPER WABASH	CARROLL CO CARROLL CO	51201050301 5120105030020	INB0531_T1002 INB0532 00	HARDY DITCH RATTLESNAKE CREEK (UPSTREAM OF CR 700W)	_	3 3		-	+ + +	_	+ +		-	++-		++							
UPPER WABASH	CARROLL CO	5120105030020	INB0532_00	RATTLESNAKE CREEK	_	3 3			1 1						+ +			+ +					
UPPER WABASH	CARROLL CO	51201050302	INB0532_02A	RATTLESNAKE CREEK - UNNAMED TRIBUTARY	3	3 3																	
UPPER WABASH	CARROLL CO	51201050302	INB0532_02B	RATTLESNAKE CREEK - UNNAMED TRIBUTARY	_	3 3							\vdash	\perp		\rightarrow							
UPPER WABASH UPPER WABASH	CARROLL CO CARROLL CO	51201050302 51201050302	INB0532_02C INB0532_T1006	RATTLESNAKE CREEK - UNNAMED TRIBUTARY RATTLESNAKE CREEK - UNNAMED TRIBUTARY	_	3 3			+ + +	_	+		\vdash	+	+	+		+					
UPPER WABASH	CARROLL CO	51201050302	INB0532_T1000	RATTLESNAKE CREEK - UNNAMED TRIBUTARY		3 3			1 1						+ +			+ +					
UPPER WABASH	CARROLL CO	51201050302	INB0532_T1008	RATTLESNAKE CREEK - UNNAMED TRIBUTARY	_	3 3																	
UPPER WABASH	CARROLL CO	5120105030040	INB0533_01	WABASH RIVER	_	4A 5B		_		_		4A			4A		5B						
UPPER WABASH UPPER WABASH	CARROLL CO CARROLL CO	51201050303 51201050303	INB0533_01A INB0533_01B	WABASH RIVER - UNNAMED TRIBUTARY WABASH RIVER - UNNAMED TRIBUTARY	_	3 3		+	+ + +	_	-		 	++-		+	-						
UPPER WABASH	CARROLL CO	51201050303	INB0533_T1001	MITCHELL CREEK		3 3																	
UPPER WABASH	CARROLL CO	51201050303	INB0533_T1002	PLEASANT RUN	_	5A 3						5A											
UPPER WABASH	CARROLL CO	51201050303	INB0533_T1003	TANNERY BRANCH	_	5A 3			+	_	-	5A	 ,			++		+					
UPPER WABASH UPPER WABASH	HOWARD CO MIAMI CO	51201050401 51201050401	INB0541_01 INB0541 T1001	DEER CREEK COPPER CREEK	_	5A 3 3 3		+	+ + +	_	-	5A	 	6A	5A	+	-						-
UPPER WABASH	MIAMI CO	51201050402	INB0542_01	DEER CREEK	_	3 3																	
UPPER WABASH	MIAMI CO	51201050402	INB0542_T1001	MILLER DITCH		3 3																	
UPPER WABASH UPPER WABASH	MIAMI CO MIAMI CO	51201050402	INB0542_T1002 INB0542_T1003	SHROCK DITCH KLISE DITCH		3 3		-	+ + +	+		_	\vdash	+	+	+	-	+					
UPPER WABASH	MIAMI CO	51201050402 51201050402	INB0542_T1003	JENKINS DITCH		3 3			+ + +														
UPPER WABASH	MIAMI CO	51201050402	INB0542_T1005	WISE DITCH	3	3 3																	
UPPER WABASH	HOWARD CO	51201050403	INB0543_01	DEER CREEK, SOUTH FORK	_	3 3							\vdash	\perp		\rightarrow							
UPPER WABASH UPPER WABASH	HOWARD CO MIAMI CO	51201050403 51201050404	INB0543_T1001 INB0544 01	MATTHEW ANAKER DITCH DEER CREEK, SOUTH FORK	_	3 3		_		+	-		\vdash		+	++		+					
UPPER WABASH	CASS CO	51201050404	INB0544_02	DEER CREE, SOUTH FORK	_	3 3		+		+					+ +			1 1					
UPPER WABASH	HOWARD CO	51201050404	INB0544_T1001	HENDERSON DITCH		3 3																	
UPPER WABASH	CASS CO	51201050404	INB0544_T1002	DEER CREEK, SOUTH FORK - UNNAMED TRIBUTARY		3 3										\rightarrow							
UPPER WABASH UPPER WABASH	HOWARD CO CASS CO	51201050404 51201050405	INB0544_T1003 INB0545 01	KINGERY DITCH DEER CREEK		3 3				+	+ +				+	++		+ +					-
UPPER WABASH	FULTON CO	51201040504	INB0545_01B	BOLLEY DITCH - UNNAMED TRIBUTARY		3 3																	
UPPER WABASH	MIAMI CO	51201050405	INB0545_T1001	DEER CREEK - UNNAMED TRIBUTARY	_	3 3																	
UPPER WABASH UPPER WABASH	MIAMI CO CASS CO	51201050405 51201050405	INB0545_T1002 INB0545_T1003	DEER CREEK - UNNAMED TRIBUTARY RUSSELL DITCH	_	3 3		-	+ + +	+		_	\vdash	+	+	+	-	+					
UPPER WABASH	CASS CO	51201050405	INB0545_T1005	DEER CREEK - UNNAMED TRIBUTARY	_	3 3			+ + +														
UPPER WABASH	CASS CO	51201050405	INB0545_T1005	DEER CREEK - UNNAMED TRIBUTARY	_	3 3																	
UPPER WABASH	CASS CO	51201050405	INB0545_T1006	DEER CREEK - UNNAMED TRIBUTARY		3 3							\vdash	\perp		\rightarrow							
UPPER WABASH UPPER WABASH	CASS CO CASS CO	51201050405 51201050405	INB0545_T1007 INB0545_T1008	DEER CREEK - UNNAMED TRIBUTARY DEER CREEK - UNNAMED TRIBUTARY	_	3 3		+	+ + +	+	-			+	+	+		+			+++		
UPPER WABASH	HOWARD CO	51201050501	INB0551_01	LITTLE DEER CREEK	_	5A 2		+		+		5A	5	iA .	5A			1 1					
UPPER WABASH	HOWARD CO	51201050501	INB0551_T1001	WOOD BRANCH		3 2																	
UPPER WABASH	HOWARD CO	51201050501	INB0551_T1002	DREDGE DITCH		3 2		\perp	+	\perp	+		\vdash	+	+	\rightarrow	\perp	+					
UPPER WABASH UPPER WABASH	HOWARD CO HOWARD CO	51201050502 51201050502	INB0551_T1003 INB0551_T1004	HARTMAN DITCH GILBERT DITCH		3 2		+	+ + +	+	+	-	\vdash	+	+	+	+	+		\vdash	 		+
UPPER WABASH	HOWARD CO	51201050502	INB0551_T1005	YOUNG DITCH	_	3 2			+ + +	\dashv	+		\vdash	++-	+ +	++		+ +		\vdash	 		+
UPPER WABASH	CARROLL CO	51201050502	INB0552_01	TURLEY DITCH	_	3 3																	
UPPER WABASH	CARROLL CO	51201050502	INB0552_T1001	ZARTMAN DITCH	_	3 3		_	+		+		\vdash	+	+	\rightarrow		1 1			-		
UPPER WABASH UPPER WABASH	CASS CO CARROLL CO	51201050502 51201050502	INB0552_T1002 INB0552_T1003	PETER DITCH MCCLOSKEY DITCH	_	3 3		+	+ + +	+	+	-	\vdash	+	+	+	-	+	_	\vdash	- - - - - - - - - 		+
UPPER WABASH	CARROLL CO	5120105050060	INB0553_01	LITTLE DEER CREEK	_	5A 2			+ + +	+	+ +	5A		++-	+	++		\dagger			 		+
UPPER WABASH	CARROLL CO	51201050503	INB0553_T1018	RIDENOUR DITCH	2	3 2																	
UPPER WABASH	CARROLL CO	51201050504	INB0554_01	PAINT CREEK	_	5A 3		\perp	\Box		\rightarrow	5A	LI		\bot	\Box		$+ \Box$					\perp
UPPER WABASH UPPER WABASH	CARROLL CO CARROLL CO	51201050504 51201050504	INB0554_T1001 INB0554_T1002	PRICE PLANK DITCH COHEE DITCH	_	5A 3 5A 3		-	+++	+		5A 5A	\vdash	+	+	++		+		\vdash			
OPPER WABASH	CARRULL CU	51201050504	11007 TITLE TOOL	COREE DITOR	2	5A 3						3A								11			

BASIN	COUNTY	HYDROLOGIC UNIT CODE	ASSESSMENT UNIT ID				\$	A PLEASE PROPERTY AND	September Street, September St			SER CLA		LOS CONTROL		notice se list is		2012 2019	and the state of t	St. Lind the distribution of the state of th
UPPER WABASH	CARROLL CO	51201050505	INB0555_01	BACHELOR RUN	3	3	3	\dashv	\bot	\perp	\perp	_				$\perp \perp$				
UPPER WABASH	CARROLL CO	51201050505	INB0555_02	BACHELOR RUN	_		3	$-\!\!+\!\!$	+++	+		-		_	+	+	-+-	_		
UPPER WABASH	CARROLL CO CARROLL CO	51201050506	INB0556_01 INB0556_T1001	BACHELOR RUN	2	5A 5A	<u> </u>	$-\!\!\!+\!\!\!\!-$	+++	+++	5A 5A	-		-		+ +	+			
UPPER WABASH UPPER WABASH	CARROLL CO	51201050506 51201050506	INB0556 T1002	KUNS DITCH SHIRAR DITCH	2	5A	,	-+	+++	+++	5A	-				+ +	++	-		
UPPER WABASH	CARROLL CO	51201050506	INB0556 T1003	BACHELOR RUN - UNNAMED TRIBUTARY	2	5A	3	-	+++	+ +	5A					+ +				
UPPER WABASH	CASS CO	51201050507	INB0557 01	DEER CREEK	2	5A	2	-	+		5A				1 1 1					
UPPER WABASH	CARROLL CO	51201050507	INB0557_02	DEER CREEK	2	3	2													
UPPER WABASH	CARROLL CO	51201050507	INB0557_02A	DEER CREEK - UNNAMED TRIBUTARY	3	3	3													
UPPER WABASH	CARROLL CO	51201050507	INB0557_03	DEER CREEK	3	3 5	БВ		\bot						5B					
UPPER WABASH	CASS CO	51201050507	INB0557_T1003	MUNSON DITCH	3	3	3	+	+++		-					+				
UPPER WABASH	CASS CO	51201050507	INB0557_T1004	BROWN DITCH	3	3	3	$-\!\!+\!\!$	+++	+		-		-	+	+	-+-			
UPPER WABASH UPPER WABASH	CARROLL CO CARROLL CO	5120105050030 51201050508	INB0557_T1005 INB0558 01	DEER CREEK-UNNAMED TRIBUTARY DEER CREEK	2	5A 5	3 5B	-+	+++	+	5A 5A	+		-	5B	+	+			
UPPER WABASH	CARROLL CO	5120105050120	INB0558 02	DEER CREEK	2		B B	-+	+++	+++	JA	-		-	5B	+ +	++			
UPPER WABASH	CARROLL CO	5120105050080	INB0558_02	DEER CREEK (AT CAMDEN)	2	5A		+	+++	++	5A	+	 	_	1 1 1 38	+		+		
UPPER WABASH	CARROLL CO	51201050508	INB0558_T1010	SINES DITCH	3		3	\top	+++	+ +					 					
UPPER WABASH	CARROLL CO	51201050508	INB0558_t1011	DEER CREEK - UNNAMED TRIBUTARY	3	3	3													
UPPER WABASH	CARROLL CO	51201050508	INB0558_T1012	JOHNS DITCH	3	3	3													
UPPER WABASH	CARROLL CO	51201050508	INB0558_T1013	DEER CREEK - UNNAMED TRIBUTARY		3		$-\!\!\!+$	+++	\perp		_				+				
UPPER WABASH	CARROLL CO	51201050508	INB0558_T1014	BRIDGE CREEK	_		3	$-\!\!+\!\!$	+++	+		-		-	+	+	-+-			
UPPER WABASH UPPER WABASH	CARROLL CO CARROLL CO	51201050508 51201050508	INB0558_T1015 INB0558_T1016	ROBINSON BRANCH WABASH AND ERIE CANAL	3		3	-+	+++	+		+		-	+ + -	+	+			
UPPER WABASH	CARROLL CO	51201050601	INB0561 01	SUGAR CREEK	3	5A	3	-+	+++	+++	5A	-		-	+ + +	+ +	++			
UPPER WABASH	TIPPECANOE CO	51201050601	INB0561 02	SUGAR CREEK			3	-	+		5A		 		 	† †				
UPPER WABASH	CARROLL CO	51201050601	INB0561_T1001	SUGAR CREEK, BRANCH ONE	3	5A	3	\top			5A									
UPPER WABASH	CARROLL CO	51201050601	INB0561_T1002	HUGHES DITCH	3	5A	3				5A									
UPPER WABASH	CARROLL CO	51201050601	INB0561_T1003	LITTLE SUGAR CREEK	3	5A	3	\Box			5A									
UPPER WABASH	TIPPECANOE CO	51201050601	INB0561_T1004	SUGAR CREEK - UNNAMED TRIBUTARY	2		3	\perp	\bot		5A									
UPPER WABASH	TIPPECANOE CO	51201050602	INB0562_01	WABASH RIVER	4A		iB	+	+++		4A			4A	5B	+				
UPPER WABASH UPPER WABASH	TIPPECANOE CO TIPPECANOE CO	51201050602 51201050602	INB0562_T1001 INB0562_T1002	WABASH AND ERIE CANAL BRIDGE CREEK	3	3	3	+	+++	+++	++		+++		+	+				
UPPER WABASH	CARROLL CO	51201050602	INB0562 T1002A	BRIDGE CREEK - UNNAMED TRIBUTARY	3	3	3	+	+++	+ +	+	+		-		+ +				
UPPER WABASH	CARROLL CO	51201050602	INB0562 T1003	BOWEN DITCH	3	3	3	\top	+						1 1 1					
UPPER WABASH	TIPPECANOE CO	51201050602	INB0562_T1004	WABASH RIVER - UNNAMED TRIBUTARY	3	3	3													
UPPER WABASH	TIPPECANOE CO	51201050602	INB0562_T1005	WABASH RIVER - UNNAMED TRIBUTARY	3	3	3	\perp												
UPPER WABASH	TIPPECANOE CO	51201050602	INB0562_T1005A	WABASH RIVER - UNNAMED TRIBUTARY	_	3	3	\perp	\bot		\perp									
UPPER WABASH	TIPPECANOE CO	51201050602	INB0562_T1006	WABASH RIVER - UNNAMED TRIBUTARY	3		3	-	+++				 . 		 		\rightarrow			
UPPER WABASH UPPER WABASH	TIPPECANOE CO CARROLL CO	51201050602 51201050603	INB0563_01 INB0563_T1001	WABASH RIVER BUCK CREEK DITCH	5A 5A		3 S	-+	+++	-	5A	-	5A 5A	4A	5B	+-+	++	-		
UPPER WABASH	TIPPECANOE CO	51201050603	INB0563_T1001	BUCK CREEK		5A	-	-+	+++	+++	5A	-	5A 5A	-	+ + +	+ +	++			
UPPER WABASH	TIPPECANOE CO	51201050603	INB0563 T1003	BUCK CREEK - UNNAMED TRIBUTARY		5A		-	+		5A		5A		1 1 1					
UPPER WABASH	TIPPECANOE CO	51201050603	INB0563_T1004	HARRISON CREEK	2	3	3													
UPPER WABASH	TIPPECANOE CO	51201050601	INB0571_00	SUGAR CREEK - LITTLE SUGAR CREEK (TIPPECANOE)		5A					5A									
UPPER WABASH	CASS CO	4050001090020	INB05P1018_00	LAKE CICOTT	_	2		\perp	+	$\bot \bot$	\bot		$\sqcup \bot$		+	\sqcup	$\bot\bot$			
UPPER WABASH	TIPPECANOE CO	4050001090030	INB05P1019_00	TREECE LAKE	_	3		$-\!\!+\!\!$	+++	+		-		-	+	+	-+-			
UPPER WABASH UPPER WABASH	TIPPECANOE CO CASS CO	4050001090030 4050001090030	INB05P1020_00 INB05P1021 00	ROBERT FRANKLIN POND FRANCE PARK LAKE	_	3		+	+++	++	+	+	++	-	+ + +	++	+	+	 	
UPPER WABASH	WHITLEY CO	51201060101	INB0611 01	CEDAR LAKE BRANCH	_	3		+	+++	+	++				+ + +	+				
UPPER WABASH	WHITLEY CO	4050001090040	INB0611_T1001	LITTLE CROOKED LAKE OUTLET TO CROOKED LAKE	_	3		\top	+++	+					 					
UPPER WABASH	WHITLEY CO	4050001090040	INB0611_T1004	CRANE LAKE OUTLET TO BIG LAKE	3	3	3													
UPPER WABASH	WHITLEY CO	4050001090040	INB0611_T1007	GREEN LAKE OUTLET TO BIG LAKE	_	3		工												
UPPER WABASH	WHITLEY CO	51201060101	INB0611_T1008	SCOTT LAKE OUTLET	_	3		_	+++	+	\perp		\Box		+	\vdash		_		
UPPER WABASH	WHITLEY CO	51201060101	INB0611_T1009	LITTLE TROY CEDAR LAKE OUTLET		3		+	+++	++	+			_	+	++	-	+		
UPPER WABASH UPPER WABASH	WHITLEY CO WHITLEY CO	51201060101 51201060101	INB0611_T1010 INB0611_T1011	CUNNINGHAM DITCH WHITE BRANCH		3		+	+++	++	++	+	 	-	+ + +	+		+	 	
UPPER WABASH	KOSCIUSKO CO	51201060101	INB0612 01	ELDER DITCH	_	3		+	+++	+	 	+	 		 	+				
UPPER WABASH	WHITLEY CO	51201060102	INB0612_T1001	DOKE DITCH	_	3		\neg	+++	+	\neg				 					
UPPER WABASH	WHITLEY CO	51201060102	INB0612_T1002	MATHIS DITCH	3	3	3	工												
UPPER WABASH	KOSCIUSKO CO	51201060102	INB0612_T1003	SHANTON DITCH	_	3		$\perp \!\!\! \perp$	\bot	$\perp \Box$						\Box				
UPPER WABASH	KOSCIUSKO CO	51201060102	INB0612_T1003A	SHANTON DITCH - UNNAMED TRIBUTARY	_	3		_	+	+	\perp		\Box		+	\vdash				
UPPER WABASH	KOSCIUSKO CO	51201060102	INB0612_T1004	RIDINGER LAKE INLET	_	3		+	+++	++	++	_	++	_	 	\vdash	+	+		
UPPER WABASH UPPER WABASH	NOBLE CO	51201060103 51201060103	INB0613_02 INB0613_03	TIPPECANOE RIVER (BETWEEN BAUGHER LAKE AND WILMOT POND) TIPPECANOE RIVER		2 5A		+	+++	++	5A 5A	-	++	5A	+ + +	++	++	+	 	
OLLEV MARAZU	NOBLE CO				_			$-\!\!\!+$	+++	+	JA JA	+		ъA	+ + -	+-+	\rightarrow			
UPPER WABASH	NOBLE CO	51201060103	INB0613 03A	CROOKED LAKE OUTLET TO BIG LAKE	3	3	3		1 1 1		1 1		1 1 1			1 1				

BASIN	COUNTY	HYDROLOGIC UNIT CODE	ASSESSMENT UNIT ID		þ.		St John Co	PUBLIC PAR	A SEE SEE SEE SEE SEE SEE SEE SEE SEE SE	od Solitor	del de	Sold Sold		kir s		Section of	ANTERIOR S		ANTE SELECTION OF THE PROPERTY		Hede Art	ridestrides	LORD SO	THE THE PERSON NAMED IN COLUMN TWO IS NOT THE PERSON NAMED IN COLUMN TO THE PERSON NAMED IN COLU
UPPER WABASH	NOBLE CO	51201060103	INB0613_T1002	BROWN LAKE OUTLET TO HORSESHOE LAKE	3	2	3					_		_			\perp							
UPPER WABASH UPPER WABASH	NOBLE CO	51201060103 51201060103	INB0613_T1004 INB0613_T1006	JOHNSON LAKE OUTLET CRANE LAKE INLET	3	3	3					-	+ +	_		+ +	+			+ +				
UPPER WABASH	NOBLE CO	51201060103	INB0613_T1007	SELL BRANCH	_	3	3						+ +	1		1 1	1 1							
UPPER WABASH	WHITLEY CO	51201060103	INB0613_T1008	BIG LAKE INLET	3	3	3																	
UPPER WABASH	NOBLE CO	51201060103	INB0613_T1009	GILBERT LAKE OUTLET TO SMALLEY LAKE	3	2	3																	
UPPER WABASH	NOBLE CO	51201060103	INB0613_T1010	HORSESHOE LAKE OUTLET	3	2	3																	
UPPER WABASH	NOBLE CO	51201060103	INB0613_T1011	TIPPECANOE RIVER-UNNAMED TRIBUTARY	3	2	3						+				\perp							
UPPER WABASH	WHITLEY CO	51201060103	INB0613_T1012	WINTERS DITCH	3	3	3					_		_	F.4		_							
UPPER WABASH UPPER WABASH	KOSCIUSKO CO KOSCIUSKO CO	51201060104 51201060104	INB0614_01 INB0614_01A	GRASSY CREEK GRASSY CREEK - UNNAMED TRIBUTARY	5A 3	3	2					_	++	-	5A	+ +	+			++	_			
UPPER WABASH	KOSCIUSKO CO	51201060104	INB0614_01A	INLET TO HERON LAKE	3	3	3					-	+	-		+ +	+			++	+			
UPPER WABASH	KOSCIUSKO CO	51201060104	INB0614_01C	INLET TO KUHN LAKE	3	3	3						+ +											
UPPER WABASH	KOSCIUSKO CO	51201060104	INB0614 02	GRASSY CREEK	3	3	3						1 1											
UPPER WABASH	KOSCIUSKO CO	51201060104	INB0614_02A	OUTLET FROM SHOE LAKE	3	3	3						1			1								
UPPER WABASH	KOSCIUSKO CO	51201060104	INB0614_02B	INLET TO IRISH LAKE	3	3	3																	
UPPER WABASH	KOSCIUSKO CO	51201060104	INB0614_T1002	GAFF DITCH-UNNAMED TRIBUTARY	3	-	3		\Box		$\Box \Box$		$\perp \Gamma$			$\perp \perp$	$\perp \perp \exists$		$oxed{\Box}$	\bot				
UPPER WABASH	KOSCIUSKO CO	51201060104	INB0614_T1003	GRINDLE LAKE OUTLET			3				$\sqcup \bot$		\bot		\vdash	+	\dashv		\vdash	\bot	_			
UPPER WABASH	KOSCIUSKO CO	51201060104	_	PUNTNEY DITCH	_	3	-	_				_	+	-		+ +	+			+++				
UPPER WABASH UPPER WABASH	KOSCIUSKO CO KOSCIUSKO CO	51201060105	INB0615_01 INB0615_01A	TIPPECANOE RIVER OUTLET FROM SNAKE LAKE	3	3	3	+ +	\vdash	_	-	-	+	-	+ +	+ +	+			+++	-			
UPPER WABASH	KOSCIUSKO CO	51201060105 51201060105	INB0615_01A	TIPPECANOE RIVER			3					-	+	-		+ +	+			++	+			
UPPER WABASH	KOSCIUSKO CO	51201060105	INB0615_02B	TIPPECANOE RIVER - UNNAMED TRIBUTARY	3		3						+ +			+ +	+ +							
UPPER WABASH	KOSCIUSKO CO	51201060105	INB0615 02C	TIPPECANOE RIVER - UNNAMED TRIBUTARY	3	3	3																	
UPPER WABASH	WHITLEY CO	51201060105	INB0615_T1001	GAFF DITCH	5A	5A	3						5A		5A									
UPPER WABASH	KOSCIUSKO CO	51201060105	INB0615_T1002	INLET TO WEBSTER LAKE	3	3	3																	
UPPER WABASH	KOSCIUSKO CO	51201060105	INB0615_T1003	KUHN DITCH		2	3																	
UPPER WABASH	KOSCIUSKO CO	51201060105	INB0615_T1004	GRASSY CREEK - UNNAMED TRIBUTARY	_	-	3					_	+	_			_							
UPPER WABASH	KOSCIUSKO CO	51201060105	INB0615_T1005	GRASSY CREEK - UNNAMED TRIBUTARY		3	3					-	+	-	 	+ +	+		 	+++				
UPPER WABASH UPPER WABASH	KOSCIUSKO CO KOSCIUSKO CO	51201060105 51201060108	INB0615_T1006 INB0618 T1000	GRASSY CREEK - UNNAMED TRIBUTARY KUHN DITCH	3	3	3					_	++	-		+ +	+			++	_			
UPPER WABASH	KOSCIUSKO CO	51201060108	INB0618 T1001	GRASSY CREEK	3	3	3						+ +	-	 	+ +	+			+++				
UPPER WABASH	KOSCIUSKO CO	51201060108	INB0618 T1002	TIPPECANOE LAKE INLET/OUTLET STREAMS	3	3	3																	
UPPER WABASH	KOSCIUSKO CO	51201060108	INB0618_T1003	TIPPECANOE RIVER (DOWNSTREAM OF TIPPECANOE LAKE)	3	2 !	5B											5B						
UPPER WABASH	KOSCIUSKO CO	51201060201	INB0621_01	DEEDS CREEK	3	3	3																	
UPPER WABASH	WHITLEY CO	51201060201	INB0621_01A	DEEDS CREEK - UNNAMED TRIBUTARY	3	3	3																	
UPPER WABASH	KOSCIUSKO CO	51201060201	INB0621_02	MCCARTER DITCH	_	3	3					_	+	_			_							
UPPER WABASH	KOSCIUSKO CO	51201060202	INB0622_01	DEEDS CREEK	_	5A	3						5A		-	+ +					-			
UPPER WABASH UPPER WABASH	KOSCIUSKO CO KOSCIUSKO CO	51201060202 51201060202	INB0622_02 INB0622_T1001	DEEDS CREEK DEEDS CREEK - UNNAMED TRIBUTARY	3	3	3	+ +	\vdash	_	-	-	+	-	+ +	+ +	+			+++	-			
UPPER WABASH	KOSCIUSKO CO	51201060202	_	HEETER DITCH		3	-						+ +	-	 	+ +	+			+++				
UPPER WABASH	KOSCIUSKO CO	51201060202	_	HETER DITCH - UNNAMED TRIBUTARY		3	_																	
UPPER WABASH	KOSCIUSKO CO	51201060202		HETER DITCH - UNNAMED TRIBUTARY		3																		
UPPER WABASH	KOSCIUSKO CO	51201060202		HETER DITCH - UNNAMED TRIBUTARY		3																		
UPPER WABASH	KOSCIUSKO CO	51201060202	INB0622_T1002D	HETER DITCH - UNNAMED TRIBUTARY		3			oxdot							$\perp \perp$				\perp				
UPPER WABASH	KOSCIUSKO CO	51201060202	INB0622_T1003	INLET TO PIKE LAKE		3			\sqcup		\vdash	\perp	+	\bot	\vdash	+	\dashv		\vdash	+				
UPPER WABASH	KOSCIUSKO CO	51201060202	INB0622_T1004	HICKMAN DITCH		3			$\vdash \vdash$		\vdash	+	+	+	+	+	+		+	+	-	 		
UPPER WABASH UPPER WABASH	KOSCIUSKO CO KOSCIUSKO CO	51201060203 51201060203	INB0623_01 INB0623_01A	WYLAND DITCH INLET TO SHERBURN LAKE		3			$\vdash\vdash$	-	\vdash	+	+	+	+ +	+	+		+ +	++	-	 		
UPPER WABASH	KOSCIUSKO CO	51201060203	INB0623_01A	WYLAND DITCH - UNNAMED TRIBUTARY		3			\vdash		\vdash	\dashv	+ +	+	+ + -	+ +	\dashv		 	+		+ + -		
UPPER WABASH	KOSCIUSKO CO	51201060203	INB0623_T1001	TENNANT DITCH		3							+ +	\top		+ +	\dashv			++				
UPPER WABASH	KOSCIUSKO CO	51201060203	INB0623_T1002	BABCOCK BRANCH	2	3	3																	
UPPER WABASH	KOSCIUSKO CO	51201060203	INB0623_T1003	EVANS DITCH		3																		
UPPER WABASH	KOSCIUSKO CO	51201060203	INB0623_T1003A	STAFFOR LAKE OUTLET		3			Ш					\perp		\perp			$oxed{oxed}$	\perp				
UPPER WABASH	KOSCIUSKO CO	51201060203	INB0623_T1004	PETERSON DITCH		3			\sqcup		$\vdash \vdash$		+	\bot	\vdash	+	\dashv		\vdash	+	_			
UPPER WABASH	KOSCIUSKO CO	51201060203	INB0623_T1005	PETERSON DITCH		3			$\vdash\vdash$		\vdash	+	+	+	+	+	+		+	+	-	 		
UPPER WABASH	KOSCIUSKO CO KOSCIUSKO CO	51201060204	INB0624_01	WALNUT CREEK		3			\vdash			_	+	-		+	+			+	-			
UPPER WABASH UPPER WABASH	KOSCIUSKO CO	51201060204 51201060204	INB0624_T1001 INB0624_T1002	INLET TO MUSKELLUNGE LAKE WINLET TO MUSKELLUNGE LAKE		3			\vdash			_	+ +	+	+ + -	+ +	+		 	+++		+ +		
UPPER WABASH	KOSCIUSKO CO	51201060204	INB0624_T1002A	INLET TO MUSKELLUNGE LAKE - UNNAMED TRIBUTARY		3						\dashv	+ +	+	1 1	+ +	+			+++	+			
UPPER WABASH	KOSCIUSKO CO	51201060204	INB0624_T1003	WALNUT CREEK - UNNAMED TRIBUTARY		3							+ +	\top		++	\dashv			++				
UPPER WABASH	KOSCIUSKO CO	51201060204	INB0624_T1003A	INLET TO CARR LAKE		3	_																	
UPPER WABASH	KOSCIUSKO CO	51201060204	INB0624_T1004	BIERCE DITCH		3																		
UPPER WABASH	KOSCIUSKO CO	51201060204	INB0624_T1005	EAGLE CREEK		3			Щ		$\Box \Box$		$\perp \Gamma$			$\perp \perp$	$\perp \perp \exists$		$oxed{\Box}$	\bot				
UPPER WABASH	KOSCIUSKO CO	51201060205	INB0625_01	TIPPECANOE RIVER		2 !	_						+		$\perp \perp \perp$	+	\bot	5B	$oxed{oxed}$	\perp				
UPPER WABASH	KOSCIUSKO CO	51201060205	INB0625_01A	TIPPECANOE RIVER - UNNAMED TRIBUTARY	3	3	3							l										

BASIN	COUNTY	HYDROLOGIC UNIT CODE	ASSESSMENT UNIT ID		þ	duric ut	St John Co	PUBLICATE PUBLICATE	A Jag	A COUNTY OF THE PERSON OF THE	A CHICK	A SOLIT		A RELO	AMUTE AND THE AMERICAN	ate of the state o	Connuni Connun	iti Light Light	SIC SESSION SE	LIE LES	Zee ne	Steel Sky	and and		SOR THE SOR	king displica
UPPER WABASH	KOSCIUSKO CO	51201060205	INB0625_01B	TIPPECANOE RIVER - UNNAMED TRIBUTARY	3	3	3 5B						+	_			+ 1		5B				+			
UPPER WABASH UPPER WABASH	KOSCIUSKO CO WHITLEY CO	51201060205 51201060205	INB0625_02 INB0625_T1001	TIPPECANOE RIVER LONG DITCH	3	3	3						+ +				+ +		38				+ +			
UPPER WABASH	WHITLEY CO	51201060205	INB0625_T1001	RUPLE DITCH	_	3	3						1 1				1 1		1 1				1 1			
UPPER WABASH	KOSCIUSKO CO	51201060202	INB0625_T1003	TIPPECAONE RIVER - UNNAMED TRIBUTARY	3	3	3																			
UPPER WABASH	KOSCIUSKO CO	51201060202	INB0625_T1004	LONES DITCH	3	3	3																			
UPPER WABASH	KOSCIUSKO CO	51201060205	INB0625_T1005	CENTER LAKE OUTLET	3	3	3		Ш		\sqcup															
UPPER WABASH	KOSCIUSKO CO	51201060205	INB0625_T1006	WALNUT CREEK	3	3	3		\vdash		\vdash	_	+++	_	_		+ +		+ +				+ +			
UPPER WABASH UPPER WABASH	KOSCIUSKO CO KOSCIUSKO CO	51201060208 51201060208	INB0628_T1001 INB0628_T1002	CARR LAKE OUTLET TO WALNUT CREEK BIERCE DITCH	3	3	3						+ +				+ +		+ +				+ +			
UPPER WABASH	KOSCIUSKO CO	51201060208	INB0628_T1005	CENTER LAKE OUTLET	3	3	3						+ +						1 1							
UPPER WABASH	KOSCIUSKO CO	51201060301	INB0631_01	TRIMBLE CREEK	3	3	3																			
UPPER WABASH	KOSCIUSKO CO	51201060301	INB0631_02	ADAMS DITCH	3	3	3																			
UPPER WABASH	KOSCIUSKO CO	51201060301	INB0631_T1001	SLOAN DITCH	3	5A	3						5A				+		1 1				<u> </u>			
UPPER WABASH	KOSCIUSKO CO KOSCIUSKO CO	51201060302	INB0632_01	TIPPECANOE RIVER	3		5B 3		\vdash		\vdash		5A		_		+	-+	5B	-	+	_	++	+	+	
UPPER WABASH UPPER WABASH	KOSCIUSKO CO	51201060302 51201060302	INB0632_T1001 INB0632_T1002	HUFFER DITCH MARSH DITCH	3	-	3		\vdash	-	\vdash	_	++	-	+		+	-	++	+	+ +		++	++-	+	
UPPER WABASH	KOSCIUSKO CO	51201060302	INB0632_T1003	HUFFER DITCH			3		Н		\vdash	\dashv	++	\dashv	+		+		+	\dashv	+ +		+			
UPPER WABASH	KOSCIUSKO CO	51201060302	_	PYLE DITCH		3	3																			
UPPER WABASH	KOSCIUSKO CO	51201060302	INB0632_T1005	POLE RUN		3	3																			
UPPER WABASH	KOSCIUSKO CO	51201060303	INB0633_01	TRIMBLE CREEK	3		3										+		1 1				<u> </u>			
UPPER WABASH UPPER WABASH	KOSCIUSKO CO KOSCIUSKO CO	51201060303	INB0633_T1001 INB0633_T1002	WILLIAMSON DITCH MAGEE DITCH	3		3		\vdash		\vdash	_	+++	_	_		+ +		+ +				+ +			
UPPER WABASH	KOSCIUSKO CO	51201060303 51201060303	INB0633_T1002	ROBBINS DITCH	3		3		\vdash				+++	+	-		+		+ +				+ +			
UPPER WABASH	KOSCIUSKO CO	51201060304	INB0634 01	DANNER DITCH			3		Н								1 1		1 1				1 1			
UPPER WABASH	MARSHALL CO	51201060304	INB0634_02	RIDENOUR DITCH		3	3																			
UPPER WABASH	KOSCIUSKO CO	51201060305	INB0635_01	TIPPECANOE RIVER			5B												5B							
UPPER WABASH	KOSCIUSKO CO	51201060305	INB0635_02	TIPPECANOE RIVER			5B										+		5B				<u> </u>			
UPPER WABASH	KOSCIUSKO CO KOSCIUSKO CO	51201060305 51201060303	INB0635_02A INB0635_T1001	TIPPECANOE RIVER DORSEY DITCH	3	3	3		\vdash			_	+++	_	_		+ +		+	_	+ +		+ +			
UPPER WABASH UPPER WABASH	KOSCIUSKO CO	51201060303	INB0635_11001 INB0635_T1002	TIPPECANOE RIVER - UNNAMED TRIBUTARY	_	3	3		\vdash				+++	+	-		+		+ +				+ +			
UPPER WABASH	KOSCIUSKO CO	51201060305	INB0635_T1003	EASTERDAY DITCH	3		2		Н								1 1		1 1							
UPPER WABASH	KOSCIUSKO CO	51201060305	INB0635_T1004	ROBINSON DITCH	3	3	3																			
UPPER WABASH	KOSCIUSKO CO	51201060305	INB0635_T1004A	INLET TO HOFFMAN LAKE	3	3	3																			
UPPER WABASH	KOSCIUSKO CO	51201060305	INB0635_T1004B	INLET TO HOFFMAN LAKE	3	3	3						+	_			+ 1		+				+			
UPPER WABASH UPPER WABASH	KOSCIUSKO CO KOSCIUSKO CO	51201060305 51201060305	INB0635_T1004C INB0635_T1005	WOLF ARM ARM NO 2	3	3	3		\vdash		\vdash	_	+	_	-		+ +		+		+ +		+			
UPPER WABASH	KOSCIUSKO CO	51201060305	INB0635_T1007	DANNER DITCH	3	3	3						1 1				1 1		1 1				1 1			
UPPER WABASH	KOSCIUSKO CO	51201060305	INB0635_T1040	TIPPECANOE RIVER	2		5B						5A						5B							
UPPER WABASH	MARSHALL CO	51201060401	INB0641_01	TIPPECANOE RIVER			5B												5B							
UPPER WABASH	KOSCIUSKO CO	51201060401	INB0641_T1001	SHATTO DITCH	_	3								_	_				1				<u> </u>			
UPPER WABASH UPPER WABASH	MARSHALL CO MARSHALL CO	51201060401 51201060401		WELCH DITCH WASHAM DITCH	_	3			\vdash		\vdash	_	+++	_	_		+		+ +				+ +			
UPPER WABASH	MARSHALL CO	51201060401	_	WASHAM DITCH - UNNAMED TRIBUTARY		3			Н		\vdash		+ +	-	+		+ +		+				+ +			
UPPER WABASH	MARSHALL CO	51201060401	INB0641_T1004	YANTISS DITCH		3			П		\vdash		+ +		1		1 1		+		1		+			
UPPER WABASH	MARSHALL CO	51201060401	INB0641_T1005	MOORE DITCH	2	3	3																			
UPPER WABASH	MARSHALL CO	51201060401	INB0641_T1006	TIPPECANOE RIVER - UNNAMED TRIBUTARY		3			\square		\sqcup		1				+		$\perp \perp$	\perp	+		$\perp \perp$	\perp		
UPPER WABASH UPPER WABASH	MARSHALL CO MARSHALL CO	51201060402 51201060402	INB0642_01 INB0642_T1001	OUTLET CREEK HOOKER DITCH		5A 3			$\vdash\vdash$		\vdash	-+	5A	_	+		+		+	+	+		+	+	+	
UPPER WABASH	MARSHALL CO	51201060402	INB0642_11001 INB0642_T1002	ALBRIGHT DITCH		3			\vdash	-	\vdash	_	++	-	+		+	-	++	+	+ +		++	++-	+	
UPPER WABASH	MARSHALL CO	51201060402	INB0642_T1003	PFIEFER DITCH		3			Н		\vdash	\dashv	++	\dashv	+		+		+	\dashv	+ +		+			
UPPER WABASH	MARSHALL CO	51201060402	INB0642_T1004	DEER CREEK		3																				
UPPER WABASH	MARSHALL CO	51201060403	INB0643_00	DEER CREEK		5A							5A													
UPPER WABASH	FULTON CO	51201060403	INB0643_02	YELLOW CREEK		3			$\vdash \vdash$		\vdash		+		_		+		+	-	++		+	+	\vdash	
UPPER WABASH UPPER WABASH	MARSHALL CO MARSHALL CO	51201060403 51201060403	INB0643_T1001 INB0643_T1002	DEER CREEK-HEADWATER TRIBUTARY DEER CREEK-HEADWATER TRIBUTARY		5A 3			\vdash		\vdash		5A	_	+		+		++	-	+		++	++	+	
UPPER WABASH	MARSHALL CO	51201060403	INB0643_11002 INB0643_T1003	DEER CREEK-UNNAMED TRIBUTARY		3			\vdash	_	\vdash	\dashv	+	+	+		+ +	-+	++	+	+ +		+ +	++-		
UPPER WABASH	MARSHALL CO	51201060403	INB0643_T1004	HORN DITCH		3			\Box		\vdash	\dashv	+	\dashv	+		+ +		+	\dashv	+ +		+			
UPPER WABASH	MARSHALL CO	51201060403	INB0643_T1005	BERGER DITCH		3																				
UPPER WABASH	MARSHALL CO	51201060403	INB0643_T1006	OUTLET CREEK-UNNAMED TRIBUTARY		5A			Ш		oxdot		5A				$oldsymbol{\perp}$		$\bot \bot$		$+$ \bot		$oxed{\Box}$			
UPPER WABASH	MARSHALL CO	51201060403	INB0643_T1007	OUTLET CREEK-UNNAMED TRIBUTARIES	_	3			\vdash		\vdash		++	_			+		++		+	_	++	+	+	
UPPER WABASH UPPER WABASH	KOSCIUSKO CO KOSCIUSKO CO	51201060403 51201060403	INB0643_T1008 INB0643_T1008A	RICKLE DITCH EATON DITCH		3			\vdash	-	\vdash	-+	+	+	+		+ +	-	+	+	+ +		+ +	- - -	+	
UPPER WABASH	KOSCIUSKO CO	51201060403		INLET TO BEAVER DAM LAKE		3			\vdash		\vdash	-	++		+		+		++	-	+ +		+	 		
UPPER WABASH	KOSCIUSKO CO	51201060403	_	INLET TO BEAVER DAM LAKE		3																				
UPPER WABASH	KOSCIUSKO CO	51201060403	INB0643_T1008D	INLET TO LOON LAKE	3	3	3																			

BASIN	COUNTY	HYDROLOGIC UNIT CODE	ASSESSMENT UNIT ID	ASSESSMENT UNIT NAME		Join de S	ty sty	Condition of the condit	AND SOMETH	A GRIP OF	D ST		et las		SPO CON CONTROL CONTRO	AND SECOND	A MECHALLAND	nitici /	si) qui	24 24 24 24 24 24 24 24 24 24 24 24 24 2	*	ST STEEL SEEL SEEL SEEL SEEL SEEL SEEL S	Jugar
UPPER WABASH	KOSCIUSKO CO	51201060403	INB0643 T1008E	YELLOW CREEK	3	7 eV 3 3	87 87	N.	\$\ \\ \\ \\ \\ \\ \\ \\ \\ \\ \\ \\ \\ \	<i>y</i> 8	/ 3º/ ·	8/ 4/	44/ 41	/ 14/ 4	×	40/ 40	/ %/ ﴿	7 /	-		+		
UPPER WABASH	KOSCIUSKO CO	51201060403	INB0643_T1008F	INLET TO DIAMOND LAKE		3 3																	
UPPER WABASH	KOSCIUSKO CO	51201060403	INB0643_T1008G	INLET TO DIAMOND LAKE	3	3 3																	
UPPER WABASH	KOSCIUSKO CO	51201060403		INLET TO YELLOW CREEK LAKE		3 3			\perp			\perp			+								
UPPER WABASH	FULTON CO	51201060404	INB0644_01	LITTLE YELLOW CREEK		3 3		-			_	+ +	_		+					-			
UPPER WABASH UPPER WABASH	FULTON CO KOSCIUSKO CO	51201060404 51201060404	_	LITTLE YELLOW CREEK SMITH DITCH		3 3		+				+ +			+ +			 		+			
UPPER WABASH	MARSHALL CO	51201060405	_	TIPPECAONE RIVER		5A 5E						5A					5B						
UPPER WABASH	MARSHALL CO	51201060405	INB0645_01A	TIPPECANOE RIVER - UNNAMED TRIBUTARY	3	3 3																	
UPPER WABASH	MARSHALL CO	51201060405	_	BAKER DITCH		3 3																	
UPPER WABASH	MARSHALL CO	51201060405	_	CRAUDER DITCH		5A 5E		_				5A	_		+	_	5B			-			
UPPER WABASH UPPER WABASH	FULTON CO FULTON CO	51201060406 51201060406	INB0646_01 INB0646_T1001	TIPPECANOE RIVER REDINGER DITCH		3 5E		-			_	+ +	-		+		5B	-		+			
UPPER WABASH	FULTON CO	51201060406	_	BUSENBURG DITCH		3 3		+			-	+ +			+ +			+ +		+			
UPPER WABASH	KOSCIUSKO CO	51201060407	_	CHIPPEWANUCK CREEK		3 3									1 1								
UPPER WABASH	FULTON CO	51201060407	INB0647_02	CURTIS DITCH	3	3 3																	
UPPER WABASH	FULTON CO	51201060407	_	LAUTZENHIZER DITCH		3 3																	
UPPER WABASH	KOSCIUSKO CO	51201060407	INB0647_T1002	LANDIS DITCH		3 3						\perp			+								
UPPER WABASH	FULTON CO	51201060407	INB0647_T1003	CHIPPEWANUCK CREEK - UNNAMED TRIBUTARY		3 3		-				+ +			+ +			 		-			
UPPER WABASH UPPER WABASH	KOSCIUSKO CO FULTON CO	51201060407 51201060408	INB0647_T1004 INB0648 01	CHIPPEWANUCK CREEK CHIPPEWANUCK CREEK		3 3		-	+ + -			+ +			+ +			+ +					
UPPER WABASH	FULTON CO	51201060408	INB0648 01A	CHIPPEWANUCK CREEK - UNNAMED TRIBUARY		3 3						1 1			1 1			 					
UPPER WABASH	FULTON CO	51201060408		GAST DITCH		3 3																	
UPPER WABASH	FULTON CO	51201060408	INB0648_T1002	CHIPPEWANUCK CREEK - UNNAMED TRIBUTARY	3	3 3																	
UPPER WABASH	FULTON CO	51201060408	_	CHIPPEWNUCK CREEK - UNNAMED TRIBUTARY		3 3																	
UPPER WABASH	FULTON CO	51201060408	INB0648_T1004	LEININGER DITCH		3 3		_	+			+ +	_		+	_		+ +		+			
UPPER WABASH UPPER WABASH	FULTON CO FULTON CO	51201060408 4050001180040	INB0648_T1005 INB0648_T1042	CHIPPEWANUCK CREEK - UNNAMED TRIBUTARY TIPPECANOE RIVER		3 3 3 5E		-			_	+ +	-		+		5B	-		+			
UPPER WABASH	FULTON CO	51201060409	INB0649 01	TIPPECANOE RIVER		5A 5E		+			-	5A			+ +		5B	+ +		+			
UPPER WABASH	FULTON CO	51201060409	_	REISTER CREEK		3 3						1											
UPPER WABASH	FULTON CO	51201060409	INB0649_T1001A	REISTER CREEK - UNNAMED TRIBUTARY	3	3 3																	
UPPER WABASH	FULTON CO	51201060409	_	SMITH DITCH		3 3																	
UPPER WABASH	FULTON CO	51201060408	_	CHIPPEWANUCK CREEK - UNNAMED TRIBUTARY		3 3		_		\vdash					+					-			
UPPER WABASH UPPER WABASH	MIAMI CO MIAMI CO	51201060501 51201060501	_	TAYLOR DITCH TAYLRO DITCH - UNNAMED TRIBUTARY		3 3		-			_	+ +	-		+			-		+			
UPPER WABASH	FULTON CO	51201060501	_	ROBBINS DITCH		5A 3						5A		5A	+ +								
UPPER WABASH	MIAMI CO	51201060501	_	FOOR DITCH		3 3						1		5,1	1 1								
UPPER WABASH	FULTON CO	51201060502	INB0652_01	RAIN CREEK	3	3 3																	
UPPER WABASH	FULTON CO	51201060502		RAIN CREEK -UNNAMED TRIBUTARY		3 3									\bot								
UPPER WABASH	FULTON CO	51201060502		MILL CREEK	_	3 3		_				+ +	_	5A	+	_				-			
UPPER WABASH UPPER WABASH	FULTON CO FULTON CO	51201060502 51201060502	_	EILER DITCH MASTELLAR DITCH		3 3		+		\vdash		+ +	+		+ +			+ +		+	+ + + +		
UPPER WABASH	FULTON CO	51201060502	_	INLET TO MANITOU LAKE		3 3						1 1			+ +								
UPPER WABASH	FULTON CO	51201060502		GRAHAM DITCH		3 3						<u> </u>			<u> </u>					1			
UPPER WABASH	FULTON CO	51201060502		INLET TO MANITOU LAKE - ARTIFICIAL PATH		3 3																	
UPPER WABASH	FULTON CO	51201060503		MUD CREEK		3 3						+	_		+	\Box		\vdash			\bot \bot \bot \bot		
UPPER WABASH	FULTON CO FULTON CO	51201060503 51201060503	INB0653_01A	FOUTS DITCH		3 3		+	+ + -	\vdash		+ +	+		+	-		+	-	+	+ + + + +		
UPPER WABASH UPPER WABASH	FULTON CO	51201060503		INLET TO SOUTH MUD LAKE MUD CREEK, SOUTH BRANCH		3 3		+	+ + -	 	_	+ +	+		+ +	\dashv		+ +		+	+ + + +		
UPPER WABASH	MIAMI CO	51201060503		WHITMORE DITCH		3 3			1	\vdash		+ +			+ +			 			+++		
UPPER WABASH	FULTON CO	51201060503		RANNELS DITCH		3 3																	
UPPER WABASH	FULTON CO	51201060503	_	ZANGER DITCH		3 3																	
UPPER WABASH	FULTON CO	51201060503		SMITH DITCH		3 3						+	_	5A	+	\perp		\vdash			+		
UPPER WABASH	FULTON CO	51201060504		MUD CREEK		3 2		_	+ + -	\vdash		+	+	5A 5A	+	\dashv		+	+	+-	+ + + +		
UPPER WABASH UPPER WABASH	FULTON CO FULTON CO	51201060504 51201060504	_	NEFF DITCH NEFF DITCH - UNNAMED TRIBUTARY		3 3		_	+ + -	\vdash	-	+ +		ЭА	+ +	+		 	+	+	+ + + +		
UPPER WABASH	FULTON CO	51201060504		BAKER DITCH		3 3		+	+ + -			+ +		5A	+ +			 		+	+ + +		
UPPER WABASH	FULTON CO	51201060504	_	WALTERS DITCH		3 3								5A						1			
UPPER WABASH	FULTON CO	51201060504		TIPPECANOE RIVER		5A 5E						5A					5B						
UPPER WABASH	FULTON CO	51201060505		GRUBE DITCH		5A 3			\perp	\sqcup		5A		$oxed{oxed}$	+	\perp		$\vdash \vdash$	\perp		\bot \bot \bot		
UPPER WABASH	FULTON CO FULTON CO	51201060505 51201060505		WILSON DITCH STEINKE DITCH		5A 3		+	+ + -	\vdash		5A 5A	+		+	-		+	-	+	+ + + + +		
UPPER WABASH UPPER WABASH	FULTON CO	51201060505		ARM NO 2		5A 3		+	+ + -		-	5A 5A	+		+ +	+		+		+	+ + + +		
UPPER WABASH	FULTON CO	51201060505		KERSEY DITCH		5A 3		+	+ + -			5A			+ +			 		+	+ + + +		
UPPER WABASH	FULTON CO	51201060506		COLLINS DITCH		5A 3						5A								1			
UPPER WABASH	FULTON CO	51201060506	INB0656_T1001	COLLINS DITCH	3	3 3																	

March Marc		*/**/***/***/***	SE S		E LEGICALIA	COMMUNICO	Signal Control	the suite	Strip OStrip			Sur Juli	NATE OF	OMAL SUM	J. S.		ASSESSMENT UNIT NAME	ASSESSMENT UNIT ID	HYDROLOGIC UNIT CODE	COUNTY	BASIN
Part	///"/	/ 20 ///		\$\\ \\ \\ \		Strike S	S ARE CE			34th 5014	87 (tr.)	MONITORNIUM	Ser /	Cri Ori	NATIO (REP)						
Perf March Perf			/ / /	<u> </u>		(V) (N)	44, 41, V	*/ *//	<i>₹</i> / ₹	/ %/ 4	67 87	/ 6/ 6/	b) 1	×/ «/	3 3	3	BAILEY DITCH	NB0656 T1002	51201060506	FULTON CO	UPPER WABASH
### Description 1970									١	5A								NB0657_02		FULTON CO	
Perf Account	++++	+			-	+ +			+	_	+		-								
PPEP NAME	+++	+ + + +			+ + +	+ +		1 1	+												
Popular Analysis National Color 1820-0000 1820																		_			
Part Condest Part Condest Part Condest Part Condest Part Condest Part Part Condest Part Part Part Condest Part		+			-	+	<u> </u>	-	+	_	+		_								
Performance Machine 17 1700-1700	++++	++++			+++	+ +	A	1 3	+		+++		+					_			
PRINT OR CARRIED 1.0																		_			
FFFF WANDAM PACESTIC 1.00 1.0						\perp					\perp			-				_			
FFFF WARRINGS	+++	+				+		+ +	+	_	+		+					_			
DOTAL MARKEN FLYTOLO CONTROLOGY MIRROR TION MIRR	+++	++++			 	+ +		1 1	1	5A			+					_			
PIPER WARRING PILTING CO STREET															3 2	2		_			
Page		+			\longrightarrow	+	\perp		_		\perp	\perp									
PPPE WARRIES	++++	+			+	+	+	+			+		+					_			
PAPER ANAMASHAN MUTURE OC DATASHANDOOR IRRODAL TISSAM IRRODAL TI	+++	+ + + +			 	+ +		1 1	`	- JA			+					_			
PAPER MARKAN-1															3 3	3			51201060509	FULTON CO	UPPER WABASH
PUPPER VANISHED PULTONIC OF \$1,000,000,000 100,000,000,000 100,000,000,000 100,000,000,000 100,000,000,000 100,000,000,000 100,000,000,000,000,000,000,000,000,000		+				+			_	_			_								
PUPPER MARKENS PALTOTIC 3.2000000012 R980604 100 MOUSED OFFICE 3 3 3 1 1 1 1 1 1 1	++++	++++	-+		- 	+	++-	1 1	+	-	+						,	_			
PIPPER WARASHALL CO \$1201000002 PIRPER WARASHALL CO \$12010		++++																_			
UPPER WARRANE MANSHALL CD \$1701000000 NRDEA TOO MY STANDARD ROTH 3 3 3 3 1									4	5A								_			
UPPER WARDASH MARSHALL CO \$120,0000621 M00062 T1000 M10006 M		+			-	+	+	+	+-		+		_					_			
UPPER WARDAR MARSHALL CO \$1201060601 N00061, 11002 CURE DTOT 3 3 3 3 3	++++	++++	-+		- 	+	++-	1 1	+	-	+										
UPPER WARASH STARKE CD S2000666021 N06662 1001 MOLES DTCH 5.8																					
UPPER WARRACH STARKE CO \$1201006002 N00062 T1001 NOUSD (TIT)																		_			
UPPER WARASH	 	+			-	+	_	-	_		+	-+	+					_			
UPPER WARDSH STARKE CO \$1201069602 N8062, T1002 CHAPMAN ARM SA 3 3	++++	++++				+ +			`	JA JA	+ +			-							
UPPER WARASH MARSHALL CO \$1201006002 NB0062_T10014 NRIFTOT HOWSTON LAKE 3 3 3 3 3 3 4 5 5 5 5 5 5 5 5 5																		_			
UPER WABASH STARKE CO \$1,000,0003 N00,0003 N00,		+			\longrightarrow	+	\perp			\perp	\perp	\perp						_			
UPER WARSH FULTON CO \$1201066003 NB0663 10 TEPECANOE RIVER 3 3 3 5 5 5 5 5 5 5		+				+	+	+	+-	_	+		+								
UPER WABASH PULSKI CO 51201666603 NR06683 02A TIPECANOR RIVER 3 3 3 5 8	+++	+ + + +			 	+ +	A	5	+				+					_			
UPPER WARSCH									١.	5A											
UPPER WABASH		+			5B	+++	+		_		+							_			
UPPER WABASH	++++	++++				+ +	++-		+-	+	+++		+					_			
UPPER WABASH STARKE CO S1201060603 NB0663_T1004 CASPER DITCH 3 3 3 3	 	++++				1 1															
UPPER WABASH PULASKI CO S1201060604 NB0664_01 TIPPECANDE RIVER 3 5A 5B																					
UPPER WABASH	++++	+			ED	+	+	1 1		EA	+		+								
UPPER WABASH	++++	++++			36	+ +					+ +										
UPPER WABASH PULASKI CO 51201060604 INB0664_T1003 TAYLOR DITCH 2 5A 3																	SCHEUER DITCH				
UPPER WABASH PULASKI CO \$1201060605 INB0665_01 BRUCE LAKE OUTLET 2 3 3 3 3 4 9 4		+			\longrightarrow	+	A	5	_		\perp	\perp									
UPPER WABASH FULTON CO 51201060605 INB0665_01A BAKER DITCH 3 <t< td=""><td>++++</td><td>+</td><td></td><td></td><td>+</td><td>+</td><td>+</td><td>+</td><td>1</td><td>5A</td><td>+</td><td></td><td>+</td><td></td><td></td><td></td><td></td><td></td><td></td><td></td><td></td></t<>	++++	+			+	+	+	+	1	5A	+		+								
UPPER WABASH FULTON CO 51201060605 INB0665_T1001 OVERMYER DITCH 3	+++	+ + + +			 	+ +			+				+								
UPPER WABASH PULASKI CO 51201060605 INB0665_T1002 WOLF DITCH 2 3 3 9																					
UPPER WABASH PULASKI CO 51201060605 INB0665_T1003 LUNSFORD DITCH 3		+			\longrightarrow	+	\perp		_		\perp	\perp									
UPPER WABASH PULASKI CO 51201060605 INB0665_T1004 JAMES DITCH 2 3 3 9	+++	++++		\dashv	- - 	++	+	+ +	+	-+	++	+	+								
UPPER WABASH PULASKI CO 51201060606 INB0666_01 TIPPECANOE RIVER 3 3 5B 5B 5B 5B UPPER WABASH PULASKI CO 51201060606 INB0666_01A TIPPECAONE RIVER - UNNAMED TRIBUTARY 3		++++			 	1 1	 	1		-	+							_			
UPPER WABASH PULASKI CO 51201060606 INB0666_01A TIPPECAONE RIVER - UNNAMED TRIBUTARY 3 3 3 3																			51201060605		
		+	-+		5B	++	+	+	_		+	-	_								
UPPER WABASH PULASKI CO 51201060606 INB0666 01B TIPPECANOE RIVER - UNNAMED TRIBUTARY 3 3 3 3	+++	++++	++	\dashv	- 	++	++	+	+-	+	++	++	+								
UPPER WABASH PULASKI CO 51201060606 INB0666_T1001 TIPPECANOE RIVER - UNNAMED TRIBUTARY 3 3 3 3 3 9 9 9 9 9 9 9 9 9 9 9 9 9 9		+ + + +			 	++	+ + -	1	+	_	++	++	+								
UPPER WABASH PULASKI CO 51201060606 INB0666_T1002 WAYAND DTICH 3																		NB0666_T1002			UPPER WABASH
UPPER WABASH PULASKI CO 51201060606 INB0666_T1003 TIPPECANOE RIVER - UNNAMED TRIBUTARY 3 3 3 3 1	 	+	-+		\rightarrow	+	+	+	_		+	-+	_								
UPPER WABASH PULASKI CO 51201060606 INB0666_T1004 GRINER DITCH 3	+++-	++++	++	\dashv	- 	++	+	+	+	-+	++	+	+								

BASIN		HYDROLOGIC UNIT CODE	ASSESSMENT UNIT ID	ASSESSMENT UNIT NAME	/,	SAL SEE	\$\\\\\\\\\\\\\\\\\\\\\\\\\\\\\\\\\\\\\	ANTION LES	Sales Sales Sales	Sale S		oder oder	Andre Angr		ANUNITE STATES			S MITTER	\$\$ ² 24.15	**	S. L.	Ed
UPPER WABASH	PULASKI CO	51201060605	INB0666_T1006	REINHOLD DITCH	2		3		+	_	5A					-						
UPPER WABASH UPPER WABASH	PULASKI CO PULASKI CO	51201060607 51201060607	INB0667_01 INB0667_T1001	MARSH DITCH MARSH DITCH- UNNAMED TRIBUTARY	3	3 3	3			+	JA JA				-	+ + +						
UPPER WABASH	PULASKI CO	51201060607	INB0667 T1002	ANSTIS DITCH			3		 						-	1 1 1						
UPPER WABASH	PULASKI CO	51201060607	INB0667_T1003	DILTS DITCH	3	3	3															
UPPER WABASH	PULASKI CO	51201060607	INB0667_T1004	MARSH DITCH - UNNAMED TRIBUTARY	3	3	3															
UPPER WABASH	PULASKI CO	51201060608	INB0668_01	TIPPECANOE RIVER	2		iB .		\perp	_	5A					5B						
UPPER WABASH UPPER WABASH	PULASKI CO PULASKI CO	51201060608 51201060608	INB0668_02 INB0668_T1001	TIPPECANOE RIVER WEISJAHN DITCH	2	5A !	iB a		+ + +	+	5A		+			5B	-					
UPPER WABASH	PULASKI CO	51201060608	INB0668 T1002	THOMPSON DITCH	2	3	3			_												-
UPPER WABASH	PULASKI CO	51201060608	INB0668_T1003	LEIDENDECKER DITCH	2	3	3															
UPPER WABASH	PULASKI CO	7120001010050	INB0669_T1024	TIPPECANOE RIVER	3	3 !	В									5B						
UPPER WABASH	FULTON CO	51201060701	INB0671_01	MILL CREEK	3	3	3			_	+											
UPPER WABASH UPPER WABASH	FULTON CO FULTON CO	51201060701 51201060701	INB0671_T1007 INB0671_T1008	RENTSCHLER DITCH OVERMYER DITCH	3	3	3						++						+			
UPPER WABASH	FULTON CO	51201060701	INB0671_11008	MILL CREEK	3	5A	3	\dashv	+++	_	5A	\vdash	++	++	_	+++		+		- 		
UPPER WABASH	FULTON CO	51201060702	INB0672_T1007	OLMSTEAD DITCH	3	5A					5A											
UPPER WABASH	FULTON CO	51201060702	INB0672_T1009	CALLAHAN DITCH	3	5A	3				5A											
UPPER WABASH	PULASKI CO	51201060703	INB0673_02	MILL CREEK	3						\vdash		\perp									
UPPER WABASH	PULASKI CO	51201060703	INB0673_T1007	SMITH DITCH	3	3	3	_	- - - 	+	+			_	_							
UPPER WABASH UPPER WABASH	PULASKI CO PULASKI CO	51201060703 51201060703	INB0673_T1008 INB0673_T1009	JORDAN DITCH SLICK DITCH	3		3			+					-	+ + +						
UPPER WABASH	PULASKI CO	51201060703	INB0673_T1010	WARD DITCH	3		3															
UPPER WABASH	PULASKI CO	51201060704	INB0674_01	MILL CREEK (DOWNSTREAM OF CR 730)	2	3	3															
UPPER WABASH	FULTON CO	51201060704	INB0674_T1001	GILLESPIE DITCH			3															
UPPER WABASH	FULTON CO	51201060704	INB0674_T1002	HOGAN DITCH			3			_			+				_					
UPPER WABASH UPPER WABASH	PULASKI CO PULASKI CO	51201060705 51201060705	INB0675_01 INB0675_T1005	MILL CREEK MILL CREEK-UNNAMED TRIBUTARY	3	5A 5A	3	-	+ + +	-	5A 5A				-	- - - 	-					
UPPER WABASH	PULASKI CO	51201060705	INB0675_T1006	GRAFFIS DITCH	3	5A	3	_	+ + +		5A					1 1 1						
UPPER WABASH	PULASKI CO	51201060705	INB0675_T1007	PRATHER DITCH	3	5A	3				5A											
UPPER WABASH	FULTON CO	51201060801	INB0681_01	GRASSY CREEK	3		3															
UPPER WABASH	FULTON CO	51201060801	INB0681_T1001	COSTELLO DITCH	3	3	3		+	_	 					+						
UPPER WABASH UPPER WABASH	FULTON CO FULTON CO	51201060801 51201060801	INB0681_T1002 INB0681_T1003	TRAVERS DITCH WALSH DITCH	5A 3	5A 3	3		+ + +	+	5A		5A			+	-					
UPPER WABASH	PULASKI CO	51201060801	INB0681 T1004	SHANLEY DITCH	3	3	3								_	1 1 1						
UPPER WABASH	CASS CO	51201060802	INB0682_01	INDIAN CREEK	3	3	3															
UPPER WABASH	CASS CO	51201060802	INB0682_T1001	INDIAN CREEK - UNNAMED TRIBUTARY	_	3	3															
UPPER WABASH	FULTON CO	51201060802	INB0682_T1002	INDIAN CREEK - UNNAMED TRIBUTARY	3		3		+	_						-						
UPPER WABASH	CASS CO CASS CO	51201060803 51201060803	INB0683_01 INB0683_02	LITTLE INDIAN CREEK FREDERICKS DITCH	5A		3		+ + +	+	5A		5A			+	-					
UPPER WABASH	CASS CO	51201060804	INB0684 01	LITTLE INDIAN CREEK		3	-	_	+ + +		 					1 1 1						
UPPER WABASH	CASS CO	51201060804	INB0684_01A	LITTLE INDIAN CREEK - UNNAMED TRIBUTARY		3																
UPPER WABASH	CASS CO	51201060804		STRUBHAR DITCH		3																
UPPER WABASH	CASS CO	51201060804	INB0684_T1002	HANCOCK DITCH		3			+	_						+						
UPPER WABASH UPPER WABASH	CASS CO PULASKI CO	51201060804 51201060805	INB0684_T1003 INB0685 01	KENNEL DITCH INDIAN CREEK - UNNAMED TRIBUTARY		3			+ + +	+	+		+			+	-					
UPPER WABASH	CASS CO	51201060805	INB0685_T1001	INDIAN CREEK - UNNAMED TRIBUTARY	_	3		_	+ + +		 					1 1 1						
UPPER WABASH	WHITE CO	51201060805	INB0685_T1002	INDIAN CREEK - UNNAMED TRIBUTARY	3	3	3															
UPPER WABASH	PULASKI CO	51201060805	INB0685_T1003	BONNELL NO 2 DITCH		3		\Box							耳							
UPPER WABASH	PULASKI CO	51201060805	INB0685_T1003A	BONNELL NO 2 DITCH - UNNAMED TRIBUTARY		3		_	+++		+		+	\dashv		+	-	+	+			
UPPER WABASH UPPER WABASH	PULASKI CO WHITE CO	51201060805 51201060805	INB0685_T1004 INB0685_T1005	INDIAN CREEK - UNNAMED TRIBUTARY INDIAN CREEK - UNNAMED TRIBUTARY		3							++						+			
UPPER WABASH	WHITE CO	7120001010060	INB0685_11005	LITTLE INDIAN CREEK - STRUBER/ HANCOCK/ KENNEL DT		3		+	 	\dashv	 		++	++	-+	+ + +	+	+ +				=
UPPER WABASH	PULASKI CO	51201060901	INB0691_01	AGNEW DITCH		5A					5A											
UPPER WABASH	PULASKI CO	51201060901	INB0691_T1001	COX DITCH		3																
UPPER WABASH	PULASKI CO	51201060901	INB0691_T1002	HOOVER DITCH		3		_	+++		-		+	\perp				+	+			
UPPER WABASH UPPER WABASH	PULASKI CO PULASKI CO	51201060901 51201060901	INB0691_T1003 INB0691_T1004	MOSS DITCH SMITH DITCH		5A 5A		_	+	_	5A 5A		++			+++		+	+			
UPPER WABASH	PULASKI CO	51201060901	INB0691_11004 INB0692_01	MUD CREEK		3 3		+	+++	+) JA	\vdash	5A	+	+	+++	+	++-	+	- 		
UPPER WABASH	PULASKI CO	51201060902	INB0692_T1004	HOFFMAN DITCH		3		\neg	 	\neg			5A					1 1		- 		
UPPER WABASH	PULASKI CO	51201060903	INB0693_01	TIPPECANOE RIVER		3 !										5B						
UPPER WABASH	PULASKI CO	51201060903	INB0693_02	TIPPECANOE RIVER		3 !		\perp	+	-		\vdash	5A	-		5B			+			
UPPER WABASH UPPER WABASH	PULASKI CO PULASKI CO	51201060903 51201060903	INB0693_T1001 INB0693_T1002	GISE DITCH FISHER DITCH		5A 3		+	+++	-	5A	\vdash	+	\dashv	+	+	+	+ +				
UPPER WABASH	PULASKI CO PULASKI CO	51201060903	INB0693_11002 INB0693_T1003	FRANKS DITCH		3		+	+++	+	+ + +	\vdash	+	++	_	+++	+	++-		- 		-+
UPPER WABASH	PULASKI CO	51201060903		DUTTON DITCH		3		\neg	- - -	\neg	 					 				- 		$\overline{}$

BASIN	COUNTY	HYDROLOGIC UNIT CODE	ASSESSMENT UNIT ID	ASSESSMENT UNIT NAME	/5	Sugriculation of the second	St. JS.	A STANCE OF THE	Sunday Sully Sign	A CONTRACT OF THE PARTY OF THE		A LEE		Contract of the second		REPERT OF THE PERT	LES ES LOS ES	A Cari	* 1 1 1 1 1 1 1 1 1	SOLITE PRESIDENT
UPPER WABASH	PULASKI CO	51201060903	INB0693_T1005	MUD CREEK - UNNAMED TRIBUTARY	3	3	3		-		+		+	_	+			_		
UPPER WABASH UPPER WABASH	PULASKI CO PULASKI CO	51201060903 51201060904	INB0693_T1006 INB0694_01	MUD CREEK - UNNAMED TRIBUTARY TIPPECANOE RIVER	3	3	3 5B		+	-	+ + +	-	+	-	+ $+$ $+$	5B		_		
UPPER WABASH	PULASKI CO	51201060904	INB0694 T1001	DICKEY CREEK			3				+ + +		+++		+ + +	36				
UPPER WABASH	PULASKI CO	51201060904	INB0694_T1002	STOUT DITCH	3	3	3													
UPPER WABASH	PULASKI CO	51201060904	INB0694_T1003	TIPPECANOE RIVER - UNNAMED TRIBUTARY	3	3	3													
UPPER WABASH	STARKE CO	51201061001	INB06A1_01	SCHOLTZ DITCH	3	5A	3				5A		\bot		+					
UPPER WABASH UPPER WABASH	STARKE CO PULASKI CO	51201061001 51201061001	INB06A1_T1001 INB06A1_T1002	WEST ARM SCHOLTZ DITCH - UNNAMED TRIBUTARY	3	5A 5A	3	_			5A 5A	_	+++	_	+++					
UPPER WABASH	PULASKI CO	51201061001	INB06A1_T1002	ECKERT DITCH	3	5A	3	-			5A	_	+++	+	+ + +					
UPPER WABASH	PULASKI CO	51201061001	INB06A1_T1004	SELMER DITCH	3	5A	3				5A									
UPPER WABASH	PULASKI CO	51201061001	INB06A1_T1005	BARKER DITCH	3	3	3													
UPPER WABASH	PULASKI CO	51201061001	INB06A1_T1006	STROMBERG-TETZLOFF DITCH	3	5A	3				5A		\bot		+					
UPPER WABASH	PULASKI CO	51201061001	INB06A1_T1007	MCCAULIFF DITCH	3	5A	3	_			5A	-		_	+++					
UPPER WABASH UPPER WABASH	PULASKI CO WHITE CO	51201061001 51201061002	INB06A1_T1008 INB06A2 01	STEFFEL DITCH ACKERMAN DITCH (DOWNSTREAM OF CR 1000N)	5A 5A		3	_	- - - 	-	5A	-+	5A 5A	+	+ + +	-	 	+	+ + + +	+ -
UPPER WABASH	PULASKI CO	51201061002	INB06A2_01	BIG MONON DITCH	3	5A	•	_	- - -		5A		1	\dashv	+ + +		 	+	 	
UPPER WABASH	WHITE CO	51201061002	INB06A2_T1001	ACKERMAN DITCH-UNNAMED TRIBUTARY	3		3													
UPPER WABASH	WHITE CO	51201061002	INB06A2_T1003	ACKERMAN DITCH-UNNAMED TRIBUTARY	3															
UPPER WABASH	WHITE CO	51201061002	INB06A2_T1004	UNNAMED CHANNEL (TO AND FROM TIPPECANOE RIVER)		3 !		_	-		 		+		+	5B				
UPPER WABASH UPPER WABASH	STARKE CO PULASKI CO	51201061002 51201061002	INB06A2_T1005 INB06A2_T1006	SHARP DITCH BIG MONON DITCH - UNNAMED TRIBUTARY	3	5A 5A	3		+	-	5A 5A	-	+	-	+ $+$ $+$			_		
UPPER WABASH	PULASKI CO	51201061002	INB06A2_T1007	BIG MONON DITCH - UNNAMED TRIBUTARY	3	5A	•				5A		+++		+ + +					
UPPER WABASH	PULASKI CO	51201061002	INB06A2_T1009	EMMET DITCH	3	5A	3				5A									
UPPER WABASH	PULASKI CO	51201061002	INB06A2_T1010	DRESSLER DITCH	3		3				5A									
UPPER WABASH	PULASKI CO	51201061002	INB06A2_T1011	BIG MONON DITCH - UNNAMED TRIBUTARY	3	5A	3		+++		5A		+++	_	+					
UPPER WABASH UPPER WABASH	PULASKI CO PULASKI CO	51201061003 51201061003	INB06A3_01 INB06A3_T1001	BIG MONON DITCH THOMPSON DITCH	3	5A 5A	3	-		-	5A 5A	_	+++	-	+	-				
UPPER WABASH	PULASKI CO	51201061003	INB06A3_T1001	THOMPSON DITCH - UNNAMED TRIBUTARY	3	5A	3				5A		+++		+ + +					
UPPER WABASH	PULASKI CO	51201061003	INB06A3_T1003	HUNTER BRANCH	3	5A	3				5A									
UPPER WABASH	PULASKI CO	51201061003	INB06A3_T1004	THOMPSON DITCH - UNNAMED TRIBUTARY	3	5A	3				5A									
UPPER WABASH	PULASKI CO	51201061003	INB06A3_T1005	THOMPSON BRANCH	3	5A	3		+++		5A		+++	_	+					
UPPER WABASH UPPER WABASH	PULASKI CO PULASKI CO	51201061003 51201061003	INB06A3_T1006 INB06A3_T1007	STELTER DITCH KOEPKE DITCH	3	5A 5A	3		+	-	5A 5A	-	+	-	+ $+$ $+$			_		
UPPER WABASH	PULASKI CO	51201061004	INB06A4 01	BIG MONON DITCH	3	5A	3				5A		1 1 1	+	 					
UPPER WABASH	PULASKI CO	51201061004	INB06A4_T1001	LIZENRY DITCH	3	5A	3				5A									
UPPER WABASH	PULASKI CO	51201061004	INB06A4_T1002	LINCOLN DITCH	3		3													
UPPER WABASH	PULASKI CO	51201061004	INB06A4_T1003	FRITZ DITCH	3	3	3				+	_	+		+			_		
UPPER WABASH UPPER WABASH	PULASKI CO PULASKI CO	51201061004 51201061005	INB06A4_T1004 INB06A5 01	MOHLER DITCH ANTRIUM DTICH	3	3 5A	3	-	- - - 	-	5A		+ + +	-	+ + +				 	
UPPER WABASH	PULASKI CO	51201061005	INB06A5 011	ANTRIM DITCH	3	5A	-				5A		1 1 1	+	 					
UPPER WABASH	PULASKI CO	51201061005	INB06A5_T1001	ANTRIM DITCH - UNNAMED TRIBUTARY	3	5A	3				5A									
UPPER WABASH	JASPER CO	51201061005	INB06A5_T1002	ANTRIM DITCH - UNAMED TRIBUTARY		5A					5A									
UPPER WABASH UPPER WABASH	PULASKI CO PULASKI CO	51201061005 51201061005	INB06A5_T1003 INB06A5_T1004	ANTRIM DITCH - UNNAMED TRIBUTARY ANTHONY DITCH		5A 5A		_	+++		5A 5A	-+	+++	+	+ + +			+	+ + + +	
UPPER WABASH	PULASKI CO	51201061005	INB06A5_T1004 INB06A5_T1005	MADAUS DITCH		5A		+	+++	+	5A 5A	_	+ + +	+	+ + +	+	 	+	+ + + +	+ + -
UPPER WABASH	PULASKI CO	51201061005	INB06A5_T1006	COX DITCH		5A					5A								<u> </u>	
UPPER WABASH	PULASKI CO	51201061005	INB06A5_T1007	DUNKER DITCH		5A					5A									
UPPER WABASH	PULASKI CO	51201061006	INB06A6_01	MOSLEY DITCH		5A			+		5A		+	4	+			\bot		
UPPER WABASH UPPER WABASH	PULASKI CO PULASKI CO	51201061006 51201061006	INB06A6_T1001 INB06A6_T1002	HANSELL DITCH MOSLEY BRANCH		5A 5A		-		_	5A 5A	_	+++	_	+	-				
UPPER WABASH	PULASKI CO	51201061007	INB06A7_01	BIG MONON DITCH		5A		+	- - - 	_	5A	\dashv	+ + +	+	+ + +			+	+ + + +	
UPPER WABASH	PULASKI CO	51201061004		TIEDE DITCH		5A					5A									
UPPER WABASH	PULASKI CO	51201061004	INB06A7_T1002	BIG MONON DITCH - UNNAMED TRIBUTARY		5A					5A									
UPPER WABASH	PULASKI CO	51201061004	INB06A7_T1003	STEIN DITCH		5A			+++		5A		+	-	+			\perp	 	
UPPER WABASH UPPER WABASH	PULASKI CO PULASKI CO	51201061004 51201061007	INB06A7_T1004 INB06A7_T1005	MALCHOW DITCH HUBBELL DITCH		5A 5A		+	+++	-	5A 5A	+	+	+	+	+		+	+ + + +	+ + -
UPPER WABASH	PULASKI CO	51201061007	INB06A7_T1005	BIG MONON DITCH - UNNAMED TRIBUTARY		3			- - -	_	1 3	-	+++	\dashv	+ + +		 	+	 	+
UPPER WABASH	PULASKI CO	51201061007	INB06A7_T1007	BIG MONON DITCH-UNNAMED TRIBUTARY		5A					5A									
UPPER WABASH	PULASKI CO	51201061007	INB06A7_T1008	PELSEY DITCH		2														
UPPER WABASH	WHITE CO	51201061008	INB06A9_01	BIG MONON DITCH		5A			+		5A		 	4	+			\dashv	 	
UPPER WABASH UPPER WABASH	PULASKI CO PULASKI CO	51201061008 51201061008	INB06A9_T1001 INB06A9_T1002	BIG MONON DITCH-UNNAMED TRIBUTARY BIG MONON DITCH-UNNAMED TRIBUTARY		5A 5A		_	+++	_	5A 5A		5A 5A	_	+		\vdash	+	+ + + + -	
UPPER WABASH	WHITE CO	51201061008	INB06A9_T1002	BIG MONON DITCH-UNNAMED TRIBUTARY		5A		-	+++	-	5A 5A	_	5A SA	+	+ + +			+	+ + + +	
UPPER WABASH	WHITE CO	51201061008	INB06A9_T1004	MONON CREEK		3			 		 " 		1 1		 				 	
UPPER WABASH	PULASKI CO	51201061008	INB06A9_T1005	BIG MONON DITCH - UNNAMED TRIBUTARY	3	3	3													

BASIN	COUNTY	HYDROLOGIC UNIT CODE	ASSESSMENT UNIT ID		\ \		St. JS.	Marion Lie	Sunday Sol	und losof	ged des		SEL CAN	gir gride	Orle Sol		Just Lie	\$ \ \ \ \ \ \ \ \ \ \ \ \ \ \ \ \ \ \ \	CODES PART		COST THE PROPERTY OF THE PROPE
UPPER WABASH	WHITE CO	51201061101 51201061101	INB06B1_01	MCKILLIP DITCH		5A 3	3		+	_		5A 5A		5A	5/	4	+				
UPPER WABASH UPPER WABASH	WHITE CO WHITE CO	51201061101	INB06B1_T1001 INB06B1_T1002	KESLER DITCH BLANCHARD DITCH	3	3 3	3	_		+		++	+	+ + +		+ + +	+ +				
UPPER WABASH	WHITE CO	51201061101	INB06B1_T1003	MCKILLIP DITCH - UNNAMED TRIBUTARY		3 3	3							1 1 1		1 1				 	
UPPER WABASH	WHITE CO	51201061101	INB06B1_T1004	MCKILLIP BRANCH DITCH	3	3 3	3														
UPPER WABASH	PULASKI CO	51201061102	INB06B2_01	HILL DITCH	3	3 3	3														
UPPER WABASH	PULASKI CO	51201061102	INB06B2_T1001	HILL DITCH - UNNAMED TRIBUTARY	3	3 3	3	_		_			_	+		+					
UPPER WABASH UPPER WABASH	JASPER CO JASPER CO	51201061102	INB06B2_T1002 INB06B2_T1003	HILL DITCH - UNNAMED TRIBUTARY STAMP DITCH	3	3 3	3	-		-	\vdash		_	+		+ + +	+		-		
UPPER WABASH	JASPER CO	51201061102 51201061102	INB06B2_T1003	HILL DITCH - UNNAMED TRIBUTARY	3	3 3	3	_		+		++	+	+ + +		+ + +	+ +				
UPPER WABASH	WHITE CO	51201061103	INB06B3_01	MCKILLIP DITCH	2	3 2	2							1 1 1			1 1				
UPPER WABASH	WHITE CO	51201061103	INB06B3_T1001	MCKILLIP DITCH - UNNAMED TRIBUTARY	2	3 2	2														
UPPER WABASH	WHITE CO	51201061103	INB06B3_T1002	MCKILLIP DITCH - UNNAMED TRIBUTARY		3 2	2														
UPPER WABASH	WHITE CO	51201061103	INB06B3_T1003	MARTIN DITCH		3 2	2		++		\vdash	+	_	+		+++	+		-	+	
UPPER WABASH UPPER WABASH	WHITE CO WHITE CO	51201061103 51201061103	INB06B3_T1004 INB06B3_T1005	SILLS DITCH MCKILLIP DITCH - UNNAMED TRIBUTARY		3 2	_		++	-	\vdash	++	_	+ + +		+	+		+-	 	
UPPER WABASH	WHITE CO	51201061103	INB06B3_11005	BIG MONON DITCH	_	3 2		+	+	+	+	+	+	+ + +	\dashv	+ + +	+ +		+	 	
UPPER WABASH	WHITE CO	51201061104	INB06B4_02	HILL DITCH	_	3 3										<u> </u>	†				
UPPER WABASH	WHITE CO	51201061104	INB06B4_T1001	CARLSON DITCH	3	3 3	3														
UPPER WABASH	WHITE CO	51201061104	INB06B4_T1002	BROWN DITCH	_	3 3			\perp		\perp	\perp		\bot	_		\perp				
UPPER WABASH	WHITE CO	51201061104	INB06B4_T1003	HILL DITCH -UNNAMED TRIBUTARY	3		3	_	\perp	_	\vdash		_	+			+				
UPPER WABASH UPPER WABASH	WHITE CO WHITE CO	51201061104 51201061104	INB06B4_T1004 INB06B4_T1005	HILL DITCH - UNNAMED TRIBUTARY RUTH DITCH	3		3	-	+	+	\vdash	+	-	+	-	+ + +	+		-		
UPPER WABASH	PULASKI CO	7120002040060	INB06BA T1004	HELMAN DITCH	3		3							+ + +		+ + +					
UPPER WABASH	WHITE CO	7120002040060	INB06BB_T1002	BIG MONON CREEK-UNNAMED TRIBUTARY		3 3	3														
UPPER WABASH	WHITE CO	7120002040060	INB06BD_T1001	BROWN DITCH-UNNAMED HEADWATER TRIBUTARY	3	3 3	3														
UPPER WABASH	WHITE CO	7120002040070	INB06BD_T1004	WEBB DITCH	3	3 3	3														
UPPER WABASH	WHITE CO	7120002040070	INB06BD_T1005	BROWN DITCH-UNNAMED TRIBUTARY (JASPER-PULASKI COUNTY LINE)		3 3	3 iB	_	+	_	\vdash		_	+	_	56	.				
UPPER WABASH UPPER WABASH	WHITE CO PULASKI CO	51201061201 51201061201	INB06C1_01 INB06C1 T1001	TIPPECANOE RIVER SWINGLE DITCH	2	5A 3	3	-	-	+	 	5A	+	+ + +	-	51	} 			 	
UPPER WABASH	PULASKI CO	51201061201	INB06C1_T1001	WELTZIN DITCH	_	3 3	3					JA		+ + +		+ + +					
UPPER WABASH	WHITE CO	51201061201	INB06C1_T1003	ACKERMAN-HEADLEE DITCH	5A	3 3	3							5A							
UPPER WABASH	WHITE CO	51201061201	INB06C1_T1004	TIPPECANOE RIVER-UNNAMED TRIBUTARY	3	3 3	3														
UPPER WABASH	WHITE CO	51201061202	INB06C2_01	TIPPECANOE RIVER	3		iB	_		_	\vdash		_	+		51	3				
UPPER WABASH UPPER WABASH	WHITE CO PULASKI CO	51201061202 51201061202	INB06C2_T1001 INB06C2_T1002	HARP DITCH HARP DITCH - UNNAMED TRIBUTARY	3	5A 3	3	-	+	+	\vdash	5A 5A	-	+	-	+ + +	+		-		
UPPER WABASH	WHITE CO	51201061202	INB06C2_T1002	TIPPECANOE RIVER - UNNAMED TRIBUTARY	3	5A 3	3					5A		+ + +		+ + +					
UPPER WABASH	WHITE CO	51201061202	INB06C2_T1004	TIPPECANOE RIVER - UNNAMED TRIBUTARY	3	5A 3	3					5A									
UPPER WABASH	WHITE CO	51201061203	INB06C3_01	HOAGLAND DITCH	3	3 3	3														
UPPER WABASH	BENTON CO	51201061203	INB06C3_02	HOLLINGSWORTH DITCH	3	3 3	-		\perp		\perp	\perp		\bot	_		\perp				
UPPER WABASH UPPER WABASH	WHITE CO WHITE CO	51201061204	INB06C4_01 INB06C4_T1001	HOAGLAND DITCH WINTERS DITCH		3 3		_		+	 	++	_	+		+ + +	+ +				
UPPER WABASH	WHITE CO	51201061204 51201061205	INB06C4_11001	HOAGLAND DITCH		3 3		_		+			+	+ + +		+ + +	+ +				
UPPER WABASH	WHITE CO	51201061205		MINCH DITCH		3 3								1 1 1			1 1				
UPPER WABASH	WHITE CO	51201061205	INB06C5_T1002	ROBINSON DITCH	3	3 3	3														
UPPER WABASH	WHITE CO	51201061206	INB06C6_01	KEANS CREEK	_	3 3	-		$\perp \perp$			\bot					$\perp \Box$				
UPPER WABASH	WHITE CO	51201061206	_	KEANS CREEK - UNNAMED TRIBUTARY KEANS CREEK - UNNAMED TRIBUTARY	_	3 3	-	_	+	+	\vdash	+	_	+		+	+		-		
UPPER WABASH UPPER WABASH	WHITE CO WHITE CO	51201061206 51201061207	INB06C6_T1002 INB06C7 01	HONEY CREEK		3 5			++	+	+	++	+	5A	5B	+ + +	+ +		+	 	
UPPER WABASH	WHITE CO	51201061207	INB06C7_T1001	FRASER DITCH		3 3			++	+		++	_	371	35	+ + +	+ +			 	
UPPER WABASH	WHITE CO	51201061208	INB06C8_01	TIPPECANOE RIVER		3 5										58	3				
UPPER WABASH	WHITE CO	51201061208	INB06C8_T1001	CARNAHAN DITCH		3 3											$oldsymbol{\perp} oldsymbol{\perp}$				
UPPER WABASH	WHITE CO	51201061208	INB06C8_T1002	TIMMONS DITCH		3 3			++	+	\vdash	++		+++		. 	+	+		 	
UPPER WABASH UPPER WABASH	WHITE CO WHITE CO	51201061301 51201061301	INB06D1_01 INB06D1_02	TIPPECANOE RIVER (DOWNSTREAM OF TIMMONS DITCH) PIKE CREEK	_	3 5		_	++	+	\vdash	++	-	+++	5/	51			-	 	
UPPER WABASH	WHITE CO	51201061301	INB06D1_02 INB06D1 T1001	TIMMONS DITCH-UNNAMED TRIBUTARY		3 3		-+	+	\dashv	+	+	\dashv	+ + +	-+	1 1 31	++	+	+	 	
UPPER WABASH	WHITE CO	51201061301	INB06D1_T1002	TIMMONS DITCH-UNNAMED TRIBUTARIES		3 3										<u> </u>	†				
UPPER WABASH	WHITE CO	51201061301	INB06D1_T1003	TIMMONS DITCH-UNNAMED TRIBUTARY		3 3															
UPPER WABASH	WHITE CO	51201061301	INB06D1_T1007	WILLIAMS DITCH		3 3			\perp		\vdash	+		+	$-\!$	+	\perp		4		
UPPER WABASH UPPER WABASH	WHITE CO WHITE CO	51201061301 51201061301	INB06D1_T1008 INB06D1_T1009	TIPPECANOE RIVER-UNNAMED TRIBUTARY HOUSTON DITCH		3 5		-+	++	-	\vdash	+	-	+ + +	-+	56	,		+	 	
UPPER WABASH	WHITE CO	51201061301	INB06D1_11009	PIKE CREEK - UNNAMED TRIBUTARY		3 5			++	-		+	_	+ + +	-	56				 	
UPPER WABASH	WHITE CO	51201061301	INB06D1_T1011	SUITS DITCH		3 5						\top		 		51				 	
UPPER WABASH	WHITE CO	51201061302	INB06D2_01	BIG CREEK		3 3															
UPPER WABASH	WHITE CO	51201061302		BELL DITCH - UNNAMED TRIBUTARY		3 3			\perp	\perp		\perp		+		+	\bot			+	
UPPER WABASH	WHITE CO	51201061302	INB06D2_T1001B	BELL DITCH - UNNAMED TRIBUTARY	3	3 3	3														

WITH COLORS SANDARD MARCO TODG MARCO	State of Sta				disolution (disolution (disolu	ri sutel cel	et laudi	STED ON CE		de strict	South High	actor of a	ist sign	Lie Jie Je		ASSESSMENT UNIT NAME	ASSESSMENT UNIT ID	HYDROLOGIC UNIT CODE	COUNTY	BASIN
PFE NAMED WHITE CO 1200000000000000000000000000000000000			///	\\\\\\\\\\\\\\\\\\\\\\\\\\\\\\\\\\\\\\	101/ VI	Mor Mich	(4t/ 17th)	49 X	130 35/	***/	Print, Group, G	N KIN	48H 419		k ^c					
PIPEN MARKEM PIPET CO \$1,000,000.00 PIPEN MARKEM PIPEN M		++-					+ +			\vdash							_		_	
Pope Washing Willing CO 120001629 Willing CO	 	+++					+ +													
VAMPER V																				
PFF WARREN WINTE CO SIZE(SIZE) MIRROR TRUE TRU													-							
Power Marketon		+						_		\vdash							_			
Paper Pape		+		38			+ +	-									_			
DIPPER WANASIGN WINTER CO		+					1 1													
														3 3	3	TIPPECANOE RIVER O UNNAMED TRIBUTARY	INB06D4_T1003	51201061304	WHITE CO	UPPER WABASH
POPEN MARKENS WINTEG SCHOOLSTONE MARKENS TROL MARKENS TR		$\bot\bot$				\perp	\perp	_		\vdash			-				_			
PUPPER MARKER WWITE CO 3.212163.1056 NR000C TEURO MARKER TE		+			_	++-	+ +			-		_					_			
PUMPER VANASHAN WINTER CO 1,201016,1207 WINDER CONTINUE WINTER CONTINUE	++++	++					+ +										_		_	
UPPER WARRANS WHITE CO		<u> </u>					<u> </u>										_			
UPPER WARRANS WHITE CO																				
UPPER WAMASH WHITE CO		$+\!+\!\!-$		$\overline{}$		+	+	+	+	\vdash	+						_			
UPPER WARRANN CARPOLLEO 1212001120010 ROBGED TO TO CARPOLLEO ROYER 2 2 56		+++			-		+	-		\vdash							_			
UPPER WARRANS WHITE CD	 	+		5B			+ +	+					3				_		_	
UPPER WARACH WHITE CO								A	5/							SPRING CREEK (DOWNSTREAM OF EMGE DITCH)	_			
UPPER WARACH WHITE CO 7120002150030 NO.0066 0.1 MYRES DITCH (ROUNG GROVE TWP) UPPER WARACH WHITE CO 7120002150030 NROOSE, 11001 MOTOS CREEK UNIAMAD TRIBUTARY 3 3 3 3 .								A	5/											
UPPER WARASH WHITE CO		+	-		_			_									_			
UPPER WARSH		+++			-	5A	1 5		5A								_		_	
UPPER WARASH	 	+					+ +	+					$\overline{}$							
UPER WARSH MOSCUISCO 0 122002130040 NB0001002, 00 TIPE/CANDELIAKE 5A 2 58																	_		_	
UPPER WABASH KOSCUISKO CO 7120002150010 NB06P1005.00 PIKE LAKE 3 3 5 8																				
UPPER WARASH KOSCULSKO CO \$1201060200001 NR006P1007, 00 WINDNA LAKE 3 2 58						5A	5					_								
UPPER WABASH	 	5A				+++	+ +	-									_			
UPPER WABASH MARSHALL CO 512010660010 INB06P1013_00 SAFER_LAKE 3 3 58		5A		35													_			
UPPER WABASH WHITE CO		5A														MANITOU, LAKE	INB06P1016_00	5120106050020	FULTON CO	UPPER WABASH
UPPER WABASH KOSCIUSKO CO 1720002150010 INBO6P1034_00 WEBSTER LAKE 3 2 2		+		5B	В	5B	\perp				\perp								_	
UPPER WABASH KOSCIUSKO CO S1201060100770 INB06P1035_00 LITTLE BARBEE LAKE 3 3 58		++-			_		+	-					_				_			
UPPER WABASH KOSCIUSKO CO 5120106020500 INB06P1045_00 SELLERS LAKE 3 3 3 3	 	++			В	5E	+ +	+					$\overline{}$						_	
UPPER WABASH NOBLE CO																	_			
UPPER WABASH NOBLE CO 7120002150070 INB06P1048_00 BAUGHER LAKE 3 2 4		5A																		
UPPER WABASH NOBLE CO 7120002150060 INB06P1049_00 BIG LAKE 3 3 2			-		_			_												
UPPER WABASH KOSCIUSKO CO 7120002150060 INB06P1050_00 BIG BARBEE LAKE 3					-	++-	+ +	-	+	\vdash	+ + -	-					_			
UPPER WABASH WHITLEY CO 7120002150040 INB06P1053_00 GOOSE LAKE 3 3 2 1 1 5A 2 UPPER WABASH NOBLE CO 7120002040080 INB06P1054_00 HORSESHOE LAKE 3	 						1 1	+												
UPPER WABASH NOBLE CO 7120002040080 INB06P1054_00 HORSESHOE LAKE 3														3 3	3	GILBERT LAKE	INB06P1052_00	7120002150060	NOBLE CO	UPPER WABASH
UPPER WABASH KOSCIUSKO CO 7120002010010 INB06P1055_00 IRISH LAKE 3 2 3 0		5A																		
UPPER WABASH KOSCIUSKO CO 7120003030030 INB06P1056_00 JAMES LAKE 5A 2 3 9 5A 5A 5A 9		+			_		+	-											_	
UPPER WABASH NOBLE CO 7120003030060 INB06P1057_00 KISER LAKE 3 2 3 1	 	++				5A	1 5	+	+	 										
UPPER WABASH WHITLEY CO 5120106010010 INB06P1059_00 LITTLE CROOKED LAKE 3 3 3 3 3 5A 5A																				
																			_	
			-		_			_		\vdash										
UPPER WABASH WHITLEY CO 5120106010020 INB06P1060_00 LOON LAKE 3 3 2 1 1 5A 1 UPPER WABASH WHITLEY CO 5120106010020 INB06P1061_00 NEW LAKE 3		5A		- - - 		+	+	+	+	\vdash	+	-								
OFFER WABASH WHITLEY CO 5120106010020 INB00F1001_00 NEW DAKE UPPER WABASH WHITLEY CO 5120106010020 INB06P1062_00 OLD LAKE 3 2 2	 	++		- - - 		++-	+ +	+	++	 	++-									
UPPER WABASH KOSCIUSKO CO 5120106010080 INB06P1063_00 OSWEGO LAKE 5A 3 3 I 5A 5A I						5A	5	丄								OSWEGO LAKE	INB06P1063_00	5120106010080		
UPPER WABASH KOSCIUSKO CO 5120106010060 INB06P1064_00 RIDINGER LAKE						\bot	$\perp \top$			$oxed{\Box}$										
UPPER WABASH WHITLEY CO 5120106010060 INB06P1065_00 ROBINSON LAKE 3 3 3 UPPER WARASH VOSCILISTO CO F120106010070 IND06P1065_00 ROBINSON LAKE		$+\!+\!-$		+	_	+	+	+	+	\vdash	+		$\overline{}$							
UPPER WABASH KOSCIUSKO CO 5120106010070 INB06P1066_00 SAWMILL LAKE 3		++		- - - - - - - - - 	+	5A		+	++	\vdash	++-	+								
UPPER WABASH NOBLE CO 5120106010030 INB06P1068_00 SMALLEY LAKE 3 3 3 3 3 0 0 0 0 0 0 0 0 0 0 0 0 0 0	 	++		- - - 			+ + + -	+	++	\vdash	++-	_							_	
UPPER WABASH WHITLEY CO 5120106010050 INB06P1069_00 TROY CEDAR LAKE 3 3 3 3 3 3 5A		5A						丄					$\overline{}$							
UPPER WABASH KOSCIUSKO CO 5120106020030 INB06P1070_00 BIG CHAPMAN LAKE						\bot \top	$\perp \top$			$oxed{\Box}$										
UPPER WABASH KOSCIUSKO CO 5120106020030 INB06P1071_00 LITTLE CHAPMAN LAKE 3<				$\overline{}$	_	++	+	+	++	\vdash	+		$\overline{}$							
UPPER WABASH KOSCIUSKO CO 5120106020040 INB06P1072_00 LITTLE PIKE LAKE 3 <td></td> <td></td> <td></td> <td> </td> <td></td> <td>++</td> <td>+ +</td> <td>+</td> <td>++</td> <td>\vdash</td> <td>+ + -</td> <td></td> <td></td> <td></td> <td></td> <td></td> <td></td> <td></td> <td></td> <td></td>				 		++	+ +	+	++	\vdash	+ + -									
UPPER WABASH KOSCIUSKO CO 5120106030050 INB06P1074_00 CRYSTAL LAKE 3 4 3 4 3 4 3 4 3 4 3 4 3 4	 	+					1 +	\top		\vdash										

BASIN	COUNTY	HYDROLOGIC UNIT CODE	ASSESSMENT UNIT ID	ASSESSMENT UNIT NAME		S. S. S. S.	L St	THATE OF THE PARTY	gggt July	MUM DESC			Secret 1	suit)	2 46 10 55	ALCO S	E LINE SE	autici) gir st. sis	Je) gup	45,10,15,7 44,	\$* \ \$*	great strict	
					ROY		tel sign	RIGHT	PANNO, CACL	AL CHICKLY	ORP OID		`\#\.	ABITA MPA	40° 10°		OTAL SING		//	//	/ 🏋		
UPPER WABASH	KOSCIUSKO CO	5120106020080	INB06P1075_00	GOOSE LAKE	3	2 3																	
UPPER WABASH UPPER WABASH	KOSCIUSKO CO	5120106030060 5120106030040	INB06P1076_00 INB06P1077 00	HOFFMAN LAKE PALESTINE LAKE	3	2 3 3 5B		_	+		+		_	+	+	_	5B	+		5A	_	+ + + +	
UPPER WABASH	KOSCIUSKO CO	5120106040050	INB06P1078 00	BEAVER DAM LAKE	3			_	1 1	_	1 1			+ +	+ +		1 36			5A			
UPPER WABASH	KOSCIUSKO CO	5140101130050	INB06P1079_00	DIAMOND LAKE	3																		
UPPER WABASH	KOSCIUSKO CO	5140101030080	INB06P1080_00	HILL LAKE	3									$\perp \perp$									
UPPER WABASH	KOSCIUSKO CO	5140101150070	INB06P1081_00	LOON LAKE	_	3 3		_	+	_	+		_	+	+	_							
UPPER WABASH UPPER WABASH	KOSCIUSKO CO KOSCIUSKO CO	5140101140150 5140101080010	INB06P1082_00 INB06P1083 00	ROCK LAKE YELLOW CREEK LAKE		3 3		-	+++	-	+ +			+	+++	-						+ + + +	
UPPER WABASH	FULTON CO	5140101080010	INB06P1084_00	MT. ZION MILL POND	3																		
UPPER WABASH	FULTON CO	5140101140080	INB06P1085_00	NYONA LAKE	3	3 3																	
UPPER WABASH	FULTON CO	5140101140040	INB06P1086_00	SOUTH MUD LAKE	3			_	\perp	_	\perp			++	\perp	_				5A	١		
UPPER WABASH UPPER WABASH	STARKE CO FULTON CO	5140101140040 5140101140010	INB06P1087_00 INB06P1088 00	HARTZ LAKE KING LAKE	3	2 3		-	+ +	-	+ +	_	_	+	+++		+ +	+ +				+ + + +	
UPPER WABASH	PULASKI CO	5140101140010	INB06P1088_00	LANGENBAUM LAKE	3				+++	_	+ +			+++	+++	_		+ +				+ + + +	
UPPER WABASH	FULTON CO	5140101130010	INB06P1090_00	BRUCE LAKE	3									1 1						5A			
UPPER WABASH	FULTON CO	5140101130020	INB06P1091_00	FLETCHER LAKE	3																		
UPPER WABASH	CARROLL CO	5140101130040	INB06P1092_00	FREEMAN, LAKE	3		3	_	\perp	_	1			+		_	5B						
UPPER WABASH UPPER WABASH	TIPPECANOE CO NOBLE CO	5140101130060 5140101140170	INB06P1098_00 INB06P1099_00	PRETTY PRAIRIE ROAD DAM GREEN LAKE	3			+	++	+	++	\dashv		++	++	_	+-	+		\vdash	+	+ + +	
UPPER WABASH	NOBLE CO	5140101130060	INB06P1100 00	CRANE LAKE	3									+ +						5A		 	
UPPER WABASH	WHITLEY CO	5140101030010	INB06P1101_00	DOLLAR LAKE	3																		
UPPER WABASH	CARROLL CO	5140101030030	INB06P1102_00	WALLY WOODS LAKE	3																		
UPPER WABASH	KOSCIUSKO CO	5140101040060	INB06P1103_00	BLACK POND	3									+									
UPPER WABASH UPPER WABASH	NOBLE CO NOBLE CO	5140101140080 5140101130040	INB06P1104_00 INB06P1105 00	JOHNSON LAKE WILMOT POND	3			_	+	-	+	_	_	+	+	_	+ +	+ +	-	-			
UPPER WABASH	WHITLEY CO	5140101130040	INB06P1106 00	BROWN LAKE	3									+ +								 	
UPPER WABASH	KOSCIUSKO CO	5140101130060	INB06P1108_00	GRINDLE LAKE	3																		
UPPER WABASH	KOSCIUSKO CO	5140101130060	INB06P1109_00	GOLDENEYE POND	3									$\perp \perp$									
UPPER WABASH	KOSCIUSKO CO	5140101150070	INB06P1111_00	DURHAM LAKE		3 3		_			+ +			++									
UPPER WABASH UPPER WABASH	WHITLEY CO WHITLEY CO	5140101030090 5140101140040	INB06P1112_00 INB06P1113 00	SCOTT LAKE MUD LAKE	3	3 3		-	++	-	+ +			+	+	-						+ + + +	
UPPER WABASH	WHITLEY CO	5120106010050	INB06P1114 00	LITTLE TROY CEDAR LAKE	3																		
UPPER WABASH	WHITLEY CO	5140104080010	INB06P1115_00	TADPOLE LAKE	3	3 3																	
UPPER WABASH	WHITLEY CO	5120106010060	INB06P1116_00	RINE LAKE	3			_	\perp	_	1			+		_							
UPPER WABASH UPPER WABASH	KOSCIUSKO CO KOSCIUSKO CO	5120106010060 5120106010070	INB06P1117_00 INB06P1118 00	PIERCETON LAKE SHOE LAKE	3			_		-	+ +		_	+	+++	_							
UPPER WABASH	KOSCIUSKO CO	5120106010070	INB06P1120 00	HERON LAKE	3			_	+ +	_	1 1			+ +	+ +								
UPPER WABASH	KOSCIUSKO CO	5120106010080	INB06P1122_00	STANTON LAKE	-	3 3																	
UPPER WABASH	KOSCIUSKO CO	5120106020050	INB06P1123_00	SHEELY LAKE	3																		
UPPER WABASH	KOSCIUSKO CO	5120106020050	INB06P1124_00	WYLAND LAKE		3 3		_	+		+ +			+		_		\perp				+	
UPPER WABASH UPPER WABASH	KOSCIUSKO CO	5120106020050 5120106020050	INB06P1125_00 INB06P1126 00	STEVENS LAKE SHERBURN LAKE		3 3		-	++	-	+ +			+	+	-						+ + + +	
UPPER WABASH	KOSCIUSKO CO	5120106020050	INB06P1127_00	TENNANT LAKE		3 3		\vdash	++	+	+	++	+	+ +	+		+ +	+ +		 		 	
UPPER WABASH	KOSCIUSKO CO	5120106020050	INB06P1128_00	LARREW LAKE		3 3																	
UPPER WABASH	KOSCIUSKO CO	5140104090060	INB06P1129_00	STAFFORD LAKE	_	3 3		+	+	-	+	\dashv		+	+	-	+	+		\vdash	+	 	
UPPER WABASH UPPER WABASH	KOSCIUSKO CO KOSCIUSKO CO	5140104090060 5140104100010	INB06P1130_00 INB06P1131_00	READ LAKE CARR LAKE		3 3		+	++	+	++	\dashv		++	++	_	+-	+		\vdash	+	+ + +	
UPPER WABASH	KOSCIUSKO CO	5140104100010	INB06P1131_00	MUSKELLUNGE LAKE	_	3 3		+	+	+	++	++	\dashv	++	+	+	++-	+ +		 	+	+ + +	
UPPER WABASH	KOSCIUSKO CO	5140104130040	INB06P1133_00	FISH LAKE	3	3 3																	
UPPER WABASH	KOSCIUSKO CO	5120106020070	INB06P1134_00	TRIBBITTS LAKE	_	3 3			_		$+$ \top	\bot		$+$ \top	\bot			$\perp \Gamma$			\perp		
UPPER WABASH	KOSCIUSKO CO	5120106020070	INB06P1135_00	SCHULTZ LAKE		3 3		_		_	+			+	+				_	-	_	 	
UPPER WABASH UPPER WABASH	KOSCIUSKO CO KOSCIUSKO CO	5120106030080 5120106040050	INB06P1138_00 INB06P1139 00	MUD LAKE MCCLURES LAKE		3 3		+	++	+	++	\dashv	-	+ +	+	_	+ + -	+ +		 	+	+ + +	
UPPER WABASH	FULTON CO	5120106040030	INB06P1141_00	LOST LAKE	_	3 3		\dashv	++	+	+	+		+ +	+		+ + -	1		 	+	 	
UPPER WABASH	FULTON CO	5140104140080	INB06P1142_00	MUD LAKE	_	3 3																	
UPPER WABASH	FULTON CO	5140104140080	INB06P1143_00	LLAKE	_	3 3			\perp			\bot	\perp	\bot	\bot			$\perp \perp$		\Box		\bot \bot \bot	
UPPER WABASH UPPER WABASH	FULTON CO	5140104150010	INB06P1144_00 INB06P1145 00	TOWN LAKE SIXTEEN LAKE		3 3		+	+	+	+	\dashv		+	+	-	+	+		 	+	+ + + +	
UPPER WABASH	FULTON CO FULTON CO	5140104150070 5120106040120	INB06P1145_00 INB06P1146 00	BARR LAKE		3 3		+	+	+	++	++	+	+	+	+	+ +	+ +	+	+ +	+	+ + +	
UPPER WABASH	FULTON CO	5120106040120	INB06P1147_00	MILLARK MILL POND	_	3 3		\dashv	+ +	+	+	++	+	+ +	+	\dashv	+ +	+ +		 		 	
UPPER WABASH	FULTON CO	5120106050010	INB06P1148_00	KEESEY LAKE	_	3 3																	
UPPER WABASH	FULTON CO	5120106050040	INB06P1149_00	ZINK LAKE	_	3 3			\bot		\bot \bot			$\perp \perp$	$\perp \Box$			$\perp \perp$					
UPPER WABASH	FULTON CO	5120106050040	INB06P1150_00	O BLENNIS LAKE	3			_	++	+	++	\dashv	-+	+	++	_	+	+		\vdash		 	
UPPER WABASH UPPER WABASH	FULTON CO MARSHALL CO	5140104180100 5140104180100	INB06P1151_00 INB06P1152_00	ANDERSON LAKE EDDY LAKE	_	3 3		+	++	- 	+ +	++	-	+ +	++	+	+ +	+ +		 	+	+ + +	
OFFER WARASH	IVIANSHALL CU	2140104100100	IIAD00L1125_00	LUDI LAKE	3	3 3													l				

BASIN	COUNTY	HYDROLOGIC UNIT CODE	ASSESSMENT UNIT ID		/,	out the	\$ \$ \$ \$ \$ \$ \$ \$ \$ \$	A PACE A PACE	Land Control	Sound of Section	g de do		Society Society Society Society	de la	A STEEL OF THE STE	Orter Miles	NE SELECTION OF THE PERSON NEW YORK OF THE PE	ST SEE	LEST LEST		012 P 145	in a sitt of signification of the significant of th	SOR LEW SHE	i despita
UPPER WABASH UPPER WABASH	MARSHALL CO MARSHALL CO	5140104180100 5140104180100	INB06P1153_00 INB06P1154_00	MUD LAKE LOST LAKE	3	3	3		-		+ +			+		+			-	+ +				
UPPER WABASH	MARSHALL CO	5140104180100	INB06P1154_00	HOUGHTON LAKE	3	3	3		-		+		_	+ +		+					+			_
UPPER WABASH	MARSHALL CO	5140104180100	INB06P1156_00	MOORE LAKE	3		3		1		1 1			+										
UPPER WABASH	FULTON CO	5140104180100	INB06P1158_00	LEARS LAKE	3	3	3																	
UPPER WABASH	PULASKI CO	5140104180100	INB06P1159_00	DEVIL LAKE	3	3	3																	
UPPER WABASH	FULTON CO	5140104180100	INB06P1160_00	O BRIEN LAKE	3	3	3		_		+			\perp										
UPPER WABASH	TIDTON CO	51201070101	INB0711_02	TURKEY CREEK	2	4A 4A	3	_	-		+	4A 4A	-	46		+				+ +			+	
UPPER WABASH UPPER WABASH	TIPTON CO CLINTON CO	51201070102 51201070305	INB0712_02 INB0735 T1002	BROAD CREEK MANN DITCH	_	2 2	3		-		+ +	4A	-	4C 4A		+				+ +	+			
UPPER WABASH	CLINTON CO	51201070305	INB0735_T1002	PRAIRIE CREEK - UNNAMED TRIBUTARY	4A		3				+ +			4A							1			
UPPER WABASH	TIPTON CO	51201070103	INB0713_01	TURKEY CREEK	3	4A	3					4A												
UPPER WABASH		5140104050040	INB0713_T1001		3	5A	3					5A												
UPPER WABASH		51201070103	INB0713_T1002		3	5A	3		\bot		+	5A		\perp		+				+	1			
UPPER WABASH		51201070103	INB0713_T1003	TURKEY CREEK - UNNAMED TRIBUTARY	3	5A 4A	3		+	\vdash	++	5A 4A	-	+		+				+ +	+			+
UPPER WABASH UPPER WABASH	HOWARD CO	51201070103 51201070104	INB0713_T1004 INB0714 01	TURKEY CREEK - UNNAMED TRIBUTARY WILDCAT CREEK	2	4A 4A	_		+	 	++	4A 4A	_	+ +	-	+				+ +	+			
UPPER WABASH		51201070104	INB0714_T1005	WILDCAT CREEK - UNNAMED TRIBUTARY	3	5A		-	+		+ +	5A	\dashv	+ +		\dagger			+					
UPPER WABASH		51201070104	INB0714_T1006	POLEY WALK	3	4A						4A												
UPPER WABASH		51201070104	INB0714_T1007	WILDCAT CREEK - UNNAMED TRIBUTARY	3	5A	3					5A												
UPPER WABASH	GRANT CO	5140104010010	INB0715_02	GRASSY FORK	2	4A	3		_		+	4A		\perp										
UPPER WABASH	HOWARD CO	51201070105	INB0715_T1002	PRAIRIE RUN	2	4A	3		_		+	4A 4A	_	+		+			_	+ +	-			
UPPER WABASH UPPER WABASH	HOWARD CO HOWARD CO	51201070106 51201070106	INB0716_04 INB0716 T1001	MUD CREEK IRWIN CREEK	2	4A 4A	3		-		+ +	4A 4A	-	+		+				+ +	+			
UPPER WABASH	HOWARD CO	51201070106	INB0716_T1001	WILDCAT CREEK - UNNAMED TRIBUTARY	3		3				1 1	5A		1 1		+					+			
UPPER WABASH	HOWARD CO	51201070106	INB0716_T1003	WILDCAT CREEK - UNNAMED TRIBUTARY	2	5A	3				1 1	5A												
UPPER WABASH	HOWARD CO	51201070106	INB0716_T1004	WILDCAT CREEK - UNNAMED TRIBUTARY	2	5A	3					5A												
UPPER WABASH	HOWARD CO	51201070107	INB0717_01	WILDCAT CREEK	2		SB .				\perp	4A		\perp				5B						
UPPER WABASH		51201070107	INB0717_T1009	WILDCAT CREEK - UNNAMED TRIBUTARY	3	5A	3		_		+	5A				+					-			
UPPER WABASH UPPER WABASH		51201070107 51201070107	INB0717_T1010 INB0717_T1011	WILDCAT CREEK - UNNAMED TRIBUTARY WILDCAT CREEK - UNNAMED TRIBUTARY	3	3 5A	3	_	-		+	5A	-	+		+				+ +				
UPPER WABASH		51201070107	INB0717_11011 INB0717_T1012	LOOP DRAIN	3	3 3	3		_		+	JA	_	+ +		+					+			_
UPPER WABASH		51201070107	INB0717 T1013	GREEN RUN	3	3	3				1 1													
UPPER WABASH		51201070107	INB0717_T1014	WILDCAT CREEK - UNNAMED TRIBUTARY	3	3	3																	
UPPER WABASH		51201070107	INB0717_T1015	WILDCAT CREEK - UNNAMED TRIBUTARY	3	3	3									\perp								
UPPER WABASH	HOWARD CO	51201070107	INB0717_T1016	WILDCAT CREEK - UNNAMED TRIBUTARY	3	3	3		44		+					+					-			
UPPER WABASH UPPER WABASH	HOWARD CO	51201070108 51201070108	INB0718_01 INB0718_02	KOKOMO CREEK KOKOMO CREEK	2 4A	4A 4A	2		4A 4A		+ +	4A 4A	-	+ +		+			-	+ + -				
UPPER WABASH	HOWARD CO	51201070108	INB0718_02	KOKOMO CREEK - UNNAMED TRIBUTARY	2	4A	3		***		+ +	4A									1			
UPPER WABASH		51201070108	INB0718_T1006	KOKOMO CREEK - UNNAMED TRIBUTARY	3	5A	3				1 1	5A												
UPPER WABASH	HOWARD CO	51201070108	INB0718_T1007	KOKOMO CREEK -UNNAMED TRIBUTARY	2	4A						4A												
UPPER WABASH	HOWARD CO	51201070108	INB0718_T1008	MARTIN-YOUNGMAN DITCH		4A					\perp	4A				\perp								
UPPER WABASH UPPER WABASH	HOWARD CO	51201070109	INB0719_01	WILDCAT CREEK WILDCAT CREEK - UNNAMED TRIBUTARY	_	4A !		_	_		+	4A 4A	_	+		+		5B	-	 	-			
UPPER WABASH	HOWARD CO	51201070109 51201070109	INB0719_T1001 INB0719 T1002	WILDCAT CREEK - UNNAMED TRIBUTARY		4A 4A			+		++	4A 4A	_	+	-	+			_	+ +	+			
UPPER WABASH	HOWARD CO	51201070109	INB0719_T1003	WILDCAT CREEK - UNNAMED TRIBUTARY	_	4A		-	+		+ +	4A	\dashv	+ +		\dagger			+					
UPPER WABASH	CLINTON CO	51201070201	INB0721_01	WILDCAT CREEK, MIDDLE FORK	_	4A						4A												
UPPER WABASH	CLINTON CO	51201070201	INB0721_T1012	SHAMBAUGH RUN	_	4A				\Box	\perp	4A		$\perp \perp \downarrow$		$oxed{oxed}$				$\perp \perp \perp$				
UPPER WABASH	CLINITONICO	51201070201	INB0721_T1013	HADNESS DITCH	_	4A			+	\vdash	+	4A		+		+			_	+	+			
UPPER WABASH UPPER WABASH	CLINTON CO CARROLL CO	51201070201 51201070202	INB0721_T1014 INB0722 01	HARNESS DITCH WILDCAT CREEK, MIDDLE FORK	_	4A 4A		-+	+	 	+	4A 4A	-+	+	_	+			-	+ +	+	 		+
UPPER WABASH	CLINTON CO	51201070202	INB0722_01 INB0722_01A	UNNAMED STREAM (CLINTON-CARROLL COUNTY LINE)	_	4A		+	+	 	+	4A 4A	\dashv	+	_	+			+	+ +	+		+ + -	
UPPER WABASH	CARROLL CO	51201070202	INB0722_T1010	WILDCAT CREEK, MIDDLE FORK-UNNAMED TRIBUTARY	_	4A						4A												
UPPER WABASH	CLINTON CO	51201070202	INB0722_T1011	WILDCAT CREEK, MIDDLE FORK-UNNAMED TRIBUTARY	_	4A						4A												
UPPER WABASH	CLINTON CO	51201070202	INB0722_T1012	WILDCAT CREEK, MIDDLE FORK-UNNAMED TRIBUTARY		4A			\bot		+	4A		\perp		+				+	1			
UPPER WABASH UPPER WABASH	CARROLL CO CLINTON CO	51201070202 51201070202	INB0722_T1013 INB0722_T1014	MIDDLE FORK BRANCH-SCOFIELD DITCH ROBINSON BRANCH	_	4A 4A			+	\vdash	++	5A 4A 4A		+	_	+				+-	+			
UPPER WABASH	CLINTON CO	51201070202	INB0722_11014 INB0723 01	CAMPBELLS RUN	_	4A 4A		-	-	 	+ +	4A 4A	_	+ +	-	+				+ +				
UPPER WABASH	CLINTON CO	51201070203	INB0723_01	CAMPBELLS RUN	2			-			+ +	4A	\dashv	+		+					1			
UPPER WABASH	CLINTON CO	51201070203	INB0723_T1012	CRIPE RUN	_							4A												
UPPER WABASH	CARROLL CO	51201070204	INB0724_01	WILDCAT CREEK, MIDDLE FORK	_	4A					$\perp \Box$	4A												
UPPER WABASH		51201070204	INB0724_02A	WILDCAT CREEK, MIDDLE FORK - UNNAMED TRIBUTARY	_	5A				\vdash	+	5A		+		+				+	1			
UPPER WABASH UPPER WABASH	CLINTON CO	51201070204 51201070204	INB0724_02B INB0724_T1001	WILDCAT CREEK, MIDDLE FORK - UNNAMED TRIBUTARY WILDCAT CREEK, MIDDLE FORK - UNNAMED TRIBUTARY	_	5A 5A			-	 	+	5A 5A	_	+	_	+				+ +	+			
UPPER WABASH	CLINTON CO	51201070204	INB0724_T1001 INB0724 T1002	WILDCAT CREEK, MIDDLE FORK - UNNAMED TRIBUTARY WILDCAT CREEK, MIDDLE FORK - UNNAMED TRIBUTARY	_	4A			+		+	4A	_	+		+			_	+	+			
UPPER WABASH	1	51201070204		WILDCAT CREEK, MIDDLE FORK - UNNAMED TRIBUTARY	_	4A		-+	-	 	+	4A	-	1 1		\Box				1 1	+			_

BASIN	COUNTY	HYDROLOGIC UNIT CODE	ASSESSMENT UNIT ID	ASSESSMENT UNIT NAME	/	SUFFICE SECTION	\$\$ \ \$\ \$\ \$\ \$\ \$\ \$\ \$\ \$\ \$\ \$\ \$\ \$\	APTION NESS	Surgery Spirit 1989	See of		Ret Jak		Orei mich		##		CODES PAPE	And Spirit Spirit	St. July Land St.
UPPER WABASH	TIPPECANOE CO	51201070205	INB0725_01	WILDCAT CREEK, MIDDLE FORK	2	4A	2				4A	+								
UPPER WABASH UPPER WABASH	TIPPECANOE CO	51201070205	INB0725_02	WILDCAT CREEK, MIDDLE FORK	3	4A 5A	5B	-	+	+ +	4A 5A	+		+ +	5B	+	+	-		
UPPER WABASH	TIPPECANOE CO	51201070205 51201070205	INB0725_02A INB0725_T1012	WILDCAT CREEK, MIDDLE FORK - UNNAMED TRIBUTARY WILDCAT CREEK-UNNAMED TRIBUTARY	3	4A	3	_	 	+ +	4A	+		+ +		+ +	+++	-		
UPPER WABASH	TIPPECANOE CO	51201070205	_	DUNK CREEK	3	4A	3			1 1	4A					1 1				
UPPER WABASH	TIPPECANOE CO	51201070205	INB0725_T1014	HOG RUN	3	4A	3				4A									
UPPER WABASH	CLINTON CO	51201070205	INB0725_T1015	HOFFMAN DITCH	3	5A	3				5A	\perp				\perp				
UPPER WABASH	CLINTON CO	51201070306	INB0736_T1005	BOYLES DITCH	4A		3	_		+ +	4A		4A	+		+	+	-		
UPPER WABASH UPPER WABASH	TIPPECANOE CO CLINTON CO	51201070311 51201070301	INB073B_T1001 INB0731 T1002	WILDCAT CREEK, SOUTH FORK - UNNAMED TRIBUTARY SWAMP CREEK-UNNAMED TRIBUTARY	4A 2	2	3	+	+++	+		+	4A	+ +		+	+			
UPPER WABASH	CLINTON CO	51201070201	INB0731_T1042	WILDCAT CREEK, MIDDLE FORK-UNNAMED TRIBUTARY	3	5A	3	_	 	1 1	5A	1 1				+ +		_		
UPPER WABASH	CLINTON CO	51201070201	INB0731_T1043	WHITEMAN DITCH	3	5A	3				5A									
UPPER WABASH	CLINTON CO	5120209060030	INB0732_01	SWAMP CREEK	5A		3			į	5A	\perp	4A	5A		\perp				
UPPER WABASH		51201070302	INB0732_T1001	SHANTY CREEK	2	2	3	_	+			+		 		+				
LOWER WABASH UPPER WABASH	TIPPECANOE CO CLINTON CO	51201080203 51201070303	INB0823_01 INB0733 03	WABASH RIVER KILMORE CREEK	4A 2	4A 2	5B	-		+	4A	+-+	4A	4A	5B	+		+		
LOWER WABASH	BOONE CO	51201070303		WELLS DITCH	4A		3	\dashv	 	+ +	4A	+ +	4A	+ +		+				
GREAT LAKES	PORTER CO	40400010301	INC0131_01	SALT CREEK	4A		3				4A		4A			上十		1		
GREAT LAKES	PORTER CO	40400010301	INC0131_02	SALT CREEK	4A		-				4A		4A							
GREAT LAKES	PORTER CO	40400010301	INC0131_T1001	SALT CREEK - UNNAMED TRIBUTARY	_	3							4A	1		+				
UPPER WABASH UPPER WABASH	CLINTON CO	51201070305	INB0735_01 INB0735_01A	PRAIRIE CREEK PRAIRIE CREEK - UNNAMED TRIBUTARY	5A		3	_	+	+ +		+	5A	5A		+	+++			
UPPER WABASH	CLINTON CO	51201070305 51201070305	INB0735_01A INB0735_T1001	PRAIRIE CREEK - UNINAMED TRIBUTARY (HEADWATER)	2		3	+	+++	+ +		+	++-	+ +		+ +				
GREAT LAKES	PORTER CO	40400010301		SALT CREEK - UNNAMED TRIBUTARY	4A		3					1 1	4A							
GREAT LAKES	PORTER CO	40400010302	INC0132_01	SALT CREEK	_	4A	3				4A		4A							
UPPER WABASH	CLINTON CO	51201070306	INB0736_03	KILMORE CREEK	2	2	3					+				+				
UPPER WABASH	CLINTON CO PORTER CO	51201070306 40400010302	INB0736_04 INC0132 02	KILMORE CREEK SALT CREEK	2	4A 2	2			1 1	4A	+	4A	+ +		+	+			
GREAT LAKES UPPER WABASH	CLINTON CO	51201070307	INB0737 02	SPRING CREEK	2 2		3	+		+ +		+ +	4A			+ +	++	+		
UPPER WABASH	CLINTON CO	51201070307	INB0737_T1003	HEAVILON DITCH	4A		3			1	4A 4A					1 1				
UPPER WABASH		51201070307	INB0737_T1004	LICK RUN	_	2	3				4A		5A							
UPPER WABASH	CLINTON CO	51201070308	INB0738_01	WILDCAT CREEK, SOUTH FORK	4A		5B	_		-	4A 5A				5B	+				
UPPER WABASH UPPER WABASH	CLINTON CO CLINTON CO	51201070308 51201070308	INB0738_02 INB0738_03	WILDCAT CREEK, SOUTH FORK WILDCAT CREEK, SOUTH FORK - UNNAMED TRIBUTARY	4A 4A		5B 5B			-	4A 4A 4A	+	++-	+ +	5B	+	++			
UPPER WABASH	CLINTON CO	51201070308	INB0738_03	JENKINS DITCH	4A		3				4A 4A	1 1			36	+ +				
UPPER WABASH	CLINTON CO	51201070308	INB0738_T1002	WILDCAT CREEK, SOUTH FORK-UNNAMED TRIBUTARY	4A	3	3			4	4A		4A							
UPPER WABASH	CLINTON CO	51201070308	INB0738_T1003	BLINN DITCH	_	3	3				4A									
UPPER WABASH	CLINTON CO	51201070309	INB0739_01	LAURAMIE CREEK	4A		3				4A 4A		4A			+				
UPPER WABASH UPPER WABASH	CLINTON CO TIPPECANOE CO	51201070309 51201070311	INB0739_T1001 INB0739_T1002	MCCLELLEN FICKLE DITCH HENTZ DITCH	4A 4A		3	_	+		4A 4A	+	4A	+ +		+	+++			
UPPER WABASH	TIPPECANOE CO	51201070311		ANDERSON DITCH	_	4A	-			-	4A 4A	1 1				+ +				
UPPER WABASH	CLINTON CO	51201070311	_	WILDCAT CREEK, SOUTH FORK	_	3					4A									
UPPER WABASH		51201070310		WILDCAT CREEK, SOUTH FORK - UNNAMED TRIBUTARY		3					4A									
UPPER WABASH		51201070311		WILDCAT CREEK, SOUTH FORK - UNNAMED TRIBUTARY	_	3			+		4A A	+	-	+		++	-+-			
UPPER WABASH UPPER WABASH		51201070310 51201070310	INB073A_T1003 INB073A_T1004	WILDCAT CREEK, SOUTH FORK - UNNAMED TRIBUTARY WILDCAT CREEK, SOUTH FORK - UNNAMED TRIBUTARY	_	3		+	+++	+ + +	4A	+		+ +		+	+	-		
UPPER WABASH		51201070310	INB073A_T1004	WILDCAT CREEK, SOUTH FORK - UNNAMED TRIBUTARY	_	3		-	 	+ +	+	+ +	- 	+ +		++			 	
UPPER WABASH		51201070310	INB073A_T1006	WILDCAT CREEK, SOUTH FORK - UNNAMED TRIBUTARY	3	3	3													
UPPER WABASH	TIPPECANOE CO	51201070311	INB073B_01	WILDCAT CREEK, SOUTH FORK	_	4A				$+ \top$	4A	\prod		$\perp \Box$	5B					
UPPER WABASH	TIPPECANOE CO PORTER CO	51201070311 40400010302	INB073B_02	WILDCAT CREEK, SOUTH FORK SALT CREEK		4A		+	+++	+	4A 4A	+	4A	+	5B	++		-	+	
GREAT LAKES UPPER WABASH	HOWARD CO	51201070403		LITTLE WILDCAT CREEK, EAST FORK	_	4A 4A		+	 	+	4A 4A	+	4A	+	5B	++		+	 	
UPPER WABASH	HOWARD CO	51201070403	_	LITTLE WILDCAT CREEK, WEST FORK	_	4A		_	 	+ +	4A	+ +		+	5B				 	
UPPER WABASH	TIPTON CO	51201070401	INB0741_T1006	KELLY DITCH	5A	4A	5B			į,	5A 4A				5B					
UPPER WABASH	HOWARD CO	51201070402	INB0742_04	MIDDLE FORK WILDCAT CREEK	_	4A				$\perp T$	4A	\bot		5A		$\perp \Box$				
UPPER WABASH		51201070402 51201070402	INB0742_T1004	CLAW CREEK REED DITCH	_	5A 3		+	+++	+	5A	+		+		++		-	+	
UPPER WABASH UPPER WABASH	HOWARD CO	51201070402	INB0742_T1005 INB0742_T1006	VOGUS DITCH	_	4A		+	 	+	4A	+ +	- - -	+	- - 	++	+		 	
UPPER WABASH	HOWARD CO	51201070402	INB0742_11000	WILDCAT CREEK	_	4A		-	 	+ +	4A 4A	+ +	- 	+ +	5B	++			 	
UPPER WABASH	HOWARD CO	51201070406	INB0743_T1005	PETES RUN	_	5A					5A			╧						
UPPER WABASH		51201070403	INB0743_T1006	SHAMBAUGH RUN	_	5A				$\perp T$	5A	\bot		$\bot \Box$		$\perp \Box$				
UPPER WABASH		51201070310		KITTY RUN	_	5A		_	+	+	5A	+	-	+		++	+		+	
UPPER WABASH UPPER WABASH	HOWARD CO	51201070403 51201070403	INB0743_T1008 INB0743_T1009	EDWARDS DITCH SPRING RUN	_	5A 5A		_	 	++	5A 5A	+		+		++	+	+	 	
UPPER WABASH	HOWARD CO	51201070403		HALIHAN DITCH	_	4A		-	 	+ +	4A	+ +		+ +		++			 	
UPPER WABASH	HOWARD CO	51201070404	INB0744_01	HONEY CREEK	_	4A					4A									

BASIN	COUNTY	HYDROLOGIC UNIT CODE	ASSESSMENT UNIT ID	ASSESSMENT UNIT NAME	/	der sede	\$4 \ 35 36 36 36 36 36 36 36	MA TON THE MARKET WILLS	A STATE OF THE STA			STEEN STEEN	and area	ACE TO	ALINE STATE				LIGHT OF THE	The second of th	St. r.
UPPER WABASH	HOWARD CO	51201070404	INB0744_02	HONEY CREEK, WEST	2	4A :	3				4A						\perp	\perp			
UPPER WABASH UPPER WABASH	HOWARD CO	51201070404	INB0744_T1001 INB0744_T1002	HONEY CREEK - UNNAMED TRIBUTARY	3	4A :	3	_	+		4A 5A			+ +			+ +	+	-		
UPPER WABASH	HOWARD CO	51201070404 51201070405	INB0744_11002	Walnut Fork WILDCAT CREEK	_	4A :	2				4A	_	5A	+ +		+ +		++	-		
UPPER WABASH	HOWARD CO	51201070405	INB0745_T1008	WILDCAT CREEK - UNNAMED TRIBUTARY	5A		3				5A		5A			1					
UPPER WABASH		51201070405	INB0745_T1009	WILDCAT CREEK - UNNAMED TRIBUTARY	3	5A :	3				5A										
UPPER WABASH		51201070405	INB0745_T1010	DEARINGER DITCH - KIDDLE DITCH	3	5A :	3				5A										
UPPER WABASH	HOWARD CO	51201070405	INB0745_T1011	WILDCAT CREEK-UNNAMED TRIBUTARY	2	5A :	3				5A			+ +					_		
UPPER WABASH	HOWARD CO	51201070405	INB0745_T1012	WILDCAT CREEK-UNNAMED TRIBUTARY WILDCAT CREEK-UNNAMED TRIBUTARIES	2	4A :	3	_			4A 4A					_	+ +	+			
UPPER WABASH UPPER WABASH	HOWARD CO HOWARD CO	51201070405 51201070405	INB0745_T1013 INB0745_T1014	WILDCAT CREEK-UNNAMED TRIBUTARY WILDCAT CREEK-UNNAMED TRIBUTARY	3	4A :	3				4A 4A	_		+ +		+ +		++	-		
UPPER WABASH	CARROLL CO	51201070406	INB0746 03	WILDCAT CREEK	2	4A 5	В				4A					5B	1			 	
UPPER WABASH		51201070406	INB0746_03A	WILDCAT CREEK - UNNAMED TRIBUTARY	3	5A :	3				5A										
UPPER WABASH		51201070406	INB0746_03B	WILDCAT CREEK - UNNAMED TRIBUTARY	3	5A :	3				5A										
UPPER WABASH		51201070406	INB0746_03C	WILDCAT CREEK - UNNAMED TRIBUTARY	3	5A :	3				5A			\perp			\perp	\perp			
UPPER WABASH	CARROLL CO	51201070406	INB0746_03D	WILDCAT CREEK - UNNAMED TRIBUTARY	3	5A :	_	_			5A 4A		_	+ +			+ +	+	-		
UPPER WABASH UPPER WABASH	CARROLL CO CARROLL CO	51201070406 51201070406	INB0746_T1005 INB0746_T1006	PETES RUN WILDCAT CREEK-UNNAMED TRIBUTARY	3	4A :		+	+++	+	5A	_	++			+ +	+ +	++-		 	
UPPER WABASH	CARROLL CO	51201070406	INB0746_T1007	WILDCAT CREEK ONNAMED TRIBUTARY	3	5A .					5A			1 1							
UPPER WABASH	CARROLL CO	51201070406	INB0746_T1008	WILDCAT CREEK - UNNAMED TRIBUTARY (BURLINGTON)	3	5A :	3				5A										
UPPER WABASH		51201070407	INB0747_01	WILDCAT CREEK	2	4A :	2				4A										
UPPER WABASH		51201070407	INB0747_T1004	HURRICANE CREEK	3	4A :	3				4A										
UPPER WABASH	CARROLL CO	51201070407	INB0747_T1005	WILDCAT CREEK - UNNAMED TRIBUTARY	3	5A :				_	5A			+	_	+ + -	+	+	-		
UPPER WABASH UPPER WABASH	CARROLL CO	51201070408 51201070408	INB0748_01 INB0748_01A	WILDCAT CREEK WILDCAT CREEK - UNNAMED TRIBUTARY	3	4A 5				-	4A 5A	_	+ +	+ +	-	5B	•	+			
UPPER WABASH	CARROLL CO	51201070408	INB0748_01A	WILDCAT CREEK ONNAMED TRIBUTARY	3	5A :	3				5A			1 1							
UPPER WABASH	CARROLL CO	51201070408	INB0748_T1002	WILDCAT CREEK-UNNAMED TRIBUTARY	3	4A :	3				4A										
UPPER WABASH	CARROLL CO	51201070408	INB0748_T1003	WILDCAT CREEK-UNNAMED TRIBUTARY	3	4A :	3				4A										
UPPER WABASH	CARROLL CO	51201070408	INB0748_T1004	WILDCAT CREEK-UNNAMED TRIBUTARY	3	5A :	3				5A						\perp	\perp			
UPPER WABASH	CARROLL CO	51201070409	INB0749_01	WILDCAT CREEK	2	4A 2	2		+		4A							+			
UPPER WABASH UPPER WABASH	TIPPECANOE CO TIPPECANOE CO	5120201150120 5120201150150	INB0749_02 INB0749_03	WILDCAT CREEK - OSRW WILDCAT CREEK	2	4A 5) B			-	4A 4A	_	+ +	+ +	-	5B	•	+			
UPPER WABASH	THI ECANOL CO	51201070409	INB0749_03	WILDCAT CREEK - UNNAMED TRIBUTARY	3	5A :	3	_			5A					1 1			_	 	
UPPER WABASH		51201070409	INB0749_T1004	WILDCAT CREEK - UNNAMED TRIBUTARY	3	5A :	3				5A										
UPPER WABASH		51201080202	INB0749_T1005	WILDCAT CREEK - UNNAMED TRIBUTARY	3	5A :	3				5A										
UPPER WABASH		51201080304	INB0749_T1006	DRY RUN	3	4A :	3				4A									 	
UPPER WABASH UPPER WABASH	HOWARD CO HOWARD CO	5120201170010 5120201170020	INB07P1003_00 INB07P1004_00	KOKOMO RESERVOIR 2 KOKOMO RESERVOIR 1	3		2 5A 3 3	5A		_	5A	_	+				+++		+	5A	
UPPER WABASH	HOWARD CO	5120201170020	INB07F1004_00	LITTLE LAKE	3	3 3	3 3														
UPPER WABASH	CARROLL CO	5120201170030	INB07P1052_00	KNOP LAKE	_	3	3														
LOWER WABASH	TIPPECANOE CO	51201080101	INB0811_01	LOFLAND DITCH	_	3															
LOWER WABASH	TIPPECANOE CO	51201080101	INB0811_T1001	STODDARD DITCH		3 :															
LOWER WABASH	MONTGOMERY CO MONTGOMERY CO	51201080101	INB0811_T1002	LOFLAND DITCH		3 3		_					_	+ +			+ +	+	-		
LOWER WABASH	TIPPECANOE CO	51201080101 51201080101	INB0811_T1003 INB0811_T1004	WEA CREEK	_	3 3		-+	+++	_		_	++	+++	-	++-	+	++	+	 	
LOWER WABASH	TIPPECANOE CO	51201080101	INB0811_T1005	WEA CREEK		3		\neg	+ + +				++	+ +		+ +	+ +	+ +		 	
LOWER WABASH	TIPPECANOE CO	51201080101	INB0811_T1006	WEA CREEK	_	3															
LOWER WABASH	TIPPECANOE CO	51201080102	INB0812_01	WEA CREEK, EAST BRANCH	_	3 :			+				++	\perp		\bot	+	\bot			
LOWER WABASH	TIPPECANOE CO TIPPECANOE CO	51201080102 51201080102		WEA CREEK, EAST BRANCH PLATT DITCH	_	3 3		+	+++	-		_	++			+	+			 	
LOWER WABASH	TIPPECANOE CO	51201080102	INB0812_T1002	BLICKENSTAFF DITCH	_	3 3						_		+ +		+ +		++	-		
LOWER WABASH	TIPPECANOE CO	51201080103	INB0813_03	WEA CREEK		3 :		\dashv	+ + +	+	 	_	+ +			+ +	+ +	++		 	
LOWER WABASH		5120201160040	INB0813_T1001		2	3 :	3														
LOWER WABASH		5120201150170	INB0813_T1003			3															
LOWER WABASH	TIBBER 11:	5120201160010	INB0813_T1004	WEA COPER HANDAMED TRIBUTAS:	_	3 :		\perp	+++				+			+	+	\perp			
LOWER WABASH	TIPPECANOE CO TIPPECANOE CO	51201080103 51201080103	INB0813_T1005 INB0813_T1006	WEA CREEK - UNNAMED TRIBUTARY WEA CREEK		3 3		+	+++	-		_	++	+	-	+	+	++			
LOWER WABASH	TIPPECANOE CO	51201080103	INB0813_11006 INB0813_11006A	WEA CREEK	_	3 3		+	+++	+	 	_	+			+ +	+ +	++-		 	
LOWER WABASH	TIPPECANOE CO	51201080103	INB0813_T1000A	WEA CREEK	_	3 :		\dashv	+ + +	+	 	_	+ +			+ +	+ +	++		 	
LOWER WABASH	TIPPECANOE CO	51201080104	INB0814_01	ELLIOT DITCH		3 5							5A			5B		5A			
LOWER WABASH		5120201150170	INB0814_T1001		_	3															
LOWER WABASH		5120201160060	INB0814_T1002		_	3 :		\perp	+++				1			+	+	\perp			
LOWER WABASH	TIPPECANOE CO	5120201150100 51201080104	INB0814_T1003 INB0814_T1004	ELLIOT DITCH - UNNAMED TRIBUTARY	_	5A :		+	+++	-	5A	_	5A			+	+			 	
LOWER WABASH	TIPPECANOE CO	51201080104	-	ELLIOT DITCH - UNNAMED TRIBUTARY ELLIOT DITCH - UNNAMED TRIBUTARY	_	3 3		+	+++	_	 	_	++	++	-	+	++	++		 	
LOWER WABASH	TIPPECANOE CO	51201080105		WEA CREEK, LITTLE	_	3 :			- - 				+	+ +		+	+		_	 	

	COUNTY	HYDROLOGIC UNIT CODE	ASSESSMENT UNIT ID	ASSESSMENT UNIT NAME	/*	our te	A ST	SELECTION OF THE PARTY OF THE P	a ga	A SOUND CHOS			A LEICH	ANGE SECTION OF THE S	ADTICOMA ADTICOSOF		ST JULY RELIGIONS		Nation Co.	Z AK	* \$\frac{1}{2} \frac{1}{2} \	A LEAST SECTION OF THE SECTION OF TH
LOWER WABASH	TIPPECANOE CO	5120201150120	_	WEA CREEK, LITTLE	3	3	3			\perp				\perp		\perp	\perp					
LOWER WABASH	TIPPECANOE CO	51201080105		WEA CREEK, LITTLE WEA CREEK. LITTLE	3	3	3			++				+ + -		+++	++					
LOWER WABASH LOWER WABASH	TIPPECANOE CO TIPPECANOE CO	51201080105 51201080105	_	WEA CREEK, LITTLE WEA CREEK, LITTLE	_		3							+ +		+ +	+ +	-		-		
LOWER WABASH	TIPPECANOE CO	51201080106		WEA CREEK	2	_	5B							1 1			5B					
LOWER WABASH	TIPPECANOE CO	51201080106	INB0816_01A	WEA CREEK	3	3	3															
LOWER WABASH	TIPPECANOE CO	51201080106	INB0816_02	WEA CREEK	3		5B					5A					5B					
LOWER WABASH	TIPPECANOE CO	51201080106	INB0816_06A	WEA CREEK - UNNAMED TRIBUTARY	3	+ -	5B					5A					5B					
LOWER WABASH LOWER WABASH	TIPPECANOE CO TIPPECANOE CO	51201080106 51201080106	_	RESSER DITCH RESSER DITCH	3	3	3		\vdash					+ +		+ +	+ +	_				
LOWER WABASH	MONTGOMERY CO	51201080100	INB0810_11002	LOFLAND DITCH-PHILLIP DEWEY/STODDARD DITCHES	3	3	3							+ + -		+ +				-+		
LOWER WABASH	TIPPECANOE CO	51201080201	_	BURNETT CREEK, NORTH FORK	3	3	3															
LOWER WABASH	TIPPECANOE CO	51201080201	INB0821_02	BURNETT CREEK, NORTH FORK	3	3	3															
LOWER WABASH	TIPPECANOE CO	51201080201	_	BURNETT CREEK, NORTH FORK	3	3	3															
LOWER WABASH	TIPPECANOE CO	5120201150150	_	BURNETT CREEK, NORTH FORK - UNNAMED TRIBUTARY	3	3	3		\vdash	+		\vdash	_	+	\vdash	+	++	+	\vdash		-	
LOWER WABASH LOWER WABASH	TIPPECANOE CO TIPPECANOE CO	5120201150120 51201080101	_	BURNETT CREEK, NORTH FORK ROMNEY FRALEY DITCH	3		3		\vdash	++	\dashv	++	-+	++	\vdash	++	++	+	+	\dashv	- 	
LOWER WABASH	TIPPECANOE CO	51201080101	_	BURNETTE CREEK	_		3		\vdash					+ + -		+ +	+ +	+		+		
LOWER WABASH	TIPPECANOE CO	51201080202	_	BURNETTE CREEK (DOWNSTREAM OF BATTLE GROUND, IN)		5A	-					5A		5A				1				
LOWER WABASH	TIPPECANOE CO	51201080202	INB0822_T1001	BURNETT CREEK		3	3															
LOWER WABASH	TIPPECANOE CO	51201080202	_	BURNETT CREEK	_		3											_				
LOWER WABASH LOWER WABASH	TIPPECANOE CO TIPPECANOE CO	5120201150160 51201080202		BURNETT CREEK - UNNAMED TRIBUTARY BURNETTE CREEK - UNNAMED TRIBUTARY	2		3						_	+		+++	++-	-		-+		
LOWER WABASH	TIPPECANOE CO	51201080202	_	BURNETTE CREEK - UNNAMED TRIBUTARY			3							+ + -		+ +	++-					
GREAT LAKES	PORTER CO	40400010302	_	BEAUTY CREEK		2	3							4A								
LOWER WABASH	TIPPECANOE CO	51201080203	INB0823_01A	WABASH RIVER - UNNAMED TRIBUTARY	3	3	3															
LOWER WABASH	TIPPECANOE CO	51201080203		WABASH RIVER - UNNAMED TRIBUTARY	3	3	3			\perp				\perp		\perp	\perp					
LOWER WABASH LOWER WABASH	TIPPECANOE CO BENTON CO	51201080203 51201080301	_	WABASH RIVER - UNNAMED TRIBUTARY MUD PINE CREEK		3	3		\vdash					+ +		+ +	+ +	_				
LOWER WABASH	BENTON CO	51201080301	_	HUMBERT DITCH	3	3	3															
LOWER WABASH	BENTON CO	51201080301		MUD PINE CREEK - UNNAMED TRIBUTARY	3	3	3															
LOWER WABASH	BENTON CO	51201080301	INB0831_T1003	MUD PINE CREEK - UNNAMED TRIBUTARY	3	3	3															
LOWER WABASH	BENTON CO	51201080302	_	MUD PINE CREEK	3	3	3															
LOWER WABASH LOWER WABASH	BENTON CO BENTON CO	51201080302 51201080302	INB0832_02 INB0832_T1001	MUD PINE CREEK WATTLES DITCH	3	3	3		\vdash	+				+ + -			+			-		
LOWER WABASH	BENTON CO	51201080302	_	MUD PINE CREEK - UNNAMED TRIBUTARY	3	3	3													-		
LOWER WABASH	BENTON CO	5120201150130	_	MUD PINE CREEK - UNNAMED TRIBUTARY	3	3	3															
LOWER WABASH	BENTON CO	51201080302	_	SEAMONS DITCH	3		3															
LOWER WABASH LOWER WABASH	BENTON CO BENTON CO	51201080302 51201080303	_	MUD PINE CREEK - UNNAMED TRIBUTARY MUD PINE CREEK	3	3	3	_		++				+			+			-		
LOWER WABASH	BENTON CO	51201080303		GILLEN DITCH		3	-							+ + -		+ +				-+		
LOWER WABASH	WARREN CO	51201080304		MUD PINE CREEK		3											5B					
LOWER WABASH	WARREN CO	51201080304	INB0834_03	MUD PINE CREEK	2	3	5B										5B					
LOWER WABASH	WARREN CO	51201080304		MUD PINE CREEK	_	3			$\vdash \vdash$					+		+	5B	4				
LOWER WABASH LOWER WABASH		5120201090070 5120201160020	INB0834_T1001 INB0834_T1003			3			\vdash		-			+	\vdash	+	++	+	 	-		
LOWER WABASH		5120201160020	INB0834_11005		_	3				++	\dashv		-	+ + -		++	+	+		+		
LOWER WABASH	WARREN CO	51201080304		MUD PINE CREEK - UNNAMED TRIBUTARY		3											5B					
LOWER WABASH	WARREN CO	51201080304		MUD PINE CREEK - UNNAMED TRIBUTARY	_	3			П								5B					
LOWER WABASH	WARREN CO	51201080304		MUD PINE CREEK - UNNAMED TRIBUTARY	_	3			$\vdash \vdash$	+	-	\vdash		+	\vdash	++	5B	+	\vdash			
LOWER WABASH LOWER WABASH	WARREN CO WARREN CO	51201080304 51201080304		MUD PINE CREEK - UNNAMED TRIBUTARY MUD PINE CREEK - UNNAMED TRIBUTARY		3			\vdash	+	\dashv	++	_	++	\vdash	++	5B	+	 	-+	- 	
LOWER WABASH	WARREN CO	51201080304		MUD PINE CREEK - UNNAMED TRIBUTARY	_	3				++	\dashv		-	+ + -		++	5B	+		+		
LOWER WABASH	WARREN CO	51201080304	_	MUD PINE CREEK - UNNAMED TRIBUTARY	_	3											5B	1				
LOWER WABASH	WARREN CO	51201080304		SPRING BRANCH		3											5B					
LOWER WABASH		5120201170040	INB0835_01		_	3			\vdash	++	-	\vdash		+	\vdash	+	++	_	\vdash			
LOWER WABASH LOWER WABASH		5120201140040 5120201090040	INB0835_T1001 INB0835_T1003		_	3				++	\dashv	++		++	\vdash	+	++	-	+		- 	
LOWER WABASH	FOUNTAIN CO	5120201090040		OPOSSUM HOLLOW BASIN	_	3			 	- - 	\dashv	 		+ + -	 	+ +	+ +	+	 			
LOWER WABASH	WHITE CO	51201080401	_	BIG PINE CREEK (HEADWATER)		3						5A		5A	5/		+ +				- - - 	
LOWER WABASH	WHITE CO	51201080401		BIG PINE CREEK - UNNAMED TRIBUTARY	_	3						5A										
LOWER WABASH	WHITE CO	51201080401		VANATTA - O'CONNER DITCH	_	2			\sqcup			5A		5A		+	\perp	4				
LOWER WABASH LOWER WABASH	WHITE CO BENTON CO	51201080401 51201080402		ROUDEBUSH DITCH BIG PINE CREEK		3			\vdash		\dashv	5A	-	5A	\vdash	+	+	+	+			
LOWER WABASH	BENTON CO	51201080402		MILLER DITCH	_	3			\vdash	++	-	 	_	5A 5A	 	++	+	+	 	+	+++	
LOWER WABASH	BENTON CO	51201080402		PINE CREEK DITCH	_	3										1	1	1			- - - 	

BAS		INTY HYDROLOGIC UNIT C			€ C		y st	E MENT	git gund		\$ 150 \$ 25 50 50 50 50 50 50 50		Sente Parity	de los	ANT STATE OF	durice/		SEZ ORF	A LEGICIA CO. S. C. L.	A Life of the late
LOWER WABAS			INB0843_01	LITTLE PINE CREEK		5A 3		_	+		5A	+	+			+	+			
LOWER WABAS			INB0843_01A INB0843_02	LITTLE PINE CREEK - UNNAMED TRIBUTARY LITTLE PINE CREEK		5A 3			 		5A	+ +			+++	+				
LOWER WABAS			INB0843_02	LITTLE PINE CREEK - UNNAMED TRIBUTARY		5A 3			+ + +		5A					+ +				
LOWER WABAS			INB0844_02	BIG PINE CREEK	2	3 3	3													
LOWER WABAS	SH	5120201170010	INB0844_T1001		2	3 3	3													
LOWER WABAS		5120201140030	INB0844_T1002A		3	3 3	3	_	+			+			+	+				
LOWER WARAS		5120201140010	INB0844_T1002B		3	3 3		_	+			+	+		+++	+				
LOWER WABAS		5120201130010 51201080404	INB0844_T1002C INB0844_T1004	OWENS DITCH	5A				 			+ +	5A		+++	+				
LOWER WABAS			INB0844_T1005	GREENWOOD DITCH	2	3 3		_	1 1 1			1 1	37		 	+ +				
LOWER WABAS			INB0845_02	BIG PINE CREEK	3	3 3	3													
LOWER WABAS			INB0845_T1003	BRUMM DITCH	5A	3 3	3						5A							
LOWER WABAS			INB0845_T1004	BIG PINE CREEK - UNNAMED TRIBUTARY	2	3 3	3	+	+			+			+++	+				
LOWER WABAS			INB0846_02 INB0846_02A	BIG PINE CREEK		3 3		+	+++	-	 	+			+++	+				
LOWER WABAS			INB0846_02A INB0846_T1002	BIG PINE CREEK - UNNAMED TRIBUTARY DARBY DITCH	5A			+	+++		 	+ +	5A		+ + +	+				
LOWER WABAS			INB0847_02	BIG PINE CREEK - UNNAMED TRIBUTARY		2 3		\dashv	 			+ +	3	5	A I	+				
LOWER WABAS			INB0847_T1004	BIG PINE CREEK - UNNAMED TRIBUTARY	5A	2 3	В							5	A					
LOWER WABAS			INB0847_T1005	BIG PINE CREEK - UNNAMED TRIBUTARY		2 3									A					
LOWER WABAS			INB0847_T1006	BIG PINE CREEK - UNNAMED TRIBUTARY	5A				\bot			++			A	+				
LOWER WABAS			INB0847_T1007 INB0848 02	BIG PINE CREEK - UNNAMED TRIBUTARY BIG PINE CREEK	5A 3	3 3		_	- - - 			+	+	5	A	+				
LOWER WABAS		O 51201080408 512020202090	INB0848_02 INB0848_T1003A	BIG PINE CREEK		3 3		+	+++			+ +	++-		+++	+				
LOWER WABAS			INB0848 T1004	HARRINGTON DITCH		3 3			 				1 1		 	+ +				
LOWER WABAS			INB0848_T1005	BIG PINE CREEK - UNNAMED TRIBUTARY	3	3 3	3													
LOWER WABAS			INB0849_01	BIG PINE CREEK		5A 3	3				5A									
LOWER WABAS			INB0849_02	BIG PINE CREEK		2 3	3					+				+				
LOWER WABAS			INB0849_03	BIG PINE CREEK	3	3 3		_	- - - 			+	+		+++	+				
LOWER WABAS			INB0849_T1001 INB0849_T1002	BIG PINE CREEK - UNNAMED TRIBUTARY BIG PINE CREEK - UNNAMED TRIBUTARY		3 3		_	 			+ +	 		 	+ +				
LOWER WABAS			INB0849_T1002	BIG PINE CREEK - UNNAMED TRIBUTARY	3	3 3		_	1 1 1			1 1			 	+ +				
LOWER WABAS			INB0849_T1004	BIG PINE CREEK - UNNAMED TRIBUTARY	3	3 3	1													
LOWER WABAS			INB0849_T1005	BIG PINE CREEK - UNNAMED TRIBUTARY	3	3 3	В													
LOWER WABAS			INB0849_T1006	BIG PINE CREEK - UNNAMED TRIBUTARY	3	3 3	3	_	+		<u> </u>	+			+	+				
LOWER WABAS			INB0849_T1007	BIG PINE CREEK - UNNAMED TRIBUTARY BIG PINE CREEK - UNNAMED TRIBUTARY		5A 3		-	+		5A 5A		+		+	+				
LOWER WABAS			INB0849_T1009 INB084A 01	BIG PINE CREEK		5A 5E	R		 		5A 5A				5B	+ +				
LOWER WABAS			INB084A 02	BIG PINE CREEK		5A 5E					5A				5B					
LOWER WABAS	SH WARREN C	O 51201080410	INB084A_03	BIG PINE CREEK	2	2 5E	В								5B					
LOWER WABAS			INB084A_04	BIG PINE CREEK		2 5E									5B					
LOWER WABAS			INB084A_05	BIG PINE CREEK		2 5E		_	+			+			5B	 				
LOWER WABAS			INB084A_T1001 INB084A_T1002	BIG PINE CREEK - UNNAMED TRIBUTARY BIG PINE CREEK - UNNAMED TRIBUTARY		3 3		+	+++	-	\vdash	++		\vdash	+++	++	++	+		
LOWER WABAS			INB084A_T1002	BIG PINE CREEK - UNNAMED TRIBUTARY		3 3		\dashv	+++		 	+ +		\vdash	+++	+ +	++-			
LOWER WABAS			INB084A_T1004	BIG PINE CREEK - UNNAMED TRIBUTARY		3 3						<u> </u>								
LOWER WABAS			INB084A_T1005	BIG PINE CREEK - UNNAMED TRIBUTARY		3 3														
LOWER WABAS			INB084A_T1006	FALL CREEK		3 3		+	+++		\vdash	+-			+++	+				
LOWER WABAS			INB084A_T1007 INB084A_T1008	FALL CREEK BIG PINE CREEK - UNNAMED TRIBUTARY		3 3		+	+	_	 	+-+			+++	+				
LOWER WABAS			INB084A_T1008 INB084A_T1009	BIG PINE CREEK - UNNAMED TRIBUTARY BIG PINE CREEK - UNNAMED TRIBUTARY		3 3		+	+++	_		+			+++	+	++			
LOWER WABAS			INB084A_T1010	BIG PINE CREEK - UNNAMED TRIBUTARY		3 3		+	+ + +			+ +			+ + +	+ +				
LOWER WABAS			INB084A_T1011	BIG PINE CREEK - UNNAMED TRIBUTARY		3 3														
LOWER WABAS			INB084A_T1012	BIG PINE CREEK - UNNAMED TRIBUTARY		3 3		\bot				$\perp \top$				$\perp \Box$				
LOWER WABAS			INB084A_T1013	BIG PINE CREEK - UNNAMED TRIBUTARY		3 3		\perp	+++		\vdash	+-	+		+	+	+			
LOWER WABAS			INB084B_00 INB0851 01	BIG PINE CREEK-PINE VILLAGE INDIAN CREEK		3 3		+	+++	_	\vdash	++		\vdash	+++	+	++			
LOWER WABAS			INB0851_01 INB0851_02	INDIAN CREEK		3 3		+	+++	_		+			+++	+	++			
LOWER WABAS			INB0851_T1001	GOOSE CREEK		3 3			1			 			1 1 1	+ +				
LOWER WABAS	SH TIPPECANO	DE CO 51201080502	INB0852_01	WABASH RIVER	4A	4A 5E	В				4A			4	A 5B					
LOWER WABAS			INB0852_T1001	WABASH RIVER - UNNAMED TRIBUTARY		3 3			$\bot\bot$	\perp	\Box	$+$ \top			$\bot\bot$	+ I				
LOWER WABAS			INB0852_T1002	WABASH RIVER - UNNAMED TRIBUTARY		3 3		_	1 1 1	+	\vdash	+	+	\vdash	 	+	+	-		
LOWER WABAS			INB0852_T1003 INB0853 01	JORDAN CREEK WABASH RIVER		3 3 4A 5E		_	+++	_	4A	+-	+		A 5B	+	++	-		
LOWER WABAS			INB0853_01	WABASH RIVER - UNNAMED TRIBUTARY		3 3		+	+++		1 4A	+ +		4	. 38	+ +	++	+		
LOWER WABAS			INB0853_T1001	WABASH RIVER - UNNAMED TRIBUTARY		3 3						1				1 1				

BAS	SIN COUNTY	HYDROLOGIC UNIT CODE	ASSESSMENT UNIT ID	ASSESSMENT UNIT NAME	/	ACUTA SEC	John John John John John John John John	Solution of the state of the st	the supplied to the supplied t	A STATE OF S	dig de la company de la compan			CY AMIDE LA CHARLES	A STREET OF THE	Ortholic Service Servi	A COLUMN OUT	A CES LIST	RES RO		2/2/1/2/	AN SECTION OF SECTION	St. Line St. Co.	s diffed
LOWER WABAS		51201080503	INB0853_T1002	LOST CREEK	3	3	3												$\perp \perp$					
LOWER WABAS		51201080503	INB0853_T1003	WABASH RIVER - UNNAMED TRIBUTARY	_	3	3	-		+	-		+ +	_	+	+			+					
LOWER WARAS		51201080504	INB0854_01 INB0854_02	FLINT CREEK FLINT RUN	5A 2	3	3			+ +	_	5A	+ +	_	+	+ +			\vdash					/
LOWER WABAS		51201080504 51201080504	INB0854_02 INB0854_T1001	FLINT CREEK - UNNAMED HEADWATER TRIBUTARY	2		3			+ +	+		+ +	-	+ +	+ +			\vdash					
LOWER WABAS		51201080505	INB0855 01	PINE CREEK, LITTLE	3	3	3		-	+ +	+		+ +	-	++-	+ +	++		\vdash					+
LOWER WABAS		51201080505	INB0855 01A	PINE CREEK, LITTLE - UNNAMED TRIBUTARY	3	3	3								+ + -				\vdash					+ +
LOWER WABAS		51201080505	INB0855 01B	PINE CREEK, LITTLE - UNNAMED TRIBUTARY	2	3	3																	_
LOWER WABAS		51201080505	INB0855_01C	PINE CREEK, LITTLE - UNNAMED TRIBUTARY	3	3	3																	
LOWER WABAS	SH TIPPECANOE CO	51201080505	INB0855_02	PINE CREEK, LITTLE - UNNAMED TRIBUTARY	2	3	3																	
LOWER WABAS	SH TIPPECANOE CO	51201080506	INB0856_01	PINE CREEK, LITTLE	2	3	3												\Box					
LOWER WABAS		51201080506	INB0856_T1001	ARMSTRONG CREEK	3		3												\sqcup					
LOWER WABAS		51201080507	INB0857_01	WABASH RIVER	_	4A	5B			\perp		4A	\perp			4A	5	В	\vdash					
LOWER WABAS		51201080507	INB0857_T1001	FLINT CREEK	2		3			++	+	\vdash	+	+	+	+	++	+-	\vdash					
LOWER WABAS		51201080507	INB0857_T1002	FLINT CREEK, LITTLE	3		3	+	-+	+	+		+	+	+	+	+	-	\vdash		+	- - - 		
LOWER WABAS		51201080507 51201080507	INB0857_T1003 INB0857_T1004	WABASH RIVER - UNNAMED TRIBUTARY (FULTON ISLANDS) WABASH RIVER - UNNAMED TRIBUTARY	3 5A		3		-	+	+	5A	+	5/	<u> </u>	+	++	+	+		\dashv	- 		
LOWER WABAS		51201080507	INB0857_T1004 INB0857_T1005	GRINDSTONE CREEK	3		3			+ +	+	JA.	+ +	3/	1	+ +			\vdash					_
LOWER WABAS		51201080507	INB0857_11005	KICKAPOO CREEK		3	-		_	+	+	 	++	+	+	++	++	-	+		\dashv	- 		+
LOWER WABAS		51201080508	INB0858 T1001	KICKAPOO CREEK		3									+ + -				\vdash					+
LOWER WABAS		51201080508	INB0858 T1002	CLAWSON CREEK	3	3	3																	_
LOWER WABAS		51201080509	INB0859_01	KICKAPOO CREEK	3	3	3																	
LOWER WABAS	SH WARREN CO	51201080509	INB0859_T1001	KICKAPOO CREEK	3	3	3																	
LOWER WABAS	SH WARREN CO	51201080509	INB0859_T1002	KICKAPOO CREEK	3	3	3																	
LOWER WABAS		51201080509	INB0859_T1003	KICKAPOO CREEK - UNNAMED TRIBUTARY	3	3	3												\sqcup					
LOWER WABAS		51201080509	INB0859_T1004	KICKAPOO CREEK - UNNAMED TRIBUTARY	3		3			\perp			\perp			\perp			\vdash					
LOWER WABAS		51201080510	INB085A_01	WABASH RIVER	_	-	5B			\perp		4A	\perp	5/	Α	4A	5	В	\longrightarrow					!
LOWER WABAS		51201080510	INB085A_M1001B	WABASH RIVER - UNNAMED TRIBUTARY	3		3	-			_		+ +			+			\vdash					
LOWER WARAS		51201080510 51201080510	INB085A_T1001	WABASH RIVER - UNNAMED TRIBUTARY TURKEY RUN	5A	3	3	+ -			-		+ +	5/		+ +			\vdash					
LOWER WABAS		51201080510	INB085A_T1002 INB085A_T1003	WABASH RIVER - UNNAMED TRIBUTARY		3	3		-		-		+ +	5/					\vdash					
LOWER WABAS		51201080510	INB085A_T1003	WABASH RIVER - UNNAMED TRIBUTARY	5A		3				1		1 1	5/					\vdash					
LOWER WABAS		51201080510	INB085A T1005	WABASH RIVER - UNNAMED TRIBUTARY	5A		3						1 1	5/					\vdash					
LOWER WABAS		51201080510	INB085A_T1006	WABASH RIVER - UNNAMED TRIBUTARY	5A	3	3							5/										
LOWER WABAS	SH FOUNTAIN CO	51201080510	INB085A_T1007	WABASH RIVER - UNNAMED TRIBUTARY	5A	3	3							5/	A									
LOWER WABAS		51201080510	INB085A_T1008	WABASH RIVER - UNNAMED TRIBUTARY	5A		3							5/					\sqcup					
LOWER WABAS		51201080510	INB085A_T1009	WABASH RIVER - UNNAMED TRIBUTARY	_	3	3							5/	Α				\sqcup					
LOWER WABAS		51201080601	INB0861_01	BIG SHAWNEE CREEK	2		3	-			_	5A		_	+				++					
LOWER WABAS		51201080601	INB0861_02	BIG SHAWNEE CREEK	2		3	-		+	-	5A 5A		_	+	+			+					
LOWER WABAS		51201080601 51201080602	INB0861_T1001 INB0862_01	SLUSH RUN BIG SHAWNEE CREEK	2		-	+ +	-+	+	+	5A 5A		-+	+ + -	+	++-	+	\vdash					
LOWER WABAS		51201080602	_	KELL DITCH	_	5A					-	5A			+ + -				++		-			
LOWER WABAS		51201080602	INB0862 T1002	LITTLE SHAWNEE CREEK	_	5A						5A			+ + -				\vdash					+ + +
LOWER WABAS		51201080602	INB0862 T1003	BODLEY BRANCH	_	5A						5A							\vdash					
LOWER WABAS	SH WARREN CO	51201080602	INB0862_T1054	FALL CREEK	3	3	3																	
LOWER WABAS	SH WARREN CO	51201080603	INB0863_01	WABASH RIVER	44	4A	5B					4A 4A				4A	5	В		4A				
LOWER WABAS		51201080603	INB0863_T1001	WABASH RIVER - UNNAMED TRIBUTARY	3	3	3												\Box					
LOWER WABAS		51201080603	INB0863_T1002	WABASH RIVER - UNNAMED TRIBUTARY	_	3				$\bot\bot$		\vdash	+		\bot	$\bot\bot$	$\bot\bot$		\sqcup		ļ			/
LOWER WABAS		51201080603	INB0863_T1003	FALL BRANCH	_	3			-	+	_		++	\perp	+	\vdash	+		\vdash	-	_			
LOWER WARAS		51201080603	INB0863_T1004 INB0864_01	WABASH RIVER - UNNAMED TRIBUTARY WABASH RIVER	_	3 4A				++	+	4A 4A	+		+	4A	5		+	4A				
LOWER WABAS		51201080604	INB0864_01 INB0864_01A	WABASH RIVER - UNNAMED TRIBUTARY		3 3		+			-	4A 4A	+		+	4A	3	В	\vdash	4A				
LOWER WABAS		51201080604 51201080604	INB0864_01A INB0864_02	WABASH AND ERIE CANAL	_	3			-	++	+	 	+ +		+ + -	+ +	+		++	-	+	- 		_
LOWER WABAS		51201080604	INB0864_02 INB0864_T1001	DRY BRANCH	_	3			_	++	+	 	+ +		+ + -	+ +	+		+			- - - 		+
LOWER WABAS		51201080604	INB0864 T1002	WABASH RIVER - UNNAMED TRIBUTARY		3				++	\dashv	 	+ +	-	+ + -	+ +	+		\vdash		\dashv	 		+
LOWER WABAS		51201080604	INB0864_T1003	WABASH RIVER - UNNAMED TRIBUTARY		3							1 1		1 1				一十					
LOWER WABAS	SH WARREN CO	51201080604	INB0864_T1004	ROCK CREEK	3	3	3																	
LOWER WABAS		51201080604	INB0864_T1005	ROCK CREEK	3	3	3												\Box					
LOWER WABAS		51201080605	INB0865_01	REDWOOD CREEK		3				$\bot\bot$			$\bot\bot$		\bot	$\perp \perp$	$\bot\bot$		+					
LOWER WABAS		51201080605	INB0865_02	REDWOOD CREEK	_	3				+	_		++	\perp	+	\vdash	+		\vdash					
LOWER WARAS		51201080605	INB0865_T1001	MUD RUN EOSTER RRANCH	_	3		+	-+	+	+		+	+	+	+	+	-	\vdash		+	- - - 		
LOWER WABAS		51201080605 51201080605	INB0865_T1002 INB0865_T1003	FOSTER BRANCH REDWOOD CREEK - UNNAMED TRIBUTARY	_	3			_	+	+	 	+	+	+	+	++	+	+		\dashv	- 		
LOWER WABAS		51201080605	INB0865_11003	CHESAPEAKE CREEK	_	3			-+	+	+	 	+ +	+	+ + -	+ +	+	+	+		+	 		_
LOWER WABAS		51201080605	INB0865_T1004	REDWOOD CREEK - UNNAMED TRIBUTARY	_	3			-+	+ +	+	 	+ +	+	+ + -	+ +	+		+		+	- - - 		+
	SH WARREN CO	51201080606	INB0866 01	OPOSSUM RUN	_	5A					+	5A	+	-	+	+ +		_	\vdash		-+			_

ВА	SIN CO	UNTY	HYDROLOGIC UNIT CODE	ASSESSMENT UNIT ID	ASSESSMENT UNIT NAME	/,	duric je	\$\\\\\\\\\\\\\\\\\\\\\\\\\\\\\\\\\\\\\	Merida Sucrement	A STATE OF S			get cland		Constitution of the second		NO THE PORT OF THE		Negic of	or or or	AN STATE OF THE ST		art descrited
LOWER WABA			51201080606	INB0866_02	OPOSSUM RUN	2	5A	3		\bot	+	5A	+		+			\perp					
LOWER WABA			51201080606	INB0866_T1001	OPOSSUM RUN - UNNAMED TRIBUTARY	_	5A	3		-	+	5A	+		+	-	+ +						
LOWER WABA			51201080606 51201080606	INB0866_T1002 INB0866_T1003	OPOSSUM RUN - UNNAMED TIRBUTARY OPOSSUM RUN - UNNAMED TRIBUTARY	2	5A 5A	3	-		+	5A 5A	+		+		+ +	+++		-		+	
LOWER WABA			51201080606		KITCHEN CREEK	2	5A	3				5A	1 1		+ +		1						
LOWER WABA		N CO	51201080607	INB0867_01	WABASH RIVER	4A	2	5B							4A	5B			4A				
LOWER WABA	SH FOUNTAII	N CO	51201080607	INB0867_T1001	BEAR CREEK	2	5A	3				5A											
LOWER WABA	SH WARREN	CO	51201080607	INB0867_T1002	DRY BRANCH	3	3	3															
LOWER WABA			51201080607	INB0867_T1003	WABASH RIVER - UNNAMED TRIBUTARY	3	3	3							+								
LOWER WABA			51201080607 51201080607	INB0867_T1004	HALLS BRANCH	3	3	3		+	+	+	+		+	-+	+ +	_					
LOWER WABA			51201080607	INB0867_T1005 INB0867_T1006	SALTS RUN WABASH RIVER - UNNAMED TRIBUTARY	3	3	3	-+	- - - 	+++	++-	+		+ +	++-	+ +	+++		-			
LOWER WABA			51201080608	INB0868 01	WABASH RIVER			5B				+ +	1 1		4A	5B	1		4A				
LOWER WABA			51201080608	INB0868_02	WABASH AND ERIE CANAL	3	3	3					1 1		1								
LOWER WABA	SH FOUNTAII	N CO	51201080608	INB0868_T1001	MUD RUN	3	3	3															
LOWER WABA			51201080608	INB0868_T1002	MALLORY BRANCH	3	-	3			$+$ \top							\bot		$\perp \perp \perp$	\bot \Box		
LOWER WABA			51201080608	INB0868_T1004	WABASH RIVER - UNNAMED TRIBUTARY	3		3		+	+	\bot	+	-	+			+		\perp		\perp	
LOWER WABA			51201080701	INB0871_01	COAL CREEK, NORTH FORK		-	3		+		+			+ +	-				-			
LOWER WABA			51201080701 51201080702	INB0871_T1001 INB0872_01	JOSEPH LUDLOW DITCH TURKEY RUN	_	3	-	+	- - - 	+	+	+	- - 	+	++-	+	++	-	+	+	+ +	
LOWER WABA			51201080702	INB0872_01	MUD RUN	2		3				+ +	1 1		+ +		1						
LOWER WABA			51201080703	INB0873_01	COAL CREEK, NORTH FORK	_		3				5A	1 1	5A	5A								
LOWER WABA	SH FOUNTAII	N CO	51201080703	INB0873_02	COAL CREEK, NORTH FORK	5A	5A	3				5A		5A	5A								
LOWER WABA		N CO	51201080704	INB0874_01	COAL CREEK	3	5A	3				5A											
LOWER WABA			51201080704	INB0874_T1001	COAL CREEK - UNNAMED TRIBUTARY	3		3		\bot	+	5A	+		+								
LOWER WABA			51201080704	INB0874_T1002	COAL CREEK - UNNAMED TRIBUTARY	3	5A	3		+	+	5A	+		+	-+	+ +	_					
LOWER WABA			51201080705 51201080705	INB0875_01 INB0875_05	COAL CREEK, EAST FORK SOMMER DITCH	_	3	3	-	 	+	++-	+ +	-	+ +		+ +						
LOWER WABA			51201080705	INB0875_T1001	CLARKSON DITCH	_	3	3			+ +		1 1		+ +								
LOWER WABA			51201080706	INB0876_01	COAL CREEK, EAST FORK	3	3	3							1 1								
LOWER WABA	SH FOUNTAII	N CO	51201080706	INB0876_T1001	COAL CREEK, EAST FORK - UNNAMED TRIBUTARY	3	3	3															
LOWER WABA			51201080706	INB0876_T1002	COAL CREEK, EAST FORK - UNNAMED TRIBUTARY	3	3	3															
LOWER WABA			51201080706	INB0876_T1003	COAL CREEK, EAST FORK - UNNAMED TRIBUTARY	3	3	3		-		\perp	1				 					+	
LOWER WABA			51201080706 51201080706	INB0876_T1004 INB0876_T1005	COAL CREEK, EAST FORK - UNNAMED TRIBUTARY COAL CREEK, EAST FORK - UNNAMED TRIBUTARY	3	3	3		+++	+++	+	+ +		+	++-	+ +	+++		+ +			
LOWER WABA			51201080707	INB0876_11003	COAL CREEK, EAST FORK	3	2	3	-+	- - - 	+++	++-	+		+ +	++-	+ +	+++		-			
LOWER WABA			51201080707	INB0877_02	COAL CREEK, EAST FORK		2	3		 		+ + -			+ +								
LOWER WABA			51201080707	INB0877_T1001	COAL CREEK, EAST FORK - UNNAMED TRIBUTARY	3	2	3															
LOWER WABA	SH FOUNTAI	N CO	51201080707	INB0877_T1002	COAL CREEK, EAST FORK - UNNAMED TRIBUTARY	3	2	3															
LOWER WABA			51201080707	INB0877_T1003	COAL CREEK, EAST FORK - UNNAMED TRIBUTARY	3		3		\bot		$\bot\bot$											
LOWER WABA			51201080707	INB0877_T1004	COAL CREEK, EAST FORK - UNNAMED TRIBUTARY	_	2		_	-	+	+	+		+		+ +	\perp				+ +	
LOWER WABA			51201080707 51201080707	_	COAL CREEK, EAST FORK - UNNAMED TRIBUTARY COAL CREEK, EAST FORK - UNNAMED TRIBUTARY	_	2		-		+	+	+		+		+ +	+++		-		+	
LOWER WABA			51201080707	_	COAL CREEK, EAST FORK - UNNAMED TRIBUTARY		2		-+		+ +	++-	+		+ +			+		+ +		+ +	
LOWER WABA			51201080708		DRY RUN		5A				1	5A	+		+ +			1 1		1 1			
LOWER WABA			51201080708	INB0878_02	DRY RUN	_	5A					5A											
LOWER WABA			51201080708	INB0878_03	COAL CREEK	_	5A			$\bot\bot\bot$	\perp	5A	+	\perp	\bot	$\perp \perp \perp \perp$		\bot		$\perp \perp$			
LOWER WABA			51201080708		DRY RUN - UNNAMED TRIBUTARY		5A			+	++	5A	+	-	+	-+	+	+		++		+	
LOWER WABA			51201080708 51201080708	_	DRY RUN - UNNAMED TRIBUTARY DRY RUN - UNNAMED TRIBUTARY	_	5A 5A		-+	+++	++	5A 5A	+	-+-	+		+	++	_	++		+-	
LOWER WABA			51201080708	_	DRY RUN - UNNAMED TRIBUTARY DRY RUN - UNNAMED TRIBUTARY	_	5A		-+	 	++	5A 5A	+	++	+	++-	+ +	++		+	++-	+	
LOWER WABA			51201080708	_	DRY RUN - UNNAMED TRIBUTARY		5A			 	+ +	5A	+		+ +	+ +		++		+ +		+ +	
LOWER WABA			51201080708		COAL CREEK - UNNAMED TRIBUTARY	_	5A					5A											
LOWER WABA			51201080708	INB0878_T1007	COAL CREEK - UNNAMED TRIBUTARY		5A					5A											
LOWER WABA			51201080802	INB0881_01	SPRING CREEK		3			-	\perp		+	-	\perp		\perp	\bot		+	\perp	\bot	
LOWER WABA			51201080802	INB0881_T1001	SPRING CREEK, NORTH FORK	_	3			+	+	+	+	-	+	-	+	++	_	+	+	+	
LOWER WABA			51201080802 51201080802	INB0882_01 INB0882_T1001	JORDAN CREEK JORDAN CREEK - UNNAMED TRIBUTARY		3		-+	+++	++	++	+	++	+	-+-	+	++	_	++	+	+	
LOWER WABA			51201080802	INB0882_11001 INB0882_T1002	JERICHO CREEK	_	3		-+	+++	++	++-	+		+		+ +	++	_	+	+	+	
LOWER WABA			5120203090080	INB0882_T1055	RATTLESNAKE CREEK	_	3		-	 	+ +		+ +		+ +			+		+ +	++	+ + -	
LOWER WABA			5120203020070	INB0882_T1056	PORTLAND ARCH	_	3													<u></u>			
LOWER WABA			51201080803	INB0883_01	WABASH RIVER		2							5A	4A	5B			4A				
LOWER WABA			51201080803	INB0883_01A	WABASH RIVER - UNNAMED TRIBUTARY	_	3			+	+	\bot	\perp	-	+	\longrightarrow		+		+			
LOWER WABA			51201080803	INB0883_01B	WABASH RIVER - UNNAMED TRIBUTARY	_	3		_	 	++	+	+	-+-	+		+	++		+	+	+	
LOWER WABA			51201080803 51201080803		WABASH RIVER AND ERIE CANAL WABASH RIVER - UNNAMED TRIBUTARY	_	3		-+	- - - 	++	+	+	-+	+	- - 	+	++	_	+		+	

BASIN	COUNTY	HYDROLOGIC UNIT CODE	ASSESSMENT UNIT ID	ASSESSMENT UNIT NAME	est est	Control of the contro	HON ST	get Seller				C. Andria	Replecia	ON SOLUTION OF SOL		COLUMNICATION OF STATE OF STAT		Judite Light	Z RES	ari ari		S. Leider S. Lei	301
LOWER WABASH	FOUNTAIN CO	51201080803	INB0883 T1003	WABASH RIVER - UNNAMED TRIBUTARY	3 3 3		87 V		<u> </u>	/ \\/	47 87	4/ //	/ * /	7 77 77	~ 0	/ 87	-	<u> </u>			-		
LOWER WABASH	FOUNTAIN CO	51201080803	_	WABASH RIVER - UNNAMED TRIBUTARY	3 3 3																		
LOWER WABASH	FOUNTAIN CO	51201080901	INB0891_01	GRAHAM CREEK	3 3 3																		
LOWER WABASH	FOUNTAIN CO	51201080901		GRAHAM CREEK - UNNAMED TRIBUTARY	3 3 3			\bot									\perp						
LOWER WABASH LOWER WABASH	FOUNTAIN CO	51201080901 51201080902		GRAHAM CREEK - UNNAMED TRIBUTARY PRAIRIE CREEK	3 3 3 2 5A 3		-	+++		5/	+		\vdash				+++						
LOWER WABASH	FOUNTAIN CO	51201080902	INB0892_01	PRAIRIE CREEK - UNNAMED TRIBUTARY	3 3 3		-	+ + +		3/	`						+++						
LOWER WABASH	FOUNTAIN CO	51201080902	INB0892_T1002	PRAIRIE CREEK - UNNAMED TRIBUTARY	3 3 3																		
LOWER WABASH	FOUNTAIN CO	51201080902	INB0892_T1003	PRAIRIE CREEK - UNNAMED TRIBUTARY	3 3 3																		
LOWER WABASH	FOUNTAIN CO	51201080902	INB0892_T1004	PRAIRIE CREEK - UNNAMED TRIBUTARY	3 3 3			\bot									\perp						
LOWER WABASH	FOUNTAIN CO FOUNTAIN CO	5120203060090 51201080903	_	COAL CREEK COAL CREEK	3 3 3 2 5A 3		-	+++	+++	5/	+ +	_	\vdash				+						
LOWER WABASH LOWER WABASH	FOUNTAIN CO	51201080903		COAL CREEK	3 2 3		+	+ + +		3/	1		\vdash				++						
LOWER WABASH	FOUNTAIN CO	51201080903		COAL CREEK	3 2 3			 															
LOWER WABASH	FOUNTAIN CO	51201080903	INB0893_T1001	COAL CREEK - UNNAMED TRIBUTARY	2 5A 3					5/													
LOWER WABASH	FOUNTAIN CO	51201080903	_	COAL CREEK - UNNAMED TRIBUTARY	2 5A 3					5/			\Box							\Box	\Box		
LOWER WARASH	FOUNTAIN CO	51201080903	_	COAL CREEK - UNNAMED TRIBUTARY	2 5A 3		+	++	+	5/		\perp	$\vdash \vdash$	+	\dashv	_	+	-		++	+		
LOWER WABASH LOWER WABASH	FOUNTAIN CO	51201080903 51201080903	_	COAL CREEK - UNNAMED TRIBUTARY COAL CREEK - UNNAMED TRIBUTARY	2 5A 3 2 5A 3		+	++	+	5/		+	\vdash	+	\dashv	-+	+	-		++	+		+
LOWER WABASH	FOUNTAIN CO	51201080903	_	COAL CREEK - UNNAMED TRIBUTARY COAL CREEK - UNNAMED TRIBUTARY	3 2 3		+	+ + +	+	1 3/	` 	\vdash		- - 	\dashv	+	+		+	+	++	+	
LOWER WABASH	FOUNTAIN CO	51201080903		COAL CREEK - UNNAMED TRIBUTARY	3 2 3																		-
LOWER WABASH	FOUNTAIN CO	51201080903	INB0893_T1008	COAL CREEK - UNNAMED TRIBUTARY	3 2 3																		
LOWER WABASH	FOUNTAIN CO	51201080903	_	COAL CREEK - UNNAMED TRIBUTARY	3 2 3			+++															
LOWER WABASH	FOUNTAIN CO	51201080903	_	COAL CREEK - UNNAMED TRIBUTARY	3 2 3		_	+++				_	\vdash				\perp						
LOWER WABASH LOWER WABASH	FOUNTAIN CO	51201080903 51201080903	_	COAL CREEK-COAL CREEK (TOWN)/LODI COAL CREEK - UNNAMED TRIBUTARY	3 2 3		-	+++					\vdash				+++		-				
LOWER WABASH	PARKE CO	51201080903	_	COAL CREEK - UNNAMED TRIBUTARY	3 2 3												+ +						
LOWER WABASH	7.11.11.2.00	5120204050050	INB08A3_02	OOAL GILLER GIRWINES HISOMAN	2 3 3			 															
LOWER WABASH			INB08A3_T1001		2 3 3																		
LOWER WABASH			INB08A3_T1003		2 3 3			+++															
LOWER WABASH	VERMILLION CO	51201081102	INB08B2_01	JONATHAN CREEK	3 3 3		-	+++				_	\vdash										
LOWER WABASH LOWER WABASH	VERMILLION CO VERMILLION CO	51201081102 51201081102	INB08B2_T1001 INB08B2_T1002	JONATHAN CREEK - UNNAMED TRIBUTARY JONATHAN CREEK - UNNAMED TRIBUTARY	3 3 3		+	+ + +					\vdash				++						-
LOWER WABASH	VERMILLION CO	51201081102	_	JONATHAN CREEK - UNNAMED TRIBUTARY	3 3 3			 															
LOWER WABASH		5120204070050	INB08B3_01		2 5A 3					5/	4												
LOWER WABASH	VERMILLION CO	51201081103	INB08B3_03	LITTLE VERMILLION RIVER	5A 5A 3			\bot		5/	4	5A					\perp						
LOWER WABASH		5120204020070	INB08B3_T1005		3 3 3		_	+					\vdash										
LOWER WABASH LOWER WABASH	VERMILLION CO	51201081103 51201081103	INB08B3_T1006 INB08B3_T1007	LITTLE VERMILLION RIVER - UNNAMED TRIBUTARY	3 3 3 5A 5A 3		+	 	-	5/	. 	5A	\vdash				+						
LOWER WABASH	VERMILLION CO	51201081104		LITTLE VERMILION RIVER	2 5A 3		+	 	+ +	5/		JA					+ +						
LOWER WABASH	VERMILLION CO	51201081104	_	LITTLE VERMILION RIVER - UNNAMED TRIBUTARY	2 5A 3					5/							1 1						
LOWER WABASH	VERMILLION CO	51201081104		LITTLE VERMILION RIVER - UNNAMED TRIBUTARY	2 5A 3					5/													
LOWER WABASH	VERMILLION CO	51201081104		LITTLE VERMILION RIVER - UNNAMED TRIBUTARY	2 5A 3		_	+++		5/		_	\vdash				\perp						
LOWER WABASH LOWER WABASH	VERMILLION CO BOONE CO	51201081104 51201081201		LITTLE VERMILION RIVER - UNNAMED TRIBUTARY BIG RACCOON CREEK	2 5A 3 5A 4A 3		+	++	+	5/		5A	$\vdash \vdash$	+	\dashv	_	++	-		+	+		
LOWER WABASH	BOONE CO	5120204030070		BIG RACCOON CREEK - UNNAMED TRIBUTARY	3 4A 3		+	+++	+	4/		JA	 	++	\dashv	_	+		+	-+	+		
LOWER WABASH	BOONE CO	51201081201		DICKEY DITCH	3 4A 3					4/													
LOWER WABASH	BOONE CO	51201081201		COOK DITCH	3 4A 3					4/													
GREAT LAKES	FOLINITATION	F4204004200	INC0132_T1010	ANUL CREEK	4A 4A 3		\bot		\dashv	4/	4	4A	$\vdash \vdash$	-+	\perp		+				\perp		
LOWER WABASH LOWER WABASH	FOUNTAIN CO MONTGOMERY CO	51201081202 51201081202		MILL CREEK BIG RACCOON CREEK	2 3 3 2 4A 3		+	+	+	4/	+	_	\vdash	- 	-		+				++		
LOWER WABASH	INION I GOIVIER I CO	51201081202	INB08C2_02 INB08C2_T1002	DIO INCCOUNT CILLIN	2 3 3		+	+ + +	+	4/	` 	_	$\vdash \vdash$	- 	\dashv		+				+++		
LOWER WABASH	1	51201081202	INB08C2_T1004		2 3 3		\top		\dashv	\dashv	+			- - 	\dashv	\dashv	+			- - 	+		
LOWER WABASH		51201081202	INB08C2_T1005		2 3 3																		
LOWER WABASH		5120204010080	INB08C2_T1006		2 3 3				\bot		+		\sqcup	\bot	\Box		+			\bot	\bot		
LOWER WABASH		51201081202 5120204020010	INB08C2_T1007		2 3 3		+	+ + +	+	+	+	-	\vdash			_	+						
LOWER WABASH LOWER WABASH		5120204020010	INB08C2_T1008 INB08C2_T1009		2 3 3		+	 	+	+	+	-		- - 	\dashv	-+	+		+	+	+		
LOWER WABASH	BOONE CO	5120204090080		BIG RACCOON CREEK - UNNAMED TRIBUTARY	3 4A 3		+	 	+	4/	4			- 	\dashv		+ +			++	+		
LOWER WABASH	MONTGOMERY CO	51201081202		BIG RACCOON CREEK - UNNAMED TRIBUTARY	3 4A 3					4/													
LOWER WABASH	MONTGOMERY CO	51201081202		BIG RACCOON CREEK - UNNAMED TRIBUTARY	3 4A 3					4/													
LOWER WABASH	MONTGOMERY CO	51201081203		HAW CREEK	2 4A 3				\dashv	4/			$\vdash \vdash$	-			+			\perp	\perp		
LOWER WABASH LOWER WABASH	PUTNAM CO MONTGOMERY CO	51201081203 51201081203		LICK CREEK HAW CREEK - UNNAMED TRIBUTARY	2 4A 3 3 4A 3		+	+ + +	+	4/		-	\vdash			_	+						
LOWER WABASH	MONTGOMERY CO	51201081203		HAW CREEK - UNNAMED TRIBUTARY HAW CREEK - UNNAMED TRIBUTARY	3 4A 3		_	+ + +	+	4/		_	\vdash	++	\dashv	+	+		-+	++	+		
LOWER WABASH	MONTGOMERY CO	51201081203		HAW CREEK - UNNAMED TRIBUTARY	3 4A 3			 		4/					\dashv		+				++		

BASIN	COUNTY	HYDROLOGIC UNIT CODE	ASSESSMENT UNIT ID	ASSESSMENT UNIT NAME	/	re life	\$\\ \\ \\ \\ \\ \\ \\ \\ \\ \\ \\ \\ \\	ggrid guller in	LUM OF S		diff.		danit, siti		POTICO PO	CORTEST OF			SE STATES		o Stroke S	Strict of	St. til til	st displication
					RO!		STORY SEL SEL	ENING OF CHILD	Child (98/ 010/	\\\\\\\\\\\\\\\\\\\\\\\\\\\\\\\\\\\\\\		/ kgii/	IMPAIL		? ^{\$} \\ 5 ^{\$} \	(1) (d)		//	<i>' / </i>	///	//		
LOWER WABASH	MONTGOMERY CO	51201081203	INB08C3_T1004	HAW CREEK - UNNAMED TRIBUTARY		4A	3				4													
LOWER WABASH	MONTGOMERY CO	51201081203	INB08C3_T1005	LICK CREEK - UNNAMED TRIBUTARY	3		3			1 1	_	A					\perp	\perp		\perp	\perp			
LOWER WABASH LOWER WABASH	MONTGOMERY CO MONTGOMERY CO	51201081204 51201081204	INB08C4_01 INB08C4_T1001	CORNSTALK CREEK CORNSTALK CREEK - UNNAMED TRIBUTARY		4A 4A	3	+	-	+ + +	5A 4		5A	\ <u> </u>			+++	_		+ +	+++			
LOWER WABASH	MONTGOMERY CO	51201081204	INB08C4_T1002	CORNSTALK CREEK - UNNAMED TRIBUTARY		4A	3				4			+										
LOWER WABASH	MONTGOMERY CO	51201081204	INB08C4_T1003	CORNSTALK CREEK - UNNAMED TRIBUTARY	3	4A	3				4	A												
LOWER WABASH	MONTGOMERY CO	51201081204	INB08C4_T1004	CORNSTALK CREEK - UNNAMED TRIBUTARY		4A	3	$\perp \perp$		\perp	4						\perp			\perp	\perp			
LOWER WABASH LOWER WABASH	PUTNAM CO PUTNAM CO	51201081205 51201081205	INB08C5_01 INB08C5_02	RAMP CREEK, NORTH RAMP CREEK		4A 4A	3	+	-	+	4		5A	\ <u> </u>			+++	_		+ +	+++			
LOWER WABASH	PUTNAM CO	51201081205	INB08C5_02	RAMP CREEK, NORTH - UNNAMED TRIBUTARY		4A	3	+ +	-	+ +		A	_	+			+ +			+ +	++			
LOWER WABASH	PUTNAM CO	51201081205	INB08C5_T1002	RAMP CREEK, NORTH - UNNAMED TRIBUTARY		4A	3				_	A												
LOWER WABASH	PUTNAM CO	51201081205	INB08C5_T1003	RAMP CREEK, NORTH - UNNAMED TRIBUTARY		4A	3				_	A												
LOWER WABASH	PUTNAM CO	51201081205	INB08C5_T1004	RAMP CREEK, NORTH - UNNAMED TRIBUTARY			3	+	_	+	_	A					++	+	\vdash	+	+			
LOWER WABASH LOWER WABASH	PUTNAM CO PUTNAM CO	51201081205 51201081205	INB08C5_T1005 INB08C5_T1006	RAMP CREEK, NORTH - UNNAMED TRIBUTARY RAMP CREEK, NORTH - UNNAMED TRIBUTARY			3	+ +	\dashv	++	_	A A	_	+	 		+	+	 	+ +	+	+		
LOWER WABASH	PUTNAM CO	51201081205	INB08C5_T1007	RAMP CREEK, NORTH - UNNAMED TRIBUTARY			3	+ +	+	++	_	A					+ +		 	+ +	++	-		
LOWER WABASH	PUTNAM CO	51201081205	INB08C5_T1008	RAMP CREEK, SOUTH		4A	3				_	Α												
LOWER WABASH	PUTNAM CO	51201081205	INB08C5_T1009	PETERS CREEK			3	$+$ \top		+ I	_	A			\Box		$+$ \top		$\vdash \vdash$	$+$ \top	\bot \bot			
LOWER WABASH	PUTNAM CO	51201081205 51201081206	INB08C5_T1010	RAMP CREEK - UNNAMED TRIBUTARY			3	+	-	+	_	A A	_	+			+	+	\vdash	+	+	-		
LOWER WABASH LOWER WABASH	MONTGOMERY CO PUTNAM CO	51201081206	INB08C6_01 INB08C6_02	BIG RACCOON CREEK BIG RACCOON CREEK	5A		3	+ +	+	++		A	5A	+			++	+	 	+ +	+	+		
LOWER WABASH	PUTNAM CO	51201081206	INB08C6_03	BIG RACCOON CREEK		4A	3					A	5A	_										
LOWER WABASH	MONTGOMERY CO	51201081206	INB08C6_T1001	LITTLE RACCOON CREEK	2	4A	3				4	A												
LOWER WABASH	PUTNAM CO	51201081206	INB08C6_T1002	CLINE CREEK		4A	3	+	_	\perp	4						\perp			\perp	\perp			
LOWER WABASH LOWER WABASH	MONTGOMERY CO PUTNAM CO	51201081206 51201081206	INB08C6_T1003 INB08C6_T1004	CLINE CREEK BIG RACCOON CREEK - UNNAMED TRIBUTARY	5A 3	4A	3	+	_	+++	5A 4	A	4A	1			+			+	-			
LOWER WABASH	PUTNAM CO	51201081206	INB08C6_T1004	BIG RACCOON CREEK - UNNAMED TRIBUTARY			3			+ +	_	A					+ +			+ +	++			
LOWER WABASH	PUTNAM CO	51201081206	INB08C6_T1006	BIG RACCOON CREEK - UNNAMED TRIBUTARY			3			1 1	_	A												
LOWER WABASH	PUTNAM CO	51201081206	INB08C6_T1007	BIG RACCOON CREEK - UNNAMED TRIBUTARY			3					A												
LOWER WABASH	PUTNAM CO	51201081207	INB08C7_01	BIG RACCOON CREEK		4A	3		_		4		_								+			
LOWER WABASH LOWER WABASH	PUTNAM CO PUTNAM CO	51201081207 51201081207	INB08C7_02 INB08C7_T1001	BYRD BRANCH BIG RACCOON CREEK - UNNAMED TRIBUTARY		4A 4A	3	+ +		+ +	4		-				+ +	+		+ +	+			
LOWER WABASH	PUTNAM CO	51201081207	INB08C7_T1002	BIG RACCOON CREEK - UNNAMED TRIBUTARY		4A	3				4													
LOWER WABASH	PUTNAM CO	51201081207	INB08C7_T1003	BIG RACCOON CREEK - UNNAMED TRIBUTARY	3	4A	3				4	A												
LOWER WABASH	PUTNAM CO	51201081207	INB08C7_T1004	BIG RACCOON CREEK - UNNAMED TRIBUTARY		4A	3		_		_	A	_								+			
LOWER WABASH LOWER WABASH	PUTNAM CO PUTNAM CO	51201081207 51201081207	INB08C7_T1005 INB08C7_T1006	BIG RACCOON CREEK - UNNAMED TRIBUTARY BIG RACCOON CREEK - UNNAMED TRIBUTARY			3	+ +	-	+ +	_	A A	-	+			+			+ +	+			
LOWER WABASH	PUTNAM CO	51201081207	INB08C7_T1007	BYRD BRANCH - UNNAMED TRIBUTARY			3				_	A		+										
LOWER WABASH	PUTNAM CO	51201081207	INB08C7_T1008	BYRD BRANCH - UNNAMED TRIBUTARY	3	4A	3				4	Α												
LOWER WABASH	PARKE CO	51201081208	INB08C8_T1001	BIG RACCOON BRANCH - UNNAMED TRIBUTARY			3	$\perp \perp$		\perp		\perp					\perp			\perp	\perp			
LOWER WABASH LOWER WABASH	PARKE CO PARKE CO	51201081208 51201081208	INB08C8_T1002 INB08C8_T1003	BIG RACCOON BRANCH - UNNAMED TRIBUTARY BIG RACCOON BRANCH - UNNAMED TRIBUTARY		3			_	+ +	_	+	_				+	_		+++	+	_		
LOWER WABASH	PARKE CO	51201081208	INB08C8_T1003	BIG RACCOON BRANCH - UNNAMED TRIBUTARY		3		+ +	-	+ +		+	_	+			+ +			+ +	++			
LOWER WABASH	PARKE CO	51201081208	INB08C8_T1005	BIG RACCOON CREEK		3																		
LOWER WABASH	PARKE CO	51201081208	INB08C8_T1006	BIG RACCOON BRANCH - UNNAMED TRIBUTARY		3																		
LOWER WABASH	PARKE CO	51201081208	INB08C8_T1007	BIG RACCOON BRANCH - UNNAMED TRIBUTARY		3		+	_	+	_	++					+			+	+			
LOWER WABASH LOWER WABASH	PARKE CO PARKE CO	51201081208 51201081208	INB08C8_T1008 INB08C8_T1009	BIG RACCOON CREEK BAINS BRANCH		3		+ +	+	+ +	_	+		+			+ +	+	 	+ +	++	-		
LOWER WABASH	PARKE CO	51201081208	INB08C8_T1010	BIG RACCOON CREEK		3		+ +	\dashv	++	\dashv	++	\dashv	+			+ +			+ +	+ +	+		
LOWER WABASH	PARKE CO	51201081208	INB08C8_T1011	BIG RACCOON CREEK		3																		
LOWER WABASH	PARKE CO	51201081208	INB08C8_T1012	BIG RACCOON CREEK		3		$\perp \perp$		\perp		\perp					\perp			\perp	\perp			
LOWER WABASH	PARKE CO PARKE CO	51201081208 51201081208	INB08C8_T1013 INB08C8_T1014	BIG RACCOON CREEK BIG RACCOON CREEK		3	-	++	_	++	+	++	_	-			++		-	+	+			
LOWER WABASH	PARKE CO	51201081208	INB08C8_11014 INB08C8_T1015	BIG RACCOON CREEK		3		+ +	+	++	+	++	\dashv	+			++	+	 	+ +	+	+		
LOWER WABASH	PARKE CO	51201081208	INB08C8_T1016	TROUTMAN BRANCH	3	3	3							1										
LOWER WABASH	PARKE CO	051201081208	INB08C8_T1017	BIG RACCOON BRANCH - UNNAMED TRIBUTARY		3						\Box												
LOWER WARASH	PARKE CO	51201081208	INB08C8_T1018	BIG RACCOON CREEK		3		+		+	+	++					++	+	\vdash	+	+	-		
LOWER WABASH LOWER WABASH	PARKE CO PARKE CO	51201081208 51201081208	INB08C8_T1019 INB08C8_T1020	BIG RACCOON CREEK BIG RACCOON CREEK		3		+ +	+	+ +	-+	+		+			+ +	+	 	+ +	++	+		
LOWER WABASH	PARKE CO	51201081208	INB08C8_T1021	BIG RACCOON CREEK		3			\top	+ +	+	+	\dashv	+			+ +			+ +	++			
LOWER WABASH	PARKE CO	51201081208	INB08C8_T1022	BIG RACCOON CREEK	3	3	3																	
LOWER WABASH	PUTNAM CO	51201081301	INB08D1_01	RACCOON CREEK, SOUTH FORK		5A		\perp		\perp	_	A		_	\vdash		+	\perp		\perp	\perp			
LOWER WABASH	PARKE CO PUTNAM CO	51201081301 51201081301	INB08D1_02 INB08D1 T1001	RACCOON CREEK, SOUTH FORK RACCCOON CREEK, SOUTH FORK - UNNAMED TRIBUTARY		5A 3		+ +	_	+	5	A	5A	\			++	+	\vdash	+	+	+		
LOWER WABASH	PUTNAM CO	51201081301	INB08D1_T1001	RACCOON CREEK, SOUTH FORK - UNNAMED TRIBUTARY		5A		+ +	+	+ +	5	A		+			+ +			+ +	+ +	+		
LOWER WABASH	MONTGOMERY CO	51201081301	INB08D1_T1003	RACCOON CREEK, SOUTH FORK - UNNAMED TRIBUTARY		5A					5	Α												

BASIN	COUNTY	HYDROLOGIC UNIT CODE	ASSESSMENT UNIT ID	ASSESSMENT UNIT NAME	<u>/</u> ,	SUFFICITE SECTION	St of	Sold of Sold of	a suggit	gur dud				A LAND	introduction in the same of th	SOLICON SOLICO	AUTHER TO		NITE OF THE PERSON OF THE PERS	SE LIE		i i i	ASTONIA ST	Sold reg	SHE STATE OF SHEET
LOWER WABASH	PUTNAM CO	51201081301	INB08D1_T1004	RACCOON CREEK, SOUTH FORK - UNNAMED TRIBUTARY	3	5A	3			\perp	_	_	5A						\perp					\perp	
LOWER WABASH	PUTNAM CO	51201081301	INB08D1_T1005	RACCOON CREEK, SOUTH FORK - UNNAMED TRIBUTARY		5A	3				-		5A	 		\vdash			+ +			+ +			
LOWER WABASH	PARKE CO PARKE CO	51201081301 51201081301	INB08D1_T1006 INB08D1_T1007	RACCOON CREEK, SOUTH FORK - UNNAMED TRIBUTARY RACCOON CREEK, SOUTH FORK - UNNAMED TRIBUTARIES	3	5A 3	3			+	_	+ +	5A	 					+ +			+ +		+ +	
LOWER WABASH	PARKE CO	51201081301	INB08D1_T1008	RACCOON CREEK, SOUTH FORK - UNNAMED TRIBUTARY	3	3	3																		
LOWER WABASH	PARKE CO	51201081301	INB08D1_T1009	RACCOON CREEK, SOUTH FORK - UNNAMED TRIBUTARY	3	3	3																		
LOWER WABASH	PARKE CO	51201081301	INB08D1_T1010	RACCOON CREEK, SOUTH FORK - UNNAMED TRIBUTARY	3	3	3																		
LOWER WABASH	PARKE CO	51201081301	INB08D1_T1011	RACCOON CREEK, SOUTH FORK - UNNAMED TRIBUTARY	3	3	3																		
LOWER WABASH	PARKE CO	51201081301	INB08D1_T1012	RACCOON CREEK, SOUTH FORK - UNNAMED TRIBUTARY	3	3	3			\perp	_	+	_				_		+ +	_					
LOWER WABASH	MONTGOMERY CO MONTGOMERY CO	51201081302 51201081302	INB08D2_01 INB08D2_01A	LITTLE RACCOON CREEK LITTLE RACCOON CREEK - UNNAMED TRIBUTARY	3	3	3			+	_	+	_	-	-		-		+ +	-		+ +			
LOWER WABASH	PARKE CO	51201081302	INB08D2_01A	LITTLE RACCOON CREEK	5A	+ -	3			+	_	+ +	-	 					+ +	+	5A	+ +		+ +	
LOWER WABASH	MONTGOMERY CO	51201081302	INB08D2 T1001	LITTLE RACCOON CREEK - UNNAMED TRIBUTARY	3	3	3												1		571				
LOWER WABASH	MONTGOMERY CO	51201081302	INB08D2_T1002	LITTLE RACCOON CREEK - UNNAMED TRIBUTARY	3	3	3																		
LOWER WABASH	MONTGOMERY CO	51201081302	INB08D2_T1003	DEMEREE CREEK	3	3	3																		
LOWER WABASH	MONTGOMERY CO	51201081302	INB08D2_T1004	DEMEREE CREEK	3		3			$\perp \perp \downarrow$						\sqcup			+ $+$			\perp		+	
LOWER WABASH	MONTGOMERY CO	51201081302	INB08D2_T1005	DEMEREE CREEK	3		3	+	_	++	+	++		\vdash	-	\vdash	-		+	-		+	-	+	
LOWER WABASH	PARKE CO PARKE CO	51201081302 51201081302	INB08D2_T1006 INB08D2_T1007	DEMEREE CREEK DEMEREE CREEK	3		3	++	-	++	+	+	-	\vdash	-	\vdash	+	- 	++	-		+	++	+	
LOWER WABASH	PARKE CO	51201081302	INB08D2_T1007	DEMEREE CREEK		3						+ +							+ +	-		+ +			
LOWER WABASH	MONTGOMERY CO	51201081302	INB08D2 T1009	OLD SHOE BRANCH	3	3	3					1 1							1 1			1 1			
LOWER WABASH	MONTGOMERY CO	51201081302	INB08D2_T1010	SPENCER BRANCH	3	3	3																		
LOWER WABASH	PARKE CO	51201081302	INB08D2_T1011	LITTLE RACCOON CREEK - UNNAMED TRIBUTARY	5A	3	3														5A				
LOWER WABASH	PARKE CO	51201081302	INB08D2_T1012	LITTLE RACCOON CREEK - UNNAMED TRIBUTARY	5A		3			\perp	_	+		\perp					+ +		5A	1			
LOWER WARASH	PARKE CO PARKE CO	51201081302	INB08D2_T1013	LITTLE RACCOON CREEK - UNNAMED TRIBUTARY			3				_	+		 		\vdash			+ +			+ +			
LOWER WABASH LOWER WABASH	PARKE CO	51201081303 51201081303	INB08D3_01 INB08D3_T1001	LITTLE RACCOON CREEK LITTLE RACCOON CREEK - UNNAMED TRIBUTARY	2	3	3				-	+ +		 					+ +			+ +			
LOWER WABASH	PARKE CO	51201081303	INB08D3_T1001	LITTLE RACCOON CREEK - UNNAMED TRIBUTARY		+ -	3			+	_	+ +	-	 					+ +	+		+ +			
LOWER WABASH	PARKE CO	51201081303	INB08D3_T1003	LITTLE RACCOON CREEK - UNNAMED TRIBUTARY		3	3																		
LOWER WABASH	PARKE CO	51201081303	INB08D3_T1004	SPRINGDALE RUN	2	3	3																		
LOWER WABASH	PARKE CO	51201081303	INB08D3_T1005	LITTLE RACCOON CREEK - UNNAMED TRIBUTARY		3	3																		
LOWER WABASH	PARKE CO	51201081303	INB08D3_T1006	LITTLE RACCOON CREEK - UNNAMED TRIBUTARY	2	3	3					+ +							+ +			+ +			
LOWER WABASH	PARKE CO PARKE CO	51201081303 51201081303	INB08D3_T1007 INB08D3_T1008	LITTLE RACCOON CREEK - UNNAMED TRIBUTARY RAYS BRANCH	2	3	3			++	_	+		+		\vdash			+ +			+ +	-		
LOWER WABASH	PARKE CO	51201081303	INB08D3_T1008	RAYS BRANCH	2	3	3					+ +							+ +	-		+ +			
LOWER WABASH	PARKE CO	51201081303	INB08D3 T1008B	RAYS BRANCH - UNNAMED TRIBUTARY	2	3	3												1						
LOWER WABASH	PARKE CO	51201081303	INB08D3_T1009	LITTLE RACCOON CREEK - UNNAMED TRIBUTARY	2	3	3																		
LOWER WABASH	PARKE CO	51201081303	INB08D3_T1010	CUMBERLAND CREEK	2	3	3																		
LOWER WABASH	PARKE CO	51201081304	INB08D4_01	LITTLE RACCOON CREEK	2	3	2																		
LOWER WABASH	PARKE CO	51201081304	INB08D4_02	LITTLE RACCOON CREEK			2			+	_	+	_	\vdash		\vdash	_		+ +	_		+ +		+++	
LOWER WABASH	PARKE CO PARKE CO	51201081304 5120207050070	INB08D4_03 INB08D4_03A	WILLIAMS CREEK (DOWNSTREAM OF ROCKVILLE LAKE) WILLIAMS CREEK - UNNAMED TRIBUTARY		3				+	_	+ +	-	 					+ +			+ +		+++	
LOWER WABASH	PARKE CO	51201081304		LITTLE RACCOON CREEK - UNNAMED TRIBUTARY		3				+	_	+ +	-	 					+ +	+		+ +			
LOWER WABASH	PARKE CO	51201081304	_	SAND CREEK		3																			
LOWER WABASH	PARKE CO	51201081304		SAND CREEK		3																			
LOWER WABASH	PARKE CO	51201081304	INB08D4_T1002B	SAND CREEK - UNNAMED TRIBUTARY (LITTLE RACCOON LAKE NO.3)		3				\bot						\sqcup			+ $+$			\perp		+	
LOWER WABASH	PARKE CO	51201081304	INB08D4_T1003	LITTLE RACCOON CREEK - UNNAMED TRIBUTARY		3		+	_	++	+	++		\vdash	-	\vdash	-		+	-		+	-	+	
LOWER WABASH	PARKE CO PARKE CO	51201081304 51201081304	INB08D4_T1004 INB08D4_T1005	LITTLE RACCOON CREEK - UNNAMED TRIBUTARY LEATHERWOOD BRANCH		3		+ +	+	++	+	+ +	-	+ +	-	\vdash	-		+	-		+		+	
LOWER WABASH	PARKE CO	51201081304	INB08D4_T1003	LEATHERWOOD BRANCH - UNNAMED TRIBUTARY		3				+	+	+ +	+	+ +		\vdash			+ +			+		++	
LOWER WABASH	PARKE CO	51201081304	INB08D4_T1006	WILLIAMS CREEK - UNNAMED TRIBUTARY		3				\top	\top	1 1							1			1 1			
LOWER WABASH	PARKE CO	51201081304	INB08D4_T1007	WILLIAMS CREEK - UNNAMED TRIBUTARY		3																			
LOWER WABASH	PARKE CO	51201081304		WILLIAMS CREEK (UPSTREAM OF ROCKVILLE LAKE)		3				$+$ \top		$\perp \top$		oxdot	\Box	\Box	\perp		+ T			\bot		\bot	
LOWER WABASH	PARKE CO	51201081304	INB08D4_T1009	MOLASSES CREEK		3		+	_	++	+	++	-	\vdash	-	\vdash	\perp		++	_		+	++	+	
LOWER WABASH	PARKE CO PARKE CO	51201081305 51201081305	INB08D5_01 INB08D5_01A	LITTLE RACCOON CREEK LITTLE RACCOON CREEK - UNNAMED TRIBUTARY		5A 5A		++	-	++	+		5A 5A	\vdash	-	\vdash	+	- 	++	-		+	++	+	
LOWER WABASH	PARKE CO	51201081305	INB08D5_01A	LITTLE RACCOON CREEK - UNNAMED TRIBUTARY		5A		+ +	+	++	+		5A	+ +	\dashv	\vdash	_		++	+		+	+	++	
LOWER WABASH	PARKE CO	51201081305	INB08D5_T1001	LITTLE RACCOON CREEK - UNNAMED TRIBUTARY		3			+	++	+		_			\vdash			+			+ +			
LOWER WABASH	PARKE CO	51201081305	INB08D5_T1002	LAKEYS BRANCH		3																			
LOWER WABASH	PARKE CO	51201081305	INB08D5_T1003	LITTLE RACCOON CREEK - UNNAMED TRIBUTARY		3																			
LOWER WABASH	PARKE CO	51201081305	INB08D5_T1004	LITTLE RACCOON CREEK - UNNAMED TRIBUTARY		3				\perp		+		\sqcup	\Box	\vdash			+			\bot		+	
LOWER WABASH	PARKE CO	51201081305	INB08D5_T1005	SUNDERLAND BRANCH		3		+	+	+	-	+	ΕΛ.	\vdash	-	\vdash	-		+	-		+		+	
LOWER WABASH	PARKE CO PARKE CO	51201081305 51201081305		WEISNER CREEK LITTLE RACCOON CREEK - UNNAMED TRIBUTARY		5A 5A		+	+	+	+	_	5A 5A	+	\dashv	\vdash	+		+	+		+	++	+	
LOWER WABASH	PARKE CO	51201081303		ROCKY FORK CREEK		2 2				+	_	+ +	-			 			+ +			+ +	+ +	+	
LOWER WABASH	PARKE CO	51201081401		ROCKY FORK CREEK		2													1 1			1 1			

LOWER WABASH			ASSESSMENT UNIT ID	ASSESSMENT UNIT NAME	P.		SE SE CON	Seliculti	Set pur	ACHIT CH	Joseph Jago	Sold S		SEL CIN	ALEGE TATE	Archite St.	SALVEDI SOLVED SOLV	Cotat Medi Cotat Medi Cotat Medi	RELIGIEST REST	Signal Signal	ALE COLO	RHS S		5/11/13/15/15/15/15/15/15/15/15/15/15/15/15/15/	soutol
	DVE CO		INB08E1_T1002	CUTUEDUM DDANCU	3	3	3	\vdash			\vdash	_			+	_		+				_	 		
	IRKE CO		_	SUTHERLIN BRANCH CROOKED BRANCH	_	2	2			-	\vdash			-	+ +							_	 		+
				GROUNDHOG BRANCH	_		3							+	1 1							_	 		+
	RKE CO		_	INDIAN BRANCH	2	2	3																		
LOWER WABASH PAR	RKE CO	51201081401	INB08E1_T1007	STRAIGHT BRANCH	2	2	3																		
	RKE CO		INB08E1_T1007A	STRAIGHT BRANCH	2	2	3	\sqcup																	
	RKE CO		INB08E1_T1008	ROCKY FORK CREEK, LITTLE	2	2	3	\vdash						_	+								+		
	RKE CO		_	ROCKY FORK CREEK - UNNAMED TRIBUTARY	3	2	3	\vdash		-	\vdash			-	+	-							+		
	RKE CO		INB08E1_T1011 INB08E2 01	ROCKY FORK CREEK - UNNAMED TRIBUTARY BIG RACCOON CREEK	2	2	3	\vdash			\vdash	-		-	+			+++				-	 		_
	RKE CO		_	BIG RACCOON CREEK	2	2	3								+ +										
	RKE CO		_	LIMESTONE BRANCH	3	3	3																		
	RKE CO		_	BIG RACCOON CREEK - UNNAMED TRIBUTARY	3	3	3																		
LOWER WABASH PAR	RKE CO	51201081402	INB08E2_T1003	RACCOON CREEK - UNNAMED TRIBUTARY	3	3	3																		
			_	BIG RACCOON CREEK - UNNAMED TRIBUTARY	3	-	3				oxdot				$\perp \perp \perp$			\bot $\overline{\bot}$				I			\perp
	RKE CO		_	BIG RACCOON CREEK - UNNAMED TRIBUTARY	3	3		\vdash	\vdash	-	\vdash		+		+			+	\perp			\perp	+		\perp
			_	BIG RACCOON CREEK - UNNAMED TRIBUTARY			3	\vdash						_	+								+		
			_	BIG RACCOON CREEK - UNNAMED TRIBUTARY READYS CREEK	_	3	-	\vdash	-	\dashv	\vdash	_	++	+	++	-		++	+		+	+	 		+
			_	BIG RACCOON CREEK - UNNAMED TRIBUTARY	3	-	3							-	+							+	+ + + +		+
			_	BIG RACCOON CREEK - UNNAMED TRIBUTARY			3								+ +										+
	RKE CO		_	BIG RACCOON CREEK - UNNAMED TRIBUTARY	3		3								1 1										
LOWER WABASH PAR	RKE CO		INB08E2_T1012	BIG RACCOON CREEK - UNNAMED TRIBUTARY	3	3	3																		
LOWER WABASH PAR	RKE CO	51201081402	INB08E2_T1013	BIG RACCOON CREEK - UNNAMED TRIBUTARY	3	3	3																		
			_	STRANGE BRANCH		3	3	\sqcup																	
			_	BIG RACCOON CREEK	_	5A	3				$\perp \perp$		5A		\perp										
				BIG RACCOON CREEK		5A	3	\vdash			\vdash	_	5A		+	_		+				_	 		
	RKE CO			BIG RACCOON CREEK - UNNAMED TRIBUTARY BIG RACCOON CREEK - UNNAMED TRIBUTARY	3	3	3	\vdash				-	+ +	-	+			+++			+ +	-			+
	RKE CO			CLEAR RUN		3	3			_	\vdash		+ +	-	+ +								 		+
	RKE CO		INB08E3_T1004	BIG RACCOON CREEK - UNNAMED TRIBUTARY	3	3	3								1 1								 		+
	RKE CO		_	JEFFRIES RUN	3	3	3																		
LOWER WABASH PAR	RKE CO	51201081403	INB08E3_T1006	BIG RACCOON CREEK - UNNAMED TRIBUTARY	3	3	3																		
LOWER WABASH PAR	RKE CO		INB08E3_T1007	BIG RACCOON CREEK - UNNAMED TRIBUTARY	3	3	3				oxdot														
	RKE CO		INB08E3_T1008	BIG RACCOON CREEK - UNNAMED TRIBUTARY	3	3	3				$\perp \perp$				\perp										
	RKE CO		_	BIG RACCOON CREEK - UNNAMED TRIBUTARY		3	3	-							+ +								+		
	IRKE CO		_	FLO RUN DIG DACCOON CREEK, LINNAMED TRIBLITARY	3	3	3	\vdash				-	+ +	-	+			+++			+ +	-			+
			_	BIG RACCOON CREEK - UNNAMED TRIBUTARY SULPHUR BRANCH	3	3	3			_	\vdash		+ +	-	+ +								 		+
			_	COX NUMBER ONE DITCH		3	_							+	1 1							_	1 1 1 1		+ -
			_	LEATHERWOOD CREEK	_	3	_																		
LOWER WABASH PAR	RKE CO	51201081501	INB08F1_T1001	LEATHERWOOD CREEK - UNNAMED TRIBUTARY	3	3	3																		
			_	LEATHERWOOD CREEK - UNNAMED TRIBUTARY		3				\Box	oxdot				$\perp \perp \perp$			\bot \bot \bot							
				LEATHERWOOD CREEK - UNNAMED TRIBUTARY		3	_	\vdash		-	\vdash		\bot		+			+	$\perp \!\!\! \perp \!\!\! \perp$				+		+
	RKE CO			LEATHERWOOD CREEK - UNNAMED TRIBUTARY		3		\vdash		\dashv	\vdash	_	+	+	++	_	\vdash	++	+	-+	+	+	 		+
	RKE CO		_	LEATHERWOOD CREEK - UNNAMED TRIBUTARY CAT CREEK		3		\vdash	\vdash	\dashv	\vdash	-	+	+	++	-	\vdash	++	+		+	+	+ + + +		+
				LEATHERWOOD CREEK		3		\vdash	\vdash	+	 		+ +	+	+			+	+	-	+++	+	+ + +		+
	RKE CO			LEATHERWOOD CREEK		3			\vdash		 		1	+	+ +			++	\dashv			+	+ + +		+
				LEATHERWOOD CREEK	_	3	_						1		1 1							\top	 		+
LOWER WABASH PAR	RKE CO	51201081502	INB08F2_T1001	LITTLE LEATHERWOOD CREEK	3	3	3																		
				LEATHERWOOD CREEK - UNNAMED TRIBUTARY		3		\Box							$\perp \perp$										
			_	LEATHERWOOD CREEK - UNNAMED TRIBUTARY		3	_	\vdash		-	\vdash		\bot		+			+	$\perp \!\!\! \perp \!\!\! \perp$				+		+
	RKE CO			ROCKY RUN	_	3		\vdash		\dashv	\vdash	_	+	+	++	_	\vdash	++	+	-+	+	+	 		+
	IRKE CO		_	BIG RACCOON CREEK ROCK RUN	_	2 5A		\vdash	-	\dashv	\vdash	_	5A	+	5A	-	\vdash	++	+		+	+	++++		+
	IRKE CO			ROCK RUN ROCK RUN CREEK - HEADWATER		3 3		\vdash	\vdash	\dashv	 	-	ЭА	+	JA		\vdash	+	\dashv		+	+	+ + +		+
	ARKE CO		INB08F4 01	BIG RACCOON CREEK		3 !	_	 	\vdash	\dashv	 		+ +	+	+ +			++	5B			\dashv	+ + +		+
	RKE CO		INB08F4_01A	BIG RACCOON CREEK	_	3				\neg			1		1 1			1 1				_	 		+
	RKE CO			BIG RACOON CREEK	_	2	_																		
	RKE CO			BIG RACCOON CREEK - UNNAMED TRIBUTARY	_	3 !	_							ļ					5B						
	RKE CO			BIG RACCOON CREEK - UNNAMED TRIBUTARY	_	3 !	_	\Box		\Box	oxdot		$\perp \Box$	ot	$\perp \perp \perp$				5B						\bot
			_	BIG RACCOON CREEK - UNNAMED TRIBUTARY	_	3 !	_	\vdash		-	\vdash		\bot		+				5B				+		\bot
			_	BIG RACCOON CREEK - UNNAMED TRIBUTARY BIG RACCOON CREEK - UNNAMED TRIBUTARY	_	3	_	\vdash		-	\vdash		+-	+	++	_			5B 5B	_	+	_	+		\perp

Month Confessor Month Conf	cou	COUNTY H	YDROLOGIC UNIT CODE	ASSESSMENT UNIT ID	ASSESSMENT UNIT NAME	/,	Schricht Sec	L. 15t July 15t Long	Stration Strate	St. Sunday	Something of the state of the s	LA CORPERSION SON		See See		Connect Control		QUATER QUATER QUA		Juried Lice	\$2 PH2	the state of the s	00t (1)	REAL DESCRIPTION OF THE PROPERTY OF THE PROPER
Teach Part Teach Color T				INB08F4_T1006	BIG RACCOON CREEK - UNNAMED TRIBUTARY	3	3	5B										БВ						
Company Comp						_					\perp	\perp			\bot		-	_						
Control Marked Column Ma				_		_					\perp	\perp				_			\perp					
Control Cont						_		5B			 	+ +	_	-	+ + +	-	 	ьв	+ +					
Page	PARKE CO			_	BIG RACCOON CREEK - UNINAMED TRIBUTARY	_		3			+ +	+ +		-	+ + +	-	+ + +	-	+ +			 		
Memory M	FOLINTAIN			_	MILL CREEK	_		3				+ +		_	+ + +	-	+ + +	-	+ +					
Color Personal Colo						_		3							1 1 1		1 1 1							
Control Cont				_		3	3	3																
Compared March M				_		3	3	3							1 1 1		1 1 1							
Compress Compress	FOUNTAIN	AIN CO 51	1201081601	INB08G1_T1005	MILL CREEK - UNNAMED TRIBUTARY	2	3	3																
CONT WINDOWN CONTINUE CONT	PARKE CO			INB08G1_T1006		5A	5A	3																
COMP NAME VINDELIDO CO 15/2018/102 NEGOT TOOLS OF REACH NAMED TREATED 1				_		_		5B			\perp	\perp	4A		\bot	4A		БВ				4	3	
CONTENT MARCHEST CONTENT NOT NOT NOT NOT NOT NOT NOT NOT NOT N				_		_	+ -	3	+		+	+	+	-	+	-	+	_	+		\vdash		+	
COMEN MARKED MARKED PROCESS DESCRIPTION DESCRIPTIO				_		_		3 ER	+		+	+	4.4		+++	40	+ + + + + + + + + + + + + + + + + + + +	. D	+		\vdash		,	
COMM NAMES PRINCIPLOS DESCRIPTION DE				_		_				_	+ +	+ +		-+	+ + +	4A	 	מי	+ +		\vdash	4	' 	
DOWN WARDON VANDAMOR OF DESIGNATION VARIABOT NEW WARDON PRICE WA				_		_			+	-	+	+ +		-+	+ + +	-	+++	+	+		\vdash	- - - 	+	\longrightarrow
DOWN'N AMARINE CONTROL CONTROL				_		_			1	_	+ +	+ +		-	+ + +	-	 	\dashv	+			+ + +	+ +	
Comparison Com				_		_			1 1		 	1 1			1			\top	1 1				1 1	
Compare Amazon Compare Table Compare Table Compare Table Compare Table Compare Compare Table Compare Compa	VERMILLIO	LION CO 51	1201081604	INB08G4_T1001	BUCK CREEK	3	3	3																
SAME AND STATES	VERMILLIO	LION CO 51	1201081604	INB08G4_T1002	LITTLE RACCOON CREEK - UNNAMED TRIBUTARY	3	3	3																
MANAGES VISIANIA (INC.)	VERMILLIO			_	LITTLE RACCOON CREEK - UNNAMED TRIBUTARY	_		3																
Company Comp				_		_					\perp	\perp	\perp		\bot									
DOMER WARRAND PARKET CT \$1570008165 N. NROSCS, 388 WARRAND TREIT/TAWY 3 3 3 1				_		_		5B				+	4A	_	+ + +	4A	 	БВ	+ +					
CONTRA WARRACH PARKE CO				_		_		3			+ +	+	-	_	+ + +	+	+ + +		+				-	
DOMER WANGASH VERMILLON CO \$300081065 NORGE, TIOS NOTTON CREEK NAMAMO TRRUTARY 3 3 3 3 3								3				+ +		_	+ + +	-	+ + +	-	+ +					
LOWER WARRANE VERMILLION CO 12,02081506 N08066 11000 N08067 N0						_		3					5A		1 1 1		1 1 1							
DOWER WARRAND VERMILLION CO \$12000000000 S120000000000 S12000000000 S1200000000 S1200000000 S1200000000 S1200000000 S1200000000 S1200000000 S1200000000 S12000000000 S1200000000 S1200000000000000 S12000000000000000000000000000000000000				_		3	3	3							1 1 1		1 1 1							
DOWER WARKEN VERMILLON CO 51201081005 NORTON CERES - UNINAMED TRIBUTARY 3 3 3 3 3 3 4 5 5 5 5 5 5 5 5 5	VERMILLIO			INB08G6_T1004	NORTON CREEK - UNNAMED TRIBUTARY	_	3	3																
LOWER WARSHN YERMILLION CO 3,202(8)3506 N96905 17008 NORTON CREES - UNNAMED TRIBUTARY 3 3 3 3 1				_		_		3						_	+		+		+ +				_	
DOWER WARRASH VERMILLION CO 1300061607 NR08067, 11008 NORTON CREEK LINNANDE TRIBUTARY S. M. A. S. B.				_		_		3			-	+ + +	5A 5A	_	5A	-	+ + +	_	+					
				_		_	-	3		_	+ +	+ +	++	-	+ + +	-	+ + +	-	+ +					
DOWER WARSH PARE CO \$120(83)507 NR8667 01A WARSH RIVER - UNANAED TRIBUTARY 3 3 3 1 1 1 1 1 1 1 1				_		_		5B					4A		5A	4A	1 1 1	БВ						
LOWER WARASH VERMILLION CO S120183807 INBB0G7 T1002 WARASH RIVER - UNIAMED TRIBUTARY 3 3 3 3 3				_		_		3																
LOWER WARSH VERMILLION CO \$12,010161607 NR0807 T1002 WARSH RIVER CELWN MARSH VERMILLION CO \$12,010161607 NR0807 T1003 EARL ELVEE ASSOCIATION DITCH 3 3 3 3 3	PARKE CO	CO 51	1201081607	INB08G7_01B	WABASH RIVER - UNNAMED TRIBUTARY	3	3	3																
IOWER WARSH PARE CO 1201081607 NN80867 11004 NN80867 11005 NN80867 11004 NN80867 11005 NN80867				_		_		3																
LOWER WARSCH PARKE CO \$1201081607 INBOSG 7.1004 LYFORD DYKES LEVEE ASSOCIATION DITCH				_		_					 	+		_	+		+++	_	+					
LOWER WABASH PARKE CO \$1201081607 NB0867_T1005 WABASH RIVER - UNNAMED TRIBUTARY 3 3 3 3 3 1 1 1 1 1 1											 	+ +	_	-	+ + +	-	+	-	+ +					
LOWER WABASH PARKE CO \$1201081607 INB0807, T1005A WABASH RIVER - UNNAMED TRIBUTARY 3 3 3				_						-	+ + -	+ +		-	+ + +	-	+ + +	-	+ +					-
DOWER WABASH PARKE CO \$1201081607 IN808G_T1005B WABASH RIVER - UNNAMED TRIBUTARY 3 3 3 3												+ +							1					
LOWER WABASH PARKE CO S121081607 INB08G7_T1005C WABASH RIVER - UNINAMED TRIBUTARY 3 3 3 3 3 3 3 3 4 5 5 5 5 5 5 5 5 5				_					1 1		 	1 1	1 1		1			\top	1 1				1 1	
LOWER WABASH	PARKE CO	CO 51	1201081607	INB08G7_T1005C	WABASH RIVER - UNNAMED TRIBUTARY	3	3	3																
DOWER WABASH PUTNAM CO 512020810040 INB08GA_00 Byrk Branch and unnamed tributaries 2 3 3	PUTNAM C			_	Big Raccoon Creek						\perp	\perp	-	-	5A		\Box		$oldsymbol{oldsymbol{\sqcup}}$				\perp	
IOWER WABASH PARKE CO 51201081402 INBOBH_0 BIG RACCOON CREEK-FERNDALE 3 3 3 5 5 5 5 5 5 5	DI ITTO CO				Durch Darrach and conserved britten is	_					+-	+	\dashv		+		+++	\perp	+		$\vdash \vdash$	-+	+	
LOWER WABASH PARKE CO S1201081401 INB08H2_00 ROCKY FORK CREEK-LITTLE ROCKY FORK CREEK 2 2 3					'	_			+	_	+	+	+	-+	+ + +	+	+++	+	+		$\vdash \vdash$		++	
LOWER WABASH 5120208160070 INB08H3_T1006A 2 3 3 3						_				-	+ + -	+ +		-	+ + +	_	+ + +	-	+ +					
COMER WABASH \$12028130030 INB08H3_T1006B 2 3 3 3	TARRECO				NOCKT TORK CREEK ETTEE ROCKT TORK CREEK						+ +	+ +		_	+ + +	-	+ + +	-	+ +					
LOWER WABASH 5120208120040 INB08H3_T1006D 2 3 3 3						_						1	\dashv	-	 								+	
LOWER WABASH 5120208070010 INB08H3_T1006E 2 3 3 3		51	120208120040	INB08H3_T1006C																				
LOWER WABASH 5120208170060 INB08J3_03 3 5A 3 5A																								
LOWER WABASH INB08J5_T1004 2 3 3 0 <td></td> <td></td> <td></td> <td></td> <td></td> <td></td> <td></td> <td></td> <td></td> <td> _</td> <td>+</td> <td>+</td> <td><u> </u></td> <td></td> <td>+</td> <td>-</td> <td>+</td> <td></td> <td>\perp</td> <td></td> <td>\sqcup</td> <td></td> <td>+</td> <td></td>										_	+	+	<u> </u>		+	-	+		\perp		\sqcup		+	
LOWER WABASH INB08J5_T1004B 2 3 3 0 0 <t< td=""><td></td><td>51</td><td>120208170060</td><td></td><td></td><td>_</td><td></td><td></td><td></td><td></td><td>+-</td><td>+</td><td>5A</td><td></td><td>+</td><td></td><td>+++</td><td>\perp</td><td>+</td><td></td><td>$\vdash \vdash$</td><td>-+</td><td>+</td><td></td></t<>		51	120208170060			_					+-	+	5A		+		+++	\perp	+		$\vdash \vdash$	-+	+	
LOWER WABASH INB08J5_T1004C 2 3 3 0 0 0 0 0 0 0 0 0 0 0 0 0 0 0 0 0									+	-+	+-	++	++	-+	+	+	+++	+	+		\vdash		+	\longrightarrow
LOWER WABASH INB08J5_T1005 2 3 3 9 <td>+</td> <td>+</td> <td></td> <td>_</td> <td></td> <td></td> <td></td> <td></td> <td>+</td> <td>-</td> <td>+</td> <td>+ +</td> <td>+</td> <td>-</td> <td>+ + +</td> <td>-</td> <td>+++</td> <td>+</td> <td>+</td> <td></td> <td>\vdash</td> <td>- - - </td> <td>+</td> <td>\longrightarrow</td>	+	+		_					+	-	+	+ +	+	-	+ + +	-	+++	+	+		\vdash	- - - 	+	\longrightarrow
	+	-							1	_	+ +	+ +	++	-	+ + +	-	 	\dashv	+			+ + +	+ +	
LOWER WABASH				INB08J6_T1003					1 1		 	1 1	1 1		1			\top	1 1				1 1	
LOWER WABASH PARKE CO 51201081305 INB08J8_00 LITTLE RACCOON CREEK-WEISNER CREEK 2 5A 3 5A 5A 5A 5A 5A 5A 5A 5A	PARKE CO	51	1201081305	INB08J8_00	LITTLE RACCOON CREEK-WEISNER CREEK	2	5A	3					5A											
LOWER WABASH INB08K1_T1002 3 3 3 3 3 3 3 3 3 3 4 <td></td> <td></td> <td></td> <td></td> <td></td> <td>_</td> <td></td> <td></td> <td></td> <td></td> <td></td> <td>$\perp \perp$</td> <td>\bot</td> <td></td> <td></td> <td></td> <td></td> <td>\perp</td> <td>$\perp \Box$</td> <td></td> <td></td> <td></td> <td>\bot</td> <td></td>						_						$\perp \perp$	\bot					\perp	$\perp \Box$				\bot	
LOWER WABASH INB08K1_T1003 3 3 3 3 3 3 3 3 3 3 3 3 3 3 3 3 3 3 3						_					+-	+-+	+		+		+++	_	+		$\vdash \vdash$	-+	+	

BASII		HYDROLOGIC UNIT CODE	ASSESSMENT UNIT ID	ASSESSMENT UNIT NAME		RECORSO MODE
LOWER WABASH			INB08K1_T1005		3 3 3 3 3 3 3 3 3 3 3 3 3 3 3 3 3 3 3 3	
LOWER WABASH			INB08K1_T1005A INB08K1 T1006		3 3 3 3	
LOWER WABASH		51201081501	INB08K3_00	LEATHERWOOD CREEK-CAT CREEK	3 3 3	-
LOWER WABASH		51201081502	INB08K4_00	LEATHERWOOD CREEK-ROCKY RUN	3 3 3	
LOWER WABASH	Н		INB08M2_T1004		3 3 3	
LOWER WABASH			INB08M2_T1004A		3 3 3	
LOWER WABASH			INB08M2_T1004B		3 3 3	
LOWER WABASH			INB08P1058_00	HADLEY LAKE	3 3 3 3	
LOWER WABASH		5120108030020 5120108030090	INB08P1059_00 INB08P1060 00	PURDUE UNIVERSITY POND KATES LAKE	3 3 3 3	
LOWER WABASH		5120108070010	INB08P1061 00	DESMOND ABLE LAKE	3 3 3	-
LOWER WABASH		5120108070010	INB08P1062_00	SHAWNEE LAKE	3 3 3	
LOWER WABASH		5120108080010	INB08P1063_00	SCOTT POND	3 3 3	
LOWER WABASH		5120108090040	INB08P1064_00	COLLETT POND	3 3 3	
LOWER WABASH			INB08P1065_00	CHEW LAKE	3 3 3	
LOWER WABASH		5120108180060 5120108160110	INB08P1066_00 INB08P1067_00	LAKEVIEW ESTATES LAKE CECIL M. HARDEN RESERVOIR	3 3 3 3 5B 5B 5B	
LOWER WABASH			INB08P1067_00	MORRISON LAKE	3 3 56 58 58 58 58 58 58 58 58 58 58 58 58 58	
LOWER WABASH			INB08P1069 00	WAVELAND LAKE	3 3 2	
LOWER WABASH			INB08P1070_00	C MOORE LAKE	3 3 3	
LOWER WABASH	H PARKE CO	5120108170020	INB08P1071_00	ROCKY FORK LAKE	3 3 3	
LOWER WABASH		5120108170040	INB08P1072_00	CASE LAKE	3 3 3	
LOWER WABASH			INB08P1073_00	MC DONALD LAKE	3 3 3	
LOWER WABASH		5120108080020	INB08P1074_00	HILL LAKE HARRISON LAKE	3 3 3 3	
LOWER WABASH		5120108100040 5120108100080	INB08P1075_00 INB08P1076_00	TWIN LAKES CAMP LAKE (WEST)	3 3 3 3	
LOWER WABASH		5120108100080	INB08P1077_00	TWIN LAKES CAMP LAKE (EAST)	3 3 3 3	
LOWER WABASH		5120108180060	INB08P1078_00	LITTLE RACCOON LAKE NO. 2-D	3 3 3	
LOWER WABASH	H PARKE CO	5120108180060	INB08P1079_00	ROCKVILLE LAKE	3 3 2	
LOWER WABASH		5120108180030	INB08P1080_00	LITTLE RACCOON LAKE NO. 12-B	3 3 3	
LOWER WABASH		5120108180040	INB08P1081_00	LITTLE RACCOON LAKE NO. 14	3 3 3	
LOWER WABASH		5120108180050	INB08P1082_00	LITTLE RACCOON LAKE NO. 3	3 3 3	
LOWER WABASH		5120108180050 5120108180070	INB08P1083_00 INB08P1084_00	LITTLE RACCOON LAKE NO. 16 LITTLE RACCOON LAKE NO. 17	3 3 3 3	
LOWER WABASH		5120108180070	INB08P1085 00	LITTLE RACCOON LAKE NO. 18	3 3 3	
LOWER WABASH		5120108180070	INB08P1086_00	LITTLE RACCOON LAKE NO. 22	3 3 3	
LOWER WABASH	H PARKE CO	5120108180080	INB08P1087_00	LITTLE RACCOON LAKE NO. 1	3 3 3	
LOWER WABASH		5120108180070	INB08P1088_00	LITTLE RACCOON LAKE NO. 21	3 3 3	
LOWER WABASH		5120108170010	INB08P1089_00	CURTIS LAKE NO. 2	3 3 3	
LOWER WABASH		5120108170030 5120108170030	INB08P1090_00 INB08P1091_00	ROBERT CROWDER LAKE ARTHUR J. TARLOR LAKE	3 3 3 3 3 3 3 3 3 3 3 3 3 3 3 3 3 3 3 3	
LOWER WABASH		5120109170030	INB0971 01	JORDAN CREEK	2 2 3	
LOWER WABASH		51201090701	INB0971_T1001	JORDAN CREEK - UNNAMED TRIBUTARY	3 3 3	
LOWER WABASH	H WARREN CO	5120109080010	INB0971_T1002	LEAK DITCH	3 3 3	
LOWER WABASH		51201090702	INB0972_01	LITTLE CREEK	3 3 3	
LOWER WABASH		51201090702	INB0972_T1001	LITTLE CREEK - UNNAMED TRIBUTARY	3 3 3	
LOWER WABASH		51201090702 51201090702	INB0972_T1002 INB0972_T1003	LITTLE CREEK - UNNAMED TRIBUTARY LITTLE CREEK - UNNAMED TRIBUTARY	3 3 3 3 3 3 3 3 3 3 3 3 3 3 3 3 3 3 3 3	
LOWER WABASH		51201090702	INB0972_11003 INB0973 01	VERMILLION RIVER, MIDDLE BRANCH NORTH RIVER	3 3 3 3	
LOWER WABASH		51201090703	INB0973_02	VERMILLION RIVER, MIDDLE BRANCH NORTH RIVER	3 3 3	
LOWER WABASH		51201090703	INB0973_03	VERMILLION RIVER, MIDDLE BRANCH NORTH RIVER	3 3 3	
LOWER WABASH		51201090704	INB0974_01	JORDAN CREEK	3 3 3	
LOWER WABASH		51201090704	INB0974_T1001	JORDAN CREEK- UNNAMED TRIBUTARY	3 3 3	
LOWER WABASH		51201090704	INB0974_T1002	JORDAN CREEK - UNNAMED TRIBUTARY	3 3 3	
LOWER WABASH		51201090704 51201090704	INB0974_T1003 INB0974_T1004	JORDAN CREEK - UNNAMED TRIBUTARY JORDAN CREEK - UNNAMED TRIBUTARY	3 3 3 3 3 3 3 3 3 3 3 3 3 3 3 3 3 3 3 3	
LOWER WABASH		51201090704	INB0974_11004 INB0981 01	VERMILLION RIVER, MIDDLE BRANCH NORTH FORK	3 3 3 3	
LOWER WABASH		51201090801	INB0981_01	VERMILLION RIVER, MIDDLE BRANCH NORTH RIVER - UNNAMED TRIBUTARY	3 3 3 3	
LOWER WABASH		51201090801	INB0981_T1002	VERMILLION RIVER, MIDDLE BRANCH NORTH RIVER - UNNAMED TRIBUTARY	3 3 3	
LOWER WABASH		51201090801	INB0981_T1003	VERMILLION RIVER, MIDDLE BRANCH NORTH RIVER - UNNAMED TRIBUTARY	3 3 3	
LOWER WABASH		51201090801	INB0981_T1004	VERMILLION RIVER, MIDDLE BRANCH NORTH FORK - UNNAMED TRIBUTARY	3 3 3	
LOWER WABASH		51201090801	INB0981_T1005	VERMILLION RIVER, MIDDLE BRANCH NORTH FORK - UNNAMED TRIBUTARY	3 3 3	
LOWER WABASH		51201090902 51201090902	INB0992_01 INB0992_T1001	STONEY CREEK STONEY CREEK - UNNAMED TRIBUTARY	3 3 3 3 3 3 3 3 3 3 3 3 3 3 3 3 3 3 3 3	
LOWER WABASH		51201090902		STONEY CREEK - UNNAMED TRIBUTARY STONEY CREEK - UNNAMED TRIBUTARY	3 3 3 3	

BASIN	COUNTY	HYDROLOGIC UNIT CODE	ASSESSMENT UNIT ID	ASSESSMENT UNIT NAME	/,	Suricity see	St.	Sell Marie	A STATE OF THE PARTY OF THE PAR	Solico So				SOLICON SOLICON SOLICON		LEE LES		di zur	4	S. Life to the control of the contro
LOWER WABASH	WARREN CO	51201090902	_	STONEY CREEK - UNNAMED TRIBUTARY	3		3			_		\vdash								
LOWER WABASH	WARREN CO	51201090902	INB0992_T1004	STONEY CREEK - UNNAMED TRIBUTARY	_	3	3	\vdash		-		\vdash						-		
LOWER WABASH LOWER WABASH	WARREN CO VERMILLION CO	51201090903 51201090905	INB0993_01 INB0995_01	STONEY CREEK VERMILLION RIVER	3	3	3	\vdash					+				+ +	+		
LOWER WABASH	VERMILLION CO	51201090905	INB0995 T1001	VERMILLION RIVER - UNNAMED TRIBUTARY	2		3													
LOWER WABASH	VERMILLION CO	51201090905	INB0995_T1002	VERMILLION RIVER - UNNAMED TRIBUTARY	2	3	3													
LOWER WABASH	VERMILLION CO	51201090906	INB0996_01	VERMILLION RIVER	3	3	3													
LOWER WABASH	VERMILLION CO	51201090907	INB0997_01	VERMILLION RIVER	_	5A	3	\sqcup			5A				5A					
LOWER WABASH	VERMILLION CO	51201090907	INB0997_T1001	WHIPORWILL BRANCH	3	5A	3			_	5A	\vdash								
LOWER WABASH LOWER WABASH	VERMILLION CO	51201090907	INB0997_T1002 INB0997_T1003	VERMILLION RIVER - UNNAMED TRIBUTARY	3	5A 5A	3	\vdash	- - - 	-	5A 5A	\vdash	++-		- 		+ + -	1		
LOWER WABASH	VERMILLION CO	51201090907	INB0997 T1004	VERMILLION RIVER - UNNAMED TRIBUTARY	3	5A	3				5A									
LOWER WABASH			INB0997_T1005		3	5A	3				5A									
LOWER WABASH	PARKE CO	51201081605	INB0G5_03A	WABASH RIVER - UNNAMED TRIBUTARY	3	3	3													
LOWER WABASH	CLINTON CO	51201100101	INB1011_02	SUGAR CREEK	_	3	3	$\sqcup \!\!\! \perp$	\bot		+	$\vdash \vdash$	5A		\bot		\bot			
LOWER WABASH	CLINTON CO	51201100101	INB1011_03	SUGAR CREEK, SOUTH BRANCH	3		3	$\vdash \vdash$	+	_	+	$\vdash \vdash$	+	\vdash	$\overline{}$		+	-		
LOWER WABASH LOWER WABASH	CLINTON CO CLINTON CO	51201100101 51201100101	INB1011_04 INB1011_05	PICKARD DITCH MALLOTT DITCH	3		3	\vdash	- - - 	+	+ + -	 	+	\vdash	- - - 	+	+ +	+	 	
LOWER WABASH	CLINTON CO	51201100101	INB1011_05	GODBY DITCH		3	-	\vdash		+			++-			-	+ +	1		
LOWER WABASH	CLINTON CO	51201100101	INB1011_07	LOUKS DITCH	_	3			 				 				+ +			
LOWER WABASH			INB1011_T1004B		5A	3	3						5A							
LOWER WABASH	CLINTON CO	51201100102	INB1012_04	SUGAR CREEK	2		3					oxdot								
LOWER WABASH	CLINTON CO	51201100102	INB1012_T1005	STOWERS DITCH	5A		3	\vdash					5A					-		
LOWER WABASH LOWER WABASH	CLINTON CO	51201100102 51201100102	INB1012_T1006	MCCLAMROCK DITCH	2		3	\vdash		_	+ + -	 	5A		- - - 	_	+ +	1		
LOWER WABASH	CLINTON CO CLINTON CO	51201100102	INB1012_T1007 INB1012_T1009	SCOTT WINCOOP DITCH GANGWER DITCH	2 2		3				+ + -	 	JA							
LOWER WABASH	CLINTON CO	51201100102	INB1012_T1010	SUGAR CREEK - UNNAMED TRIBUTARY	2		3						 					1		
LOWER WABASH	BOONE CO	51201100103	INB1013_03	MUD CREEK	2		3													
LOWER WABASH	CLINTON CO	51201100103	INB1013_04	SUGAR CREEK	_	3	3													
LOWER WABASH	BOONE CO	51201100103	INB1013_T1004	MUD CREEK	5A		3	\sqcup					5A							
LOWER WABASH	BOONE CO	51201100103	INB1013_T1005	PADGETT DITCH	5A	5A 3	3			_	5A	\vdash	5A							
LOWER WABASH LOWER WABASH	BOONE CO BOONE CO	51201100103 51201100103	INB1013_T1006 INB1013_T1007	SAMPLE DITCHE MUD CREEK - UNNAMED TRIBUTARY	5A	-	3				+ + -	 	5A							
LOWER WABASH	BOONE CO	51201100103	INB1013_T1008	OSBORN DITCH	3	3	3						3/1		 			1		
LOWER WABASH	BOONE CO	51201100103	INB1013_T1009	TITUS DITCH	3	3	3													
LOWER WABASH	BOONE CO	51201100103	INB1013_T1010	MUD DITCH - UNNAMED TRIBUTARY	3	3	3													
LOWER WABASH	BOONE CO	51201100103	INB1013_T1011	HARSHMAN DITCH			3	\vdash					 - - 					-		
LOWER WABASH LOWER WABASH	BOONE CO BOONE CO	51201100104 51201100104	INB1014_03 INB1014 T1003	BROWN'S WONDER CREEK HOSKINS DITCH	5A 5A		3	\vdash					5A 5A				+ +	+		
LOWER WABASH	BOONE CO	51201100104	INB1014_11003	ROSS DITCH	_		3		- - - 	-			5A				+ +	+		
LOWER WABASH	BOONE CO	51201100105	INB1015_03	SUGAR CREEK	_	5A	3				5A		5A							
LOWER WABASH	CLINTON CO	51201100105	_	DAVIS DITCH	5A	5A	3				5A		5A							
LOWER WABASH	BOONE CO	51201100105	INB1015_T1006	BARNES DITCH		5A		\sqcup			5A		5A							
LOWER WABASH	BOONE CO	51201100106	INB1016_03	REAGAN RUN		5A		$\vdash \vdash$	+		5A		+	\vdash	$\overline{}$		+	-		
LOWER WABASH LOWER WABASH	BOONE CO BOONE CO	51201100106 51201100106	INB1016_T1006 INB1016_T1007	TAYLOR DITCH WOODS DITCH	_	5A 5A	_	\vdash	- - - 	_	5A 5A		++-	\vdash	- - - 		++-	+	 	
LOWER WABASH	BOONE CO	51201100106	INB1016_T1007	SIMS RIGERS DITCH	_	5A			- - - 	+	5A 5A		+	\vdash	- - - 	\dashv	+ +	+	 	
LOWER WABASH	BOONE CO	51201100107	INB1017_02	SUGARC REEK	_	5A			- - -		5A		 				1 1	1	 	
LOWER WABASH	BOONE CO	51201100107	_	SUGAR CREEK	_	3														
LOWER WABASH	BOONE CO	51201100107	INB1017_T1003	HARR WILLS DITCH	_	3		\Box				\Box		\Box			$\perp \perp$			
LOWER WABASH	BOONE CO	51201100107	INB1017_T1004	SPRING CREEK		5A		\vdash	+++		5A	$\vdash \vdash$	+	$\vdash \vdash$	+	-	+	-		
LOWER WABASH LOWER WABASH	BOONE CO CLINTON CO	51201100108 51201100108	INB1018_03 INB1018 T1001	SUGAR CREEK BRUSH CREEK - UNNAMED TRIBUTARY	_	3		\vdash		-		\vdash	++-	\vdash	- - - 	_	+	+	 	
LOWER WABASH	BOONE CO	51201100108	_	BRUSH CREEK	_	3		\vdash	+++	+		 	++-	\vdash	+++	+	+	+	 	
LOWER WABASH	CLINTON CO	51201100201	INB1021_01	LITTLE POTATO CREEK	_	5A			- - -	\dashv	5A 5A		5A	\vdash	5A	\dashv	5A	1	 	
LOWER WABASH	CLINTON CO	51201100201	INB1021_T1001	NAGLE DITCH	_	3														
LOWER WABASH	MONTGOMERY CO	51201100202	INB1022_01	LYE CREEK	_	3		oxdot				$\perp \perp \Gamma$		oxdot			\perp			
LOWER WABASH	MONTGOMERY CO	51201100202	INB1022_02	LYE CREEK DRAIN	_	3		\vdash	+++			$\vdash \vdash$	+	$\vdash \vdash$	+	-	+	-		
LOWER WABASH LOWER WABASH	MONTGOMERY CO MONTGOMERY CO	51201100203 51201100203	INB1023_01 INB1023 T1001	LYE CREEK DRAIN LYE CREEK DRAIN		3		\vdash	- - - 	_	++-	\vdash	+	\vdash	- - - 		++-	+	 	
LOWER WABASH	MONTGOMERY CO	51201100203	INB1023_T1001	LYE CREEK DRAIN - UNNAMED TRIBUTARY	_	3		\vdash	- - -	_		\vdash	++-	\vdash	- - - 	-+	++-	+	 	
LOWER WABASH	MONTGOMERY CO	51201100204	INB1024_01	LYE CREEK	_	5A			- - -		5A		 			\neg	1	1		
LOWER WABASH	MONTGOMERY CO	51201100204	INB1024_T1001	LITTLE POTATO CREEK	2	3	3													
LOWER WABASH	BOONE CO	51201100301	INB1031_02	LITTLE SUGAR CREEK	_	3		oxdot	\bot			oxdot		oxdot			$\perp \perp \Box$			
LOWER WABASH	BOONE CO	51201100301		HIGGINS DITCH	_	3		\vdash	+++	_	+	$\vdash \vdash$	+	\vdash	+		+	+	+	
LOWER WABASH	BOONE CO	51201100301	INB1031_T1004	LITTLE SUGAR CREEK - UNNAMED TRIBUTARY	3	3	3													

BASIN	COUNTY	HYDROLOGIC UNIT CODE	ASSESSMENT UNIT ID	ASSESSMENT UNIT NAME		á	\$ 1	0t/ 21		, sed	Jel /	, get		o Com	AND A CEST	A SUE	steel /	i juntier	cides sur	12 12 12 12 12 12 12 12 12 12 12 12 12 1	
					\k_E	Strate St	Sale Sale	MATER !	And Spiller of State	gerer des	85 (10)	REE A	got morales	60 / 50 / 54 / 50 /	MIRHERTS AND ACTS	the city of the ci					LENE SHEET
LOWER WABASH	MONTGOMERY CO	51201100301	INB1031_T1005	LITTLE CREEK		3 3				\perp											
LOWER WABASH LOWER WABASH	MONTGOMERY CO MONTGOMERY CO	51201100302 51201100302	INB1032_01 INB1032_T1001	LITTLE SUGAR CREEK NEEDHAM BOOHER DITCH		3 5B 3 3		-		+	+	-			+++	5B			-		
LOWER WABASH	MONTGOMERY CO	51201100302	INB1032_T1001 INB1032_T1002	LITTLE SUGAR CREEK - UNNAMED TRIBUTARY		3 3				+ +					+			+ +			
LOWER WABASH	MONTGOMERY CO	51201100303	INB1033_01	SUGAR CREEK, WALNUT FORK		5A 5B					5A					5B					
LOWER WABASH	MONTGOMERY CO	51201100303	INB1033_01A	SUGAR CREEK, WALNUT FORK - UNNAMED TRIBUTARY	2	5A 5B	i l				5A					5B					
LOWER WABASH	BOONE CO	51201100303	INB1033_T1001	SUGAR CREEK, WALNUT FORK - UNNAMED TRIBUTARY		3 3				\perp					\perp						
LOWER WARASH	MONTGOMERY CO	51201100303	INB1033_T1002	SUGAR CREEK, WALNUT FORK - UNNAMED TRIBUTARY		5A 5B		+		+	5A				+++	5B		+ +			
LOWER WABASH LOWER WABASH	BOONE CO BOONE CO	51201100401 51201100401	INB1041_01 INB1041_02	PRAIRIE CREEK SHAW DITCH		3 3		+	 	+ +					+			+ +			
LOWER WABASH	BOONE CO	51201100401	INB1042_01	PRAIRIE CREEK		3 3		+		1 1								+ +			
LOWER WABASH	BOONE CO	51201100402	INB1042_T1005	DEER CREEK		3 3															
LOWER WABASH	BOONE CO	51201100403	INB1043_01	WOLF CREEK	2	3 3															
LOWER WABASH	BOONE CO	51201100403	INB1043_T1006	WOLF CREEK-DIXON CREEK		3 3															
LOWER WARASH	BOONE CO	51201100403	INB1043_T1007	WOLF CREEK - UNNAMED TRIBUTARY		3 3		_	+	+			\vdash		+	\dashv		+	_		
LOWER WABASH LOWER WABASH	BOONE CO BOONE CO	51201100404 51201100404	INB1044_01 INB1044 T1001	GOLDSBERRY CREEK SUGAR CREEK-GOLDSBERRY CREEK		5A 3		+	 	+	5A 5A	-	\vdash	\vdash	+	+		+ +	-	 	
LOWER WABASH	MONTGOMERY CO	51201100404	INB1044_11001	SUGAR CREEK		5A 3		_	 	+ +	5A			,	5A			+ +	+		
LOWER WABASH	CLINTON CO	51201100405	INB1045_T1001	WHITE CREEK		3 3															
LOWER WABASH	MONTGOMERY CO	51201100406	INB1046_01	SUGAR CREEK		5A 2					5A										
LOWER WABASH	MONTGOMERY CO	51201100406	INB1046_T1001	HAZEL CREEK		3 3				\perp					\perp						
LOWER WARASH	MONTGOMERY CO	51201100406	INB1046_T1002	HONEY CREEK		3 3		-		+		-			+				-		
LOWER WABASH LOWER WABASH	MONTGOMERY CO MONTGOMERY CO	51201100406 51201100406	INB1046_T1003 INB1046_T1004	SUGAR CREEK - UNNAMED TRIBUTARY SUGAR CREEK - UNNAMED TRIBUTARY		3 3		+	 	+ +					+			+ +			
LOWER WABASH	MONTGOMERY CO	51201100400	INB1040_11004	SUGAR CREEK		3 5B		+		+ +						5B					
LOWER WABASH	MONTGOMERY CO	51201100407	INB1047_T1003	SUGAR CREEK - UNNAMED TRIBUTARY		3 5B										5B					
LOWER WABASH	MONTGOMERY CO	51201100407	INB1047_T1004	SUGAR CREEK - UNNAMED TRIBUTARY	3	3 5B	i l									5B					
LOWER WABASH	FOUNTAIN CO	51201100501	INB1051_01	SUGAR MILL CREEK		3 3															
LOWER WABASH	MONTGOMERY CO	51201100501	INB1051_T1007	MCFARLAND DITCH		3 3		-		+		-			+				-		
LOWER WABASH LOWER WABASH	FOUNTAIN CO FOUNTAIN CO	51201100501 51201100501	INB1051_T1008 INB1051_T1009	SUGAR MILL CREEK - UNNAMED TRIBUTARY STILLWATER CREEK		3 3 5A 3		+-		+	5A	-			+	-		+ +	-		
LOWER WABASH	FOUNTAIN CO	51201100501	INB1051_T1010	STILLWATER CREEK - UNNAMED TRIBUTARY		5A 3		+		1 1	5A							+ +			
LOWER WABASH	FOUNTAIN CO	51201100501	INB1051_T1011	SUGAR CREEK - UNNAMED TRIBUTARY	2	3 3															
LOWER WABASH	FOUNTAIN CO	51201100502	INB1052_01	SUGAR MILL CREEK		5A 3					5A										
LOWER WABASH	FOUNTAIN CO	51201100502	INB1052_T1001	LICK BRANCH		5A 3		_	++-	\perp	5A	_									
LOWER WABASH LOWER WABASH	PARKE CO FOUNTAIN CO	51201100502 51201100502	INB1052_T1002 INB1052_T1003	WOLF CREEK BUFFALO CREEK		5A 3		+-		+	5A 5A	-			+	-		+ +	-		
LOWER WABASH	FOUNTAIN CO	51201100502	INB1052_11003	SUGAR MILL CREEK		5A 3		+		1 1	5A							+ +			
LOWER WABASH	FOUNTAIN CO	51201100503	INB1053_T1001	PANTHER CREEK		2 3															
LOWER WABASH	PARKE CO	51201100503	INB1053_T1002	GREEN CREEK		5A 3					5A										
LOWER WABASH	MONTGOMERY CO	51201100601	INB1061_01	BLACK CREEK		3 3		_		+					\perp						
LOWER WABASH LOWER WABASH	MONTGOMERY CO MONTGOMERY CO	51201100601 51201100601	INB1061_02 INB1061_T1001	BLACK CREEK BLACK CREEK - UNNAMED TRIBUTARY		3 3		+		+	_				+	+++		+ +			
LOWER WABASH	MONTGOMERY CO	51201100601	INB1061_T1001	BLACK CREEK - UNNAMED TRIBUTARY		3 3		+		+++		-						+++			
LOWER WABASH	MONTGOMERY CO	51201100601	INB1061_T1003	BLACK CREEK - UNNAMED TRIBUTARY		3 3			 	1					+			+ +			
LOWER WABASH	MONTGOMERY CO	51201100601	INB1061_T1004	BLACK CREEK - UNNAMED TRIBUTARY		3 3															
LOWER WABASH	MONTGOMERY CO	51201100601	INB1061_T1005	BLACK CREEK UNNAMED TRIBUTARY		3 3			+	+			\Box		\perp	\dashv		\bot			
LOWER WABASH	MONTGOMERY CO MONTGOMERY CO	51201100601	INB1061_T1006	BLACK CREEK - UNNAMED TRIBUTARY		3 3		+	 	+		-			+	\dashv		+			
LOWER WABASH LOWER WABASH	MONTGOMERY CO	51201100601 51201100602	INB1061_T1007 INB1062 01	BLACK CREEK - UNNAMED TRIBUTARY BLACK CREEK		3 3		-	 	+ +	+++	-			++	++		+ +			
LOWER WABASH	MONTGOMERY CO	51201100602	INB1062_T1001	BLACK CREEK - UNNAMED TRIBUTARY		3 3		+	 	+ +	++	_				++			+	 	
LOWER WABASH	MONTGOMERY CO	51201100602	INB1062_T1002	BLACK CREEK - UNNAMED TRIBUTARY		3 3															
LOWER WABASH	MONTGOMERY CO	51201100602		BLACK CREEK - UNNAMED TRIBUTARY		3 3				$\perp \perp$											
LOWER WARASH	MONTGOMERY CO	51201100603	INB1063_01	OFFIELD CREEK		3 3		_	+	+-	+	_	\vdash		++	\dashv		+	-		
LOWER WABASH LOWER WABASH	MONTGOMERY CO MONTGOMERY CO	51201100603 51201100604	INB1063_T1001 INB1064 01	OFFIELD CREEK - UNNAMED TRIBUTARY SUGAR CREEK		3 3 5A 5B		+	+ + +	+ +	5A	+		—	5A	5B		+	+	 	
LOWER WABASH	MONTGOMERY CO	51201100604	INB1064_01	SUGAR CREEK		2 5B		+	 	+ +	34	+			5A	5B		+ +		 	
LOWER WABASH	MONTGOMERY CO	51201100604	INB1064_T1001	DRY BRANCH		3 3															
LOWER WABASH	MONTGOMERY CO	51201100604	INB1064_T1002	MILL CREEK		5A 3					5A										
LOWER WABASH	MONTGOMERY CO	51201100604	INB1064_T1003	SUGAR CREEK - UNNAMED TRIBUTARY		5A 3			+	+	5A	_	\square		\bot	\rightarrow		+			
LOWER WABASH LOWER WABASH	MONTGOMERY CO MONTGOMERY CO	51201100604 51201100605	INB1064_T1004 INB1065_01	SUGAR CREEK - UNNAMED TRIBUTARY INDIAN CREEK		5A 3 3 3		+	+	+ +	5A				+			+	-		
LOWER WABASH	MONTGOMERY CO	51201100605	INB1065_01 INB1065_T1002	INDIAN CREEK INDIAN CREEK - UNNAMED TRIBUTARY		3 3		-	 	+ +	+++				++	++		+ +			
LOWER WABASH	MONTGOMERY CO	51201100605	INB1065_T1003	INDIAN CREEK - UNNAMED TRIBUTARY		3 3		_	 	+ +					+	+	-	+ +	+	 	
LOWER WABASH	MONTGOMERY CO	51201100605	INB1065_T1004	INDIAN CREEK - UNNAMED TRIBUTARY		3 3															
LOWER WABASH	MONTGOMERY CO	51201100606	INB1066_05	SUGAR CREEK	2	2 5B										5B					

	ASSESSMENT UNIT NAME							ST LE ST
LOWER WABASH MONTGOMERY CO 51201100606 INB1066_T1005	RATTLESNAKE CREEK	3	+		+	+		
LOWER WABASH MONTGOMERY CO 51201100606 INB1066_T1006 LOWER WABASH MONTGOMERY CO 51201100606 INB1066_T1007	KARNES CREEK COMPTON BRANCH	3 3	 		 	 		
LOWER WABASH PARKE CO 51201100607 INB1067_01	SUGAR CREEK	5B	5A		5A 5	iB I		
LOWER WABASH PARKE CO 51201100607 INB1067_02	SUGAR CREEK	5B			5	iB .		
LOWER WABASH PARKE CO 51201100607 INB1067_T1001	KELLER BRANCH	3						
LOWER WABASH PARKE CO 51201100607 INB1067_T1002	WAPALO CREEK	3						
LOWER WABASH PARKE CO 51201100607 INB1067_T1003	SUGAR CREEK - UNNAMED TRIBUTARY	3	+	 	+	+		
LOWER WABASH PARKE CO 51201100608 INB1068_01	RUSH CREEK	3		5A 5A	 	 		
LOWER WABASH PARKE CO 51201100608 INB1068_T1001 LOWER WABASH PARKE CO 51201100609 INB1069_01	RUSH CREEK, EAST FORK SUGAR CREEK	5B		JA	5A 5	iR I		
LOWER WABASH PARKE CO 51201100609 INB1069 T1001	ROARING CREEK	3			1 1 1			
LOWER WABASH PARKE CO 51201100609 INB1069_T1002	SUGAR CREEK - UNNAMED TRIBUTARY	3						
LOWER WABASH PARKE CO 51201100609 INB1069_T1003	SUGAR CREEK - UNNAMED TRIBUTARY	3						
LOWER WABASH PARKE CO 51201100609 INB1069_T1004	SUGAR CREEK - UNNAMED TRIBUTARY	3	+	\longrightarrow	+	+		
LOWER WABASH PARKE CO 51201100609 INB1069_T1005 LOWER WABASH BOONE CO 5120110020050 INB10P1017 00	SUGAR CREEK - UNNAMED TRIBUTARY	3	+ + + -	- - - 	+ + + +	 	- - - -	+
LOWER WABASH BOONE CO 5120110020050 INB10P1017_00 LOWER WABASH MONTGOMERY CO 5120110050040 INB10P1018 00	OXIDATION POND SPORTSMAN CLUB LAKE	3	 	- - - - - - - - - 	+ + + +	+ + + +	 	+ -
LOWER WABASH MONTGOMERY CO 5120110050070 INB10P1019 00	HOLIDAY, LAKE	3	 	- -	 	 	 	+ -
LOWER WABASH MONTGOMERY CO 5120110050090 INB10P1020_00	SHADES POND	3			 			
LOWER WABASH FOUNTAIN CO 5120110060010 INB10P1021_00	SUGAR MILL LAKE	3						
LOWER WABASH FOUNTAIN CO 5120110060040 INB10P1022_00	NORTH HEMLOCK LAKE	3						
LOWER WABASH FOUNTAIN CO 5120110060040 INB10P1023_00	SOUTH HEMLOCK LAKE	3						
LOWER WABASH FOUNTAIN CO 5120110060050 INB10P1024_00 LOWER WABASH MONTGOMERY CO 5120110050070 INB10P1025_00	PAINTER LAKE ALAMO CONSERVATION CLUB LAKE	3 3	 		 	 		
LOWER WABASH PARKE CO 5120110060090 INB10P1026 00	CAMP WEE-AH-POH-KO LAKE	3						
LOWER WABASH VERMILLION CO 51201110102 INB1112_01	LICK RUN	3						
LOWER WABASH VERMILLION CO 51201110104 INB1114_01	CRABAPPLE CREEK	3						
LOWER WABASH VERMILLION CO 51201110301 INB1131_03	COAL CREEK	3						
LOWER WABASH VERMILLION CO 51201110301 INB1131_T1003	COAL CREEK - UNNAMED TRIBUTARY	3						
LOWER WABASH VERMILLION CO 51201110301 INB1131_T1004 LOWER WABASH VERMILLION CO 51201110302 INB1132_01	COAL CREEK - UNNAMED TRIBUTARY BROUILLETTS CREEK	3	+ + + +		+ + + +	++++		
LOWER WABASH VERMILLION CO 51201110302 INB1132_T1001	BROUILLETTS CREEK - UNNAMED TRIBUTARY	3			 	 		
LOWER WABASH VERMILLION CO 51201110302 INB1132_T1002	BROUILLETTS CREEK - UNNAMED TRIBUTARY	3						
LOWER WABASH VERMILLION CO 51201110302 INB1132_T1003	BROUILLETTS CREEK - UNNAMED TRIBUTARY	3						
LOWER WABASH VERMILLION CO 51201110302 INB1132_T1004	LITTLE CREEK	3						
LOWER WABASH VERMILLION CO 51201110302 INB1132_T1005	LITTLE CREEK - UNNAMED TRIBUTARY	3			 			
LOWER WABASH VERMILLION CO 51201110302 INB1132_T1006 LOWER WABASH VERMILLION CO 51201110302 INB1132_T1006A	LITTLE CREEK - UNNAMED TRIBUTARY LITTLE CREEK - UNNAMED TRIBUTARY	3 3	 		 	 		
LOWER WABASH VERMILLION CO 51201110302 INB1132 T1007	LITTLE CREEK - UNNAMED TRIBUTARY	3	1 1 1					
LOWER WABASH VERMILLION CO 51201110303 INB1133_01	BROUILLETS CREEK	3						
LOWER WABASH VERMILLION CO 51201110303 INB1133_02	BROUILLETTS CREEK	3						
LOWER WABASH VERMILLION CO 51201110303 INB1133_02A	BROUILLETTS CREEK - UNNAMED TRIBUTARY	3						
LOWER WABASH VERMILLION CO 51201110303 INB1133_02B LOWER WABASH VERMILLION CO 51201110303 INB1133_02C	BROUILLETTS CREEK - UNNAMED TRIBUTARY BROUILLETTS CREEK - UNNAMED TRIBUTARY	3 3	 		+ + + +	+++	 	
LOWER WABASH VERMILLION CO 51201110303 INB1133 T1001	BROUILLETTS CREEK - UNNAMED TRIBUTARY BROUILLETTS CREEK - UNNAMED TRIBUTARY	3	 		+ + +	+ + + +	 	
LOWER WABASH VIGO CO 51201110303 INB1133_T1003	SALT CREEK	3	 	 	 	 	 	
LOWER WABASH VERMILLION CO 51201110303 INB1133_T1004	BROUILLETTS CREEK - UNNAMED TRIBUTARY	3						
LOWER WABASH VERMILLION CO 51201110303 INB1133_T1004A	BROUILLETTS CREEK - UNNAMED TRIBUTARY	3						
LOWER WABASH CLAY CO 51201110401 INB1141_01	OTTER CREEK	3	4A	-+-+	+	+	+	
LOWER WABASH CLAY CO 51201110402 INB1142_01 LOWER WABASH CLAY CO 51201110402 INB1142_01A	OTTER CREEK, NORTH BRANCH OTTER CREEK, NORTH BRANCH - UNNAMED TRIBUTARY	3	4A 4A	- - - 	+ + + +	 	- - - -	
LOWER WABASH CLAY CO 51201110402 INB1142_01A LOWER WABASH CLAY CO 51201110402 INB1142_01B	OTTER CREEK, NORTH BRANCH - UNNAMED TRIBUTARY OTTER CREEK, NORTH BRANCH - UNNAMED TRIBUTARY	3	4A 4A	+++	+ + + +	++++	 	
LOWER WABASH CLAY CO 51201110402 INB1142_01C	OTTER CREEK, NORTH BRANCH - UNNAMED TRIBUTARY	3	4A		 	 	 	
LOWER WABASH PARKE CO 51201110402 INB1142_T1001	EBENEZER CREEK	3	4A					
LOWER WABASH PARKE CO 51201110402 INB1142_T1002	BRANCH CUT CREEK	3	\Box			\bot \bot \bot \bot		
LOWER WABASH CLAY CO 51201110402 INB1142_T1003	ORCHARD RUN	3	4A	-+-+	+	+	+	
LOWER WABASH CLAY CO 51201110402 INB1142_T1004 LOWER WABASH CLAY CO 51201110402 INB1142_T1005	DIAMOND CREEK GREEN BROOK - BLUE BROOK	3 3	4A 4A	- - - 	+ + + +	+++	 	
LOWER WABASH VIGO CO 51201110402 INB1142_11005	OTTER CREEK, NORTH BRANCH	3	4A 4A	- 	+ + +	- - - 	- - - - - - - - - - 	
LOWER WABASH VIGO CO 51201110403 INB1143_T1001	LITTLE CREEK	3	4A	 	 	 	 	
LOWER WABASH VIGO CO 51201110403 INB1143_T1001A	LITTLE CREEK - UNNAMED TRIBUTARY	3	4A					
LOWER WABASH VIGO CO 51201110403 INB1143_T1002	OTTER CREEK, NORTH BRANCH - UNNAMED TRIBUTARY	3	4A					
LOWER WABASH VIGO CO 51201110404 INB1144_01	SULPHER CREEK	3	4A	-+-+	+	+	+	
LOWER WABASH VIGO CO 51201110404 INB1144_T1001 LOWER WABASH VIGO CO 51201110404 INB1144_T1001A	SULPHUR CREEK - UNNAMED TRIBUTARY SULPHUR CREEK - UNNAMED TRIBUTARY	3 3	4A 4A	- - - 	+ + + +	+++	 	

BASIN	COUNTY	HYDROLOGIC UNIT CODE	ASSESSMENT UNIT ID	ASSESSMENT UNIT NAME	/		St S	St. Property of	tel suppor	Sound of Section 1	get of	\$ 550 LOI	RELECT.	adi no ne di di	Strate of the st		A LEAN TO	25 40 4		THE STATE OF THE S	SA TO THE STATE OF	i displication
LOWER WABASH LOWER WABASH	VIGO CO VIGO CO	51201110404 51201110405	INB1144_T1002 INB1145 01	SULPHER CREEK - UNNAMED TRIBUTARY OTTER CREEK	2	2 4A	3	+	_	+	+	4A	+	+								
LOWER WABASH	VIGO CO	51201110405	INB1145_01 INB1145_T1001	SWOPE DITCH	2	4A	3		_	++-	+ +	4A 4A	+		-		+ +					
LOWER WABASH	VIGO CO	51201110405	INB1145_T1002	OTTER CREEK - UNNAMED TRIBUTARY	2		3				1 1	4A										
LOWER WABASH	VIGO CO	51201110406	INB1146_01	OTTER CREEK	2	4A	3					4A										
LOWER WABASH	VIGO CO	51201110406	INB1146_02	OTTER CREEK	3	4A	3	+		+	+	4A					-					
LOWER WABASH LOWER WABASH	VIGO CO CLAY CO	51201110406 51201110406	INB1146_03 INB1146_T1001	OTTER CREEK OTTER CREEK - UNNAMED TRIBUTARY	5A	4A 4A	3		-	+	+	4A 4A	+	+ + +	_	 	+	+++	5A	+ + + +		
LOWER WABASH	VIGO CO	51201110400	INB1153 01	SUGAR CREEK	5A		3			+ +	+ +	7//		5A		 				1 1 1 1		
LOWER WABASH	VIGO CO	51201110605	INB1153_T1001	SUGAR CREEK - UNNAMED TRIBUTARY	3	3	3															
LOWER WABASH	VIGO CO	51201110605	INB1153_T1002	SUGAR CREEK - UNNAMED TRIBUTARY	3	3	3															
LOWER WABASH	VIGO CO	51201110605	INB1153_T1003	SUGAR CREEK - UNNAMED TRIBUTARY	3	3	3	+	_	+	+			+			+	\perp				
LOWER WABASH LOWER WABASH	VIGO CO VIGO CO	51201110605 51201110504	INB1153_T1004 INB1154 01	SUGAR CREEK - UNNAMED TRIBUTARY LITTLE SUGAR CREEK, WEST	3	3 3	3		_	++-	+		+				+ +			+ + + +		
LOWER WABASH	VIGO CO	51201110504	INB1154_01A	LITTLE SUGAR CREEK, WEST - UNNAMED TRIBUTARY	3	3	3			+ +	+ +	+	+	+ + -			† †	++	\dashv	 		
LOWER WABASH	VIGO CO	51201110504	INB1154_01B	LITTLE SUGAR CREEK, WEST - UNNAMED TRIBUTARY	3	3	3															
LOWER WABASH	VIGO CO	51201110504	INB1154_02	SUGAR CREEK	2	3				+	\perp	\perp	\perp	 		+	$\perp \perp$	\perp		+		\perp
LOWER WABASH LOWER WABASH	VIGO CO VIGO CO	51201110504 51201110504	INB1154_03 INB1154_T1001	SUGAR CREEK LITTLE SUGAR CREEK, EAST	5A	-	3	+ +	-	+ +	+	+	+	5A		 	++		_	+ + + +		
LOWER WABASH	VIGO CO	51201110504	INB1154_11001 INB1154_T1001A	LITTLE SUGAR CREEK, EAST		3			-+	++-	+ +	++	+	++	_	 	++	++	+	+ + + +	+	
LOWER WABASH	VIGO CO	51201110504	INB1154_T1002	WOLF CREEK	3		3													 		
LOWER WABASH	VIGO CO	51201110504	INB1154_T1003	LITTLE SUGAR CREEK - UNNAMED TRIBUTARY	3	3	3															
LOWER WABASH	PARKE CO	51201110601	INB1161_01	SPRING CREEK	2		3			+	+											
LOWER WABASH LOWER WABASH	PARKE CO PARKE CO	51201110601 51201110601	INB1161_T1001 INB1161_T1002	SPRING CREEK - UNNAMED TRIBUTARY SPRING CREEK - UNNAMED TRIBUTARY	2		3	-	-	+	+		_	+ + +			+ +		-			
LOWER WABASH	VIGO CO	51201110601	INB1161_11002	COAL CREEK		3	3		_	++-	+ +		+			+ + +	+ +	++		+ + + +		
LOWER WABASH	VIGO CO	51201110602	INB1162_01A	COAL CREEK - UNNAMED TRIBUTARY	3		3				1 1											
LOWER WABASH	VIGO CO	51201110602	INB1162_T1001	COAL CREEK - UNNAMED TRIBUTARY	_		3															
LOWER WABASH	VIGO CO	51201110602	INB1162_T1002	COAL CREEK - UNNAMED TRIBUTARY	_	3	3	+ +		+	+		_				1					
LOWER WABASH LOWER WABASH	VIGO CO VIGO CO	51201110602 51201110602	INB1162_T1003 INB1162_T1004	COAL CREEK - UNNAMED TRIBUTARY COAL CREEK, NORTH	2	3 3	3		_	+	+						 					
LOWER WABASH	VIGO CO	51201110603	INB1163 01	LOST CREEK	3	3	3		_	++-	+ +						1 1					-
LOWER WABASH	VIGO CO	51201110603	INB1163_01A	LOST CREEK - UNNAMED TRIBUTARY	3	3	3															
LOWER WABASH	VIGO CO	51201110603	INB1163_T1001	LOST CREEK - UNNAMED TRIBUTARY	3	3	3															
LOWER WABASH	VIGO CO	51201110603	INB1163_T1002	LOST CREEK, SOUTH FORK	3	3	3	+ +	_	+	+ +		-	1 1			 					
LOWER WABASH LOWER WABASH	VIGO CO VIGO CO	51201110603 51201110603	INB1163_T1003 INB1163_T1003A	LITTLE LOST CREEK LITTLE LOST CREEK - UNNAMED TRIBUTARY	3	3 3	3			+	+ +						+ +	+++		+ + + +		
LOWER WABASH	VIGO CO	51201110406	INB1164_01	WABASH RIVER	5A		5B				1 1	4A			5A	5B				1 1 1 1		
LOWER WABASH	VIGO CO	51201110406	INB1164_01A	WABASH AND ERIE CANAL	3	3	3															
LOWER WABASH	VIGO CO	51201110604	INB1164_02	WABASH RIVER	5A		5B			+	+	4A			5A	5B	\perp			4	3	
LOWER WABASH LOWER WABASH	VIGO CO VIGO CO	51201110604 51201110604	INB1164_02A INB1164_02B	WABASH RIVER - UNNAMED TRIBUTARY WABASH RIVER - UNNAMED TRIBUTARY		3			_	+	+						 					
LOWER WABASH	VIGO CO	51201110604		SALT CREEK, SOUTH	_	3			_	++-	+ +		+				+ +					-
LOWER WABASH	VIGO CO	51201110604	_	WABASH RIVER - UNNAMED TRIBUTARY	_	3																
LOWER WABASH	VIGO CO	51201110604	INB1164_T1002A	WABASH RIVER - UNNAMED TRIBUATRY	_	3					$\bot \bot$	\bot \bot \bot										
LOWER WABASH	VIGO CO	51201110604	INB1164_T1003	WABASH AND ERIE CANAL		3		+	-+	+	+	4A	_	+	F.4		\vdash	+		 	,	
LOWER WABASH LOWER WABASH	VIGO CO VIGO CO	51201110605 51201110605	INB1165_03 INB1165_03A	WABASH RIVER WABASH RIVER - UNNAMED TRIBUTARY		4A 3			- -	+ +	+ +	4A	+	+ + -	5A	5B	++	++	_	4		+
LOWER WABASH	VIGO CO	51201110605	INB1165_03B	WABASH RIVER - UNNAMED TRIBUTARY	_	3			+	+ +	+ +	++	_	+ + +		 	+	++		 		
LOWER WABASH	VIGO CO	51201110605	INB1165_T1001	WABASH RIVER - UNNAMED TRIBUTARY	_	3																
LOWER WABASH	VIGO CO	51201110605	INB1165_T1002	WABASH RIVER - UNNAMED TRIBUTARY	_	3				+	+	\perp		+			$\perp \perp$			 		
LOWER WABASH LOWER WABASH	VIGO CO VIGO CO	51201110605 51201110701	INB1165_T1003 INB1171 01	WABASH RIVER - UNNAMED TRIBUTARY HONEY CREEK	_	3		+ +	-	+ +	+	+	+	+		+	++		_	+ + + +		
LOWER WABASH	VIGO CO VIGO CO	51201110701	INB1171_01 INB1171_01A	HONEY CREEK - UNNAMED TRIBUTARY	_	3		+ +	-+	++-	+	++	+	+ + -	_	 	++	+	+	+ + +	++	
LOWER WABASH	CLAY CO	51201110701	INB1171_T1001	HONEY CREEK - UNNAMED TRIBUTARY		3	_			+ +	+ +	+		 			\dagger		\dashv	 		
LOWER WABASH	CLAY CO	51201110701	INB1171_T1001A	HONEY CREEK - UNNAMED TRIBUTARY	_	3																
LOWER WABASH	CLAY CO	51201110701	INB1171_T1001B	HONEY CREEK - UNNAMED TRIBUTARY		3		+	-	+	+	++	+	+		+	\vdash	\perp	-	 		
LOWER WABASH LOWER WABASH	CLAY CO CLAY CO	51201110701 51201110701	INB1171_T1001C INB1171_T1001D	HONEY CREEK - UNNAMED TRIBUTARY HONEY CREEK - UNNAMED TRIBUTARY		3 3			-+	++	++	++	+	+	_	 	++	+	-	+ + + +	+	
LOWER WABASH	VIGO CO	51201110701	INB1171_T10010	HONEY CREEK - UNNAMED TRIBUTARY		3			-	+ +	+ +	+	+	+ + +		 	+ +	++	-	+ + + +	+ + -	_
LOWER WABASH	CLAY CO	51201110701	INB1171_T1002A	HONEY CREEK - UNNAMED TRIBUTARY	_	3					<u> </u>									<u> </u>		
LOWER WABASH	CLAY CO	51201110701	INB1171_T1002B	HONEY CREEK - UNNAMED TRIBUTARY	_	3																
LOWER WABASH	VIGO CO	51201110702	INB1172_01	HONEY CREEK	_	3			$-\!\!\!\!+\!\!\!\!\!-$	+	+	\perp		+		+	\vdash	\perp				
LOWER WABASH LOWER WABASH	VIGO CO VIGO CO	51201110702 51201110702	INB1172_02 INB1172_T1001	WABASH AND ERIE CANAL HONEY CREEK - UNNAMED TRIBUTARY	_	3			-+	+	++	++	-	+		+	+	+		+ + + +		_
LOWER WABASH	V100 C0	01201110/02	INB1172_T1001	PIONE CHEEK ON WINDOWN INDOVIANT	_	3				+ +	+ +	+		+ + +			+	++	-		+ +	

BASIN	COUNTY	HYDROLOGIC UNIT CODE	ASSESSMENT UNIT ID		/,	Sur Red	St July Co	Schreit M.	est pu	d Solitor	disduit disduit	O O O O O O O O O O O O O O O O O O O		REI CON	adt angri	A COLUMN TO THE PROPERTY OF TH	AL MERCES	String of String	PARTIES PROPERTY OF THE PROPER	LES SES		ES PARS	AN SEE SEE SEE SEE SEE SEE SEE SEE SEE SE	a de la	, Jadyod
LOWER WABASH	VIGO CO	51201110702	INB1172_T1003	HONEY CREEK - UNNAMED TRIBUTARY	3	3	3					-			+			+	-	\vdash					
LOWER WABASH LOWER WABASH	VIGO CO	51201110703	INB1172_T1004 INB1173 01	PAINT MILL LAKE OUTLET TRIBUTARY	3	3	3							_		+ +	+								_
LOWER WABASH	VIGO CO	51201110703	INB1173_01A	PAINT MILL CREEK INLET	_	3	3																		_
LOWER WABASH	VIGO CO	51201110703	INB1173_01B	PAINT MILL CREEK INLET	3	3	3																		
LOWER WABASH	VIGO CO	51201110703	INB1173_T1001	ISREAL LAKE OUTLET	3	3	3																		
LOWER WABASH	VIGO CO	51201110703	INB1173_T1001A	LAKE NOJI INLET	3	3	3									_									
LOWER WABASH LOWER WABASH	VIGO CO VIGO CO	51201110703 51201110703	INB1173_T1002 INB1173_T1002A	PAINT MILL CREEK - UNNAMED TRIBUTARYTRIBUTARY PAINT MILL CREEK - UNNAMED TRIBUTARY	3	3	3		\vdash			-	+ +	+-	+	+	-	+	-	\vdash					
LOWER WABASH	VIGO CO	51201110703	INB1173_T1002A	PAINT MILL CREEK - UNNAMED TRIBUTARY	3	3	3																		
LOWER WABASH	VIGO CO	51201110704	INB1174_01	HONEY CREEK	2	3	3																		
LOWER WABASH	VIGO CO	51201110704	INB1174_02	HONEY CREEK	2	5A	3						5A												
LOWER WABASH	VIGO CO	51201110704	INB1174_T1001	LITTLE HONEY CREEK	3	3	3									_									
LOWER WABASH LOWER WABASH	VIGO CO VIGO CO	51201110704 51201110704	INB1174_T1001A INB1174_T1002	LITTLE HONEY CREEK - UNNAMED TRIBUTARY LITTLE HONEY CREEK	3	3	3		\vdash		\vdash	+	++	+	+	+	-	++	+	++	_		- - - 		+
LOWER WABASH	VIGO CO	51201110704	INB1174_11002 INB1174_T1003	HONEY CREEK - UNNAMED TRIBUTARY	3		3		\vdash		\vdash	_	++		+ +	+	+	++	-	++			- - - 		
LOWER WABASH	VIGO CO	51201110902	INB1192_01	CLEAR CREEK	3		3									\dashv		++							
LOWER WABASH	VIGO CO	51201110902	INB1192_T1001	CLEAR CREEK - UNNAMED TRIBUTARY	3	3	3																		
LOWER WABASH	VIGO CO	51201110902	INB1192_T1002	CLEAR CREEK		3		\perp		\bot			$+ \Gamma$		$+$ \top	\bot		$+$ \mp		$oxed{\Box}$					
LOWER WABASH	VIGO CO	51201110902	INB1192_T1003	CLEAR CREEK - UNNAMED TRIBUTARY	3	3	3		\vdash				+ +	+	+ +	\dashv	-+	++	-	\vdash			- - - 		
LOWER WABASH LOWER WABASH	VIGO CO VIGO CO	51201110902 51201110903	INB1192_T1004 INB1193 00	WABASH RIVER - UNNAMED TRIBUTARY WABASH RIVER - UNNAMED ILLINOIS TRIBUTARY	3		3					-	+ +	+	+ +	+			-						_
LOWER WABASH	VIGO CO	51201110904	INB1194_01	WABASH RIVER	2	4A	-						4A				_		БВ						_
LOWER WABASH	VIGO CO	51201110904	INB1194_01A	WABASH RIVER - UNNAMED TRIBUTARY	3	3	3																		
LOWER WABASH	VIGO CO	51201110904	INB1194_T1001	WABASH RIVER - UNNAMED TRIBUTARY	_		3																		
LOWER WABASH	VIGO CO	51201110904	INB1194_T1002	HAWKS CREEK	3	-	3		\vdash					-	-	+	_	\perp		\vdash					
LOWER WABASH LOWER WABASH	VIGO CO VIGO CO	51201110904 51201110904	INB1194_T1003 INB1194_T1003A	HAYWORTH SLOUGH HAYWORTH SLOUGH - UNNAMED TRIBUTARY	_	3	3		\vdash			-				+ +	+								_
LOWER WABASH	VIGO CO	51201110904	INB1194_T1003A	HAYWORTH SLOUGH - UNNAMED TRIBUTARY	_	-	3						1 1			+	+								
LOWER WABASH	VIGO CO	51201110904	INB1194_T1005	MCFARLAND DITCH	3	3	3																		
LOWER WABASH	VIGO CO	51201110904	INB1194_T1006	HAYWORTH SLOUGH - UNNAMED TRIBUTARY			3																		
LOWER WABASH	VIGO CO	51201110904	INB1194_T1006A	HAYWORTH SLOUGH - UNNAMED TRIBUTARY	3	3	3					_			+		_	+	_						
LOWER WABASH LOWER WABASH	VIGO CO SULLIVAN CO	51201111101 51201111103	INB11B1_01 INB11B3 01	SUGAR CREEK (ILLINOIS) WABASH RIVER	2	3 4A	5R					-	4A	+	+ +	+			5B						_
LOWER WABASH	VIGO CO	51201111103	INB11B3_T1001	JONES BAYOU	3	3	3						- " (_		,,,,						_
LOWER WABASH	VIGO CO	51201111103	INB11B3_T1002	OXENDINE BAYOU	3	3	3																		
LOWER WABASH	VIGO CO	51201111104	INB11B4_01	PRAIRIE CREEK	2		3																		
LOWER WABASH	VIGO CO VIGO CO	51201111104 51201111104	INB11B4_01A	PRAIRIE CREEK - UNNAMED TRIBUTARY	2		3		\vdash			-	+ +	-	+ +	\dashv	-	-	-						
LOWER WABASH LOWER WABASH	VIGO CO	51201111104	INB11B4_T1001 INB11B4_T1002	PRAIRIE CREEK - UNNAMED TRIBUTARY PRAIRIE CREEK - UNNAMED TRIBUTARY		3	3						+ +			+									_
LOWER WABASH	VIGO CO	51201111104	_	PRAIRIE CREEK - UNNAMED TRIBUTARY		3	-										_								_
LOWER WABASH	VIGO CO	51201111104	INB11B4_T1004	PRAIRIE CREEK	_	3																			
LOWER WABASH	VIGO CO	51201111104	_	PRAIRIE CREEK - UNNAMED TRIBUTARY		3																			
LOWER WABASH LOWER WABASH	VIGO CO VIGO CO	51201111105 51201111105	INB11B5_01 INB11B5 T1001	PRAIRIE CREEK GREENFIELD BAYOU	_	3			$\vdash \vdash$		\vdash	_	+ +	+	+	\dashv	+	++	+	\vdash		\vdash			+
LOWER WABASH	VIGO CO	51201111105	INB11B5_11001 INB11B5_T1001A	GREENFIELD BAYOU - UNNAMED TRIBUTARY		3			\vdash	-	\vdash	+	+ +	+	+ +	+	-+	++	+	+					+
LOWER WABASH	VIGO CO	51201111105	INB11B5_T1001B	GREENFIELD BAYOU - UNNAMED TRIBUTARY	_	3																			
LOWER WABASH			INB11B5_T1002		_	3																			
LOWER WABASH	\u00000	5420444405	INB11B5_T1003	DRAINE CREEK, HANNAMED TRIBUTARY	_	3			\sqcup		$\vdash \vdash$			4		\dashv	\perp	++	_	$\sqcup \bot$					\perp
LOWER WABASH LOWER WABASH	VIGO CO VIGO CO	51201111105 51201111105	INB11B5_T1004 INB11B5_T1005	PRAIRIE CREEK - UNNAMED TRIBUTARY PRAIRIE CREEK - UNNAMED TRIBUTARY	_	3							+	_	+	+	_	++	-	+					+
LOWER WABASH	SULLIVAN CO	51201111105	INB11B5_11005	WABASH RIVER		4A					\vdash	_	4A		+ +	+	_	++	5B	++			- - - 		
LOWER WABASH	SULLIVAN CO	51201111106	INB11B6_01A	WABASH RIVER - UNNAMED TRIBUTARY	_	3							 			\dashv		+ +							
LOWER WABASH	SULLIVAN CO	51201111106	INB11B6_T1001	WABASH RIVER - UNNAMED TRIBUTARY		3																			
LOWER WABASH	SULLIVAN CO	51201111106	INB11B6_T1002	WABASH RIVER - UNNAMED TRIBUTARY	_	3			\Box					\perp		\dashv		+		$\sqcup \bot$			-		\perp
LOWER WABASH LOWER WABASH	SULLIVAN CO SULLIVAN CO	51201111106 51201111106	INB11B6_T1003 INB11B6_T1004	WABASH RIVER - UNNAMED TRIBUTARY WABASH RIVER - UNNAMED TRIBUTARY	_	3			\vdash		\vdash	+	++	+	+	+	-	++	+	++	_		- - - 		+
LOWER WABASH	SULLIVAN CO SULLIVAN CO	51201111106	INB11B6_11004 INB11B6_T1005	WABASH RIVER - UNNAMED TRIBUTARY WABASH RIVER - UNNAMED TRIBUTARY	_	3			\vdash	-	\vdash	+	+ +	+	+ +	+	-+	++	+	+					+
LOWER WABASH	VIGO CO	51201111201	INB11C1_02	TURMAN CREEK	_	5A							5A	\top	5A	\dashv	\dashv	++	\top						
LOWER WABASH	SULLIVAN CO	51201111201	INB11C1_02A	TURMAN CREEK - UNNAMED TRIBUTARY	3	3	3																		
LOWER WABASH	SULLIVAN CO	51201111201	INB11C1_02B	TURMAN CREEK - UNNAMED TRIBUTARY	_	3				\Box			\perp		\perp	\dashv		\bot					-		\perp
LOWER WABASH	SULLIVAN CO	51201111201	INB11C1_02C	TURMAN CREEK - UNNAMED TRIBUTARY	_	3			$\vdash \vdash$		\vdash	_	+	+	+	\dashv	+	++	-	\vdash					+
LOWER WABASH LOWER WABASH	SULLIVAN CO SULLIVAN CO	51201111201 51201111201	INB11C1_03 INB11C1_03A	TURMAN CREEK TURMAN CREEK - UNNAMED TRIBUTARY	_	3			\vdash		\vdash		+ +	+	+ +	\dashv	+	++	1	+		-	 		+
LOWER WABASH	SULLIVAN CO	51201111201	INB11C1_03B	TURMAN CREEK - UNNAMED TRIBUTARY	_	3			\vdash				1		 	+ +	_	++	1				 		+
LOWER WABASH	SULLIVAN CO	51201111201	INB11C1_03C	TURMAN CREEK - UNNAMED TRIBUTARY	3	3	3																		

BASIN	COUNTY	HYDROLOGIC UNIT CODE	ASSESSMENT UNIT ID	ASSESSMENT UNIT NAME	, k		\$\\\\\\\\\\\\\\\\\\\\\\\\\\\\\\\\\\\\\	TON STORY	State of Sta				changi v	Reference of	ognuniti Solded Solded Solded	ALIVATE SE			COLE PART	and and and the state of the st		i salikaj
LOWER WABASH	SULLIVAN CO	51201111201	INB11C1_T1001	TURMAN CREEK - UNNAMED TRIBUTARY	3	5A :	3	_	+			5A										
LOWER WABASH	SULLIVAN CO	51201111201	INB11C1_T1002	TURMAN CREEK - UNNAMED TRIBUTARY	3	5A 3	3	_	+	_		5A 5A			-		+ +				+	_
LOWER WABASH LOWER WABASH	SULLIVAN CO SULLIVAN CO	51201111201 51201111201	INB11C1_T1003 INB11C1_T1004	TURMAN CREEK - UNNAMED TRIBUTARY HAUGER CREEK	-	3 3	2		+ + +		+ + +	DA		 			+ +					_
LOWER WABASH	SULLIVAN CO	51201111202	INB11C2_01	WABASH RIVER	3	3 3	3		1 1													
LOWER WABASH	SULLIVAN CO	51201111202	INB11C2_T1001	WEST FORK	3	3 3	3															
LOWER WABASH	SULLIVAN CO	51201111202	INB11C2_T1002	WEST FORK	3	3 3	3					\perp										
LOWER WABASH	SULLIVAN CO	51201111202	INB11C2_T1003	WABASH RIVER - UNNAMED TRIBUTARY	3	3 3	3	_	+			\rightarrow										
LOWER WABASH LOWER WABASH	SULLIVAN CO SULLIVAN CO	51201111202 5120111130040	INB11C2_T1004 INB11C2_T1005	WABASH RIVER - UNNAMED TRIBUTARY SUGAR CREEK	3	3 3	3	_	+	_	+ +	+++		 	-		+ +	+++				_
LOWER WABASH	SULLIVAN CO	5120111130040	INB11C2_T1005	SUGAR CREEK - UNNAMED TRIBUTARY	3	3 3	3	+	+++		+++	+++	_	+ + -			+ +					-
LOWER WABASH	SULLIVAN CO	51201111202	INB11C2 T1007	SUGAR CREEK - UNNAMED TRIBUTARY	3	3 3	3															
LOWER WABASH	SULLIVAN CO	51201111202	INB11C2_T1008	SUGAR CREEK - UNNAMED TRIBUTARY	3	3 3	3															
LOWER WABASH	SULLIVAN CO	51201111202	INB11C2_T1009	SUGAR CREEK - UNNAMED TRIBUTARY	3	3 3	3					\perp										
LOWER WABASH	SULLIVAN CO	51201111203	INB11C3_01	TURMAN CREEK	5A		3	_	+		++!	5A	5A	\vdash	\vdash	+	+	+	_			
LOWER WABASH LOWER WABASH	SULLIVAN CO SULLIVAN CO	51201111203 51201111203	INB11C3_01A INB11C3_01B	TURMAN CREEK - UNNAMED TRIBUTARY TURMAN CREEK - UNNAMED TRIBUTARY	3	3 3		+	+	-+	++	+	_	+	\vdash	+	++	++		 	+ + -	
LOWER WABASH	SULLIVAN CO	51201111203	INB11C3_01B INB11C3_T1001	TURMAN CREEK - UNNAMED TRIBUTARY		3 3		\dashv	 		+	++		 	\vdash		1	++	+		+ + -	+ 1
LOWER WABASH	SULLIVAN CO	51201111203	INB11C3_T1002	TURMAN CREEK - UNNAMED TRIBUTARY		3 3																
LOWER WABASH	SULLIVAN CO	51201111203	INB11C3_T1004	TURMAN CREEK - UNNAMED TRIBUTARY	3	3 3	3															
LOWER WABASH	SULLIVAN CO	51201111203	INB11C3_T1006	TURMAN CREEK - UNNAMED TRIBUTARY	3	3 3		_	+			\rightarrow										
LOWER WABASH LOWER WABASH	SULLIVAN CO SULLIVAN CO	51201111203	INB11C3_T1008	TURMAN CREEK - UNNAMED TRIBUTARY TURMAN CREEK - UNNAMED TRIBUTARY	3	3 3		_	+	_	+ +	+++		 	-		+ +	+++				
LOWER WABASH	SULLIVAN CO	51201111203 51201111203	INB11C3_T1009 INB11C3_T1010	TURMAN CREEK - UNNAMED TRIBUTARY	3	3 3		-	+		+ +	+++										-
LOWER WABASH	SULLIVAN CO	51201111203	INB11C3 T1011	TURMAN CREEK - UNNAMED TRIBUTARY		3 3		_	1 1 1													
LOWER WABASH	SULLIVAN CO	51201111203	INB11C3_T1012	TURMAN CREEK - UNNAMED TRIBUTARY	3	3 3	3															
LOWER WABASH	SULLIVAN CO	51201111303	INB11D3_01	WABASH RIVER		4A 5	В					4A				5B						
LOWER WABASH	SULLIVAN CO	51201111303	INB11D3_01A	WABASH RIVER - UNNAMED TRIBUTARY	3	3 3	3	_	+								-		_			
LOWER WABASH LOWER WABASH	SULLIVAN CO VIGO CO	51201111303 51201111501	INB11D3_T1001 INB11F1 01	KELLY BAYOU BUSSERON CREEK	3 5A	3 3	2	_	+ + +	-	+ +	+	5A	 			1					_
LOWER WABASH	VIGO CO	51201111501	INB11F1_T1001	BUSSERON CREEK - UNNAMED TRIBUTARY	2	3 3	3		+ + +		1 1	+++	JA.	 			1 1					_
LOWER WABASH	SULLIVAN CO	51201111501	INB11F1_T1002	BUSSERON CREEK - UNNAMED TRIBUTARY	2	3 3	3															
LOWER WABASH	SULLIVAN CO	51201111501	INB11F1_T1005	BUSSERON CREEK, EAST FORK	2	3 3	3		\bot			\perp										
LOWER WABASH	SULLIVAN CO	51201111501	INB11F1_T1006	BUSSERON CREEK	3	5A 3	3	_	+	_	+ + !	5A										
LOWER WABASH LOWER WABASH	SULLIVAN CO SULLIVAN CO	51201111501 51201111502	INB11F1_T1007 INB11F2 01	BUSSERON CREEK, EAST FORK - UNNAMED TRIBUTARY BUSSERON CREEK	2	3 3	3	+	+++		+++	+++	_	+ + -			+ +					-
LOWER WABASH	SULLIVAN CO	51201111502	INB11F2_02	BUSSERON CREEK, WEST FORK		5A :	3		1 1			5A										
LOWER WABASH	SULLIVAN CO	51201111503	INB11F3_01	BIG BRANCH	5A	3 3	3						5A									
LOWER WABASH	SULLIVAN CO	51201111503	INB11F3_01A	SHAKAMAK LAKE INLET	3	3 :	3		\bot													
LOWER WABASH	CLAY CO	51201111503	INB11F3_01B	SHAKAMAK LAKE INLET	3	3 3		_	+	_	+	\rightarrow			\vdash		+		_			
LOWER WABASH LOWER WABASH	CLAY CO GREENE CO	51201111503 51201111503	INB11F3_01C INB11F3 T1001	SHAKAMAK LAKE INLET BIG BRANCH - UNNAMED TRIBUTARY		3 3			+ + +		+ +	++		 			+ +					_
LOWER WABASH	SULLIVAN CO	51201111503		BIG BRANCH - UNNAMED TRIBUTARY		3 3		_	1 1 1													
LOWER WABASH	GREENE CO	51201111503	INB11F3_T1003	POSSUM HOLLOW	5A	3 3	3						5A									
LOWER WABASH	GREENE CO	51201111503	INB11F3_T1003A	POSSUM HOLLOW - UNNAMED TRIBUTARY		3 3			\bot		+ I	\bot			\Box		$\perp \perp$	\perp				\perp
LOWER WABASH	SULLIVAN CO	51201111503	INB11F3_T1004	BIG BRANCH - UNNAMED TRIBUTARY BIG BRANCH - UNNAMED TIRBUTARY		3 3		_	+	-+	++	+	-	+	\vdash	+	+	++				
LOWER WABASH LOWER WABASH	SULLIVAN CO SULLIVAN CO	51201111503 51201111503	INB11F3_T1005 INB11F3_T1005A	BIG BRANCH - UNNAMED TIRBUTARY BIG BRANCH - UNNAMED TRIBUTARY		3 3		+	+ + -	-	+	+	-	 	\vdash	- - -	+ +	++		 	+ +	+
LOWER WABASH	SULLIVAN CO	51201111503	_	BIG BRANCH - UNNAMED TRIBUTARY		3 3		\dashv	 		++	++	-	 	\vdash	 	+ +	++	+	 	+ +	+
LOWER WABASH	SULLIVAN CO	51201111503		BIG BRANCH - UNNAMED TIRBUTARY		3 3		丄														
LOWER WABASH	SULLIVAN CO	51201111504	INB11F4_01	BIG BRANCH		3 3							5A									
LOWER WABASH	SULLIVAN CO	51201111504	INB11F4_01A	BIG BRANCH - UNNAMED TRIBUTARY		3 3		+	+		++	\dashv		+	-	+	+	+	-			
LOWER WABASH LOWER WABASH	GREENE CO SULLIVAN CO	51201111504 51201111504	INB11F4_T1001 INB11F4_T1002	MUD CREEK MUD CREEK - UNNAMED TRIBUTARY		3 3		+	+	-+	++	+	5A	+	5A	+	++	++		 	+ + -	
LOWER WABASH	SULLIVAN CO	51201111504	INB11F4_11002	MUD CREEK		3 3		+	+ + +		++	+	5A	+ + -	5A		+ +	+	+		+ + -	+ 1
LOWER WABASH	SULLIVAN CO	51201111504	INB11F4_T1003A	MUD CREEK - UNNAMED TRIBUTARY		3 3							5A		5A				1			
LOWER WABASH	SULLIVAN CO	51201111504	INB11F4_T1003B	MUD CREEK - UNNAMED TRIBUTARY		3 3							5A		5A							
LOWER WABASH	SULLIVAN CO	51201111505	INB11F5_01	BUSSERON CREEK		3 5			\bot	-	+	\perp	5A	5B	\sqcup	\perp	+ $+$	\bot			 	
LOWER WABASH	SULLIVAN CO SULLIVAN CO	51201111505	INB11F5_T1001 INB11F5_T1002	BUSSERON CREEK - UNNAMED TRIBUTARY		3 3		+	+		EA	+	5A	+ + -	\vdash		+	+	+	 	+	
LOWER WABASH LOWER WABASH	SULLIVAN CO	51201111506 51201111505	INB11F5_11002 INB11F5_T1003	KETTLE CREEK SULPHUR CREEK		3 3		+	+ + -	5A	5A 5A	++	5Δ	5A	5A	++-	+ +	5	Α		5A	+
LOWER WABASH	SULLIVAN CO	51201111505	INB11F5_T1004	SULPHUR CREEK - UNNAMED TRIBUTARY		3 3		+	+ + +		+ + +	+	3/1		"			++-	+		 	
LOWER WABASH	SULLIVAN CO	51201111505	INB11F5_T1005	SULPHUR CREEK	5A	3 3	3		5A				5A		5A			5	A		5A	
LOWER WABASH	SULLIVAN CO	51201111505		SULPHUR CREEK - UNNAMED TRIBUTARY		3 3			\perp		\bot \bot	\Box										
LOWER WABASH	SULLIVAN CO	51201111505		SULPHUR CREEK - UNNAMED TRIBUTARY		3 3		+	+	$-\!\!\!+\!\!\!\!-$	++	+	-	+	\vdash	+	++	++	_			
LOWER WABASH	SULLIVAN CO	51201111505	INB11F5_T1006	SULPHUR CREEK	2	3 3	5															

BASIN	COUNTY	HYDROLOGIC UNIT CODE	ASSESSMENT UNIT ID	ASSESSMENT UNIT NAME	/,	duric sect	St S	Sell Medical	A COUNTY OF THE POPULATION OF	Manual distriction of the state	\$6 0 0 0 0 0 0 0 0 0 0 0 0 0 0 0 0 0 0 0		Like Ho		COMMUNICO DE SOLUCIO			A SE	20,000	A STATE OF S	ST LEAFER LOS COLLEGE
LOWER WABASH	SULLIVAN CO	51201111505	INB11F5_T1007	BUSSERON CREEK - UNNAMED TRIBUTARY	3	3	3														
LOWER WABASH	SULLIVAN CO	51201111506	INB11F6_01	BUSSERON CREEK	5A	3	3	\vdash	++				+ +	5A							
LOWER WABASH LOWER WABASH	SULLIVAN CO SULLIVAN CO	51201111506 51201111506	INB11F6_01A INB11F6_01B	BUSSERON CREEK - UNNAMED TRIBUTARY BUSSERON CREEK - UNNAMED TRIBUTARY	_		3		+++				+ +								
LOWER WABASH	SULLIVAN CO	51201111506	INB11F6_01C	BUSSERON CREEK - UNNAMED TRIBUTARY	3	3	3														
LOWER WABASH	SULLIVAN CO	51201111506	INB11F6_01D	BUSSERON CREEK - UNNAMED TRIBUTARY	3	3	3														
LOWER WABASH	SULLIVAN CO	51201111506	INB11F6_01E	BUSSERON CREEK - UNNAMED TRIBUTARY	3	3	3						\perp								
LOWER WABASH	SULLIVAN CO	51201111506	INB11F6_02	KETTLE CREEK	5A	3	3		\rightarrow		5	A			+						
LOWER WABASH LOWER WABASH	SULLIVAN CO SULLIVAN CO	51201111506 51201111506	INB11F6_02A INB11F6_T1001	KETTLE CREEK - UNNAMED TRIBUTARY KETTLE CREEK	5A	3	3	\vdash	+	-		+ +	+ +	5A	5A		-	+ +	-		
LOWER WABASH	SULLIVAN CO	51201111506	INB11F6_T1002	BUSSERON CREEK - UNNAMED TRIBUTARY	3	3	3							3/1	3/1						
LOWER WABASH	SULLIVAN CO	51201111506	INB11F6_T1003	BUSSERON CREEK - UNNAMED TRIBUTARY	3	3	3														
LOWER WABASH	SULLIVAN CO	51201111506	INB11F6_T1004	BUSSERON CREEK - UNNAMED TRIBUTARY	3	3	3														
LOWER WABASH	SULLIVAN CO	51201111507	INB11F7_01	BUTTERMILK CREEK	_	3	3	\vdash	\rightarrow		 	+	+	5A	+	 	-	+ + -	\vdash	- 	
LOWER WABASH LOWER WABASH	SULLIVAN CO SULLIVAN CO	51201111507 51201111507	INB11F7_01A INB11F7_01B	DUGGER CREEK INLET BUTTERMILK CREEK - UNNAMED TRIBUTARY	3 5A	3	3	\vdash	++		\vdash	++-	+	5A	+	 	+	+ + -	┥	- 	
LOWER WABASH	SULLIVAN CO	51201111507	INB11F7_01C	BUTTERMILK CREEK - UNNAMED TRIBUTARY	3		3		++			++	+				+	+ + -		 	
LOWER WABASH	SULLIVAN CO	51201111507	_	BUTTERMILK CREEK - UNNAMED TRIBUTARY			3														
LOWER WABASH	SULLIVAN CO	51201111507		BUTTERMILK CREEK	_	3															
LOWER WABASH	SULLIVAN CO	51201111507	_	BUTTERMILK CREEK - UNNAMED TRIBUTARY	_	3			+				+								
LOWER WABASH LOWER WABASH	SULLIVAN CO SULLIVAN CO	51201111507 51201111507	INB11F7_T1001 INB11F7_T1002	BUTTERMILK CREEK - UNNAMED TRIBUTARY BUTTERMILK CREEK - UNNAMED TRIBUTARY	3		3	\vdash	+				+ +			- 					
LOWER WABASH	SULLIVAN CO	51201111507	INB11F7 T1003	BUTTERMILK CREEK - UNNAMED TRIBUTARY	2		3						1 1								
LOWER WABASH	SULLIVAN CO	51201111507	INB11F8_01	BUSSERON CREEK	5A	3	3							5A							
LOWER WABASH	SULLIVAN CO	51201111508	INB11F8_02	BUSSERON CREEK	_		3														
LOWER WABASH	SULLIVAN CO	51201111508	INB11F8_T1001	MORRISON CREEK	_	3	3	\vdash	\perp				1	-+							
LOWER WABASH LOWER WABASH	SULLIVAN CO SULLIVAN CO	51201111508 51201111508	INB11F8_T1001A INB11F8_T1001B	MORRISON CREEK - UNNAMED TRIBUTARY MORRISON CREEK - UNNAMED TRIBUTARY	3	3	3		-				+		+						
LOWER WABASH	SULLIVAN CO	51201111508	INB11F8_T1001B	MORRISON CREEK	_	3	3		+++				+ +								
LOWER WABASH	SULLIVAN CO	51201111508	INB11F8_T1003	BUSSERON CREEK - UNNAMED TRIBUTARY	3	3	3														
LOWER WABASH	SULLIVAN CO	51201111509	INB11F9_01	BUSSERON CREEK	_	3	3							5A							
LOWER WABASH	SULLIVAN CO	51201111509	INB11F9_T1001	ROBBINS BRANCH	5A		3		\rightarrow					5A	5A						
LOWER WABASH LOWER WABASH	SULLIVAN CO SULLIVAN CO	5120111160100 51201111509	INB11F9_T1002 INB11F9_T1003	BUCK CREEK BUCK CREEK	5A	3	3		-				+ +	5A	5A		-				
LOWER WABASH	SULLIVAN CO	51201111509	INB11F9_T1004	BUCK CREEK - UNNAMED TRIBUTARY	5A		3							5A	5A						
LOWER WABASH	SULLIVAN CO	51201111509	INB11F9_T1005	BUCK CREEK - UNNAMED TRIBUTARY	5A		3							5A	5A						
LOWER WABASH	SULLIVAN CO	51201111510	INB11FA_01	MIDDLE FORK CREEK	2	3	3		\rightarrow				\bot								
LOWER WABASH LOWER WABASH	SULLIVAN CO SULLIVAN CO	51201111510 51201111510	INB11FA_02 INB11FA_T1001	MIDDLE FORK CREEK MIDDLE FORK CREEK - UNNAMED TRIBUTARY	3	3	3		-				+		+						
LOWER WABASH	SULLIVAN CO	51201111510	INB11FA_11001 INB11FA_T1002	MIDDLE FORK CREEK - UNNAMED TRIBUTARY MIDDLE FORK CREEK - UNNAMED TRIBUTARY	3		3						+								
LOWER WABASH	SULLIVAN CO	51201111510		MIDDLE FORK CREEK - UNNAMED TRIBUTARY	_	3	3						1 1								
LOWER WABASH	SULLIVAN CO	51201111510	INB11FA_T1004	MIDDLE FORK CREEK - UNNAMED TRIBUTARY	2	3	3														
LOWER WABASH	SULLIVAN CO	51201111510	INB11FA_T1005	MIDDLE FORK CREEK - UNNAMED TRIBUTARY	_	3							\perp								
LOWER WABASH LOWER WABASH	SULLIVAN CO SULLIVAN CO	51201111510 51201111510	INB11FA_T1006 INB11FA_T1007	MIDDLE FORK CREEK - UNNAMED TRIBUTARY MIDDLE FORK CREEK - UNNAMED TRIBUTARY	_	3		\vdash	+	-	\vdash	++	+	-+-	+	 	+	+ + -	\vdash	- 	
LOWER WABASH	SULLIVAN CO	51201111510	INB11FA_T1007	BEAR RUN	_	3		\vdash	++	-	+	++-	+		+	 	+	+ + -		- 	
LOWER WABASH	SULLIVAN CO	51201111511	INB11FB_01	ROGERS DITCH	_	3															
LOWER WABASH	SULLIVAN CO	51201111511	INB11FB_T1001	ROGERS DITCH - UNNAMED TRIBUTARY	_	3		\Box	\Box		\Box	$+\Gamma$	$\perp \Box$		\perp			\perp	Щ	\bot	
LOWER WABASH LOWER WABASH	SULLIVAN CO SULLIVAN CO	51201111511 51201111512	INB11FB_T1002 INB11FC 01	ROGERS DITCH - UNNAMED TRIBUTARY BUSSERON CREEK		3		\vdash	\rightarrow		\vdash	+	+	5A	+	\vdash	+	+ + -	\vdash		
LOWER WABASH	SULLIVAN CO SULLIVAN CO	51201111512	INB11FC_01 INB11FC 02	BUSSERON CREEK BUSSERON CREEK	_	2		\vdash	++	-	+	++	+	JA	+	 	+	+ + -	\vdash	- 	
LOWER WABASH	SULLIVAN CO	51201111512	INB11FC_T1001	BUSSERON CREEK - UNNAMED TRIBUTARY		3	_		+		\vdash	+	+ +				\dashv			 	
LOWER WABASH	SULLIVAN CO	51201111512	INB11FC_T1002	BUSSERON CREEK - UNNAMED TRIBUTARY	_	3															
LOWER WABASH	SULLIVAN CO	51201111512	INB11FC_T1003	BUSSERON CREEK - UNNAMED TRIBUTARY		3	_	$\vdash \vdash$	\perp		$\perp \perp$	\perp	\perp		4		\perp		\sqcup		
LOWER WABASH LOWER WABASH	SULLIVAN CO SULLIVAN CO	51201111512 51201111512	INB11FC_T1004 INB11FC_T1005	BUSSERON CREEK - UNNAMED TRIBUTARY BUSSERON CREEK - UNNAMED TRIBUTARY	_	3		\vdash	+	_	\vdash	++	+		+-		+	+	\vdash	- 	
LOWER WABASH	SULLIVAN CO	51201111512	INB11FC_11005	TANYARD BRANCH	_	3		\vdash	++			++-	+		+			+ + -		- 	
LOWER WABASH	SULLIVAN CO	51201111512	INB11FC_T1007	BUSSERON CREEK - UNNAMED TRIBUTARY	_	3															
LOWER WABASH	SULLIVAN CO	51201111601	INB11G1_05	TURTLE CREEK	_	3															
LOWER WABASH	SULLIVAN CO	51201111601	INB11G1_05A	TURTLE CREEK RESERVOIR INLET	_	3		\vdash	\rightarrow		\vdash	+	+		+		\perp	+	\vdash	-+	
LOWER WABASH LOWER WABASH	SULLIVAN CO SULLIVAN CO	51201111601 51201111601	INB11G1_05B INB11G1_05C	TURTLE CREEK RESERVOIR INLET TURTLE CREEK RESERVOIR INLET	_	3		\vdash	+	_	\vdash	++	+		+	 	+	+	\vdash	- 	
LOWER WABASH	SULLIVAN CO	51201111601	INB11G1_05C	TURTLE CREEK RESERVOIR INLET	_	3			++		 	++-	+ +				+	+ + -		- 	
LOWER WABASH	SULLIVAN CO	51201111601	INB11G1_05E	TURTLE CREEK RESERVOIR INLET	_	3															
LOWER WABASH	SULLIVAN CO	51201111601	INB11G1_05F	TURTLE CREEK RESERVOIR INLET	_	3															
LOWER WABASH	SULLIVAN CO	51201111601	INB11G1_05G	TURTLE CREEK RESERVOIR INLET	3	3	3														

### AGESCHAFT UNIT NAME COUNTY WHITE COLOR STATE OF THE STATE OF	
DOMEST ANABASH DULLAWAN CO DOMESTIAN DULLAWAN CO DOMESTIAN CONTROL DULLAWAN CONTROL DULLAWAN C	
SQMEW PARABORS SALESPANCE	
Comparison Com	
SUMMAN S	
SQUEWARDS SQUEWARCO S201111601 No. No. S. No.	
Description Conference Co	
SMITPART	
COMPRE WARRACH SULUMAN CO S1200111502 NOS102 TOOK CALAR PORD D'OTG' - UNDAMED TRIBUTARY 3 3 3 3	
DOWER WARDSH SQUILWAN CO \$1201111002 NB1152 TION SQUILLY TUOTE CORNER WARDSH SQUILWAN CO \$1201111003 NB1152 TOT SQUILLY	
DOWER WARRARM SULLIVAN CO S200111053 NR0102 T1007 NR0102 T1007 NR0102 T1007 NR0103 37 WARRARM WARRARM SULLIVAN CO S200111050 NR0103 T1014 NR0102 T1	
COMPRIANABOR SULLIVANICO \$1,00111503 NB1103, TD13 TOWNSHIP LEVE LINEAMED TIBUTARY 3 3 3 3 3	
DOWER WARSH SULLIVAN CO \$2,00111203 NB1103 T1013 TOWNSHIP LEVE - UNRAMED TRIBUTARY 3 3 3 3	
LOWER WARSHN SOLUTION CO \$120111103 NNS116, TIONS FIRE TOWNS	
LOWER WARASH MONCO 51201111701 MRS1H1 101 WARASH RIVER NAMED TRIBUTARY 3 3 3 3 3	
LOWER WARASH NOX CO 5.120111701 NNB1HLY_TIOOL PRAIRE DTCH PR	
LOWER WARASH NOX CO 5120111702 NB11H2 01 PRABEE DITCH UNNAME TRIBUTARY 2 3 3 3	
LOWER WABASH KNOX CO S120111702 NS1112-T1001 PARIE DITCH - UNMANDED TRIBUTARY 3 3 3	
LOWER WASSH NOX CO \$120111702 NNS1114, \$1002 PRABIE DITCH VINAMED TRIBUTARY \$2 3 3	
LOWER WARASH NNX CO \$1201111703 INB11H3 101 WARASH RIVER 2 AA 58	
LOWER WARASH KNOX CO \$1201111703 NB1118 71002 WARASH RIVER - UNNAMED TRIBUTARY 3 3 3 3 3 3 3 3 3 3 3	
LOWER WABASH NOX.CO S1201111801 INB11J. 101 MABIA REVER LOWER WABASH SULLIVAN CO S1201111801 INB11J. 101 MABIA CREEK LOWER WABASH SULLIVAN CO S120111801 INB11J. 101 MABIA CREEK LOWER WABASH SULLIVAN CO S120111801 INB11J. 1010 MABIA CREEK LOWER WABASH SULLIVAN CO S120111801 INB11J. 1100 MABIA CREEK SA SA SA SA SA SA SA S	
DUMER WABASH SULLIVAN CO S120111801 IN8111 01 MARIA CREEK 2 SA 3	
LOWER WABASH KNOX CO S120111801 INB111] 0.1A MARIA CREEK 3 5 5 5 5 5 5 5 5 5	
LOWER WABASH SULLIVAN CO S1201111801 INB111_T1001 MARIA CREEK UNNAMED TRIBUTARY 3 5A 3	
LOWER WABASH SULLIVAN CO 51201111801 INB111_T1002 MARIA CREEK - UNINAMED TRIBUTARY 3 5A 3	
LOWER WABASH SULLIVAN CO 5120111801 INB11J_11003 MARIA CREEK - UNNAMED TRIBUTARY 3 5A 3	
LOWER WABASH KNOX CO S1201111801 INB11J_T1004 MARIA CREEK - UNNAMED TRIBUTARY 3 5A 3	
COWER WABASH KNOX CO \$1201111801 INB111/_T1005 MARIA CREEK - UNNAMED TRIBUTARY 3 5A 3	
LOWER WABASH KNOX CO	
LOWER WABASH KNOX CO S1201111802 INB1112_T1002 MARIA CREEK - UNNAMED TRIBUTARY 3 3 3 3	
LOWER WABASH KNOX CO 51201111802 INB11JZ_T1004 TILLEY DITCH 2 5A 3 1 5A 1	
LOWER WABASH KNOX CO \$120111190030 INB11J3_01 MARSH CREEK 2 3	
LOWER WABASH KNOX CO 51201111804 INB11J4_01 MARIA CREEK LOWER WABASH KNOX CO 51201111804 INB11J4_T1001 MARIA CREEK - UNNAMED TRIBUTARY 3	
LOWER WABASH KNOX CO 51201111804 INB11J4_T1001 MARIA CREEK - UNNAMED TRIBUTARY 3	
LOWER WABASH KNOX CO 51201111804 INB11J4_T1002 MARIA CREEK - UNNAMED TRIBUTARY 3	
LOWER WABASH KNOX CO 51201111804 INB11J4_T1004 COTTON BRANCH 3	
LOWER WABASH KNOX CO 51201111804 INB1114_T1005 BEAVER DITCH 3 4 1 2 3 <	
LOWER WABASH KNOX CO 51201111804 INB11J4_T1006 MARIA CREEK - UNNAMED TRIBUTARY 3 3 3 3	
HOWED WARDACH TWOON OF THE TOTAL TO THE TOTAL OF THE TOTA	
LOWER WABASH KNOX CO 5120111190040 INB1K1_03 WABASH RIVER 2 4A 5B 4A 5B 5B LOWER WABASH KNOX CO 51201111901 INB1K1_03A WABASH RIVER 3 <td></td>	
LOWER WABASH KNOX CO 51201111901 INB1K1_03A WABASH RIVER	
LOWER WABASH KNOX CO 51201111901 INB11K1 T1006 SMALLS CREEK, SOUTH FORK 2 3 3 3	
LOWER WABASH KNOX CO 51201111901 INB11K1_T1007 SMALLS CREEK 2 3 3 1	
LOWER WABASH KNOX CO 51201111902 INB11K2_01 SNAPP CREEK 5A 5A 5A 5A 5A 5A	
LOWER WABASH KNOX CO 51201111902 INB11K2_T1001 SNAPP CREEK 5A 5A 3 5A 5A 5A 5A 5A	
LOWER WABASH KNOX CO 51201111902 INB11K2_T1002 KELSO CREEK 5A 5A 3 5A 5A 5A 5A	
LOWER WABASH KNOX CO 5120111200030 INB11K3_01 WABASH RIVER 5A 4A 5B 5A 5A 5B	
LOWER WABASH KNOX CO 51201111903 INB11K3_T1001 WABASH RIVER - UNNAMED TRIBUTARY 3 3 3 3 STATE OF THE PROPERTY	
GREAT LAKES PORTER CO 40400010302 INC0132_T1011 SALT CREEK - UNNAMED TRIBUTARY 4A 4A 4A 4A 4A LOWER WABASH VERMILLION CO 5120111020020 INB11P1038 00 HORSESHOE LAKES 3 3 3 3 3 1	
LOWER WABASH VERMILLION CO 5120111020020 INB11P1038_00 HORSESHOE LAKES 3 3 3 3 1	
LOWER WABASH VIGO CO 5120111040010 INB11P1040 00 GRANT MINE POND 3 3 3 3 0 0 0 0 0 0 0 0 0 0 0 0 0 0 0	
LOWER WABASH VIGO CO 5120111040020 INB11P1041_00 FORMER LAKE 3 3 3 3	
LOWER WABASH VIGO CO 5120111050050 INB11P1042_00 GREEN VALLEY MINE POND 3 3 2	
LOWER WABASH VIGO CO 5120111040050 INB11P1043_00 ST MARYS LAKE 3 3 3	
LOWER WABASH VIGO CO 5120111040040 INB11P1044_00 CRYSTAL LAKE 3 3 3 3 3 3 4 4 4 5 5 2 6 7 8 7 8 7 8 7 8 7 8 7 8 7 8 7 8 7 8 9 8 9 8 9	
LOWER WABASH VIGO CO 5120111030080 INB11P1045_00 FOREST PARK SWIMMING LAKE 3 3 3 3	
LOWER WABASH PARKE CO 5120111030040 INB11P1046_00 ZELLARS POND 3 3 3 3	-+-+-+
LOWER WABASH PARKE CO 5120111030040 INB11P1047_00 THOMAS LAKE 3	

BASIN	COUNTY	HYDROLOGIC UNIT CODE	ASSESSMENT UNIT ID	ASSESSMENT UNIT NAME		, si	A LIST	Cuntital Case	suppri ¹	Jud die		şdile)	order ¹	//		Connection		un tiel	si uni	R STUDIES	5 2H 2H			
						SPILLIF		CME	MACHIA	OMILIA . ORI		AIR SOL	\$/ \$\ \$\	CARTILLA	SORE CHE	DIS NE	THE STREET STREET		"/		\4105/	////	TE VINE	
LOWER WABASH	CLAY CO	5120111030020	INB11P1049 00	BOWLES LAKE	3	3 3	43/ 43/	N.	by 0	7 87	0/ 4	<u> </u>	E/ E/	HIE!		40/ K	7 47 67	<u>~</u> /	-					
LOWER WABASH	CLAY CO	5120111030030	INB11P1050_00	BRAZIL WATER WORKS LAKE	3		3																	
LOWER WABASH	VIGO CO	5120111030030	INB11P1051_00	MOREY LAKE	3			_					+								<u> </u>	+		
LOWER WABASH LOWER WABASH	CLAY CO VIGO CO	5120111030060 5120111030060	INB11P1052_00 INB11P1053_00	TWIN BEACH LAKE SPRING LAKE	3	3 3		-					+ +	_	+ +	+					+ +			
LOWER WABASH	VIGO CO	5120111040030	INB11P1054_00	MAPLE AVENUE LAKE	3																			
LOWER WABASH	VIGO CO	5120111040030	INB11P1055_00	HULMAN LODGE LAKE	_	3 3																		
LOWER WABASH	VIGO CO	5120111040030	INB11P1056_00	LLEWELLYN LAKE	_	3 3		_					+											
LOWER WABASH LOWER WABASH	VIGO CO VIGO CO	5120111060060 5120111060060	INB11P1057_00 INB11P1058 00	MALONE POND HULMAN STREET RESERVOIR		3 3		_					+	_	+ +	-		+ +			-			_
LOWER WABASH	VIGO CO	5120111050050	INB11P1059_00	TRI-LAND ESTATES LAKE		3 3							1 1					+ +						
LOWER WABASH	VIGO CO	5120111040050	INB11P1060_00	NORTH LAKE	3	3 3																		
LOWER WABASH	VIGO CO	5120111040050	INB11P1061_00	IZAAK WALTON LAKE	_	3 3																		
LOWER WARASH	VIGO CO	5120111050030	INB11P1062_00	WINDEMERE LAKE	3			-	_		_	\vdash	++	\dashv	+	+		+ +	\dashv		++	+		_
LOWER WABASH LOWER WABASH	VIGO CO VIGO CO	5120111050030 5120111070030	INB11P1063_00 INB11P1064_00	WANDA LAKE SOUTH LAKE	3			-				\vdash	+	-	+ +	+		+ +	+		+ +	+++		
LOWER WABASH	VIGO CO	5120111070030	INB11P1065_00	KIEWEG LAKE	3			$\neg \vdash$					++	\dashv	+ +	\top		+ +			++			
LOWER WABASH	CLAY CO	5120111030060	INB11P1066_00	IZAAK WALTON LAKE	3	3 3																		
LOWER WABASH	CLAY CO	5120111060010	INB11P1067_00	CHINOOK P.F.A.	3																			
LOWER WABASH LOWER WABASH	VIGO CO VIGO CO	5120111060020 5120111060020	INB11P1068_00 INB11P1069 00	LAKEWOOD SUBDIVISION LAKE PATTON LAKE	3			-	+				++	-	+	-		+	+		+	+++		\blacksquare
LOWER WABASH	VIGO CO	5120111060020	INB11P1069_00	PAINT MILL LAKE		3 3	3	-					+	_	+++	+					+ +			
LOWER WABASH	VIGO CO	5120111060040	INB11P1071_00	ISRAEL LAKE	3								1 1											
LOWER WABASH	VIGO CO	5120111060040	INB11P1072_00	WONDER LAKE	3																			
LOWER WABASH	VIGO CO	5120111060040	INB11P1073_00	NOJI, LAKE	3										\perp									
LOWER WABASH LOWER WABASH	VIGO CO VIGO CO	5120111060040 5120111060040	INB11P1074_00 INB11P1075_00	LEE LAKE FOWLER PARK LAKE	3	3 3		_					+ +		+ +						 			
LOWER WABASH	VIGO CO	5120111000040	INB11P1075_00	STRIP LAKE	_	3 3							+		+ +			+ +			1 1			
LOWER WABASH	VIGO CO	5120111100020	INB11P1077_00	BOYLE LAKE	_	3 3																		
LOWER WABASH	VIGO CO	5120111100020	INB11P1078_00	WADSWORTH LAKE		3 3																		
LOWER WABASH	VIGO CO	5120111100030	INB11P1079_00	BLUE HOLE LAKE	3								+					+ +			-	-		
LOWER WABASH LOWER WABASH	VIGO CO VIGO CO	5120111090040 5120111100040	INB11P1080_00 INB11P1081 00	LITTLE GRASSY POND MUSKRAT POND	3	3 3	-						+ +		+ +			+ +			1			
LOWER WABASH	VIGO CO	5120111100040	INB11P1082_00	ROUND POND		3 3							1 1			+						 		
LOWER WABASH	SULLIVAN CO	5120111100040	INB11P1083_00	LONG POND	3	3 3																		
LOWER WABASH	SULLIVAN CO	5120111130010	INB11P1084_00	THUNDERBIRD POND	3										\perp									
LOWER WABASH LOWER WABASH	SULLIVAN CO SULLIVAN CO	5120111160020 5120111060050	INB11P1085_00 INB11P1086 00	HICKORY LAKE SHAKAMAK LAKE	2			_					+	_	+ +	-		+ +			-			
LOWER WABASH	GREENE CO	5120111060050	INB11P1087_00	LENAPE LAKE	3								1 1		+ +						1	1 1 1		
LOWER WABASH	SULLIVAN CO	5120111060050	INB11P1088_00	KICKAPOO LAKE	3	3 3																		
LOWER WABASH	GREENE CO	5120111060050	INB11P1089_00	BUSSERON LAKE NO. D-4 (POWELL POND)		3 3																		
LOWER WABASH	SULLIVAN CO	5120111160040	INB11P1090_00	GREENBRIAR LAKE	-	3 3		_					+	_	+ +	_		+			-			
LOWER WABASH LOWER WABASH	SULLIVAN CO SULLIVAN CO	5120111060070 5120111060080	INB11P1091_00 INB11P1092_00	MOHAWK LAKE SULLIVAN, LAKE		3 2		\dashv			+		++	\dashv	++	+		++	+		+	+++	- 	-
LOWER WABASH	SULLIVAN CO	5120111160070	INB11P1093_00	MARSH HAWK LAKE		3 3																		
LOWER WABASH	SULLIVAN CO	5120111160070	INB11P1094_00	GOOSE LAKE	_	3 3							\Box											
LOWER WABASH	SULLIVAN CO	5120111160070	INB11P1095_00	LOON LAKE		3 3		_					+	_	+ +	_		+			-			
LOWER WABASH LOWER WABASH	SULLIVAN CO SULLIVAN CO	5120111160070 5120111160070	INB11P1096_00 INB11P1097 00	PINTAIL LAKE TWIN PITS	_	3 3		-			+		++	_	+	+		+ +	++		+ +	+++		
LOWER WABASH	SULLIVAN CO	5120111160070	INB11P1098_00	FARNSWORTH LAKE		3 3							1 +											\neg
LOWER WABASH	SULLIVAN CO	5120111160070	INB11P1099_00	CALEDONIA LAKE		3 3																		
LOWER WABASH	SULLIVAN CO	5120111160070	INB11P1100_00	RALPHS LAKE		3 3		_				\vdash	+	_	+	_		+	+		1	+		
LOWER WABASH LOWER WABASH	SULLIVAN CO SULLIVAN CO	5120111160060 5120111160060	INB11P1101_00 INB11P1102_00	H LAKE CASS LAKE		3 3		_				\vdash	++	_	++	+-		+	+		+			
LOWER WABASH	SULLIVAN CO	5120111160060	INB11P1102_00	TEMPLETON LAKE	_	3 3	_	\dashv					+	\dashv	+ +	+		+ +	+ +		1 +	- - - 		
LOWER WABASH	SULLIVAN CO	5120111160070	INB11P1104_00	SCAUP LAKE	3	3 3																		
LOWER WABASH	SULLIVAN CO	5120111160090	INB11P1105_00	RINGNECK LAKE	_	3 3	_						\bot \top						\Box					
LOWER WABASH LOWER WABASH	SULLIVAN CO	5120111160090	INB11P1106_00	REDHEAD LAKE CANVASBACK LAKE	_	3 3		-			+		++	-	++-	+		+ +	+		+ +	+++	+	
LOWER WABASH	SULLIVAN CO SULLIVAN CO	5120111160080 5120111160080	INB11P1107_00 INB11P1108 00	TEAL LAKE	_	3 3		-					++	_	+	+		+ +	++		+ +	+++		\dashv
LOWER WABASH	SULLIVAN CO	5120111160080	INB11P1109_00	ISLAND LAKE	_	3 3	_	\neg					++	$\neg \neg$	+ +	1		+ +	+		1			\dashv
LOWER WABASH	SULLIVAN CO	5120111160080	INB11P1110_00	JANAY PONDS	_	3 3																		
LOWER WABASH	SULLIVAN CO	5120111160080	INB11P1111_00	TAILINGS POND	_	3 3	_						\perp		\perp			\perp	\bot		1	\bot		
LOWER WABASH LOWER WABASH	SULLIVAN CO SULLIVAN CO	5120111160090 5120111160090	INB11P1112_00 INB11P1113_00	NORTH RESERVOIR SOUTH RESERVOIR	_	3 3		-					++	-	+	-		+	+		+ +	+++		\dashv
LOWER WABASH	SULLIVAN CO	5120111160090		NEW HARMONY MINE POND	_	3 3		\dashv					+	\dashv	+ +	+		+ +	+ +		1 +	+++		-
LOWER WARASH	JULLIVAN CU	2120111100030	INDITETTT4_00	INLW HARWORT WIINE FUND	3	3 3												1						

BASIN	COUNTY	HYDROLOGIC UNIT CODE	ASSESSMENT UNIT ID	ASSESSMENT UNIT NAME	Sept.	St.	Self Me	Let state the	age of the state o	Selit de la constitución de la c	ossoluto)	2/ 201/	ga keidadi keidadi	REPORTED TO	BOTE OF	AURICE STATE	ALISTE OLO	A COS ELECTION OF THE PARTY OF		 	24. 24.	A ST	St. Leafer S	EUE OSOLIO
LOWER WABASH LOWER WABASH	KNOX CO KNOX CO	5120111180010 5120111180010		GRAYS POND BROADIE LAKE	3 3	3		-			+ +			-								+ + + +		
LOWER WABASH	KNOX CO	5120111190040	_	MARIA POND	3 3	3					1 1											1 1 1		
LOWER WABASH	KNOX CO	5120111200010		CLEVELAND POND	3 3	3																		
LOWER WABASH	KNOX CO	5120111200010	INB11P1119_00	ROD AND GUN CLUB LAKE	3 3	3																		
LOWER WABASH	SULLIVAN CO	5120111150020	INB11P1120_00	TURTLE CREEK LAKE	3 3	3	\vdash				\perp		+											
LOWER WABASH LOWER WABASH	SULLIVAN CO VIGO CO	5120111160090 5120111060040	INB11P1121_00 INB11P1122_00	DUGGER LAKE STICK PITS	3 3	3	\vdash			_	+ +		+	_										
LOWER WABASH	SULLIVAN CO	5120111000040		OLD CHANNEL LAKE	3 3	3	\vdash	\dashv		_	+		+ +	-			-				-	+ + + +		
LOWER WABASH	VIGO CO	5120111100020	INB11P1124_00	PRAIRIE CREEK LAKE NO. 2	3 3	3							+ +									1 1 1		
LOWER WABASH	VIGO CO	5120111100020	INB11P1125_00	PRAIRIE CREEK LAKE NO. 1		3																		
LOWER WABASH	VIGO CO	5120111060020	INB11P1127_00	RILE LAKE		3			\perp				+		\perp									
LOWER WABASH LOWER WABASH	VIGO CO VIGO CO	5120111060040 5120111060020		MOVE OVER LAKE FELLSTEIN LAKE		3	\vdash	_			+		+ +	_								+ + + + +		
LOWER WABASH	VIGO CO	5120111060020	INB11P1129_00	TERRE HAUTE GAS COMPANY LAKE		3	+	\dashv	+	_	+		+	\dashv	+ +	+	\dashv	+		+	+	+ + +		
LOWER WABASH	VIGO CO	5120111040030		GOLF COURSE LAKE		3			++	_	1 1		+ +	\dashv			\dashv					 		
LOWER WABASH	VIGO CO	5120111060010		CHINOOK MINE LAKE NO. 7		3																		
LOWER WABASH	VIGO CO	5120111060010		CHINOOK MINKE LAKE (HONEY CREEK)		3							\perp											
LOWER WABASH	VIGO CO	5120111060020	INB11P1134_00	CHINOOK MINE LAKE NO. 5-C					-+	_			+ +	-	+									
LOWER WABASH LOWER WABASH	VIGO CO VIGO CO	5120111160010 5120111160010		BUSSERON LAKE NO. G-10 BUSSERON LAKE NO. G-4	3 3			-					+ +	-							+	+ + + +		$\overline{}$
LOWER WABASH	SULLIVAN CO	5120111160010		BUSSERON LAKE NO. G-5		3					1 1											1 1 1		
LOWER WABASH	SULLIVAN CO	5120111160010	INB11P1138_00	BUSSERON LAKE NO. G-3	3 3	3																		
LOWER WABASH	SULLIVAN CO	5120111160010		BUSSERON LAKE NO. G-8		3							\perp											
LOWER WABASH	SULLIVAN CO	5120111160020		BUSSERON LAKE NO. F-2		3	\vdash	_					+	_	+							 		
LOWER WABASH LOWER WABASH	SULLIVAN CO SULLIVAN CO	5120111160020 5120111160040	_	BUSSERON LAKE NO. F-1 BUSSERON LAKE NO. I-2	3 3	3		-					+ +	-							+	+ + + +		$\overline{}$
LOWER WABASH	SULLIVAN CO	5120111160070		BUSSERON LAKE NO. J-1	3 3	3																		
LOWER WABASH	GREENE CO	5120111160050	INB11P1144_00	BUSSERON LAKE NO. D-5	3 3	3																		
LOWER WABASH	SULLIVAN CO	5120111160050		BUSSERON LAKE NO. D-9	3 3	3							\perp											
LOWER WABASH	GREENE CO	5120111160060 5120111160100	INB11P1146_00 INB11P1147 00	FRIAR TUCK (NEW HOPE) LAKE		3			-+	_			+ +	-	+									
LOWER WABASH LOWER WABASH	SULLIVAN CO SULLIVAN CO	5120111160100	INB11P1147_00	BUSSERON LAKE NO. L-5 BUSSERON LAKE NO. L-1	3 3	3							+ +	-								+ + + +		
LOWER WABASH	SULLIVAN CO	5120111160100	INB11P1149_00	BUSSERON LAKE NO.B-2		3																		
LOWER WABASH	SULLIVAN CO	5120111160120	INB11P1150_00	BUSSERON LAKE NO. A-4	3 3	3																		
LOWER WABASH	SULLIVAN CO	5120111160120		BUSSERON LAKE NO. A-3	3 3	3	\vdash						+											
LOWER WABASH LOWER WABASH	GREENE CO SULLIVAN CO	5120111160050 5120111160090		CRYSTAL LAKE BASS LAKE	3 3	3	\vdash	-	-+	-	+		+	-	+ +						-	+ + + +		
LOWER WABASH	SULLIVAN CO	5120111160090	_	GOOSE LAKE	3 3	3							+ +									 		
LOWER WABASH	SULLIVAN CO	5120111160090		PUMP LAKE		3																		
LOWER WABASH	SULLIVAN CO	5120111160090	_	TURTLE LAKE	3 3																			
LOWER WABASH	SULLIVAN CO	5120111160090		LONG LAKE (SULLIVAN SF)	3 3					_					-							 		
LOWER WABASH LOWER WABASH	SULLIVAN CO KNOX CO	5120111160090 5120111200010		DUCK LAKE WHITE OAK LAKE 1	3 3		\vdash	\dashv	\dashv	-	+		+	+	+ +	+	+	+		+	+	+ + +		
LOWER WABASH	KNOX CO	5120111200010		WHITE OAK LAKE 2	3 3				++	_	1 1		+ +	\dashv	+ +	+	-				1	 		
LOWER WABASH	SULLIVAN CO	5120111160080	INB11P1161_00	JONAY POND	3 3																			
LOWER WABASH	SULLIVAN CO	5120111160060	INB11P1162_00	J - (PIT) LAKE	3 3						+		\perp			\dashv						+		
LOWER WABASH LOWER WABASH	SULLIVAN CO KNOX CO	5120111160070 51201130201		STICK-UP LAKE WABASH RIVER	3 3 2 4A				+	_	+	4A	+	-	+	+	5	R	\vdash		-	+ + + - +		
LOWER WABASH	KNOX CO	51201130201		WABASH RIVER - UNNAMED TRIBUTARY	3 3				++	_	+ +	4/1	+ +	\dashv	+ +	+	- 3					+ + +		
LOWER WABASH	KNOX CO	51201130201		CITY DITCH	3 3								1									 		
LOWER WABASH	KNOX CO	51201130201		CITY DITCH - UNNAMED TRIBUTARY	3 3																			
LOWER WABASH	KNOX CO	51201130201		CITY DITCH - UNNAMED TRIBUTARY					-		+		+	_	+	+		_		+	-	 		
LOWER WABASH LOWER WABASH	KNOX CO KNOX CO	51201130201 51201130201		CITY DITCH - UNNAMED TRIBUTARY BLAIR DITCH	3 3	3	\vdash	\dashv	+	-	+		+	+	+ +	+	+	+		+	+	+ + +		
LOWER WABASH	KNOX CO	51201130201		SWAN POND DITCH	5A 5A	•			++	-	+ +	5A		5A	+ +	+	-+			1 1	-	 		
LOWER WABASH	KNOX CO	51201130201	INB1322_03A	SWAN POND DITCH - UNNAMED TRIBUTARY																				
LOWER WABASH	KNOX CO	51201130201		MANTLE DITCH	3 3			耳																
LOWER WARASH	KNOX CO KNOX CO	51201130201 51201130203		OLD SWAN POND DITCH	3 3 2 3		\vdash	_	\dashv	_	+		+		+	+		_	\vdash		+	+ + + +		
LOWER WABASH LOWER WABASH	KNOX CO	51201130203		RIVER DESHEE RIVER DESHEE	3 3		\vdash	-	\dashv	-	+ +		+ +	+	+ +	+	-	+	 			+ + + +		
LOWER WABASH	KNOX CO	51201130203		RIVER DESHEE - UNNAMED TRIBUTARY	3 3			\dashv			+ +		+ +	\top								 		
LOWER WABASH	KNOX CO	51201130203	_	RIVER DESHEE - UNNAMED TRIBUTARY	3 3																			
LOWER WABASH	KNOX CO	51201130203		VIEKE DRAINAGE SYSTEM	2 3		$oxed{\Box}$		\bot		$\perp \perp$		$+$ \top		$+$ \top	\bot \Box								
LOWER WABASH	KNOX CO	51201130203		VIEKE DRAINAGE SYSTEM UNNAMED TRIBUTARY	3 3		\vdash		-+	_	+	40	+	-	+ +	\dashv	-	D		 	-	+ + + +		
LOWER WABASH	KNOX CO	51201130204	INB1324_01	WABASH RIVER	2 4A	5B		[4A					5	В						

BASIN	COUNTY	HYDROLOGIC UNIT CODE	ASSESSMENT UNIT ID	ASSESSMENT UNIT NAME	4		42/ 47	and the state of t	Supposition Children Child	Safe of Colors		STEEL CO	RAGIO AND PROPERTY AND PARTY AND PAR	Conni Conni Conni Conni Conni	A COLINICAL COLI	St. durit.			20,45	A SECTION SECT	ST IN THE PROPERTY OF THE PARTY
LOWER WABASH	KNOX CO	51201130206	INB1326_01	WABASH RIVER	3	4A 5	iB	_	+		4A		+		+	5B	+ +				
LOWER WABASH LOWER WABASH	KNOX CO	51201130206 51201130206	INB1326_T1001 INB1326_T1002	WABASH POND WABASH RIVER - UNNAMED TRIBUTARY	3	3	3	+	+	-		_	+ + +	-	+ + +		+				
LOWER WABASH	GIBSON CO	51201130200	INB1320_11002	BROWN DITCH	_	5A	3	_	+++		5A		5A	+			+ +				
LOWER WABASH	GIBSON CO	51201130301	INB1331_T1003	BROWN DITCH - UNNAMED TRIBUTARY	5A	5A	3				5A		5A								
LOWER WABASH	GIBSON CO	51201130301	INB1331_T1005	SKELTON CREEK	5A	5A :	3				5A		5A								
LOWER WABASH	GIBSON CO	5120113050020	INB1332_01	COFFEE BAYOU	2	3	3		\bot				\bot	_			\perp				
LOWER WABASH	GIBSON CO	51201130302	INB1332_01A	COFFEE BAYOU - UNNAMED TRIBUTARY	3	3	3	-	+++	+			+ + +	_	+		+ +			- 	
LOWER WABASH LOWER WABASH	GIBSON CO GIBSON CO	51201130302 51201130302	INB1332_02 INB1332_T1001	BLAIR DITCH RICHLAND CREEK	3	3	3	+	+++				+ + +		+ + +		+ +		-		
LOWER WABASH	GIBSON CO	5120113050020	INB1332_T1002	COFFEE BAYOU - UNNAMED TRIBUTARY	2	3	3						1 1 1								
LOWER WABASH	GIBSON CO	51201130302	INB1332_T1003	LILLY RUN	3	3	3														
LOWER WABASH	GIBSON CO	5120113050020	INB1332_T1004	COON CREEK	2	3	3														
LOWER WABASH	GIBSON CO	51201130302	INB1332_T1005	COFFEE BAYOU - UNNAMED TRIBUTARY	3	3 :	3	+	+++	\dashv	44		+	-	+ + +	ED	+			- - - 	
LOWER WABASH LOWER WABASH	GIBSON CO GIBSON CO	51201130304 51201130305	INB1334_01 INB1335_01	WABASH RIVER LOEFLER DITCH	3	4A 5	-	+	+++	+	4A		+ + +	+	+ + +	5B	+			 	
LOWER WABASH	GIBSON CO	51201130305	INB1335_01	LOEFLER DITCH - UNNAMED TRIBUTARY	3	3	-	_	+ + +	+ +	++	+	+ + +	\dashv	+ + +	- 	+ +			 	
LOWER WABASH	GIBSON CO	51201130305	INB1335_02	SCOTT DITCH	3	3	3														
LOWER WABASH	GIBSON CO	51201130305	INB1335_02A	SCOTT DITCH - UNNAMED TRIBUTARY	_	3	-						\bot \Box		\bot \Box						
LOWER WABASH	GIBSON CO	51201130305	INB1335_02B	SCOTT DITCH - UNNAMED TRIBUTARY		3 :			+	+			+++		+	- FD	+				
LOWER WABASH LOWER WABASH	GIBSON CO GIBSON CO	51201130305 51201130305	INB1335_03 INB1335_T1001	WABASH RIVER WATTS DITCH	3	4A 5	3	+	+	-	4A	_	+ + +	-	+ + +	5B	+				
LOWER WABASH	GIBSON CO	51201130305	INB1335_T1001	WATTS DITCH - UNNAMED TRIBUTARY	3		3	_	 				+ + +		1 1					1 1 1	
LOWER WABASH	GIBSON CO	51201130305	INB1335_T1002	KENIEPE LATERAL	3	3	3														
LOWER WABASH	GIBSON CO	51201130305	INB1335_T1003	LITTLE SUMNER DITCH		3	3														
LOWER WABASH	GIBSON CO	51201130501	INB1351_01	HIGGINBOTHAM DITCH		5A :	3	_	+		5A		5A				+				
LOWER WABASH LOWER WABASH	POSEY CO GIBSON CO	51201130501 51201130501	INB1351_02 INB1351_T1001	HIGGINBOTHAM DITCH SKELTON BRANCH	3 5A	3 5A	3	+	+	-	5A	_	5A	-	+ + +		+				
LOWER WABASH	GIBSON CO	51201130501	INB1351_T1001	HIGGINBOTHAM DITCH		5A :	3		 		5A		5A		+ + +					 	
LOWER WABASH	GIBSON CO	51201130501	INB1351_T1003	JOHNSON DRAIN	5A	5A :	3				5A		5A								
LOWER WABASH	GIBSON CO	51201130501	INB1351_T1004	THOMPSON DITCH		5A :	3				5A		5A								
LOWER WABASH	GIBSON CO	51201130501	INB1351_T1005	BARREN CREEK	5A 3	5A :	3		+		5A		5A	_			+				
LOWER WABASH LOWER WABASH	POSEY CO GIBSON CO	51201130501 51201130502	INB1351_T1006 INB1352_01	HICKORY RIDGE LATERAL BLACK RIVER	2	3	3	+	+++				+ + +		+ + +		+ +		-		
LOWER WABASH	POSEY CO	51201130502	INB1352_02	BLACK CREEK	2	3	3						1 1 1								
LOWER WABASH	POSEY CO	51201130502	INB1352_T1001	BLACK RIVER - UNNAMED TRIBUTARY	3	3	3														
LOWER WABASH	POSEY CO	51201130502	INB1352_T1002	BLACK CREEK - UNNAMED TRIBUTARY	3	3	3						\bot		\perp		\perp				
LOWER WABASH LOWER WABASH	POSEY CO POSEY CO	51201130502 51201130502	INB1352_T1003 INB1352_T1004	BLACK CREEK - UNNAMED TRIBUTARY BLACK CREEK - UNNAMED TRIBUTARY	3	3	3		+++				+ + +	_	+ + +		+ +				
LOWER WABASH	POSEY CO	51201130502	INB1352_11004 INB1352_T1005	BLACK CREEK - UNNAMED TRIBUTARY	3	3	3	-	+++				+ + +		+ + +		+			++++	
LOWER WABASH	POSEY CO	51201130502	INB1352_T1006	BLACK CREEK - UNNAMED TRIBUTARY	_	3	3														
LOWER WABASH	POSEY CO	51201130502	INB1352_T1007	BLACK CREEK - UNNAMED TRIBUTARY		3															
LOWER WABASH	POSEY CO	51201130502		BLACK CREEK - UNNAMED TRIBUTARY		3			+	_											
LOWER WABASH LOWER WABASH	GIBSON CO POSEY CO	51201130502 51201130503	INB1352_T1009 INB1353 01	BLACK CREEK - UNNAMED TRIBUTARY BLACK RIVER		3		+	+++	+	+	_	+	+	+ + +	\dashv	++	+	_	 	
LOWER WABASH	POSEY CO	51201130503	INB1353_01	BLACK RIVER		3		-	 	+ +	++		+ + +	_	+ + +		+			 	
LOWER WABASH	POSEY CO	51201130503	INB1353_02A	BLACK RIVER - UNNAMED TRIBUTARY		3															
LOWER WABASH	POSEY CO	51201130503	INB1353_T1001	BLACK CREEK - UNNAMED TRIBUTARY		3			\bot	\bot	\Box		\bot \bot		+		$\perp \perp$				
LOWER WABASH LOWER WABASH	POSEY CO POSEY CO	51201130503 51201130503	INB1353_T1001A INB1353_T1001B	BLACK CREEK - UNNAMED TRIBUTARY BLACK CREEK - UNNAMED TRIBUTARY		3		+	+++	\dashv	\rightarrow	_	+	+	+ + +	_	+			- - - - -	
LOWER WABASH	POSEY CO	51201130503	INB1353_11001B INB1353_T1002	BLACK RIVER, SOUTHEAST TRIBUTARY		5A		_	+++	+	5A	+	5A	+	+ + +	_	++	+++		+++	
LOWER WABASH	POSEY CO	51201130503	INB1353_T1003	BLACK RIVER, SOUTHEAST TRIBUTARY - UNNAMED TRIBUTARY		3		\dashv	 		- 		+ + +	\dashv	+ + +		+ +			 	
LOWER WABASH	POSEY CO	51201130503	INB1353_T1004	BLACK RIVER, SOUTHEAST TRIBUTARY - UNNAMED TRIBUTARY		3															
LOWER WABASH	POSEY CO	51201130503	INB1353_T1005	BLACK RIVER, SOUTHEAST TRIBUTARY - UNNAMED TRIBUTARY		3			\bot	\perp	\rightarrow		+		+		+				
LOWER WABASH LOWER WABASH	POSEY CO POSEY CO	51201130503 51201130503	INB1353_T1005A INB1353_T1006	BLACK RIVER, SOUTHEAST TRIBUTARY - UNNAMED TRIBUTARY BLACK RIVER, SOUTHEAST TRIBUTARY - UNNAMED TRIBUTARY	_	3		_	+++	+	\rightarrow		+++	_	+		++			- - - 	
LOWER WABASH	POSEY CO	51201130503	INB1353_T1000	BLACK RIVER - UNNAMED TRIBUTARY		3		_	 	+ +	++		+ + +		+ + +		+			- - - 	
LOWER WABASH	GIBSON CO	51201130601	INB1361_01	WABASH RIVER		4A 5					4A					5B					
LOWER WABASH	GIBSON CO	51201130601	INB1361_T1001	GOOSE POND	_	3															
LOWER WABASH	POSEY CO	51201130602	INB1362_01	WABASH RIVER		4A 5		_	+	+	4A		+++	-	+	5B	++			+	
LOWER WABASH LOWER WABASH	POSEY CO POSEY CO	51201130602 51201130603	INB1362_T1001 INB1363 01	WABASH RIVER - UNNAMED TRIBUTARY BIG BAYOU	_	3		+	 	+ +	++		+ + +	\dashv	+ + +	_	++			 	
LOWER WABASH	POSEY CO	51201130603	INB1363_02	WABASH RIVER		4A 5			 	+ +	4A		+ + +	\dashv	+ + +	5B	+			 	
LOWER WABASH	GIBSON CO	51201130603	INB1363_T1001	JOHNSON DITCH	3	3	3														
LOWER WABASH	GIBSON CO	51201130603		BIG BAYOU - UNNAMED TRIBUTARY		3			\bot	\bot	$-\downarrow$		\bot \bot \bot		+		\perp	\Box		$\overline{}$	
LOWER WABASH	GIBSON CO	51201130603	INB1363_T1003	BIG BAYOU - UNNAMED TRIBUTARY	3	3	3														

BASIN	COUNTY	HYDROLOGIC UNIT CODE	ASSESSMENT UNIT ID	ASSESSMENT UNIT NAME		aric Life	A ST	and state	accella serie	M George	et dist	de la	8 () ()	denigi (A STORY OF THE STO	Sent Constitution of the C	LESTISSI LESTISSI LESTISSI	LO LO PER SE LOS		NA SELET	2 4 4 4 4 4 4 4 4 4 4 4 4 4 4 4 4 4 4 4	RIS LITE	\$ \ \ \ \ \ \ \ \ \ \ \ \ \ \ \ \ \ \ \	r Joseph Joseph	
					1	\$\\ \&\\\] 45/ 25 <u>/</u>	MG. M	<u> </u>	di// 6	87 307	43/4	% & /	HUD HUD	/ 410c/ V	9) <u> </u>	40°/ 0'	/ &/_	//		///	/ /			
LOWER WABASH	POSEY CO	51201130603	INB1363_T1004	BIG BAYOU - UNNAMED TRIBUTARY	3	3	3			_			\vdash	\perp		\perp	_								
LOWER WABASH	POSEY CO	51201130603	INB1363_T1005 INB1371 01	WABASH RIVER - UNNAMED TRIBUTARY	2		3	+ +	_	-				+	_	+ +	+								_
LOWER WABASH LOWER WABASH	VANDERBURGH CO VANDERBURGH CO	51201130701 51201130701	INB1371_01 INB1371_02	POND FLAT DITCH MAIDLOW DITCH	3		3	+ +		+				+++	-	+ +	+		+ +						-
LOWER WABASH	VANDERBURGH CO	51201130701	INB1371_02A	WALLENMEYER DITCH	3		3																		
LOWER WABASH	VANDERBURGH CO	51201130701	INB1371_T1001	POND FLAT DITCH - UNNAMED TRIBUARY	2	3	3																		
LOWER WABASH	VANDERBURGH CO	51201130701	INB1371_T1002	POND FLAT DITCH - UNNAMED TRIBUTARY	3	3	3																		
LOWER WABASH	VANDERBURGH CO	51201130701	INB1371_T1003	POND FLAT DITCH - UNAMED TRIBUTARY	2	3	3	\perp					\vdash	\perp	_	+	\perp								
LOWER WABASH	VANDERBURGH CO	51201130701	INB1371_T1004	POND FLAT DITCH - UNNAMED TRIBUTARY	2	3	3			_		_					_								
LOWER WABASH LOWER WABASH	VANDERBURGH CO VANDERBURGH CO	51201130701 51201130701	INB1371_T1004A INB1371_T1005	POND FLAT DITCH - UNNAMED TRIBUTARY POND FLAT DITCH - UNNAMED TRIBUTARY	3	3	3	_		-		-		+++	_	+ +	-								_
LOWER WABASH	VANDERBURGH CO	51201130701	INB1371_T1005	MAIDLOW DITCH - UNNAMED TRIBUTARY	3		3	+ +	_	+		+		++	_	+ +	+			+++					-
LOWER WABASH	VANDERBURGH CO	51201130701	INB1371_T1007	BUENTE CREEK	3	-	3																		
LOWER WABASH	POSEY CO	51201130702	INB1372_01	BIG CREEK	3	_	3																		
LOWER WABASH	VANDERBURGH CO	51201130702	INB1372_T1001	BIG CREEK - UNNAMED TRIBUTARY	3		3											Ţ							
LOWER WABASH	GIBSON CO	51201130702	INB1372_T1002	JORDON CREEK	3	_	3	\bot		4			$oxedsymbol{oxedsymbol{oxedsymbol{eta}}}$	\perp	\perp	$\perp \perp$	\bot		$\perp \perp \downarrow$	\bot					
LOWER WABASH	GIBSON CO	51201130702	INB1372_T1003	NEWMAN LATERAL	3		3	+	$-\!\!\!+\!\!\!\!-$	_	\vdash	-	\vdash	++	$-\!\!\!\!+\!\!\!\!\!-$	++	+		+	\dashv	\dashv	_			_
LOWER WABASH LOWER WABASH	VANDERBURGH CO POSEY CO	51201130702	INB1372_T1004 INB1373_01	BIG CREEK - UNNAMED TRIBUTARY	2	3 5A	3	+		+-	\vdash	5A	$\vdash\vdash$	++	-	++	+		++	+	++		+		\dashv
LOWER WABASH	VANDERBURGH CO	51201130703 51201130703	INB1373_01 INB1373_T1001	BIG CREEK BARR CREEK	3	_		+	-	+		JA.	 	+	+	+ +	+	-	+ +	+	++	-			-
LOWER WABASH	VANDERBURGH CO	51201130703	INB1373_T1001	BARR CREEK - UNNAMED TRIBUTARY	3		3	+		1			 	++		+ +	+ +								\dashv
LOWER WABASH	VANDERBURGH CO	51201130703	INB1373_T1003	BARR CREEK - UNNAMED TRIBUTARY	3	3	3																		
LOWER WABASH	VANDERBURGH CO	51201130703	INB1373_T1004	BARR CREEK - UNNAMED TRIBUTARY	3	3	3																		
LOWER WABASH	VANDERBURGH CO	51201130703	INB1373_T1005	BARR CREEK - UNNAMED TRIBUTARY	3		3																		
LOWER WABASH	POSEY CO	51201130703	INB1373_T1006	BIG CREEK - UNNAMED TRIBUTARY	2	_	3			_		5A				-				_					_
LOWER WABASH LOWER WABASH	POSEY CO POSEY CO	51201130703 51201130703	INB1373_T1007	CANEY CREEK CANEY CREEK	3	-	3	_		-		-		+++	_	+ +	-								_
LOWER WABASH	POSEY CO	51201130703	INB1373_T1008 INB1373_T1009	CLEAR CREEK	2		3	+ +		+		5A		+++	-	+ +	+		+ +						-
LOWER WABASH	POSEY CO	51201130703	INB1373_T1010	BIG CREEK - UNNAMED TRIBUTARY	2		3					5A													-
LOWER WABASH	POSEY CO	51201130704	INB1374_01	BIG CREEK	3	3	3																		
LOWER WABASH	POSEY CO	51201130704	INB1374_01A	BIG CREEK - UNNAMED TRIBUTARY	3	3	3																		
LOWER WABASH	POSEY CO	51201130704	INB1374_T1001	BIG CREEK - UNNAMED TRIBUTARY	3		3	\perp					\vdash	\perp	_	\perp	\perp								
LOWER WABASH	POSEY CO	51201130704	INB1374_T1002	BIG CREEK - UNNAMED TRIBUTARY	3	3	3	+		_		-	\vdash	+	_	+	+		+ +						_
LOWER WABASH LOWER WABASH	POSEY CO POSEY CO	51201130704 51201130704	INB1374_T1003 INB1374_T1004	LICK CREEK LICK CREEK - UNNAMED TRIBUTARY	3	3	3	+ +	_	-		-		+	_	+ +	+								
LOWER WABASH	POSEY CO	51201130705	INB1375_01	NEU CREEK	3		3	+ +		1				+ +											_
LOWER WABASH	POSEY CO	51201130705	INB1375_T1001	NEU CREEK - UNNAMED TRIBUTARY	3	_	3																		
LOWER WABASH	POSEY CO	51201130705	INB1375_T1002	NEU CREEK - UNNAMED TRIBUTARY	3	3	3																		
LOWER WABASH	POSEY CO	51201130705	INB1375_T1003	NEU CREEK - UNNAMED TRIBUTARY	3		3																		
LOWER WABASH	POSEY CO	51201130705	INB1375_T1004	NEU CREEK - UNNAMED TRIBUTARY	3		3	\perp					\vdash	\perp	_	\perp	\perp								
LOWER WABASH	POSEY CO VANDERBURGH CO	51201130705		NEU CREEK - UNNAMED TRIBUTARY		3 5A		-	_	-		5A		5A	_	+	+								
LOWER WABASH LOWER WABASH	VANDERBURGH CO	51201130706 51201130706	INB1376_01 INB1376 T1001	LITTLE CREEK LITTLE CREEK - UNNAMED TRIBUTARY		5A 5A		+ +	_	-		5A 5A		5A	_	+ +	+								-
LOWER WABASH	VANDERBURGH CO	51201130706	INB1376_T1001	LITTLE CREEK - UNNAMED TRIBUTARY		5A		+ +	_	+		5A		++	_	+ +	+			+++					-
LOWER WABASH	VANDERBURGH CO	51201130706	INB1376_T1003	LITTLE CREEK - UNNAMED TRIBUTARY	_	5A		\dashv				5A				 									\exists
LOWER WABASH	POSEY CO	51201130706	INB1376_T1004	WOLF CREEK	5A	3	3							5A											
LOWER WABASH	POSEY CO	51201130706	INB1376_T1005	LITTLE CREEK - UNNAMED TRIBUTARY		3																			
LOWER WABASH	POSEY CO	51201130707	INB1377_01	LITTLE CREEK		3		\perp					\vdash		-	5A	\perp		+	5A	-				_
LOWER WARASH	POSEY CO	51201130707	INB1377_T1001	LITTLE CREEK - UNNAMED TRIBUTARY		3		+	-+	+		-	\vdash	+	-	+	+		+ +	\dashv	+		 		=
LOWER WABASH LOWER WABASH	POSEY CO POSEY CO	51201130707 51201130707	INB1377_T1002 INB1377_T1003	LITTLE CREEK - UNNAMED TRIBUTARY LITTLE CREEK - UNNAMED TRIBUTARY		3		+	-	+	\vdash	+	 	+	+	5A	+	_	+ +	5A	++		 		\dashv
LOWER WABASH	POSEY CO	51201130707	INB1377_T1003	LITTLE CREEK - UNNAMED TRIBUTARY		3		+		+	 	+	 	+	+		+	_	+ +	JA	++	_			\dashv
LOWER WABASH	POSEY CO	51201130707	INB1377_T1003/	LITTLE CREEK - UNNAMED TRIBUTARY		3		\dashv						++	\dashv	 					++				\exists
LOWER WABASH	POSEY CO	51201130708	INB1378_01	MCADOO CREEK		3																			
LOWER WABASH	POSEY CO	51201130708	INB1378_T1001	MCADOO CREEK - UNNAMED TRIBUTARY		3								\bot		$\perp \perp \Gamma$									
LOWER WABASH	POSEY CO	51201130708	INB1378_T1002	MCADOO CREEK - UNNAMED TRIBUTARY		3		\perp		_		_	$\vdash \vdash$	++	$-\!$	\vdash	+		$\perp \perp$	-	\longrightarrow		\vdash		_
LOWER WABASH	POSEY CO	51201130708	INB1378_T1003	OLD BEACH CREEK	_	3		+	-	+		+	\vdash	_	-	+	+		+ +			-			\dashv
LOWER WABASH LOWER WABASH	POSEY CO POSEY CO	51201130708 51201130709	INB1378_T1004 INB1379 01	OLD BROOK BIG CREEK	_	3		+	-	+	 	-	 	5A	+	+ +	+		+ +	++	++	-			\dashv
LOWER WABASH	POSEY CO	51201130709	INB1379_01 INB1379_T1001	BIG CREEK - UNNAMED TRIBUTARY	_	3		+ +	-	+			 		-	+ +	+ +		1 1	+ +	++				\dashv
LOWER WABASH	POSEY CO	51201130709	INB1379_T1002	TRI BROOK	_	3		\dashv							\neg	 					+ +				
LOWER WABASH	POSEY CO	51201130709	INB1379_T1003	OLIVE CREEK	_	3																			
LOWER WABASH	POSEY CO	51201130709	INB1379_T1004	BROOK CREEK	_	3																			
LOWER WABASH	POSEY CO	51201130709	INB1379_T1005	GOAD BROOK	_	3		\dashv		_			$\vdash \vdash$	\bot	$-\!\!\!\!\!+\!\!\!\!\!\!-$	\vdash	+		+	$\perp \downarrow \perp \downarrow$	-+				
LOWER WARASH	POSEY CO	51201130709	INB1379_T1006	INDIAN CREEK	_	3		+	-+	+	\vdash	-	\vdash	F.A.	-	+	+		+ +	\dashv	+		 		_
LOWER WABASH	POSEY CO	51201130709	INB1379_T1007	ALEXANDER CREEK	ЭА	3	3						\Box	5A		\perp				1				I	

BASIN	COUNTY	HYDROLOGIC UNIT CODE	ASSESSMENT UNIT ID		₽ ^C	JA THE LAND SHE THE THE PARTY OF THE PARTY O	*/ **/ **/ (1) (1) (1) (1) (1) (1) (1) (1) (1) (1)	A STORY STORY	Selection of the select			N RE		Connection of the last	NE SEINE	durical durical sessioni			THE STATE OF THE S	Secretarial designation of the second
LOWER WABASH	POSEY CO	51201130709	INB1379_T1008	BIG CREEK - UNNAMED TRIBUTARY	5A		3	_	\perp				5A	+						
LOWER WABASH LOWER WABASH	POSEY CO POSEY CO	51201130709 51201130709	INB1379_T1009 INB1379_T1010	LARGE DRAIN BIG CREEK - UNNAMED TRIBUTARY	3A	3 3	,	-	 	+ +		-	5A	+	- - 	+ +		-	 	
LOWER WABASH	POSEY CO	51201130709	INB1379_T1010	BIG CREEK - UNNAMED TRIBUTARY		3 3		_		+ +		-		+				-		
LOWER WABASH	POSEY CO	51201130709	INB1379_T1011	WABASH RIVER - UNNAMED TRIBUTARY	5A		3						5A							
LOWER WABASH	POSEY CO	51201130801	INB1381_01	WABASH RIVER	2	4A 5	В				4A				51	В				
LOWER WABASH	POSEY CO	51201130801	INB1381_T1001	BLACK RIVER	3	3 3	3			\perp				\perp						
LOWER WARASH	POSEY CO	51201130801	INB1381_T1002	BLACK RIVER - UNNAMED TRIBUTARY	3	3 3	3	_	+	+ +		_	- - - 	+	- 					
LOWER WABASH LOWER WABASH	POSEY CO POSEY CO	51201130801 51201130801	INB1381_T1002A INB1381_T1003	BLACK RIVER - UNNAMED TRIBUTARY BLACK RIVER - UNNAMED TRIBUTARY	3	3 3	2	-		+++			+++	+	-+-					
LOWER WABASH	POSEY CO	51201130801	INB1381_T1004	HARMONY CREEK	3	3 3	3						1 1 1							
LOWER WABASH	POSEY CO	51201130801	INB1381_T1005	HARMONY CREEK - UNNAMED TRIBUTARY	3	3 3	3													
LOWER WABASH	POSEY CO	51201130801	INB1381_T1006	HARMONY CREEK - UNNAMED TRIBUTARY	3	3 3	3							\perp						
LOWER WARASH	POSEY CO	51201130803	INB1383_01	WABASH RIVER	3	4A 5	В	\dashv	+++	+	4A		+	+	51	В			+ + + +	+
LOWER WABASH LOWER WABASH	POSEY CO POSEY CO	51201130803 51201130803	INB1383_01A INB1383_T1001	WABASH RIVER - UNNAMED TRIBUTARY WABASH RIVER, OLD CHANNEL		3 3		\dashv	 	+ +	++	-	 	+ +	- 	++	++		 	
LOWER WABASH	POSEY CO	51201130803	_	RUSH CREEK	3	3 3		-	 	+ +	++		 	+	- 	+ +	++		 	
LOWER WABASH	POSEY CO	51201130803	INB1383_T1003	LONG RUN	3	3 3	3													
LOWER WABASH	POSEY CO	51201130803	INB1383_T1004	SWIFT RUN		3 3				\bot				\Box						
LOWER WABASH	POSEY CO	51201130803	INB1383_T1005	HAWTHORNE CREEK		5A 3	-	_	 	+	5A		+	+	-+-	+	-		 	
LOWER WABASH LOWER WABASH	POSEY CO POSEY CO	51201130803 51201130803	INB1383_T1006 INB1383_T1007	THRALL RUN RUSH CREEK - UNNAMED TRIBUTARY	3	3 3			+++	+		-	 	+	-+					
LOWER WABASH	POSEY CO	51201130804	INB1384 01	WABASH RIVER		4A 5		-		+ +	4A				5	В				
LOWER WABASH	POSEY CO	51201130804	INB1384_01A	WABASH RIVER - UNNAMED TRIBUTARY	3	3 3	3													
LOWER WABASH	POSEY CO	51201130804	INB1384_T1001	ROAD BROOK		3 3	3													
LOWER WABASH	POSEY CO	51201130804	INB1384_T1002	PAHOKA CREEK		3 3	3	_	+				- - - - - - - - - - 	\vdash	- _ -					
LOWER WABASH LOWER WABASH	POSEY CO POSEY CO	51201130805 51201130901	INB1385_01 INB1391 01	WABASH RIVER WABASH RIVER		4A 5			+++	+	4A 4A	-	 	+	51					
LOWER WABASH	POSEY CO	51201130901	INB1391_T1001	BIG CREEK SLOUGH	_	3 3	3		 		7/1		 						 	
LOWER WABASH	POSEY CO	51201130901	INB1391_T1002	PITCHER CREEK	3	3 3	3													
LOWER WABASH	POSEY CO	51201130901	INB1391_T1003	WHIPPLE DITCH		3 3	3							\perp						
LOWER WABASH	POSEY CO	51201130901	INB1391_T1003A	WHIPPLE DITCH - UNNAMED TRIBUTARY	3	3 3	3	_		+		_		+		+ +				
LOWER WABASH LOWER WABASH	POSEY CO POSEY CO	51201130901 51201130902	INB1391_T1003B INB1392_01	WHIPPLE DITCH - UNNAMED TRIBUTARY WABASH RIVER		3 3 4A 5	B	-		+++	4A		5A	+	5	B				
LOWER WABASH	POSEY CO	51201130902	INB1392_T1001	LITTLE CHAIN CUTOFF	3	3 3	3				"		1 1							
LOWER WABASH	POSEY CO	51201130902	INB1392_T1002	WABASH RIVER - UNNAMED TRIBUTARY	3	3 3	3													
LOWER WABASH	POSEY CO	51201130902	INB1392_T1003	OLD RIVER		3 3	3			\perp										
LOWER WABASH LOWER WABASH	POSEY CO POSEY CO	51201130902 51201130902	INB1392_T1004 INB1392_T1005	WABASH RIVER - UNNAMED TRIBUTARY WABASH RIVER - UNNAMED TRIBUTARY	3	3 3	3	-		+++				1						
LOWER WABASH	POSEY CO	51201130902	INB1392_11003	WABASH RIVER	_	4A 5	В	-+	+++		4A		+++	+	5	В				
LOWER WABASH	POSEY CO	51201130903		SLIM POND		3 3														
LOWER WABASH	POSEY CO	51201130903		LEVY SLOUGH		3 3														
LOWER WABASH	POSEY CO	51201130904	INB1394_01	WABASH RIVER		4A 5		_	+		4A		+	+	51	В				
LOWER WABASH LOWER WABASH	POSEY CO	51201130904	INB1394_T1001 INB13B9 T1003	YELLOW POND		3 3 5A 3		\dashv	 	+ +	5A	-	 	+ +	- 	++	++		 	
LOWER WABASH	KNOX CO	5120113020020	INB13P1021_00	MIRROR LAKE		3 3		\dashv	 	+ +		$\neg \vdash$	 	+ +					 	
LOWER WABASH	KNOX CO	5120113020020	INB13P1022_00	OTTER POND		3 3														
LOWER WABASH	KNOX CO	5120113030010	INB13P1023_00	WABASH POND		3 3		_	\bot	+	-	_	\bot	\sqcup						
LOWER WABASH LOWER WABASH	GIBSON CO GIBSON CO	5120113050020 5120113080020	INB13P1024_00 INB13P1025_00	BURNET POND FOOTE POND		3 3		_	+++	+	-+		 	+	-+-	+	-+	-	+ + + +	
LOWER WABASH	POSEY CO	5120113080020	INB13P1025_00	LOST LAKE		3 3		\dashv	+++	+ +	++	-+	 	1 1	- 	+ +	++		 	
LOWER WABASH	POSEY CO	5120113110130		LA ROCHE LAKE		3 3														
LOWER WABASH	POSEY CO	5120113110080		KNOWLES LAKE		3 3														
LOWER WABASH	POSEY CO	5120113100040	INB13P1029_00	PAHOKA CAMP LAKE		3 3			\bot	+	-		\bot	$\downarrow \downarrow \downarrow$						
LOWER WABASH LOWER WABASH	POSEY CO POSEY CO	5120113110160 5120113120010	INB13P1030_00 INB13P1031_00	WEIRS LAKE PITCHER LAKE		3 3		_	- - - 	+			+	+		++			+ + + +	
LOWER WABASH	POSEY CO	5120113120010	INB13P1031_00	HALFMOON POND		3 3		\dashv	 	+ +	- - 		 	+ +		+ +			 	
LOWER WABASH	POSEY CO	5120113130010	INB13P1033_00	GOOSE POND		3 3													 	
LOWER WABASH	POSEY CO	5120113130010	INB13P1034_00	SLIM POND	_	3 3														
LOWER WABASH	VANDERBURGH CO	5120113110110	INB13P1035_00	HAROLD MANN LAKE		3 3			+	+	-		+	$\downarrow \downarrow \downarrow$						
LOWER WABASH LOWER WABASH	VANDERBURGH CO VANDERBURGH CO	5120113110090 5120113110090	INB13P1036_00 INB13P1037_00	MATER DEI PROVINCIAL LAKE NORTH ESTATES LAKE		3 3		\dashv	+++	+			+	+		+			+ + + +	+
LOWER WABASH	VANDERBURGH CO	5120113110090	INB13P1037_00	EDGEWATER LAKE		3 3		-	+++	+	++	_	+++	+	- - 	+++	++	-	+ + + +	
LOWER WABASH	VANDERBURGH CO	5120113110030		BITTNER LAKE		3 3		-	 	+ +	++		 	+	- 	+ +	++		 	
LOWER WABASH	GIBSON CO	5120113050020	INB13P1040_00	GIBSON GENERATING PLANT LAKE		3 3														
LOWER WABASH	GIBSON CO	5120113110030	INB13P1041_00	EUGENE HIPP LAKE	3	3 3	3													

BASIN	COUNTY	HYDROLOGIC UNIT CODE	ASSESSMENT UNIT ID			SURFICITE SEC	Last Last Co	St. John Ton	Sak Bur	South Sign	Solution Septiments	olding of		the contraction of the contracti	it helde	der star		Legil de			Side Ship	*	ode zuren	put disputation of the state of
LOWER WABASH LOWER WABASH	POSEY CO POSEY CO	5120113110110 5120113110050	INB13P1042_00 INB13P1043_00	HAROLD MANN LAKE KOESTER LAKE	3	3	3		-		_	_		+ +	-		+						-	
LOWER WABASH	MONTGOMERY CO	5120113110050	INBO8D2 T1004	DEMEREE CREEK	3	3	3			++				+ +	+		++							
GREAT LAKES	LA PORTE CO	40400010102	INC0112_01	WHITE DITCH			3							1 1	+									
GREAT LAKES	LA PORTE CO	40400010102	INC0112_01A	WHITE DITCH - UNNAMED TRIBUTARY	3	3	3																	
GREAT LAKES	LA PORTE CO	40400010102	INC0112_01B	WHITE DITCH - UNNAMED TRIBUTARY	3	3	3																	
GREAT LAKES	LA PORTE CO	40400010102	INC0112_01C	WHITE DITCH - UNNAMED TRIBUTARY	3	3	3				_			+	_									
GREAT LAKES GREAT LAKES			INC0112_01D INC0112_T1001		3	3	3			+	_	_		+ +	-		+	-		+ +			+++	
GREAT LAKES	LA PORTE CO	40400010102	INC0112_T1001	WHITE DITCH - UNNAMED TRIBUTARY	3	2	3							1 1										
GREAT LAKES	LA PORTE CO	40400010102	INC0112_T1003	WHITE DITCH - UNNAMED TRIBUTARY	3	2	3																	
GREAT LAKES	LA PORTE CO	40400010102	INC0112_T1004	KIMBALL DITCH	3	2	3																	
GREAT LAKES	LA PORTE CO	40400010102	INC0112G_G1092	LAKE MICHIGAN SHORELINE-LAPORTE	2	4A	5B			\perp	_		4A	+		5B	+	5B						
GREAT LAKES	LA PORTE CO LA PORTE CO	40400010103 40400010103	INC0113_01 INC0113_01A	TRAIL CREEK, WEST BRANCH	3	4A 3	3		_	++	_	+	4A	+	-		++				_		+	
GREAT LAKES GREAT LAKES	LA PORTE CO	40400010103	INC0113_01A INC0113_02	TRAIL CREEK, WEST BRANCH - UNNAMED TRIBUTARY TRAIL CREEK, WEST BRANCH	3	4A	3		-+	++	_		4A	+ +	\dashv		++	+					+	
GREAT LAKES	LA PORTE CO	40400010103	INC0113_02	NORRIS DITCH	3	4A			_	+			4A	+ +	\dashv		+							
GREAT LAKES	LA PORTE CO	40400010103	INC0113_T1001A	NORRIS DITCH - UNNAMED TRIBUTARY	3		3																	
GREAT LAKES	LA PORTE CO	40400010103	INC0113_T1002	KEIFFER DITCH	3	4A				$+$ \top			4A	$\perp T$	$\perp \perp = 1$		$+$ \top	\bot		\perp			+	
GREAT LAKES	LA PORTE CO	40400010103	INC0113_T1003	TRAIL CREEK, WEST BRANCH - UNNAMED TRIBUTARY TRAIL CREEK, WEST BRANCH - UNNAMED TRIBUTARY	3	4A 4A			_	+	-	-	4A 4A	+	\dashv		+				+		+	
GREAT LAKES GREAT LAKES	LA PORTE CO LA PORTE CO	40400010103 40400010103	INC0113_T1004 INC0113_T1005	WATERFORD CREEK	3		3				_		4A 4A	+ +	-		+ +						-	
GREAT LAKES	LA PORTE CO	40400010103	INC0113_T1006	WOLF RUN	3	4A	3						4A											
GREAT LAKES			INC0113_T1007		3	3	3																	
GREAT LAKES	LA PORTE CO	40400010104	INC0114_01	TRAIL CREEK, EAST BRANCH	2		3						4A											
GREAT LAKES	LA PORTE CO	40400010104	INC0114_T1001	BULL DITCH	3	3	3			+	_			+ +			+			+ +				
GREAT LAKES GREAT LAKES	LA PORTE CO LA PORTE CO	40400010104 40400010104	INC0114_T1002 INC0114_T1003	MOON DITCH TRAIL CREEK, EAST BRANCH - UNNAMED TRIBUTARY	_	3	3		-	+	_			+ +			+ +			+ +				
GREAT LAKES	LA PORTE CO	40400010104	INC0114_T1004	BOSSERMAN CREEK																				
GREAT LAKES	LA PORTE CO	40400010104	INC0114_T1005	OHMS LAKE INLET	3	3	3																	
GREAT LAKES	LA PORTE CO	40400010104	INC0114_T1006	DINGLER LAKE INLET	_	5A	3						5A				\perp							
GREAT LAKES	LA PORTE CO	40400010105	INC0115_01	TRAIL CREEK	3	4A 3	5B			+	_		4A	+ +		5B	+	5B		+ +				
GREAT LAKES GREAT LAKES	LA PORTE CO	40400010105	INC0115_T1001 INC0115_T1001A	TRAIL CREEK - UNNAMED TRIBUTARY	3	3	3		-	++	_			+ +	-		+++							
GREAT LAKES	LA PORTE CO	40400010105	INC0115_T1002	TRAIL CREEK - UNNAMED TRIBUTARY	2	3	3																	
GREAT LAKES	LA PORTE CO	40400010105	INC0115_T1003	OTTER CREEK AND OTHER TRIBUTARIES	3	3	3																	
GREAT LAKES	ST JOSEPH CO	40400010201	INC0121_01	DOWLING CREEK	_	3	3			\perp				\perp	\perp		\perp							
GREAT LAKES	ST JOSEPH CO LA PORTE CO	40400010201 40400010201	INC0121_02 INC0121_03	DOWLING CREEK - UNNAMED TRIBUTARY DOWLING CREEK - UNNAMED TRIBUTARY	3		3		-		_	_		+ +	-		+						-	
GREAT LAKES GREAT LAKES	LA PORTE CO	40400010201	INC0121_03 INC0121_04	DOWLING CREEK - UNNAMED TRIBUTARY DOWLING CREEK - UNNAMED TRIBUTARY		3	3							+ +	$\overline{}$		+ +							
GREAT LAKES	LA PORTE CO	40400010201	INC0121_05	DOWLING CREEK - UNNAMED TRIBUTARY	_	3								1 1										
GREAT LAKES	LA PORTE CO	40400010204	_	SPRING CREEK - UNNAMED TRIBUTARY	3	5A	3						5A											
GREAT LAKES	LA PORTE CO	40400010204	_	SPRING CREEK - UNNAMED TRIBUTARY	_	5A				\perp			5A	\perp	\perp		\perp							
GREAT LAKES GREAT LAKES	LA PORTE CO LA PORTE CO	40400010204 40400010204	INC0124_T1001B INC0124_T1001B1	SPRING CREEK - UNNAMED TRIBUTARY SPRING CREEK - UNNAMED TRIBUTARY	_	5A 5A			-		_		5A 5A	+			+++			+ +				
GREAT LAKES	LA PORTE CO	40400010204	INC0124_T1001B1	SPRING CREEK - UNNAMED TRIBUTARY	_	5A							5A	1 1										
GREAT LAKES	LA PORTE CO	40400010204	INC0124_T1002	SPRING CREEK - UNNAMED TRIBUTARY	_	4A							4A		5A									<u> </u>
GREAT LAKES			INC0124_T1002A		_	5A							5A											
GREAT LAKES	LA PORTE CO	40400010204	INC0124_T1002B	SPRING CREEK - UNNAMED TRIBUTARY	_	5A				\perp			5A	+	-		+						\perp	
GREAT LAKES GREAT LAKES	LA PORTE CO LA PORTE CO	40400010204 40400010204	INC0124_T1003 INC0124_T1004	SPRING CREEK - UNNAMED TRIBUTARY SPRING CREEK	_	3 4A			_	++	_	_	4A	+	-		++				+		+	
GREAT LAKES	LA PORTE CO	40400010204	INC0124_11004	GALENA RIVER	_	4A			+	+	\dashv		4A 4A	+	\dashv		++						+	
GREAT LAKES	LA PORTE CO	40400010205	INC0125_02	GALENA RIVER	_	4A							4A											
GREAT LAKES	LA PORTE CO	40400010205	INC0125_02A	GALENA RIVER - UNNAMED TRIBUTARY	_	5A							5A											
GREAT LAKES	LA PORTE CO	40400010205	INC0125_02B	GALENA RIVER - UNNAMED TRIBUTARY	_	3				+	-	_		+	-		+				-		+	
GREAT LAKES GREAT LAKES	LA PORTE CO LA PORTE CO	40400010205 40400010205	INC0125_02C INC0125_02D	GALENA RIVER - UNNAMED TRIBUTARY GALENA RIVER - UNNAMED TRIBUTARY	_	3			+	++	+	+		+	\dashv	\vdash	++	-	-+	+	+		+	
GREAT LAKES	LA PORTE CO	40400010205	INC0125_02D	GALENA RIVER - UNNAMED TRIBUTARY	_	3			_	+	-			+ +	\dashv		+		- -	+ +			+	
GREAT LAKES	LA PORTE CO	40400010205	INC0125_03	GALENA RIVER	_	4A							4A											<u> </u>
GREAT LAKES	LA PORTE CO	4040001100050	INC0125_T1001	GALENA RIVER - UNNAMED TRIBUTARY	_	4A							4A											
GREAT LAKES	LA PORTE CO	40400010205	INC0125_T1001A	GALENA RIVER - UNNAMED TRIBUTARY	_	3				\perp				+	-		+						+	
GREAT LAKES GREAT LAKES	LA PORTE CO	40400010205	INC0125_T1001A1 INC0125_T1001A2	GALENA RIVER - UNNAMED TRIBUTARY	_	3			_	++	_	+		+	-		++				_		+	
GREAT LAKES GREAT LAKES	LA PORTE CO	40400010205		GALENA RIVER - UNNAMED TRIBUTARY GALENA RIVER - UNNAMED TRIBUTARY	_	3			-+	++	_			+	+		++		-				+	
GREAT LAKES	LA PORTE CO	40400010205	_	GALENA RIVER - UNNAMED TRIBUTARY	_	4A				++			4A	\dagger	\dashv		+ +							
GREAT LAKES	LA PORTE CO	40400010205	INC0125_T1002A	GALENA RIVER - UNNAMED TRIBUTARY	3	3	3																	

GREAT LAKES			ASSESSMENT UNIT ID	ASSESSMENT UNIT NAME	/,	Suric it	ANT SERVICE	PRESIDENT OF	Stagger Stagger	A COURT CHIEF	Self Self	NOTED SE		A LINE	LA RAPERTO	CONT STI SOLI SEI SEI SOLI SEI	O LEST LA	NO SEE	LESTISSE S	es direction of the second	\$2/ _{\$1.} \$2/		red .
GREAT LAKES	LA PORTE CO LA PORTE CO	40400010205 40400010205	INC0125_T1002A1 INC0125_T1002B	GALENA RIVER - UNNAMED TRIBUTARY GALENA RIVER - UNNAMED TRIBUTARY	3		3		\vdash	-+	-	+				-	+ + -	1	-		\vdash		
GREAT LAKES	LA PORTE CO	40400010205	INC0125_T1002B	GALENA RIVER - UNNAMED TRIBUTARY	3	3	3		\vdash		_	+ +											
GREAT LAKES	LA PORTE CO	40400010205	INC0125_T1003	GALENA RIVER - UNNAMED TRIBUTARY	3		3						5A										
GREAT LAKES	LA PORTE CO	40400010205	INC0125_T1004	GALENA RIVER - UNNAMED TRIBUTARY	3	3	3																
GREAT LAKES	LA PORTE CO	40400010205	INC0125_T1005	WARRICK DITCH	3	3 4A	3			+	_	+	4A		-	_	+ + -	-					
GREAT LAKES GREAT LAKES	LA PORTE CO LA PORTE CO	40400010205 40400010205	INC0125_T1006 INC0125_T1006A	GALENA RIVER - UNNAMED TRIBUTARY GALENA RIVER - UNNAMED TRIBUTARY	3	3 3	3		\vdash	++		+ +	4A				+ + -						
GREAT LAKES	LA PORTE CO	40400010205	INC0125_T1006B	GALENA RIVER - UNNAMED TRIBUTARY	3	2	3					1 1					1						
GREAT LAKES	LA PORTE CO	40400010205	INC0125_T1006B1	GALENA RIVER - UNNAMED TRIBUTARY	3	3	3																
GREAT LAKES	LA PORTE CO	40400010205	INC0125_T1006C	GALENA RIVER - UNNAMED TRIBUTARY	3	3	3			\perp	_	\perp				_			_				
GREAT LAKES GREAT LAKES	LA PORTE CO LA PORTE CO	40400010205 40400010205	INC0125_T1006D INC0125_T1007	GALENA RIVER - UNNAMED TRIBUTARY GALENA RIVER - UNNAMED TRIBUTARY	3	3	3	-	\vdash		_	+++				_			-				
GREAT LAKES	LA PORTE CO	40400010205	INC0125_T1007	GALENA RIVER - UNNAMED TRIBUTARY	3		3				_	+ +					+ + -						-
GREAT LAKES	LA PORTE CO	40400010205	INC0125_T1008	GALENA RIVER - UNNAMED TRIBUTARY	3	5A	3						5A										
GREAT LAKES	LA PORTE CO	40400010102	INC0125_T1071	GALENA RIVER	2		3								\Box						П		
GREAT LAKES	LA PORTE CO	40400010205	INC0125_T1071A	GALENA RIVER - UNNAMED TRIBUTARY	3	3	3		\vdash	\dashv		+	_	\vdash	\dashv		+	+	_	+	-		
GREAT LAKES GREAT LAKES	LA PORTE CO LA PORTE CO	40400010205 40400010205	INC0125_T1071B INC0125_T1071B1	GALENA RIVER - UNNAMED TRIBUTARY GALENA RIVER - UNNAMED TRIBUTARY		3	-		\vdash			+ +					+ + -						
GREAT LAKES	LA PORTE CO	40400010205	INC0125_T1071C	GALENA RIVER - UNNAMED TRIBUTARY		3						1 1											
GREAT LAKES	LA PORTE CO	40400010205	INC0125_T1071D	GALENA RIVER - UNNAMED TRIBUTARY	3	3	3																
GREAT LAKES	LA PORTE CO	40400010205	INC0125_T1071E	GALENA RIVER - ARTIFICIAL PATH	3		3			\rightarrow	_	\perp			\perp		\perp						
GREAT LAKES	LA PORTE CO	40400010205	INC0125_T1076	GALENA RIVER	3	_	3		\vdash		-	+ +				-	+ + -	 	-				
GREAT LAKES GREAT LAKES	LA PORTE CO LA PORTE CO	40400010206 40400010206	INC0126_T1001 INC0126_T1002	SOUTH BRANCH GAILEN - UNNAMED TRIBUTARY SOUTH BRANCH GAILEN - UNNAMED TRIBUTARY		3	-					+++				-			-				
GREAT LAKES	LA PORTE CO	40400010206	INC0126_T1003	SOUTH BRANCH GAILEN - UNNAMED TRIBUTARY	3		3					1 1					1						
GREAT LAKES	LA PORTE CO	40400010206	INC0126_T1004	SOUTH BRANCH GAILEN - UNNAMED TRIBUTARY	3		3																
GREAT LAKES	PORTER CO	40400010302	INC0132_T1012	SALT CREEK - UNNAMED TRIBUTARY		4A	3		\vdash	\rightarrow			4A		4A								
GREAT LAKES GREAT LAKES	PORTER CO PORTER CO	40400010303 40400010303	INC0133_T1026 INC0133_T1027	SQUIRREL CREEK SALT CREEK - UNNAMED TRIBUTARY	4A 4A	4A 4A	3		\vdash	+	-		4A 4A		4A 4A	-	+ + -	1					
GREAT LAKES	TORTER CO	40400010303	INC0133_T1027	SALI CICLEN ONNAMILE INDUTANT	3		3					+ +	7//		7/1		+ + -						
GREAT LAKES	PORTER CO	40400010303	INC0133_T1028	GUSTAFSON DITCH	4A	4A	3						4A		4A								
GREAT LAKES	PORTER CO	40400010303	INC0133_T1029	ROBBINS DITCH	4A		3			\rightarrow		\perp			4A		\bot						
GREAT LAKES GREAT LAKES	PORTER CO LAKE CO	40400010303 40400010503	INC0133_T1030 INC0153 01	SALT CREEK TURKEY CREEK	4A 4A		2		\vdash		-	-	4A 4A		4A 4A	-	+ + -	 	-				
GREAT LAKES	LAKE CO	40400010503	INC0153_01	TURKEY CREEK - UNNAMED TRIBUTARY	4A		3					+ +	40		4A		+ + -						-
GREAT LAKES			INC0132_T1008		3		3																-
GREAT LAKES	PORTER CO	40400010302	INC0132_T1009	CLARK DITCH	3	4A	3						4A										
GREAT LAKES	LAKE CO	40400010504	INC0154_01	DEER RIVER	4A 4A		3		\vdash				4A 4A		4A 4A							40	
GREAT LAKES GREAT LAKES	LAKE CO PORTER CO	40400010504 40400010302	INC0154_T1003 INC0132 T1011A	DEER RIVER TRIBUTARY MERRILLVILLE LAKE LOUISE INLET	3 3	5A	-		\vdash	++			5A		4A		+ + -					4A	
GREAT LAKES	T GITTER GO	10100010001	INC0132_T1011B	THE EGGIOL HILL!		3						1 1	5,1				1						
GREAT LAKES	LAKE CO	40400010504	INC0154_T1004	DEER CREEK- UNNAMED TRIBUTARY		4A							4A		4A								
GREAT LAKES	PORTER CO	40400010303		SALT CREEK - UNNAMED TRIBUTARY		5A			\vdash	\rightarrow			5A										
GREAT LAKES GREAT LAKES	PORTER CO PORTER CO	40400010303 40400010303	INC0133_T1020 INC0133_T1021	SALT CREEK - UNNAMED TRIBUTARY SALT CREEK - UNNAMED TRIBUTARY		5A 4A			\vdash	+	-		5A 4A			-	+ + -	1					
GREAT LAKES	PORTER CO	40400010303	INC0133_T1021	DAMON RUN	3								4A								1		
GREAT LAKES	PORTER CO	40400010303	INC0133_T1023	SWANSON LAMPORTE DITCH		4A							4A										
GREAT LAKES	PORTER CO	40400010303	INC0133_T1024	DAMON RUN	_	4A			\Box	\bot			4A	$oxed{\Box}$	\dashv \dashv						igspace]
GREAT LAKES GREAT LAKES	PORTER CO LAKE CO	40400010303 40400010504	INC0133_T1025 INC0154 T1005	DAMON RUN - UNNAMED TRIBUTARY DEER RIVER - UNNAMED TRIBUTARY	_	4A 4A			\vdash	+	+		4A 4A	++	4A	+	+	+	-	++-	+		
GREAT LAKES	LAKE CO	40400010504	INC0154_11005 INC0155 T1002	TURKEY CREEK - UNNAMED TRIBUTARY		4A 4A				++	+		4A 4A		4A 4A	+	+ + -	++	+	++-	+ +	- 	
GREAT LAKES	LAKE CO	40400010506	_	DUCK CREEK - UNNAMED TRIBUTARY	4A	4A	3						4A		4A								
GREAT LAKES	LAKE CO	40400010507	INC0157_01	DEEP RIVER		4A			\Box				4A		4A		$\perp \perp$				$oxed{\Box}$		
GREAT LAKES GREAT LAKES	LAKE CO	40400010507	INC0157_T1002 INC0133 T1031	SPROUT DITCH		4A 4A			\vdash	+	+		4A 4A	++	4A	+	+		_		+		
GREAT LAKES	PORTER CO	40400010303	INC0133_T1031	PEPPER CREEK	_	2 2			 	+	+	+ +	4A	++	\dashv	+	++-	+	+		+	+++	
GREAT LAKES	PORTER CO	40400010303	INC0133_T1033	SALT CREEK	_	4A							4A										
GREAT LAKES			INC0133_T1033A			3																	
GREAT LAKES	LA DODTE CO	40400040202	INC0133_T1088	CALT CREEK LININAAMED TRIBLITARY	_	3			\vdash	\rightarrow	-	+		++	\dashv	-	+	+			+		
GREAT LAKES GREAT LAKES	LA PORTE CO LA PORTE CO	40400010303 40400010401	INC0133_T1088A INC0141 01	SALT CREEK - UNNAMED TRIBUTARY LITTLE CALUMET RIVER, EAST ARM		3 4A			 	++	+	+ +	4A	++	5A	+	+ + -	+ +		 	+ +		
GREAT LAKES			INC0141_01A		_	3				++	\dashv	+ +		+ +	}	+	 				1 1		
GREAT LAKES	LA PORTE CO	40400010401	INC0141_T1001	LITTLE CALUMET RIVER, EAST ARM - UNNAMED TRIBUTARY	_	2																	
GREAT LAKES GREAT LAKES	PORTER CO LA PORTE CO	40400010401 40400010401	INC0141_T1002 INC0141_T1003	LITTLE CALUMET RIVER, EAST ARM - UNNAMED TRIBUTARY REYNOLDS CREEK	_	2			\vdash	\rightarrow		+			5A 5A	\perp	+				\vdash		

BASIN	COUNTY	HYDROLOGIC UNIT CODE	ASSESSMENT UNIT ID	ASSESSMENT UNIT NAME	/*	July stated	to the second	THE NEW TON	got de	Seried S			AGE OF		No Carlo Car		Str. Str.	the second secon	St. July St.
GREAT LAKES	LA PORTE CO	40400010401	INC0141_T1004	LITTLE CALUMET RIVER, EAST ARM - UNNAMED TRIBUTARY		5A 3	1				5A	5A							
GREAT LAKES	PORTER CO	40400010402	INC0142_01	LITTLE CALUMET RIVER, EAST ARM		4A 3		_		+	4A	5A		A			-		
GREAT LAKES GREAT LAKES	LA PORTE CO PORTER CO	40400010402 40400010402	INC0142_T1001 INC0142_T1002	LITTLE CALUMET RIVER, EAST ARM - UNNAMED TRIBUTARY LITTLE CALUMET RIVER, EAST ARM - UNNAMED TRIBUTARY	5A	5A 3			+ + +	+	5A 5A	5A 5A	5	A	+ +		+		
GREAT LAKES	PORTER CO	40400010402	INC0142_T1002	LITTLE CALUMET RIVER, EAST ARM - UNNAMED TRIBUTARY	5A	5A 3		_	1 1 1		5A	5A		1 1 1					
GREAT LAKES	PORTER CO	40400010402	INC0142_T1004	LITTLE CALUMET RIVER, EAST ARM - UNNAMED TRIBUTARY	5A	5A 3					5A	5A	5	Α					
GREAT LAKES	PORTER CO	40400010403	INC0143_04	LITTLE CALUMET RIVER, EAST ARM	5A	4A 2	!				4A	5A							
GREAT LAKES	PORTER CO	40400010403	INC0143_T1005	LITTLE CALUMET RIVER, EAST ARM - UNNAMED TRIBUTARY	5A				5A		5A	5A	5	Α					
GREAT LAKES GREAT LAKES	PORTER CO	40400010403	INC0143_T1006 INC0143_T1006A	COFFEE CREEK BASIN	5A 3	5A 3		_	+	+ +	5A	5A	+ +		+ +				
GREAT LAKES	PORTER CO	40400010403	INC0143_T1000A	COFFEE CREEK - UNNAMED TRIBUTARY	5A	2 3		-	+ + +	+ +	++-	5A	5	A			+		
GREAT LAKES	PORTER CO	40400010403	INC0143_T1008	PETERSON DITCH	5A	5A 3					5A	5A	1 1						
GREAT LAKES	LAKE CO	40400010501	INC0151_01	MAIN BEAVER DAM DITCH	4A	4A 3	1			4	4A 4A	4A	4	A					
GREAT LAKES	LAKE CO	40400010501	INC0151_T1001	MAIN BEAVER DAM DITCH - UNNAMED TRIBUTARY		2 3			+		4A	4A	5	Α					
GREAT LAKES	LAKE CO	40400010501	INC0151_T1002	MAIN BEAVER DAM DITCH - UNNAMED TRIBUTARY	3	3 3 4A 3		_	+	+ +	4A 4A	4A	1 1	<u> </u>	+ +				
GREAT LAKES GREAT LAKES	LAKE CO	40400010502	INC0151_T1003 INC0152_04	MAIN BEAVER DAM DITCH	5A	4A 3		5/	4 	+ + +	4A 4A 4A	4A 4A		A	+ +	+	+		
GREAT LAKES	LAKE CO	40400010502	INC0152 T1007	MAIN BEAVER DAM DITCH - UNNAMED TRIBUTARY	3	3 3			+++		 " 		+ + -	1					
GREAT LAKES	LAKE CO	40400010502	INC0152_T1008	SMITH DITCH	4A	4A 3				4	4A 4A								
GREAT LAKES	LAKE CO	40400010502	INC0152_T1009	NILES DITCH		4A 3				1 1	4A 4A	4A	4	Α					
GREAT LAKES	LAKE CO	40400010502	INC0152_T1010	NILES DITCH - UNNAMED TRIBUTARY	3	3 3		_	+	+	+			+					
GREAT LAKES GREAT LAKES	LAKE CO LAKE CO	40400010502 40400010508	INC0152_T1011 INC0158_01	NILES DITCH - UNNAMED TRIBUTARY DEEP RIVER	3	2 2			+ + +	+	+	4A	+ +	+ + + -	+ +		+		
GREAT LAKES	LAKE CO	40400010503	INC0153_01	TURKEY CREEK - UNNAMED TRIBUTARY		3 3		_	1 1 1	1 1	4A	4A	4	A					
GREAT LAKES	LAKE CO	40400010503	INC0153_T1002	TURKEY CREEK - UNNAMED TRIBUTARY	3	3 3													
GREAT LAKES	LAKE CO	40400010503	INC0153_T1003	TURKEY CREEK - UNNAMED TRIBUTARY		4A 3	1			4	4A 4A	4A							
GREAT LAKES	LAKE CO	40400010508	INC0158_T1002	DEEP RIVER - UNNAMED TRIBUTARY		4A 3		_	+		4A	4A		+					
GREAT LAKES GREAT LAKES	LAKE CO LAKE CO	40400010503 40400010508	INC0153_T1005 INC0158_T1005	TURKEY CREEK - UNNAMED TRIBUTARY LITTLE CALUMET RIVER	4A	4A 3	R		+ + +	+ + +	4A 4A 4A	4A 4A	+ +	5B	+ +		+		
GREAT LAKES	LAKE CO	40400010504	INC0154 T1001	DEER CREEK	4A	4A 3			1 1 1	1 4	4A 4A	4A	4	A			+		
GREAT LAKES	LAKE CO	40400010504	INC0154_T1002	DEER RIVER - UNNAMED TRIBUTARY	3	3 3													
GREAT LAKES	LAKE CO	40400010509	INC0159_02	LITTLE CALUMET	4A		!				4A	4A							
GREAT MIAMI	FRANKLIN CO	50800030502	ING0352_T1006	RIGHTHAND FORK SALT CREEK	4A	4A 2	2	_	 	+	4A	4A	4	A 5B				4B	
LOWER WABASH GREAT LAKES	SULLIVAN CO LAKE CO	5120111150020 40400010505	INB11P1028_00 INC0155_01	TURTLE CREEK RESERVOIR TURKEY CREEK	4B 4A			-	+ + +	+ + +	4A 4A	4B 4A		36				46	
GREAT LAKES	LAKE CO	40400010505	INC0155 01A	TURKEY CREEK - UNNAMED TRIBUTARY	3	3 3			1 1 1										
GREAT LAKES	LAKE CO	40400010507	INC0155_T1001	TURKEY CREEK - UNNAMED TRIBUTARY	3	3 3													
GREAT LAKES	DE KALB CO	41000030701	INA0371_01	DIEHL DITCH	4C						\bot	4C							
GREAT LAKES GREAT LAKES	LAKE CO	40400010505 40400010505	INC0155_T1003 INC0155_T1003A	TURKEY CREEK - UNNAMED TRIBUTARY TURKEY CREEK - UNNAMED TRIBUTARY	4A 3	4A 3		_	+	+ + +	4A 4A	4A	4	Α			-		
GREAT LAKES	LAKE CO	40400010505	INC0155_11003A	DUCK CREEK		4A 3			+++	+ + ,	4A 4A	4A	4	A			+		
GREAT LAKES	LAKE CO	40400010506	INC0156 01A	DUCK CREEK - UNNAMED TRIBUTARY		3 3			1 1 1				+ + -	1					
GREAT LAKES			INC0156_01B			3 3													
GREAT LAKES			INC0156_01C			3 3			+		\perp								
GREAT LAKES GREAT LAKES			INC0156_01D INC0156_01E			3 3		_	+	+ +	+		+ +		+ +				
GREAT LAKES	LAKE CO	40400010506	INC0156_01E	DUCK CREEK - UNNAMED TRIBUTARY		3 3			+++	+	+						+		
GREAT LAKES	LAKE CO	40400010506	INC0156_T1002	DUCK CREEK - UNNAMED TRIBUTARY		3 3		\dashv	1	1			++	1 1 1			1		
GREAT LAKES	DE KALB CO	41000030701	INA0371_02	DIEHL DITCH		3 3						4C							
GREAT LAKES	LAKE CO	40400010506	INC0156_T1004	DUCK CREEK - UNNAMED TRIBUTARY		3 3			 	\perp			\perp	\perp	$\perp \perp \perp$		1		
GREAT LAKES	NOBLE CO	41000030701	INA0371_T1002	DIEHL DITCH - UNNAMED TRIBUTARY		3 3		_	+	+	-+-	4C							
GREAT LAKES GREAT LAKES		+	INC0157_01A INC0157_01B			3 3		\dashv	+ + +	+ +			++	 	+ +	++-	+		
GREAT LAKES	LAKE CO	40400010507	INC0157_T1001	DEEP RIVER - UNNAMED TRIBUTARY		3 3		\dashv	 	+ +			++	1 1 1					
GREAT LAKES	DE KALB CO	41000030701	INA0371_T1003	DIEHL DITCH - UNNAMED TRIBUTARY		3 3						4C							
GREAT LAKES	LAKE CO	40400010507	INC0157_T1003	DEEP RIVER - UNNAMED TRIBUTARY		3 3			+	\perp		+	$\bot\bot$	$\overline{+}$		\perp	_		
GREAT LAKES	LAKE CO	40400010507	INC0157_T1004	DEEP RIVER - UNNAMED TRIBUTARY		3 3		-	 	+	-	\square	+	 	+ +	+	+		
GREAT LAKES UPPER WABASH	LAKE CO WELLS CO	40400010507 51201010703	INC0157_T1005 INB0173 01	DEEP RIVER - UNNAMED TRIBUTARY ROCK CREEK	_	3 3		-	+ + +	+ +		4C	+ +	+ + +	+ +	++-	+		
GREAT LAKES	LAKE CO	40400010508	INC0158_T1001	DEEP RIVER - UNNAMED TRIBUTARY		3 3		\dashv	 	1 +		10		1 1 1			+		
UPPER WABASH	WELLS CO	51201010704	INB0174_01	ROCK CREEK	_	5A 5E					5A	4C		5B					
GREAT LAKES	LAKE CO	40400010508	INC0158_T1003	DEEP RIVER -UNNAMED TRIBUTARY		3 3			\perp	\perp	\perp	-	\bot	\perp	\Box	\perp	1		
		140400010500	LINICOTED TIOOA	IDEED DIVED LINIMANED TRIBLITARY				- 1	1 1 1	1 1	1 1	1 1 1	1 1	1 1 1	i 1	1 1	1		
GREAT LAKES	LAKE CO	40400010508	INC0158_T1004	DEEP RIVER -UNNAMED TRIBUTARY		3 3		_	+ + +	+		10	+	+ + +	+ +	+ +	-		
	LAKE CO GRANT CO LAKE CO	51201030507 40400010509	INB0357_T1003 INC0159 01	LITTLE CREEK BURNS DITCH	4C	3 3 4A 5E	1				4A 4A	4C 4C		5B					

BASIN	COUNTY	HYDROLOGIC UNIT CODE	ASSESSMENT UNIT ID	ASSESSMENT UNIT NAME		Junic Life	15 15 15 15 15 15 15 15 15 15 15 15 15 1	Surice Sur	ort of	su disoi			O' SECION		Control of the state of the sta	SE SERVICE SER			Julied 1	\$2 4th 11	AND STATE	00 000 11 1 1 1 1 1 1 1 1 1 1 1 1 1 1 1	the state of the s
					/20	Mr. Sto		BILL MICHE	ANN DOWN	Child C	88 ¹ / 310 ⁴ 17	18 E	G) 44 4	SELL ME			31 ³ / 3 ⁶ /	//,	//	/ %	//		
GREAT LAKES	PORTER CO	40400010509	INC0159_T1001	WILLOW CREEK	5A	4A	3				5 <i>A</i>			4A									
GREAT LAKES	LA PORTE CO	40400010601		BROWN DITCH	3		3					4					+	\perp					
GREAT LAKES GREAT LAKES	PORTER CO	40400010601	INC0161_02 INC0161 T1002	BROWN DITCH	3		3			-		5A	-	\vdash		_	+	+		+	_	+	
GREAT LAKES	PORTER CO	40400010602	INC0162 01	WEILAND DITCH	3		3										+ +	+ +					
GREAT LAKES	PORTER CO	40400010602	INC0162_02	DUNES CREEK	3	3	3																
GREAT LAKES	PORTER CO	40400010602	INC0162_03	DUNES CREEK	5A		3					5A	\perp	5A			\perp	\perp					
GREAT LAKES GREAT LAKES	PORTER CO	40400010601	INC0162_T1001 INC0163 NI	KINZELE DITCH	3	5A 3	3					5A	 			_	+	+ +				 	
GREAT LAKES	LAKE CO	40400010603	INC0163_NI INC0163_T1001	INDIANA HARBOR CANAL	2		5B					5A	+ + -			-	5B	+ +					
GREAT LAKES	LAKE CO	40400010603	INC0163_T1002	WOLF LAKE INLET (IN)	5A	_	3					5A		5A		5A			5A				
GREAT LAKES	LAKE CO	40400010603	INC0163G_G1074	LAKE MICHIGAN SHORELINE EAST OF IHC	2	_	5B 2					4A			5B		5B						
GREAT LAKES	LAKE CO	40400010603	INC0163G_G1075	LAKE MICHIGAN SHORELINE WEST OF IHC	2 5A	_	5B 2		$\vdash \vdash$	-		4A	5A	\vdash	5B	-	5B 5B	+	-	++			
GREAT LAKES GREAT LAKES	LAKE CO PORTER CO	40400010603 40400010603	INC0163G_G1078 INC0163G_G1093	INDIANA HARBOR LAKE MICHIGAN SHORELINE-DUNES	5A 2	-	5B 5B		 	_		4A		\vdash	5B 5B	-+	5B 5B	++	-	+ + +	_	+ +	
GREAT LAKES	LA PORTE CO	40400010603	INC0184_T1080	KINZELE DITCH AND TRIBS	3	5A			 			5A		\vdash	1 35	\vdash	35	+		 	\vdash	1 1	
GREAT LAKES	LAKE CO	4040001020020	INC01P1002_00	MARQUETTE PARK LAGOONS (WEST)	3	3	5B										5B						
GREAT LAKES	LAKE CO	4040001020020	INC01P1002_T1085	MARQUETTE PARK LAGOONS (WEST-OSRW)	3	_	5B							oxdot	\Box		5B	$\downarrow \downarrow \downarrow$		\Box			
GREAT LAKES GREAT LAKES	LAKE CO PORTER CO	4040001030060 4040001050010	INC01P1007_00 INC01P1011 00	GEORGE, LAKE SAGERS LAKE	3	-	3		\vdash	-		_	+ +	\vdash	- - - 	-+	+	++		+	-+	+ +	
GREAT LAKES	PORTER CO	4040001050010	INC01P1011_00	LOUISE, LAKE	3	-	3		 	+		+	++-	\vdash	- - 	+	+ +	+	_	+++	\dashv	+ + -	
GREAT LAKES	PORTER CO	4040001050040	INC01P1016_00	LOOMIS LAKE	3	-	2 3																
GREAT LAKES	LAKE CO	4040001020010	INC01P1019_00	WOLF LAKE	2	-	3													5A			
GREAT LAKES	LAKE CO	4040001030030	INC01P1021_00	HERMIT LAKE	3		3										+	+					
GREAT LAKES GREAT LAKES	PORTER CO PORTER CO	4040001050010 4040001060030	INC01P1022_00 INC01P1024_00	SILVER LAKE CARLSON POND	3		3						++-			_	+	+ +					
GREAT LAKES	PORTER CO	4040001050010	INC01P1025 00	BULLS-EYE LAKE	3		3																
GREAT LAKES	PORTER CO	4040001060020	INC01P1026_00	RICE LAKE	3	3	3																
GREAT LAKES	PORTER CO	4040001060030	INC01P1027_00	BILLINGTON LAKE	3		3						\perp				\perp	\perp					
GREAT LAKES GREAT LAKES	PORTER CO PORTER CO	4040001060030 4040001060030	INC01P1028_00 INC01P1029 00	MORGAN LAKE CHUBB LAKE	3	-	3			-		+	+			-+	+	+			-	+ +	
GREAT LAKES	PORTER CO	4040001060030	INC01P1029_00	PRATT LAKE	3		3					+	+ + -			_	+ +	+ +					
GREAT LAKES	PORTER CO	4040001060030	INC01P1031_00	CHESTNUT LAKES	3	3	3																
GREAT LAKES	PORTER CO	4040001060030	INC01P1032_00	MUD LAKE	3	-	3																1
GREAT LAKES	PORTER CO PORTER CO	4040001050050 4040001030050	INC01P1033_00 INC01P1034_00	ROBBINS POND NORMAN OLSON LAKE	3	3	3						 			_	+	+++			_		
GREAT LAKES GREAT LAKES	LAKE CO	4040001030050	INC01P1034_00	TROUTHAVEN LAKE	3		3									-	+++	+++					
GREAT LAKES	LAKE CO	4040001030010	INC01P1036_00	BINGO LAKE	3	-	3																
GREAT LAKES	LAKE CO	4040001030010	INC01P1037_00	GOLF LAKE	3	_	3																
GREAT LAKES	LA PORTE CO	4040001100060	INC01P1038_00	HOG LAKE	3	_	3										+	+					
GREAT LAKES GREAT LAKES	PORTER CO LAKE CO	4040001050040 4040001030020	INC01P1039_00 INC01P1040 00	SPECTACLE LAKE MAC JOY LAKE		3	3 3						 				+	+ +					
GREAT LAKES	LAKE CO	4040001030020	INC01P1041_00	ROBINSON LAKE		3																	
GREAT LAKES	LAKE CO	4040001030030	INC01P1042_00	FANCHER LAKE		3																	
GREAT LAKES	LA PORTE CO	4040001070010	INC01P1043_00	DINGLER LAKE		3			\vdash	-		_	+-	\vdash	-	$-\downarrow$	+	+		$\sqcup \sqcup$		+	
GREAT LAKES GREAT LAKES	LA PORTE CO LA PORTE CO	4040001070010 4040001070010	INC01P1044_00 INC01P1045_00	OHMS LAKE BROWDY LAKE		3		 	 	-		+	+ + -	\vdash	- - - 	+	+ +	++	-	+ + +	+	+ +	
GREAT LAKES	LA PORTE CO	4040001070010	INC01F1045_00	CLARE LAKE		3				+		+	+ + -		 	\dashv	+ +	+		 	\dashv		
GREAT LAKES	LA PORTE CO	4040001100010	INC01P1047_00	DAVIDSON LAKE		3																	
GREAT LAKES	LA PORTE CO	4040001100070	INC01P1048_00	POTTAWATTOMIE LAKE		3			\vdash					$\vdash \vdash$	-		+	+		\Box			
GREAT LAKES GREAT LAKES	LA PORTE CO LA PORTE CO	4040001100050 4040001060010	INC01P1049_00 INC01P1050 00	TEE LAKE RYDEN LAKES		3			\vdash	-		-	+-	\vdash		-+	+	+		++		+	
GREAT LAKES	LA PORTE CO	4040001060010	INC01P1050_00	SWEDE LAKE		3						+	+ + -		- - - 	+	+ +	+ +	+	+	-+		
GREAT LAKES	LA PORTE CO	4040001060010	INC01P1052_00	ROUND LAKE		3																	
GREAT LAKES	LA PORTE CO	4040001060010	INC01P1053_00	WALTON LAKE	_	3												\Box					<u> </u>
GREAT LAKES GREAT LAKES	LA PORTE CO LA PORTE CO	4040001060010	INC01P1054_00	LEE, LAKE HILDEBRAND LAKE	_	3			\vdash	+-		+	 	$\vdash \vdash$	-	+	+	+		+	-	+ +	
GREAT LAKES GREAT LAKES	LA PORTE CO	4040001060010 4040001040030	INC01P1055_00 INC01P1056_00	GRAND BOULEVARD LAKE		3			 	+		+	+ + -	\vdash	- - 	+	+ +	+		+ + + +	+	+ + -	
GREAT LAKES	PORTER CO	4040001040030	INC01P1057_00	LONG LAKE	_	3									 			+ +					
GREAT LAKES	PORTER CO	4040001040030	INC01P1058_00	MINNEHAHA, LAKE		3																	
GREAT LAKES	LAKE CO	40,40004,400050	INC01P1059_00	GEORGE, LAKE		3			\vdash	-		_	+-	\vdash	-	$-\downarrow$	+	+		$\sqcup \sqcup$		+	
GREAT LAKES GREAT LAKES	LA PORTE CO PORTER CO	4040001100060 4040001060030	INC01P1062_00 INC01P1063_00	WALLACE LAKE OLD LONGS (TRATEBAS) MILL DAM		3			\vdash	+		-	+	\vdash	- - - 	+	+	++	-+	++	-	+ + -	
GREAT LAKES	LA PORTE CO	4040001000050		LA LUMIERE LAKE		3				+			+ + -			-+	+ +	+ +		 	_		
GREAT LAKES	LA PORTE CO	4040001100050	INC01P1065_00	JACK RAGLE LOW HEAD DAM	_	3																	
GREAT LAKES	LA PORTE CO	4040001100050	INC01P1066_00	SEVEN SPRINGS LAKE	3	3	3																

BASIN	COUNTY	HYDROLOGIC UNIT CODE	ASSESSMENT UNIT ID	ASSESSMENT UNIT NAME		auticité,	St. J.St.	Sur ton	a suppir	A CHILLIA	SQUED SQUE	a display		ST. CHILL	di shi	28/05/	ANGELIE		A COS	S. S	National Second	20145	and siling of the state of the	STATE TO STATE OF STA
GREAT LAKES	PORTER CO	4040001050020	INC01P1067 00	CYRUS MOAYAD LAKE	3	3	₹ <u>₹</u> ₹	/ KY	bin.	8/8/	(0)	40/4	8 (S)	44/ 41	141	41°/ 40/	(KD)	<u>%/ %/</u>	₹ //	/ /				
GREAT LAKES	LA PORTE CO	4040001030020	INC01P1077_00	UNNAMED LAKE	_	3	3		_		_					+ +	+					-		
GREAT LAKES	LAKE CO	4040001020020	INC01P1083_00	MARQUETTE PARK LAGOONS (EAST)	3	3 5	В											5	В					
GREAT LAKES	LAKE CO	4040001020020		MARQUETTE PARK LAGOONS (EAST-OSRW)	_	3 5				+		_				\perp		5	В					
OHIO TRIBUTARIES	PERRY CO	51402010101	INE0111_01	DEER CREEK	_	2	3		_	+	-	-		-		+ +		+ +				-		
OHIO TRIBUTARIES OHIO TRIBUTARIES	PERRY CO PERRY CO	51402010101 51402010101	INE0111_02 INE0111_03	MIDDLE DEER CREEK MIDDLE DEER CREEK	_	2	-		_	+	_	-		1		+ +	-	+ +					 	
OHIO TRIBUTARIES	PERRY CO	51402010101	INE0111_03	DEER CREEK - UNNAMED TRIBUTARY	_	3										1 1								
OHIO TRIBUTARIES	PERRY CO	51402010101	INE0111_T1002	MIDDLE DEER CREEK	3	2	3																	
OHIO TRIBUTARIES	PERRY CO	51402010101	INE0111_T1003A	MIDDLE DEER CREEK - UNNAMED TRIBUTARY	_	3																		
OHIO TRIBUTARIES	PERRY CO	51402010101	INE0111_T1004A	MIDDLE DEER CREEK - UNNAMED TRIBUTARY	_	3				+	_	_				+		+ +				_	 	
OHIO TRIBUTARIES OHIO TRIBUTARIES	PERRY CO PERRY CO	51402010101 51402010101	INE0111_T1005 INE0111_T1006	MURMER CREEK MILLER BRANCH	_	3	3		_	+	-	-		-		+		+				-		
OHIO TRIBUTARIES	PERRY CO	51402010101	INE0112 01	LITTLE DEER CREEK	_		3			+		+				+ +								
OHIO TRIBUTARIES	PERRY CO	51402010102	INE0112_02	LITTLE DEER CREEK	_	3																		
OHIO TRIBUTARIES	PERRY CO	51402010102	INE0112_03	LITTLE DEER CREEK	3	3	3																	
OHIO TRIBUTARIES	PERRY CO	51402010102	INE0112_04	LITTLE DEER CREEK	_		3				_													
OHIO TRIBUTARIES	PERRY CO	51402010102	INE0112_05	LITTLE DEER CREEK	_	3	3		_		_	_		_		+	_	+						
OHIO TRIBUTARIES OHIO TRIBUTARIES	PERRY CO PERRY CO	51402010101 51402010102	INE0112_T1001 INE0112_T1002	LITTLE DEER CREEK LITTLE DEER CREEK - UNNAMED TRIBUTARY	_	3	3		-	+++	-	-		_		+	_	+ +	+	_		-		
OHIO TRIBUTARIES	PERRY CO	51402010102	INE0112_T1003	LITTLE DEER CREEK - UNNAMED TRIBUTARY	_	3				+		+				+ +								
OHIO TRIBUTARIES	PERRY CO	51402010102	INE0112_T1004	LITTLE DEER CREEK - UNNAMED TRIBUTARY	_	3										1 1								
OHIO TRIBUTARIES	PERRY CO	51402010102	INE0112_T1005	NEGLIE CREEK	3	3	3																	
OHIO TRIBUTARIES	PERRY CO	51402010102	INE0112_T1006	NEGLIE CREEK	_	3				\perp														
OHIO TRIBUTARIES	PERRY CO	51402010102	INE0112_T1007	NEGLIE CREEK - UNNAMED TRIBUTARY	_	3			_	+	_	_				+	_							
OHIO TRIBUTARIES OHIO TRIBUTARIES	PERRY CO PERRY CO	51402010102 51402010102	INE0112_T1008 INE0112_T1009	NEGLIE CREEK - UNNAMED TRIBUTARY CANEY BRANCH		3			-	+++	-	-		_		+	_	+ +	+	_		-		
OHIO TRIBUTARIES	PERRY CO	51402010102	INE0112_T1009	CANEY BRANCH	_	3			+	++	+	+		+		+ +	-						- 	
OHIO TRIBUTARIES	PERRY CO	51402010102	INE0112_T1013A	CANEY BRANCH	_	3																		
OHIO TRIBUTARIES	PERRY CO	51402010102	INE0112_T1013B	CANEY BRANCH	3	3	3																	
OHIO TRIBUTARIES	PERRY CO	51402010103	INE0113_01	DEER CREEK	_		3			\perp		5A												
OHIO TRIBUTARIES	PERRY CO	51402010103	INE0113_02	DEER CREEK		2				+	_	5A				+		+ +					 	
OHIO TRIBUTARIES OHIO TRIBUTARIES	PERRY CO PERRY CO	51402010102 51402010103	INE0113_03 INE0113 T1001	DEER CREEK DEER CREEK - UNNAMED TRIBUTARY		3	3		-	+	+	+	 	-		+	-	+						
OHIO TRIBUTARIES	PERRY CO	51402010103	INE0113_T1001	EAST DEER CREEK	_		3		_	+ +	-			1		1 1							 	
OHIO TRIBUTARIES	PERRY CO	51402010103	INE0113_T1003	EAST DEER CREEK - UNNAMED TRIBUTARY	3	3	3																	
OHIO TRIBUTARIES	PERRY CO	51402010103	INE0113_T1004	EAST DEER CREEK - UNNAMED TRIBUTARY	_		3																	
OHIO TRIBUTARIES	PERRY CO	51402010103	INE0113_T1005	EAST DEER CREEK			3		_	+	_	_				+	_							
OHIO TRIBUTARIES OHIO TRIBUTARIES	PERRY CO PERRY CO	51402010103 51402010204	INE0113_T1006 INE0124_01A	DEER CREEK - UNNAMED TRIBUTARY BEAR CREEK	_	3	3		_	+	-	-		_		+	_	+ +	+++				+	
OHIO TRIBUTARIES	PERRY CO	51402010204	INE0124_01A	BEAR CREEK	_	3			_	+	_	+	 			+ +	-	+ +	+ +			-		
OHIO TRIBUTARIES	PERRY CO	51402010204	INE0124_02B	BEAR CREEK	_	3																		
OHIO TRIBUTARIES	PERRY CO	51402010204	INE0124_03A	BEAR CREEK		3																		
OHIO TRIBUTARIES	PERRY CO	51402010204	INE0124_03B	BEAR CREEK	_	3			-	++	-	_	\vdash		\vdash	+	-	+	\perp		\rightarrow		+	
OHIO TRIBUTARIES OHIO TRIBUTARIES	PERRY CO PERRY CO	51402010204 51402010204	INE0124_04 INE0124 T1001	BEAR CREEK BEAR CREEK - UNNAMED TRIBUTARY	_	3			-	++	\dashv	_	+		 	+	_	+	++		+	_	- - - 	
OHIO TRIBUTARIES OHIO TRIBUTARIES	PERRY CO	51402010204	INE0124_11001 INE0124 T1002	BEAR CREEK - UNNAMED TRIBUTARY BEAR CREEK - UNNAMED TRIBUTARY	_	3		- 	+	+	+	+	+ +		 	+ +	-	+	+ +		+		+++	
OHIO TRIBUTARIES	PERRY CO	51402010204	INE0124_T1003A	OHIO RIVER - UNNAMED TRIBUTARY	_	3			\dashv	+ +	\dashv	\top				+ +	\dashv				++		 	
OHIO TRIBUTARIES	PERRY CO	51402010204	INE0124_T1004A	FANNY CREEK	3	3	3																	
OHIO TRIBUTARIES	PERRY CO	51402010204	INE0124_T1005A	FANNY CREEK	_	3				$+$ \top			$\perp \perp$			\bot \bot		$+ \mathbb{T}$	\bot		\bot	-I		
OHIO TRIBUTARIES	PERRY CO	51402010204	INE0124_T1006A	FANNY CREEK	_	3				+	_	_				+		+ +					 	
OHIO TRIBUTARIES OHIO TRIBUTARIES	PERRY CO PERRY CO	51402010204 51402010204		BUCK CREEK BUCK CREEK	_	3			-	+	+	+				+	-	+ +	+ +				 	
OHIO TRIBUTARIES	PERRY CO	51402010204	INE0124_T1008B	BUCK CREEK - UNNAMED TRIBUTARY	_	3			\dashv	+ +	\dashv					+ +	\dashv	+ +			++	_	 	
OHIO TRIBUTARIES	PERRY CO	51402010204	INE0124_T1009A	KINGLEY CREEK	3	3	3																	
OHIO TRIBUTARIES	PERRY CO	51402010204	INE0124_T1010A	OHIO RIVER - UNNAMED TRIBUTARY	_	3				\bot \top						\bot \top		$\perp \top$	\Box					
OHIO TRIBUTARIES	PERRY CO	51402010204	INE0124_T1011A	SAMPLE RUN	_	3		\perp	\dashv	+	\dashv				\vdash	+	$-\!$	+			\dashv			
OHIO TRIBUTARIES OHIO TRIBUTARIES	PERRY CO PERRY CO	51402010204 51402010204	INE0124_T1012A INE0124_T1013A	ADAMS RUN OHIO RIVER - UNNAMED TRIBUTARY	_	3			+	++	+	-	 		 	+	-	+			+	-	- - - 	
OHIO TRIBUTARIES	PERRY CO	51402010204	INE0124_11013A	OHIO RIVER - UNNAMED TRIBUTARY OHIO RIVER - UNNAMED TRIBUTARY	_	3			\dashv	++	\dashv	+			 	+	-	+	+++		+	-	+++	
OHIO TRIBUTARIES	PERRY CO	51402010205	INE0125_01A	MILLSTONE CREEK	_	3	-	\vdash	\dashv	++	\dashv	\top				+ +	\dashv				++	\dashv	 	
OHIO TRIBUTARIES	PERRY CO	51402010205	INE0125_T1001A	POND RUN	_	3																		
OHIO TRIBUTARIES	PERRY CO	51402010205	INE0125_T1002A	SANDY BRANCH	_	3	_			$\perp \top$			$oxed{\Box}$			\bot \bot		$\perp \perp$	$\perp \perp$			$\bot I$		
OHIO TRIBUTARIES	PERRY CO	51402010205	INE0125_T1003A	OHIO RIVER - UNNAMED TRIBUTARY	_	3				++		_	++		$\vdash \vdash$	+		+	+		+		- - - 	
OHIO TRIBUTARIES OHIO TRIBUTARIES	PERRY CO PERRY CO	51402010205 51402010205	INE0125_T1004A INE0125_T1005A	MILLSTONE CREEK - UNNAMED TRIBUTARY OHIO RIVER - UNNAMED TRIBUTARY	_	3			+	++	+	-	+		 	+	_	+	++		+	-	- - - 	
OHIO INIBUTARIES	renni CO	21402010203	114E01727 11002H	OTHO WARE - GIANAMATED LUIDOTAVI	3	3	,						<u> </u>											

BASIN	COUNTY	HYDROLOGIC UNIT CODE	ASSESSMENT UNIT ID	ASSESSMENT UNIT NAME	\ \ \ \ \ \ \ \ \ \ \ \ \ \ \ \ \ \ \	duricuté)	St 155 of	SHE WELL	Sunday Soli	or display	REPLACED TO THE PROPERTY OF TH		in the contract of the contrac	St. Republic	County County County County		Note of the state		Still PART	the state of the s	
OHIO TRIBUTARIES	PERRY CO	51402010205	INE0125_T1006A	OHIO RIVER - UNNAMED TRIBUTARY	3	3	3		\perp	\perp		\perp			_		\perp				
OHIO TRIBUTARIES	PERRY CO PERRY CO	51402010205	INE0125_T1007A	OHIO RIVER - UNNAMED TRIBUTARY OHIO RIVER - UNNAMED TRIBUTARY	_	3	3			+		++-	+		_	+ + +					
OHIO TRIBUTARIES OHIO TRIBUTARIES	PERRY CO	51402010205 51402010205	INE0125_T1008A INE0125_T1009A	OHIO RIVER - UNNAMED TRIBUTARY		3	3		++	+ +		+ +	+ -				1				
OHIO TRIBUTARIES	PERRY CO	51402010205	INE0125_T1010A	OHIO RIVER - UNNAMED TRIBUTARY	3	3	3														
OHIO TRIBUTARIES	PERRY CO	51402010205	INE0125_T1011A	OHIO RIVER - UNNAMED TRIBUTARY	3	3	3														
OHIO TRIBUTARIES	PERRY CO	51402010205	INE0125_T1012A	OHIO RIVER - UNNAMED TRIBUTARY	3	3	3														
OHIO TRIBUTARIES	PERRY CO	51402010205	INE0125_T1013A	OHIO RIVER - UNNAMED TRIBUTARY	3	3	3						_								
OHIO TRIBUTARIES	PERRY CO	51402010301	INE0131_01	MIDDLE FORK ANDERSON RIVER	3	3	3			+ +		+ +	+		-		 				
OHIO TRIBUTARIES OHIO TRIBUTARIES	PERRY CO PERRY CO	51402010205 51402010301	INE0131_01A INE0131_02	MIDDLE FORK ANDERSON RIVER MIDDLE FORK ANDERSON RIVER	2	3	3		++	+ +		+ +	+ -				1				
OHIO TRIBUTARIES	PERRY CO	51402010301	INE0131_03	MIDDLE FORK ANDERSON RIVER	2	3	3									1 1 1					
OHIO TRIBUTARIES	PERRY CO	51402010205	INE0131_T1001	MIDDLE FORK ANDERSON RIVER - UNNAMED TRIBUTARY	3	3	3														
OHIO TRIBUTARIES	PERRY CO	51402010301	INE0131_T1002	TIGE CREEK (DOWNSTREAM OF I-64	2	3	3														
OHIO TRIBUTARIES	PERRY CO	51402010301	INE0131_T1003	TIGE CREEK (UPSTREAM OF I-64)	_	3	3	$\vdash \vdash$	\perp	\perp		+	\perp	5A	\dashv	+	\bot	+	\perp		
OHIO TRIBUTARIES OHIO TRIBUTARIES	PERRY CO PERRY CO	51402010205 51402010205	INE0131_T1004A INE0131_T1005A	INDIAN LAKE - UNNAMED INLET INDIAN LAKE - UNNAMED INLET	3	3	3	\vdash	++	+	\vdash	+	+		-	+ + -	+	++	+		
OHIO TRIBUTARIES	PERRY CO	51402010205	INE0131_T1005A	INDIAN LAKE - UNNAMED INLET	3	3		\vdash	+	+ +	 	++-	+		\dashv	+ + +	+ +	+	+		
OHIO TRIBUTARIES	PERRY CO	51402010205	INE0131_T1007	MIDDLE FORK ANDERSON RIVER - UNNAMED TRIBUTARY		3	-														
OHIO TRIBUTARIES	PERRY CO	51402010301	INE0131_T1008	WINDING BRANCH (DOWNSTREAM OF CELINA LAKE)	5A	2	3							5A							
OHIO TRIBUTARIES	PERRY CO	51402010301	INE0131_T1008A	WINDING BRANCH (UPSTREAM OF CELINA LAKE)	3	-	3														
OHIO TRIBUTARIES	PERRY CO	51402010205	INE0131_T1008B	CELINA LAKE - UNNAMED INLET		-	3		-				+				 				
OHIO TRIBUTARIES OHIO TRIBUTARIES	PERRY CO PERRY CO	51402010205 51402010205	INE0131_T1008C INE0131_T1008D	CELINA LAKE - UNNAMED INLET CELINA LAKE - UNNAMED INLET	3	-	3			+ +		++-	+		_	+ + + -	+ +				
OHIO TRIBUTARIES	PERRY CO	51402010205	INE0131_T1008D	WINDING BRANCH - UNNAMED TRIBUTARY			3						1 1								
OHIO TRIBUTARIES	PERRY CO	51402010205	INE0131_T1010	WINDING BRANCH - UNNAMED TRIBUTARY	3	3	3														
OHIO TRIBUTARIES	PERRY CO	51402010302	INE0132_01A	SULPHUR FORK CREEK (UPSTREAM OF TIPSAW LAKE)	3	3	3														
OHIO TRIBUTARIES	PERRY CO	51402010302	INE0132_01B	SULPHUR FORK CREEK - UNNAMED INLET TO TIPSAW LAKE	_	-	3		\perp	\perp		\perp	\perp		_						
OHIO TRIBUTARIES	PERRY CO	51402010302	INE0132_01C	SNAKE BRANCH	3	3	3			+ +		+ +	+		-		 				
OHIO TRIBUTARIES OHIO TRIBUTARIES	PERRY CO PERRY CO	51402010302 51402010302	INE0132_02 INE0132_03	SULPHUR FORK CREEK SULPHUR FORK CREEK		3	3			1		+ + -	+ -		-	+ + + + -	1				
OHIO TRIBUTARIES	PERRY CO	51402010302	INE0132_T1001A	SNAKE BRANCH	3	3	3									1 1 1					
OHIO TRIBUTARIES	PERRY CO	51402010302	INE0132_T1002	SULPHUR FORK CREEK - UNNAMED TRIBUTARY	3	3	3														
OHIO TRIBUTARIES	PERRY CO	51402010302	INE0132_T1003	LITTLE SULPHUR CREEK	3	3	3														
OHIO TRIBUTARIES	PERRY CO	51402010302	INE0132_T1004A	LITTLE SULPHUR CREEK	5A		3		-				+	5A			 				
OHIO TRIBUTARIES OHIO TRIBUTARIES	PERRY CO PERRY CO	51402010302 51402010302	INE0132_T1005A INE0132_T1006A	LITTLE SULPHUR CREEK - UNNAMED TRIBUTARY LITTLE SULPHUR CREEK - UNNAMED INLET TO MILL LAKE	3	3	3	\vdash	+	+		+	+		-	+ + + -	+ +				
OHIO TRIBUTARIES	PERRY CO	51402010302	INE0132_T1000A	WHEATLEY CREEK	5A		3						1 1	5A							
OHIO TRIBUTARIES	PERRY CO	51402010302	INE0132_T1008	SANDY BRANCH	3	3	3														
OHIO TRIBUTARIES	PERRY CO	51402010303	INE0133_01	MIDDLE FORK ANDERSON RIVER	5A		3				5/	4 5A									
OHIO TRIBUTARIES	PERRY CO	51402010303	INE0133_02	MIDDLE FORK ANDERSON RIVER		5A				\perp		A 5A	\perp								
OHIO TRIBUTARIES OHIO TRIBUTARIES	PERRY CO PERRY CO	51402010303 51402010303	INE0133_03 INE0133_04	MIDDLE FORK ANDERSON RIVER MIDDLE FORK ANDERSON RIVER		5A 5A				+ +		A 5A	+		-		 				
OHIO TRIBUTARIES	PERRY CO	51402010303	_	MIDDLE FORK ANDERSON RIVER MIDDLE FORK ANDERSON RIVER	_	3 3		\vdash	++	+	3/	3A	+		\dashv	+ + +	+	++	+ 1		
OHIO TRIBUTARIES	PERRY CO	51402010303	INE0133_T1001	MIDDLE FORK ANDERSON RIVER - UNAMED TRIBUTARY		3															
OHIO TRIBUTARIES	PERRY CO	51402010303	INE0133_T1002	MIDDLE FORK ANDERSON RIVER	_	3															
OHIO TRIBUTARIES	PERRY CO	51402010303	INE0133_T1003	MAGGITY BRANCH	_	3		$\vdash \vdash$	\perp	\perp		+	+		\dashv	+	\perp	+	4		
OHIO TRIBUTARIES	PERRY CO PERRY CO	51402010303 51402010303	INE0133_T1004 INE0133_T1005	MAGGITY BRANCH - UNNAMED TRIBUTARY MAGGITY BRANCH - UNNAMED TRIBUTARY		3		\vdash	++	-		+	+		+	+	+ +	+	+		
OHIO TRIBUTARIES OHIO TRIBUTARIES	PERRY CO	51402010303	INE0133_11005 INE0133_T1006	COON BRANCH		3		\vdash	++	+ +	 	+ +	+		-+	+ + +	+ +	+	+		
OHIO TRIBUTARIES	PERRY CO	51402010303	INE0133_T1007	MIDDLE FORK ANDERSON RIVER - UNNAMED TRIBUTARY	_	3		\vdash	+			+ +	+		\dashv	 		+	+		
OHIO TRIBUTARIES	PERRY CO	51402010303	INE0133_T1008	MIDDLE FORK ANDERSON RIVER - UNNAMED TRIBUTARY	3	3	3														
OHIO TRIBUTARIES	PERRY CO	51402010303		ANDERSON RIVER, MIDDLE FORK - UNNAMED TRIBUTARY	_	3		\Box	$\perp \perp$	\bot		\bot	\perp			+ $+$ $+$	$+$ Γ	$+ \Box$			
OHIO TRIBUTARIES	PERRY CO	51402010304	INE0134_01	MIDDLE FORK ANDERSON CREEK		3			++	+	\vdash	+	+	5A		+ + -	++	++	+		
OHIO TRIBUTARIES OHIO TRIBUTARIES	PERRY CO PERRY CO	51402010304 51402010304	INE0134_02 INE0134_03	MIDDLE FORK ANDERSON RIVER ANDERSON RIVER, MIDDLE FORK		3		\vdash	+	+	 	+ +	+	5A	-	+ + +	+ +	++-	+ -		
OHIO TRIBUTARIES	PERRY CO	51402010304	INE0134_03	THEIS CREEK		3		\vdash	++	+ +		+ +		371	_	+ + +	+ +	+ +			
OHIO TRIBUTARIES	PERRY CO	51402010304	INE0134_T1001A	THEIS CREEK	_	3								5A							
OHIO TRIBUTARIES	PERRY CO	51402010304	INE0134_T1002A	SADDLE LAKE - UNNAMED INLET		3															
OHIO TRIBUTARIES	PERRY CO	51402010304	INE0134_T1003A	SADDLE LAKE - UNNAMED INLET	_	3		\vdash	\perp	\perp		+	\perp			+	\bot	\bot	\perp		
OHIO TRIBUTARIES OHIO TRIBUTARIES	PERRY CO PERRY CO	51402010304 51402010304	INE0134_T1003B INE0134_T1004	SADDLE LAKE - UNNAMED INLET THEIS CREEK - UNNAMED TRIBUTARY		3		\vdash	++	+	\vdash	+	+		_	+ + -	+	+	+		
OHIO TRIBUTARIES	PERRY CO	51402010304	INE0134_11004 INE0134_T1005	THEIS CREEK - UNNAMED TRIBUTARY THEIS CREEK - UNNAMED TRIBUTARY	_	3		\vdash	++	+++		+	+		_	+ + +	+	+			
OHIO TRIBUTARIES	PERRY CO	51402010304	INE0134_T1006	THEIS CREEK - UNNAMED TRIBUTARY	_	3		\vdash	+			++-	+		\dashv	 		++-	+		
OHIO TRIBUTARIES	PERRY CO	51402010304		KRAUS CREEK		3								5A							
OHIO TRIBUTARIES	PERRY CO	51402010304	INE0134_T1008	KRAUS CREEK	3	3	3														

BASIN	COUNTY	HYDROLOGIC UNIT CODE	ASSESSMENT UNIT ID		/	A GUATICAL RE	de legist	ONE OF THE PERSON OF THE PERSO	A ST	gradus de la companya	Solito Seri	South S		ich land		ori com			16. My	al las	k k k	A STORE TO STORE S		INC DESCRIPTION
OHIO TRIBUTARIES	PERRY CO	51402010304	INE0134_T1009	KRAUS CREEK	3	3	3		-		_			+	\rightarrow		+	+						
OHIO TRIBUTARIES OHIO TRIBUTARIES	PERRY CO PERRY CO	51402010304 51402010304	INE0134_T1010 INE0134_T1011	LUTGRING BRANCH LAMAR CREEK	3	3	3		+		+	-		+ +	\rightarrow	-	+ + +	+ +		-		+ +		
OHIO TRIBUTARIES	PERRY CO	51402010304	INE0134_T1011	KRAUS CREEK - UNNAMED TRIBUTARY		3	3		+		_	+		+ +	\rightarrow	-		+ +	+++	-				
OHIO TRIBUTARIES	PERRY CO	51402010304	INE0134_T1013	KRAUS CREEK - UNNAMED TRIBUTARY	3		3							1 1										
OHIO TRIBUTARIES	CRAWFORD CO	51402010401	INE0141_01	ANDERSON RIVER	5A	3	3								5A									
OHIO TRIBUTARIES	DUBOIS CO	51402010401	INE0141_02	ANDERSON RIVER	5A		3								5A			\perp						
OHIO TRIBUTARIES	DUBOIS CO	51402010401	INE0141_03	ANDERSON RIVER	2		3		-		_	_		+			+			_				
OHIO TRIBUTARIES	PERRY CO	51402010401	INE0141_04 INE0141_T1001	ANDERSON RIVER	2 5A		3		-		_	-		+	5A	-	+++	+	-		-		+ +	
OHIO TRIBUTARIES OHIO TRIBUTARIES	CRAWFORD CO CRAWFORD CO	51402010401 51402010401	INE0141_T1001	MITCHELL CREEK MITCHELL CREEK - UNNAMED TRIBUTARY	3A	3	3		1			-		+ +	5A		+++	+ +						
OHIO TRIBUTARIES	CRAWFORD CO	51402010401	INE0141_T1003	ANDERSON RIVER- UNNAMED TRIBUTARY	3		3				_			+ +			 	+ +						
OHIO TRIBUTARIES	DUBOIS CO	51402010401	INE0141_T1004	WADDLE BRANCH	3	3	3							1 1										
OHIO TRIBUTARIES	DUBOIS CO	51402010401	INE0141_T1005	WADDLE BROOK	3		3																	
OHIO TRIBUTARIES	DUBOIS CO	51402010401	INE0141_T1006	WADDLE BROOK - UNNAMED TRIBUTARY	3		3						ullet	+	\perp		\bot	$\perp \perp$	\bot		\perp		\bot	
OHIO TRIBUTARIES	DUBOIS CO	51402010401	INE0141_T1007	WADDLE BRANCH	3				_	\vdash	+	+	$\vdash \vdash$	+	+		 	++	+		+	+	++	
OHIO TRIBUTARIES OHIO TRIBUTARIES	DUBOIS CO DUBOIS CO	51402010401 51402010401	INE0141_T1008	ANDERSON RIVER - UNNAMED TRIBUTARY TAYLOR HOLLOW	3	3			+	++	-	+	\vdash	+	++		+++	++	+	-	+	+	+	
OHIO TRIBUTARIES	DUBOIS CO	51402010401	INE0141_T1009 INE0141_T1010	ANDERSON RIVER - UNNAMED TRIBUTARY		3			+		+	+	\vdash	+ +	++	_	+++	+	+	+	+		+ +	+
OHIO TRIBUTARIES	PERRY CO	51402010401	INE0141 T1011	ANDERSON RIVER		3						+		1 1										
OHIO TRIBUTARIES	PERRY CO	51402010402	INE0142_01	HURRICANE CREEK	5A	5A	3					5A	5A											
OHIO TRIBUTARIES	PERRY CO	51402010402	INE0142_02	HURRICANE CREEK	5A		3					5A	5A											
OHIO TRIBUTARIES	PERRY CO	51402010402	INE0142_03	HURRICANE CREEK	_	5A	-					5A	5A	\perp										
OHIO TRIBUTARIES	PERRY CO	51402010402	INE0142_05	HURRICANE CREEK	3		3		1		_	_		+	\rightarrow		+	+						
OHIO TRIBUTARIES OHIO TRIBUTARIES	DUBOIS CO DUBOIS CO	51402010402 51402010402	INE0142_T1001 INE0142_T1002A	HURRICANE CREEK - UNNAMED TRIBUTARY HURRICANE CREEK - UNNAMED TRIBUTARY	3	3	3		-		_	-		+	+	_	+++	+	+++			+++		
OHIO TRIBUTARIES	DUBOIS CO	51402010402	INE0142_11002A	HURRICANE CREEK - UNNAMED TRIBUTARY	3		3		1		+	-		+	-		+++							
OHIO TRIBUTARIES	DUBOIS CO	51402010402	INE0142_T1003A	HURRICANE CREEK - UNNAMED TRIBUTARY	_	3	3					+		1 1				+ +						
OHIO TRIBUTARIES	DUBOIS CO	51402010402	INE0142_T1005	HURRICAN CREEK - UNNAMED TRIBUTARY	_	3								1 1										
OHIO TRIBUTARIES	DUBOIS CO	51402010402	INE0142_T1006	HURRICANE CREEK - UNNAMED TRIBUTARY	3	3	3																	
OHIO TRIBUTARIES	DUBOIS CO	51402010402	INE0142_T1007	CYCLONE BRANCH	_	2	3							\perp				\perp						
OHIO TRIBUTARIES	DUBOIS CO	51402010402	INE0142_T1008	FERDINAND RUN	2		3		-		_	_		+	\rightarrow		+							
OHIO TRIBUTARIES OHIO TRIBUTARIES	DUBOIS CO DUBOIS CO	51402010402 51402010402	INE0142_T1009 INE0142_T1009A	FERDINAND RUN FERDINAND RUN	2		3		-		+	-		+	+	-	+	+	+++				+ +	-
OHIO TRIBUTARIES	DUBOIS CO	51402010402	INE0142_T1009A	FRIDAY BRANCH	5A		3		1		_			1 1	5A			+ +						
OHIO TRIBUTARIES	CRAWFORD CO	51402010403	INE0143_01	SIGLER CREEK	2		3																	
OHIO TRIBUTARIES	PERRY CO	51402010403	INE0143_02	ANDERSON RIVER	3	3	3																	
OHIO TRIBUTARIES	PERRY CO	51402010403	INE0143_03	ANDERSON RIVER	3	_	3							\perp				\perp						
OHIO TRIBUTARIES	PERRY CO	51402010403	INE0143_04	ANDERSON RIVER	3		3		1		_	_		+	\rightarrow		+	+						
OHIO TRIBUTARIES OHIO TRIBUTARIES	PERRY CO PERRY CO	51402010403 51402010403	INE0143_T1001 INE0143_T1002	SIGLER CREEK - UNNAMED TRIBUTARY SIGLER CREEK	3	3	3		-		_	-		+	+	_	+++	+	+++			+++		
OHIO TRIBUTARIES	PERRY CO	51402010403	INE0143_11002	ANDERSON RIVER - UNNAMED TRIBUTARY		3	-		-		+	-		+	-		+++	+++						
OHIO TRIBUTARIES	PERRY CO	51402010403	INE0143 T1004	ANDERSON RIVER - UNNAMED TRIBUTARY	_	3					_			+ +			 	+ +						
OHIO TRIBUTARIES	PERRY CO	51402010403	_	ANDERSON RIVER - UNNAMED TRIBUTARY	_	3																		
OHIO TRIBUTARIES	PERRY CO	51402010403	INE0143_T1006	ANDERSON RIVER - UNNAMED TRIBUTARY	_	3								$oldsymbol{\perp}$	\bot		\bot	$\perp \perp$	$\perp \perp \perp$					
OHIO TRIBUTARIES	PERRY CO	51402010403	INE0143_T1007	STAPLETON RUN	_	3			1			_	$\vdash \vdash$	+	- I	_	+++	+	+		+	-	+	
OHIO TRIBUTARIES OHIO TRIBUTARIES	PERRY CO SPENCER CO	51402010403 51402010404	INE0143_T1008 INE0144 01	ROCKHOUSE BRANCH ANDERSON RIVER		3			+	\vdash	_	+	\vdash	+	5A		+++	+	+	-	+		+	
OHIO TRIBUTARIES	SPENCER CO	51402010404	INE0144_01 INE0144_02	ANDERSON RIVER	_	3			+		+	+	\vdash	+ +	++	_	+++	+	+	+	+		+ +	+
OHIO TRIBUTARIES	PERRY CO	51402010404	INE0144_03	ANDERSON RIVER	_	3			1		\dashv	+		+ +	++	\dashv	 	1 +		\dashv				
OHIO TRIBUTARIES	SPENCER CO	51402010404		ANDERSON RIVER	_	3								1										
OHIO TRIBUTARIES	PERRY CO	51402010404	INE0144_05	ANDERSON RIVER	_	3																		
OHIO TRIBUTARIES	PERRY CO	51402010404	INE0144_06	ANDERSON RIVER	_	3			_				\vdash	\perp	\perp		+	\perp	+		\perp		+	
OHIO TRIBUTARIES	SPENCER CO	51402010404	INE0144_T1001	BLACKHAWK CREEK		3			_	++	_	_	\vdash	+	\rightarrow		+	++	+	_	+	+	+	
OHIO TRIBUTARIES OHIO TRIBUTARIES	SPENCER CO SPENCER CO	51402010403 51402010403	INE0144_T1002 INE0144 T1003	HAWK CREEK NEST RUN		3			+	++	-	+	\vdash	+	++		+++	++	+	-	+	+	+	
OHIO TRIBUTARIES	SPENCER CO	51402010403	INE0144_11003	MONTE RUN	_	3			+	 	+	+	 	+	++	-+	+++	+	+	+	+		+ +	+
OHIO TRIBUTARIES	SPENCER CO	51402010403	INE0144_T1005	ABBEY RUN	_	3			1		\dashv	+		+ +	++	\dashv	 	1 +		\dashv				
OHIO TRIBUTARIES			INE0144_T1006		_	3	-							╧										
OHIO TRIBUTARIES			INE0144_T1006A		_	3																		
OHIO TRIBUTARIES			INE0144_T1006B			3			_	$\sqcup \sqcup \sqcup$			$\vdash \vdash$	\perp			+	\bot	\bot		+		+	
OHIO TRIBUTARIES	PERRY CO	51402010404	INE0144_T1007	CROOKS HOLLOW CREEK	_	3			+-	 	+	+	\vdash		5A	-	+	+	+		+		+	
OHIO TRIBUTARIES OHIO TRIBUTARIES	PERRY CO SPENCER CO	51402010404 51402010404	INE0144_T1008 INE0144 T1009	CROOKS HOLLOW CREEK SWINGING CREEK	_	3			+	 	+	+	\vdash	+	5A	-+	+ + +	+	+	-	+	+	+	
OHIO TRIBUTARIES	SPENCER CO	51402010404	_	SWINGING CREEK	_	3			1	 	-		 	+	++	-+	+++	+ +	++		+ +		+ +	
	SPENCER CO	51402010404	_	SWINGING CREEK - UNNAMED TRIBUTARY (MEINARD HOLLOW)	_	3			1			_	 	1 1	5A		1 1 1		1 1					

BASIN	COUNTY	HYDROLOGIC UNIT CODE	ASSESSMENT UNIT ID	ASSESSMENT UNIT NAME	/,	duricité de	\$\\\\\\\\\\\\\\\\\\\\\\\\\\\\\\\\\\\\\	L'and the state of	State Sould State			get 10	S. J. J. S.	de d			SES NET SES	3/2/2/2/	THE PROPERTY OF STATE	A THE STATE OF STATE
OHIO TRIBUTARIES			INE0144_T1012		3	3 :	3			\perp		\perp				 				
OHIO TRIBUTARIES	SPENCER CO	51402010404	INE0144_T1013	MONKEY HOLLOW DITCH	3	3	3	_	+	+ +		+		+ +			+ + -			
OHIO TRIBUTARIES OHIO TRIBUTARIES	PERRY CO	51402010404	INE0144_T1014 INE0144 T1015	LANMAN RUN	_	3	3	_	 	+ +		1	5A	+ +		1	+ + -			
OHIO TRIBUTARIES	PERRY CO	51402010404	INE0144_T1016	LANMAN RUN	5A		3		 	+ +		1	5A	1 1	1 1 1	1				
OHIO TRIBUTARIES	PERRY CO	51402010405	INE0145_01	ANDERSON RIVER	5A	5A	3				5A 5A				1 1 1					
OHIO TRIBUTARIES	PERRY CO	51402010405	INE0145_02	ANDERSON RIVER	5A		3			Į.	5A 5A									
OHIO TRIBUTARIES	SPENCER CO	51402010405	INE0145_03	ANDERSON RIVER	5A		3				5A 5A		5A		\bot					
OHIO TRIBUTARIES	SPENCER CO	51402010405	INE0145_04	ANDERSON RIVER	5A	5A :	3	_	+	+ + !	5A 5A		5A	- FD		 				
OHIO TRIBUTARIES OHIO TRIBUTARIES	SPENCER CO SPENCER CO	51402010405 51402010405	INE0145_05 INE0145_06	ANDERSON RIVER ANDERSON RIVER	3 3	-	B	_		+		+++	5A	5B 5B	5B	+ +	+			
OHIO TRIBUTARIES	SPENCER CO	51402010405	INE0145_00	ANDERSON RIVER	3		В	_		+ +		+ +		5B	5B	+ +				
OHIO TRIBUTARIES		51402010405	INE0145_T1001	ANDERSON RIVER	5A		3						5A	1 55	1 1 1 3		1 1			
OHIO TRIBUTARIES	PERRY CO	51402010405	INE0145_T1002	ANDERSON RIVER - UNNAMED TRIBUTARY	3	3	3													
OHIO TRIBUTARIES		51402010405	INE0145_T1003	ANDERSON RIVER - UNNAMED TRIBUTARY	3	3	3													
OHIO TRIBUTARIES	SPENCER CO	51402010405	INE0145_T1004	ANDERSON RIVER - UNNAMED TRIBUTARY	3	3	-	\perp	+	+	\perp	+		+	+	\vdash				
OHIO TRIBUTARIES	SPENCER CO	51402010405	INE0145_T1005	ANDERSON RIVER - UNNAMED TRIBUTARY	3	3		+	+++	+	+	+		+	+ + +	\vdash	+	\rightarrow		
OHIO TRIBUTARIES OHIO TRIBUTARIES	SPENCER CO SPENCER CO	51402010405 51402010405	INE0145_T1006 INE0145_T1007	ANDERSON RIVER - UNNAMED TRIBUTARY ANDERSON RIVER - UNNAMED TRIBUTARY		3	-	+	 	++	++	+		++	+ + +	+	+		- 	-
OHIO TRIBUTARIES	PERRY CO	51402010405	INE0145_T1007	BRUSHY FORK		3		\dashv	 	+ +	++	+ +	_	+ +	+ + +	 	+ + -	+	- 	
OHIO TRIBUTARIES	PERRY CO	51402010405	INE0145_T1009	BRUSHY FORK	3	2														
OHIO TRIBUTARIES	PERRY CO	51402010405	INE0145_T1010	BRUSHY HOLLOW CREEK	3	3	3													
OHIO TRIBUTARIES	PERRY CO	51402010405	INE0145_T1011	BRUSHY HOLLOW CREEK	3		3			\perp										
OHIO TRIBUTARIES	PERRY CO	51402010405	INE0145_T1012	BRUSHY FORK CREEK	3	3	-	_	+			\perp		1 1		 				
OHIO TRIBUTARIES	PERRY CO PERRY CO	51402010405 51402010405	INE0145_T1013	BRUSHY HOLLOW CREEK	3	3	3	-		+ +		+		+ +	+	 	+ + -			
OHIO TRIBUTARIES OHIO TRIBUTARIES	PERRY CO	51402010405	INE0145_T1014 INE0145_T1015	BRUSHY FORK CREEK BRUSHY FORK CREEK	3	3	2	_			++-	+ +		+ +	+ + + -	+ +	+ + -			
OHIO TRIBUTARIES	PERRY CO	51402010405	INE0145_T1016	BRUSHY FORK		3	3	_		+ +		+ +		+ +		+ +				
OHIO TRIBUTARIES	PERRY CO	51402010405	INE0145_T1017	COOPER BRANCH		3	3													
OHIO TRIBUTARIES	SPENCER CO	51402010405	INE0145_T1018	ANDERSON RIVER - UNNAMED TRIBUTARY	3	3	3													
OHIO TRIBUTARIES			INE0146_01			3	3													
OHIO TRIBUTARIES			INE0146_T1001		5A		3	_	+	+ + !	5A		5A		+		+			
OHIO TRIBUTARIES OHIO TRIBUTARIES	SPENCER CO SPENCER CO	51402010501 51402010501	INE0151_01 INE0151_02	CROOKED CREEK CROOKED CREEK	3	3 5A	3	_	5A	+ +	5A	+ +		+ +	+ + + -	 				
OHIO TRIBUTARIES	SPENCER CO	51402010501	INE0151_02	CROOKED CREEK	3	5A .	3	+	JA	+ +	5A	+++		+ +	+ + +	+ +				
OHIO TRIBUTARIES	SPENCER CO	51402010501	INE0151_04	CROOKED CREEK	3	5A	3				5A									
OHIO TRIBUTARIES	SPENCER CO	51402010501	INE0151_T1001	CROOKED CREEK - UNNAMED TRIBUTARY	3	3	3													
OHIO TRIBUTARIES	SPENCER CO	51402010501	INE0151_T1002	CROOKED CREEK - UNNAMED TRIBUTARY	3	3	3													
OHIO TRIBUTARIES	SPENCER CO	51402010501	INE0151_T1003	CROOKED CREEK - UNNAMED TRIBUTARY	3	3	3	_	+						+		+			
OHIO TRIBUTARIES OHIO TRIBUTARIES		51402010501 51402010501	INE0151_T1004 INE0151_T1005	CROOKED CREEK - UNNAMED TRIBUTARY CROOKED CREEK - UNNAMED TRIBUTARY	3	3	3	_		+		+++		+ +		+ +	+			
OHIO TRIBUTARIES		51402010501	INE0151_T1005	CROOKED CREEK - UNNAMED TRIBUTARY	_	3		_		+ +		+ +		+ +		+ +				
OHIO TRIBUTARIES		51402010501	INE0151_T1007	CROOKED CREEK - UNNAMED TRIBUTARY		3														
OHIO TRIBUTARIES		51402010501	INE0151_T1008	CROOKED CREEK - UNNAMED TRIBUTARY		3														
OHIO TRIBUTARIES		51402010501	INE0151_T1009	CROOKED CREEK - UNNAMED TRIBUTARY	_	3			\perp	\perp		\bot		$\perp \perp$					\bot	
OHIO TRIBUTARIES		51402010501	INE0151_T1010	CROOKED CREEK - UNNAMED TRIBUTARY		3		\perp	+	++	++	+		++	 	\vdash	+			
OHIO TRIBUTARIES OHIO TRIBUTARIES		51402010501 51402010501	INE0151_T1010A INE0151_T1010B	CROOKED CREEK - UNNAMED TRIBUTARY CROOKED CREEK - UNNAMED TRIBUTARY	_	3		+	+ + +	+	+	+	-	+ +	+ + +	+ +	+ + -	\dashv		
OHIO TRIBUTARIES		51402010501	INE0151_T1010B	CROOKED CREEK - UNNAMED TRIBUTARY		3		\dashv	 	+ +	++-	+ +	_	+ +	+ + +	 	+ + -			
OHIO TRIBUTARIES		51402010501	INE0151_T1010D	CROOKED CREEK - UNNAMED TRIBUTARY		3		\dashv	 	+ +		1 1		1	 				- - - 	
OHIO TRIBUTARIES	SPENCER CO	51402010501	INE0151_T1010E	CROOKED CREEK - UNNAMED TRIBUTARY	3	3	3													
OHIO TRIBUTARIES		51402010501	INE0151_T1010F	CROOKED CREEK - UNNAMED TRIBUTARY		3				\bot \bot		$\perp \perp 1$		$\perp \perp$		$oxed{\Box}$				
OHIO TRIBUTARIES	SPENCER CO	51402010501	INE0151_T1010G	CROOKED CREEK - UNNAMED TRIBUTARY		3		_	+						+		+			
OHIO TRIBUTARIES OHIO TRIBUTARIES	SPENCER CO SPENCER CO	51402010501 51402010501	INE0151_T1011 INE0151_T1012	CROOKED CREEK - UNNAMED TRIBUTARY CROOKED CREEK - UNNAMED TRIBUTARY	_	3		+	 	++	+	+		++	+ + -	\vdash	+			-
OHIO TRIBUTARIES		51402010501	INE0151_11012	CROOKED CREEK - UNNAMED TRIBUTARY	_	3		+	+++	+		+	_	++	+ + +	++-		\dashv	- 	-
OHIO TRIBUTARIES		51402010501	INE0151_T1014	CROOKED CREEK - UNNAMED TRIBUTARY	_	3		\neg	 	+ +					1 1 1					
OHIO TRIBUTARIES		51402010501	INE0151_T1015	CROOKED CREEK - UNNAMED TRIBUTARY	_	3														
OHIO TRIBUTARIES		51402010501	INE0151_T1016	CROOKED CREEK - UNNAMED TRIBUTARY		3				\bot \top				$\perp \perp \perp$						
OHIO TRIBUTARIES		51402010502	INE0152_01	MIDDLE FORK CROOKED CREEK		3		\perp	+	+	\bot	\perp		+	+	\vdash	+			
OHIO TRIBUTARIES		51402010502	INE0152_02	EAST FORK CROOKED CREEK	_	3		+	+++	+	+	-	_	+ +	+ + + -	+ +	+ +		- 	_
OHIO TRIBUTARIES OHIO TRIBUTARIES		51402010502 51402010502	INE0152_03 INE0152_T1001	EAST FORK CROOKED CREEK EAST FORK CROOKED CREEK	_	3		+	 	+ +	- - 	+ +	-	+ +	+ + +	 	+ + -	-		
OHIO TRIBUTARIES		51402010502		EAST FORK CROOKED CREEK - UNNAMED TRIBUTARY		3		\dashv	 	+ +	++	+ +	_	+ +	+ + +	 	+ + -	+	- 	
OHIO TRIBUTARIES		51402010502	_	EAST FORK CROOKED CREEK - UNNAMED TRIBUTARY		3														
OHIO TRIBUTARIES	SPENCER CO	51402010503	INE0153_01	CROOKED CREEK	5A	5A :	3			!	5A 5A									

В	BASIN	COUNTY	HYDROLOGIC UNIT CODE	ASSESSMENT UNIT ID	ASSESSMENT UNIT NAME	/.35	the life of	\$\\\\\\\\\\\\\\\\\\\\\\\\\\\\\\\\\\\\\	SPOOR CHI		A display	3/ 18/ 3/ 18/		ai o krej	ACTE OF THE PROPERTY OF THE PR	ALES SELECTIONS	SEIL LINES		SE MARTINE SESTION		Holy sith	1 1 1 1 1 1 1 1 1 1 1 1 1 1 1 1 1 1 1	ring fine los	gduld
OHIO TRIBU	TADIES	SPENCER CO	51402010503	INE0153 02	CROOKED CREEK	5A 5	5A	45/ 47/ 42/	21/ Si/	<u>87 87</u>	5A	87 & ·	4 4 1 1 1 1 1 1 1 1 1 1 1 1 1 1 1 1 1 1	M.	11/10/1	<u> </u>	0 V		/ /	/ /		//	_	
OHIO TRIBU		SPENCER CO	51402010503	INE0153_02 INE0153_03	CROOKED CREEK		_	3	+ +	+ +	5A		+ +											
OHIO TRIBU		SPENCER CO	51402010503	_	CROOKED CREEK	5A 5	5A	3			5A	5A												
OHIO TRIBU		SPENCER CO	51402010503	INE0153_05	CROOKED CREEK		_	3			5A													
OHIO TRIBU		SPENCER CO	51402010503	INE0153_06	CROOKED CREEK		5A 5A	3	+	+	5A 5A		+ +	_	+ +	+ +	+++	+ +				+ +		+
OHIO TRIBUT		SPENCER CO SPENCER CO	51402010503 51402010503	INE0153_07 INE0153_08	CROOKED CREEK CROOKED CREEK		_	3		+	5A 5A		+ +		+ +	+ +		+						
OHIO TRIBU		SPENCER CO	51402010503	INE0153_09	CROOKED CREEK		5A	3		1 1	5A		1 1											
OHIO TRIBU	TARIES	SPENCER CO	51402010503	INE0153_10	CROOKED CREEK		5A	3			5A													
OHIO TRIBU		SPENCER CO	51402010503	INE0153_T1001	CROOKED CREEK - UNNAMED TRIBUTARY		5A	3		+	5A		\perp		\perp	\perp		\perp						
OHIO TRIBUTO		SPENCER CO SPENCER CO	51402010503 51402010503	INE0153_T1002 INE0153_T1003	CROOKED CREEK - UNNAMED TRIBUTARY CROOKED CREEK - UNNAMED TRIBUTARY		5A 5A	3	+	+	5A 5A		+	_	+ +	+			-			+		
OHIO TRIBU		SPENCER CO	51402010503	INE0153_T1005	CROOKED CREEK - UNNAMED TRIBUTARY		_	3		+	5A		+ +		+ + -	+ +	+ +					+ +		
OHIO TRIBU		SPENCER CO	51402010503	INE0153_T1005	CROOKED CREEK - UNNAMED TRIBUTARY		_	3			5A													
OHIO TRIBU		SPENCER CO	51402010503	INE0153_T1006	CROOKED CREEK - UNNAMED TRIBUTARY		5A				5A	5A												
OHIO TRIBUT		SPENCER CO	51402010503	INE0153_T1007	CROOKED CREEK - UNNAMED TRIBUTARY			3	++	++	_	\vdash	++		+	++	+	\dashv				+		
OHIO TRIBUTO		SPENCER CO SPENCER CO	51402010503 51402010503	INE0153_T1008 INE0153_T1009	CROOKED CREEK - UNNAMED TRIBUTARY CROOKED CREEK - UNNAMED TRIBUTARY		3		++	++	_	++	++	_	+	++	+	+	-	+		+	_	+
OHIO TRIBU		SPENCER CO	51402010503		CROOKED CREEK - UNNAMED TRIBUTARY CROOKED CREEK - UNNAMED TRIBUTARY		3		++	+	_	+ +	+ +	-	+ +	+ +	+	+	+	+ + -		+ +		+
OHIO TRIBU		SPENCER CO	51402010503	_	CROOKED CREEK - UNNAMED TRIBUTARY		3																	
OHIO TRIBU	TARIES	SPENCER CO	51402010503	INE0153_T1012	CROOKED CREEK - UNNAMED TRIBUTARY	3	3	3																
OHIO TRIBU		SPENCER CO	51402010503	INE0153_T1013	CROOKED CREEK - UNNAMED TRIBUTARY			3	\perp	++			\perp		\perp	$\perp \perp$	\perp							
OHIO TRIBU		SPENCER CO	51402010503	INE0153_T1014	CROOKED CREEK - UNNAMED TRIBUTARY			3		+	-	 	+ +	-	+ +	+ +		+				-		
OHIO TRIBUTOHIO TRIBUTOHIO TRIBUTO		SPENCER CO SPENCER CO	51402010503 51402010503	INE0153_T1015 INE0153_T1016	CROOKED CREEK - UNNAMED TRIBUTARY CROOKED CREEK - UNNAMED TRIBUTARY	5A 5		3		+	5A	5A		5A	+ +	+ +		+						
OHIO TRIBU		SPENCER CO	51402010503	INE0153_T1017	CROOKED CREEK - UNNAMED TRIBUTARY		5A	3			5A			5A										
OHIO TRIBU	TARIES	SPENCER CO	51402010503	INE0153_T1018	CROOKED CREEK - UNNAMED TRIBUTARY	3	3	3																
OHIO TRIBU		SPENCER CO	51402010503	INE0153_T1019	CROOKED CREEK - UNNAMED TRIBUTARY			3																
OHIO TRIBU		SPENCER CO	51402010503	INE0153_T1020	CROOKED CREEK - UNNAMED TRIBUTARY			3	+ +	+	-		+	_		1						+ +		
OHIO TRIBUTOHIO TRIBUTOHIO TRIBUTO		SPENCER CO SPENCER CO	51402010503 51402010503	INE0153_T1021 INE0153_T1022	CROOKED CREEK - UNNAMED TRIBUTARY CROOKED CREEK - UNNAMED TRIBUTARY		_	3	+ +	+	-		+ +	-	++-	+++								+
OHIO TRIBU		SPENCER CO	51402010503	INE0153_T1023	CROOKED CREEK - UNNAMED TRIBUTARY			3																
OHIO TRIBU	TARIES	SPENCER CO	51402010702	INE0172_03	SANDY CREEK	3	3	3																
OHIO TRIBU		SPENCER CO	51402010702		SANDY CREEK		_	3		+			\perp		\perp	\perp		\perp						
OHIO TRIBUTO		SPENCER CO SPENCER CO	51402010702 51402010702		SANDY CREEK SANDY CREEK	_	3	3	+	+	_		+	_	+ +	+			-			+		
OHIO TRIBU		SPENCER CO	51402010702	_	SANDY CREEK		-	3																+
OHIO TRIBU		SPENCER CO	51402010702		SANDY CREEK - UNNAMED TRIBUTARY		_	3																
OHIO TRIBU		SPENCER CO	51402010702		SANDY CREEK - UNNAMED TRIBUTARY		_	3																
OHIO TRIBUT		SPENCER CO	51402010702	_	SANDY CREEK - UNNAMED TRIBUTARY		_	3		+	_			_				_						
OHIO TRIBU		SPENCER CO SPENCER CO	51402010702 51402010702	_	SANDY CREEK - UNNAMED TRIBUTARY SANDY CREEK - UNNAMED TRIBUTARY	3	_		+ +	+	-	+ +	+		++-	+++	+					+ +		+
OHIO TRIBU		SPENCER CO	51402010702		SANDY CREEK - UNNAMED TRIBUTARY	3				+ +			+ +		+ + -			+ +						+
OHIO TRIBU		SPENCER CO	51402010702		SANDY CREEK - UNNAMED TRIBUTARY	3	3	3																
OHIO TRIBU		SPENCER CO	51402010702		SANDY CREEK - UNNAMED TRIBUTARY	3		_	$\perp \perp$	\bot \top			$+$ \top			$\perp \perp \Gamma$								
OHIO TRIBUT		SPENCER CO	51402010702		SANDY CREEK - UNNAMED TRIBUTARY	3	_		++	++	_	++	++		+	+	+	\dashv		\vdash		+	-	
OHIO TRIBUTOHIO TRIBUTOHIO TRIBUTO		SPENCER CO SPENCER CO	51402010702 51402010702		SANDY CREEK - UNNAMED TRIBUTARY SANDY CREEK - UNNAMED TRIBUTARY	3	_		+ +	+ +	\dashv	 	+ +	\dashv	+ +	+ +	++-	\dashv		 		+ +		+
OHIO TRIBU		SPENCER CO	51402010702		SANDY CREEK - UNNAMED TRIBUTARY	3			+ +	+ +	\dashv	 	+ +	\neg	+ +	+ +	+ +	+ +		 		+ +	1	
OHIO TRIBU	TARIES	SPENCER CO	51402010702	INE0172_T1014	SANDY CREEK - UNNAMED TRIBUTARY	3																		
OHIO TRIBU		SPENCER CO	51402010702		SANDY CREEK - UNNAMED TRIBUTARY	3			\bot	\bot		\Box	\bot		\perp	\perp	\perp	\bot				\bot	_	
OHIO TRIBUT		SPENCER CO PERRY CO	51402010702		SANDY CREEK - UNNAMED TRIBUTARY WINDY CREEK	3			+	+		+	+	-	+	+	+	\dashv				+	-	
OHIO TRIBU		PERRY CO	51402010703 51402010703		WINDY CREEK WINDY CREEK	3	_		+ +	+ +	+	+ + -	+ +	+	+ +	+ +	++-	+	-	 		+ +	-	+
OHIO TRIBU		PERRY CO	51402010703		WINDY CREEK	3			+ +	+ +		 	+ +		+ +	+ +	+ +	+ +	+	 		+ +		+
OHIO TRIBU		PERRY CO	51402010703	INE0173_04	WINDY CREEK	3	3	3																
OHIO TRIBU		PERRY CO	51402010703		WINDY CREEK	3			\bot \bot	\perp		$\perp \perp$	+ $+$		\perp	$\perp \perp$	\bot	\bot				\bot		
OHIO TRIBUTOHIO TRIBUTOHIO TRIBUTO		PERRY CO PERRY CO	51402010703 51402010703	_	WINDY CREEK WINDY CREEK	3 3	_		++	++	-	++-	++	_	++	+	+	+		 		+		+
OHIO TRIBU		SPENCER CO	51402010703		LITTLE SANDY CREEK	5A			++	++	5A	 	 ,	5A	++-	++	+	+	+		_	+		+
OHIO TRIBU		SPENCER CO	51402010703		LITTLE SANDY CREEK	5A			+ +	+ +	5A		1 !	_	+ +			\dashv				1 1	1	
OHIO TRIBU		SPENCER CO	51402010703		LITTLE SANDY CREEK	5A	_				5A			5A										
OHIO TRIBU		SPENCER CO	51402010703		LITTLE SANDY CREEK	5A			$\perp \perp$	$\perp \perp$	5A			5A	\perp	$\perp \perp$	\perp	\bot						
OHIO TRIBUTO		SPENCER CO SPENCER CO	51402010703 51402010703		LITTLE SANDY CREEK LITTLE SANDY CREEK	5A 5A			+	+	5A 5A			5A 5A	+ +	+ +	+	+				+ +	-	
		SPENCER CO	51402010703		OHIO RIVER - UNNAMED TRIBUTARY	3 3	_		++	++	AC	 	+++	λΛ	++	+	+	+	-	 	-	+		+

BASIN	COUNTY	HYDROLOGIC UNIT CODE	ASSESSMENT UNIT ID	ASSESSMENT UNIT NAME	6	duri sede	St S	Sell Marie	de se	S LULI OF S	a de		SEL CO		ST COMM			SE LE	zio zi	Light of the state	A LOUISE SE S	direct
OHIO TRIBUTARIES	PERRY CO	51402010703	INE0173_T1002	OHIO RIVER - UNNAMED TRIBUTARY	3	3	3				\perp			+	_				\perp			
OHIO TRIBUTARIES	PERRY CO PERRY CO	51402010703	INE0173_T1003	LITLE WINDY CREEK	3	3	3				+		-	+	_	+			+++	+		-
OHIO TRIBUTARIES OHIO TRIBUTARIES	PERRY CO	51402010703 51402010703	INE0173_T1004 INE0173_T1005	WINDY CREEK - UNNAMED TRIBUTARY WINDY CREEK - UNNAMED TRIBUTARY			3				+ +		+	+ + +		+ + +			+ +	+++		+
OHIO TRIBUTARIES	PERRY CO	51402010703	INE0173 T1006	WINDY CREEK - UNNAMED TRIBUTARY	3	3	3							1 1 1		1 1 1						
OHIO TRIBUTARIES	PERRY CO	51402010703	INE0173_T1007	WINDY CREEK - UNNAMED TRIBUTARY	3	3	3															
OHIO TRIBUTARIES	PERRY CO	51402010703	INE0173_T1008	WINDY CREEK - UNNAMED TRIBUTARY	3	3	3															
OHIO TRIBUTARIES	PERRY CO	51402010703	INE0173_T1009	WINDY CREEK - UNNAMED TRIBUTARY	3	3	3			\perp	+	\perp	_	+	_	\bot			\perp			
OHIO TRIBUTARIES	SPENCER CO	51402010703	INE0173_T1010	OHIO RIVER - UNNAMED TRIBUTARY	3	3	3		_	+	+	+	_	+	_	 	_		+	+		
OHIO TRIBUTARIES OHIO TRIBUTARIES	SPENCER CO SPENCER CO	51402010703 51402010703	INE0173_T1011A INE0173_T1012A	OHIO RIVER - UNNAMED TRIBUTARY BIG SLOUGH	3	3	3	\vdash			+ +	+	-	+ + +	_	+ + +			+ +	+++		
OHIO TRIBUTARIES	SPENCER CO	51402010703	INE0173_T1012A	SLOUGH CREEK	3	3	3	\vdash	_	+ +	+ +	++	-	+ + +	_	+ + +			+ +			
OHIO TRIBUTARIES	SPENCER CO	51402010703	INE0173_T1014	BIG SLOUGH	3	3	3							1 1 1		1 1 1						
OHIO TRIBUTARIES	SPENCER CO	51402010703	INE0173_T1015	LITTLE SANDY CREEK - UNNAMED TRIBUTARY	3	3	3															
OHIO TRIBUTARIES	SPENCER CO	51402010703	INE0173_T1016	LITTLE SANDY CREEK - UNNAMED TRIBUTARY	3	3	3	oxdot			\bot \top								$\perp \Box \Box$			
OHIO TRIBUTARIES	SPENCER CO	51402010703	INE0173_T1017	LITTLE SANDY CREEK - UNNAMED TRIBUTARY	3		3	\Box		\perp	+	$\perp \perp \perp$		+		+	+		\perp	\bot		1
OHIO TRIBUTARIES	SPENCER CO	51402010703	INE0173_T1018	LITTLE SANDY CREEK - UNNAMED TRIBUTARY	3	3		$\vdash \vdash$	-	+	++	++	_	+	-	+ + +	+	-	+	+		1
OHIO TRIBUTARIES OHIO TRIBUTARIES	SPENCER CO SPENCER CO	51402010703 51402010703	INE0173_T1019 INE0173_T1020	LITTLE SANDY CREEK - UNNAMED TRIBUTARY LITTLE SANDY CREEK - UNNAMED TRIBUTARY		3	3	\vdash	_	+ +	+		_	+	_	+ + +	+					
OHIO TRIBUTARIES	SPENCER CO	51402010703	INE0173_T1020	LITTLE SANDY CREEK - UNNAMED TRIBUTARY		3	-	\vdash	_	+ +	+ +	++	-	+ + +	_	+ + +			+ +			
OHIO TRIBUTARIES	SPENCER CO	51402010703	INE0173_T1022	LITTLE SANDY CREEK - UNNAMED TRIBUTARY	3	3	3				1 1											
OHIO TRIBUTARIES	SPENCER CO	51402010703	INE0173_T1023	LITTLE SANDY CREEK - UNNAMED TRIBUTARY	3	3	3															
OHIO TRIBUTARIES	SPENCER CO	51402010703	INE0173_T1024	LITTLE SANDY CREEK - UNNAMED TRIBUTARY	3		3															
OHIO TRIBUTARIES	SPENCER CO	51402010703	INE0173_T1025	LITTLE SANDY CREEK - UNNAMED TRIBUTARY			3			\perp	+	\perp	_	+	_	\bot			\perp			
OHIO TRIBUTARIES	SPENCER CO	51402010703	INE0173_T1026	LITTLE SANDY CREEK - UNNAMED TRIBUTARY			3		_	+	+	+	_	+	_	 	_		+	+		
OHIO TRIBUTARIES OHIO TRIBUTARIES	SPENCER CO SPENCER CO	51402010703 51402010703	INE0173_T1027 INE0173_T1028	LITTLE SANDY CREEK - UNNAMED TRIBUTARY LITTLE SANDY CREEK - UNNAMED TRIBUTARY		3	3	\vdash			+ +	+	-	+ + +	_	+ + +			+ +	+++		
OHIO TRIBUTARIES	SPENCER CO	31402010703	INE0173_11028	LITTLE SANDT CREEK - UNINAMIED TRIBUTART			3				+ +		-	5A		+ + +				+++		
OHIO TRIBUTARIES			INE0175_02		2	3	3							1 1		1 1 1						
OHIO TRIBUTARIES			INE017A_02		5A	5A	3					5A 5A		5A								
OHIO TRIBUTARIES	SPENCER CO	51402010801	INE0181_01	HONEY CREEK	3	5A	3					5A										
OHIO TRIBUTARIES	SPENCER CO	51402010801	INE0181_02	HONEY CREEK	5A		3	\vdash			+		_	5A								
OHIO TRIBUTARIES OHIO TRIBUTARIES	SPENCER CO SPENCER CO	51402010801 51402010801	INE0181_03	HONEY CREEK HONEY CREEK	3	3	3	\vdash	_		+ +		-	+	-	+			+ +	+++		-
OHIO TRIBUTARIES	SPENCER CO	51402010801	INE0181_04 INE0181_05	HONEY CREEK	3	3	3				+ +		-	+ + +		+ + +				+++		+
OHIO TRIBUTARIES	SPENCER CO	51402010801	INE0181 T1001	HONEY CREEK - UNNAMED TRIBUTARY	3	5A	3					5A		1 1 1		1 1 1						
OHIO TRIBUTARIES	SPENCER CO	51402010801	INE0181_T1002	HONEY CREEK - UNNAMED TRIBUTARY	3	5A	3					5A				1 1 1						
OHIO TRIBUTARIES	SPENCER CO	51402010801	INE0181_T1003	HONEY CREEK - UNNAMED TRIBUTARY	3	5A	3					5A										
OHIO TRIBUTARIES	SPENCER CO	51402010801	INE0181_T1004	HONEY CREEK - UNNAMED TRIBUTARY	3	3	3	\sqcup						$\perp \perp \perp$								
OHIO TRIBUTARIES	SPENCER CO	51402010801	INE0181_T1005	HONEY CREEK - UNNAMED TRIBUTARY	3	-	3		_	+	+	+	_	+	_	 	_		+	+		
OHIO TRIBUTARIES OHIO TRIBUTARIES	SPENCER CO SPENCER CO	51402010801 51402010801	_	HONEY CREEK - UNNAMED TRIBUTARY HONEY CREEK - UNNAMED TRIBUTARY		3		\vdash			+ +	+	-	+ + +	_	+ + +			+ +	+++		
OHIO TRIBUTARIES	SPENCER CO	51402010801	INE0182_01	HUFFMAN DITCH	_	3		\vdash	_	+ +	+ +	++	-	+ + +	_	+ + +	+ +		+ +			
OHIO TRIBUTARIES	SPENCER CO	51402010802	INE0182_02	HUFFMAN DITCH		3																
OHIO TRIBUTARIES	SPENCER CO	51402010802	INE0182_03	HUFFMAN DITCH		3																
OHIO TRIBUTARIES	SPENCER CO	51402010802	INE0182_04	HUFFMAN DITCH		3		$\vdash \vdash$		+	+	+		+	\dashv	+	\perp		+	\perp		1
OHIO TRIBUTARIES	SPENCER CO SPENCER CO	51402010802 51402010802	INE0182_T1001 INE0182_T1002	HUFFMAN DITCH - UNNAMED TRIBUTARY HUFFMAN DITCH - UNNAMED TRIBUTARY	_	3			-	+ +	+	+	-	+ + +	+	+	+		+	+		1
OHIO TRIBUTARIES OHIO TRIBUTARIES	SPENCER CO SPENCER CO	51402010802	INE0182_11002 INE0182_T1003	HUFFMAN DITCH - UNNAMED TRIBUTARY	_	3		\vdash	+	+ +	+ +	++	_	+ + +	-+	+ + +	+		+ +	+ + +		+
OHIO TRIBUTARIES	SPENCER CO	51402010802	INE0182_T1003	HUFFMAN DITCH - UNNAMED TRIBUTARY		3		 		+ +	+ +	+	\dashv	 	\dashv	+ + +	+		+ +	 		
OHIO TRIBUTARIES	SPENCER CO	51402010802	INE0182_T1005	HUFFMAN DITCH - UNNAMED TRIBUTARY		3				 	1 1			 	\neg	 						
OHIO TRIBUTARIES	SPENCER CO	51402010802	INE0182_T1006	HUFFMAN DITCH - UNNAMED TRIBUTARY	_	3																
OHIO TRIBUTARIES	SPENCER CO	51402010802	INE0182_T1007	HUFFMAN DITCH - UNNAMED TRIBUTARY	_	3		oxdot		$\perp \perp$	$+$ \top	\bot		\Box		+	\bot	\Box	$\perp \perp$	\Box		
OHIO TRIBUTARIES	SPENCER CO	51402010802	INE0182_T1008	HUFFMAN DITCH - UNNAMED TRIBUTARY		3	_	$\vdash \vdash$		++	++	+		+		+ + +	+	-	++	+		1
OHIO TRIBUTARIES OHIO TRIBUTARIES	SPENCER CO SPENCER CO	51402010802 51402010802	INE0182_T1009 INE0182_T1010	HUFFMAN DITCH - UNNAMED TRIBUTARY HUFFMAN DITCH - UNNAMED TRIBUTARY		3		\vdash	-+	++	++	+	_	+++	-	+ + +	+	-+-	+	+		-
OHIO TRIBUTARIES	SPENCER CO	51402010802	INE0182_T1010	HUFFMAN DITCH - UNNAMED TRIBUTARY	_	3				++	+	++	+	+ + +	+	+ + +	+	-	+ +	+++		+
OHIO TRIBUTARIES	SPENCER CO	51402010802	INE0182_T1012	HUFFMAN DITCH (OXBOW)	_	3					+ +		\dashv	+ + +	\dashv	 				 		
OHIO TRIBUTARIES	SPENCER CO	51402010805	INE0185_T1001A	GOOSE CREEK	3	3	3															
OHIO TRIBUTARIES	SPENCER CO	51402010805	INE0185_T1002A	OHIO RIVER - UNNAMED TRIBUTARY	_	3					$\perp \top$						$oldsymbol{oldsymbol{oldsymbol{\square}}}$					
OHIO TRIBUTARIES	SPENCER CO	51402010805	INE0185_T1003A	OHIO RIVER - UNNAMED TRIBUTARY		3		$\vdash \vdash$		+	+	+		+	\dashv	+	\perp		+	\perp		\perp
OHIO TRIBUTARIES	SPENCER CO	51402010805	INE0185_T1004A	OHIO RIVER - UNNAMED TRIBUTARY	_	3		\vdash		+ +	+	+	-	+ + +		+ + +	+		+	+ + +		\vdash
OHIO TRIBUTARIES OHIO TRIBUTARIES	SPENCER CO DUBOIS CO	51402010805 51402010901	INE0185_T1006A INE0191 01	OHIO RIVER - UNNAMED TRIBUTARY NORTH FORK LITTLE PIGEON CREEK	_	3		\vdash	-	+	+	+	+	5A	+	+ + +	+	-+	+	+		+
OHIO TRIBUTARIES	DUBOIS CO	51402010901	INE0191_01	NORTH FORK LITTLE PIGEON CREEK	_	3			_	+ +	+ +	++	\dashv	5A	_	+ + +	+		+ +	+ + +		
	WARRICK CO	51402010901	INE0191 03	NORTH FORK LITTLE PIGEON CREEK		3								5A		 						

BASIN	COUNTY	HYDROLOGIC UNIT CODE	ASSESSMENT UNIT ID	ASSESSMENT UNIT NAME	
OHIO TRIBUTARIES	SPENCER CO	51402010901	INE0191_04	NORTH FORK LITTLE PIGEON CREEK	3 3 3
OHIO TRIBUTARIES	WARRICK CO	51402010901	INE0191_05	NORTH FORK LITTLE PIGEON CREEK	3 3 3
OHIO TRIBUTARIES OHIO TRIBUTARIES	WARRICK CO WARRICK CO	51402010901 51402010901	INE0191_06 INE0191_07	NORTH FORK LITTLE PIGEON CREEK NORTH FORK LITTLE PIGEON CREEK	3 3 3 3
OHIO TRIBUTARIES	DUBOIS CO	51402010901	INE0191 T1001	NORTH FORK LITTLE PIGEON CREEK - UNNAMED TRIBUTARY	3 3 3 3
OHIO TRIBUTARIES	DUBOIS CO	51402010901	INE0191 T1002	NORTH FORK LITTLE PIGEON CREEK - UNNAMED TRIBUTARY	5A 3 3 5 5A
OHIO TRIBUTARIES	DUBOIS CO	51402010901	INE0191_T1003	NORTH FORK LITTLE PIGEON CREEK - UNNAMED TRIBUTARY	3 3 3
OHIO TRIBUTARIES	DUBOIS CO	51402010901	INE0191_T1004	NORTH FORK LITTLE PIGEON CREEK - UNNAMED TRIBUTARY	3 3 3
OHIO TRIBUTARIES	DUBOIS CO	51402010901	INE0191_T1005	NORTH FORK LITTLE PIGEON CREEK - UNNAMED TRIBUTARY	3 3 3
OHIO TRIBUTARIES	DUBOIS CO	51402010901	INE0191_T1006	NORTH FORK LITTLE PIGEON CREEK - UNNAMED TRIBUTARY	3 3 3 3
OHIO TRIBUTARIES	SPENCER CO	51402010901	INE0191_T1007	NORTH FORK LITTLE PIGEON CREEK - UNNAMED TRIBUTARY	3 3 3 3 3 3 3 3 3 3 3 3 3 3 3 3 3 3 3 3
OHIO TRIBUTARIES OHIO TRIBUTARIES	SPENCER CO DUBOIS CO	51402010901 51402010901	INE0191_T1008 INE0191_T1009	NORTH FORK LITTLE PIGEON CREEK - UNNAMED TRIBUTARY NORTH FORK LITTLE PIGEON CREEK - UNNAMED TRIBUTARY	3 3 3 3 3 3 3 3 3 3 3 3 3 3 3 3 3 3 3 3
OHIO TRIBUTARIES	DUBOIS CO	51402010901	INE0191 T1010	NORTH FORK LITTLE PIGEON CREEK - UNNAMED TRIBUTARY	3 3 3
OHIO TRIBUTARIES	WARRICK CO	51402010901	INE0191 T1011	NORTH FORK LITTLE PIGEON CREEK - UNNAMED TRIBUTARY	3 3 3
OHIO TRIBUTARIES	DUBOIS CO	51402010901	INE0191_T1012	NORTH FORK LITTLE PIGEON CREEK - UNNAMED TRIBUTARY	3 3 3
OHIO TRIBUTARIES	DUBOIS CO	51402010901	INE0191_T1013	NORTH FORK LITTLE PIGEON CREEK - UNNAMED TRIBUTARY	3 3 3
OHIO TRIBUTARIES	DUBOIS CO	51402010901	INE0191_T1014	NORTH FORK LITTLE PIGEON CREEK - UNNAMED TRIBUTARY	3 3 3
OHIO TRIBUTARIES	DUBOIS CO	51402010901	INE0191_T1015	NORTH FORK LITTLE PIGEON CREEK - UNNAMED TRIBUTARY	3 3 3
OHIO TRIBUTARIES	DUBOIS CO	51402010901	INE0191_T1016	NORTH FORK LITTLE PIGEON CREEK - UNNAMED TRIBUTARY	3 3 3
OHIO TRIBUTARIES	DUBOIS CO	51402010901	INE0191_T1017	NORTH FORK LITTLE PIGEON CREEK - UNNAMED TRIBUTARY	3 3 3 3 3 3 3 3 3 3 3 3 3 3 3 3 3 3 3 3
OHIO TRIBUTARIES OHIO TRIBUTARIES	SPENCER CO SPENCER CO	51402010901 51402010901	INE0191_T1018 INE0191_T1019	NORTH FORK LITTLE PIGEON CREEK - UNNAMED TRIBUTARY NORTH FORK LITTLE PIGEON CREEK - UNNAMED TRIBUTARY	3 3 3 3
OHIO TRIBUTARIES	WARRICK CO	51402010901	INE0191 T1020	NORTH FORK LITTLE PIGEON CREEK - UNNAMED TRIBUTARY	3 3 3
OHIO TRIBUTARIES	SPENCER CO	51402010902	INE0192 01	LITTLE PIGEON CREEK	2 3 3
OHIO TRIBUTARIES	SPENCER CO	51402010902	INE0192_02	LITTLE PIGEON CREEK	2 3 3
OHIO TRIBUTARIES	SPENCER CO	51402010902	INE0192_03	LITTLE PIGEON CREEK	2 3 3
OHIO TRIBUTARIES	SPENCER CO	51402010902	INE0192_04	LITTLE PIGEON CREEK	2 3 3
OHIO TRIBUTARIES	DUBOIS CO	51402010902	INE0192_T1001	LITTLE PIGEON CREEK - UNNAMED TRIBUTARY	3 3 3
OHIO TRIBUTARIES	DUBOIS CO	51402010902	INE0192_T1002	LITTLE PIGEON CREEK - UNNAMED TRIBUTARY	3 3 3
OHIO TRIBUTARIES OHIO TRIBUTARIES	DUBOIS CO DUBOIS CO	51402010902 51402010902	INE0192_T1003 INE0192_T1004	LITTLE PIGEON CREEK - UNNAMED TRIBUTARY LITTLE PIGEON CREEK - UNNAMED TRIBUTARY	3 3 3 3 3 3 3 3 3 3 3 3 3 3 3 3 3 3 3 3
OHIO TRIBUTARIES	SPENCER CO	51402010902	INE0192 T1005	LITTLE PIGEON CREEK - UNNAMED TRIBUTARY	2 3 3
OHIO TRIBUTARIES	SPENCER CO	51402010902	INE0192 T1006	LITTLE PIGEON CREEK - UNNAMED TRIBUTARY	2 3 3
OHIO TRIBUTARIES	SPENCER CO	51402010902	INE0192_T1007	LITTLE PIGEON CREEK - UNNAMED TRIBUTARY	2 3 3
OHIO TRIBUTARIES	SPENCER CO	51402010902	INE0192_T1008	LITTLE PIGEON CREEK - UNNAMED TRIBUTARY	2 3 3
OHIO TRIBUTARIES	DUBOIS CO	51402010902	INE0192_T1008A	LITTLE PIGEON CREEK - UNNAMED TRIBUTARY	3 3 3
OHIO TRIBUTARIES	DUBOIS CO	51402010902	INE0192_T1008B	LITTLE PIGEON CREEK - UNNAMED TRIBUTARY	3 3 3
OHIO TRIBUTARIES	DUBOIS CO DUBOIS CO	51402010902 51402010902	INE0192_T1009 INE0192_T1010	LITTLE PIGEON CREEK - UNNAMED TRIBUTARY LITTLE PIGEON CREEK - UNNAMED TRIBUTARY	3 3 3 3 3 3 3 3 3 3 3 3 3 3 3 3 3 3 3 3
OHIO TRIBUTARIES OHIO TRIBUTARIES	DUBOIS CO	51402010902	INE0192_11010	LITTLE PIGEON CREEK - UNNAMED TRIBUTARY	3 3 3 3
OHIO TRIBUTARIES	DUBOIS CO	51402010902	_	LITTLE PIGEON CREEK - UNNAMED TRIBUTARY	3 3 3
OHIO TRIBUTARIES	DUBOIS CO	51402010902		LITTLE PIGEON CREEK - UNNAMED TRIBUTARY	3 3 3
OHIO TRIBUTARIES	DUBOIS CO	51402010902	_	LITTLE PIGEON CREEK - UNNAMED TRIBUTARY	3 3 3
OHIO TRIBUTARIES	DUBOIS CO	51402010903	INE0193_01	SUGAR CREEK	3 3 3
OHIO TRIBUTARIES	DUBOIS CO	51402010903	INE0193_02	SUGAR CREEK	3 3 3
OHIO TRIBUTARIES	WARRICK CO	51402010903	INE0193_03	SUGAR CREEK	3 3 3
OHIO TRIBUTARIES OHIO TRIBUTARIES	DUBOIS CO DUBOIS CO	51402010903 51402010903	INE0193_T1001 INE0193_T1002	SUGAR CREEK - UNNAMED TRIBUTARY SUGAR CREEK - UNNAMED TRIBUTARY	3 3 3 3
OHIO TRIBUTARIES	DUBOIS CO	51402010903	INE0193_T1002	SUGAR CREEK - UNNAMED TRIBUTARY	3 3 3 3
OHIO TRIBUTARIES	DUBOIS CO	51402010903	INE0193_T1004	SUGAR CREEK - UNNAMED TRIBUTARY	3 3 3
OHIO TRIBUTARIES	DUBOIS CO	51402010903	INE0193_T1005	SUGAR CREEK - UNNAMED TRIBUTARY	3 3 3
OHIO TRIBUTARIES	DUBOIS CO	51402010903	INE0193_T1005A	HOLLAND LAKE - UNNAMED INLET	3 3 3
OHIO TRIBUTARIES	DUBOIS CO	51402010903	INE0193_T1005B	HOLLAND LAKE - UNNAMED INLET	3 3 3
OHIO TRIBUTARIES	DUBOIS CO	51402010903	INE0193_T1006	SUGAR CREEK - UNNAMED TRIBUTARY	3 3 3
OHIO TRIBUTARIES OHIO TRIBUTARIES	DUBOIS CO DUBOIS CO	51402010903 51402010903	INE0193_T1007 INE0193_T1008	SUGAR CREEK - UNNAMED TRIBUTARY SUGAR CREEK - UNNAMED TRIBUTARY	3 3 3 3 3 3 3 3 3 3 3 3 3 3 3 3 3 3 3 3
OHIO TRIBUTARIES OHIO TRIBUTARIES	DUBOIS CO	51402010903	INE0193_11008 INE0193_T1009	SUGAR CREEK - UNNAMED TRIBUTARY SUGAR CREEK - UNNAMED TRIBUTARY	3 3 3 3
OHIO TRIBUTARIES	DUBOIS CO	51402010903	INE0193_11009	SUGAR CREEK DRAIN	3 3 3 3
OHIO TRIBUTARIES	DUBOIS CO	51402010903	INE0193_T1011	SUGAR CREEK DRAIN	3 3 3
OHIO TRIBUTARIES	DUBOIS CO	51402010903	INE0193_T1012	SUGAR CREEK DRAIN	3 3 3
OHIO TRIBUTARIES	DUBOIS CO	51402010903	INE0193_T1013	SUGAR CREEK DRAIN	3 3 3
OHIO TRIBUTARIES	DUBOIS CO	51402010903		SUGAR CREEK - UNNAMED TRIBUTARY	3 3 3
OHIO TRIBUTARIES	DUBOIS CO	51402010903		SUGAR CREEK - UNNAMED TRIBUTARY	3 3 3
			_		
OHIO TRIBUTARIES OHIO TRIBUTARIES	DUBOIS CO DUBOIS CO	51402010903 51402010903		SUGAR CREEK - UNNAMED TRIBUTARY SUGAR CREEK DRAIN - UNNAMED TRIBUTARY	3 3 3 3 3 3 3 3 3 3 3 3 3 3 3 3 3 3 3 3

BASIN	COUNTY	HYDROLOGIC UNIT CODE	ASSESSMENT UNIT ID	ASSESSMENT UNIT NAME	/*	Julie Je de J	St.	ALCON ALCON	STATE OF STA	ring display	1 1 1 1 1 1 1 1 1 1 1 1 1 1 1 1 1 1 1	1 1 1 1 1 1 1 1 1 1 1 1 1 1 1 1 1 1 1	RECTO		OLU SOLU		ST S	\$ M 1 1	\$2 A.F.	A STATE OF THE STA	St. Legister described
OHIO TRIBUTARIES	DUBOIS CO	51402010903	INE0193_T1018	SUGAR CREEK DRAIN - UNNAMED TRIBUTARY		3 3	3		\perp		\perp	\perp			_						
OHIO TRIBUTARIES	DUBOIS CO DUBOIS CO	51402010903	INE0193_T1019	SUGAR CREEK DRAIN - UNNAMED TRIBUTARY		3 3	3				+ +	++	-		_	+ + + -					
OHIO TRIBUTARIES OHIO TRIBUTARIES	DUBOIS CO	51402010903 51402010903	INE0193_T1020 INE0193_T1021	SUGAR CREEK DRAIN - UNNAMED TRIBUTARY SUGAR CREEK DRAIN - UNNAMED TRIBUTARY		3 3	3	-			+ +		-	+ + +	-	+ + + -		+ + -			
OHIO TRIBUTARIES	DUBOIS CO	51402010903	INE0193 T1022	POKEBERRY CREEK	3	3 3	3									 					
OHIO TRIBUTARIES	WARRICK CO	51402010904	INE0194_01	POKEBERRY CREEK	2	3 3	3														
OHIO TRIBUTARIES	WARRICK CO	51402010904	INE0194_02	POKEBERRY CREEK	2	3 3	3														
OHIO TRIBUTARIES	WARRICK CO	51402010904	INE0194_03	POKEBERRY CREEK	2	3 3	3														
OHIO TRIBUTARIES	WARRICK CO	51402010904	INE0194_04	POKEBERRY CREEK	2	3 3	3		-		+	+	_	+	_						
OHIO TRIBUTARIES OHIO TRIBUTARIES	WARRICK CO SPENCER CO	51402010904 51402010904	INE0194_05 INE0194_06	POKEBERRY CREEK POKEBERRY CREEK	2	3 3	3	-			+ +		-	+ + +	-	+ + + -		+ + -			
OHIO TRIBUTARIES	WARRICK CO	51402010904	INE0194 T1001	LITTLE RED CREEK	2	3 3	3				1 1		1	1 1		1 1 1					
OHIO TRIBUTARIES	WARRICK CO	51402010904	INE0194_T1002	LITTLE RED CREEK		3 3	3														
OHIO TRIBUTARIES	WARRICK CO	51402010904	INE0194_T1003	LITTLE RED CREEK	2	3 3	3														
OHIO TRIBUTARIES	WARRICK CO	51402010904	INE0194_T1004	LITTLE RED CREEK - UNNAMED TRIBUTARY	3	3 3	3		\bot		\perp			\bot				\bot	$oxed{oxed}$	-	
OHIO TRIBUTARIES	WARRICK CO	51402010904	INE0194_T1005	POKEBERRY CREEK - UNNAMED TRIBUTARY		3 3	-	_	\dashv		+	+	_	+		+		+	+	-+++	
OHIO TRIBUTARIES OHIO TRIBUTARIES	WARRICK CO WARRICK CO	51402010904 51402010904	INE0194_T1006	ROBINSON CREEK ROBINSON CREEK		3 3	\rightarrow		+	_	+-+	++	_	+ + -		+ + -		+	+	- 	
OHIO TRIBUTARIES OHIO TRIBUTARIES	WARRICK CO WARRICK CO	51402010904	INE0194_T1007 INE0194_T1008	ROBINSON CREEK		3 3	_	+	++	-	+ +	++	_	+ + +	+	+ + +	 	+ +	+ +		
OHIO TRIBUTARIES	WARRICK CO	51402010904	INE0194 T1009	ROBINSON CREEK - UNNAMED TRIBUTARY		3 3															
OHIO TRIBUTARIES	WARRICK CO	51402010904	INE0194_T1010	ROBINSON CREEK - UNNAMED TRIBUTARY	2	3 3	3														
OHIO TRIBUTARIES	WARRICK CO	51402010904	INE0194_T1011	ROBINSON CREEK - UNNAMED TRIBUTARY	3	3 3	3														
OHIO TRIBUTARIES	WARRICK CO	51402010904	INE0194_T1012	ROBINSON CREEK - UNNAMED TRIBUTARY	3	3 3	_				\perp		_								
OHIO TRIBUTARIES	WARRICK CO	51402010904	_	POKEBERRY CREEK - UNNAMED TRIBUTARY	3	3 3	-		-		+	FA		FA	_				-		
OHIO TRIBUTARIES OHIO TRIBUTARIES	WARRICK CO WARRICK CO	51402010905 51402010905	INE0195_01 INE0195_02	LITTLE PIGEON CREEK LITTLE PIGEON CREEK		3 3 5A 3	3					5A 5A	-	5A 5A	-	 					
OHIO TRIBUTARIES	SPENCER CO	51402010904	INE0195 T1001	DAVIS ENLOW DITCH	3	3 3	3				1 1	3A 3A	1	JA		1 1 1					
OHIO TRIBUTARIES	WARRICK CO	51402010904	INE0195_T1002	LITTLE PIGEON CREEK - UNNAMED TRIBUTARY	3	3 3	3														
OHIO TRIBUTARIES	SPENCER CO	51402010904	INE0195_T1003	LITTLE PIGEON CREEK - UNNAMED TRIBUTARY	3	3 3	3														
OHIO TRIBUTARIES	WARRICK CO	51402010904	INE0195_T1004	LITTLE PIGEON CREEK - UNNAMED TRIBUTARY	3	3 3	3														
OHIO TRIBUTARIES	SPENCER CO	51402010905	INE0195_T1005	BUCKHORN CREEK		3 3	3								_	+					
OHIO TRIBUTARIES OHIO TRIBUTARIES	SPENCER CO SPENCER CO	51402010905 51402010905	INE0195_T1006 INE0195_T1007	BUCKHORN CREEK BUCKHORN CREEK	2	3 3	3		-		+ +	+	-	+ + +	_	+ + + -		+ +	-		
OHIO TRIBUTARIES	SPENCER CO	51402010905	INE0195 T1008	BUCKHORN CREEK	2	3 3	3				+ +										
OHIO TRIBUTARIES	SPENCER CO	51402010904	INE0195_T1008A	BUCKHORN CREEK	3	3 3	3														
OHIO TRIBUTARIES	SPENCER CO	51402010905	INE0195_T1009	BUCKHORN CREEK	2	3 3	3														
OHIO TRIBUTARIES	SPENCER CO	51402010904	INE0195_T1010	BUCKHORN CREEK - UNNAMED TRIBUTARY		3 3	3														
OHIO TRIBUTARIES OHIO TRIBUTARIES	SPENCER CO	51402010904	INE0195_T1011	BUCKHORN CREEK - UNNAMED TRIBUTARY	2	3 3	3		_	_	+			+ + +	-	+ + -					
OHIO TRIBUTARIES OHIO TRIBUTARIES	SPENCER CO SPENCER CO	51402010905 51402010905	INE0195_T1012 INE0195_T1013	BUCKHORN CREEK - UNNAMED TRIBUTARY BUCKHORN CREEK - UNNAMED TRIBUTARY		3 3	3				+ +	+	-		-	 					
OHIO TRIBUTARIES	SPENCER CO	51402010905	_	BUCKHORN CREEK - UNNAMED TRIBUTARY		3 3	_									 					
OHIO TRIBUTARIES	SPENCER CO	51402010904	_	BUCKHORN CREEK - UNNAMED TRIBUTARY		3 3	-														
OHIO TRIBUTARIES	SPENCER CO	51402010904		BUCKHORN CREEK - UNNAMED TRIBUTARY		3 3															
OHIO TRIBUTARIES	SPENCER CO	51402010904		BUCKHORN CREEK		3 3		_	\dashv		+	\perp		+		+		+	\bot		
OHIO TRIBUTARIES OHIO TRIBUTARIES	SPENCER CO SPENCER CO	51402010904 51402010904	INE0195_T1016 INE0195_T1017	BUCKHORN CREEK - UNNAMED TRIBUTARY BUCKHORN CREEK - UNNAMED TRIBUTARY	_	3 3		+	\dashv	_	+ +	+	-	+ + +	-	+ + + -		+ +	+	- 	
OHIO TRIBUTARIES	WARRICK CO	51402010904	INE0195_11017	COLES CREEK		3 3		+	++	-	+ +	+	_	+ + +	_	+ + +		++-	+		
OHIO TRIBUTARIES	WARRICK CO	51402010906	INE0196_02	COLES CREEK		3 3			 		+ +			 	_	 		+ +			
OHIO TRIBUTARIES	WARRICK CO	51402010906	INE0196_03	COLES CREEK		3 3															
OHIO TRIBUTARIES	WARRICK CO	51402010906	INE0196_04	COLES CREEK		3 3			\Box		$+$ \top	\bot		\Box					\Box		
OHIO TRIBUTARIES	WARRICK CO	51402010906	INE0196_05	COLES CREEK		3 3					+		_	+							
OHIO TRIBUTARIES OHIO TRIBUTARIES	WARRICK CO WARRICK CO	51402010906	INE0196_06 INE0196_07	COLES CREEK COLES CREEK		3 3					+ +	++	-		_	+ + + -					
OHIO TRIBUTARIES	WARRICK CO WARRICK CO	51402010906 51402010906	INE0196_07	COLES CREEK		3 3		+	++	-	+	+	_	+ + +		+ + +		++-	+		
OHIO TRIBUTARIES	WARRICK CO	51402010906	INE0196_09	COLES CREEK		3 3		\dashv	++	_	+ +			+ + +	+	+ + +		+ +	+	+ + + +	
OHIO TRIBUTARIES	WARRICK CO	51402010906	INE0196_T1001	COLES CREEK - UNNAMED TRIBUTARY		3 3															
OHIO TRIBUTARIES	WARRICK CO	51402010906	INE0196_T1001A	COLES CREEK - UNNAMED TRIBUTARY		3 3					$\perp \top$								\Box		
OHIO TRIBUTARIES	WARRICK CO	51402010906	INE0196_T1002	COLES CREEK - UNNAMED TRIBUTARY		3 3		_	\dashv		+	+	_	+		+		+	+	-+++	
OHIO TRIBUTARIES OHIO TRIBUTARIES	WARRICK CO WARRICK CO	51402010906 51402010906	INE0196_T1003 INE0196_T1004	COLES CREEK - UNNAMED TRIBUTARY COLES CREEK - UNNAMED TRIBUTARY		3 3		+	\dashv	_	+	+	_	+ + -		+ + + -	\vdash	+	+		
OHIO TRIBUTARIES	WARRICK CO WARRICK CO	51402010906	INE0196_11004 INE0196_T1005	COLES CREEK - UNNAMED TRIBUTARY		3 3		+	++	-	+ +	++	_	+ + +	+	+ + +	 	+ +	+ +		
OHIO TRIBUTARIES	WARRICK CO	51402010906	INE0196_T1006	COLES CREEK - UNNAMED TRIBUTARY		3 3		+	++		+ +		\dashv	+ + +		 		++-	1 1		
OHIO TRIBUTARIES	WARRICK CO	51402010906	INE0196_T1007	COLES CREEK - UNNAMED TRIBUTARY	3	3 3	3														
OHIO TRIBUTARIES	WARRICK CO	51402010906	INE0196_T1008	COLES CREEK - UNNAMED TRIBUTARY		3 3					$\perp \top$								\Box		
OHIO TRIBUTARIES	WARRICK CO	51402010906	INE0196_T1009	COLES CREEK - UNNAMED TRIBUTARY		3 3			\dashv		+	\dashv	_	+	-	+		+	+		
OHIO TRIBUTARIES	WARRICK CO	51402010906	INE0196_T1010	COLES CREEK - UNNAMED TRIBUTARY	3	3 3	3														

OHIO TRIBUTARIES WARR OHIO TRIBUTARIES WARR OHIO TRIBUTARIES WARR				ASSESSMENT UNIT NAME	/ R ^S	duric life	JSL JSL J	St TON SUMPTION	Ser Sur	SCHILL CH	Self Self	200 04 04 04 04 04 04 04 04 04 04 04 04 0		gét yat	STAT MARKED		alika sa		HIS E	Signal Co	PARES	*/ 145 / 16 / 16 / 16 / 16 / 16 / 16 / 16 / 1	Lity Line Line	352017
			_	COLES CREEK - UNNAMED TRIBUTARY	3	3	3							\perp					_					
UNIO IRIBUTARIES IWARI			INE0196_T1012	COLES CREEK - UNNAMED TRIBUTARY COLES CREEK - UNNAMED TRIBUTARY		3	3				_	_		+ +			++-		+					
			INE0196_T1013 INE0196_T1014	COLES CREEK - UNNAMED TRIBUTARY COLES CREEK - UNNAMED TRIBUTARY			3				-			+	-		+ + -		+ +					-
				COLES CREEK - UNNAMED TRIBUTARY	3	3	3							1 1										
OHIO TRIBUTARIES WARR			INE0196_T1016	COLES CREEK - UNNAMED TRIBUTARY	3	3	3																	
OHIO TRIBUTARIES WARR	RRICK CO	51402010906	INE0196_T1017	COLES CREEK - UNNAMED TRIBUTARY	3	3	3																	
OHIO TRIBUTARIES WARR			_	BARREN FORK	3	3	3																	
			_	BARREN FORK	3	3	3							\perp			\perp		\perp					
			INE0197_01B	BARREN FORK BARREN FORK	3	3	3		\vdash		_			+ +			+		+ +		-			
			INE0197_01C INE0197_01D	BARREN FORK	3	3	3							+ +	-		+ + -		+ +					_
				BARREN FORK	3	3	3							1 1										
				BARREN FORK	3	3	3																	
OHIO TRIBUTARIES WARR	RRICK CO	51402010907		BARREN FORK	3	3	3																	
				BARREN FORK			3							П										
			_	BARREN FORK			3		$\sqcup \bot$	-				$\perp \perp$	-	_	+	$\vdash \vdash$	\bot					
			_	BARREN FORK-HOSKINSON CUTOFF		-	3							+										
			_	BARREN FORK - UNNAMED TRIBUTARY BARREN FORK - UNNAMED TRIBUTARY		3			\vdash	\dashv	-+	+	\vdash	+	\dashv		++-	\vdash	+		+	- 		
			INE0197_T1001A	BARREN FORK - UNNAMED TRIBUTARY	3		3				-			+ +			+ + -		+					-
			_	BARREN FORK - UNNAMED TRIBUTARY			3							1 1										_
				BARREN FORK - UNNAMED TRIBUTARY	3		3																	
OHIO TRIBUTARIES WARR	RRICK CO	51402010907	INE0197_T1005	ELLISON WEST DITCH			3																	
			_	ELLISON WEST DITCH	_	-	3										\bot							
			_	ELLISON WEST DITCH		3	3							+										
			_	ELLISON WEST DITCH ELLISON WEST DITCH		3	3				_			+ +			++-		+					
			_	ELLISON WEST DITCH		3	3							+ +	-		+ + -		+ +					_
			INE0197_T1009/	ELLISON WEST DITCH - UNNAMED TRIBUTARY	3	3	3							1 1										
			INE0197_T1009A	ELLISON WEST DITCH - UNNAMED TRIBUTARY	3	3	3							1 1										
OHIO TRIBUTARIES WARR	RRICK CO	51402010907	INE0197_T1010	BARREN FORK - UNNAMED TRIBUTARY	3	3	3																	
			INE0197_T1011	BARREN FORK - UNNAMED TRIBUTARY	2	3	3				_			\perp			\perp		\perp					
			INE0197_T1012	BARREN FORK - UNNAMED TRIBUTARY	3	3	3				_			+	-+		+		+					
			INE0197_T1013 INE0197_T1014	BARREN FORK - UNNAMED TRIBUTARY BARREN FORK - UNNAMED TRIBUTARY	3	3	3				-			+	-		+ + -		+ +					_
			INE0197_T1014	HOSKINSON DRAIN		3	3				-			+ +			+ + -		+					
			INE0198_01	LITTLE PIGEON CREEK	_		3					5A	5A		5A									
OHIO TRIBUTARIES WARR	RRICK CO	51402010908	INE0198_02	LITTLE PIGEON CREEK	5A	5A	3					5A	5A		5A									
			_	LITTLE PIGEON CREEK	5A		3					5A	5A		5A									
			_	LITTLE PIGEON CREEK		5A	_						5A	1 1	5A		+		+					
				LITTLE PIGEON CREEK LITTLE PIGEON CREEK		5A 5A					_		5A 5A	+ +			++-		+					
			_	HUTCHISON DITCH		3 3			\vdash	++	+	+	JA	+	++		++-	 	+		+	 		_
				HUTCHISON DITCH		3			\vdash					+ +		-	+ + -		+ +		\dashv	 		+
			_	LITTLE PIGEON CREEK - UNNAMED TRIBUTARY	3	3	3																	
			_	LITTLE PIGEON CREEK - UNNAMED TRIBUTARY		3													$\perp =$		J			
			_	WIRES DITCH		3			$\sqcup \downarrow$	-		\perp	\vdash	$\perp \perp$	-	_	+	$\vdash \vdash$	+					
			_	WIRES DITCH		3			$\vdash \vdash$	-	-+	+		+	\dashv		+	\vdash	+		\dashv			
				WIRES DITCH WIRES DITCH		3			\vdash	\dashv	-+	+	 	+	\dashv	-+	+	\vdash	+		\dashv	 		
				WIRES DITCH - UNNAMED TRIBUTARY		3			\vdash	++	_			+		-+	++-	\vdash	+		-+	- 		+
				WIRES DITCH - UNNAMED TRIBUTARY		3			\vdash		\dashv					-+	+ + -		+			 		
				WIRES DITCH - UNNAMED TRIBUTARY		3																		
			_	WIRES DITCH - UNNAMED TRIBUTARY		3																		
			INE0198_T1013	WIRES DITCH - UNNAMED TRIBUTARY		3			$\vdash \vdash$		$-\!\!\!\!+$			+	-	_	+		\perp					
				EAST FORK LITTLE PIGEON CREEK		3		+	\vdash	-	-+	_		+	\dashv		+	\vdash	+			+		
			_	EAST FORK LITTLE PIGEON CREEK EAST FORK LITTLE PIGEON CREEK		3	_		\vdash		-	_	 	+	-	-	+ + -	 	+ +			 		+
			_	EAST FORK LITTLE FIGEON CREEK		3			\vdash	++	-			+ +	++	+	+ + -		+ +			+ + +		+
				EAST FORK LITTLE PIGEON CREEK		3				\dashv				1 1	\dashv	5/			1 1			 		
				EAST FORK LITTLE PIGEON CREEK		2																		
				EAST FORK PIGEON CREEK		2				\Box				$\perp \Box$	\Box			oxdot	$\perp \perp \Box$					
			_	CHRISNEY LAKE - UNNAMED INLET		2		+	$\vdash \vdash$	-				+	-	_	+	\vdash	+					
			_	CHRISNEY LAKE - UNNAMED INLET EAST FORK PIGEON CREEK (HEADWATERS)		2	_	+	\vdash	-	-+	_		+	\dashv		+	\vdash	+		\dashv	+		

BASIN	COUNTY	HYDROLOGIC UNIT CODE	ASSESSMENT UNIT ID	ASSESSMENT UNIT NAME	
OHIO TRIBUTARIES	SPENCER CO	51402010908	INE0198_T1022	EAST FORK LITTLE PIGEON RIVER - UNNAMED TRIBUTARY	5A 2 3 5A
OHIO TRIBUTARIES	SPENCER CO	51402010908	INE0198_T1023	EAST FORK LITTLE PIGEON RIVER - UNNAMED TRIBUTARY	5A 2 3
OHIO TRIBUTARIES	SPENCER CO	51402010908	INE0198_T1024	EAST FORK LITTLE PIGEON CREEK - UNNAMED TRIBUTARY	3 3 3
UPPER WABASH OHIO TRIBUTARIES	TIPTON CO SPENCER CO	51201070102 51402010908	INB0712_T1002 INE0198 T1025	BROAD CREEK - UNNAMED TRIBUTARY LITTLE PIGEON CREEK, EAST FORK - UNNAMED TRIBUTARY	4C 4A 3 4C
OHIO TRIBUTARIES	SPENCER CO	51402010908	INE0198 T1027	EAST FORK LITTLE PIGEON CREEK - UNNAMED TRIBUTARY	3 3 3
OHIO TRIBUTARIES	SPENCER CO	51402010908	INE0198_T1028	EAST FORK LITTLE PIGEON CREEK - UNNAMED TRIBUTARY	3 3 3
OHIO TRIBUTARIES	SPENCER CO	51402010908	INE0198_T1029	EAST FORK LITTLE PIGEON CREEK - UNNAMED TRIBUTARY	3 3 3
OHIO TRIBUTARIES	SPENCER CO	51402010908	INE0198_T1030	EAST FORK LITTLE PIGEON CREEK - UNNAMED TRIBUTARY	3 3 3
OHIO TRIBUTARIES	SPENCER CO	51402010908	INE0198_T1031	EAST FORK LITTLE PIGEON CREEK - UNNAMED TRIBUTARY	3 3 3
OHIO TRIBUTARIES	SPENCER CO	51402010908	INE0198_T1032	EAST FORK LITTLE PIGEON CREEK - UNNAMED TRIBUTARY	3 3 3 3 3 3 3 3 3 3 3 3 3 3 3 3 3 3 3 3
OHIO TRIBUTARIES OHIO TRIBUTARIES	SPENCER CO SPENCER CO	51402010908 51402010908	INE0198_T1033 INE0198_T1034	EAST FORK LITTLE PIGEON CREEK - UNNAMED TRIBUTARY EAST FORK LITTLE PIGEON CREEK - UNNAMED TRIBUTARY	3 3 3 2 2 3 3 3
OHIO TRIBUTARIES	SPENCER CO	51402010908	INE0198 T1035	EAST FORK LITTLE PIGEON CREEK - UNNAMED TRIBUTARY	2 3 3
OHIO TRIBUTARIES	SPENCER CO	51402010908	INE0198_T1036	EAST FORK LITTLE PIGEON CREEK - UNNAMED TRIBUTARY	2 3 3
OHIO TRIBUTARIES	SPENCER CO	51402010908	INE0198_T1037	LITTLE PIGEON CREEK - UNNAMED TRIBUTARY	3 3 3
OHIO TRIBUTARIES	SPENCER CO	51402010908	INE0198_T1038	LITTLE PIGEON CREEK - UNNAMED TRIBUTARY	3 3 3
OHIO TRIBUTARIES	SPENCER CO	51402010908	INE0198_T1039	LITTLE PIGEON CREEK - UNNAMED TRIBUTARY	3 3 3
OHIO TRIBUTARIES OHIO TRIBUTARIES	SPENCER CO SPENCER CO	51402010908 51402010908	INE0198_T1039A INE0198_T1040	LITTLE PIGEON CREEK - UNNAMED TRIBUTARY LITTLE PIGEON CREEK - UNNAMED TRIBUTARY	3 3 3 3 3 3 3 3 3 3 3 3 3 3 3 3 3 3 3 3
OHIO TRIBUTARIES	SPENCER CO	51402010908	INE0198_T1040	LITTLE PIGEON CREEK - UNNAMED TRIBUTARY	3 3 3 3 3
OHIO TRIBUTARIES	WARRICK CO	51402011001	INE01A1 01	OTTER CREEK	2 3 3
OHIO TRIBUTARIES	WARRICK CO	51402011001	INE01A1_01A	OTTER CREEK - UNNAMED TRIBUTARY	3 3 3
OHIO TRIBUTARIES	WARRICK CO	51402011001	INE01A1_02	OTTER CREEK	2 3 3
OHIO TRIBUTARIES	WARRICK CO	51402011001	INE01A1_03	OTTER CREEK	2 3 3
OHIO TRIBUTARIES	WARRICK CO	51402011001	INE01A1_04	OTTER CREEK	2 3 3
OHIO TRIBUTARIES OHIO TRIBUTARIES	WARRICK CO WARRICK CO	51402011001 51402011001	INE01A1_05 INE01A1_06	OTTER CREEK OTTER CREEK	2 3 3 2 2 3 3 3 2 2 3 3 3 3 3 3 3 3 3 3
OHIO TRIBUTARIES	WARRICK CO	51402011001	INE01A1_00	OTTER CREEK - UNNAMED TRIBUTARY	3 3 3 3
OHIO TRIBUTARIES	WARRICK CO	51402011001	INE01A1 T1002	OTTER CREEK - UNNAMED TRIBUTARY	3 3 3
OHIO TRIBUTARIES	WARRICK CO	51402011001	INE01A1_T1003	OTTER CREEK - UNNAMED TRIBUTARY	2 3 3
OHIO TRIBUTARIES	WARRICK CO	51402011001	INE01A1_T1004	OTTER CREEK - UNNAMED TRIBUTARY	2 3 3
OHIO TRIBUTARIES	WARRICK CO	51402011001	INE01A1_T1005	OTTER CREEK - UNNAMED TRIBUTARY	2 3 3
OHIO TRIBUTARIES OHIO TRIBUTARIES	WARRICK CO WARRICK CO	51402011001 51402011001	INE01A1_T1006 INE01A1_T1007	OTTER CREEK - UNNAMED TRIBUTARY OTTER CREEK - UNNAMED TRIBUTARY	3 3 3 3 3 3 3 3 3 3 3 3 3 3 3 3 3 3 3 3
OHIO TRIBUTARIES	WARRICK CO	51402011001	INE01A1_T1007A	OTTER CREEK - UNNAMED TRIBUTARY	3 3 3
OHIO TRIBUTARIES	WARRICK CO	51402011001	INE01A1_T1008	OTTER CREEK - UNNAMED TRIBUTARY	3 3 3
OHIO TRIBUTARIES	WARRICK CO	51402011001	INE01A1_T1009	OTTER CREEK - UNNAMED TRIBUTARY	2 3 3
OHIO TRIBUTARIES	WARRICK CO	51402011001	INE01A1_T1010	OTTER CREEK - UNNAMED TRIBUTARY	3 3 3
OHIO TRIBUTARIES	WARRICK CO	51402011001	INE01A1_T1011	OTTER CREEK - UNNAMED TRIBUTARY	3 3 3
OHIO TRIBUTARIES OHIO TRIBUTARIES	WARRICK CO WARRICK CO	51402011001 51402011001	_	OTTER CREEK - UNNAMED TRIBUTARY OTTER CREEK - UNNAMED TRIBUTARY	3 3 3 3 3 3 3 3 3 3 3 3 3 3 3 3 3 3 3 3
OHIO TRIBUTARIES	WARRICK CO	51402011001		OTTER CREEK - UNNAMED TRIBUTARY	3 3 3 3
OHIO TRIBUTARIES	WARRICK CO	51402011001	_	OTTER CREEK	3 3 3
OHIO TRIBUTARIES	WARRICK CO	51402011001	INE01A1_T1014	OTTER CREEK - UNNAMED TRIBUTARY	3 3 3
OHIO TRIBUTARIES	WARRICK CO	51402011001		OTTER CREEK - UNNAMED TRIBUTARY	3 3 3
OHIO TRIBUTARIES	WARRICK CO	51402011002		OTTER CREEK	3 3 3
OHIO TRIBUTARIES OHIO TRIBUTARIES	WARRICK CO WARRICK CO	51402011002 51402011002	INE01A2_02 INE01A2_03	OTTER CREEK OTTER CREEK	3 3 3 3 3 3 3 3 3 3 3 3 3 3 3 3 3 3 3 3
OHIO TRIBUTARIES	WARRICK CO WARRICK CO	51402011002		OTTER CREEK	3 3 3 3 3
OHIO TRIBUTARIES	WARRICK CO	51402011002		OTTER CREEK	3 3 3
OHIO TRIBUTARIES	WARRICK CO	51402011002		OTTER CREEK - UNNAMED TRIBUTARY	3 3 3
OHIO TRIBUTARIES	WARRICK CO	51402011002		OTTER CREEK - UNNAMED TRIBUTARY	3 3 3
OHIO TRIBUTARIES	WARRICK CO	51402011002	_	OTTER CREEK - UNNAMED TRIBUTARY	3 3 3
OHIO TRIBUTARIES	WARRICK CO	51402011002	INE01A2_T1004	OTTER CREEK - UNNAMED TRIBUTARY	3 3 3
OHIO TRIBUTARIES OHIO TRIBUTARIES	WARRICK CO WARRICK CO	51402011002 51402011002	INE01A2_T1005 INE01A2_T1006	OTTER CREEK - UNNAMED TRIBUTARY OTTER CREEK - UNNAMED TRIBUTARY	3 3 3 3 3 3 3 3 3 3 3 3 3 3 3 3 3 3 3 3
OHIO TRIBUTARIES	WARRICK CO	51402011002	INE01A2_T1006A	OTTER CREEK - UNNAMED TRIBUTARY	3 3 3 3
OHIO TRIBUTARIES	WARRICK CO	51402011002	INE01A2_T1007	OTTER CREEK - UNNAMED TRIBUTARY	3 3 3
OHIO TRIBUTARIES	WARRICK CO	51402011002	INE01A2_T1008	OTTER CREEK - UNNAMED TRIBUTARY	3 3 3
OHIO TRIBUTARIES	WARRICK CO	51402011002		OTTER CREEK - UNNAMED TRIBUTARY	3 3 3
OHIO TRIBUTARIES	WARRICK CO	51402011002		OTTER CREEK - UNNAMED TRIBUTARY	3 3 3
OHIO TRIBUTARIES OHIO TRIBUTARIES	WARRICK CO WARRICK CO	51402011002 51402011002		OTTER CREEK - UNNAMED TRIBUTARY OTTER CREEK - UNNAMED TRIBUTARY	3 3 3 3 3 3 3 3 3 3 3 3 3 3 3 3 3 3 3 3
OHIO TRIBUTARIES	WARRICK CO	51402011002		OTTER CREEK - UNNAMED TRIBUTARY	3 3 3 3
OHIO TRIBUTARIES	WARRICK CO	51402011003		LITTLE PIGEON CREEK	2 5A 3 5A

BASIN	COUNTY	HYDROLOGIC UNIT CODE	ASSESSMENT UNIT ID	ASSESSMENT UNIT NAME	/ N	duricité de la constitución de l	St S	Superior Superior	LE SE LENGT	S CHURICA	\$ 45 50 50 50 50 50 50 50			puti prof		ALIGHAN AND AND AND AND AND AND AND AND AND A				of State	AT STATE OF THE ST	SSOLIED
OHIO TRIBUTARIES	WARRICK CO	51402011003	INE01A3_02	LITTLE PIGEON CREEK	2	5A	3				+	5A										
OHIO TRIBUTARIES	WARRICK CO WARRICK CO	51402011003	INE01A3_03	LITTLE PIGEON CREEK LITTLE PIGEON CREEK	2	5A 5A	3				+	5A 5A	_	+++	+			+		_		
OHIO TRIBUTARIES OHIO TRIBUTARIES	WARRICK CO WARRICK CO	51402011003 51402011003	INE01A3_05 INE01A3_06	LITTLE PIGEON CREEK		5A	3				+ +	5A 5A			+		+ + -	+ +				_
OHIO TRIBUTARIES	WARRICK CO	51402011003	INE01A3_07	LITTLE PIGEON CREEK	2	5A	3					5A										_
OHIO TRIBUTARIES	WARRICK CO	51402011003	INE01A3_T1001	PIGEON CREEK - UNNAMED TRIBUTARY	3	3	3															
OHIO TRIBUTARIES	WARRICK CO	51402011003	INE01A3_T1002	LITTLE PIGEON CREEK - UNNAMED TRIBUTARY	3	3	3				\perp	\perp			\perp			\perp				
OHIO TRIBUTARIES	WARRICK CO	51402011003	INE01A3_T1003	PIGEON CREEK - UNNAMED TRIBUTARY	3	3	3			+	\perp	\rightarrow										
OHIO TRIBUTARIES OHIO TRIBUTARIES	WARRICK CO WARRICK CO	51402011003 51402011003	INE01A3_T1004 INE01A3_T1005	LITTLE PIGEON CREEK - UNNAMED TRIBUTARY LITTLE PIGEON CREEK - UNNAMED TRIBUTARY	3	3	3	\vdash		+	+	\rightarrow	-	+	+		+ + -	+ +				
OHIO TRIBUTARIES	SPENCER CO	51402011003	INE01A3_T1006	LITTLE PIGEON CREEK - UNNAMED TRIBUTARY	3	3	3				+ +	++			+		1 1	 				
OHIO TRIBUTARIES	SPENCER CO	51402011003	INE01A3_T1007	LAKE DRAIN	3	3	3															
OHIO TRIBUTARIES	SPENCER CO	51402011003	INE01A3_T1008	LAKE DRAIN	3	3	3															
OHIO TRIBUTARIES	SPENCER CO	51402011003	INE01A3_T1009	LAKE DRAIN	3	3	3			+	+	\dashv		++	+		+	+	+	_		
OHIO TRIBUTARIES OHIO TRIBUTARIES	SPENCER CO SPENCER CO	51402011003 51402011003	INE01A3_T1010 INE01A3_T1011	LAKE DRAIN - UNNAMED TRIBUTARY LAKE DRAIN - UNNAMED TRIBUTARY	3	3	3	-		+	++	\dashv	+	++	+		++-	+	+	-	 	
OHIO TRIBUTARIES	SPENCER CO	51402011003	INE01A3_T1011	LAKE DRAIN - UNNAMED TRIBUTARY	3		3			+ +	+ +	++		++	+ +				+ +			
OHIO TRIBUTARIES	WARRICK CO	51402011003	INE01A3_T1013	LAKE DRAIN - UNNAMED TRIBUTARY			3															
OHIO TRIBUTARIES	WARRICK CO	51402011003	INE01A3_T1014	SWEEZER DITCH	3	3	3															
OHIO TRIBUTARIES	WARRICK CO	51402011003	INE01A3_T1015	LAKE DRAIN - UNNAMED TRIBUTARY		3					\perp	\rightarrow			\rightarrow			 				
OHIO TRIBUTARIES OHIO TRIBUTARIES	WARRICK CO WARRICK CO	51402011003 51402011003	INE01A3_T1016 INE01A3_T1017	LAKE DRAIN - UNNAMED TRIBUTARY LAKE DRAIN - UNNAMED TRIBUTARY	3		3			+	+		_					-				
OHIO TRIBUTARIES	SPENCER CO	51402011003	INE01A3_11017	LITTLE PIGEON CREEK	3		2			+ +	+++	++	_		+++			+ +				
OHIO TRIBUTARIES	SPENCER CO	51402011004	INE01A4_02	LITTLE PIGEON CREEK	3		2															
OHIO TRIBUTARIES	SPENCER CO	51402011004	INE01A4_03	LITTLE PIGEON CREEK	3	3	2															
OHIO TRIBUTARIES	SPENCER CO	51402011004	INE01A4_T1001	LITTLE PIGEON CREEK - UNNAMED TRIBUTARY		3	3				+	\rightarrow										
OHIO TRIBUTARIES	SPENCER CO SPENCER CO	51402011004	INE01A4_T1002	MUDDY CREEK	2	3	3	\vdash		+	+	+			+		+	 				
OHIO TRIBUTARIES OHIO TRIBUTARIES	SPENCER CO	51402011004 51402011004	INE01A4_T1003 INE01A4_T1004	MUDDY CREEK - UNNAMED TRIBUTARY MUDDY CREEK - UNNAMED TRIBUTARY		3	3				++	++		+++	+++			+ +				-
OHIO TRIBUTARIES	WARRICK CO	51402011004	INE01A4_T1005	CRANEY CREEK	2	3	3				1 1											
OHIO TRIBUTARIES	SPENCER CO	51402011004	INE01A4_T1026	MUDDY CREEK - UNNAMED TRIBUTARY	_	3	3															
OHIO TRIBUTARIES			INE01A4_T1028		2	3	3				+	\rightarrow										
OHIO TRIBUTARIES OHIO TRIBUTARIES	SPENCER CO SPENCER CO	51402011004 51402011004	INE01A4_T1029 INE01A4_T1030	CRANEY CREEK - UNNAMED TRIBUTARY CRANEY CREEK - UNNAMED TRIBUTARY	3	3	3			+ +	+	++			+++							
OHIO TRIBUTARIES	SPENCER CO	51402011004	INE01A4_T1030	CRANEY CREEK - UNNAMED TRIBUTARY	3	3	3				+ +	++						+ +				
OHIO TRIBUTARIES	SPENCER CO	51402011004	INE01A4_T1032	CRANEY CREEK - UNNAMED TRIBUTARY	3	3	3											1 1				
OHIO TRIBUTARIES	SPENCER CO	51402011004	INE01A4_T1033	CRANEY CREEK - UNNAMED TRIBUTARY	3	3	3															
OHIO TRIBUTARIES	SPENCER CO	51402011004	INE01A4_T1034	LITTLE PIGEON CREEK - UNNAMED TRIBUTARY	3	3	3				\perp	\rightarrow			\rightarrow			 				
OHIO TRIBUTARIES OHIO TRIBUTARIES	SPENCER CO SPENCER CO	51402011004 51402011004	INE01A4_T1035 INE01A4_T1036	LITTLE PIGEON CREEK - UNNAMED TRIBUTARY HOOPPOLE DITCH	3	3	3	\vdash		+ +	+ +	+		_	+		+ + -	+ +				
OHIO TRIBUTARIES	SPENCER CO	51402011004	INE01A4_T1037	HOOPPOLE DITCH		3	-				+ +	++						+ +				
OHIO TRIBUTARIES	SPENCER CO	51402011004	INE01A4_T1038	HOOPPOLE DITCH	_	3																
OHIO TRIBUTARIES	SPENCER CO	51402011004	INE01A4_T1039	HOOPPOLE DITCH - UNNAMED TRIBUTARY		3																
OHIO TRIBUTARIES	SPENCER CO	51402011004		HOOPPOLE DITCH - UNNAMED TRIBUTARY	_	2		1		+	+	\rightarrow		5A	+		+	+	+			
OHIO TRIBUTARIES OHIO TRIBUTARIES	SPENCER CO SPENCER CO	51402011005 51402011005	INE01A5_01 INE01A5_02	WILLOW POND DITCH WILLOW POND DITCH		3		1	-	+ +	+	++		+	++	-	+ + -	+ +	++-		 	+
OHIO TRIBUTARIES	SPENCER CO	51402011005	INE01A5_03	WILLOW POND DITCH	_	3				+ +	+	++		++					+			+
OHIO TRIBUTARIES	SPENCER CO	51402011005	INE01A5_04	BAKER CREEK	_	3																
OHIO TRIBUTARIES	SPENCER CO	51402011005	INE01A5_05	BAKER CREEK	_	3		\Box			\perp	$-\downarrow$		\perp	\perp							
OHIO TRIBUTARIES OHIO TRIBUTARIES	SPENCER CO SPENCER CO	51402011005 51402011005	INE01A5_T1001 INE01A5_T1002	MYLAR DITCH BAKER DITCH - UNNAMED TRIBUTARY	_	3		\vdash		+	++	+		++	+		+	\vdash	+	_		
OHIO TRIBUTARIES	SPENCER CO	51402011005	INE01A5_11002 INE01A5_T1003	RICHARD DRAIN		3			_	+ +	+	++	+	++	+				++			
OHIO TRIBUTARIES	SPENCER CO	51402011005	INE01A5_T1004	RICHARD DRAIN	_	3				1	+ +			+								+
OHIO TRIBUTARIES	SPENCER CO	51402011005	INE01A5_T1005	RICHARD DRAIN		3	_															
OHIO TRIBUTARIES	SPENCER CO	51402011005		RICHARD DRAIN		3		\vdash		+	+	\rightarrow		++	\perp			\vdash	+			
OHIO TRIBUTARIES OHIO TRIBUTARIES	SPENCER CO SPENCER CO	51402011005 51402011005	INE01A5_T1007 INE01A5_T1008	TOWER DITCH TOWER DITCH	_	3		+ +	-+	+	+	+	+	++	+	-+	+	+ +	+	+		+
OHIO TRIBUTARIES	SPENCER CO	51402011005	INE01A5_T1008	TOWER DITCH	_	3				+ +	+ +	++		++	+ +				+ +			+
OHIO TRIBUTARIES	SPENCER CO	51402011005	INE01A5_T1010	HATFIELD DRAIN	_	3																
OHIO TRIBUTARIES	SPENCER CO	51402011005	INE01A5_T1011	TOWER DITCH	_	3					$\perp \top$			\bot \top								
OHIO TRIBUTARIES	SPENCER CO	51402011005	INE01A5_T1012	RICHARD DRAIN - UNNAMED TRIBUTARY		3		\vdash		+	+	\rightarrow		++	\perp		\vdash	\vdash	+			
OHIO TRIBUTARIES OHIO TRIBUTARIES	SPENCER CO SPENCER CO	51402011005 51402011005	INE01A5_T1013 INE01A5_T1014	MCCOY DRAIN MCCOY DRAIN	_	3		1		+	++	+		++	+			\vdash	+	-		
OHIO TRIBUTARIES	SPENCER CO	51402011005	INE01A5_11014 INE01A5_T1015	MCCOY DRAIN	_	3			_	+ +	+	++	+	++	+				++			+
OHIO TRIBUTARIES	SPENCER CO	51402011005		MCCOY DRAIN	_	3																
OHIO TRIBUTARIES	SPENCER CO	51402011005	INE01A5_T1017	MCCOY DRAIN	3	3	3															

BASIN	COUNTY	HYDROLOGIC UNIT CODE	ASSESSMENT UNIT ID	ASSESSMENT UNIT NAME		/ 1	\$ 8 8	and to the	Sugar		jul S		, seit /		oric direct		dudited (sti surfet		*	
					/	Chill Step	STION ONS	SHE WATER	EMMONIA CA	SHILIPALY C	ORPERIORS		ikit dan	SITAT MARKED	COS NE	Strict of Strict of			//		
OHIO TRIBUTARIES	SPENCER CO	51402011005	INE01A5_T1018	MCCOY DRAIN - UNNAMED TRIBUTARY		3	3														
OHIO TRIBUTARIES	SPENCER CO	51402011005	INE01A5_T1019	MCCOY DRAIN - UNNAMED TRIBUTARY			3			_	\vdash	+	_		_		+ +		-		
OHIO TRIBUTARIES OHIO TRIBUTARIES	SPENCER CO SPENCER CO	51402011005 51402011005	INE01A5_T1020 INE01A5_T1021	MCCOY DRAIN - UNNAMED TRIBUTARY MCCOY DRAIN - UNNAMED TRIBUTARY		3	3	-		_			+		-		+ +				
OHIO TRIBUTARIES	SPENCER CO	51402011005	INE01A5_T1022	MCCOY DRAIN - UNNAMED TRIBUTARY		3															
OHIO TRIBUTARIES	SPENCER CO	51402011005	INE01A5_T1023	MCCOY DRAIN - UNNAMED TRIBUTARY	3	3	3														
OHIO TRIBUTARIES	SPENCER CO	51402011005	INE01A5_T1024	BAKER CREEK - UNNAMED TRIBUTARY		3															
OHIO TRIBUTARIES	WARRICK CO	51402011006	INE01A6_01	LITTLE PIGEON CREEK	_	3				_	5	A	_	F.A.			+ +		-		
OHIO TRIBUTARIES OHIO TRIBUTARIES	WARRICK CO WARRICK CO	51402011006 51402011006	INE01A6_02 INE01A6_03	LITTLE PIGEON CREEK LITTLE PIGEON CREEK	_	3 !		-		_			+	5A 5A	5A 5A						
OHIO TRIBUTARIES	WARRICK CO	51402011006	INE01A6_03	LITTLE PIGEON CREEK		3 :								5A	3/4	5B					
OHIO TRIBUTARIES	WARRICK CO	51402011006	INE01A6_T1001	LITTLE PIGEON CREEK - UNNAMED TRIBUTARY	3	3	3														
OHIO TRIBUTARIES	WARRICK CO	51402011006	INE01A6_T1002	LITTLE PIGEON CREEK - UNNAMED TRIBUTARY		3															
OHIO TRIBUTARIES	WARRICK CO	51402011006	INE01A6_T1002A	LITTLE PIGEON CREEK - UNNAMED TRIBUTARY			3			_			_								
OHIO TRIBUTARIES OHIO TRIBUTARIES	WARRICK CO WARRICK CO	51402011006 51402011006	INE01A6_T1002B INE01A6_T1002C	LITTLE PIGEON CREEK - UNNAMED TRIBUTARY LITTLE PIGEON CREEK - UNNAMED TRIBUTARY		-	3		-		\vdash	+	_				++	++			
OHIO TRIBUTARIES	WARRICK CO	51402011006	INE01A6_T1002C	LITTLE PIGEON CREEK - UNNAMED TRIBUTARY			3	\dashv	\dashv	-	+ +	++	+				+ +	++		 	
OHIO TRIBUTARIES	WARRICK CO	51402011006	INE01A6_T1003	CLEAR CREEK			3												1	<u> </u>	
OHIO TRIBUTARIES	WARRICK CO	51402011006	INE01A6_T1004	CLEAR CREEK		3	3														
OHIO TRIBUTARIES	SPENCER CO	51402011006	INE01A6_T1005	CLEAR CREEK - UNNAMED TRIBUTARY			3		\dashv		\vdash	+	+				+	+		+	
OHIO TRIBUTARIES OHIO TRIBUTARIES	SPENCER CO	51402011006	INE01A6_T1006 INE01A6_T1007	CLEAR CREEK - UNNAMED TRIBUTARY LITTLE PIGEON CREEK - UNNAMED TRIBUTARY		3	3			_		+	_		-		+ +		-		
OHIO TRIBUTARIES	WARRICK CO WARRICK CO	51402011006 51402011006	INE01A6_T1007	LITTLE PIGEON CREEK - UNNAMED TRIBUTARY			3	-					+						+		
OHIO TRIBUTARIES	WARRICK CO	51402011006	INE01A6 T1009	LITTLE PIGEON CREEK - UNNAMED TRIBUTARY		3															
OHIO TRIBUTARIES	WARRICK CO	51402011006	INE01A6_T1010	LITTLE PIGEON CREEK - UNNAMED TRIBUTARY	_		3														
OHIO TRIBUTARIES	WARRICK CO	51402011006	INE01A6_T1011	LITTLE PIGEON CREEK - UNNAMED TRIBUTARY		3					\perp	\perp									
OHIO TRIBUTARIES	WARRICK CO	51402011101	INE01B1_01	CYPRESS CREEK	_	3				_		\perp	_				+		_		
OHIO TRIBUTARIES OHIO TRIBUTARIES	WARRICK CO WARRICK CO	51402011101 51402011101	INE01B1_01B INE01B1 02	CYPRESS CREEK CYPRESS CREEK		3							+								
OHIO TRIBUTARIES	WARRICK CO	51402011101	INE01B1_03	CYPRESS CREEK		5A						5A									
OHIO TRIBUTARIES	WARRICK CO	51402011101	INE01B1_04	CYPRESS CREEK	3	5A	3					5A									
OHIO TRIBUTARIES	WARRICK CO	51402011101	INE01B1_05	CYPRESS CREEK	_	5A						5A									
OHIO TRIBUTARIES	WARRICK CO	51402011101	INE01B1_06	CYPRESS CREEK	3	5A				_		5A	_								
OHIO TRIBUTARIES OHIO TRIBUTARIES	WARRICK CO WARRICK CO	51402011101 51402011101	INE01B1_07 INE01B1_08	CYPRESS CREEK CYPRESS CREEK		5A 5A			-	-	 	5A 5A	+		-		+ +		+		
OHIO TRIBUTARIES	WARRICK CO	51402011006	INE01B1_00	CYPRESS CREEK - UNNAMED TRIBUTARY			3					- JA									
OHIO TRIBUTARIES	WARRICK CO	51402011006	INE01B1_T1002	CYPRESS CREEK - UNNAMED TRIBUTARY	3	3	3														
OHIO TRIBUTARIES	WARRICK CO	51402011006	INE01B1_T1003	CYPRESS CREEK - UNNAMED TRIBUTARY	3	3	3														
OHIO TRIBUTARIES	WARRICK CO	51402011006	INE01B1_T1004	CYPRESS CREEK - UNNAMED TRIBUTARY		3	3						_								
OHIO TRIBUTARIES OHIO TRIBUTARIES	WARRICK CO WARRICK CO	51402011101 51402011006	INE01B1_T1005 INE01B1_T1005A	CARTER TRAYLOR DITCH CARTER TRAYLOR DITCH		3	3			_			-		-		+		+		
OHIO TRIBUTARIES	WARRICK CO	51402011000	INE01B1_T1005A	CARTER TRAYLOR DITCH		3															
OHIO TRIBUTARIES	WARRICK CO	51402011101	INE01B1_T1007	KELLY DITCH		3	-														
OHIO TRIBUTARIES	WARRICK CO	51402011101	INE01B1_T1008	KELLY DITCH		3															
OHIO TRIBUTARIES	WARRICK CO	51402011006	INE01B1_T1009	CYPRESS CREEK - UNNAMED TRIBUTARY		3				-	\perp	\perp	_				+				
OHIO TRIBUTARIES OHIO TRIBUTARIES	WARRICK CO WARRICK CO	51402011006 51402011006	INE01B1_T1009A INE01B1_T1010	CYPRESS CREEK - UNNAMED TRIBUTARY CYPRESS CREEK		3			-		\vdash	+	_			\vdash	++	++			
OHIO TRIBUTARIES	WARRICK CO	51402011006	INE01B1_T1010	CYPRESS CREEK - UNNAMED TRIBUTARY		3		-+	\dashv	\dashv	 	+	\dashv				+ +	++			
OHIO TRIBUTARIES	WARRICK CO	51402011006	INE01B1_T1011	CYPRESS CREEK - UNNAMED TRIBUTARY		3															
OHIO TRIBUTARIES	WARRICK CO	51402011102	INE01B2_01	CYPRESS CREEK		5A						5A						5A			
OHIO TRIBUTARIES	WARRICK CO	51402011102	INE01B2_02	CYPRESS CREEK	_	5A			\dashv		\vdash	5A						5A	_		
OHIO TRIBUTARIES OHIO TRIBUTARIES	WARRICK CO WARRICK CO	51402011102 51402011102	INE01B2_03 INE01B2 T1001	CYPRESS CREEK CYPRESS CREEK - UNNAMED TRIBUTARY	_	5A 3			\dashv	+	+	5A	+		_		+ + !	5A		+ + + + + +	
OHIO TRIBUTARIES OHIO TRIBUTARIES	WARRICK CO WARRICK CO	51402011102	INE01B2_11001 INE01B2_T1002	CYPRESS CREEK - UNNAMED TRIBUTARY CYPRESS CREEK - UNNAMED TRIBUTARY		3			+	+	+ +	++	+		_		+ +	++	+	 	
OHIO TRIBUTARIES	WARRICK CO	51402011102	INE01B2_T1002A	CYPRESS CREEK - UNNAMED TRIBUTARY		3			+ +	+	 	+	+				+ +	+ +	+	 	
OHIO TRIBUTARIES	WARRICK CO	51402011102	INE01B2_T1002B	CYPRESS CREEK - UNNAMED TRIBUTARY		3															
OHIO TRIBUTARIES	WARRICK CO	51402011102	INE01B2_T1002C	CYPRESS CREEK - UNNAMED TRIBUTARY		3		\bot	\Box		$\perp \perp \Gamma$						$\perp \perp$	$\perp \perp \perp$			
OHIO TRIBUTARIES	WARRICK CO	51402011102	INE01B2_T1003	PURSLEY DITCH		3			\dashv	-	+	++	+			\vdash	+	++	_	 	
OHIO TRIBUTARIES OHIO TRIBUTARIES	WARRICK CO WARRICK CO	51402011102 51402011102	INE01B2_T1004 INE01B2_T1005	CYPRESS CREEK - UNNAMED TRIBUTARY MITCHEM DITCH		3		-+	+		+ +	+	+			 	+ +	++	+	 	
OHIO TRIBUTARIES	WARRICK CO	51402011102	INE01B2_T1005	CYPRESS CREEK - UNNAMED TRIBUTARY	_	3		_	\dashv		 	++	+				+ +	++		 	
OHIO TRIBUTARIES	WARRICK CO	51402011102	INE01B2_T1006A	CYPRESS CREEK - UNNAMED TRIBUTARY		3															
OHIO TRIBUTARIES	WARRICK CO	51402011102	INE01B2_T1007	CYPRESS CREEK - UNNAMED TRIBUTARY		3					$oxedsymbol{oxedsymbol{oxed}}$										
OHIO TRIBUTARIES	WARRICK CO	51402011102	INE01B2_T1008	TAYLOR DITCH		3			\dashv	$-\!\!\!\!\!+\!\!\!\!\!\!-$	++	+	+		_		+	+			
OHIO TRIBUTARIES OHIO TRIBUTARIES	WARRICK CO WARRICK CO	51402011102 51402011102	INE01B2_T1009 INE01B2_T1010	KAISER DITCH KOEHLER DITCH		3			\dashv	+	+	+	+		_	 	+	++	+	+ + + + + + + + + + + + + + + + + + + +	
ONIO INIBUTARIES	WANNICK CO	31402011102	LINCOTDS 1 TOTO	NOLIILLN DITCH	3	3	3				\perp										

BASIN	COUNTY	HYDROLOGIC UNIT CODE	ASSESSMENT UNIT ID		\$00	stil see	ATIONAL CO	PUBLICAN PORTO	on site si	A STATE OF S	CHICAGO CHICAGO	Septe 10		Soli se	CARMON	i de de	di disdi	ALTHER TO	A ST	NE SE	 	A PER LEGIS	2016/	it sitility sitility	od suggest	SP CONTO
OHIO TRIBUTARIES	WARRICK CO	51402011103	INE01B3_01	CYPRESS CREEK		3	3		-	+	_	\perp		+	_	+		-		-	_		_			
OHIO TRIBUTARIES OHIO TRIBUTARIES	WARRICK CO WARRICK CO	51402011103 51402011103	INE01B3_02 INE01B3_03	CYPRESS CREEK CYPRESS CREEK	3	3	2		+	+ +	-	+ +		+ +	-	+ +	_	+ -		+ +						
OHIO TRIBUTARIES	WARRICK CO	51402011103	INE01B3_T1001	CYPRESS CREEK - UNNAMED TRIBUTARY	3		3		1			1 1		1 1		+ +										
OHIO TRIBUTARIES	WARRICK CO	51402011103	INE01B3_T1002	CYPRESS CREEK - UNNAMED TRIBUTARY		3	3																			
OHIO TRIBUTARIES	WARRICK CO	51402011103	INE01B3_T1003	CYPRESS CREEK - UNNAMED TRIBUTARY	3	3	3																			
OHIO TRIBUTARIES	WARRICK CO	51402011103	INE01B3_T1004	CYPRESS CREEK - UNNAMED TRIBUTARY		3	3		_																	
OHIO TRIBUTARIES	WARRICK CO	51402011103	INE01B3_T1005	SUMMER PECKA DITCH		3	3		-	+	_	+	_	+	_	+	_	+		+	_		_			
OHIO TRIBUTARIES OHIO TRIBUTARIES	WARRICK CO WARRICK CO	51402011103 51402011103	INE01B3_T1006 INE01B3_T1007	SUMMER PECKA DITCH CYPRESS CREEK	3	3	2		+-	+	-	+		+	_	+++	_	+		+		+ +	-			
OHIO TRIBUTARIES	WARRICK CO	51402011103	INE01B3_T1007	CYPRESS CREEK - UNNAMED TRIBUTARY	3	3	3		+	+	-	+		+	+	+++		+			-	+ +	-	+++		
OHIO TRIBUTARIES	WARRICK CO	51402011103	INE01B3 T1009	CYPRESS CREEK - UNNAMED TRIBUTARY	3	3	3					1 1														
OHIO TRIBUTARIES	WARRICK CO	51402011103	INE01B3_T1010	CYPRESS CREEK - UNNAMED TRIBUTARY	3	3	3																			
OHIO TRIBUTARIES	WARRICK CO	51402011103	INE01B3_T1011	CYPRESS CREEK - UNNAMED TRIBUTARY		3	3			$\perp \top$		$\perp \Box$		$oxed{\Box}$	$\Box \Box$	\Box				$oxed{\Box}$		\bot				
OHIO TRIBUTARIES	WARRICK CO	51402011103	INE01B3_T1012	CYPRESS CREEK - UNNAMED TRIBUTARY		-	3		1	+		+		\vdash	$-\!\!\!\!+$	+		\perp		\vdash		+		\bot		
OHIO TRIBUTARIES OHIO TRIBUTARIES	WARRICK CO WARRICK CO	51402011103 51402011103	INE01B3_T1013 INE01B3_T1014	CYPRESS CREEK - UNNAMED TRIBUTARY CYPRESS CREEK - UNNAMED TRIBUTARY		3	3		+	+ +		+	_	+	_	+		+		+ +	_	+	-	- - - 		
OHIO TRIBUTARIES	WARRICK CO	51402011103	INE01B3_T1014 INE01B3_T1015	CYPRESS CREEK - UNNAMED TRIBUTARY CYPRESS CREEK - UNNAMED TRIBUTARY		3	_		+	+ +	+	+ +	_	+	+	+	_	+	_	++	+	+	-	+++		
OHIO TRIBUTARIES	WARRICK CO	51402011103	INE01B3_T1015A	CYPRESS CREEK - UNNAMED TRIBUTARY		3	-		1	+ +	_		-	+		+ +		+		+	\dashv	+ +		 		
OHIO TRIBUTARIES	SPENCER CO	51402011202	INE01C2_01	CANEY CREEK	_	3			L																	
OHIO TRIBUTARIES	SPENCER CO	51402011202	INE01C2_T1001A	OHIO RIVER - UNNAMED TRIBUTARY	3	3	3																			
OHIO TRIBUTARIES	SPENCER CO	51402011202	INE01C2_T1002A	GARRETT CREEK	2		3		_																	
OHIO TRIBUTARIES	SPENCER CO	51402011202	INE01C2_T1003	GARRETT CREEK			3		-	+	_	+	_	+	_	+	_	+		+	_		_			
OHIO TRIBUTARIES OHIO TRIBUTARIES	SPENCER CO SPENCER CO	51402011202 51402011202	INE01C2_T1004 INE01C2_T1005A	GARRETT CREEK - UNNAMED TRIBUTARY FORKED POND DITCH	3		3		+-	+	-	+		+	_	+++	_	+		+ +		+ +	-			
OHIO TRIBUTARIES	SPENCER CO	51402011202	INE01C2_T1005A	OHIO RIVER - UNNAMED TRIBUTARY	2		3		+	+ +	-	+ +	-	+ +	+	+ +	_	+ +		+ +	-					
OHIO TRIBUTARIES	SPENCER CO	51402011202	INE01C2_T1007A	OHIO RIVER - UNNAMED TRIBUTARY		3	3							1 1												
OHIO TRIBUTARIES	SPENCER CO	51402011202	INE01C2_T1008	WRIGHT DRAIN	3		3																			
OHIO TRIBUTARIES	SPENCER CO	51402011202	INE01C2_T1009A	WRIGHT DRAIN	3		3																			
OHIO TRIBUTARIES	SPENCER CO	51402011202	INE01C2_T1010	HURRICANE CREEK		3	3		_	\perp	_	+		\perp		\perp		\perp								
OHIO TRIBUTARIES	SPENCER CO SPENCER CO	51402011202 51402011202	INE01C2_T1011A INE01C2_T1012A	JACKSON CREEK	3	3	3		+	+ +	-	+ +		+ +	+	+	_	-		+ +			-			
OHIO TRIBUTARIES OHIO TRIBUTARIES	WARRICK CO	51402011202	INE01C2_11012A	OHIO RIVER - UNNAMED TRIBUTARY SOUTH WILLOW POND DITCH	3	3	3		+			+ +		+	+							+ +	-			
OHIO TRIBUTARIES	WARRICK CO	51402011204	INE01C3_02	SOUTH WILLOW POND DITCH	-	3	3		1			1 1												+ + + + + + + + + + + + + + + + + + + +		
OHIO TRIBUTARIES	WARRICK CO	51402011204	INE01C3_03	SOUTH WILLOW POND DITCH	3	3	3																			
OHIO TRIBUTARIES	WARRICK CO	51402011203	INE01C3_04	SOUTH WILLOW POND DITCH	3	3	3																			
OHIO TRIBUTARIES	SPENCER CO	51402011203	INE01C3_T1001A	OHIO RIVER - UNNAMED TRIBUTARY	3		3		1			+ +			_			_								
OHIO TRIBUTARIES OHIO TRIBUTARIES	SPENCER CO WARRICK CO	51402011203 51402011203	INE01C3_T1002A INE01C3_T1003A	OHIO RIVER - UNNAMED TRIBUTARY OHIO RIVER - UNNAMED TRIBUTARY		3	3		1	+ +		+ +		+		++	_	+			_	+ +		+++		
OHIO TRIBUTARIES	WARRICK CO	51402011203	INE01C3_T1003A	OHIO RIVER - UNNAMED TRIBUTARY			3		+			+ +		+	+							+	-			
OHIO TRIBUTARIES	WARRICK CO	51402011204	_	OHIO RIVER - UNNAMED TRIBUTARY		3	3					1 1														
OHIO TRIBUTARIES	WARRICK CO	51402011204	INE01C3_T1006A	OHIO RIVER - UNNAMED TRIBUTARY	3	3	3																			
OHIO TRIBUTARIES	WARRICK CO	51402011204	_	OHIO RIVER - UNNAMED TRIBUTARY		3																				
OHIO TRIBUTARIES	WARRICK CO	51402011204		OHIO RIVER - UNNAMED TRIBUTARY	_	3			1	+	_	1		\vdash		+		+	-	++	_	+		+	\vdash	
OHIO TRIBUTARIES OHIO TRIBUTARIES	WARRICK CO WARRICK CO	51402011204 51402011204	INE01C3_T1009A INE01C3_T1010A	OHIO RIVER - UNNAMED TRIBUTARY OHIO RIVER - UNNAMED TRIBUTARY		3			+	+	_	+	-	++	_	+		+		++		+		- - - 	\vdash	
OHIO TRIBUTARIES	VANDERBURGH CO	51402011204	INE01C3_T1010A	KOLB DITCH		3	_		+	+ +		+ +	_	+		+ +		+	_	+		+ +	-	 		
OHIO TRIBUTARIES	VANDERBURGH CO	51402011204	INE01C3_T1012A	KOLB DITCH		3	_		1			1 1						1 1	†							
OHIO TRIBUTARIES	VANDERBURGH CO	51402011204	INE01C3_T1013A	OHIO RIVER - UNNAMED TRIBUTARY		3																				
OHIO TRIBUTARIES	WARRICK CO	5140201140110	INE01EB_T1051	UNNAMED TRIB BARREN FORK	_	3			5A	+		\perp		\sqcup		+		\perp		+		5A				
OHIO TRIBUTARIES	WARRICK CO	5140201150060	INE01F6_T1052	UNNAMED TRIB LITTLE PIGEON CR	_	3	_		+	+	_	+	-	\vdash	_	+		+		++	_	+		 		
OHIO TRIBUTARIES OHIO TRIBUTARIES	VANDERBURGH CO WARRICK CO	5140201160040 5140201160030	INE01G4_00 INE01P1011 00	KOLB DITCH CHASE LAKE		3	_		+	+ +	+	+ +	-	+ +	+	+		+	-	+	-	+ +	-	 	\vdash	
OHIO TRIBUTARIES	SPENCER CO	5140201140090	INE01P1011_00	CHRISNEY LAKE		3	_		1	+ +	_		-	+		+ +		+		+	\dashv	+ +		 		
OHIO TRIBUTARIES	WARRICK CO	5140201160010	INE01P1013_00	CITY LAKE NUMBER TWO	_	3	_		1	1 +																
OHIO TRIBUTARIES	WARRICK CO	5140201160030	INE01P1014_00	COLLINS LAKE		3	_					Ш														
OHIO TRIBUTARIES	SPENCER CO	5140201140010	INE01P1015_00	DALE RESERVOIR		3	_		_	+		\bot		$\perp \perp$		\bot		\perp		$\bot\bot$		\bot		\bot		
OHIO TRIBUTARIES	PERRY CO	5140201040070	INE01P1016_00	ECHO VALLEY LAKE		3			+-	+	_	+	-	\vdash	+	+	$-\!\!+\!\!\!-$	+	$-\!\!\!+\!\!\!\!-$	+		+			\vdash	
OHIO TRIBUTARIES OHIO TRIBUTARIES	DUBOIS CO DUBOIS CO	5140201070050 5140201070060	INE01P1017_00 INE01P1018 00	FERDINAND STATE FOREST LAKE FERDINAND WATER SUPPLY LAKE		3			+	+ +		+	-	+	_	+	-	+	-	+ +		+ +	-	+ + -		
OHIO TRIBUTARIES	DUBOIS CO	5140201070060	INE01P1019 00	FELMONT OIL COMPANY RESERVOIR		3	_		+	1 +		+ +	-	+		+ +	-	+		1 1	+	+ +				
OHIO TRIBUTARIES	WARRICK CO	5140201140080	INE01P1020_00	HENDRICKSON LAKE		3	_																			
OHIO TRIBUTARIES	DUBOIS CO	5140201140040	INE01P1021_00	HOLLAND LAKE 1		3	_	A 5A		$\perp \perp$				\Box		$\perp \Box$						\bot		5A		
OHIO TRIBUTARIES	PERRY CO	5140201060040	INE01P1022_00	CELINA LAKE		3	_		+	+		+		+		+		+		+		+		+		
OHIO TRIBUTARIES	DUBOIS CO PERRY CO	5140201140040 5140201060080	_	MC MURTRIE LAKE MILL LAKE		3	_		+-	+	_	+		+	_	+		+		+ +		+	_	- - - 	\vdash	

OHIO TRIBUTARIES SPENCER CO 51402011300 OHIO TRIBUTARIES WARRICK CO 51402011600 OHIO TRIBUTARIES PERRY CO 51402010601	0040 INE01P1025_00		ROUP	REGISTAL S	ONE SEE	AND THE PARTY OF T	Stark Order	CHICAGO,	ROLE SIGNA	850 EU (RELECTION TO SERVICE STATES	to are the field	CO LIED LOSS LIED LOSS LIED		Leigh Ties M.		2 P.F.		A CONTRACTOR OF THE PROPERTY O
OHIO TRIBUTARIES PERRY CO 51402010601	0020 INF04D402C 00	MILLER LAKE	3	3 3						+			_						
		PFAFFLIN LAKE SADDLE LAKE	3	3 3		+	++	_			+ +		-				-	 	
OHIO TRIBUTARIES PERRY CO 51402010600		TIPSAW LAKE	3			_	++	+ +		+ +	+ +		+			+ + +			
OHIO TRIBUTARIES PERRY CO 51402010600		INDIAN LAKE	-	3 3															
OHIO TRIBUTARIES SPENCER CO 51402010800	0010 INE01P1030_00	NOEL LAKE	3	3 3															
OHIO TRIBUTARIES SPENCER CO 51402010800		HOLLY, LAKE		3 3															
OHIO TRIBUTARIES SPENCER CO 51402010800		CHRISTMAS LAKE		3 3		_				+	+		_						
OHIO TRIBUTARIES WARRICK CO 51402011400 OHIO TRIBUTARIES SPENCER CO 51402011400		YELLOW BANK LAKE LINCOLN, LAKE	-	3 3		+	++	+ +		+	+		-			+ + +			
OHIO TRIBUTARIES PERRY CO 51402010600		MIDDLE FORK LAKE NO. 7	-	3 3						1 1	1 1								
OHIO TRIBUTARIES PERRY CO 51402010700		ST. MEINRAD LAKE (NORTH)	3	3 3	3						1 1								
OHIO TRIBUTARIES PERRY CO 51402010700	0080 INE01P1037_00	ST. MEINRAD LAKE (SOUTH)	3	3 3	3														
OHIO TRIBUTARIES SPENCER CO 51402010800		RUDOLF LAKE		3 3			$\perp \perp \perp$	\dashv		\perp	\perp	\perp	_			+		\bot	
OHIO TRIBUTARIES SPENCER CO 51402011400 OHIO TRIBUTARIES WARRICK CO 51402011500		PIGEON CREEK LAKE	3	3 3		+	+	\dashv		+ +	+	+	+		_	+			
OHIO TRIBUTARIES WARRICK CO 51402011500 OHIO TRIBUTARIES WARRICK CO 51402011500		SCALES LAKE BOONVILLE COUNTRY CLUB LAKE	-	3 3		+	++	+ +		+ +	+ +	++	+	 	_	+ + +			
OHIO TRIBUTARIES PIKE CO 51402011400		ABBOTT COAL COMPANY LAKE NO. 3	3			\dashv	+			+ +	+ +		\top		+	+ + +			
OHIO TRIBUTARIES SPENCER CO 51402010800	0050 INE01P1043_00	CEDAR CREST LAKE	3	3 3															
OHIO TRIBUTARIES DUBOIS CO 51402011400	_	HOLLAND LAKE 2	-		5A !	5A	\bot				\bot \top							5A	
OHIO TRIBUTARIES PERRY CO 51402010400		DEER CREEK LAKE	3			_													
OHIO TRIBUTARIES GIBSON CO 51402020200 OHIO TRIBUTARIES GIBSON CO 51402020101		HURRICANE CREEK HURRICANE CREEK	3 4A 4	3 3 4A 3		-				4A	+		4A				-		
OHIO TRIBUTARIES GIBSON CO 51402020101		HURRICANE CREEK - UNNAMED TRIBUTARY	-	4A 3		+				4A	+ +		4A 4A				-	- 	
OHIO TRIBUTARIES GIBSON CO 51402020101		HURRICANE CREEK - UNNAMED TRIBUTARY	-	3 3		_				1771	1 1		-7/						
OHIO TRIBUTARIES GIBSON CO 51402020101	01 INE0211_T1003	HURRICAN CREEK - UNNAMED TRIBUTARY	4A 4	4A 3						4A			4A						
OHIO TRIBUTARIES GIBSON CO 51402020102		SAND CREEK		4A 3						4A									
OHIO TRIBUTARIES GIBSON CO 51402020102		SAND CREEK - UNNAMED TRIBUTARY	-	4A 3		_				4A	+		_						
OHIO TRIBUTARIES GIBSON CO 51402020102 OHIO TRIBUTARIES GIBSON CO 51402020102		WABASH AND ERIE CANAL WBASH AND ERIE CANAL - UNNAMED TRIBUTARY	-	4A 3		+	++	+ +		4A 4A	+		-			+ + +			
OHIO TRIBUTARIES GIBSON CO 51402020102		MUDDY FORK DITCH		4A 3		_		+ +		4A	1 1								
OHIO TRIBUTARIES GIBSON CO 51402020102		SAND CREEK- UNNAMED TRIBUTARY	2 4	4A 3						4A									
OHIO TRIBUTARIES GIBSON CO 51402020102		SAND CREEK - UNNAMED TRIBUTARY	-	4A 3						4A									
OHIO TRIBUTARIES GIBSON CO 51402020103 OHIO TRIBUTARIES GIBSON CO 51402020103		PIGEON CREEK, WEST FORK PIGEON CREEK, WEST FORK	-	4A 3 4A 3		_	+	+		4A 4A	+ +								
OHIO TRIBUTARIES GIBSON CO 51402020103 OHIO TRIBUTARIES GIBSON CO 51402020103		PIGEON CREEK, WEST FORK - UNNAMED TRIBUTARY		4A 3		+				4A	+ +		+				-	- 	
OHIO TRIBUTARIES GIBSON CO 51402020103		MCGARY DITCH		4A 3						4A	1 1								
OHIO TRIBUTARIES GIBSON CO 51402020103	03 INE0213_T1003	PIGEON CREEK, WEST FORK - UNNAMED TRIBUTARY	3 4	4A 3						4A									
OHIO TRIBUTARIES GIBSON CO 51402020103	_	SANDY CREEK		4A 3						4A									
OHIO TRIBUTARIES GIBSON CO 51402020103 OHIO TRIBUTARIES GIBSON CO 51402020103	_	PIGEON CREEK - UNNAMED TRIBUTARY		4A 3		_	+	+		4A	+ +								
OHIO TRIBUTARIES GIBSON CO 51402020103 OHIO TRIBUTARIES GIBSON CO 51402020104		PIGEON CREEK, WEST FORK - UNNAMED TRIBUTARY PIGEON CREEK		3 3		-	++	+ +		+ +	+ +					+ + +			
OHIO TRIBUTARIES GIBSON CO 51402020104		PIGEON CREEK		4A 3		_				4A	1 1		+						
OHIO TRIBUTARIES GIBSON CO 51402020104	04 INE0214_T1001	PIGEON CREEK - UNNAMED TRIBUTARY	2 !	5A 3						5A									
OHIO TRIBUTARIES GIBSON CO 51402020104		PIGEON CREEK - UNNAMED TRIBUTARY	-	5A 3			\bot	$\perp \perp \Box$		5A	\bot \bot	5A	5A			\bot \bot \bot			
OHIO TRIBUTARIES GIBSON CO 51402020105		SMITH FORK	-	2 3		_	++	\dashv	\vdash	+	++	+	+			+			
OHIO TRIBUTARIES GIBSON CO 51402020105 OHIO TRIBUTARIES GIBSON CO 51402020105		SMITH FORK SMITH FORK - UNNAMED TRIBUTARY		2 3		+	++	++	 	+ +	+ +	++	+	 	_	+ + +	-	 	
OHIO TRIBUTARIES GIBSON CO 51402020105		SMITH FORK - UNNAMED TRIBUTARY	-	2 3		\dashv	++	+++		+ +	+ +	++	+	 	\dashv	+ + +	-+	 	
OHIO TRIBUTARIES GIBSON CO 51402020105		SMITH FORK - UNNAMED TRIBUTARY	-	2 3		丄													
OHIO TRIBUTARIES GIBSON CO 51402020105		DONAHUE CREEK	-	2 3															
OHIO TRIBUTARIES GIBSON CO 51402020106		PIGEON CREEK	-	4A 2		+	+	\dashv		4A	+	+	+		-	+		$\overline{}$	
OHIO TRIBUTARIES GIBSON CO 51202020106 OHIO TRIBUTARIES GIBSON CO 51402020106		WABASH AND ERIE CANAL PIGEON CREEK - UNNAMED TRIBUTARY	-	3 3		+	++	+		+	+		+		_	+ + -		- 	
OHIO TRIBUTARIES GIBSON CO 51402020106		PIGEON CREEK - UNNAMED TRIBUTARY PIGEON CREEK - UNNAMED TRIBUTARY		2 3		+	+	+		++-	+ +	++	+	 		+ + +	-+	+++	
OHIO TRIBUTARIES GIBSON CO 51402020106		SNAKE RUN		2 3		\neg	\dashv	1		1	+ +					 			
OHIO TRIBUTARIES GIBSON CO 51402020106	06 INE0216_T1003	SNAKE RUN - UNNAMED TRIBUTARY	2	2 3															
OHIO TRIBUTARIES GIBSON CO 51402020106		PIGEON CREEK - UNNAMED TRIBUTARY	-	3 3			$\perp \perp \perp$	\dashv		\perp	\perp	\perp	_			+		\bot	
OHIO TRIBUTARIES GIBSON CO 51402020106 OHIO TRIBUTARIES GIBSON CO 51402020106		PIGEON CREEK - UNNAMED TRIBUTARY		3 3		+	+	\dashv	- -	+ +	+		+	 	-	+ + +		- - - 	
OHIO TRIBUTARIES GIBSON CO 51402020106 OHIO TRIBUTARIES GIBSON CO 51402020107		PIGEON CREEK - UNNAMED TRIBUTARY SMITH FORK		3 3 4A 3		-	++	+ +		4A	+ +	++	+	 	_	+ + +		 	
OHIO TRIBUTARIES GIBSON CO 51402020107		SMITH FORK		4A 3		+	+	+ +		4A	+ +	++	+		\dashv	+ + +	-	 	
OHIO TRIBUTARIES GIBSON CO 51402020107		PIGEON CREEK	3	3 3															
OHIO TRIBUTARIES GIBSON CO 51402020106	_	WABASH AND ERIE CANAL	-	3 2			\bot	\Box		$\perp \perp$	$\perp \top$								
OHIO TRIBUTARIES WARRICK CO 51402020107 OHIO TRIBUTARIES WARRICK CO 51402020107		PIGEON CREEK - UNNAMED TRIBUTARY PIGEON CREEK - UNNAMED TRIBUTARY	-	3 3		+	+	+		+	+	+				+			

BASIN	COUNTY	HYDROLOGIC UNIT CODE	ASSESSMENT UNIT ID	ASSESSMENT UNIT NAME	/,	duric de la	\$5 \ 155 \ 160 \ 1	Serie Mark	ST STATE OF STATE		Q) QU QU Q		ET Z	gilt garage	40 10 10 10 10 10 10 10 10 10 10 10 10 10	ANGELIA STREET				COE PART	* \$\frac{1}{2} \frac{1}{2} \	od significate	artine described
OHIO TRIBUTARIES	GIBSON CO	51402020107	INE0217_T1001	HALFMOON CREEK	2	4A	3			+		4A	_		\perp		 						
OHIO TRIBUTARIES OHIO TRIBUTARIES	GIBSON CO GIBSON CO	51402020107 51402020107	INE0217_T1002 INE0217 T1003	HALFMOON CREEK - UNNAMED TRIBUTARY SMITH FORK - UNNAMED TRIBUTARY	2	4A 5A	3		-+	+	-	4A 5A	+-	+ +	+	-	+ + -	+ +		-			
OHIO TRIBUTARIES	GIBSON CO	51402020107	INE0217_T1003	SMITH FORK - UNNAMED TRIBUTARY	2	5A	3			+ +	_	5A	+	+ +	+	_		+ +		-			
OHIO TRIBUTARIES	GIBSON CO	51402020107	INE0217_T1005	SMITH FORK - UNNAMED TRIBUTARY	2	4A	3					4A											
OHIO TRIBUTARIES	GIBSON CO	51402020107	INE0217_T1006	PIGEON CREEK - UNNAMED TRIBUTARY	3	3	3																
OHIO TRIBUTARIES	WARRICK CO	51402020201	INE0221_01	BIG CREEK	3	2	3																
OHIO TRIBUTARIES	WARRICK CO	51402020201	INE0221_01A	BIG CREEK - UNNAMED TRIBUTARY	3	2	3		-	+					+	_	+ + -			_			
OHIO TRIBUTARIES OHIO TRIBUTARIES	WARRICK CO WARRICK CO	51402020201 51402020201	INE0221_01B INE0221_01C	BIG CREEK - UNNAMED TRIBUTARY BIG CREEK - UNNAMED TRIBUTARY	3	2	3			+			-	+ +	+		+ +	+ +		-			
OHIO TRIBUTARIES	WARRICK CO	51402020201	INE0221_01D	BIG CREEK - UNNAMED TRIBUTARY	3	2	3		++	+ +	_	+ +	+	+ +	+		+ + -			-			
OHIO TRIBUTARIES	WARRICK CO	51402020201	INE0221 02	BIG CREEK	3	2	3											1 1					
OHIO TRIBUTARIES	WARRICK CO	51402020201	INE0221_T1001	BIG CREEK - UNNAMED TRIBUTARY	3	2	3																
OHIO TRIBUTARIES	WARRICK CO	51402020201	INE0221_T1002	BIG CREEK - UNNAMED TRIBUTARY	3	2	3																
OHIO TRIBUTARIES	WARRICK CO	51402020201	INE0221_T1002A	BIG CREEK - UNNAMED TRIBUTARY	3	2	3			+				+	\perp								
OHIO TRIBUTARIES	WARRICK CO	51402020201	INE0221_T1003	BIG CREEK - UNNAMED TRIBUTARY	3		3		-+-	+	_		-	+	+		 	+ +					
OHIO TRIBUTARIES OHIO TRIBUTARIES	WARRICK CO WARRICK CO	51402020201 51402020201	INE0221_T1004 INE0221_T1005	BIG CREEK - UNNAMED TRIBUTARY BIG CREEK - UNNAMED TRIBUTARY	3		3		++-	+ +	_		-	+ +	+		+ + -	+ +					
OHIO TRIBUTARIES	WARRICK CO	51402020201	INE0221_T1005	BIG CREEK - UNNAMED TRIBUTARY		2	•			+ +			+		+ +			1 1					
OHIO TRIBUTARIES			INE0222_01		3	2	3																
OHIO TRIBUTARIES	WARRICK CO	51402020202	INE0222_01A	BIG CREEK	3	3	3																
OHIO TRIBUTARIES	WARRICK CO	51402020202	INE0222_01B	BIG CREEK	3		3		\perp														
OHIO TRIBUTARIES	WARRICK CO	51402020202	INE0222_01C	BIG CREEK	3		3		\rightarrow	-			_		+					_			
OHIO TRIBUTARIES OHIO TRIBUTARIES	WARRICK CO WARRICK CO	51402020202 51402020202	INE0222_01D INE0222_01E	BIG CREEK BIG CREEK	3	-	3			+	_		_	+ +	+		-	+ +		-			
OHIO TRIBUTARIES	GIBSON CO	51402020202	INE0222_01E	BIG CREEK - UNNAMED TRIBUTARY		3	3		++	+++	_		+		+			+ +	+++				
OHIO TRIBUTARIES	GIBSON CO	51402020201	INE0222 T1002	BIG CREEK - UNNAMED TRIBUTARY	3	4A	3					4A						1 1					
OHIO TRIBUTARIES	GIBSON CO	51402020202	INE0222_T1003	BIG CREEK - UNNAMED TRIBUTARY	2	2	3																
OHIO TRIBUTARIES	GIBSON CO	51402020202	INE0222_T1004	BIG CREEK - UNNAMED TRIBUTARY	3	3	3																
OHIO TRIBUTARIES	WARRICK CO	51402020202	INE0222_T1005	BIG CREEK - UNNAMED TRIBUTARY	3	3	3		\bot														
OHIO TRIBUTARIES	GIBSON CO	51402020203	INE0223_03	BIG CREEK	2	4A	3		-	+		4A		+	+	_		+ +		_			
OHIO TRIBUTARIES OHIO TRIBUTARIES	WARRICK CO GIBSON CO	51402020203 51402020203	INE0223_04 INE0223 T1003	PIGEON CREEK - UNNAMED TRIBUTARY PIGEON CREEK - UNNAMED TRIBUTARY	2	2	3		++-	+ +	_		-	+ +	+		 	+ +					
OHIO TRIBUTARIES	WARRICK CO	51402020203	INE0223_T1004	PIGEON CREEK - UNNAMED TRIBUTARY	2	2	3		 														
OHIO TRIBUTARIES	WARRICK CO	51402020203	INE0223_T1005	PIGEON CREEK - UNNAMED TRIBUTARY	2	2	3																
OHIO TRIBUTARIES	WARRICK CO	51402020203	INE0223_T1006	PIGEON CREEK - UNNAMED TRIBUTARY	2	2	3																
OHIO TRIBUTARIES	WARRICK CO	51402020203	INE0223_T1007	CLEAR BRANCH	_	2	3						_	 			 	 					
OHIO TRIBUTARIES OHIO TRIBUTARIES	WARRICK CO WARRICK CO	51402020203 51402020203	INE0223_T1008 INE0223_T1009	PIGEON CREEK - UNNAMED TRIBUTARY PIGEON CREEK - UNNAMED TRIBUTARY	2	2	3			+++			_	+ +	+	_		+ +		_			
OHIO TRIBUTARIES	WARRICK CO	51402020203	INE0223_T1009	SQUAW CREEK	2		3		++	+++	_	5A	+		+			+ +	+++				
OHIO TRIBUTARIES	WARRICK CO	51402020203	INE0223_T1010A	SQUAW CREEK - UNNAMED TRIBUTARY	_	3	3					1						1 1					
OHIO TRIBUTARIES	WARRICK CO	51402020203	INE0223_T1010B	SQUAW CREEK - UNNAMED TRIBUTARY	3	3	3																
OHIO TRIBUTARIES	WARRICK CO	51402020203		PIGEON CREEK - UNNAMED TRIBUTARY		3			\perp														
OHIO TRIBUTARIES	GIBSON CO	5140202020030	INE0223_T1026	UNNAMED TRIB	_	3		\vdash	-	+		44	+	-	+	FA	+	+	+		 	+	
OHIO TRIBUTARIES OHIO TRIBUTARIES	WARRICK CO WARRICK CO	51402020204 51402020204	INE0224_01 INE0224 T1001	PIGEON CREEK PIGEON CREEK - UNNAMED TRIBUTARY	_	4A 3		\vdash		+		4A	+	5A	+	5A	+	+	+		 	+	
OHIO TRIBUTARIES	WARRICK CO	51402020204	INE0224_T1001	WHITTAKER DITCH		4A			- - -	+ +		4A	+-	+ +	+ +	 	 	+ +	++		 		
OHIO TRIBUTARIES	WARRICK CO	51402020204	INE0224_T1003	EDWARDS DITCH	_	3																	
OHIO TRIBUTARIES	WARRICK CO	51402020204	INE0224_T1004	GARDNER WEBB DITCH		3																	
OHIO TRIBUTARIES	WARRICK CO	51402020204	INE0224_T1005	PIGEON CREEK - UNNAMED TRIBUTARY		3				+		\bot		+	+	\perp	+-	+	\perp				
OHIO TRIBUTARIES	WARRICK CO	51402020204	INE0224_T1006	LOCKWOOD DITCH		3			-	+				+	+	_		+ +		_			
OHIO TRIBUTARIES OHIO TRIBUTARIES	WARRICK CO WARRICK CO	51402020204 51402020204	INE0224_T1007 INE0224_T1008	HOWARD DITCH PIGEON CREEK - UNNAMED TRIBUTARY		3		\vdash	- - 	+	_	+	+	+ +	+	-+	+ + -	+ +	++-	+	 		
OHIO TRIBUTARIES	WARRICK CO	51402020204	INE0224_11008	PIGEON CREEK - UNNAMED TRIBUTARY		3			- - -	+ +		+ +	+-	+ +	+ +	 	 	+ +	++		 		
OHIO TRIBUTARIES	WARRICK CO	51402020204	INE0224_T1009	BRINKMEYER DITCH	_	3	_																
OHIO TRIBUTARIES	VANDERBURGH CO	51402020301	INE0231_01	BLUEGRASS CREEK	_	5A						5A											
OHIO TRIBUTARIES	VANDERBURGH CO	51402020301	INE0231_02	BLUEGRASS CREEK - UNNAMED TRIBUTARY		4A			\bot	\bot		4A		5A	\bot	\bot	+	$\bot\bot$	$\bot\bot$				
OHIO TRIBUTARIES	VANDERBURGH CO	51402020301	INE0231_02A	BLUEGRASS CREEK - UNNAMED TRIBUTARY		2		\vdash		+		+	+	+	+	-	+	+ +	+	+			
OHIO TRIBUTARIES OHIO TRIBUTARIES	VANDERBURGH CO WARRICK CO	51402020301 51402020301	INE0231_02B INE0231 T1001	BLUEGRASS CREEK - UNNAMED TRIBUTARY BLUEGRASS CREEK - UNNAMED TRIBUTARY	_	2 4A		\vdash	- - 	+ +	-	4A	+	+ +	+ +	+	+ + -	+ +	++		 		
OHIO TRIBUTARIES	WARRICK CO	51402020301	INE0231_T1001	BLUEGRASS CREEK - UNNAMED TRIBUTARY	_	3	_			+ +	-	+ ",	_	+ +	+ +	-	 	+ +	+ +		 		
OHIO TRIBUTARIES	WARRICK CO	51402020301	INE0231_T1003	BLUEGRASS CREEK - UNNAMED TRIBUTARY	_	3																	
OHIO TRIBUTARIES	WARRICK CO	51402020301	INE0231_T1004	BLUEGRASS CREEK - UNNAMED TRIBUTARY		3									\perp								
OHIO TRIBUTARIES	VANDERBURGH CO	51402020301	INE0231_T1005	BLUEGRASS CREEK - UNNAMED TRIBUTARY		2			-	+		+	_	+-	+	-	\vdash	+	+	_	+	\perp	
OHIO TRIBUTARIES OHIO TRIBUTARIES	VANDERBURGH CO VANDERBURGH CO	51402020301 51402020301		BLUEGRASS CREEK - UNNAMED TRIBUTARY BLUE GRASS CREEK - UNNAMED TRIBUTARY		2		\vdash	++	+	-+	+	+	+ +	+	+	+ + -	+ +	+	+	 	++	

BASIN	COUNTY	HYDROLOGIC UNIT CODE	ASSESSMENT UNIT ID	ASSESSMENT UNIT NAME	/,	SIST SECTION	\$\\\\\\\\\\\\\\\\\\\\\\\\\\\\\\\\\\\\\	A PLANTER PLANTER	A STATE OF STATES	childright of	20 10 10 10 10 10 10 10		L. Constitution	in and act	Connective Colored				John Rate	* \$\frac{1}{2} \frac{1}{2} \	A LA	dired
OHIO TRIBUTARIES	VANDERBURGH CO VANDERBURGH CO	51402020301	INE0231_T1007A	BLUE GRASS CREEK - UNNAMED TRIBUTARY	_	2	3			+			+	\perp	_	-+-	+ +					
OHIO TRIBUTARIES OHIO TRIBUTARIES	VANDERBURGH CO	51402020301 51402020301	INE0231_T1007B INE0231_T1007C	BLUEGRASS CREEK - UNNAMED TRIBUTARY BLUEGRASS CREEK - UNNAMED TRIBUTARY	_		3	_		+ +			+ +		-							
OHIO TRIBUTARIES	VANDERBURGH CO	51402020301	INE0231_T1008	BLUEGRASS CREEK - UNNAMED TRIBUTARY	_		3						1 1									
OHIO TRIBUTARIES	VANDERBURGH CO	51402020302	INE0232_02	BLUEGRASS CREEK	2	2	3															
OHIO TRIBUTARIES	VANDERBURGH CO	51402020302	INE0232_02A	BLUEGRASS CREEK - UNNAMED TRIBUTARY		3				\perp			\bot	\perp								\perp
OHIO TRIBUTARIES OHIO TRIBUTARIES	VANDERBURGH CO VANDERBURGH CO	51402020302 51402020302	INE0232_T1002 INE0232_T1003	BLUEGRASS CREEK - UNNAMED TRIBUTARY WOODS DITCH		3				+ +			+ +		-	-+						+
OHIO TRIBUTARIES	VANDERBURGH CO	51402020302	INE0232_T1003	STUBBS DITCH	_		3			+ +		+ +	+ +									
OHIO TRIBUTARIES	VANDERBURGH CO	51402020302	INE0232_T1005	SCHLENKER DITCH		3	3			1 1			1 1									
OHIO TRIBUTARIES	VANDERBURGH CO	51402020302	INE0232_T1006	SCHLENKER DITCH	_	3	3															
OHIO TRIBUTARIES	WARRICK CO	51402020302	INE0232_T1007	WAGNER DITCH	_	-	3															
OHIO TRIBUTARIES OHIO TRIBUTARIES	VANDERBURGH CO VANDERBURGH CO	51402020302 51402020303	INE0232_T1008 INE0233 01	FIRLICK CREEK LITTLE PIGEON CREEK			3	_		+	_		+	+	-	-+-	+ +					
OHIO TRIBUTARIES	VANDERBURGH CO	51402020303	INE0233_01	PIGEON CREEK, LITTLE - UNNAMED TRIBUTARY	_		3			1 1			1 1									
OHIO TRIBUTARIES	VANDERBURGH CO	51402020303	INE0233_T1001	PIGEON CREEK, LITTLE - UNNAMED TRIBUTARY	_	-	3			1 1												
OHIO TRIBUTARIES	VANDERBURGH CO	51402020303	INE0233_T1002	LITTLE PIGEON CREEK - UNNAMED TRIBUTARY		2	3															
OHIO TRIBUTARIES	VANDERBURGH CO	51402020303	INE0233_T1003	LITTLE PIGEON CREEK - UNNAMED TRIBUTARY	_	2	3			\perp			\bot	\perp								
OHIO TRIBUTARIES OHIO TRIBUTARIES	VANDERBURGH CO VANDERBURGH CO	51402020303 51402020303	INE0233_T1004 INE0233_T1005	PIGEON CREEK, LITTLE - UNNAMED TRIBUTARY PIGEON CREEK, LITTLE - UNNAMED TRIBUTARY		2 2	3			+ +			+ +		-	-+						+
OHIO TRIBUTARIES	VANDERBURGH CO	51402020303	INE0233_T1005	PIGEON CREEK, LITTLE - UNNAMED TRIBUTARY	_	2	3			1 1												
OHIO TRIBUTARIES	VANDERBURGH CO	51402020303	INE0233_T1007	PIGEON CREEK, LITTLE - UNNAMED TRIBUTARY		2	3			1 1			1 1									
OHIO TRIBUTARIES	VANDERBURGH CO	51402020304	INE0234_01	LOCUST CREEK	2	4A	3					4A										
OHIO TRIBUTARIES	VANDERBURGH CO	51402020304	INE0234_T1001	LOCUST CREEK - UNNAMED TRIBUTARY	2		3			\perp		4A	\bot	\perp								
OHIO TRIBUTARIES OHIO TRIBUTARIES	VANDERBURGH CO VANDERBURGH CO	51402020304 51402020304	INE0234_T1002 INE0234_T1003	LOCUST CREEK - UNNAMED TRIBUTARY LOCUST CREEK - UNNAMED TRIBUTARY	2	4A 4A	3	_		+ +		4A 4A	+ +									
OHIO TRIBUTARIES	VANDERBURGH CO	51402020304	INE0234_T1003	LOCUST CREEK - UNNAMED TRIBUTARY	2		3	-		+ +		4A 4A	+ +		+	++-			+			
OHIO TRIBUTARIES	VANDERBURGH CO	51402020304	INE0234_T1005	LOCUST CREEK - UNNAMED TRIBUTARY	2		3					4A										
OHIO TRIBUTARIES	VANDERBURGH CO	51402020304	INE0234_T1006	LOCUST CREEK - UNNAMED TRIBUTARY	2	4A	3					4A										
OHIO TRIBUTARIES	VANDERBURGH CO	51402020304	INE0234_T1007	LOCUST CREEK - UNNAMED TRIBUTARY	2		3			\perp		4A										
OHIO TRIBUTARIES	VANDERBURGH CO VANDERBURGH CO	51402020305	INE0235_01	LOCUST CREEK	2	4A 3				+		4A	+	+	-		+ +					
OHIO TRIBUTARIES OHIO TRIBUTARIES	VAINDERBURGH CO	51402020305	INE0235_01A INE0235_T1001	LOCUST CREEK - UNNAMED TRIBUTARY			3	_		+ +			+ +									
OHIO TRIBUTARIES	VANDERBURGH CO	51402020305	INE0235_T1001	LOCUST CREEK - UNNAMED TRIBUTARY			3						1 1									
OHIO TRIBUTARIES	VANDERBURGH CO	51402020305	INE0235_T1003	LOCUST CREEK - UNNAMED TRIBUTARY	3	3	3															
OHIO TRIBUTARIES			INE0235_T1004		3		3			\perp		_	\perp									
OHIO TRIBUTARIES OHIO TRIBUTARIES	VANDERBURGH CO VANDERBURGH CO	51402020302 51402020306	INE0236_01 INE0236_02	PIGEON CREEK PIGEON CREEK	5A		3 5B			+	5A	5A 5A	+ +	5A	5A	5B	1					1
OHIO TRIBUTARIES	WARRICK CO	51402020306	INE0236_02 INE0236_T1001	CRAWFORD BRANDEIS DITCH	3	3	3	-		+ +		JA	+ +		+	36			+			
OHIO TRIBUTARIES	VANDERBURGH CO	51402020306	INE0236_T1002	LOCKWOOD DITCH	3	3	3															
OHIO TRIBUTARIES	WARRICK CO	51402020306	INE0236_T1003	BOESCHE DITCH	_	3																
OHIO TRIBUTARIES	VANDERBURGH CO	51402020306	INE0236_T1004	LLICKING CREEK	_	3				\perp			\bot	\perp								
OHIO TRIBUTARIES OHIO TRIBUTARIES	VANDERBURGH CO VANDERBURGH CO	51402020306 51402020306	INE0236_T1005 INE0236_T1006	HARPER DITCH PIGEON CREEK - UNNAMED TRIBUTARY		3		_		+	_	+ +	+	+	-	-+-	+ +					
OHIO TRIBUTARIES	VANDERBURGH CO	51402020306	INE0236_T1007	PIGEON CREEK - UNNAMED TRIBUTARY	_	3		+	++-	+		+ +	+ +	++		- - -		++-				
OHIO TRIBUTARIES	VANDERBURGH CO	51402020306	INE0236_T1007A	PIGEON CREEK - UNNAMED TRIBUTARY	_	3																
OHIO TRIBUTARIES	VANDERBURGH CO	51402020306	INE0236_T1007B	PIGEON CREEK - UNNAMED TRIBUTARY		3			$\perp \perp$	$\perp \Box$			\bot \top									
OHIO TRIBUTARIES OHIO TRIBUTARIES	VANDERBURGH CO	51202020401	INE0241_01	EAGLE CREEK	_	2			+	+		+	+	++	_		+	+	+			\vdash
OHIO TRIBUTARIES OHIO TRIBUTARIES	VANDERBURGH CO VANDERBURGH CO	51402020401 51402020401	INE0241_01A INE0241_01B	EAGLE CREEK - UNNAMED TRIBUTARY EAGLE CREEK - UNNAMED TRIBUTARY	_	2 2		-+	++-	+	-	+ + -	+ +	++		++-	+ +	++-	+			\vdash
OHIO TRIBUTARIES	VANDERBURGH CO	51402020401	INE0241_01C	EAGLE CREEK - UNNAMED TRIBUTARY		2							1 1									
OHIO TRIBUTARIES	VANDERBURGH CO	51402020401	INE0241_02	CARPENTIER CREEK	2	5A	3					5A										
OHIO TRIBUTARIES	VANDERBURGH CO	51402020306	INE0241_T1001	PIGEON CREEK	_	3		Ţ_	\perp	$\perp \Box$		$+$ \top	$+ \top$	5A				$\perp \perp$				\Box
OHIO TRIBUTARIES OHIO TRIBUTARIES	VANDERBURGH CO VANDERBURGH CO	51402020401 51402020401	INE0241_T1002	EAGLE CREEK - UNNAMED TRIBUTARY EAGLE CREEK - UNNAMED TRIBUTARY	_	2 2			+	+		+	+	+	-		+	+	+			\vdash
OHIO TRIBUTARIES OHIO TRIBUTARIES	VANDERBURGH CO VANDERBURGH CO	51402020401	INE0241_T1002A INE0241 T1003	CARPENTIER CREEK - UNNAMED TRIBUTARY		4A		+	++	+		4A	+ +	++		- -	+ +	+				\vdash
OHIO TRIBUTARIES	VANDERBURGH CO	51402020401	INE0241_T1004	CARPENTIER CREEK - UNNAMED TRIBUTARY		4A		\dashv	+	1 1		4A	+ +			 		++				
OHIO TRIBUTARIES	VANDERBURGH CO	51402020401	INE0241_T1005	CARPENTIER CREEK - UNNAMED TRIBUTARY	_	3																
OHIO TRIBUTARIES	VANDERBURGH CO	5140202040120	INE024C_T1004	PIGEON CREEK	_	3 !			$\perp \perp$	$\perp \Box$			$+ \top$	5A		5B		$\perp \perp$				
OHIO TRIBUTARIES	VANDERBURGH CO VANDERBURGH CO	51402020601 51402020601	INE0261_01	BAYOU CREEK	_	4A		\dashv	+	+		4A	+	+	-		+	+	+			\vdash
OHIO TRIBUTARIES OHIO TRIBUTARIES	VANDERBURGH CO VANDERBURGH CO	51402020601	INE0261_T1001 INE0261_T1002	BAYOU CREEK - UNNAMED TRIBUTARY BAYOU CREEK - UNNAMED TRIBUTARY		3		+	++	+		+ +	+ +	++		- -	+ +	+				\vdash
OHIO TRIBUTARIES	VANDERBURGH CO	51402020601	INE0261_T1003	BAYOU CREEK - UNNAMED TRIBUTARY	_	4A		\dashv	+	1 1		4A	+ +			 		++				
OHIO TRIBUTARIES	VANDERBURGH CO	51402020601	INE0261_T1004	CYPRESS DALE DITCH	_	3																
OHIO TRIBUTARIES	VANDERBURGH CO	51402020601	INE0261_T1005	EDMOND DITCH	_	3			\perp	\perp		\bot	\bot	\bot				\bot				$\perp \perp \perp \downarrow$
OHIO TRIBUTARIES	VANDERBURGH CO	51402020601	INE0261_T1006	BARNETT DITCH	3	3	3															

BASIN	COUNTY	HYDROLOGIC UNIT CODE	ASSESSMENT UNIT ID	ASSESSMENT UNIT NAME		S. S	A LIST MESTING	rion st	gg ² , ju je je			O de let	Ludy 1	10 80 TH	Connective Color	COLUMN STREET	S. S	AGE NESTI	de Parts	in signification of	\$\\\\\\\\\\\\\\\\\\\\\\\\\\\\\\\\\\\\\
						NE CEL	ist of	NGRE/	ENTROL STRILL				C) MAIL	MP AIRED L	ON N		\$\\ \	///	//	*////	//
OHIO TRIBUTARIES	VANDERBURGH CO	51402020602	INE0262_T1001	FRENCHMANS SLOUGH	3	3 3		Y/	7 7 7		'										
OHIO TRIBUTARIES	VANDERBURGH CO	51402020602	INE0262_T1002	RAHM VIKCERY DITCH		3 3		_					_								
OHIO TRIBUTARIES OHIO TRIBUTARIES	VANDERBURGH CO VANDERBURGH CO	51402020602 51402020602	_	RAHM VICKERY DITCH - UNNAMED TRIBUTARY HELFRICH AND HOPPE DITCH		3 3		-			+ + -	+		+ +							
OHIO TRIBUTARIES	VANDERBURGH CO	II.		CAMP DUESNER DITCH		3 3															
OHIO TRIBUTARIES	POSEY CO		_	OHIO RIVER - UNNAMED TRIBUTARY	_	3 3															
OHIO TRIBUTARIES OHIO TRIBUTARIES	POSEY CO POSEY CO	51402020602 51402020602	_	OHIO RIVER - UNNAMED TRIBUTARY OHIO RIVER - UNNAMED TRIBUTARY		3 3		+		-	+	+		+	+ +				-		
OHIO TRIBUTARIES	POSEY CO	51402020603		CASTLEMERRY CREEK		4A 3		+			4A	+ +									
OHIO TRIBUTARIES	POSEY CO	51402020603	_	CYPRESS SLOUGH		2 3															
OHIO TRIBUTARIES	POSEY CO	51402020603	_	CASTLEBERRY CREEK - UNNAMED TRIBUTARY		4A 3					4A	-									
OHIO TRIBUTARIES OHIO TRIBUTARIES	POSEY CO POSEY CO	51402020603 51402020603		DIXON DITCH PERSIMMON POND DITCH		4A 3 2 3		-			4A	+ +	-	+ +							
OHIO TRIBUTARIES	POSEY CO	51402020603		CYPRESS SLOUGH - UNNAMED TRIBUTARY		2 3					1 1	1 1	1	1 1							
OHIO TRIBUTARIES	POSEY CO	51402020603		DIXON AND LEWIS DITCH	3	2 3															
OHIO TRIBUTARIES	POSEY CO	51402020603		DIXON AND LEWIS DITCH - UNNAMED TRIBUTARY		3 3					 . .	+		\perp							
OHIO TRIBUTARIES OHIO TRIBUTARIES	POSEY CO POSEY CO	51402020604 51402020604	INE0264_01 INE0264_T1001	MCFADDEN CREEK MCFADDEN CREEK - UNNAMED TRIBUTARY		4A 3		_	 	-	4A	+	_	+ +				+ +	+ +		
OHIO TRIBUTARIES	POSEY CO	51402020604	INE0264_T1001	MCFADDEN CITCH - UNNAMED TRIBUTARY		3 3					+ + -	+ +									
OHIO TRIBUTARIES	POSEY CO	51402020604	INE0264_T1003	MCFADDEN DITCH - UNNAMED TRIBUTARY		3 3															
OHIO TRIBUTARIES	POSEY CO	51402020604	INE0264_T1004	MCFADDEN DITCH - UNNAMED TRIBUTARY		3 3															
OHIO TRIBUTARIES	POSEY CO	51402020604	INE0264_T1005	MCFADDEN DITCH - UNNAMED TRIBUTARY		3 3		_		_	+	+		+							
OHIO TRIBUTARIES OHIO TRIBUTARIES	POSEY CO POSEY CO	51402020604 51402020604	INE0264_T1006 INE0264_T1007	MCFADDEN DITCH - UNNAMED TRIBUTARY MCFADDEN DITCH - UNNAMED TRIBUTARY		3 3		-			+ +	+ +	-	+ +				+ +			
OHIO TRIBUTARIES	POSEY CO	51402020604	_	MCFADDEN DITCH - UNNAMED TRIBUTARY		3 3															
OHIO TRIBUTARIES	POSEY CO	51402020604	INE0264_T1009	MCFADDEN DITCH - UNNAMED TRIBUTARY	3	3 3															
OHIO TRIBUTARIES	POSEY CO	51402020605	INE0265_00	SMITH CREEK		3 3					\perp	+		\perp							
OHIO TRIBUTARIES OHIO TRIBUTARIES	POSEY CO POSEY CO	51202020605 51402020605	_	MCFADDEN DITCH OHIO RIVER - UNNAMED TRIBUTARY		3 3		-			++-	+++	-	+							
OHIO TRIBUTARIES	POSEY CO	51402020605		OHIO RIVER - UNNAMED TRIBUTARY		3 3								1 1				1			
OHIO TRIBUTARIES	POSEY CO	51402020605	_	OHIO RIVER - UNNAMED TRIBUTARY	3	3 3															
OHIO TRIBUTARIES	POSEY CO	51402020605		OHIO RIVER - UNNAMED TRIBUTARY		3 3					\perp	+		\perp							
OHIO TRIBUTARIES	POSEY CO	51402020605	_	SMITH CREEK		3 3		+		-	+	+		+	+ +			+ +	-		
OHIO TRIBUTARIES OHIO TRIBUTARIES	POSEY CO POSEY CO	51402020605 51402020605	_	BEAVERDAM CREEK OHIO RIVER - UNNAMED TRIBUTARY		2 3		+		+		+	_		+ +				+ +	- 	
OHIO TRIBUTARIES	POSEY CO	51402020605		OHIO RIVER - UNNAMED TRIBUTARY		3 3															
OHIO TRIBUTARIES	POSEY CO	51402020605	_	OHIO RIVER - UNNAMED TRIBUTARY		2 3															
OHIO TRIBUTARIES	VANDERBURGH CO	5140202040030		BELL CONSERVATION LAKE		3 3		_		_	+	+	_	+							
OHIO TRIBUTARIES OHIO TRIBUTARIES	POSEY CO VANDERBURGH CO	5140202070040 5140202040110	INE02P1006_00 INE02P1007 00	GOOSE POND KAHRE LAKE		3 3		-			+ +	+ +	-	+ +				+ +			
OHIO TRIBUTARIES	POSEY CO	5140202100040		LITTLE PITCHER LAKE		3 3															
OHIO TRIBUTARIES	<u> </u>	5140202070020		LLOYD HAHN LAKE	_	3 3															
OHIO TRIBUTARIES	VANDERBURGH CO	5140202040050		MORGAN LAKE		3 3		_				+	_								
OHIO TRIBUTARIES OHIO TRIBUTARIES	WARRICK CO VANDERBURGH CO	5140202030070 5140202040050		PERDIDO LAKE RAY NELL ACRES LAKE		3 3		+	+ + +	+	+	++	_	++	+			++-			
OHIO TRIBUTARIES	VANDERBURGH CO	5140202070030		SERVEL LAKE		3 3															
OHIO TRIBUTARIES	VANDERBURGH CO	5140202070020	INE02P1015_00	WILLIAM HAMILTON LAKE	_	3 3						\Box									
OHIO TRIBUTARIES OHIO TRIBUTARIES	VANDERBURGH CO POSEY CO	5140202070020 5140202070080	INE02P1016_00 INE02P1017 00	WOODLAND LAKE HOVEY LAKE		3 3 3 5B		+	+++	+	+	++	\dashv	+	+	5B		+ +	+		
OHIO TRIBUTARIES	POSEY CO	5140202070080		A. B. BROWN POWER PLANT LAKE		3 3		+	+ + +	+	++-	++	\dashv	++-	+ +	38	_	+ + -	+ +	- 	
OHIO TRIBUTARIES	VANDERBURGH CO	5140202040110		SCHNAKE LAKE NO. 1		3 3															
OHIO TRIBUTARIES	VANDERBURGH CO	5140202040090		TALAHI, LAKE		3 3						\Box									
OHIO TRIBUTARIES OHIO TRIBUTARIES	WARRICK CO GIBSON CO	5140202030040 5140202020040		NEWMASTER LAKE CHAS H. GRAULICK LAKE	_	3 3		+	+++	+	+	++	\dashv	+	+			+ +	+		
OHIO TRIBUTARIES OHIO TRIBUTARIES	VANDERBURGH CO	5140202020040		SHAWNEE, LAKE		3 3		+	+ + +		+ +	++	_	+ +	+ +			+ +	+ +		
OHIO TRIBUTARIES	WARRICK CO	5140202040020		ELBERFELD MINE LAKE	_	3 3															
OHIO TRIBUTARIES	WARRICK CO	51402011101	INE10B1_01A	CYPRESS CREEK		3 3															
GREAT MIAMI	RANDOLPH CO	50800011001		DISMAL CREEK		3 3 5A 3		+	+++	-	EA	++	_	++	F 4		-+	+	+		
GREAT MIAMI GREAT MIAMI	RANDOLPH CO RANDOLPH CO	50800011004 50800011004	ING01A4_01 ING01A4_T1001	GREENVILLE CREEK MORMAN DITCH		5A 3		+	+ + +	+	5A 5A 5A 5A		_	+ +	5A 5A		+	+ +	+		
GREAT MIAMI	RANDOLPH CO	50800011004		SPARTANBURG CREEK		5A 3		\dashv	+ + +	\dashv	5A 5A		\dashv	+ +	5A			+ +			
GREAT MIAMI	RANDOLPH CO	50800011004		HARSHMAN DITCH		5A 3					5A 5A				5A						
GREAT MIAMI	RANDOLPH CO	50800011004	_	ELSON DITCH		5A 3		+	+++	_	5A 5A		_	+	5A			+	+		
GREAT MIAMI GREAT MIAMI	UNION CO UNION CO	50800020602 50800020602		LITTLE FOUR MILE CREEK LITTLE FOUR MILE CREEK		5A 2 5A 2		+	+++	+	5A 5A 5A 5A		+	+ +	5A 5A	 	-	+ +	+	 	
GREAT MIAMI	UNION CO	50800020002		LITTLE FOUR MILE CREEK		3 3		\dashv	+ + +	_	37, 3A	++	\neg	+ +	- JA	 		+ +		+ + + +	
C. (E) (1 1411/1411	0.11011 00	55550020002	50202_010	In the took white others	,	3 3															

BASIN	COUNTY	HYDROLOGIC UNIT CODE	ASSESSMENT UNIT ID		/,	Suricity Series	\$\\\\\\\\\\\\\\\\\\\\\\\\\\\\\\\\\\\\\	de lor	Z STATE OF S	01/30%	8/6/		12 6			SE NOTE OF SECOND	PARTS	at legislicit of	ST THE THE PERSON THE PROPERTY OF THE PROPERTY
GREAT MIAMI	UNION CO	50800020602	ING0262_02	LITTLE FOUR MILE CREEK	5A		2			5.			5A 5A						
GREAT MIAMI GREAT MIAMI	UNION CO UNION CO	50800020602 50800020602	ING0262_03 ING0262_T1001	LITTLE FOUR MILE CREEK TONEY RUN	5A		2	_	- - - - - - - - - - 	5.			5A		+ +				
GREAT MIAMI	UNION CO	50800020602	ING0262 T1001A	TONEY RUN	5A		2			5.		 	5A		1 1				
GREAT MIAMI	UNION CO	50800020602	ING0262_T1002	CHURCH CREEK	5A		2			5.	A 5A		5A						
GREAT MIAMI	UNION CO	50800020602	ING0262_T1003	FLEISCH RUN	5A	5A	2			5.	A 5A		5A						
GREAT MIAMI	UNION CO	50800020603	ING0263_01	FOUR MILE CREEK	3	3	3												
GREAT MIAMI	UNION CO	50800020801	ING0281_01	INDIAN CREEK - COTTAGE GROVE/ SAND RUN	3	3	2				\perp								
GREAT MIAMI	UNION CO	50800020801	ING0281_T1001	COTTAGE GROVE CREEK	3	3	2		-						_				
GREAT MIAMI GREAT MIAMI	UNION CO UNION CO	50800020801 50800020802	ING0281_T1002 ING0282_01	SAND RUN INDIAN CREEK	3 5A	3 5A	3	_	+	5.	A 5A	+ + + +	5A		+				
GREAT MIAMI	UNION CO	50800020802	ING0282_01	INDIAN CREEK	5A		2	-	+++	5.			5A		+				
GREAT MIAMI	UNION CO	50800020802	ING0282_02	WEST FORK FOUR MILE RUN	5A		2			5.			5A						
GREAT MIAMI	UNION CO	50800020802	ING0282 T1002	INDIAN CREEK - UNNAMED TRIBUTARY	5A		2			5.			5A						
GREAT MIAMI	UNION CO	50800020802	ING0282_T1003	CHARLOTTESVILLE CREEK	5A		2	_ †		5.			5A				_		
GREAT MIAMI	FRANKLIN CO	50800020802	ING0282_T1004	BRANDYWINE CREEK	5A	5A	2			5.	A 5A		5A						
GREAT MIAMI	FRANKLIN CO	50800020803	ING0283_01	INDIAN CREEK	3	+ -	3	\bot	\bot		\bot				$\perp \Box$		\Box		
GREAT MIAMI	FRANKLIN CO	50800020803	ING0283_T1001	SQUAW RUN	3		3		\longrightarrow	\bot	\bot	+	_		\perp		_	\longrightarrow	
GREAT MIAMI	FRANKLIN CO	50800020803	ING0283_T1002A	TENT BROOK	3		3	_			+		+		+ +				
GREAT MIAMI GREAT MIAMI	FRANKLIN CO FRANKLIN CO	50800020803 50800020803	ING0283_T1003A	INDIAN CREEK - UNNAMED TRIBUTARY LITTLE INDIAN CREEK	3	3	3	-+		++-	+	+ + + +	+		+				
GREAT MIAMI	DEARBORN CO	50800020803	ING0283_T1004 ING0297 01	GREAT MIAMI RIVER			3	-	+++		++-		-		+				
GREAT MIAMI	DEARBORN CO	50800020907	ING0297_T1001	DOUBLELICK RUN	3	_	3		 			 			+ +				
GREAT MIAMI	DEARBORN CO	50800020907	ING0297_T1001A	DOUBLELICK RUN	2		3												
GREAT MIAMI	DEARBORN CO	50800020907	ING0297_T1001B	DOUBLELICK RUN	3		3												
GREAT MIAMI	DEARBORN CO	50800020907	ING0297_T1001C	DOUBLELICK RUN	3	3	3												
GREAT MIAMI	DEARBORN CO	50800020907	ING0297_T1002	GREAT MIAMI RIVER - UNNAMED TRIBUTARY	3	3	3												
GREAT MIAMI	DEARBORN CO	50800020907	ING0297_T1003A	GREAT MIAMI RIVER - UNNAMED TRIBUTARY	_	+ -	3	_											
GREAT MIAMI	DEARBORN CO	50800020907	ING0297_T1004	GREAT MIAMI RIVER - UNNAMED TRIBUTARY	3	+ -	3	-	+		+		+		+				
GREAT MIAMI GREAT MIAMI	DEARBORN CO DEARBORN CO	5080002090080 5080002090080	ING02P1002_00 ING02P1003_00	OLD CHANNEL LAKE TWIN LAKES		3	3	-			++-	 	+		+				
GREAT MIAMI	DEARBORN CO	5080002090080	ING02P1003_00	HIDDEN VALLEY LAKE	3	3	3	-+			++-	+ + + +	+		+ +				
GREAT MIAMI	WAYNE CO	50800030101	ING0311_01	MORGAN CREEK	2	5A	2				5A								
GREAT MIAMI	WAYNE CO	50800030101	ING0311_01A	MORGAN CREEK - UNNAMED TRIBUTARY	3	3	3												
GREAT MIAMI	WAYNE CO	50800030101	ING0311_T1002	WEST BROOK	2	5A	2				5A								
GREAT MIAMI	RANDOLPH CO	50800030102	ING0312_01	MARTINDALE CREEK	2	5A	3		\bot		5A								
GREAT MIAMI	RANDOLPH CO	50800030102	ING0312_T1003	CARLOS DRAIN	3		3		-						_				
GREAT MIAMI GREAT MIAMI	RANDOLPH CO RANDOLPH CO	50800030102 50800030102	ING0312_T1003A ING0312_T1004	CARLOS DRAIN - UNNAMED TRIBUTARY SWAB CREEK	3		3	-			++-	 	+		+				
GREAT MIAMI	RANDOLPH CO	50800030102	ING0312_11004	JORDAN CREEK	_	3	3	_	- - - - - - - - - - 	+ +	+ +				+ +				
GREAT MIAMI	WAYNE CO	50800030102	ING0312_T1005	ECONOMY RUN	3							 			1 1				
GREAT MIAMI	RANDOLPH CO	50800030102	ING0312 T1007	PRICE CREEK		5A					5A								
GREAT MIAMI	RANDOLPH CO	50800030103	ING0313_06	NETTLE CREEK	2	4A	3				4A								
GREAT MIAMI	HENRY CO	50800030103	ING0313_06A	FLIGHT RUN		3					\bot \bot \top								
GREAT MIAMI	WAYNE CO	50800030103	ING0313_T1004	PROPELLER RUN	_	3			-	\bot	\bot	+	_		+				
GREAT MIAMI	WAYNE CO	50800030103	ING0313_T1005	SHOW RUN	_	3		_	- - - 	++	+	+ + + + + + + + + + + + + + + + + + + +	+		+		+	- 	
GREAT MIAMI UPPER WABASH	RANDOLPH CO	50800030103 50800030103	ING0313_T1006 ING0313_T1007	COREY RUN WHITE BRANCH	_	3		-		++	+	+ + + +	+-	 	+		+	- 	
GREAT MIAMI	WAYNE CO	50800030103	ING0313_11007	NETTLE CREEK - UNNAMED TRIBUTARY		3		\dashv	- - -	++-	+ +	+ + + +	+		+			- 	
GREAT MIAMI	WAYNE CO	50800030103	ING0313_T1008	NETTLE CREEK - UNNAMED TRIBUTARY		3		_	- - - 	++	+ +	 	1	 					
UPPER WABASH	RANDOLPH CO	50800030104	ING0314_04	WHITEWATER RIVER		4A			 		4A	 		 					
GREAT MIAMI	RANDOLPH CO	50800030104	ING0314_T1006	LITTLE CREEK	2	3	2												
UPPER WABASH	RANDOLPH CO	50800030104	ING0314_T1007	AWL BRANCH		3													
GREAT MIAMI	WAYNE CO	50800030104	ING0314_T1008	WHITEWATER RIVER - UNNAMED TRIBUTARY	_	3							1		$\perp \perp 1$			\perp	
GREAT MIAMI	WAYNE CO	50800030104	ING0314_T1009	CIVIL RUN		3			\longrightarrow	\bot	\bot	+	_		\perp		_	\longrightarrow	
GREAT MIAMI	HENRY CO	50800030105	ING0315_01	SYMONDS CREEK		3		+	+++	+	+	+	+		+		-	++++	
GREAT MIAMI	HENRY CO	50800030105	ING0315_T1001	TRAIL RUN	_	3		_		+	+	+ + + +	-	 	+				
GREAT MIAMI GREAT MIAMI	HENRY CO HENRY CO	50800030105 50800030105	ING0315_T1002 ING0315_T1003	SYMONDS CREEK - UNNAMED TRIBUTARY COON CREEK		3		+	- - - 	++-	+ +	+ + + +	+		+		-	- 	
GREAT MIAMI	HENRY CO	50800030105	ING0315_T1003	HORN CREEK	_	3		\dashv	- - - 	++	+ +	+ + + +	+	 	+			- 	
GREAT MIAMI	HENRY CO	50800030105	ING0315_T1005	LICK BRANCH		3		\dashv	 		++-	 	+	 	+		\dashv	 	
GREAT MIAMI	FAYETTE CO	50800030106	ING0316_01	SUMMONS CREEK		5A					5A		1		1 1				
GREAT MIAMI	HENRY CO	50800030106	ING0316_T1005	SUMMONS CREEK - UNNAMED TRIBUTARY	2	3	3												
GREAT MIAMI	FAYETTE CO	50800030106	ING0316_T1006	ROY RUN	_	4A					4A								
GREAT MIAMI	FAYETTE CO	50800030106	ING0316_T1007	SUMMONS CREEK - UNNAMED TRIBUTARY		3					\perp		1		$\perp \perp 1$			\perp	
GREAT MIAMI	FAYETTE CO	50800030106	ING0316_T1007	SIMPLE BRANCH		5A					5A								

BASIN	COUNTY	HYDROLOGIC UNIT CODE	ASSESSMENT UNIT ID	ASSESSMENT UNIT NAME		Adurit sec	Sty	Supproduction of the second	Land of	State of the state	Legged of		leg lang	adi angi	ACCO TO	Solved States	Z J R LEST S R	ST SES	a listi		\$62 / 2 pt/2	and silvery of the second seco	od strike	PREPARE OF SOLITOR
GREAT MIAMI	MANNE CO	50800030106	_	SUMMONS CREEK - UNNNAMED TRIBUTARY	3	3	3						_	+					_	-				
GREAT MIAMI GREAT MIAMI	WAYNE CO WAYNE CO	50800030106 50800030107	ING0316_T1010 ING0317 01	SPRING RUN MARTINDALE CREEK	2		3	\vdash	-	-	+	5A	-	+					-	+ +			++	
GREAT MIAMI	WAYNE CO	50800030107	ING0317_01	OSER CREEK	2		3	+ +	+++		+ +	5A	+	+ +						+ +			++	
GREAT MIAMI	WAYNE CO	50800030107	ING0317_T1002	BEARD RUN	2	5A	3					5A											\top	
GREAT MIAMI	WAYNE CO	50800030107	ING0317_T1003	MARTINDALE CREEK - UNNAMED TRIBUTARY	3	3	3																	
GREAT MIAMI	WAYNE CO	5080003010130	ING0317_T1004	DRY RUN	2		3				\perp			$oxed{oxed}$										
GREAT MIAMI	WAYNE CO	50800030107	ING0317_T1004A	DRY RUN - UNNAMED TRIBUTARY	3	3	3	\vdash			+		_	+										
GREAT MIAMI GREAT MIAMI	WAYNE CO WAYNE CO	50800030107 50800030107	ING0317_T1004B ING0317_T1004C	DRY RUN - UNNAMED TRIBUTARY DRY RUN - UNNAMED TRIBUTARY	3	3 3	3	-	_		+		_	+ +	_		_		-	+ +			+	
GREAT MIAMI	WAYNE CO	50800030107	ING0317_11004C	WHITEWATER RIVER	2		5B				+ +	4A	+	+ +				5B	+				++	
GREAT MIAMI	WAYNE CO	50800030108	ING0318 01A	WHITEWATER RIVER - UNNAMED TRIBUTARY	3	3	3																+	
GREAT MIAMI	WAYNE CO	50800030108	ING0318_02	WHITEWATER RIVER	5A	4A	2					4A		5A										
GREAT MIAMI	WAYNE CO	50800030108	ING0318_02A	WHITEWATER RIVER - UNNAMED TRIBUTARY	3		3																	
GREAT MIAMI	WAYNE CO	50800030108	ING0318_02B	WHITEWATER RIVER - UNNAMED TRIBUTARY	3		3	\vdash	\perp		+	+	\bot	+		$\vdash \vdash$			\bot		_		$\rightarrow \rightarrow$	
GREAT MIAMI GREAT MIAMI	WAYNE CO WAYNE CO	50800030108 50800030108	ING0318_T1001 ING0318 T1002	HARTLEY RUN NETTLE CREEK	2		3 ER	\vdash			+	4A	+	+	_		_	5B	+	+			++	
GREAT MIAMI	HENRY CO	50800030108	ING0318_T1002	BEAR CREEK	2						+ +	4A 4A	+					5B					+	
GREAT MIAMI	HENRY CO	50800030108	ING0318_T1004	PRONGHORN RUN	2						+ +	5A						5B					+++	
GREAT MIAMI	WAYNE CO	50800030108	ING0318_T1005	WHITEWATER RIVER - UNNAMED TRIBUTARY	3	3	3																	
GREAT MIAMI	WAYNE CO	50800030108	ING0318_T1006	AUBURN BROOK	3	3	3																	
GREAT MIAMI	WAYNE CO	50800030108	ING0318_T1007	CRIETZ CREEK	2		3					4A												
GREAT MIAMI	WAYNE CO	50800030108	ING0318_T1008	MILTEN DRAIN	3		3	+	\rightarrow		+		_	+	_					+			++	
GREAT MIAMI GREAT MIAMI	WAYNE CO RANDOLPH CO	50800030108 50800030201	ING0318_T1009 ING0321 01	CITY RUN MUD CREEK	2		3	-	_		+	5A	_	+ +	_		_		-	+ +			+	
GREAT MIAMI	FAYETTE CO	50800030201	ING0321_01 ING0321 T1001	LITTLE MUD CREEK	2		3	+ +	+++		+ +	5A	+	+ +						+ +			++	
GREAT MIAMI	RANDOLPH CO	50800030202	ING0322_01	GREENS FORK	2		3					4A											+	
GREAT MIAMI	RANDOLPH CO	50800030202	ING0322_02	GREENS FORK	2	3	3																	
GREAT MIAMI	RANDOLPH CO	50800030202	ING0322_T1001	CARD RUN	2		3					5A												
GREAT MIAMI	RANDOLPH CO	50800030202	ING0322_T1002	GREENS FORK CREEK - UNNAMED TRIBUTARY	2		3				+ +		_	+									\rightarrow	
GREAT MIAMI GREAT MIAMI	RANDOLPH CO RANDOLPH CO	50800030202 50800030202	ING0322_T1003 ING0322_T1004	GREENS FORK - UNNAMED TRIBUTARY COPY RUN	2		3	-			+		_	+						++-			++	
GREAT MIAMI	RANDOLPH CO	50800030202	ING0322_T1004	GREENS FORK - UNNAMED TRIBUTARY	2	3	3	+ +	+++		+ +		+	+ +						+ +			++	
GREAT MIAMI	RANDOLPH CO	50800030202	ING0322_T1006	GREENS FORK - UNNAMED TRIBUTARY	2		3																+	
GREAT MIAMI	RANDOLPH CO	50800030202	ING0322_T1007	GREENS FORK - UNNAMED TRIBUTARY	2	3	3																	
GREAT MIAMI	RANDOLPH CO	50800030202	ING0322_T1008	GREENS FORK	3		3																	
GREAT MIAMI	RANDOLPH CO	50800030202	ING0322_T1009	QUAKER RUN	2		3	+	\rightarrow		+		_	+	_					+			++	
GREAT MIAMI GREAT MIAMI	RANDOLPH CO RANDOLPH CO	50800030202 50800030202	ING0322_T1010 ING0322_T1011	GREENS FORK - UNNAMED TRIBUTARY WOODCLINCH BROOK	2		3	+		-	+		-	+						+ +			++	
GREAT MIAMI	RANDOLPH CO	50800030202	ING0322_T1011	BLOOMINGPORT CREEK	3		3				1 1	4A	1										++	
GREAT MIAMI	RANDOLPH CO	50800030202	ING0322_T1013	GREENS FORK - UNNAMED TRIBUTARY	3	3	3																	
GREAT MIAMI	RANDOLPH CO	50800030701	ING0322_T1014	GREENS FORK - UNNAMED TRIBUTARY	3	3	3																	
GREAT MIAMI	WAYNE CO	50800030202	_	WELL BROOK	_	3					\perp		_	$\perp \perp$						\perp			+	
GREAT MIAMI GREAT MIAMI	WAYNE CO WAYNE CO	50800030202 50800030202	ING0322_T1016 ING0322_T1017	HOPEWELL RUN GREENS FORK - UNNAMED TRIBUTARY		3		\vdash			+	+	+	+	_	\vdash	_		+	+ +			++	
GREAT MIAMI	RANDOLPH CO	50800030202	ING0322_T1017	FRUIT BRANCH		3		\vdash	+ +	-	+ +	++	+	+ +		\vdash	+		+	+ +			++	
GREAT MIAMI	WAYNE CO	50800030202	ING0322_T1018	GREENS FORK - UNNAMED TRIBUTARY	_	3			++		+ +	+	+	++	+		+		+	+ +			++	
GREAT MIAMI	WAYNE CO	50800030202	ING0322_T1020	WILLIAM CREEK	_	3																		
GREAT MIAMI	WAYNE CO	50800030202	ING0322_T1021	TOWN CREEK		3		$\sqcup T$			$\perp \top$			$\perp \perp \perp$									\bot	
GREAT MIAMI	WAYNE CO	50800030202	ING0322_T1022	MORGAN CREEK	_	3		\vdash	-		+	 	\perp	\vdash			_		_	+			+	
GREAT MIAMI GREAT MIAMI	WAYNE CO WAYNE CO	50800030203 50800030203	ING0323_01 ING0323_T1017	GREENS FORK GREENS FORK - UNNAMED TRIBUTARY		4A 3		\vdash			+	4A	+	+	5B		_		+	+			++	
GREAT MIAMI	WAYNE CO WAYNE CO	50800030203	_	PUP CREEK	_	3		\vdash	+ +	-	+ +	++	+	+ +		\vdash	+		+	+ +			++	
GREAT MIAMI	WAYNE CO	50800030203	ING0323_T1019	GREENS FORK - UNNAMED TRIBUTARY	_	5A					+ +	5A	+			\vdash			+				++	
GREAT MIAMI	WAYNE CO	50800030203	ING0323_T1020	WILLIAMSBURG CREEK	2	5A	3					5A												
GREAT MIAMI	WAYNE CO	50800030203	ING0323_T1021	COLLOR CREEK	_	3		$\sqcup T$			$\perp T$			$\perp \perp \perp$									\bot	
GREAT MIAMI	WAYNE CO	50800030203	ING0323_T1022	PALE RUN	_	3		\vdash	-		+	 	+	+-		\vdash			\perp	+			+	
GREAT MIAMI GREAT MIAMI	WAYNE CO WAYNE CO	50800030204 50800030204	ING0324_01 ING0324_T1001	GREENS FORK OUR RUN	_	4A 3		\vdash			+	4A	+	+	_		_		+	+			++	
GREAT MIAMI	WATINE CO	50000050204	ING0324_T1001	OON WOIN		3		\vdash	+ +	-	+ +	++	+	+ +		\vdash	+		+	+ +			++	
GREAT MIAMI	WAYNE CO	50800030204	ING0324_T1001A	COLLEGE CORNER BRANCH	_	3					+ +	++	+	 						+ +			++	
GREAT MIAMI	WAYNE CO	50800030204	ING0324_T1003	BLACK WATER BRANCH	_	3																		
GREAT MIAMI	WAYNE CO	50800030204		PINHOOK DRAIN	_	3																		
GREAT MIAMI	WAYNE CO	50800030204		FRANKLIN CREEK	_	5A		\vdash	-		+	5A	+	+-		\vdash			\perp	+			+	
GREAT MIAMI GREAT MIAMI	FAYETTE CO FAYETTE CO	50800030205 50800030205	_	WHITEWATER RIVER, WEST FORK SHAKER RUN	_	5A 3		-			++	5A	+	+	5B	\vdash	-		+	+		 	++	

B <i>!</i>	sin coun	TY HYDROLOGIC UNIT CODE	ASSESSMENT UNIT ID	ASSESSMENT UNIT NAME		, cut	de findi	desire in the state of the stat	A SU SU	and July		DESCRIPTION OF THE PROPERTY OF	JED OKIG	24 / 1544		Sed des		LEGICALIAN SECTION SEC		i durié	Studie 2 st	\$\\ \i\\\\\\\\\\\\\\\\\\\\\\\\\\\\\\\\\	den siring		ENFERT OF OFFICE OF THE OFFICE OF THE OFFICE OF THE OFFICE OF THE OFFICE
						aduri ati		STAIL!	GRY S	SHING, PIGHT, CHICK	1 21	DIOXIM DIS		Sept 14	TIL WELL	1/ (01) 1/2/ 101)			\$\\ \	///	//	(Y)	//,	//	
GREAT MIAMI	FAYETTE CO	50800030205	ING0325_T1003	SHAKER RUN - UNNAMED TRIBUTARY	3	3	3	Ĭ,				ĬĬ													
GREAT MIAMI		50800030205	ING0325_T1004	SHAKER RUN - UNNAMED TRIBUTARY	_	3	3					\perp													
GREAT MIAMI		50800030205 O 50800030301	ING0325_T1005	MIXED CREEK NOLANDS FORK	_	5A 4A							5A 4A		_	-	\perp		_				\perp		
GREAT MIAMI			ING0331_01 ING0331_T1010	BOWEN DITCH	_				-	 	+	JA	4A	+	-	+ +	++					+ +	++		+
GREAT MIAMI			ING0331_T1011	CRETE DRAIN	_	-						1 1													†
GREAT MIAMI	RANDOLPH (O 50800030301	ING0331_T1012	KELLY DITCH	2	2	3																		
GREAT MIAMI			ING0331_T1013	NOLANDS FORK - UNNAMED TRIBUTARY	_	4A						+	4A		_										<u> </u>
GREAT MIAMI		50800030301	ING0331_T1014	POLE CREEK SLOW RUN	_	2 2			-		_	+	-	+ +	_	+	-		_			1	\perp		+ +
GREAT MIAMI GREAT MIAMI		50800030301 50800030301	ING0331_T1015 ING0331_T1016	YOUNGS BRANCH	_	4A				+ + +	_	+	4A			+++			-				+++		+
GREAT MIAMI		50800030302	ING0332_02	NOLANDS FORK	2	-	3					\rightarrow	4A												†
GREAT MIAMI	WAYNE CO	50800030302	ING0332_T1011	FOUNTAIN CREEK	2	3	3																		
GREAT MIAMI		50800030302	ING0332_T1012	KNOLLENBERG DITCH	_	3	3					+	_			\perp	\perp								
GREAT MIAMI		50800030303 50800030303	ING0333_01	NOLANDS FORK WEBSTER CREEK	5A 5A	4A 3	3		-	+	_	+	4A	+	5A 5A	++	++		-+	+	+	+	+		+
GREAT MIAMI		50800030303	ING0333_T1012 ING0333_T1013	WEB BRANCH			3		-	+ + +	+	+	+		5A 5A	++	++	\dashv	-+	+	+	+ +	++	+	+
GREAT MIAMI		50800030303	ING0333_T1014	SINGLE CREEK	5A		3				\dashv	+ +	-		5A			\dashv	\dashv	+ +	\dashv	1 1	++	_	
GREAT MIAMI		50800030303	ING0333_T1015	LONG CREEK	5A	3	3								5A										
GREAT MIAMI		50800030303	ING0333_T1016	CAIN DITCH	_		3		<u> </u>						5A										<u> </u>
GREAT MIAMI		50800030303	ING0333_T1017	RICH CREEK	_	3	3					+	_		5A	+	\perp					+			
GREAT MIAMI GREAT MIAMI		50800030303 50800030303	ING0333_T1018 ING0333_T1018A	FORK CREEK FORK CREEK - UNNAMED TRIBUTARY	_	3	3		1	 	+	+	-	+ +	5A	+			-			+ +			+
GREAT MIAMI		50800030303	ING0333_T1018A	NOLANDS FORK-UNNAMED TRIBUTARY	_		3			1 1	+	+ +			5A	1 1						1			
GREAT MIAMI		50800030303	ING0333_T1020	GEPHART DITCH											5A										
GREAT MIAMI		50800030303	ING0333_T1021	CROWN CREEK	_							\perp			5A										
GREAT MIAMI		50800030304	ING0334_01	NOLANDS FORK	2				_	+++	_	+	4A	\perp	_	+						+			
GREAT MIAMI		50800030304 50800030304	ING0334_T1001 ING0334_T1002	COLD RUN SNOW RUN	_				1	 	+	+	-	+ +	-	+			-			+ +			+
GREAT MIAMI	WAYNE CO	50800030304	ING0334_T1002	CENTER RUN	_	5A			1			+ +	5A	1 1		1 1									1
GREAT MIAMI	WAYNE CO	50800030304	ING0334_T1004	POINT RUN	2	5A	2						5A												
GREAT MIAMI		50800030304	ING0334_T1005	BRYANT CREEK	_	5A	_					\perp	5A												
GREAT MIAMI		50800030304	ING0334_T1006	ICE BROOK NOLANDS FORK - UNNAMED TRIBUTARY			3					+	_		_	-	\perp		_				\perp		
GREAT MIAMI GREAT MIAMI		50800030304 50800030304	ING0334_T1007 ING0334_T1008	MIDDLE RUN	_	3					-	+ +	-	1	-	+	++								+
GREAT MIAMI		50800030304	ING0334_T1009	CENTRUM RUN	2				1			+ +	5A	1 1		1 1									1
GREAT MIAMI	WAYNE CO	50800030304	ING0334_T1010	SLEET BROOK	3	3	3																		
GREAT MIAMI		50800030304	ING0334_T1011	NOLANDS FORK - UNNAMED TRIBUTARY	_		3		ļ																<u> </u>
GREAT MIAMI		50800030304	ING0334_T1012	NOLANDS FORK - UNNAMED TRIBUTARY	3		3					+	ГА	+	_	+	\perp					+			
GREAT MIAMI		50800030304 50800030304	ING0334_T1013 ING0334_T1014	CENTRAL RUN WARM RUN		5A 5A	2		1	 	+		5A 5A		-	+ +						+ +			+ + -
GREAT MIAMI		50800030304	ING0334_T1015	NOLANDS FORK - UNNAMED TRIBUTARY	_	3			1	 	+	+ +	5/1	1 1								1			
GREAT MIAMI	FAYETTE CO	50800030103	ING0335_01	NOLANDS FORK	3	4A	2						4A												
GREAT MIAMI		50800030305	ING0335_T1003	BUTLERS CREEK	_	3								\bot		$\perp \top$				\bot \bot		\bot			
GREAT MIAMI		50800030305	ING0335_T1004	BUTLERS CREEK - UNNAMED TRIBUTARY BUTLERS CREEK - UNNAMED TRIBUTARY	_	3			1	++	_	+	-	+	-	\vdash	++	\dashv	-	++	+	+	+		+
GREAT MIAMI		50800030305 50800030305	ING0335_T1005 ING0335_T1006	BUTLERS CREEK - UNNAMED TRIBUTARY BUTLERS CREEK - UNNAMED TRIBUTARY		3			1	+ + +	+	+	+	+	+	++	++	\dashv	+	+	+	+	++	_	+
GREAT MIAMI		50800030305	ING0335_T1007	BUTLERS CREEK - UNNAMED TRIBUTARY		3						+ +		1 1			++		\dashv	+	\top	1 1			
GREAT MIAMI	WAYNE CO	50800030305	ING0335_T1008	BUTLERS CREEK - UNNAMED TRIBUTARY	3	3	3																		
GREAT MIAMI		50800030305	ING0335_T1009	BUTLERS CREEK - UNNAMED TRIBUTARY	_	3				+		+	\perp	\Box	\perp	\Box	\bot	\Box	\bot	\perp	\perp	+	\perp		
GREAT MIAMI		50800030305 50800030305	ING0335_T1010 ING0335_T1011	BUTLERS CREEK - UNNAMED TRIBUTARY BUTLERS CREEK-UNNAMED TRIBUTARY	_	3			-	+	_	+	-	+	-	++	++		-+	+	+	+	+		+
GREAT MIAMI		50800030305	ING0335_11011 ING0335_T1012	NOLANDS FORK - UNNAMED TRIBUTARY	_	3			1	 	+	+ +	-	+	-	+	++	++	+	+ +	+	+ +	+++		+ + -
GREAT MIAMI		50800030303	ING0335_11012	WHITEWATER RIVER	_	2			1	+ + +	\dashv	+	+	1 1	+	5B	++	++	+	+ +	+	+ +	+	_	
GREAT MIAMI		50800030401	ING0341_02	LICK CREEK	2	2	3														工				
GREAT MIAMI		50800030401	ING0341_02A	LICK CREEK - UNNAMED TRIBUTATRY	_	3				\Box				\perp		$oxed{\perp}$	$+$ \top	\dashv		$+ \top$			\bot \bot		
GREAT MIAMI		50800030401	ING0341_03	LICK CREEK	_	3			1	+++		+	-	+	-	\vdash	++	\dashv	-	++	-	+	+		+
GREAT MIAMI		50800030401 50800030401	ING0341_T1008 ING0341_T1009	MUD RUN WHITEWATER RIVER -UNNAMED TRIBUTARY	_	3			1	+ + +	+	+	+	+	+	++	++	\dashv	+	+	+	+	++	-	+
GREAT MIAMI		50800030401	ING0341_T1010	WHITEWATER RIVER - UNNAMED TRIBUTARY		3			1	 	+	+		+ +		+	++	++	-+	+ +	\dashv	+ +	++	-	+ + -
GREAT MIAMI		50800030401	ING0341_T1011	LICK CREEK - UNNAMED TRIBUTARY	_	3																			
GREAT MIAMI		50800030402	ING0342_01	WILLIAMS CREEK	_	3								\bot		$\perp \top$						\bot			
GREAT MIAMI		50800030402	ING0342_T1001	WILLIAMS CREEK - UNNAMED TRIBUTARY		3			1	+++	+	+		+		+	+			++	+	+	\rightarrow		+
GREAT MIAMI		50800030402 50800030402	ING0342_T1002 ING0342_T1003	WILLIAMS CREEK - UNNAMED TRIBUTARY BRUSHY FORK	_	3			1	 	+	+	-	+ +	-	+ +	++		-+	+	+	+ +	++		+ + -
GREAT MIAMI		50800030403	ING0342_11003	WILLIAMS CREEK	_	4A			1	 	\dashv	+ +	4A	+ +		+	\dashv	++	- -	+ +	\dashv	+ +	++	-	

BASIN	COUNTY	HYDROLOGIC UNIT CODE	ASSESSMENT UNIT ID		4		St.	Supprior	at sund	Sound Chile	dig di			Lean Control of the C	greed action	Connection of the last of the				COE PART	*	ST LE ST	SOLIHOI .
GREAT MIAMI GREAT MIAMI	FAYETTE CO	50800030201	ING0343_02	LITTLE WILLIAMS CREEK	2	4A 3	3	\vdash	-	+ +		4/	A			+			+				
GREAT MIAMI	FAYETTE CO FAYETTE CO	50800030403 50800030403	ING0343_T1010 ING0343_T1011	WILLIAMS CREEK-UNNAMED TRIBUTARY WILLIAMS CREEK - UNNAMED TRIBUTARY	3	3	3			+ +	-		+ +		+ +	+ +							+
GREAT MIAMI	FAYETTE CO	50800030403	ING0343_T1011	WILLIAMS CREEK - UNNAMED TRIBUTARY	_	3	3			+ +			+ +			1 1			++				+
GREAT MIAMI	FAYETTE CO	50800030403	ING0343_T1013	WILLIAMS CREEK - UNNAMED TRIBUTARY	3	3	3																
GREAT MIAMI	FAYETTE CO	50800030403	ING0343_T1014	WILLIAMS CREEK - UNNAMED TRIBUTARY	3	3	3												\bot				
GREAT MIAMI	FAYETTE CO	50800030403	ING0343_T1015	WILLIAMS CREEK - UNNAMED TRIBUTARY	3	3	3	\vdash			_		+			+	-		+	_			
GREAT MIAMI GREAT MIAMI	FAYETTE CO FAYETTE CO	50800030403 50800030403	ING0343_T1016 ING0343_T1017	WILLIAMS CREEK - UNNAMED TRIBUTARY WILLIAMS CREEK - UNNAMED TRIBUTARY	3	3	3	\vdash	-	+ +	-		+ +			+ +	- - - 		+				+
GREAT MIAMI	FAYETTE CO	50800030403	ING0343_T1017	LITTLE WILLIAMS CREEK - UNNAMED TRIBUTARY	3	3	3			+ +									++				+
GREAT MIAMI	FAYETTE CO	50800030403	ING0343_T1019	LITTLE WILLIAMS CREEK - UNNAMED TRIBUTARY	3	3	3																
GREAT MIAMI	FAYETTE CO	50800030403	ING0343_T1020	LITTLE WILLIAMS CREEK - UNNAMED TRIBUTARY	3	3	3																
GREAT MIAMI	FAYETTE CO	50800030404	ING0344_01	WHITEWATER RIVER			5B	\vdash							5B				\perp				
GREAT MIAMI GREAT MIAMI	FAYETTE CO FAYETTE CO	50800030404 50800030404	ING0344_T1010 ING0344_T1011	WHITEWATER RIVER-UNNAMED TRIBUTARY WHITEWATER RIVER	3	3	3	\vdash	+	++	+	++	+	-	+-	+	-	\vdash	++	-			+
GREAT MIAMI	FAYETTE CO	50800030404	ING0344_T1011 ING0344 T1012	VILLAGE CREEK			3			++	+		+	_	++-	+	++-		++	-			+
GREAT MIAMI	FAYETTE CO	50800030404	ING0344_T1013	FISHERS CREEK	2		3		\dashv	+ +	\top		+ +			† †			+				+
GREAT MIAMI	FAYETTE CO	50800030404	ING0344_T1014	WHITEWATER RIVER - UNNAMED TRIBUTARY	3	3	3																
GREAT MIAMI	FAYETTE CO	50800030404	ING0344_T1015	WHITEWATER RIVER - UNNAMED TRIBUTARY			3	\sqcup															
GREAT MIAMI	FAYETTE CO	50800030402	_	WILLIAMS CREEK	_	3	_		_	+	_		+	_		+				-			
GREAT MIAMI GREAT MIAMI	FAYETTE CO FAYETTE CO	50800030405 50800030403	ING0345_T1001 ING0345_T1002	FALL CREEK WHITEWATER RIVER - UNNAMED TRIBUTARY	3	-	3	\vdash	-	+	+	 	+		+ + -	+		-	+	-			+
GREAT MIAMI	FAYETTE CO	50800030405	ING0345_T1003	POT CREEK	3		3			+ +			1 1		1 1	1 1							+
GREAT MIAMI	FAYETTE CO	50800030405	ING0345_T1004	WILSON CREEK	2	3	3									1 1			1 1				
GREAT MIAMI	FAYETTE CO	50800030406	ING0346_01	GARRISON CREEK, SOUTH BRANCH	2	2	3																
GREAT MIAMI	FAYETTE CO	50800030406	ING0346_02	GARRISON CREEK, NORTH BRANCH	2	2	3	\vdash											\perp				
GREAT MIAMI GREAT MIAMI	FAYETTE CO FAYETTE CO	50800030406 50800030406	ING0346_03 ING0346_T1002	GARRISON CREEK GARRISON CREEK, SOUTH BRANCH - UNNAMED TRIBUTARY	3	3	3	\vdash		+ +	-		+ +			+			+				
GREAT MIAMI	FAYETTE CO	50800030406	ING0346_T1002	GARRISON CREEK, SOUTH BRANCH - UNNAMED TRIBUTARY	3	3	3	\vdash	_		+		+++			+	+++		++	-			+
GREAT MIAMI	FAYETTE CO	50800030406	ING0346_T1003A	GARRISON CREEK, SOUTH BRANCH - UNNAMED TRIBUTARY	3	3	3																
GREAT MIAMI	FAYETTE CO	50800030406	ING0346_T1004	OWL CREEK	2	2	3																
GREAT MIAMI	FAYETTE CO	50800030406	ING0346_T1005	GARRISON CREEK, SOUTH BRANCH - UNNAMED TRIBUTARY	3	3	3			\perp	_					\perp			+				
GREAT MIAMI GREAT MIAMI	FAYETTE CO FAYETTE CO	50800030406 50800030406	ING0346_T1006 ING0346_T1007	GARRISON CREEK, NORTH BRANCH - UNNAMED TRIBUTARY GARRISON CREEK, NORTH BRANCH - UNNAMED TRIBUTARY	3	3	3	\vdash		+ +	-		+ +			+			+				
GREAT MIAMI	FAYETTE CO	50800030406	ING0346_T1007	GARRISON CREEK - UNNAMED TRIBUTARY	3	3	3	\vdash	_	+ +	+		+++			+	+++		++	-			+
GREAT MIAMI	FAYETTE CO	50800030406	ING0346_T1009	GARRSION CREEK - UNNAMED TRIBUTARY	3	3	3									1 1			1 1				
GREAT MIAMI	FAYETTE CO	50800030407	ING0347_02	SANES CREEK	2	3	3																
GREAT MIAMI	FRANKLIN CO	50800030407	ING0347_03	SANES CREEK	2	3	3	\vdash											\perp				
GREAT MIAMI GREAT MIAMI	FAYETTE CO FAYETTE CO	50800030407 50800030407	ING0347_T1001 ING0347_T1002	SANES CREEK - UNNAMED TRIBUTARY SANES CREEK - UNNAMED TRIBUTARY	3	3	3	\vdash		+ +	-		+ +			+			+				
GREAT MIAMI	FAYETTE CO	50800030407	ING0347_T1002	SANES CREEK - UNNAMED TRIBUTARY	_	3	-	\vdash	_	+ +	+		+++			+	+++		++	-			+
GREAT MIAMI	FRANKLIN CO	50800030407	_	SANES CREEK - UNNAMED TRIBUTARY	_	3																	
GREAT MIAMI	FRANKLIN CO	50800030407	ING0347_T1005	DRY BRANCH	_	3																	
GREAT MIAMI	FRANKLIN CO	50800030407	_	LITTLE SANES CREEK	_	3			\perp	\perp			\perp			\perp			\perp				\perp
GREAT MIAMI	FAYETTE CO	50800030408	ING0348_01	WHITEWATER RIVER	_	2 5		\vdash	-+	+		\vdash	+	-	+	+	5B 5B		+	-			+
GREAT MIAMI GREAT MIAMI	FRANKLIN CO FRANKLIN CO	50800030408 50800030408	ING0348_02 ING0348_02A	WHITEWATER RIVER WHITEWATER RIVER- UNNAMED TRIBUTARY	_	3			+	+ +	+	 	+	-	+ +	+	2B		+ +	-			+
GREAT MIAMI	FRANKLIN CO	50800030408	ING0348_03	WHITEWATER RIVER WHITEWATER RIVER	_	2 5		 		+ +	1		+ +	-		+ +	5B		+				+
GREAT MIAMI	FRANKLIN CO	50800030408	ING0348_04	WHITEWATER CANAL	2	5A	3					5/	A										
GREAT MIAMI	FAYETTE CO	50800030408	ING0348_T1001	WHITEWATER RIVER - UNNAMED TRIBUTARY	_	3		igspace		$\perp \top$			$\perp \Box$			$\downarrow \downarrow \uparrow$			$\perp \perp$				
GREAT MIAMI	FAYETTE CO	50800030408	ING0348_T1001A	WHITEWATER RIVER - UNNAMED TRIBUTARY	_	3	_	-		+	_	\vdash	+		+	+	-		+				1
GREAT MIAMI GREAT MIAMI	FAYETTE CO	50800030408	ING0348_T1002 ING0348_T1003	BEAR CREEK	_	3 4A		\vdash		++	-	4/	_		+	+			++	-			+
GREAT MIAMI	FRANKLIN CO	50800030408	ING0348_T1003	SAYERS BRANCH	_	3 3		 	-+	+ +	+	1 4	` 	_	+ + -	+ +	- - -	 	+	+			+
GREAT MIAMI	FRANKLIN CO	50800030408	ING0348_T1005	WHITEWATER RIVER-UNNAMED TRIBUTARY	_	3	_	 		+ +	\vdash		+ +	_		† †	 		+				
GREAT MIAMI	FRANKLIN CO	50800030408	ING0348_T1006	WHITEWATER RIVER - UNNAMED TRIBUTARY	3	3	3																
GREAT MIAMI	FRANKLIN CO	50800030408	ING0348_T1007	SILLIMANS CREEK	_	3				\perp			\perp			1]	\bot		\bot				\perp
GREAT MIAMI	FRANKLIN CO	50800030408	ING0348_T1008	WHITEWATER RIVER - UNNAMED TRIBUTARY	_	3		\vdash	-+	+		 	,		+	+	-		+	-			+
GREAT MIAMI GREAT MIAMI	DECATUR CO DECATUR CO	50800030501 50800030501	ING0351_01 ING0351 T1001	SALT CREEK SALT CREEK - UNNAMED TRIBUTARY	_	4A 4A		 	+	+ +	+	4/		-	+ +	+	- - 		+ +	-			+
GREAT MIAMI	DECATUR CO	50800030501	ING0351_T1001	SALT CREEK - UNNAMED TRIBUTARY	_	4A	_		+	+ +		4/				+	- - -		+ +	+			+
GREAT MIAMI	DECATUR CO	50800030501	ING0351_T1003	SALT CREEK - UNNAMED TRIBUTARY	_	4A						4/											
GREAT MIAMI	DECATUR CO	50800030501	ING0352_01	SALT CREEK	_	4A						5A 4/	A	5A		5A			\bot \top				
GREAT MIAMI	FRANKLIN CO	50800030501	ING0352_01A	SALT CREEK - UNNAMED TRIBUTARY	_	3		-		+	+		+		+	+	-		+	-			+
GREAT MIAMI GREAT MIAMI	DECATUR CO DECATUR CO	50800030502 50800030502	ING0352_T1001 ING0352_T1002	SALT CREEK - UNNAMED TRIBUTARY SALT CREEK - UNNAMED TRIBUTARY	_	4A 4A		\vdash	-+	+ +	+	4/		-+	+ + -	+		\vdash	+	+			+

BASIN	COUNTY	HYDROLOGIC UNIT CODE	ASSESSMENT UNIT ID	ASSESSMENT UNIT NAME		ATICIPE	\$\\\\\\\\\\\\\\\\\\\\\\\\\\\\\\\\\\\\\	argur s	June diss				danit, siti	Jule 18	SCHOOL SC		STORY OF STORY	A SHISHE	SE INTERIOR	1 2 1 2 1 2 1 2 1 2 1 2 1 2 1 2 1 2 1 2	gudis iš	RILL STORY		, und
					PG/		12/ 12/ 42/			9/ 40/	\ 8 ² / ·	&/ &/	HR.	14/ 4	5/50/ X	\$\\\@\\	01) 48/				//	//		
GREAT MIAMI	DECATUR CO	50800030502	ING0352_T1003	RIGHTHAND FORK SALT CREEK		4A 4A	2	+	_	+	4A 4A		5A	١	_		+			+ +	-		-	
GREAT MIAMI GREAT MIAMI	DECATUR CO DECATUR CO	50800030502 50800030502	ING0352_T1004 ING0352_T1005	RIGHTHAND FORK SALT CREEK - UNNAMED TRIBUTARY RIGHTAND FORK SALT CREEK - UNNAMED TRIBUTARY		4A 4A	3	+ +	_	+ +	44		-	+ +				+ +		++-			-	
OHIO TRIBUTARIES	SPENCER CO	51402010908	INE0198_T1026	LITTLE PIGEON CREEK, EAST FORK - UNNAMED TRIBUTARY			3			1 1		`	40	:										
GREAT MIAMI	FRANKLIN CO	50800030502	ING0352_T1007	SALT CREEK - UNNAMED TRIBUTARY	_	3	3																	
GREAT MIAMI	FRANKLIN CO	50800030502	ING0352_T1008	SALT CREEK - UNNAMED TRIBUTARY	_	3	3	\perp		\perp		+					\perp	\perp		\perp				
GREAT MIAMI GREAT MIAMI	FRANKLIN CO FRANKLIN CO	50800030502 50800030502	ING0352_T1009 ING0352_T1010	SALT CREEK - UNNAMED TRIBUTARY HAMBURG BRANCH		3	3	+ +		+	_	+	_	+			+++			+ +	+ +		-	
GREAT MIAMI	FRANKLIN CO	50800030502	ING0352_T1010	SALT CREEK - UNNAMED TRIBUTARY	3	3	3			+ +		+ +	-	+						+ + -			+	
GREAT MIAMI	RUSH CO	50800030503	ING0353_01	BULL FORK	5A	4A	3				5A 4A	Α .												-
GREAT MIAMI	FRANKLIN CO	50800030503	ING0353_02	BULL FORK		4A	3				2 4A	A												
GREAT MIAMI	FRANKLIN CO	50800030503	ING0353_02A	BULL FORK - UNNAMED TRIBUTARY	3	3	3	+		+		+		\perp			+			+	-			
GREAT MIAMI GREAT MIAMI	FRANKLIN CO RUSH CO	50800030503 50800030503	ING0353_T1001 ING0353_T1002	BULL FORK - UNNAMED TRIBUTARY BULL FORK - UNNAMED TRIBUTARY		_	3	++	-	++	4A 4A		_	+	+	 	+	+	 	+ +	+ +	+	+	
GREAT MIAMI	DECATUR CO	50800030503	ING0353_T1002	BULL FORK - UNNAMED TRIBUTARY			3	+		+ +	44		\neg	+ +			+	+ +				++	+	
GREAT MIAMI	DECATUR CO	50800030503	ING0353_T1004	BULL FORK - UNNAMED TRIBUTARY			3				4.4													
GREAT MIAMI	FRANKLIN CO	50800030503	ING0353_T1005	BULL FORK - UNNAMED TRIBUTARY			3	\Box		\perp	4.4	A		\perp		$oxed{\Box}$	\perp	\perp		1		\perp		
GREAT MIAMI GREAT MIAMI	FRANKLIN CO FRANKLIN CO	50800030503 50800030503	ING0353_T1006 ING0353_T1007	LONG BRANCH BULL FORK - UNNAMED TRIBUTARY	3		3	++	_	++	44	. - 	_	+		\vdash	+	+		+-	+	+	+	
GREAT MIAMI	FRANKLIN CO	50800030503	ING0353_T1007	BULL FORK - UNNAMED TRIBUTARY		3		+ +	\dashv	+	44	` 		+		 	+	+		+ +		+ +	+	
GREAT MIAMI	FRANKLIN CO	50800030504	ING0354_01	LITTLE SALT CREEK			3																	
GREAT MIAMI	FRANKLIN CO	50800030504	ING0354_02	LITTLE SALT CREEK		4A	3				4.4	A												
GREAT MIAMI	FRANKLIN CO	50800030504	ING0354_T1001	LITTLE SALT CREEK - UNNAMED TRIBUTARY		<u> </u>	3	-		+		++	_	+				_						
GREAT MIAMI GREAT MIAMI	FRANKLIN CO FRANKLIN CO	50800030504 50800030504	ING0354_T1002 ING0354_T1003	LITTLE SALT CREEK, SOUTH FORK LITTLE SALT CREEK, SOUTH FORK			3	+ +	_	+	4A 4A		_	+			+++			+ +	+ +		+	
GREAT MIAMI	FRANKLIN CO	50800030504	ING0354_T1003	LITTLE SALT CREEK, SOUTH FORK - UNNAMED TRIBUTARY		4A	3			+ +	44									+ + -	1 1		+	-
GREAT MIAMI	FRANKLIN CO	50800030504	ING0354_T1005	LITTLE SALT CREEK, SOUTH FORK - UNNAMED TRIBUTARY	3	3	3																	
GREAT MIAMI	FRANKLIN CO	50800030505	ING0355_01	SALT CREEK		_	3			\perp	4.4			\perp										
GREAT MIAMI	FRANKLIN CO	50800030505	ING0355_T1001	HARVEY BRANCH			3	+		+	4A 4A		5A				+			+	-		\rightarrow	
GREAT MIAMI GREAT MIAMI	FRANKLIN CO FRANKLIN CO	50800030505 50800030505	ING0355_T1002 ING0355_T1003	HARVEY BRANCH HARVEY BRANCH - UNNAMED TRIBUTARY		4A 4A	3	 		+ +	44		5A	\			+ +	+ +		+ + -			_	
GREAT MIAMI	FRANKLIN CO	50800030505	ING0355_T1004	BACHELORS RUN			3			1 1	44		5A	\										
GREAT MIAMI	FRANKLIN CO	50800030505	ING0355_T1005	MARLIN BRANCH	3	3	3																	
GREAT MIAMI	FRANKLIN CO	50800030505	ING0355_T1006	FREMONT BRANCH		_	3	-		+			_	+				_						
GREAT MIAMI GREAT MIAMI	FRANKLIN CO FRANKLIN CO	50800030505 50800030505	ING0355_T1007 ING0355_T1008	DODSON BRANCH WHISTLE CREEK		3	3	+ +	-	+ +	-	+	-				+			+ + -	+ +		-	
GREAT MIAMI	FRANKLIN CO	50800030505	ING0355_T1009	SALT CREEK - UNNAMED TRIBUTARY			3			1 1		+ +								+ +			+	
GREAT MIAMI	FRANKLIN CO	50800030505	ING0355_T1010	SALT CREEK - UNNAMED TRIBUTARY	3	3	3																	
GREAT MIAMI	DEARBORN CO	50800030601	ING0361_02	PIPE CREEK		_	3	\perp		\perp	4.4						\perp							
GREAT MIAMI GREAT MIAMI	RIPLEY CO RIPLEY CO	50800030601 50800030601		PIPE CREEK - UNNAMED TRIBUTARY PIPE CREEK - UNNAMED TRIBUTARY	3		3	-		+++	4A 4A		_	+				+		++-				
GREAT MIAMI	RIPLEY CO	50800030601	ING0361_T1004	PIPE CREEK - UNNAMED TRIBUTARY	3	_				+ +	44									+ + -	1 1		+	-
GREAT MIAMI	RIPLEY CO	50800030601	_	PIPE CREEK - UNNAMED TRIBUTARY	3	_																		-
GREAT MIAMI	RIPLEY CO	50800030601	ING0361_T1005B	PIPE CREEK - UNNAMED TRIBUTARY	3	_																		
GREAT MIAMI	BIDI EV CO	E0800030604	ING0361_T1005C	DIDE CREEK LININAMED TRIPLITARY	3	_		\vdash		++	4.	+		+		\vdash	++	+		+	+	++	+	
GREAT MIAMI GREAT MIAMI	RIPLEY CO RIPLEY CO	50800030601 50800030601	ING0361_T1006 ING0361_T1006A	PIPE CREEK - UNNAMED TRIBUTARY PIPE CREEK - UNNAMED TRIBUTARY	3	_		++	\dashv	++	4A 4A		_	+	-	 	++-	+		+ +	+ +	++	+	
GREAT MIAMI	RIPLEY CO	50800030601	ING0361_T1007	PIPE CREEK - UNNAMED TRIBUTARY	3	_				+	44			1 1			++			+ +		++	+	
GREAT MIAMI	RIPLEY CO	50800030601	ING0361_T1008	PIPE CREEK - UNNAMED TRIBUTARY	3						4.4													
GREAT MIAMI	FRANKLIN CO	50800030601	ING0361_T1009	PIPE CREEK - UNNAMED TRIBUTARY	3	_		\Box		\perp	4.4	A		\perp		$oxed{\Box}$	\perp	\perp		1		\perp		
GREAT MIAMI GREAT MIAMI	FRANKLIN CO FRANKLIN CO	50800030602 50800030602	ING0362_02 ING0362_02A	CLEAR FORK CLEAR CREEK - UNNAMED TRIBUTARY	3	_		+	-	++	44	. 		+	$\overline{}$	\vdash	++	+		+	+ +	+	+	
GREAT MIAMI	FRANKLIN CO	30000030002	ING0362_02A ING0362_T1002	CLEAR CREEK - UNNAMED TRIBUTARY CLEAR CREEK - UNNAMED TRIBUTARY	3			+ +	\dashv	+	44			+		 	+	+		+ +		+ +	+	
GREAT MIAMI	RIPLEY CO	50800030602	ING0362_T1003	CLEAR CREEK - UNNAMED TRIBUTARY	3	4A	3				44													
GREAT MIAMI	FRANKLIN CO	50800030602	ING0362_T1004	CLEAR CREEK - UNNAMED TRIBUTARY	3	_				\Box	4.4	Α												
GREAT MIAMI	FRANKLIN CO FRANKLIN CO	50800030602 50800030602	ING0362_T1005	CLEAR CREEK - UNNAMED TRIBUTARY CLEAR CREEK - UNNAMED TRIBUTARY	3	_		\vdash	_	++		+		+		\vdash	++	+		+	+	++	+	
GREAT MIAMI GREAT MIAMI	FAYETTE CO	50800030602	ING0362_T1006 ING0363 01	DUCK CREEK - UNNAMED TRIBUTARY	2	3 4A		++	+	++	4.4	. 	-	+	-	 	++	+		+ +	+ +	+	+	
GREAT MIAMI	FRANKLIN CO	50800030603	ING0363_01	DUCK CREEK	2	_				+	4/		\neg	+			+ +			+ +		++	+	
GREAT MIAMI	FAYETTE CO	50800030603	ING0363_T1001	DUCK CREEK - UNNAMED TRIBUTARY		4A					4.4													
GREAT MIAMI	FRANKLIN CO	50800030603	ING0363_T1002	DUCK CREEK - UNNAMED TRIBUTARY	3	_		$oxed{\Box}$		+ I	4.4			\perp			$+ \top$	\perp		\bot	$\perp \perp \Gamma$	$+ \top$	\bot	
GREAT MIAMI GREAT MIAMI	FRANKLIN CO FRANKLIN CO	50800030603 50800030603	ING0363_T1003 ING0363_T1004	DUCK CREEK - UNNAMED TRIBUTARY DUCK CREEK - UNNAMED TRIBUTARY	3	4A		++	-	++	4A 4A			+	-+	\vdash	++	+		+	+ +	+	-	
GREAT MIAMI	FRANKLIN CO	50800030603	ING0363_11004 ING0363_T1005	DUCK CREEK - UNNAMED TRIBUTARY DUCK CREEK - UNNAMED TRIBUTARY	3	_		++	-	++	44		_	+	+	 	+	+	 	+ +	+ +	+	+	
GREAT MIAMI	FRANKLIN CO	50800030603	ING0363_T1005	DUCK CREEK - UNNAMED TRIBUTARY	3	_				 +	44			1										
GREAT MIAMI	FRANKLIN CO	50800030603	ING0363_T1007	DUCK CREEK - UNNAMED TRIBUTARY	3	4A	3				44	Α												

BASIN	COUNTY	HYDROLOGIC UNIT CODE	ASSESSMENT UNIT ID	ASSESSMENT UNIT NAME		SCHILL SECTION	A STATE OF CO	St. John St.	a sugget	A STATE OF S	Sel so			audi au	A STATE OF THE STA	Solved Solved	CALLEST STATES OF STATES O	Julie J		Stelle Str	4 4 1 2 2 1 1 1 1 1 1 1 1 1 1 1 1 1 1 1	Set to little to	garige distribution
GREAT MIAMI	FRANKLIN CO	50800030603	ING0363_T1008	JIM RUN	2	4A	3					4A		\perp									
GREAT MIAMI	FRANKLIN CO	50800030603	ING0363_T1009	DUCK CREEK - UNNAMED TRIBUTARY	2		3				+++	4A 4A	_	+	_	-		+++		_	+ + + +		
GREAT MIAMI GREAT MIAMI	FRANKLIN CO FRANKLIN CO	50800030603 50800030604	ING0363_T1010 ING0364_01	LITTLE DUCK CREEK PIPE CREEK	2		3				+ +	4A 4A		+ +	_			+ +			 		
GREAT MIAMI	TRANKLIN CO	50800030604	ING0364_02	PIPE CREEK	2		3				+ +	4A		+ +							1 1 1 1		
GREAT MIAMI	FRANKLIN CO	50800030604	ING0364_T1001	PIPE CREEK - UNNAMED TRIBUTARY	3	4A	3					4A											
GREAT MIAMI	FRANKLIN CO	50800030604	ING0364_T1002	RUSSELL BRANCH	3	4A	3					4A											
GREAT MIAMI	FRANKLIN CO	50800030604	ING0364_T1003	WALNUT FORK	2	4A	3					4A											
GREAT MIAMI	FRANKLIN CO	50800030604	ING0364_T1004	INDIAN CREEK	3	3	3				\perp			\perp		\vdash		\perp					
GREAT MIAMI GREAT MIAMI	FRANKLIN CO	50800030604	ING0364_T1005	DEER CREEK	2	3	3				+		_	+		\vdash		+ +					
GREAT MIAMI	FRANKLIN CO FRANKLIN CO	50800030604 50800030604	ING0364_T1006 ING0364_T1007	TRACE BRANCH PIPE CREEK - UNNAMED TRIBUTARY	3		3							+++				+++			 		
GREAT MIAMI	FRANKLIN CO	50800030604	_	SILVER CREEK	3		3				1 1			1 1							1 1 1 1		
GREAT MIAMI	FRANKLIN CO	50800030605	ING0365_01	WHITEWATER RIVER	2		2																
GREAT MIAMI	FRANKLIN CO	50800030605	ING0365_02	WHITEWATER CANAL	5A	4A	3					4A		5A									
GREAT MIAMI	FRANKLIN CO	50800030605	_	WHITEWATER RIVER - UNNAMED TRIBUTARY	3		3																
GREAT MIAMI	FRANKLIN CO	50800030605	ING0365_T1002	SNAIL CREEK	3		3			\perp	\perp	\bot		\perp	-	igsquare	\perp	\bot			\bot \bot \bot \bot		
GREAT MIAMI	FRANKLIN CO	50800030605	ING0365_T1003	MCCARTY'S RUN	5A						\perp	4A		5A		\vdash							
GREAT MIAMI	FRANKLIN CO	50800030605	ING0365_T1004	BUTLERS RUN	3	3					+		_	+		\vdash		+ +					
GREAT MIAMI GREAT MIAMI	FRANKLIN CO FRANKLIN CO	50800030605 50800030605	ING0365_T1005 ING0365_T1006	WHITEWATER CANAL - UNNAMED TRIBUTARY WHITEWATER CANAL - UNNAMED TRIBUTARY	3		3				+ +	+++		+ +			+++	+				+	
GREAT MIAMI	TRANKLIN CO	50800030605	ING0365_T1007	GOOSE CREEK	3		3				1 1			+ +									
GREAT MIAMI	FRANKLIN CO	50800030605	ING0365_T1008	YELLOW BANK CREEK	3		2																
GREAT MIAMI	FRANKLIN CO	50800030605	ING0365_T1009	WHITEWATER CANAL - UNNAMED TRIBUTARY	3	3	3																
GREAT MIAMI	WAYNE CO	50800030701	ING0371_01	WHITEWATER RIVER, MIDDLE FORK OF EAST FORK	2	3	2																
GREAT MIAMI	RANDOLPH CO	50800030701	ING0371_T1001	HORN DITCH	3		3				\perp			\perp		\vdash		\perp					
GREAT MIAMI		50800030701	ING0371_T1002	WHITEWATER RIVER, MIDDLE FORK OF EAST FORK - UNNAMED TRIBUTA	3		3														++++		
GREAT MIAMI GREAT MIAMI	WAYNE CO	50800030701 50800030701	ING0371_T1003	WHITEWATER RIVER, MIDDLE FORK OF EAST FORK - UNNAMED TRIBUTA GRAY BROOK	3	3	3				+++		_	+	_	-		+		_	+ + + +		
GREAT MIAMI	WAYNE CO WAYNE CO	50800030701	ING0371_T1004 ING0371 T1005	WHITEWATER RIVER, MIDDLE FORK OF EAST FORK - UNNAMED TRIBUTA	3	3	3							+++				+++			 		
GREAT MIAMI	WAYNE CO	50800030701	ING0371_T1005	BETHEL CREEK	3		3				1 1			1 1							1 1 1 1		
GREAT MIAMI	WAYNE CO	50800030701	ING0371_T1007	WHITE CREEK	3	3	3																
GREAT MIAMI	WAYNE CO	50800030701	ING0371_T1008	MIDDLE BROOK	3	3	3																
GREAT MIAMI	WAYNE CO	50800030703	ING0373_01	MIDDLE FORK EAST FORK WHITEWATER RIVER (UPSTREAM)	2		2					4A											
GREAT MIAMI	WAYNE CO	50800030703	ING0373_01A	BORO BROOK	3	3	3				+			+	_	\vdash		+					
GREAT MIAMI GREAT MIAMI	WAYNE CO WAYNE CO	50800030703 50800030703	ING0373_02 ING0373_02A	MIDDLE FORK EAST FORK WHITEWATER RIVER (DOWNSTREAM) WHITEWATER RIVER, MIDDLE FORK OF EAST FORK - UNNAMED TRIBUTA	3	4A 3	2				+++	4A	_	+	_	-		+		_	+ + + +		
GREAT MIAMI	WAYNE CO	50800030703	ING0373_02A	WHITEWATER RIVER, MIDDLE FORK OF EAST FORK - UNIVARIED TRIBUTARY	3		3							+++				+++			 		
GREAT MIAMI	WAYNE CO	50800030703	ING0373_02C	WHITEWATER RIVER, MIDDLE FORK OF EAST FORK-UNNAMED TRIBUTARY	3		3																
GREAT MIAMI	WAYNE CO	50800030703	ING0373_T1013	MUD CREEK (OHIO)	3	3	3																
GREAT MIAMI	WAYNE CO	50800030703		EVANS CREEK		3																	
GREAT MIAMI	WAYNE CO	50800030703	_	MIDDLE FORK EAST FORK WHITEWATER RIVER-UNNAMED TRIBUTARIES		3																	
GREAT MIAMI	WAYNE CO	50800030703	_	WHITEWATER RIVER, MIDDLE FORK OF EAST FORK-UNNAMED TRIBUTARY		3															++++		
GREAT MIAMI GREAT MIAMI	WAYNE CO WAYNE CO	50800030703 50800030703		WHITEWATER RIVER, MIDDLE FORK OF EAST FORK - UNNAMED TRIBUTARY MIDDLE FORK EAST FORK WHITEWATER RIVER-UNNAMED TRIBUTARY		3			\vdash	+	+	+	_	+	-	\vdash	++	+	+	+	+ + + +	+	
GREAT MIAMI	WAYNE CO	50800030703	ING0373_11018	WHITEWATER RIVER, EAST FORK		3			- -	+	+	+	+	+	-	\vdash	++	++		+	 		
GREAT MIAMI	WAYNE CO	50800030704	ING0374_T1008	WHITEWATER RIVER, EAST FORK - UNNAMED TRIBUTARY	_	3				+	+	++		+			+	+		\neg	 		
GREAT MIAMI	WAYNE CO	50800030704	ING0374_T1009	WHITEWATER RIVER, EAST FORK - UNNAMED TRIBUTARY	_	3																	
GREAT MIAMI	WAYNE CO	50800030704	ING0374_T1010	WHITEWATER RIVER, EAST FORK - UNNAMED TRIBUTARY	_	3																	
GREAT MIAMI	WAYNE CO	50800030704	ING0374_T1011	WHITEWATER RIVER, EAST FORK - UNNAMED TRIBUTARY	_	3				+	+	\dashv		+	\perp	$\vdash \vdash$	\perp	+	\perp		+	\perp	
GREAT MIAMI	WAYNE CO	50800030704		WHITEWATER RIVER, EAST FORK - UNNAMED TRIBUTARY		3				+	+	- . 		+	-	\vdash	+	++	+	_	+	+	
GREAT MIAMI GREAT MIAMI	WAYNE CO WAYNE CO	50800030705 50800030705	ING0375_02 ING0375_03	WHITEWATER RIVER, WEST FORK OF EAST FORK WHITEWATER RIVER, WEST FORK OF EAST FORK (RICHMOND, IN)		4A 3				+	+	4A		+	+	\vdash	+	+	+	+	+ + + +		
GREAT MIAMI	WAYNE CO WAYNE CO	50800030705		ADDLEMAN DITCH		3				+	+	++	+	+	+	\vdash	++	+	++	+	+ + + +	+	
GREAT MIAMI	WAYNE CO	50800030705	ING0375_T1011	VERNON BROOK	_	3				+ +	+ +	++	+	+ +	_	\vdash		+ +	+	+	 		
GREAT MIAMI	WAYNE CO	50800030705	ING0375_T1013	LAND DRAIN		3																	
GREAT MIAMI	WAYNE CO	50800030705	ING0375_T1013A	LAND DRAIN - UNNAMED TRIBUTARY	3	3	2																
GREAT MIAMI	WAYNE CO	50800030705	ING0375_T1014	TREE BROOK		3				\perp	\perp	\bot		\perp	-	igsquare	\perp	\bot			\bot \bot \bot \bot	\perp	
GREAT MIAMI	WAYNE CO	50800030705	ING0375_T1015	CHESTER CREEK		3				+	+	\rightarrow		+	-	\vdash	+	+		\perp	+		
GREAT MIAMI GREAT MIAMI	WAYNE CO WAYNE CO	50800030705 50800030705	ING0375_T1016	FARM CREEK		3				+	+	+		+	+	\vdash	++	+	+	+	+ + + +		
GREAT MIAMI	WAYNE CO WAYNE CO	50800030705	ING0375_T1017 ING0375_T1018	WHITEWATER RIVER, WEST FORK OF EAST FORK - UNNAMED TRIBUTARY WHITEWATER RIVER, WEST FORK OF EAST FORK - UNNAMED TRIBUTARY	_	3				+	+	++	+	+	+	\vdash	++	+	++	+	+ + + +	+-	
GREAT MIAMI	WAYNE CO	50800030705	_	WHITEWATER RIVER, WEST FORK OF EAST FORK - UNNAMED TRIBUTARY	_	3				++	+ +	++	+	+ +	 	\vdash		+ +	+	+	 		
GREAT MIAMI	WAYNE CO	50800030706	ING0376_01	LICK CREEK	_	3				1	1 1			1 1	\neg			1 1		1	 		
GREAT MIAMI	WAYNE CO	50800030706	ING0376_01A	LICK CREEK - UNNAMED TRIBUTARY		3																	
GREAT MIAMI	WAYNE CO	50800030706	ING0376_02	LICK CREEK	2	5A	3					5A											

BASIN	COUNTY	HYDROLOGIC UNIT CODE	ASSESSMENT UNIT ID	ASSESSMENT UNIT NAME		Selection of the select
GREAT MIAMI	WAYNE CO	50800030706	ING0376_T1001	CLEAR CREEK	3 3 3 3	
GREAT MIAMI GREAT MIAMI	WAYNE CO WAYNE CO	50800030706 50800030706	ING0376_T1002 ING0376_T1003	LICK CREEK-UNNAMED TRIBUTARY LICK CREEK-UNNAMED TRIBUTARY	3 3 3 3	
GREAT MIAMI	WAYNE CO	50800030707	ING0370_11003	WHITEWATER RIVER, EAST FORK	2 5A 5B 5A 5B	
GREAT MIAMI	WAYNE CO	50800030707	ING0377_03	WHITEWATER RIVER, EAST FORK	2 5A 5B 5A 5B	
GREAT MIAMI	WAYNE CO	50800030707	ING0377_T1004	WHITEWATER RIVER, WEST FORK - UNNAMED TRIBUTARY	3 3 3	
GREAT MIAMI	WAYNE CO	50800030707	ING0377_T1005	WHITEWATER RIVER, WEST FORK - UNNAMED TRIBUTARY	3 3 3	
GREAT MIAMI	WAYNE CO	50800030707	ING0377_T1006	WHITEWATER RIVER, WEST FORK - UNNAMED TRIBUTARY	2 3 58 58	
GREAT MIAMI	WAYNE CO	50800030707	ING0377_T1006A	WHITEWATER RIVER, WEST FORK - UNNAMED TRIBUTARY	2 3 5B 5B 5B	
GREAT MIAMI GREAT MIAMI	WAYNE CO WAYNE CO	50800030707 50800030707	ING0377_T1007 ING0377_T1008	SHORT CREEK WHITEWATER RIVER, WEST FORK - UNNAMED TRIBUTARY	2 3 5B 5B 5B 5B	
GREAT MIAMI	WAYNE CO	50800030707	ING0377_11008	ELKHORN CREEK	3 3 3 3	
GREAT MIAMI	WAYNE CO	50800030708	ING0378_02	ELKHORN CREEK	2 4A 3 4A	
GREAT MIAMI	WAYNE CO	50800030708	ING0378 T1010	ELKHORN CREEK-UNNAMED TRIBUTARY	3 3 3	
GREAT MIAMI	WAYNE CO	50800030708	ING0378_T1011	ELKHORN CREEK-UNNAMED TRIBUTARY	3 3 3	
GREAT MIAMI	WAYNE CO	50800030708	ING0378_T1012	ELKHORN CREEK-UNNAMED TRIBUTARY	3 3 3	
GREAT MIAMI	WAYNE CO	50800030708	ING0378_T1013	TEA CREEK	3 3 3	
GREAT MIAMI	WAYNE CO	50800030708	ING0378_T1014	BOSTON CREEK	2 3 3	
GREAT MIAMI	WAYNE CO	50800030708	ING0378_T1015	ELKHORN CREEK - UNNAMED TRIBUTARY	3 3 3 3	
GREAT MIAMI GREAT MIAMI	WAYNE CO WAYNE CO	50800030708 50800030709	ING0378_T1016 ING0379_01	ELKHORN CREEK-UNNAMED TRIBUTARY WHITEWATER RIVER, EAST FORK	2 5A 2 5A 2	
GREAT MIAMI	WAYNE CO	50800030709	ING0379_T1015	WHITE RIVER, EAST FORK-UNNAMED TRIBUTARY	2 4A 3 4A	
GREAT MIAMI	WAYNE CO	50800030709	ING0379_T1016	WHITE RIVER, EAST FORK-UNNAMED TRIBUTARY	3 3 3 3	
GREAT MIAMI	WAYNE CO	50800030709	ING0379_T1017	WHITEWATER RIVER, EAST FORK - UNNAMED TRIBUTARY	3 3 3	
GREAT MIAMI	WAYNE CO	50800030709	ING0379_T1018	WHITE RIVER, EAST FORK-UNNAMED TRIBUTARY	3 3 3	
GREAT MIAMI	WAYNE CO	50800030709	ING0379_T1019	WHITE RIVER, EAST FORK-UNNAMED TRIBUTARY	3 3 3	
GREAT MIAMI	UNION CO	50800030709	ING0379_T1020	SMITH CREEK	3 3 3	
GREAT MIAMI	WAYNE CO	50800030709	ING0379_T1021	WHITE RIVER, EAST FORK-UNNAMED TRIBUTARY	3 3 3	
GREAT MIAMI	WAYNE CO	50800030709	ING0379_T1022	LOCUST CREEK	3 3 3	
GREAT MIAMI GREAT MIAMI	UNION CO UNION CO	50800030710 50800030710	ING037A_01 ING037A T1001	WHITEWATER RIVER, EAST FORK WHITEWATER RIVER, EAST FORK - UNNAMED TRIBUTARY	2 2 2 2 2 2 2 2 2 2 2 2 2 2 2 2 2 2 2 2	
GREAT MIAMI	UNION CO	50800030710	ING037A_T1001	WHITEWATER RIVER, EAST FORK - UNNAMED TRIBUTARY	2 3 3	
GREAT MIAMI	UNION CO	50800030710	ING037A T1003	WHITEWATER RIVER, EAST FORK - UNNAMED TRIBUTARY	2 3 3	
GREAT MIAMI	UNION CO	50800030710	ING037A_T1004	DEER BRANCH	2 3 3	
GREAT MIAMI	UNION CO	50800030710	ING037A_T1005	BEAR BRANCH	2 3 3	
GREAT MIAMI	UNION CO	50800030710	ING037A_T1006	WHITEWATER RIVER, EAST FORK	3 3 3	
GREAT MIAMI	UNION CO	50800030710	ING037A_T1007	WHITEWATER RIVER, EAST FORK - UNNAMED TRIBUTARY	2 3 3	
GREAT MIAMI	UNION CO	50800030710	ING037A_T1008	WOODS CREEK	2 3 3	
GREAT MIAMI GREAT MIAMI	UNION CO UNION CO	50800030710 50800030710	ING037A_T1009 ING037A_T1010	CLAY CREEK WHITEWATER RIVER, EAST FORK - UNNAMED TRIBUTARY	2 3 3 3 4 4 4 4 4 4 4 4 4 4 4 4 4 4 4 4	
GREAT MIAMI	UNION CO	50800030710	ING037A_11010	WHITEWATER RIVER, EAST FORK	3 2 5B 5B	
GREAT MIAMI	FAYETTE CO	50800030711	ING037B T1001	SIMPSON CREEK	2 3 3	
GREAT MIAMI	FAYETTE CO	50800030711	ING037B_T1002	SIMPSON CREEK - UNNAMED TRIBUTARY	3 3 3	
GREAT MIAMI	UNION CO	50800030711	ING037B_T1003	SIMPSON CREEK - UNNAMED TRIBUTARY	3 3 3	
GREAT MIAMI	UNION CO	50800030711	ING037B_T1004	SIMPSON CREEK - UNNAMED TRIBUTARY	3 3 3	
GREAT MIAMI	FAYETTE CO	50800030711	ING037B_T1005	SIMPSON CREEK - UNNAMED TRIBUTARY	3 3 3	
GREAT MIAMI	UNION CO	50800030711	ING037B_T1006	SIMPSON CREEK - UNNAMED TRIBUTARY	3 3 3	
GREAT MIAMI GREAT MIAMI	UNION CO UNION CO	50800030711 50800030711	ING037B_T1007 ING037B_T1008	WHITEWATER RIVER, EAST FORK - UNNAMED TRIBUTARY WHITEWATER RIVER, EAST FORK - UNNAMED TRIBUTARY	3 3 3 3 3 3 3 3 3 3 3 3 3 3 3 3 3 3 3 3	
GREAT MIAMI	UNION CO	50800030711	ING037B_11008	WHITEWATER RIVER, EAST FORK - UNNAMED TRIBUTARY	3 3 3 3	
GREAT MIAMI	UNION CO	50800030712	_	SILVER CREEK	2 4A 3 4A	
GREAT MIAMI	UNION CO	50800030712		SILVER CREEK	2 4A 3 4A 4A	
GREAT MIAMI	UNION CO	50800030715	ING037C_04	SILVER CREEK	2 3 3	
GREAT MIAMI			ING037C_T1009		3 3 2	
GREAT MIAMI	UNION CO	50800030712	ING037C_T1010	SILVER CREEK - UNNAMED TRIBUTARY	2 4A 3 4A 4A	
GREAT MIAMI	UNION CO	50800030712	ING037C_T1011	SILVER CREEK - UNNAMED TRIBUTARY	2 4A 3 4A	
GREAT MIAMI	UNION CO	50800030712	ING037C_T1012	SILVER CREEK - UNNAMED TRIBUTARY	2 4A 3 4A	
GREAT MIAMI GREAT MIAMI	UNION CO UNION CO	50800030712 50800030713	ING037C_T1013 ING037D 01	WHITEWATER LAKE INLET RICHLAND CREEK	2 4A 3 4A	
GREAT MIAMI	UNION CO	50800030713	ING037D_01	RICHLAND CREEK	2 5A 2 5A 2	
GREAT MIAMI	UNION CO	50800030713	ING037D_02	WHITEWATER RIVER, EAST FORK	2 3 5B 5B	
GREAT MIAMI	UNION CO	50800030713	ING037D_03A	WHITEWATER RIVER, EAST FORK - UNNAMED TRIBUTARY	3 3 3	
GREAT MIAMI	UNION CO	50800030713	ING037D_03B	WHITEWATER RIVER, EAST FORK - UNNAMED TRIBUTARY	3 3 3	
GREAT MIAMI	UNION CO	50800030713	ING037D_03C	WHITEWATER RIVER, EAST FORK - UNNAMED TRIBUTARY	3 3 3	
GREAT MIAMI	UNION CO	50800030713	ING037D_03D	WHITEWATER RIVER, EAST FORK - UNNAMED TRIBUTARY	3 3 3 3	

GREAT MIAMI UNION CO 50800030713 ING037D_03F WHITEWATER RIVER, EAST FORK - UNNAMED TRIBUTARY 3 3 3 3 3 4 5 5 6 6 6 6 6 6 6 6 6 6 6 6 6 6 6 6 6	
GREAT MIAMI	
GREAT MIAMI UNION CO 50800030714 ING037E_T1001A DUBOIS CREEK - UNNAMED TRIBUTARY 3	
GREAT MIAMI UNION CO 5080030715 ING037F_T1020 BROOKVILLE RESERVOIR - UNNAMED TRIBUTARY 3	
GREAT MIAMI UNION CO 50800030715 ING037F_T1022 BROOKVILLE RESERVOIR - UNNAMED TRIBUTARY 3	
GREAT MIAMI UNION CO 50800030715 ING037F_T1023 BROOKVILLE RESERVOIR - UNNAMED TRIBUTARY 3	
GREAT MIAMI FAYETTE CO 50800030715 ING037F_T1024 ELLYS CREEK 3	
GREAT MIAMI UNION CO 50800030715 ING037F_T1025 BROOKVILLE RESERVOIR - UNNAMED TRIBUTARY 3	
GREAT MIAMI FRANKLIN CO 50800030716 ING037G_01 TEMPLETON CREEK 5A 5A 3 SA 5A 5A 5A GREAT MIAMI FRANKLIN CO 50800030716 ING037G_T1001 WHITEWATER RIVER, EAST FORK - UNNAMED TRIBUTARY 5A 5A 3 SA 5A	+++++++++++++++++++++++++++++++++++++
GREAT MIAMI FRANKLIN CO 50800030716 ING037G_T1001 WHITEWATER RIVER, EAST FORK - UNNAMED TRIBUTARY 5A 5A 3 5A 5A	
GREAT MIAMI FRANKLIN CO 50800030716 ING037G_T1002 WHITEWATER RIVER, EAST FORK - UNNAMED TRIBUTARY 5A 5A 3 5A	
GREAT MIAMI FRANKLIN CO 50800030717 ING037H_01 WHITEWATER RIVER, EAST FORK 5A 2 3	
GREAT MIAMI UNION CO 50800030717 ING037H_01A WHITEWATER RIVER, EAST FORK - UNNAMED TRIBUTARY 3 3 3 3 3 3 3 3 3 3	+++++++++++++++++++++++++++++++++++++
GREAT MIAMI FRANKLIN CO 50800030717 ING037H_01E WHITEWATER RIVER, EAST FORK - UNNAMED TRIBUTARY 3 3 3 3 3 1	
GREAT MIAMI FRANKLIN CO 50800030717 ING037H_01D WHITEWATER RIVER, EAST FORK - UNNAMED TRIBUTARY 3 3 3 3	
GREAT MIAMI UNION CO 50800030717 ING037H_T1001 WHITEWATER RIVER, EAST FORK - UNNAMED TRIBUTARY 5A 3 3	
GREAT MIAMI UNION CO 50800030717 ING037H_T1002 WHITEWATER RIVER, EAST FORK - UNNAMED TRIBUTARY 5A 3 3	
GREAT MIAMI UNION CO 50800030717 ING037H_T1003 WHITEWATER RIVER, EAST FORK - UNNAMED TRIBUTARY 5A 3 4 3 <th< td=""><td> </td></th<>	
GREAT MIAMI UNION CO 50800030717 ING037H_T1004 WHITEWATER RIVER, EAST FORK - UNNAMED TRIBUTARY 3 3 3 4 3 3 5 3 3 5 3 3 5 3 3 5 3 3 6 3 3 6 3 3 6 3 3 6 3 3 6 3 3 6 3 3 6 3 3 6 3 3 6 3 3 6 3 3 6 3 3 6 3 3	
GREAT MIAMI FRANKLIN CO 50800030717 ING037H T1006 WHITEWATER RIVER, EAST FORK - UNNAMED TRIBUTARY 5A 3 3 1 5 5 6 7 7 8 7 7 8 7 8 7 8 7 8 7 8 7 8 7 8 7	
GREAT MIAMI FRANKLIN CO 50800030717 ING037H_T1007 WHITEWATER RIVER, EAST FORK - UNNAMED TRIBUTARY 5A 3 3 1 5A	
GREAT MIAMI FRANKLIN CO 50800030717 ING037H_T1008 SALT WELL CREEK	
GREAT MIAMI	
GREAT MIAMI FRANKLIN CO 50800030717 ING037H_T1010 WOLF CREEK 3 2 3 2 3 1 3 2 3 3 2 3 3 2 3 3 2 3 3 2 3 3 2 3 3	
GREAT MIAMI FRANKLIN CO 50800030717 ING037H_T1012 WHITEWATER RIVER, EAST FORK - UNNAMED TRIBUTARY 3 3 3 3 3	
GREAT MIAMI FRANKLIN CO 50800030717 ING037H_T1013 WHITEWATER RIVER, EAST FORK - UNNAMED TRIBUTARY 3 3 3 3	
GREAT MIAMI FRANKLIN CO 50800030717 ING037H_T1014 WHITEWATER RIVER, EAST FORK - UNNAMED TRIBUTARY 3 3 3 3	
GREAT MIAMI FRANKLIN CO 50800030717 ING037H_T1015 WHITEWATER RIVER, EAST FORK - UNNAMED TRIBUTARY 3 3 3 3	
GREAT MIAMI FRANKLIN CO 50800030717 ING037H_T1016 WHITEWATER RIVER, EAST FORK - UNNAMED TRIBUTARY 3 3 3 3 3 3 3 3 3 3	
GREAT MIAMI FRANKLIN CO 50800030717 ING037H T1018 WHITEWATER RIVER, EAST FORK - UNNAMED TRIBUTARY 3 2 3	
GREAT MIAMI DEARBORN CO 50800030801 ING0381_01 BLUE CREEK 5A 4A 3	
GREAT MIAMI FRANKLIN CO 50800030801 ING0381_02 BLUE CREEK, EAST FORK 2 2 3 I	
GREAT MIAMI FRANKLIN CO 50800030801 ING0381_T1001 BLUE CREEK - UNNAMED TRIBUTARY 3 3 3 3	
GREAT MIAMI 50800030801 ING0381_T1002 BLUE CREEK - UNNAMED TRIBUTARY 3 3 3	+++++++++++++++++++++++++++++++++++++
GREAT MIAMI FRANKLIN CO 50800030801 INGOSSI_TIOUS BULE CREEK, EAST FORK - UNINAMIED TRIBUTARY 3 3 3 3 3	
GREAT MIAMI FRANKLIN CO 50800030802 ING0382_01 BLUE CREEK 5A 4A 3	
GREAT MIAMI FRANKLIN CO 50800030802 ING0382_02 WOLF CREEK	
GREAT MIAMI FRANKLIN CO 50800030802 ING0382_T1001 BLUE CREEK - UNNAMED TRIBUTARY 3 3 3 3 1 1 1 1 1 1 1 1 1 1 1 1 1 1 1	
GREAT MIAMI FRANKLIN CO 50800030802 ING0382_T1002 BLUE CREEK - UNNAMED TRIBUTARY 3	
GREAT MIAMI FRANKLIN CO 50800030802 ING0382 T1004 BLUE CREEK - UNNAMED TRIBUTARY 3 3 3 3 1	
GREAT MIAMI FRANKLIN CO 50800030802 ING0382_T1005 LAND ACRES BRANCH 3 3 3 3	
GREAT MIAMI FRANKLIN CO 50800030802 ING0382_T1006 WOLF CREEK - UNNAMED TRIBUTARY 3 3 3 3	
GREAT MIAMI FRANKLIN CO 50800030802 ING0382_T1007 WOLF CREEK - UNNAMED TRIBUTARY 3 3 3 3	
GREAT MIAMI FRANKLIN CO 50800030802 ING0382_T1008 WOLF CREEK - UNNAMED TRIBUTARY 3	
GREAT MIAMI FRANKLIN CO	+++++++++++++++++++++++++++++++++++++++
GREAT MIAMI FRANKLIN CO 50800030803 ING0383_02 BIG CEDAR CREEK 2 4A 3	
GREAT MIAMI FRANKLIN CO 50800030803 ING0383_T1001 BIG CEDAR CREEK - UNNAMED TRIBUTARY 3 3 3 3	
GREAT MIAMI FRANKLIN CO 50800030803 ING0383_T1002 BIG CEDAR CREEK, EAST FORK 3 3 3 3 3	
GREAT MIAMI FRANKLIN CO 50800030803 ING0383_T1003 SLEEPY HOLLOW 2 4A 3 4A 4A GREAT MIAMI FRANKLIN CO 50800030803 ING0383_T1004 BIG CEDAR CREEK-UNNAMED TRIBUTARY 2 4A 3 4A	
GREAT MIAMI FRANKLIN CO 50800030803 ING0383_T1004 BIG CEDAR CREEK-UNNAMED TRIBUTARY 2 4A 3 4A 4A GREAT MIAMI FRANKLIN CO 50800030803 ING0383_T1005 POSSUM HOLLOW 2 4A 3 4A	
GREAT MIAMI FRANKLIN CO 50800030803 ING0383_T1006 BIG CEDAR CREEK-UNNAMED TRIBUTARY 2 3 3 1	
GREAT MIAMI FRANKLIN CO 50800030204 ING0384_01 WHITEWATER RIVER	

BASIN	COUNTY	HYDROLOGIC UNIT CODE	ASSESSMENT UNIT ID	ASSESSMENT UNIT NAME	/,		St. JS. St. of	Suc Mark	The state of the s	de de la constante de la const	4/ 4/	de de la	· · · · · · · · · · · · · · · · · · ·	un die de	Count Count Count Count	ALIE ZA	LESTEL CELT	S. LEST		ORING ORING	A SECOND SECOND	St. I. J. St. St. St. St. St. St. St. St. St. St
GREAT MIAMI	ED ANIZURI CO	5000000004	ING0384_T1001	WHITE WATER RIVER WANAARD TRIBUTARY	5A		3		+++		5A 4	1A	_									
GREAT MIAMI	FRANKLIN CO	50800030804	ING0384_T1002	WHITEWATER RIVER - UNNAMED TRIBUTARY	3		3	_	+++	_	+++	-	-	+++	_	+				-		
GREAT MIAMI GREAT MIAMI	FRANKLIN CO FRANKLIN CO	50800030804 50800030804	ING0384_T1003	RICHLAND CREEK GOBLES CREEK		2	3	-	+		+ +	-		-		+ +	-		+ +	-		
GREAT MIAMI	DEARBORN CO	50800030805	ING0384_T1004 ING0385 01	WHITEWATER RIVER	2		5B		- 		+ +	+		+		+ +	5B					
GREAT MIAMI	DEARBORN CO	50800030805	ING0385_01	WHITEWATER RIVER-UNNAMED TRIBUTARY	2	3	3				+ +	+		+ +	_	+ +	35	-		+		
GREAT MIAMI	FRANKLIN CO	50800030805	ING0385_017	RAMSEY CREEK	2	3	3		1 1 1					+		1						
GREAT MIAMI	FRANKLIN CO	50800030805	ING0385 T1002	WHITEWATER RIVER-UNNAMED TRIBUTARY	2	3	3							1 1								
GREAT MIAMI	FRANKLIN CO	50800030805	ING0385_T1003	WHITEWATER RIVER - UNNAMED TRIBUTARY	3	3	3															
GREAT MIAMI	FRANKLIN CO	50800030805	ING0385_T1004	WHITEWATER RIVER-UNNAMED TRIBUTARY	2	3	3															
GREAT MIAMI	FRANKLIN CO	50800030805	ING0385_T1005	ELKHORN CREEK	2	3	3															
GREAT MIAMI	FRANKLIN CO	50800030805	ING0385_T1006	WHISTLE CREEK	2	3	3															
GREAT MIAMI	FRANKLIN CO	50800030805	ING0385_T1007	SHINGLE CREEK	2	3	3															
GREAT MIAMI	DEARBORN CO	50800030805	ING0385_T1008	WHITEWATER RIVER - UNNAMED TRIBUTARY	3	3	3		\perp													
GREAT MIAMI	DEARBORN CO	50800030805	ING0385_T1009	WHITEWATER RIVER - UNNAMED TRIBUTARY	3	3	3		\bot	_	\perp	\dashv		\perp		\perp	\rightarrow		\bot	_		
GREAT MIAMI	DEARBORN CO	50800030805	_	WHITEWATER RIVER-UNNAMED TRIBUTARY		-	3		\rightarrow		+	\dashv		+		+	\dashv		+	_		
GREAT MIAMI	DEARBORN CO	50800030806	ING0386_01	WHITEWATER RIVER	2		2		+		+ . + .			++	-	+	+		+	-		
GREAT MIAMI	DEARBORN CO	50800030806	ING0386_02	JOHNSON FORK	2		3		-			1A		+	F.D.	+ +				+		
GREAT MIAMI GREAT MIAMI	DEARBORN CO DEARBORN CO	50800030806 50800030806	ING0386_T1001 ING0386_T1002	LOGAN CREEK LOGAN CREEK - UNNAMED TRIBUTARY	2	4A		+	+++	-+		1A 1A	-	+	5B	+	+	-	+	-	 	
GREAT MIAMI	DEARBORN CO	50800030806	ING0386_T1002	CRANE RUN	2	5A		-				5A				+ +				+		
GREAT MIAMI	DEARBORN CO	50800030806	ING0386 T1004	PHINHOOK CREEK	2		3				++	<i>^</i>		+ +	_	+ +		-		+		
GREAT MIAMI	DEARBORN CO	50800030806	ING0386 T1005	WHITEWATER RIVER - UNNAMED TRIBUTARY	3		3		1 1 1													
GREAT MIAMI	FRANKLIN CO	50800030806	ING0386 T1006	CRANES RUN	5A	4A	3				5A 4	1A										
GREAT MIAMI	FRANKLIN CO	50800030806	ING0386_T1006A	CRANES RUN - UNNAMED TRIBUTARY	3	4A	3				4	1A										
GREAT MIAMI	FRANKLIN CO	50800030806	ING0386_T1007	JOHNSON FORK - UNNAMED TRIBUTARY	5A	4A	3				5A 4	1A										
GREAT MIAMI	DEARBORN CO	50800030806	ING0386_T1008	JOHNSON FORK - UNNAMED TRIBUTARY	3	4A	3				4	1A										
GREAT MIAMI	FRANKLIN CO	50800030807	ING0387_02	DRY FORK, WHITEWATER RIVER	5A	4A	3				4	1A	5 <i>A</i>	Д								
GREAT MIAMI	FRANKLIN CO	50800030807	ING0387_03	PHILLIPS CREEK	2	3	3															
GREAT MIAMI	FRANKLIN CO	50800030808	ING0388_01	SOURS RUN	2	4A	3					1A										
GREAT MIAMI	FRANKLIN CO	50800030808	ING0388_T1005	SOURS RUN - UNNAMED TRIBUTARY	2	4A	3		+		4	1A		+								
GREAT MIAMI	FRANKLIN CO	50800030808	ING0388_T1006	DRY FORK (OHIO)	3	3	3	-	-		+ +			+	_	+ +				+		
GREAT MIAMI	FRANKLIN CO	50800030808	ING0388_T1007	SATER RUN	2	4A	3	-		_		1A		+		+	+++			-		
GREAT MIAMI GREAT MIAMI	FRANKLIN CO DEARBORN CO	50800030808 5080003080160	ING0388_T1008 ING0389 01	HOWARD CREEK LEE CREEK	2	3	2	-	- - - 		+ +	+		+ +	-	+ +				+		
GREAT MIAMI	DEARBORN CO	5080003080100	ING0385_01	WHITEWATER RIVER	2	2	2	-								+ +				+		
GREAT MIAMI	DEARBORN CO	50800030810	ING038A 01A	WHITEWATER RIVER - UNNAMED TRIBUTARY	3		3		1 1 1					+		1						
GREAT MIAMI	DEARBORN CO	50800030810	ING038A T1010	COOPER RUN	2		3									1 1						
GREAT MIAMI	DEARBORN CO	50800030810	ING038A T1011	JAMISON CREEK	2	3	3															
GREAT MIAMI	DEARBORN CO	50800030810	ING038A_T1012	SAND RUN - OHIO	2	3	3															
GREAT MIAMI	WAYNE CO	5080003070040	ING03P1012_00	MIDDLE FORK RESERVOIR	3	3	2 5A	5A													5A	
GREAT MIAMI			ING03P1019_00			2											5B					
GREAT MIAMI	DECATUR CO	5080003050030		SANTEE LAKE		3			\perp													
GREAT MIAMI	RIPLEY CO	5080003060030		TALL OAKS LAKE		3			+		+	\dashv		++		++	+		+	-		
GREAT MIAMI	DEARBORN CO	5080003060030	ING03P1026_00	HEADWATER IMPOUNDMENT TO PIPE CREEK		3		_	+	-+	++	+		++	-	++	+	-+	+	-		
GREAT MIAMI GREAT MIAMI	UNION CO DEARBORN CO	5080003070130 5080003080120	ING03P1028_00 ING03P1029 00	WHITEWATER LAKE SOUDERS LAKE		3			+++		+	+	_	++	-	+	++		+	-		
GREAT MIAMI	FRANKLIN CO	5080003080120	ING03P1029_00 ING03P1030 00	WAYNE KOPP LAKE	_	3		-+	- - 	-	+ +	-		++	-	+ +	+		+ +	+	 	
GREAT MIAMI	WAYNE CO	5080003000040	ING03P1030_00	OSBORNE LAKES		3		+	- - - 	_	++	+	_	++	-+	+	\dashv		++-		 	
GREAT MIAMI	WAYNE CO	5080003010030	ING03P1031_00	SCOUT LAKE		3			 		+ +	\dashv		+	_	+ +			+ +	+	 	
GREAT MIAMI	FRANKLIN CO	5080003010040	ING03P1033_00	BARTMESS LAKE		3			 		+	\dashv		+	$\neg \vdash$	+			+			
GREAT MIAMI	FRANKLIN CO	5080003040120	ING03P1034_00	CHAMPION ACRE LAKE	3	3	3															
GREAT MIAMI	FRANKLIN CO	5080003040120	ING03P1035_00	WOODLAND RETREAT LAKE	3	3	3															
GREAT MIAMI	WAYNE CO	5080003070090	ING03P1036_00	GLEN WHITE LAKE		3																
GREAT MIAMI	FAYETTE CO	5080003040020	ING03P1037_00	MANLOVE LAKE		3			\perp		\perp	$\perp \!\!\! \perp \!\!\! \perp \!\!\! \perp$		\perp		\perp	\perp					
GREAT MIAMI	WAYNE CO	5080003010120	ING03P1038_00	WE-HI LAKE		3			\bot	_	\perp	\dashv		\perp		\perp	\rightarrow		\bot	_		
GREAT MIAMI	WAYNE CO	5080003010030	ING03P1042_00	DAWN LAKE		3			+++		+	+		+		+			+	-		
OHIO RIVER	DEARBORN CO	5090203	INH1_01	OHIO RIVER - STATE LINE TO WOOLPER CREEK (KY)		2		_	+	5A		+		+	_	+	5B		+	-		
OHIO RIVER OHIO RIVER	SWITZERLAND CO OHIO CO	5090203 5090203	INH1_02 INH1_03	OHIO RIVER - WOOLPER CREEK (KY) TO MIDDLE CREEK (KY) OHIO RIVER - MIDDLE CREEK (KY) TO GRANTS CREEK (IN)		2		-+	- - - 	5A		\dashv	-	++	-+	+	5B 5B		+	+	 	
OHIO RIVER	SWITZERLAND CO	5090203	INH1_03	OHIO RIVER - GRANTS CREEK (IN) TO GRANTS CREEK (IN) OHIO RIVER - GRANTS CREEK (IN) TO HAMILTON, KY		2		-	 	5A		+	-	++	-	+ +	5B		+ +	+		
OHIO RIVER	SWITZERLAND CO	5090203	INH1_04	OHIO RIVER - HAMILTON, KY TO WADE CREEK (IN)		2		_	+++	5A		\dashv	_	+	-	+ +	5B		++	+		
OHIO RIVER	SWITZERLAND CO	5090203	INH1 06	OHIO RIVER - WADE CREEK (IN) TO BIG SUGAR CREEK (KY)		2		-	 	5A				+	_		5B		++			
OHIO RIVER	SWITZERLAND CO	5090203	INH1_07	OHIO RIVER - BIG SUGAR CREEK (KY) TO BRYANT CREEK (IN)		2			+ + +	5A				+ +		1 1	5B		+ +			
OHIO RIVER	SWITZERLAND CO	5090203	INH1_08	OHIO RIVER - BRYANT CREEK (IN) TO MARKLAND LOCKS AND DAM		2		†		5A				1 1			5B					
OHIO RIVER	SWITZERLAND CO	5090203	INH2 01	OHIO RIVER - MARKLAND LOCKS AND DAM TO BLACK ROCK CREEK (KY)	5A	2	5B	T		5A	A				T	5A	5B	5A				

BASIN	COUNTY	HYDROLOGIC UNIT CODE	ASSESSMENT UNIT ID	ASSESSMENT UNIT NAME	Self-Leef-	Color State of Color	the significant	Control of State of the State o		10 10 10 10 10 10 10 10	der la	de la	SOLI SOLINI SOLI SOLINI		ANT SESSION SE		New Second Second	złożenowa złożen	COLOR SO	ST LEWIS LEWING STREET
OHIO RIVER	SWITZERLAND CO	5090203		OHIO RIVER - BLACK ROCK CREEK (KY) TO 2 MILES DS OF INDIAN C	5A 2 5B				5A					5A	5B 5A					
OHIO RIVER	SWITZERLAND CO	5090203	INH2_03	OHIO RIVER - 2 MILES DS OF INDIAN CREEK (IN) TO KENTUCKY RIV	5A 2 5B		+	\perp	5A	+	\perp		\vdash	5A	5B 5A		+			
OHIO RIVER OHIO RIVER	JEFFERSON CO JEFFERSON CO	5140101 5140101	INH3_01 INH3_02	OHIO RIVER - KENTYCKY RIVER (KY) TO INDIAN KENTUCK CREEK (IN OHIO RIVER - INDIAN KENTUCK CREEK (IN) TO EAGLE HOLLOW, IN	5A 2 5B 5A 2 5B		+		5A 5A	+	+		\vdash	5A 5A	5B 5A 5B 5A		+	+ +		
OHIO RIVER	JEFFERSON CO	5140101	INH3 03	OHIO RIVER - EAGLE HOLLOW, IN TO CLIFTY CREEK (IN)	5A 2 5B				5A					5A	5B 5A					
OHIO RIVER	JEFFERSON CO	5140101	INH3_04	OHIO RIVER - CLIFTY CREEK (IN) TO HARTE FALLS CREEK (IN)	5A 2 5B				5A					5A	5B 5A					
OHIO RIVER	JEFFERSON CO	5140101	INH3_05	OHIO RIVER - HARTE FALLS (IN) TO MARBLE HILL, IN	5A 2 5B				5A					5A	5B 5A					
OHIO RIVER	CLARK CO	5140101	INH3_06	OHIO RIVER - MARBLE HILL, IN TO PATTONS CREEK (KY)	5A 2 5B				5A					5A	5B 5A					
OHIO RIVER	CLARK CO	5140101	INH3_07	OHIO RIVER - PATTONS CREEK (KY) TO WESTPORT, KY	5A 2 5B		+	\perp	5A	+	\perp		\vdash	5A	5B 5A	+ +	+			
OHIO RIVER OHIO RIVER	CLARK CO CLARK CO	5140101 5140101	INH3_08 INH3_09	OHIO RIVER - WESTPORT, KY TO OWEN CREEK (IN) OHIO RIVER - OWN CREEK (IN) TO JENNY LIND RUN (IN)	5A 2 5B 5A 2 5B		+		5A 5A	+	+		\vdash	5A 5A	5B 5A 5B 5A	+ +	+	+ +		
OHIO RIVER	CLARK CO	5140101	INH3_03	OHIO RIVER - JENNY LIND RUN (IN) TO UTICA, IN	5A 5A 5B				5A	5A				5A	5B 5A					
OHIO RIVER	CLARK CO	5140101	INH3_11	OHIO RIVER - UTICA, IN TO JEFFERSONVILLE, IN	5A 2 5B				5A					5A	5B 5A					
OHIO RIVER	CLARK CO	5140101	INH3_12	OHIO RIVER - JEFFERSONVILLE, IN TO MCALPINE LOCKS AND DAM	5A 5A 5B				5A	5A			5B	5A	5B 5A					
OHIO RIVER	FLOYD CO	5140101	INH3_13	OHIO RIVER - MCALPINE LOCKS AND DAM TO NEW ALBANY, IN	5A 5A 5B				5A	5A	\Box			5A	5B 5A					
OHIO RIVER	FLOYD CO	5140101	INH4_01	OHIO RIVER - NEW ALBANY, IN TO MILL CREEK CUTOFF (KY)	5A 5A 5B		++	\bot	5A	5A			5B	5A	5B 5A		\perp	+		
OHIO RIVER OHIO RIVER	HARRISON CO HARRISON CO	5140101 5140101	INH4_02 INH4_03	OHIO RIVER - MILL CREEK CUTOFF (KY) TO SUGAR GROVE, IN OHIO RIVER - SUGAR GROVE, IN TO MEADOW LAWN, KY	5A 5A 5B 5A 5A 5B		+	+	5A 5A	5A 5A	+		5B 5B	5A	5B 5A 5B 5A		+	++-		
OHIO RIVER	HARRISON CO	5140101	INH4_03 INH4_04	OHIO RIVER - SUGAR GROVE, IN TO MEADOW LAWN, KY OHIO RIVER - MEADOW LAWN, KY TO SALT RIVER (KY)	5A 5A 5B		++	++-	5A 5A	5A 5A	+		5B 5B	5A	5B 5A		++-	+ + -		
OHIO RIVER	HARRISON CO	5140101	INH4 05	OHIO RIVER - SALT RIVER (KY) TO MOSQUITO CREEK (IN)	5A 5A 5B				5A	5A			5B	5A	5B 5A					
OHIO RIVER	HARRISON CO	5140201	INH5_01	OHIO RIVER - MOSQITO CREEK (IN) TO DOE RUN (KY)	5A 5A 5B				5A	5A			5B	5A	5B 5A					
OHIO RIVER	HARRISON CO	5140201	INH5_02	OHIO RIVER - DOE RUN (KY) TO BUCK CREEK (KY)	5A 5A 5B				5A	5A			5B	5A	5B 5A					
OHIO RIVER	HARRISON CO		INH5_03	OHIO RIVER - BUCK CREEK (KY) TO FRENCH CREEK (KY)	5A 5A 5B				5A	5A			5B	5A	5B 5A					
OHIO RIVER	HARRISON CO		INH5_04	OHIO RIVER - FRENCH CREEK (KY) TO NEW AMSTERDAM, IN	5A 5A 5B		+	\perp	5A 5A	5A	\perp		5B	5A	5A		+			
OHIO RIVER OHIO RIVER	HARRISON CO CRAWFORD CO		INH5_05 INH5_06	OHIO RIVER - NEW AMSTERDAM, IN TO BLUE RIVER (IN) OHIO RIVER - BLUE RIVER (IN) TO WOLF CREEK (KY)	5A 5A 5B 5A 5A 5B		+ +	++-	5A	5A 5A			5B 5B	5A 5A	5A 5A		++			
OHIO RIVER	CRAWFORD CO		INH5 07	OHIO RIVER - WOLF CREEK (KY) TO LITTLE BLUE RIVER (IN)	5A 5A 5B				5A	5A			5B	5A	5A					
OHIO RIVER	CRAWFORD CO		INH5_08	OHIO RIVER - LITTLE BLUE RIVER (IN) TO SPRING CREEK (KY)	5A 5A 5B				5A	5A			5B	5A	5A					
OHIO RIVER	PERRY CO		INH5_09	OHIO RIVER - SPRING CREEK (KY) TO OIL CREEK (IN)	5A 5A 5B				5A	5A			5B	5A	5A					
OHIO RIVER	PERRY CO		INH5_10	OHIO RIVER - OIL CREEK (IN) TO YELLOW BANK CREEK (KY)	5A 5A 5B				5A	5A			5B	5A	5A		\perp			
OHIO RIVER	PERRY CO		INH5_11	OHIO RIVER - YELLOW BANK CREEK (KY) TO SINKING CREEK (KY)	5A 5A 5B		-		5A	5A			5B	5A	5A					
OHIO RIVER OHIO RIVER	PERRY CO PERRY CO		INH5_12 INH5_13	OHIO RIVER - SINKING CREEK (KY) TO BEAR CREEK (IN) OHIO RIVER - BEAR CREEK (IN) TO CLOVER CREEK (KY)	5A 5A 5B 5A 5A 5B		+ +		5A 5A	5A 5A	_		5B 5B	5A 5A	5A 5A		+			
OHIO RIVER	PERRY CO		INH5_13	OHIO RIVER - CLOVER CREEK (KY) TO DEER CREEK (IN)	5A 5A 5B		+ +		5A	5A	+		5B	5A	5A		+			
OHIO RIVER	PERRY CO		INH5_15	OHIO RIVER - DEER CREEK (IN) TO CANNELTON LOCKS AND DAM	5A 5A 5B				5A	5A			5B	5A	5A					
OHIO RIVER	PERRY CO		INH5_16	OHIO RIVER - CANNELTON LOCKS AND DAM TO TELL CITY, IN	5A 5A 5B				5A	5A			5B	5A	5A					
OHIO RIVER	PERRY CO	5140201	INH6_01	OHIO RIVER - TELL CITY, IN TO ANDERSON RIVER (IN)	5A 5A 5B				5A	5A			5B	5A	5B 5A					
OHIO RIVER	SPENCER CO	5140201	INH6_02	OHIO RIVER - ANDERSON RIVER (IN) TO CROOKED CREEK (IN)	5A 5A 5B		+	\perp	5A	5A	\perp		5B	5A	5B 5A		+			
OHIO RIVER OHIO RIVER	SPENCER CO SPENCER CO	5140201 5140201	INH6_03 INH6_04	OHIO RIVER - CROOKED CREEK (IN) TO YELLOW CREEK (KY) NEAR LE OHIO RIVER - YELLOW CREEK (KY) NEAR LEWISPORT, KY TO GRANDVI	5A 5A 5B 5A 5A 5B		+ +		5A 5A	5A 5A			5B 5B	5A 5A	5B 5A 5B 5A		+			
OHIO RIVER	SPENCER CO	5140201	INH6 05	OHIO RIVER - GRANDVIEW, IN TO ROCKPORT, IN	5A 5A 5B				5A	5A			5B	5A	5B 5A					
OHIO RIVER	SPENCER CO	5140201	INH6_06	OHIO RIVER - ROCKPORT, IN TO YELLOW CREEK (KY) NEAR OWNESBOR	5A 5A 5B				5A	5A			5B	5A	5B 5A					
OHIO RIVER	SPENCER CO	5140201	INH6_07	OHIO RIVER - YELLOW CREEK (KY) TO CANEY CREEK (IN)	5A 5A 5B				5A	5A			5B	5A	5B 5A					
OHIO RIVER	SPENCER CO	5140201	_	OHIO RIVER - CANEY CREEK (IN) TO LITTLE PIGEON CREEK (IN)	5A 5A 5B		\perp		5A	5A	\perp		5B	5A	5B 5A		\perp			
OHIO RIVER	SPENCER CO WARRICK CO	5140201	INH6_09 INH6_10	OHIO RIVER - LITTLE PIGEON CREEK (IN) TO FRENCH ISLANDS NOS	5A 5A 5B 5A 5A 5B		++	+	5A 5A	5A 5A	-		5B 5B	5A 5A	5B 5A 5B 5A		++-	+		
OHIO RIVER OHIO RIVER	VANDERBURGH CO	5140201 5140201	INH6_10 INH7_01	OHIO RIVER - FRENCH ISLANDS, NOS 1 AND 2 TO NEWBURGH LOCKS A OHIO RIVER - NEWBURGH LOCKS AND DAM TO GREEN RIVER (KY)	5A 5A 5B		++			5A 5A			5B	5A 5A	5B 5A		++	+	5A	
OHIO RIVER	VANDERBURGH CO	5140202	INH8_01	OHIO RIVER - EVANSVILLE, IN (UPSTREAM) TO EVANSVILLE, IN (D	5A 5A 5B					5A 5A			5B	5A	5B 5A				5A	
OHIO RIVER	VANDERBURGH CO	5140202	INH8_02	OHIO RIVER - EVANSVILLE, IN (DOWNSTREAM) TO HENDERSON, KY	5A 5A 5B				5A				5B	5A	5B 5A				5A	
OHIO RIVER	VANDERBURGH CO	5140202	INH8_03	OHIO RIVER - HENDERSON, KY TO CANOE CREEK (KY)	5A 5A 5B		$\perp T$	\perp		5A 5A	\Box		5B	5A	5B 5A				5A	
OHIO RIVER	VANDERBURGH CO	5140202	INH8_04	OHIO RIVER - CANOE CREEK (KY) TO BAYOU CREEK (IN)	5A 5A 5B		++	\bot		5A 5A			5B	5A	5B 5A		\perp	+	5A	
OHIO RIVER OHIO RIVER	POSEY CO POSEY CO	5140202 5140202	INH8_05 INH8_06	OHIO RIVER - BAYOU CREEK (IN) TO DS END OF OHIO RIVER CHANNE OHIO RIVER - OHIO RIVER CHANNEL SOUTH OF DIAMOND ISLAND	5A 5A 5B 5A 5A 5B		++	+	5A 5A	5A 5A 5A	-		5B 5B	5A 5A	5B 5A 5B 5A		++-	+	5A 5A	
OHIO RIVER	POSEY CO	5140202	INH8 07	OHIO RIVER - OHIO RIVER CHANNEL SOUTH OF DIAMOND ISLAND OHIO RIVER - DS END OF DIAMOND ISLAND TO MOUNT VERNON, IN	5A 5A 5B		++			5A 5A	+		5B	5A 5A	5B 5A		++-	+ + -	5A 5A	
OHIO RIVER	POSEY CO	5140202	INH8_08	OHIO RIVER - MOUNT VERNON, IN TO DS END OF OHIO RIVER CHANNE	5A 5A 5B		+ +			5A 5A			5B	5A	5B 5A			+ + -	5A	
OHIO RIVER	POSEY CO	5140202	INH8_09	OHIO RIVER CHANNEL EAST OF SLIM ISLAND	5A 5A 5B					5A 5A			5B	5A	5B 5A				5A	
OHIO RIVER	POSEY CO	5140202	INH8_10	OHIO RIVER - DS END OF SLIM ISLAND TO HOVEY LAKE DRAIN (IN)	5A 5A 5B		$\perp \perp$	\bot		5A 5A	\Box		5B	5A	5B 5A				5A	
OHIO RIVER	POSEY CO	5140202	INH8_11	OHIO RIVER - HOVEY LAKE DRAIN (IN) TO LOST CREEK (JOHN T. MY	5A 5A 5B		+	+		5A 5A	+	\vdash	5B	5A	5B 5A		+	+ + -	5A	
OHIO RIVER OHIO RIVER	POSEY CO POSEY CO	5140202 5140202	INH8_12 INH9_01	OHIO RIVER - LOST CREEK (KY) TO UNIONTOWN (JOHN T. MYERS) LO OHIO RIVER - UNIONTOWN (JOHN T. MYERS) LOCKS AND DAM TO WABA	5A 2 5B 5A 5A 5B		+ +	+	5A .	5A 5A	+		5B 5B	5A 5A	5B 5A 5B 5A		+	+ + -	5A 5A	
GREAT LAKES	STEUBEN CO	4050001080010	INJ0181 00	SOUTH TRIB PRAIRIE R (MI)-LAKE PLEASANT	3 3 3		+ +	++-	- JA	5.1 JA	+		"		- 35 J 3A	+ +	+ +	+ + -	37	
GREAT LAKES	STEUBEN CO	40500010801	INJ0181_01	MARSH LAKE INLET	3 3 3															
GREAT LAKES	STEUBEN CO	40500010801	INJ0181_01A	MARSH LAKE INLET - UNNAMED TRIBUTARY	3 3 3															
GREAT LAKES	STEUBEN CO	40500010801	INJ0181_01B	MARSH LAKE INLET - UNNAMED TRIBUTARY	3 3 3		\vdash	\bot	+	\perp	$\perp \perp \perp$		$\vdash \vdash$	+		+	\perp			
GREAT LAKES GREAT LAKES	STEUBEN CO STEUBEN CO	40500010801 40500010801	INJ0181_01C INJ0181 T1001	MARSH LAKE INLET - UNNAMED TRIBUTARY BIG OTTER LAKE INLET	3 3 3 5A 3 3		+	+	++	++	+	5A	\vdash	+	+	+	+	+ +		

BASIN	COUNTY	HYDROLOGIC UNIT CODE	ASSESSMENT UNIT ID		/,	duric it	St.	THE TON	A SHA COM	order of	al side		ged ged ged		COMMINICOMPTICAL PROPERTY OF THE PROPERTY OF T			gi durigi	di ² orris	* \$ \$ \$ \$ \$ \$ \$ \$ \$	St. Letter St. Color
GREAT LAKES GREAT LAKES	STEUBEN CO STEUBEN CO	40500010801 40500010801	INJ0181_T1001A INJ0181_T1002	BIG OTTER LAKE INLET - UNNAMED TRIBUTARY FOLLETTE CREEK	3	3	3	\vdash		+ +	-	+ +		5A	-	+ + + -					
GREAT LAKES	STEUBEN CO	40500010801	INJ0181_T1002	CROOKED CREEK	3A	3	3			+ +			+	SA .	+	+ + + +			+		
GREAT LAKES	STEUBEN CO	40500010801	INJ0181 T1004	WALTERS LAKE INLET	_		3			1 1			+ +	5A	+	1 1 1					
GREAT LAKES	STEUBEN CO	40500010801	INJ0181_T1004A	WALTERS LAKE INLET - UNNAMED TRIBUTARY	3	3	3														
GREAT LAKES	STEUBEN CO	40500010801	INJ0181_T1005	MARSH LAKE INLET	3	3	3														
GREAT LAKES	STEUBEN CO	40500010801	INJ0181_T1006	MARSH LAKE INLET	3	3	3	\vdash	-	+ +		 	+		_						
GREAT LAKES GREAT LAKES	STEUBEN CO STEUBEN CO	40500010801 40500010801	INJ0181_T1006A INJ0181_T1007	MARSH LAKE INLET - UNNAMED TRIBUTARY MARSH LAKE OUTLET	3 5A	3	3	\vdash	-+	+	-	+ +	+	5A	+	+ + + +	-		+		
GREAT LAKES	STEUBEN CO	40500010801	INJ0181_T1007	GREEN LAKE OUTLET	5A		3			1 1			+ +	5A	+						
GREAT LAKES	STEUBEN CO	40500010801	INJ0181_T1009	FAWN RIVER	3	3	3														
GREAT LAKES	STEUBEN CO	40500010801	INJ0181_T1010	SNOW LAKE INLET	3	3	3														
GREAT LAKES	STEUBEN CO	40500010801	INJ0181_T1011	MARSH LAKE INLET	3	3	3								_						
GREAT LAKES GREAT LAKES	STEUBEN CO STEUBEN CO	40500010801 40500010802	INJ0181_T1012 INJ0182 01	SEVEN SISTERS LAKES INLET TAMARACK LAKE INILET	3	3	3		-+-+	+	_		+		+-				+		
GREAT LAKES	STEUBEN CO	40500010802	INJ0182_T1001	CROOKED LAKE INLET	3		3			+ +			+		+	+ + + +			+		
GREAT LAKES	STEUBEN CO	40500010802	INJ0182_T1002	CROOKED LAKE INLET	3	3	3						1 1								
GREAT LAKES	STEUBEN CO	40500010802	INJ0182_T1003	CROOKED LAKE INLET	3	3	3														
GREAT LAKES	STEUBEN CO	40500010802	INJ0182_T1004	GAGE LAKE INLET		3		\sqcup													
GREAT LAKES	STEUBEN CO	40500010802	INJ0182_T1005	TAMARACK LAKE INLET		3		\vdash		+	_	+	+					+ +	+		
GREAT LAKES GREAT LAKES	STEUBEN CO STEUBEN CO	40500010802 40500010803	INJ0182_T1006 INJ0183 01	WARNER LAKE INLET CROOKED CREEK	3		2	\vdash	- -	+ +	-	+ + -	+ +		+	+ + + +					
GREAT LAKES	STEUBEN CO	40500010803	INJ0183 T1001	JIMMERSON LAKE INLET	2		2			1 1			+ +		+	1 1 1					
GREAT LAKES	STEUBEN CO	40500010803	INJ0183_T1002	JIMMERSON LAKE INLET	3	3	3														
GREAT LAKES	STEUBEN CO	40500010803	INJ0183_T1003	JIMMERSON LAKE INLET		+ - +	3														
GREAT LAKES	STEUBEN CO	40500010803	INJ0183_T1004	BELL LAKE DITCH		+ - +	2	\vdash	-+-	+	_		+		_						
GREAT LAKES GREAT LAKES	STEUBEN CO STEUBEN CO	40500010803 40500010804	INJ0184_01 INJ0184 T1001	CROOKED CREEK CROOKED CREEK - UNNAMED TRIBUTARY	3	5A 3	3	\vdash		+ +	-	5A	+		-	+ + + + +					
GREAT LAKES	STEUBEN CO	40500010804	INJ0184_T1001	CROOKED CREEK - UNNAMED TRIBUTARY		3	3			+ +			+		+	+ + + +			+		
GREAT LAKES	STEUBEN CO	40500010805	INJ0185_01	FAWN RIVER	3	3	3														
GREAT LAKES	STEUBEN CO	40500010805	INJ0185_02	FAWN RIVER		3	3														
GREAT LAKES	LAGRANGE CO	40500010805	INJ0185_02A	FAWN RIVER - UNNAMED DITCHES	3	3	3	\vdash	-+-	+	_		+		_						
GREAT LAKES GREAT LAKES	LAGRANGE CO LAGRANGE CO	40500010805 40500010806	INJ0185_02B INJ0186_01	FAWN RIVER - UNNAMED DITCHES FAWN RIVER	3	3	3	\vdash	-+	+	-	+ +	+		+	+ + + +	-		+		
GREAT LAKES	LAGRANGE CO	40500010806	INJ0186_01A	FAWN RIVER - UNNAMED DITCHES	3	3	3						+ +		+	1 1 1					
GREAT LAKES	LAGRANGE CO	40500010806	INJ0186_02	FAWN RIVER	3	3	3														
GREAT LAKES	LAGRANGE CO	40500010806	INJ0186_T1001	WENGER DITCH	3	3	3														
GREAT LAKES	LAGRANGE CO	40500010807	INJ0187_01	FAWN RIVER	3	2	3		-	+	_		+			+			-		
GREAT LAKES GREAT LAKES	LAGRANGE CO STEUBEN CO	40500010807 4050001090050	INJ0187_T1001 INJ0195 T1040	WENGER DITCH ORLAND TRIB	3	3	3	\vdash	-+	+	-	+ +	+		+	+ + + +	-		+		
GREAT LAKES	STEUBEN CO	4050001030030	INJ0193_11040	PIGEON CREEK	2	4A				1 1		4A	+ +		+	1 1 1					
GREAT LAKES	STEUBEN CO	40500011001	INJ01A1_01A	PIGEON CREEK - UNNNAMED TRIBUTARY	3	3															
GREAT LAKES			INJ01A1_T1001			4A						4A									
GREAT LAKES	STEUBEN CO	40500011001	_	METZ DITCH		4A		\vdash	-	+	-	4A	+		-	+		+	-		
GREAT LAKES GREAT LAKES	STEUBEN CO STEUBEN CO	40500011001 40500011001	INJ01A1_T1002A INJ01A1 T1003	METZ DITCH - UNNAMED TRIBUTARY COLE DITCH		3		\vdash	+	++	+	++	+	 	+	+ + -	\vdash	+			
GREAT LAKES	STEUBEN CO	40500011001	INJ01A1_T1003	COLE DITCH - UNNAMED TRIBUTARY		3			 	+ +	+	+ +	+	 	\dashv	 	 	+ +			
GREAT LAKES	STEUBEN CO	40500011001	INJ01A1_T1004	BERLIEN DITCH		4A						4A									
GREAT LAKES			INJ01A1_T1004A			3															
GREAT LAKES	STEUBEN CO	40500011002	INJ01A2_01	PIGEON CREEK		4A		\vdash	-	+	+	4A	+	5A		+		+	-		
GREAT LAKES GREAT LAKES	STEUBEN CO STEUBEN CO	40500011002 40500011002	INJ01A2_T1001 INJ01A2_T1002	JACK DITCH JOHNSON DITCH		4A 3		\vdash	+	+	+	4A	+		-	+ + + -		++		 	
GREAT LAKES	STEUBEN CO	40500011002	INJ01A2_11002 INJ01A2_T1003	PIGEON CREEK - UNNAMED TRIBUTARY		4A		 		+	+	4A	+	 	+	 	-	++	+	 	
GREAT LAKES	STEUBEN CO	40500011002		MUD CREEK		4A			5.4	1	\neg	4A		4A	\dashv	 		1			
GREAT LAKES	STEUBEN CO	40500011002	INJ01A2_T1004A	MUD CREEK - UNNAMED DITCHES		3															
GREAT LAKES	STEUBEN CO	40500011003	INJ01A3_01	PIGEON CREEK		4A		$\vdash \vdash$		+	\perp	4A	+			+		\perp	1		
GREAT LAKES	STEUBEN CO	40500011003	INJ01A3_T1001	PIGEON CREEK - UNNAMED TRIBUTARY		4A		\vdash	+	+	+	4A	+			+ + + +		+	+		
GREAT LAKES GREAT LAKES	STEUBEN CO STEUBEN CO	40500011003 40500011003	INJ01A3_T1002 INJ01A3_T1003	PIGEON CREEK - UNNAMED TRIBUTARY PIGEON CREEK - UNNAMED TRIBUTARY		3 4A		\vdash	++	+ +	+	4A	+	5A	+	+ + + +		++-	+		
GREAT LAKES	STEUBEN CO	40500011003	INJ01A3_T1004	JOHNSON DITCH		4A				+ +	\dashv	4A	+	5A	\top	 		+ +			
GREAT LAKES	STEUBEN CO	40500011003	INJ01A3_T1005	JOHNSON DITCH - UNNAMED TRIBUTARY	3	4A	3				工	4A									
GREAT LAKES	STEUBEN CO	40500011003	INJ01A3_T1006	INLET TO MUD LAKE		3		\Box		\bot \bot			$\perp \Box$								
GREAT LAKES	STEUBEN CO	40500011004	INJ01A4_01	SMATHERS DITCH		3		\vdash	-	+	+	10	+	FA		+		+	+		
GREAT LAKES GREAT LAKES	STEUBEN CO STEUBEN CO	40500011004 40500011004	INJ01A4_02 INJ01A4 T1001	TURKEY CREEK CONRAD DITCH		4A 3		 	++	+	+	4A	+	5A	+	+ + + -	 	+ +	+		
	31 LODEIN CO	.5500011004		INLET TO LITTLE TURKEY LAKE		3		-		+			-		-	+ + + +	-		+	 	

BASIN	COUNTY	HYDROLOGIC UNIT CODE	ASSESSMENT UNIT ID	ASSESSMENT UNIT NAME		TK UP	\$ 15 15 10 10 10 10 10 10 10 10 10 10 10 10 10	Supit Suut	NUM ICH		de la	Single St.	se'd se			ENT S	STEP SEP		SE PASTICE	\$2 84 84 84 84 85 8	Age str	Or Ode July	in the factory	30
					PQ.	X/40/	184 184 454	Ville O	24/ Sig/	'OR / 31	3 / 35/	%)/	ther M	BIL WEL		*\5*\		///	//	//	//	//		
GREAT LAKES	STEUBEN CO	40500011004	INJ01A4_T1003	TURKEY CREEK - UNNAMED TRIBUTARY		4A	3					4A												
GREAT LAKES GREAT LAKES	STEUBEN CO STEUBEN CO	40500011004 40500011005	INJ01A4_T1005 INJ01A5 01	DEETZ DITCH TURKEY CREEK	5A 5A	4A 4A	3		_		_	4A 4A	+	5A	+	-	+ +	-				 	+	
GREAT LAKES	STEUBEN CO	40500011005	INJ01A5_01	TURKEY CREEK		-	3					5A		5A	+++		+ +	+ +					+ +	-
GREAT LAKES	LAGRANGE CO	40500011005	INJ01A5_T1001	MUD CREEK	2	4A	3					4A												-
GREAT LAKES	STEUBEN CO	40500011005	INJ01A5_T1001A	MUD CREEK - UNNAMED TRIBUTARY	3	3	3																	
GREAT LAKES GREAT LAKES	STEUBEN CO STEUBEN CO	40500011005 40500011005	INJ01A5_T1001B	INLET TO BIG TURKEY LAKE INLET TO BIG TURKEY LAKE	3	3	3	+	_			_	+		+	-	+ +	+ +				1		
GREAT LAKES	STEUBEN CO	40500011005	INJ01A5_T1001C INJ01A5_T1001D	INLET TO BIG TURKEY LAKE	3	3	3		-			-		-+	+++	-	+ +	+++					+	
GREAT LAKES	STEUBEN CO	40500011005	INJ01A5_T1002	MUD CREEK - UNNAMED TRIBUTARY		4A	3					4A	1 1										1	
GREAT LAKES	STEUBEN CO	40500011006	INJ01A6_01	PIGEON CREEK	2	2	3																	
GREAT LAKES	STEUBEN CO	40500011006	INJ01A6_02	PIGEON CREEK	2	-	3								+								+	
GREAT LAKES GREAT LAKES	STEUBEN CO STEUBEN CO	40500011006 40500011006	INJ01A6_02A INJ01A6_02B	PIGEON CREEK - UNNAMED TRIBUTARY INLET TO HOGBACK LAKE		-	3		-				+ +		+++	-	+ +						+	
GREAT LAKES	STEUBEN CO	40500011006	INJ01A6_T1001	INLET TO GOLDEN LAKE			3		_		\vdash	\dashv	+	-+	 	\dashv	+ +	+				+ +	+ +	
GREAT LAKES	STEUBEN CO	40500011006	INJ01A6_T1001A	INLET TO GOLDEN LAKE - UNNAMED TRIBUTARY	3		3																	
GREAT LAKES	STEUBEN CO	40500011006	INJ01A6_T1001B	INLET TO GOLDEN LAKE - UNNAMED TRIBUTARY			3	\perp		\perp			\perp	_	\bot		+	\perp		\Box				
GREAT LAKES GREAT LAKES	STEUBEN CO STEUBEN CO	40500011006 40500011006	INJ01A6_T1002 INJ01A6_T1003	INLET TO GOLDEN LAKE PIGEON CREEK - UNNAMED TRIBUTARY		4A 3	3	+	_	+		4A	+		+++	+	+	+				+	+	
GREAT LAKES	STEUBEN CO	40500011006	INJ01A6_T1003	PIGEON CREEK - UNNAMED TRIBUTARY		3		+ +		+ +			+	_	 	\dashv	+ +	+	-			+ +	+	
GREAT LAKES	STEUBEN CO	40500011006	INJ01A6_T1003B	PIGEON CREEK - UNNAMED TRIBUTARY	3	3	3																	-
GREAT LAKES	STEUBEN CO	40500011006	INJ01A6_T1004	INLET TO SILVER LAKE		-	3]	
GREAT LAKES	STEUBEN CO	40500011006	INJ01A6_T1005	INLET TO SILVER LAKE			3	+	_				+		+	_	+ +	+					+	
GREAT LAKES GREAT LAKES	STEUBEN CO STEUBEN CO	40500011007 40500011007	INJ01A7_01 INJ01A7_01A	PIGEON CREEK PIGEON CREEK - UNNAMED TRIBUTARY			3						+ -		+++		+ +						+	
GREAT LAKES	STEUBEN CO	40500011007	INJ01A7_02	PIGEON CREEK			3																+	
GREAT LAKES	STEUBEN CO	40500011007	INJ01A7_T1001	INLET TO OTTER LAKE		4A	3					4A		5A										
GREAT LAKES	LAGRANGE CO	40500011008	INJ01A8_01	PIGEON CREEK - UNNAMED TRIBUTARY			3						\perp			_	1 1	\perp					4	
GREAT LAKES GREAT LAKES	LAGRANGE CO LAGRANGE CO	40500011008 40500011008	INJ01A8_T1001 INJ01A8 T1002	MAUMEE DITCH INLET TO MUD LAKE	3 5A	4A 4A	3		-			4A 4A	+ +	5A	+++	-	+ +						+	
GREAT LAKES	LAGRANGE CO	40500011008	INJ01A8_T1002A	INLET TO TAYLOR LAKE		-	3					4A	+ +	JA	+ + +								+ +	
GREAT LAKES	LAGRANGE CO	40500011008	INJ01A8_T1003	MUD LAKE INLET - UNNAMED TRIBUTARY	3	3	3																	
GREAT LAKES	LAGRANGE CO	40500011008	INJ01A8_T1004	INLET TO BIG LONG LAKE	3	3	3	\perp					\perp		\bot	_		\perp					4	
GREAT LAKES GREAT LAKES	LAGRANGE CO LAGRANGE CO	40500011008 40500011008	INJ01A8_T1005 INJ01A8_T1006	BIG LONG LAKE OUTLET INLET TO PRETTY LAKE	3	3	3		-	+			+		+		+ +	+++					+	
GREAT LAKES	LAGRANGE CO	40500011008	INJ01A8 T1006A	INLET TO PRETTY LAKE - UNNAMED TRIBUTARY	3		3																+ +	
GREAT LAKES	LAGRANGE CO	40500011008	INJ01A8_T1007	PRETTY LAKE OUTLET	3	3	3																	
GREAT LAKES	LAGRANGE CO	40500011008	INJ01A8_T1008	INLET TO LITTLE TURKEY LAKE			3	\perp					\perp		\bot	_		\perp					4	
GREAT LAKES GREAT LAKES	LAGRANGE CO LAGRANGE CO	40500011008 40500011009	INJ01A8_T1008A INJ01A9 01	INLET TO LITTLE TURKEY LAKE - UNNAMED TRIBUTARY PIGEON CREEK	3 5A		3		_			4A	+	5A	+	-	+ +	-				 	+	
GREAT LAKES	LAGRANGE CO	40500011009	INJ01A9_01 INJ01A9_T1001	PIGEON CREEK - UNNAMED TRIBUTARY		3						44	+	ЭА	+++		+ +	+ +					+	
GREAT LAKES	LAGRANGE CO	40500011009	INJ01A9_T1001A	PIGEON CREEK - UNNAMED TRIBUTARY		3																		
GREAT LAKES	LAGRANGE CO	40500011010	INJ01AA_01	PIGEON CREEK		5A						5A												
GREAT LAKES GREAT LAKES	LAGRANGE CO LAGRANGE CO	40500011010 40500011010	INJ01AA_02 INJ01AA 02A	TURKEY CREEK TURKEY CREEK - UNNAMED TRIBUTARY		3			_				+		+	-	+ +	-				 	+	
GREAT LAKES	LAGRANGE CO	40500011010	INJ01AA_02A	TURKEY CREEK		4A			-			4A		-+	+++	-	+ +	+++					+	
GREAT LAKES	LAGRANGE CO	40500011010	INJ01AA_T1001	PIGEON CREEK - UNNAMED TRIBUTARY		3							1 1										1	
GREAT LAKES	LAGRANGE CO	40500011010	INJ01AA_T1001A	PIGEON CREEK - UNNAMED TRIBUTARY		3																	1	
GREAT LAKES	STEUBEN CO	4050001110010	INJ01B1_00	RYAN DITCH AND OTHER TRIBUTARYS		3 5A		+	_	\dashv	\vdash	5A	+	-+	+++	+	+	+		\vdash	_	+	+	
GREAT LAKES GREAT LAKES	LAGRANGE CO LAGRANGE CO	40500011101 40500011101	INJ01B1_01 INJ01B1_02	FLY CREEK, EAST FLY CREEK, EAST		4A		+ +	+	++		4A	+		+++	+	++	+		 		+ +	+	
GREAT LAKES	LAGRANGE CO	40500011101	INJ01B1_T1001	ROYER LAKE INLET		3							+		 	\dashv	+ +	+ +					+ +	
GREAT LAKES	LAGRANGE CO	40500011101	INJ01B1_T1001A	ROYER LAKE INLET		3																		
GREAT LAKES	LAGRANGE CO	40500011101	INJ01B1_T1002	ROYER LAKE INLET		3		\dashv		\dashv			\perp		+++	\perp	+	+				+	+	
GREAT LAKES GREAT LAKES	LAGRANGE CO LAGRANGE CO	40500011101 40500011101	INJ01B1_T1003 INJ01B1 T1004	FISH LKAE INLET STONER DITCH		3 4A		+	_	\dashv	5A	44	+	5A	+++	+	++	++	_			+	+	
GREAT LAKES	LAGRANGE CO	40500011101	INJ01B1_11004	FLY CREEK		4A		\dashv	_	+		4A	+	5,1	 	\dashv	+ +	+				+ +	+ +	
GREAT LAKES	LAGRANGE CO	40500011102	INJ01B2_02	FLY CREEK	5A	4A	3					4A		5A										
GREAT LAKES	LAGRANGE CO	40500011103	INJ01B3_01	PIGEON RIVER		4A		\perp		\bot		4A	\perp	5A	\bot		+	+		\Box				
GREAT LAKES GREAT LAKES	LAGRANGE CO LAGRANGE CO	40500011103 40500011003	INJ01B3_02 INJ01B3_03	PIGEON RIVER PIGEON RIVER		4A 4A		+		+		4A 4A	+	5A	+++		+	+		\vdash		+	+	
GREAT LAKES	LAGRANGE CO	40500011003	INJ01B3_03 INJ01B3_T1001	CLINE LAKE INLET		3 3		+ +		+ +		70	+	JA	 	\dashv	+ +	+	-			+ +	+	
GREAT LAKES	LAGRANGE CO	40500011103	INJ01B3_T1002	PIGEON RIVER - UNNAMED TRIBUTARY		4A						4A												
GREAT LAKES	LAGRANGE CO	40500011103	_	PIGEON RIVER - UNNAMED TRIBUTARY		3											$+ \mathbb{T}$	\bot					1	
GREAT LAKES GREAT LAKES	LAGRANGE CO LAGRANGE CO	40500011103 40500011103	INJ01B3_T1002B INJ01B3_T1003	PIGEON RIVER - UNNAMED TRIBUTARY PIGEON RIVER - UNNAMED TRIBUTARY		3 5A		+	_	\dashv	\vdash	5A	+	_	+++	+	+ +	+				+ +	+	
OVEN LAVES	LAGRANGE CO	40300011103	IIIN10727_17002	LIGEON WAEV - CHANNED IVIDOLINKI	3	ЭА	3					JH								1 1				

BASIN COUNTY HYDROLOGIC UNIT CODE ASSESSMENT UNIT ID ASSESSMENT UNIT NAME COUNTY	L HEEL WAS	*/ 40° / 20° 40° / 20° /		////	~ · /	/ / / 🏋
GREAT LAKES LAGRANGE CO 40500011103 INJ01B3_T1005 ONTARIO MILLPOND INLET 3 4A 3 4A GREAT LAKES LAGRANGE CO 40500011103 INJ01B3_T1006 MASSASSAUGA MARSH 3 3 3 3 0 GREAT LAKES LAGRANGE CO 40500011104 INJ01B4_01 BUCK CREEK 3 4A 3 0 4A					///	
GREAT LAKES LAGRANGE CO 40500011103 INJ01B3_T1006 MASSASSAUGA MARSH 3 3 3 3 3 4A 3 4A 3 4A 4A						
GREAT LAKES LAGRANGE CO 40500011104 INJ01B4_01 BUCK CREEK 3 4A 3 4A 3 4A						
			+ + + -			
GREAT LAKES LAGRANGE CO 40500011104 INJ01B4_T1001 BUCK CREEK 3 3 3 1 1 1 1 1 1 1						
GREAT LAKES LAGRANGE CO 40500011104 INJ01B4_T1001A BUCK CREEK - UNNAMED TRIBUTARY 3 3 3 3						
GREAT LAKES LAGRANGE CO 40500011104 INJ0184_T1002 BUCK CREEK, EAST 3 4A 3 4A 4A GREAT LAKES LAGRANGE CO 40500011104 INJ0184_T1003 BUCK CREEK DITCH, EAST 3 4A 3 4A 3			+			
GREAT LAKES LAGRANGE CO 40500011104 INJ0184_T1003 BUCK CREEK DITCH, EAST 3 4A 3 4A 4A GREAT LAKES LAGRANGE CO 40500011104 INJ0184_T1004 MCMANUS DITCH 3 </td <td>-</td> <td></td> <td> </td> <td></td> <td> </td> <td> </td>	-		 		 	
GREAT LAKES LAGRANGE CO 40500011105 INJ01B5_01 PAGE DITCH 5A 4A 3	5A		 			
GREAT LAKES LAGRANGE CO 40500011105 INJ01B5_01A SHIPSHEWANA LALKE - INLET 3 3 3 3						
GREAT LAKES LAGRANGE CO 40500011105 INJ01B5_T1001 COTTON LAKE DITCH 3 3 3 3						
GREAT LAKES LAGRANGE CO 40500011105 INJ01B5_T1002 PAGE DITCH - UNNAMED TRIBUTARY 5A 4A 3 4A	5A					
GREAT LAKES LAGRANGE CO 40500011105 INJ01B5_T1003 TRUSDALE DITCH 3 4A 3 4A 3 4A 4A GREAT LAKES LAGRANGE CO 40500011105 INJ01B5_T1003A TRUSDALE DITCH - UNNAMED TRIBUTARY 3 3 3 3 3 3 3 3 3 3 3 3 3 3 3 3 3 3 3 3 <	++	- 	+ + +		 	
GREAT LAKES LAGRANGE CO 40500011106 INJ0186_01 PIGEON RIVER 2 2 2 2	++		 			
GREAT LAKES LAGRANGE CO 40500011106 INJ0186_02 PIGEON RIVER 2 4A 5B 4A			5B			
GREAT LAKES LAGRANGE CO 40500011106 INJ01B6_T1001 ROWE DITCH 2 3 3	\perp	$\overline{}$	 			
GREAT LAKES LAGRANGE CO 40500011106 INJ0186_T1002 VAN NATTA DITCH 2 4A 5B 4A GREAT LAKES LAGRANGE CO 40500011107 INJ0187_01 PIGEON RIVER 2 3 3 INJ0187_01 INJ0	+	- - - 	5B	 		
GREAT LAKES LAGRANGE CO 40500011107 INJ01B7_01 PIGEON RIVER 2 3 3 IIII GREAT LAKES LAGRANGE CO 40500011107 INJ01B7_01A PIGEON RIVER - UNNAMED TRIBUTARY 2 3 3 IIII	+	- - - 	+ + +	 		
GREAT LAKES LAGRANGE CO 40500011107 INJ0187_T1001 FETCH DITCH 5A 4A 3	5A		1 1 1			
GREAT LAKES ELKHART CO 40500011107 INJ01B7_T1001A FETCH DITCH - UNNAMED TRIBUTARY 2 3 3						
GREAT LAKES LAGRANGE CO 40500011107 INJ01B7_T1001B FETCH DITCH 2 3 3						
GREAT LAKES INJ01BB_T1007 5A 5A 3 5A 5A GREAT LAKES INJ01C1_03 2 5A 3 5A 5A	5A					
GREAT LAKES LAGRANGE CO 40500011201 INJ01C1_04 EMMA CREEK 3 3 3 3			 			
GREAT LAKES INJO1C1_T1002 3 3 3						
GREAT LAKES LAGRANGE CO 40500011201 INJ01C1_T1005 EMMA LAKE INLET 5A 3 3 5A	5A					
GREAT LAKES LAGRANGE CO 40500011201 INJO1C1_T1005A EMMA LAKE INLET - UNNAMED TRIBUTARY 3 3 3 3						
GREAT LAKES LAGRANGE CO 40500011201 INJ01C1_T1006 EMMA LAKE INLET 3			+ + + -			
GREAT LAKES LAGRANGE CO 40500011201 INJ01C1_T1007 EMMA CREEK - UNNAMED TRIBUTARY 3 3 3 3 3			1 1 1			
GREAT LAKES LAGRANGE CO 40500011201 INJ01C1_T1008 HOSTETLER DITCH 3 3 3 3						
GREAT LAKES LAGRANGE CO 40500011201 INJ01C1_T1008A HOSTETLER DITCH 3 3 3 3	\perp					
GREAT LAKES LAGRANGE CO 40500011201 INJ01C1_T1009 FARVER DITCH 3			+			
GREAT LAKES LAGRANGE CO 40500011201 INJOIC1_T1009A FARVER DITCH - UNINAMED TRIBUTARY 3 3 3 3 0 0 0 0 0 0 0 0 0 0 0 0 0 0 0	++		+ + +			+++
GREAT LAKES LAGRANGE CO 40500011201 INJ01C2_01 LITTLE ELKHART RIVER 3 3 3 3						
GREAT LAKES LAGRANGE CO 40500011201 INJ01C2_T1001 LITTLE ELKHART RIVER - UNNAMED TRIBUTARY 5A 5A 3 5A 3 5A	5A					
GREAT LAKES ELKHART CO 40500011203 INJ01C3_01 ROWE EDEN DITCH 3 3 3 3 3 1	\rightarrow		+			
GREAT LAKES LAGRANGE CO 40500011203 INJ01C3_01A ROWE EDEN DITCH - UNNAMED TRIBUTARY 3 3 3 3 3 3 3 3 3 3 3 3 3 3 3 3 3 3 3			+ + + -			+++
GREAT LAKES ELKHART CO 40500011203 INJ01C3_T1002 ROWE EDEN DITCH - UNNAMED TRIBUTARY 3 3 3 3 3 3 3 3 3	++		 			
GREAT LAKES LAGRANGE CO 40500011204 INJ01C4_03 LITTLE ELKHART RIVER 2 5A 3 5A						
GREAT LAKES ELKHART CO 40500011204 INJOIC4_04 LITTLE ELKHART RIVER 3 5A 3 5A	\perp	-	+			
GREAT LAKES INJ01C4_T1001 3 3 3 3 3 3 3 3 3 3 3 3 3 3 3 5 5 3 3 3 5 5 3 3 3 5 5 3 3 3 5 5 3 3 3 5 5 3 3 3 3 5 5 3 3 3 3 5 5 3 3 3 3 5 5 3 3 3 3 5 5 3 3 3 3 5 5 3 3 3 3 5 5 3 3 3 3 5 5 3 3 3 3 5 5 3 3 3 3 5 5 3 3 3 3 5 5 3 3 3 3 5 5 3 3 3 3 5 5 3 3 3 3 5 5 3 3 3 3 5 5 3 3 3 3 6 5 3 3 3 3 6 5 3 3 3 3 6 5 3 3 3 3 7 5 3 3 3 3 7 5 3 3 3 3 7 5 3 3 3 3 8 5 3 3 3 3 8 5 3 3 3 3 8 5 3 3 3 3 8 5 3 3 3 3 9 5 3 3 3 3	+		+ + + -	 	++	
GREAT LAKES ELKHART CO 40500011204 INJOIC4_11004 INJAINER DITCH UNIXAMED TRIBUTARY 3 3 3 3	++		+ + + -			
GREAT LAKES LAGRANGE CO 40500011204 INJ01C4_T1005 MATHER DITCH - UNNAMED TRIBUTARY 3 3 3 3						
GREAT LAKES ELKHART CO 40500011204 INJ01C4_T1007 EAST LAKE DITCH 3 3 3 3						
GREAT LAKES ELKHART CO 40500011205 INJ01C5_02 LITTLE ELKHART RIVER 5A 5A 3 3 3 5A 5A 3 <td>5A</td> <td>- - - </td> <td>+ + + -</td> <td></td> <td>+</td> <td></td>	5A	- - - 	+ + + -		+	
GREAT LAKES ELKHART CO 40500011205 INJ01C5_02A LITTLE ELKHART RIVER - UNNAMED TRIBUTARY 3 3 3 3 3 3 3 3 GREAT LAKES ELKHART CO 40500011205 INJ01C5_02C LITTLE ELKHART RIVER - UNNAMED TRIBUTARY 3 3 3 3 3 3 3 3	++	- 	+ + +		 	
GREAT LAKES ELKHART CO 40500011205 INJUIC5_03 LITTLE ELKHART RIVER 3 2 3	++		 	 		
GREAT LAKES INJ01C5_T1002 2 3 3						
GREAT LAKES ELKHART CO 40500011205 INJO1C5_T1003 LITTLE ELKHART RIVER - UNNAMED TRIBUTARY 3 2 3	\perp		+			
GREAT LAKES ELKHART CO 40500011205 INJ01C5_T1003A HILDRETH DITCH 3	-+-	- - - 	5B	 		
GREAT LAKES INJUCC_TITUTA 2 2 36	++	- - - 	1 30		 	
GREAT LAKES ELKHART CO 40500011303 INJ01D5_01 ST. JOSEPH RIVER 5A 2 5B IIIIIIIIIIIIIIIIIIIIIIIIIIIIIIIIIIII	5A		5B			
GREAT LAKES ELKHART CO 40500011305 INJ01D5_T1001 TOWNSHIP DITCH 3 3 3 3						
GREAT LAKES ELKHART CO 40500011305 INJ01D5_T1001A YORK TOWNSHIP DITCH - UNNAMED TRIBUTARY 3 3 3 3	-		+			
GREAT LAKES ELKHART CO 40500011305 INJ01D5_T1002 YORK TOWNSHIP DITCH 3	+	- - - 	+ + +	 	 	
GREAT LAKES ELKHART CO 4050001305 INJ01D5_T1005 YORK TOWNSHIP DITCH - UNNAMED TRIBUTARY 3 3 3 3	++	 	 			

GREAT LAKES ELIMANT CO 40500011403 IND1E3_01 CHRISTMAN CREEK UNIVERSITY UNIVERSITY	
GREAT LAKES ELKHART CO 4050001140070 NIOLEY T1020 MATHERS DITCH 2 3 3 3	
GREAT LAKES NOBLE CO	
GREAT LAKES LAGRANGE CO 40500011502 NU01F2 01 LITTLE ELHART CREEK 3 3 3 3 3 3 4 5 5 5 5 5 5 5 5 5	
GREAT LAKES LAGRANGE CO 40500011502 INI01F2_02 UTTLE ELKHART CREEK 3 3 3 3 3 3 4 5 5 5 5 5 5 5 5 5	
GREAT LAKES	
GREAT LAKES LAGRANGE CO 40500011502 INJ01F2_T1002 LITTLE ELKHART CREEK 3 3 3 3 3 4 5 5 5 5 5 5 5 5 5	
GREAT LAKES NOBLE CO 40500011502 INJ01F2_T1003 WITMER LAKE INLET 3 3 3 3 3 3 4 5 5 5 5 5 5 5 5 5	
GREAT LAKES LAGRANGE CO	
GREAT LAKES LAGRANGE CO 40500011502 INJ01F2_T1005 DALLAS LAKE INLET 3	
GREAT LAKES LAGRANGE CO 40500011503 INJ01F3_01 OLIVER LAKE OUTLETOTHER TRIBS 3 <th< td=""><td></td></th<>	
GREAT LAKES LAGRANGE CO 40500011503 INJ01F3_T1001A MARTIN LAKE INLET - UNNAMED TRIBUTARY 3	
GREAT LAKES LAGRANGE CO 40500011501 INJ01F3_T1001B MARTIN LAKE INLET - UNNAMED TRIBUTARY 3	
GREAT LAKES LAGRANGE CO 4050011503 INJ01F3_T1002 OLIN LAKE INLET 3	
GREAT LAKES LAGRANGE CO 40500011503 INJ01F3_T1003 OLIVER LAKE INLET 3	
GREAT LAKES LAGRANGE CO 40500011503 INJ01F3_T1004 OLIVER LAKE INLET 3	
GREAT LAKES LAGRANGE CO 40500011503 INJ01F3_T1006 DOVE CREEK 3	
GREAT LAKES LAGRANGE CO 40500011503 INJ01F3_T1008 QUOG LAKE OUTLET 3 4 1 2 4 3 3 3 3 3 3 3 3 3 3 4 3 4 3 4 3 4 3 4 3 4 3 4 3 4 3 4 3 4 3 4 3 4 3 4 3 4 3 4 3 4 3 4 3 4	
GREAT LAKES LAGRANGE CO 40500011503 INJ01F3_T1009 MESSICK LAKE INLET 3 3 3 3	
GREAT LAKES LAGRANGE CO 40500011503 INJOIF3 1010 HACKENBURG LAKE OUTLET	
GREAT LAKES ELKHART CO 4050001150030 INJ01F3_T1325 NORTH FORK PINE CREEK 2 3 3	
GREAT LAKES ELKMAKT CO 4050001150050 INDUTYS_11525 NORTH FORK FINE CREEK 2 3 3 3 3 3 3 3 3 3	
GREAT LAKES NOBLE CO 40500011504 INJ01F4_T1001 ROUND LAKE INLET 3 3 3 3	
GREAT LAKES NOBLE CO 40500011504 INJ01F4_T1002 WATERHOUSE DITCH 3 3 3 3 3 4 1 2 2 2 2 2 2 2 2 2 2 2 3 3 3 3 3 3 3 3 3 3 3 3 3 3 3 3 3 3 3	
GREAT LAKES NOBLE CO 40500011504 INJ01F4_T1003 BIXLER LAKE DITCH 3 3 3	
GREAT LAKES NOBLE CO 40500011504 INJ01F4_T1003A BIXLER LAKE INLET 3 3 3 3 S S S S S S S S S S S S S S S	
GREAT LAKES NOBLE CO 40500011504 INJ01F4_T1003B BIXLER LAKE INLET 3	
GREAT LAKES NOBLE CO 40500011504 INJ01F4 T1004 HALL LAKE OUTLET 3 3 3 3	
GREAT LAKES NOBLE CO 40500011505 INJ01F5_01 ELKHART RIVER, MIDDLE BRANCH 5A 5A 3 5A	
GREAT LAKES NOBLE CO 40500011505 INJ01F5_T1001 OVIATT DITCH 3 3 3 3 3 3 4 4 4 5 4 5 6 7 6 7 6 7 7 7 8 7 8 7 8 7 8 7 8 7 8 9 8 9 8 9 <	
GREAT LAKES NOBLE CO 40500011505 INJ01F5_T1002 OVIATT DITCH 3 3 3	
GREAT LAKES NOBLE CO 40500011505 INJ01F5_T1003 LATTA LAKE INLET 3	
GREAT LAKES NOBLE CO 40500011506 INJ01F6_01 ELKHART RIVER, NORTH BRANCH 2 3 3 S S S S C 40500011506 INJ01F6_02 ELKHART RIVER, NORTH BRANCH 2 3 2 3 2 2 3 2 3 2 3 2 3 2 3 2 3 2 3 2 3 4 3 4 3 4 3 4 4 3 4 4 3 4 4 3 4 4 4 3 4 <	
GREAT LAKES NOBLE CO 40500011506 INJ01F6 T1001 ELKHART RIVER, NORTH BRANCH - UNNAMED TRIBUTARY 2 3 3 3	
GREAT LAKES LAGRANGE CO 40500011506 INJ01F6_T1002 ELKHART RIVER, NORTH BRANCH - UNNAMED TRIBUTARY 3 3 3 3	
GREAT LAKES NOBLE CO 40500011506 INJ01F6_T1003 ELKHART RIVER, NORTH BRANCH - UNNAMED TRIBUTARY 2 3 3	
GREAT LAKES NOBLE CO 40500011506 INJ01F6_T1004 JONES LAKE INLET 2 3 3 3	
GREAT LAKES NOBLE CO 40500011506 INJ01F6_T1005 GRETZINGER DITCH 3	- - - - - - - - - - - - - - - - - - -
GREAT LAKES NOBLE CO 40500011506 INJ01F6_T1006 DRY RUN 3 3 3 3 3 3 4 5 A C C C A C A C A C C A C C A C<	
GREAT LAKES NOBLE CO 40500011506 INJUSTF_T1001 ELKHART RIVER, NORTH BRANCH - UNNAMED TRIBUTARY 2 5A 3 5A 5A 5A 5A 5A 5A 5A	
GREAT LAKES NOBLE CO 40500011506 INJ01F7_T1002 BOYD DITCH	
GREAT LAKES NOBLE CO 40500011507 INJ01F7_T1003 HUSTON DITCH 2 3 3 1 1 1 2 3 3 1 1 2 3 3 1 1 2 3 3 1 1 2 3 3 1 1 2 3 3 1 1 2 3 3 1 1 2 3 3 1 1 2 3 3 1 1 2 3 3 1 1 2 3 3 3 3 3 3 3 3 3 3 3 3 3 4 3 3 4 3 4 3 4 3 4 4 3 4 <	
GREAT LAKES NOBLE CO 40500011507 INJ01F7_T1004 JACOBS DITCH	
GREAT LAKES NOBLE CO 40500011601 INJ01G1_T1001 THUMMA DITCH 3 3 3 3 0 0 0 0 0 0 0 0 0 0 0 0 0 0 0	
GREAT LAKES NOBLE CO 40500011601 INJ01G1_T1002 CHAIN O LAKES INLET 3	
GREAT LAKES NOBLE CO 40500011601 INJUIGI_T1005 LONG LAKE OUTLET 3 3 3 3 1 1 1 1 1 1	
GREAT LAKES NOBLE CO 40500011601 INJ01G1_T1005 HELTZEL DITCH 3 3 3 1 1 1 1 1 1 1	
GREAT LAKES NOBLE CO 40500011601 INJ01G1_T1006 SAND LAKE OUTLET 3 3 3 3	
GREAT LAKES NOBLE CO 40500011602 INJ01G2_01 CARROL CREEK	
GREAT LAKES NOBLE CO 40500011602 INJ01G2_T1001 BEAL BRANCH 3 3 3 3 S	
GREAT LAKES NOBLE CO 40500011602 INJ01G2_T1002 BEAR LAKE INLET 3	- - - - - - - - - - - - - - - - - - -
GREAT LAKES NOBLE CO 40500011602 INJ01G2_T1003 BEAR LAKE INLET 3	
GREAT LAKES NOBLE CO 40500011602 1001G2_11004 WINEBRENNER BRANCH 3 3 3 3 1	
GREAT LAKES NOBLE CO 40500011603 INI01G3_T1001 RIMMELL BRANCH 5A 5A 3 5A 5A 5A	

BASIN	COUNTY	HYDROLOGIC UNIT CODE	ASSESSMENT UNIT ID		/,		St S	Sundicular Sundicular	tel supplication	Solitario de la constanta de l	Self Cart	Joseph St.	2016 (1) (2) (2) (2) (2) (2) (2) (2) (2) (2) (2	ikei u		SOL COM	ALTHER S	A STATE OF S	antiè St. I sè	\$\$\\\ \ \ \ \ \ \ \ \ \ \ \ \ \ \ \ \ \		S AN ANGS	A STATE STATE OF THE STATE OF T	COOK IN THE PARTY OF THE PARTY	reclassiful
GREAT LAKES	NOBLE CO	40500011603	INJ01G3_T1002	SUMMERS DITCH	3	3 5A	3	+ +	-	+	-		5A		5A	\vdash	-		\vdash	+				+ +	
GREAT LAKES GREAT LAKES	NOBLE CO	40500011604 40500011604	INJ01G4_01 INJ01G4_02	ELKHART RIVER, SOUTH BRANCH ELKHART RIVER, SOUTH BRANCH	3A	3 3	3			++			5A		5A	\vdash	+		\vdash	+++		+ +			
GREAT LAKES	NOBLE CO	40500011604	INJ01G4_02	ELKHART RIVER, SOUTH BRANCH			3		_																
GREAT LAKES	NOBLE CO	40500011604	INJ01G4_T1001	FORKER CREEK	3	3	3																		
GREAT LAKES	NOBLE CO	40500011604	INJ01G4_T1002	BROWN DITCH	3	3	3																		
GREAT LAKES	NOBLE CO	40500011604	INJ01G4_T1003	STEFFY DITCH	3	3	3									\vdash		_	\vdash						
GREAT LAKES GREAT LAKES	NOBLE CO	40500011604 40500011604	INJ01G4_T1003A INJ01G4_T1004	STEFFY DITCH MARL LAKE INLET	3	3	3		-+	+	-	+		+		\vdash	+	_	\vdash	+++		+ +			
GREAT LAKES	NOBLE CO	40500011605	INJ01G5_01	ELKHART RIVER, SOUTH BRANCH	3	5A	3			+			5A												
GREAT LAKES	NOBLE CO	40500011605	INJ01G5_01A	EAGLE LAKE INLET	3	3	3																		
GREAT LAKES	NOBLE CO	40500011605	INJ01G5_T1001	LONG DITCH	3	3	3																		
GREAT LAKES	NOBLE CO	40500011605	INJ01G5_T1002	ELKHART RIVER, SOUTH BRANCH - UNNAMED TRIBUTARY	3	3	3									\vdash		_	\vdash						
GREAT LAKES GREAT LAKES	NOBLE CO KOSCIUSKO CO	40500011605 40500011701	INJ01G5_T1003 INJ01H1 01	ELKHART RIVER, SOUTH BRANCH - UNNAMED TRIBUTARY TURKEY CREEK	3	3	3		-+	+	-	+		+		\vdash	+	_	\vdash	+++		+ +		+ +	
GREAT LAKES	KOSCIUSKO CO	40500011701	INJ01H1_01 INJ01H1_T1001	PIPER BRANCH	3		3	+ +	+	+	+			+		\vdash	+	_	\vdash	++	\dashv	+ +	-+	+	
GREAT LAKES	KOSCIUSKO CO	40500011701	INJ01H1_T1002	KNAPP LAKE INLET	3		3																		
GREAT LAKES	KOSCIUSKO CO	40500011701	INJ01H1_T1003	HINDMAN LAKE INLET	3	3	3																		
GREAT LAKES	KOSCIUSKO CO	40500011701	INJ01H1_T1004	GORDY LAKE INLET		3																			
GREAT LAKES	KOSCIUSKO CO	40500011701	INJ01H1_T1005	GORDY LAKE INLET		3				+	_	-		_		\vdash		_	\vdash			+ +		+	
GREAT LAKES GREAT LAKES	KOSCIUSKO CO KOSCIUSKO CO	40500011701 40500011701	INJ01H1_T1006 INJ01H1_T1007	RIDER LAKE INLET VILLAGE LAKE INLET	3		3		-	+	-	_				\vdash	-	-	\vdash				- -		
GREAT LAKES	KOSCIUSKO CO	40500011701	INJ01H1_T1008	TURKEY CREEK - UNNAMED TRIBUTARY	3		3		_																
GREAT LAKES	NOBLE CO	40500011702	INJ01H2_T1001	DILLON CREEK	3	3	3																		
GREAT LAKES	KOSCIUSKO CO	40500011703	INJ01H2_T1002	DEWART LAKE INLET	_	-	3																		
GREAT LAKES	KOSCIUSKO CO	40500011703	INJ01H3_01	HAMMOND DITCH	3	3	3									\vdash			\vdash						
GREAT LAKES GREAT LAKES	KOSCIUSKO CO KOSCIUSKO CO	40500011703 40500011703	INJ01H3_02 INJ01H3 T1001	WABEE LAKE OUTLET CABLE RUN	3	3	3		_	++		-				\vdash	-	_	\vdash	-				+ +	
GREAT LAKES	KOSCIUSKO CO	40500011703	INJ01H3_T1001	CABLE RUN - UNNAMED TRIBUBUTARY		3	3		-+	++				+						+++		+ +			
GREAT LAKES	KOSCIUSKO CO	40500011703	INJ01H3_T1001B	CABLE RUN - UNNAMED TRIBUTARY	3	3	3																		
GREAT LAKES	KOSCIUSKO CO	40500011703	INJ01H3_T1002	DEWART LAKE INLET		3	3																		
GREAT LAKES	KOSCIUSKO CO	40500011703	INJ01H3_T1003	WABEE LAKE INLET	3	3	3			\perp	_					\vdash			\vdash	\perp				\perp	
GREAT LAKES	KOSCIUSKO CO	40500011704	INJ01H4_01	TURKEY CREEK	3	5A	3			+	_		5A	_		\vdash		_	\vdash			+ +		+	
GREAT LAKES GREAT LAKES	KOSCIUSKO CO KOSCIUSKO CO	40500011704 40500011704	INJ01H4_01A INJ01H4_01B	TURKEY CREEK - UNNAMED TRIBUTARY TURKEY CREEK - UNNAMED TRIBUTARY	3	3	3		-	++								_				1		+++	
GREAT LAKES	KOSCIUSKO CO	40500011704	INJ01H4 T1001	SKINNER DITCH	3	5A	3						5A								<u> </u>				
GREAT LAKES	ELKHART CO	40500011704	INJ01H4_T1002	TURKEY CREEK- UNNAMED TRIBUTARY	3	5A	3						5A												
GREAT LAKES	ELKHART CO	40500011704	INJ01H4_T1002A	TURKEY CREEK - UNNAMED TRIBUTARY	3	3	3																		
GREAT LAKES GREAT LAKES	ELKHART CO	40500011704	INJ01H4_T1002B	TURKEY CREEK - UNNAMED TRIBUTARY	3	3 5A	3		_	\perp	_		F.A.				_					1			
GREAT LAKES	KOSCIUSKO CO ELKHART CO	40500011704 40500011704	INJ01H4_T1003 INJ01H4_T1003A	HOOPINGARNER DITCH HOOOPINGARNER DITCH - UNNAMED TRIBUTARY	3	3 3	-		-	+	-	_	5A			\vdash	-	-	\vdash				- -	+	
GREAT LAKES	KOSCIUSKO CO	40500011705	INJ01H5 01	TURKEY CREEK		5A							5A		5A							1			
GREAT LAKES	KOSCIUSKO CO	40500011705	INJ01H5_T1001	COPPES DITCH	3	3	3																		
GREAT LAKES	KOSCIUSKO CO	40500011705		COPPES DITCH - UNNAMED TRIBUTARY		3				\perp						oxdot			$oxed{oxed}$						
GREAT LAKES	ELKHART CO	40500011706	INJ01H6_01	BERLIN COURT DITCH		3										\vdash		_	\vdash						
GREAT LAKES GREAT LAKES	ELKHART CO	40500011706	INJ01H6_02 INJ01H6 T1001	DARKWOOD DITCH	_	3		+ +	+	+	+			+		 	+	-+	 	+	+	+	+	+	
GREAT LAKES	ELKHART CO	40500011706	INJ01H6_T1001	WAGNER DITCH		3				++	-					 	\dashv		 	++		+ +		+ +	
GREAT LAKES			INJ01H7_02			3						5A			5A										
GREAT LAKES	KOSCIUSKO CO	40500011707	INJ01H7_04	TURKEY CREEK		5A							5A												
GREAT LAKES			INJ01H7_T1001			3																			
GREAT LAKES GREAT LAKES			INJ01H7_T1002 INJ01H7 T1003			3		+ +	-	+	+	+		+		\vdash	+	-	\vdash	+		+ +		+	
GREAT LAKES GREAT LAKES	KOSCIUSKO CO	40500011707	INJ01H7_11003 INJ01H7_T1004	DAVISSON DITCH		3			-	++	+			+		 	+	-	 	+		+		+ +	
GREAT LAKES	KOSCIUSKO CO	40500011707	INJ01H7_T1005	OMAR-NEFF DITCH		5A				++	+	5A	5A	+	5A	 	\dashv		 	++		+			
GREAT LAKES			INJ01H8_01		2	5A	3						5A												
GREAT LAKES			INJ01H8_T1001			3																			
GREAT LAKES	FLUMARTOS	405000420000	INJ01H8_T1002	DAUGAMAN DITCH	_	3				\dashv	-				F.	$\vdash \vdash$	\perp	-	$\vdash \vdash$	+		+ +	-	\perp	
GREAT LAKES GREAT LAKES	ELKHART CO ELKHART CO	4050001200090 40500011709	INJ01H8_T1003 INJ01H9 01	DAUSMAN DITCH TURKEY CREEK		3 5A			-+	+	+		5A	+	5A	\vdash	\dashv	-	\vdash	++	_	+ +		+	
GREAT LAKES	ELKHART CO	40500011709	INJO1H9_01	TURKEY CREEK - UNNAMED TRIBUTARY		3		+ +	+	+	+		JA		 	 	\dashv	-	 	+	+	+ +		+	
GREAT LAKES	ELKHART CO	40500011709	INJ01H9_T1001	SWOVELAND DITCH	_	3																			
GREAT LAKES	ELKHART CO	40500011709	INJ01H9_T1002	SWOVELAND DITCH		3																			
GREAT LAKES	ELKHART CO	40500011709		SWOVELAND DITCH - UNNAMED TRIBUTARY		3				-	\perp					\vdash	\bot		\vdash	+		$\downarrow \downarrow \downarrow$		\perp	
GREAT LAKES GREAT LAKES	ELKHART CO ELKHART CO	40500011709 40500011709		SWOVELAND DITCH - UNNAMED TRIBUTARY TURKEY CREEK - UNNAMED TRIBUTARY		3				+	+			+		\vdash	+	+	\vdash	++	_	+	++	++	

BASIN	COUNTY	HYDROLOGIC UNIT CODE	ASSESSMENT UNIT ID			Schricht Sec	St List Con	Supprior	STATE OF THE STATE			SER CLA	agir antificio	Connection of the last of the	E LEST ST ST	A LEGICAL CONTRACTOR C	\$ 44 till	ORING ORING	ing the state of t	ST LENGTH STATE OF ST
GREAT LAKES	ELKHART CO	40500011801	INJ01J1_03	STONY CREEK	2		3		-		5A	_	+							
GREAT LAKES	ELKHART CO	40500011801	INJ01J1_T1001	MCALLISTER DITCH	3		3	-	+++	_	5A 5A	-	+	+	-+++	_				
GREAT LAKES GREAT LAKES	LAGRANGE CO LAGRANGE CO	40500011801 40500011801	INJ01J1_T1002 INJ01J1_T1003	STONY CREEK - UNNAMED TRIBUTARY PHILLIPS DITCH	3		3				5A 5A	+								
GREAT LAKES	210101110200	10000011001	INJ01J1_T1004		3		3				5A									
GREAT LAKES			INJ01J2_01		5A	5A	3				5A		5A							
GREAT LAKES			INJ01J2_02		3	3	3													
GREAT LAKES	NOBLE CO	40500011802	INJ01J2_03	ELKHART RIVER	2		2				5A	_		+						
GREAT LAKES	ELKHART CO	40500011802	INJ01J2_04 INJ01J2_T1006A	ELKHART RIVER	3	5A 3	2		+++		5A	-	 	+	-+-+					
GREAT LAKES GREAT LAKES			INJ01J2_T1006A INJ01J2_T1006B		3		3		- 	-		+	 	+						
GREAT LAKES			INJ01J2_T1007		3		3					1	1 1 1							
GREAT LAKES	ELKHART CO	40500011802	INJ01J2_T1008	SPARTA LAKE DITCH	3	3	3						1 1 1							
GREAT LAKES	ELKHART CO	40500011802	INJ01J2_T1009	MCNUTT DITCH	3		3													
GREAT LAKES	NOBLE CO	40500011803	INJ01J3_01	SOLOMON CREEK	_		3		-		5A		5A	\perp	-	\perp		_		
GREAT LAKES GREAT LAKES	NOBLE CO ELKHART CO	40500011803 40500011803	INJ01J3_01A INJ01J3 02	SOLOMON CREEK - UNNAMED TRIBUTARY SOLOMON CREEK	3		3		-+-+		 	+	 	+			++	-	 	
GREAT LAKES GREAT LAKES	LLNHAN I CU	40200011002	INJ01J3_02 INJ01J3_T1001	DOLOMON CULLY	3				- - -	+	5A	+	+ + +	+	- 	+	++	+	 	
GREAT LAKES			INJ01J3_T1002		3				 		3/1		 							
GREAT LAKES	ELKHART CO	40500011804	INJ01J4_01	SOLOMON CREEK	3	5A	3				5A		1 1 1							
GREAT LAKES	KOSCIUSKO CO	40500011804	INJ01J4_T1001	CROMWELL DITCH	3	5A	3				5A									
GREAT LAKES	ELKHART CO	40500011804	INJ01J4_T1002	BLUE DITCH	3						5A									
GREAT LAKES	ELKHART CO	40500011804	INJ01J4_T1003	HIRE DITCH	3			-		_	5A	_		+						
GREAT LAKES GREAT LAKES	ELKHART CO NOBLE CO	40500011804 4050001180040	INJ01J4_T1004 INJ01J4_T1313	JUDAY DITCH CROFT DITCH	3		3		+++	-	5A 5A	+	+ + +	+	-					
GREAT LAKES	ELKHART CO	40500011805	INJ01J4_11313	ELKHART RIVER	2		2				5A	+	 	+						
GREAT LAKES	ELKHART CO	40500011805	INJ01J5_02	ELKHART RIVER	2		2				5A									
GREAT LAKES			INJ01J5_T1001		3	3	3													
GREAT LAKES	ELKHART CO	40500011805	INJ01J5_T1002	WHETTEN DITCH	_		3													
GREAT LAKES	NOBLE CO	4050001180050	INJ01J5_T1314	SOUTH BRANCH ELKHART RIVER	2		3		-	_	5A 5A		 	+						
GREAT LAKES GREAT LAKES	ELKHART CO ELKHART CO	40500011901 40500011901	INJ01K1_01 INJ01K1 T1001	ROCK RUN CREEK BOYER DITCH	2		3		- 	-	5A	+	 	+						
GREAT LAKES	ELKHART CO	40500011901	INJ01K1 T1001A	BOYER DITCH	2		3					1	1 1 1							
GREAT LAKES	ELKHART CO	40500011901	INJ01K1_T1001B	BOYER DITCH	2		3													
GREAT LAKES	ELKHART CO	40500011901	INJ01K1_T1002	HOOVER DITCH	2		3													
GREAT LAKES	ELKHART CO	40500011902	INJ01K2_01	ROCK RUN CREEK	3		3				 	_		4						
GREAT LAKES GREAT LAKES	ELKHART CO	40500011902	INJ01K2_02 INJ01K2_T1001	ROCK RUN CREEK	3		3		-	-	5A	+-		+						
GREAT LAKES			INJ01K2_T1001 INJ01K2_T1002A		3		3			-		+								
GREAT LAKES	ELKHART CO	40500011902	INJ01K2_T1003	ROCK RUN CREEK - UNNAMED TRIBUTARY			3													
GREAT LAKES	ELKHART CO	40500011902	INJ01K2_T1004	HORN DITCH		3														
GREAT LAKES	ELKHART CO	40500011902	_	ROCK RUN CREEK - UNNAMED TRIBUTARY		3														
GREAT LAKES GREAT LAKES			INJ01K2_T1018A INJ01K3 02		_	5A 5A					5A 5A	-		+						
GREAT LAKES GREAT LAKES	ELKHART CO	40500011903	INJ01K3_02 INJ01K3_03	YELLOW CREEK	_	3 3					JA J	+								
GREAT LAKES	ELKHART CO	40500011903	INJ01K3 04	YELLOW CREEK		5A			 		5A		5A	5A						
GREAT LAKES			INJ01K3_T1001A			5A					5A		1 1 1							
GREAT LAKES			INJ01K3_T1002			5A					5A						$\perp \perp \perp$			
GREAT LAKES	ELWIANT CO	40500044000	INJ01K3_T1004A	VELLOW CDEEK HEADWATERS (FLYHADT)	_	5A			+++		5A		+	+	\longrightarrow	-	+	-		
GREAT LAKES GREAT LAKES	ELKHART CO ELKHART CO	40500011903 40500011903	INJ01K3_T1007 INJ01K3_T1008	YELLOW CREEK-HEADWATERS (ELKHART) OWL CREEK	_	3			-+-+		 	+-	+	+		-+	++	+	 	
GREAT LAKES GREAT LAKES	ELKHART CO	40500011903	INJ01K3_11008 INJ01K3_T1009	HOOKE DITCH		3			- - - 	-	 	+	+ + +	+	- - 	-+	++-	+	 	
GREAT LAKES	ELKHART CO	40500011903	INJ01K3_T1010	NEW MILLER DITCH	_	3			- - -	_	 	1	 	\dagger	- 	\dashv	+	1	 	
GREAT LAKES	ELKHART CO	40500011903		NEW MILLER DITCH - UNNAMED TRIBUTARY		3														
GREAT LAKES	ELKHART CO	40500011904	INJ01K4_01	ELKHART RIVER	_	5A			\bot	\bot	5A			$\perp \perp$	\Box		$\perp \Gamma$			
GREAT LAKES	ELKHART CO	40500011904	INJ01K4_01A	ELKHART RIVER - UNNAMED TRIBUTARY	_	3			+++	_	 	_	 	+	-+	-+	+	-		
GREAT LAKES GREAT LAKES	ELKHART CO ELKHART CO	40500011904 40500011904	INJ01K4_01B INJ01K4_02	ELKHART RIVER - UNNAMED TRIBUTARY ELKHART RIVER	_	2			- - - 	-	 	+-	+ + +	+	- 	+	+	+	 	
GREAT LAKES GREAT LAKES	ELKHART CO	40500011904	INJ01K4_02 INJ01K4_03	ELKHART RIVER	_	5A			- - - 	_	5A	+	+ + +	+	5B	\dashv	++	+	 	
GREAT LAKES	ELKHART CO	40500011904	INJ01K4_T1001	LEEDY DITCH		3						1	 		 		 	1	 	
GREAT LAKES	ELKHART CO	40500011903	INJ01K4_T1002	ELKHART RIVER - UNNAMED TRIBUTARY		3														
GREAT LAKES			INJ01K6_01		_	5A			5A		5A 5A		5A	5A	-		\perp		\vdash	
GREAT LAKES	ELVIART CO	40500012004	INJ01K6_T1002	CT LOSEDIL DIVED	_	5A			-		5A	_	 	+		-	+	-		
GREAT LAKES GREAT LAKES	ELKHART CO ELKHART CO	40500012001 40500012001	INJ01L1_01 INJ01L1 T1001	ST. JOSEPH RIVER WASHINGTON TWP. DITCH	_	3			- - - 	-	+ + +	+	+ + +	+	5B	+	+		 	
GREAT LAKES	ELKHART CO	40500012001		PINE CREEK	_	5A			+++	-	5A	+	 	+					 	

BASIN	COUNTY	HYDROLOGIC UNIT CODE	ASSESSMENT UNIT ID	ASSESSMENT UNIT NAME	/s	AL IR	\$\\ \\ \\ \\ \\ \\ \\ \\ \\ \\ \\ \\ \\	and the same	Lur Seit	10 1 1 1 1 1 1 1 1 1 1 1 1 1 1 1 1 1 1	Julio Julio		de de la constante de la const	de d		NEUT SE		LINGE LEGI	Parks of Justice	ALL SILVE	\$ 40° 12 12 12 12 12 12 12 1	and the state of t
						\&\\	181 19 Mg/ 42		\ \ \ \ \ \ \ \ \ \ \ \ \ \ \ \ \ \ \	×/ 40/	45/ 4	8] <i>8</i>]	HUD WH	/ 40/ 10/	40) 10)	\ 0\\ \\ \\ \\ \\ \\ \\ \\ \\ \\ \\ \\ \		///	///			
GREAT LAKES	ELKHART CO ELKHART CO	40500012002 40500012002	INJ01L2_01A INJ01L2_01B	PINE CREEK - UNNAMED TRIBUTARY	3	3	3		-		5A	+	+		+	+	+			-		
GREAT LAKES GREAT LAKES	ELKHART CO	40500012002	INJO1L2_01B	PINE CREEK - UNNAMED TRIBUTARY PINE CREEK - UNNAMED TRIBUTARY		_	3				JA.		+++							+		
GREAT LAKES	ELKHART CO	40500012002	INJ01L2_02	PINE CREEK	3	_	3				5A											
GREAT LAKES	ELKHART CO	40500012002	INJ01L2_T1001	INDIAN CREEK		5A	3				5A											
GREAT LAKES	ELKHART CO	40500012003	INJ01L3_01	PUTERBAUGH CREEK	-	3	3				_	\bot	\perp									
GREAT LAKES GREAT LAKES	ELKHART CO ELKHART CO	40500012003 40500012003	INJ01L3_T1001 INJ01L3_T1001A	HEATON LAKE INLET HEATON LAKE INLET - UNNAMED TRIBUTARY		-	3					+	+		+++	++						
GREAT LAKES	ELKHART CO	40500012003	INJ01L3_T1001A	MATHER DITCH	3	3	3								+ +							
GREAT LAKES	ELKHART CO	40500012004	INJ01L4_01	ST. JOSEPH RIVER		2 !	5B						5A			5B						
GREAT LAKES	ELKHART CO	40500012004	INJ01L4_02	ST. JOSEPH RIVER		2 5	5B									5B						
GREAT LAKES	ELKHART CO	40500012004	INJ01L4_02A	SAINT JOSEPH RIVER - UNNAMED TRIBUTARY	3		3					\perp	\perp		\perp	\perp	\perp					
GREAT LAKES GREAT LAKES	ELKHART CO ELKHART CO	40500012004 40500012004	INJ01L4_T1001 INJ01L4_T1002	SHEEP CREEK OSOLA TOWNSHIP DITCH		_	3					+ +	+++		+					-		
GREAT LAKES	ST JOSEPH CO	40500012004	INJ01L4_11002	GRIMES DITCH		5A		\vdash	+	5	A 5A	+ +	5A	54		++	++	++	++			
GREAT LAKES	ST JOSEPH CO	40500012101	INJ01M1_03	GRIMES DITCH		3					iA JA		5A	5.4						1		
GREAT LAKES	ST JOSEPH CO	40500012101	INJ01M1_T1001	BARKEY DITCH		3																
GREAT LAKES	KOSCIUSKO CO	4050001200020	INJ01M2_00	TURKEY CREEK AND OTHER TRIBUTARYS		3		 	\Box	-		+	+		+	+	+		\rightarrow			
GREAT LAKES GREAT LAKES			INJ01M2_01 INJ01M2_02A			3		5	5A	5	iA .	+	5A	54	\	+	+	++	+	+	\vdash	
GREAT LAKES			INJ01M2_02B			3						1 1	+ +									
GREAT LAKES			INJ01M2_02C				3															
GREAT LAKES	ST JOSEPH CO	40500012101	INJ01M2_03	GRIMES DITCH	5A	3	3			5	iΑ		5A	5.4	Α							
GREAT LAKES	ST JOSEPH CO	40500012101	INJ01M2_03A	GRIMES DITCH - UNNAMED TRIBUTARY			3															
GREAT LAKES	ELKHART CO ST JOSEPH CO	40500012102 40500012102	INJ01M2_04 INJ01M2 T1001	BAUGO CREEK WISLER DITCH			3	-			_	+ +	5A	5.4	.							
GREAT LAKES GREAT LAKES	ELKHART CO	40500012102	INJ01M2_T1001 INJ01M2_T1002	BILLMAN DITCH			3					+	JA) J	`		+++					
GREAT LAKES	ELKHART CO	40500012102	INJ01M2_T1002	WERNTZ DITCH		-	3															
GREAT LAKES	ELKHART CO	40500012103	INJ01M3_01	BAUGO CREEK	5A	3	3						5A									
GREAT LAKES	ELKHART CO	40500012103	INJ01M3_T1001	NUNEMAKER DITCH		3	3															
GREAT LAKES GREAT LAKES	ELKHART CO ELKHART CO	40500012103 40500012104	INJ01M3_T1002 INJ01M4 01	BAUGO CREEK - UNNAMED TRIBUTARY			3				5A	+	+		+	+	+	-+				
GREAT LAKES	ELKHART CO	40500012104	INJ01M4_01 INJ01M4_T1001	BAUGO CREEK (OSCEOLA, IN) BAUGO CREEK - UNNAMED TRIBUTARY		3 I	3				JA.	+	+		++		+++					
GREAT LAKES	EERI VIII CO	40300012104	INJ01M4_T1002	BROOK CREEK CHANNED HIBOTAIN		-	3				5A											
GREAT LAKES	ST JOSEPH CO	40500012104	INJ01M4_T1003	ROGERS DITCH	2	5A	3				5A											
GREAT LAKES			INJ01M6_00A		-		3															
GREAT LAKES GREAT LAKES	KOSCIUSKO CO	4050001200060	INJ01M6_02B INJ01M7 01	OMAR-NEFF DITCH - UNNAMED TRIBUTARY		3 5A	3		_	-	iA 5A	+ +	+ +	5.4	_		-					
GREAT LAKES			INJ01M7_01 INJ01M7_T1001				3			3	IA JA	+ +	+++	37	`							
GREAT LAKES			INJ01M8_T1002A			3																
GREAT LAKES			INJ01M8_T1002B		3																	
GREAT LAKES			INJ01M8_T1003		3							\perp	 . 		\perp	\perp	\perp					
GREAT LAKES GREAT LAKES	ELKHART CO ST JOSEPH CO	40500012201 40500012201	INJ01N1_01 INJ01N1 T1001	COBUS CREEK GAST DITCH	5A !			-	-		5A	+	5A		+	+	+++					
GREAT LAKES	31 10321 11 00	40300012201	INJ01N2_01	and their	2						5A	1 1			+ +							
GREAT LAKES			INJ01N2_03		2	5A	3				5A											
GREAT LAKES	ELKHART CO	40500012202	INJ01N2_04	ST. JOSEPH RIVER	3			oxdot			4A		\bot \top			5B						
GREAT LAKES	ELVLIADT CO	40500013303	INJ01N2_T1001A	OCDORNI MANNING DITCH		3		\vdash	+		_	+	++	+	++	+	+	+	+	-		
GREAT LAKES GREAT LAKES	ELKHART CO ST JOSEPH CO	40500012202 40500012203	INJ01N2_T1004 INJ01N3 01	OSBORN MANNING DITCH ST. JOSEPH RIVER	3 5A	3 4A 5		\vdash	\dashv	\vdash	4A	+ +	5A	- - 	+ +	5B	++	++	++			
GREAT LAKES	ST JOSEPH CO	40500012203		ST JOSEPH RIVER - UNNAMED TRIBUTARY		3			\dashv		17/	+ +	3/1	++	+ +	135	+	++	++	+		
GREAT LAKES	ST JOSEPH CO	40500012203	INJ01N3_T1002	ELLER DITCH	5A !	5A	3				5A		5A							丄		
GREAT LAKES	ST JOSEPH CO	40500012203	INJ01N3_T1002A	ELLER DITCH - UNNAMED TRIBUTARY	3																	
GREAT LAKES	ST JOSEPH CO	40500012204	INJ01N4_01	ST. JOSEPH RIVER	2 /			\vdash	+		4A	+-	+	-	++	5B	+	-+	+			
GREAT LAKES GREAT LAKES	ST JOSEPH CO ST JOSEPH CO	40500012204 40500012204	INJ01N4_T1001 INJ01N4_T1002	ST. JOSEPH RIVER - UNNAMED TRIBUTARY WILLOW CREEK	3 5A			\vdash	+	\vdash	5A	+	5A	+	++	+	+		+	-		
GREAT LAKES	ST JOSEPH CO	40500012204	INJ01N4_T1002	ST. JOSEPH RIVER - UNNAMED TRIBUTARY		3		\vdash	\dashv		JA	+ +	37	 	+ +	++	++	++	++			
GREAT LAKES	ST JOSEPH CO	40500012205	INJ01N5_01	ST. JOSEPH RIVER	3											5B						
GREAT LAKES	ST JOSEPH CO	40500012205	INJ01N5_T1001	AUTEN DITCH AND OTHER TRIBS		3																
GREAT LAKES	ST JOSEPH CO	40500012205	INJ01N5_T1002	SAINT JOSEPH RIVER - UNNAMED TRIBUTARY		3		\vdash	\dashv	\vdash	-	+	+	\perp	+	+	+		\rightarrow			
GREAT LAKES GREAT LAKES	ST JOSEPH CO ST JOSEPH CO	40500012205 40500012206	INJ01N5_T1003 INJ01N6 01	BOWMAN CREEK JUDY CREEK	5A !			\vdash	+	\vdash	5A 5A		5A	+	+	+	+	+	+	+		
GREAT LAKES	ST JOSEPH CO	40500012206	INJ01N6_01	JUDY CREEK - UNNAMED TRIBUTARY	3			 	\dashv	 	JA.	+ +	+	++	+ +	++	+	++	++			
GREAT LAKES	ST JOSEPH CO	40500012206	INJ01N6_02	JUDY CREEK	3						5A	<u> </u>										
GREAT LAKES	ELKHART CO	4050001210060		ST. JOSEPH RIVER	3											5B						
GREAT LAKES	ST JOSEPH CO	40500012207	INJ01N7_01	ST. JOSEPH RIVER	3 4	4A 5	5B				4A					5B						

BASIN COUNTY HYDROLOGIC UNIT CODE ASSESSMENT UNIT ID ASSESSMENT UNIT NAME GREAT LAKES ST JOSEPH CO 4050012208 INJ01N8_01 ST. JOSEPH RIVER GREAT LAKES ST JOSEPH CO 4050012208 INJ01N8_11001 SAINT JOSEPH RIVER - UNNAMED TRIBUTARY GREAT LAKES ST JOSEPH CO 4050012208 INJ01N8_11002 ST. JOSEPH RIVER - UNNAMED TRIBUTARY GREAT LAKES ST JOSEPH CO 4050012208 INJ01N8_11002 ST. JOSEPH RIVER - UNNAMED TRIBUTARY GREAT LAKES ST JOSEPH CO 40500012208 INJ01N8_11002 ST. JOSEPH RIVER - UNNAMED TRIBUTARY GREAT LAKES ST JOSEPH CO 405000122001 INJ01P1_T1328 CRAWFORD DITCH GREAT LAKES ELKHART CO 4050001220010 INJ01P1_T1328 CRAWFORD DITCH	AGENT SOLICIT RECEIVED TO SERVED TO
GREAT LAKES ST JOSEPH CO 40500012208 INJ01N8_T1001 SAINT JOSEPH RIVER - UNNAMED TRIBUTARY 3 3 3 3 GREAT LAKES ST JOSEPH CO 40500012208 INJ01N8_T1002 ST. JOSEPH RIVER - UNNAMED TRIBUTARY 5A 3 3 3	
	5A
GREAT LAKES ELKHART CO 4050001220010 INJ01P1_T1328 CRAWFORD DITCH 2 3 3	
GREAT LAKES LAGRANGE CO 4050001120070 INJ01P1022_00 SHIPSHEWANA LAKE 3 2 3	
GREAT LAKES KOSCIUSKO CO 4050001200020 INJ01P1023_00 WAWASEE, LAKE 3 2 5B SB GREAT LAKES KOSCIUSKO CO 4050001200040 INJ01P1024_00 WAUBEE LAKE 3 2 2 2	
GREAT LAKES LAGRANGE CO 4050001170030 INJ01P1025_00 OLIVER LAKE 2 2 58	58
GREAT LAKES LAGRANGE CO 4050001170030 INJ01P1026_00 OLIN LAKE 2 2 5B	5B 5B
GREAT LAKES STEUBEN CO 4050001090020 INJ01P1036_00 SNOW LAKE 5A 3 3	5A 5A
GREAT LAKES STEUBEN CO 4050001090020 INJ01P1037_00 MARSH LAKE 5A 3 5B	5A 5B
GREAT LAKES STEUBEN CO 4050001090030 INJ01P1038_00 JAMES, LAKE 5A 3 5B SEUBEN CO GREAT LAKES STEUBEN CO 4050001090030 INJ01P1039_00 JIMMERSON LAKE 5A 3 5B SB	
GREAT LAKES STEUBEN CO 4050001090010 INJ01P1041 00 FISH LAKE 3 3 3 3 3	
GREAT LAKES STEUBEN CO 4050001110020 INJ01P1042_00 PIGEON LAKE 3 3 3 3	
GREAT LAKES STEUBEN CO 4050001090020 INJ01p1043_00 WALTERS LAKE 3 3 3 3	
GREAT LAKES STEUBEN CO 4050001090010 INJ01P1044_00 GEORGE, LAKE 3 3 2	
GREAT LAKES STEUBEN CO 4050001090020 INJ01P1045_00 LONG BEACH LAKE 3 3 3 3 3 3 3 3 3	
GREAT LAKES STEUBEN CO 4050001090020 INJ01P1046_00 LONE HICKORY (MUD) LAKE 3	
GREAT LAKES STEUBEN CO 4050001090020 INJ01P1048 00 GREEN LAKE 2 3 3	
GREAT LAKES STEUBEN CO 4050001090020 INJ01P1049_00 MINIFENOKEE, LAKE 3 3 3 3	
GREAT LAKES STEUBEN CO 4050001090020 INJ01P1050_00 BIG OTTER LAKE 5A 3 2	5A 5A
GREAT LAKES STEUBEN CO 4050001090020 INJ01P1051_00 LITTLE OTTER LAKE 3 3 3	
GREAT LAKES STEUBEN CO 4050001090020 INJ01P1052_00 FAILING LAKE 2 3 3	
GREAT LAKES STEUBEN CO 4050001090020 INJ01P1053_00 SEVEN SISTERS LAKES 5A 3 3 3 GREAT LAKES STEUBEN CO 4050001090030 INJ01P1054_00 CHARLES EAST, LAKE 3	5A
GREAT LAKES STEUBEN CO 4050001090030 INJ01P1054_00 CHARLES EAST, LAKE 3 3 3 3 3	
GREAT LAKES STEUBEN CO 4050001090030 INJ01P1056_00 BELL LAKE 3 3 3 3	
GREAT LAKES STEUBEN CO 4050001090040 INJ01P1057_00 TAMARACK LAKE 3 3 3	
GREAT LAKES STEUBEN CO 4050001090040 INJ01P1058_00 WARNER LAKE 3 3 3 3 3 4 5 5 5 5 5 5 5 5 5	
GREAT LAKES STEUBEN CO 4050001090040 INJ01P1059_00 RHODES LAKE 3	
GREAT LAKES STEUBEN CO 4050001090040 INJ01P1060_00 CHAIR FACTORY LAKE 3	+++++++++++++++++++++++++++++++++++++++
GREAT LAKES STEUBEN CO 4050001090040 INJ01P1062 00 LIME LAKE 3 3 3 3 3	
GREAT LAKES STEUBEN CO 4050001090040 INJ01P1063_00 SALLY OWEN LAKE 3 3 3 3	
GREAT LAKES STEUBEN CO 4050001090040 INJ01P1064_00 SYL-VAN, LAKE 3 3 3 3	
GREAT LAKES STEUBEN CO 4050001090040 INJ01P1065_00 GAGE, LAKE 2 3 3	
GREAT LAKES STEUBEN CO 4050001090040 INJ01P1066_00 CROOKED LAKE 3 3 2 1 GREAT LAKES STEUBEN CO 4050001090040 INJ01P1067_00 PINE CANYON LAKE 3	
GREAT LAKES STEUBEN CO 4050001090040 INJ01P1068 00 LOON LAKE 3 3 2	
GREAT LAKES STEUBEN CO 4050001090040 INJ01P1069_00 CENTER LAKE 3 3 3 3	
GREAT LAKES STEUBEN CO 4050001090040 INJ01P1070_00 MIDDLE CENTER LAKE 3 3 3 3	
GREAT LAKES STEUBEN CO 4050001090040 INJ01P1071_00 LITTLE CENTER LAKE 3 3 3	
GREAT LAKES STEUBEN CO 4050001090040 INJ01P1072_00 BUCK LAKE 3	
GREAT LAKES STEUBEN CO 4050001110040 INJ01P1073_00 CROCKETT LAKE 3 3 3 3 3 5 5 5 5 5 5 5 5 5 5 5 5 5 5	
GREAT LAKES STEUBEN CO 4050001110040 INJ01P1075_00 FOX LAKE 3 3 5B	5B 5B 1
GREAT LAKES STEUBEN CO 4050001110030 INJ01P1076_00 MUD LAKE 3 3 3	
GREAT LAKES STEUBEN CO 4050001110040 INJ01P1077_00 REED LAKES 3 3 3 3	
GREAT LAKES STEUBEN CO 4050001110040 INJ01P1078_00 LITTLE BOWER LAKE 3	
GREAT LAKES STEUBEN CO 4050001110040 INJUIP1079_00 GRAVEL PIT LAKE 3 3 3 3 5 5 5 5 5 5	
GREAT LAKES STEUBEN CO 4050001110050 INJ01P1081_00 MUD LAKE	
GREAT LAKES STEUBEN CO 4050001110040 INJ01P1082_00 PLEASANT LAKE 3 3 5B	5B 5B
GREAT LAKES STEUBEN CO 4050001110040 INJ01P1083_00 MESERVE LAKE 5A 3 3	5A 5A
GREAT LAKES STEUBEN CO 4050001110040 INJ01P1084_00 GOOSENECK LAKE 2 3	
GREAT LAKES STEUBEN CO 4050001110030 INJ01P1085_00 JOHNSON LAKE 3	
GREAT LAKES DE KALB CO 4050001110090 INJ01P1087_00 LOWER STORY LAKE 3 3 3 3 0	
GREAT LAKES DE KALB CO 4050001110090 INJ01P1088_00 UPPER STORY LAKE 3 2 5B	5B 5B
GREAT LAKES STEUBEN CO 4050001110100 INJ01P1089_00 LIME-KILN LAKE 3 3 3 3	
GREAT LAKES LAGRANGE CO 4050001110110 INJ01P1090_00 TAYLOR LAKE 3 3 3 3	
GREAT LAKES STEUBEN CO 4050001110110 INJ01P1091_00 MCCLISH LAKE LAGRANGE CO 4050001110110 INJ01P1092_00 DUCK POND 3 3 3 3	
GREAT LAKES LAGRANGE CO 4050001110110 INJ01P1092_00 DUCK POND 3 3 3 3 3 5 5 5 5 5 5 5 5 5 5 5 5 5 5	5A 5B

									//						Juni	Miles /	, siti	<u> </u>				THE!			
BASIN	COUNTY	HYDROLOGIC UNIT CODE	ASSESSMENT UNIT ID	ASSESSMENT UNIT NAME		TICIFF	Story	Jeger /		\$ & & & & & & & & & & & & & & & & & & &	SOLIED	AE SI S	/		or conti	ALIE SE	SO LIVE SO SE SO SE		Sunter)	ICIDES PARTS	or orders	TO TO	E SOLITA	MPERATURE.	OLYK
					kon	ALC NEC		Print Child	*/ W	de de de	ONT OFF		LANGTA'	MONRED L	50/ 53/ 5 56/ 15/1/ 56/ 15/1/	ALL STA	OI SEP			//,	NOS/] × j		THE	
GREAT LAKES	LAGRANGE CO	4050001110110	INJ01P1094_00	GOOSE POND		3	3																		
GREAT LAKES	LAGRANGE CO	4050001110110	INJ01P1095_00	SPECTACLE LAKES THE PASIN		_	3 3	+	-	-		+		+		+ +				+			\longrightarrow		
GREAT LAKES GREAT LAKES	LAGRANGE CO LAGRANGE CO	4050001110110 4050001110110	INJ01P1096_00 INJ01P1097 00	THE BASIN BIG LONG LAKE		3		++	+	+		++											+		
GREAT LAKES	LAGRANGE CO	4050001110110	INJ01P1098_00	PRETTY LAKE	3										5B										
GREAT LAKES	LAGRANGE CO	4050001110110	INJ01P1099_00	MUD LAKE		3																			
GREAT LAKES	LAGRANGE CO	4050001110110	INJ01P1100_00	HAYWARD LAKE		3		+	_	_				+ +			+++						\longrightarrow		
GREAT LAKES GREAT LAKES	LAGRANGE CO STEUBEN CO	4050001110110 4050001110100	INJ01P1101_00 INJ01P1102_00	LITTLE TURKEY LAKE BIG TURKEY LAKE	3	3		+	+			_		+ +		+ +	+	-		5A			+		
GREAT LAKES	STEUBEN CO	4050001110100	INJ01P1102_00	HENRY LAKE		3		+ +						1				1					+		
GREAT LAKES	LAGRANGE CO	4050001110080	INJ01P1104_00	APPLEMAN LAKE		3																			
GREAT LAKES	STEUBEN CO	4050001110080	INJ01P1105_00	GREEN LAKE			3																		
GREAT LAKES	STEUBEN CO	4050001110070	INJ01P1106_00	WEST OTTER LAKE	3	_		+		-				+ +									\rightarrow		
GREAT LAKES GREAT LAKES	STEUBEN CO STEUBEN CO	4050001110080 4050001110070	INJ01P1107_00 INJ01P1108_00	STAYNER LAKE ARROWHEAD. LAKE			3	+ +	_	-		+ +	-			+ +	+ +			1			+		
GREAT LAKES	STEUBEN CO	4050001110070	INJ01P1108_00	GRASS LAKE			3	++	+	+		++	_	+ +		+ +	++		1 1	++	-	\vdash	+		
GREAT LAKES	STEUBEN CO	4050001110060	INJ01P1110_00	CHEESEBORO LAKE	3	3	3																		
GREAT LAKES	STEUBEN CO	4050001110060	INJ01P1111_00	HOWARD LAKE			3																		
GREAT LAKES	STEUBEN CO	4050001110060	INJ01P1112_00	BASS LAKE		3			_	\perp				+ +			+						\rightarrow		
GREAT LAKES GREAT LAKES	STEUBEN CO STEUBEN CO	4050001110060 4050001110060	INJ01P1113_00 INJ01P1114_00	MUD LAKE HOGBACK LAKE	3	3		+	+	+		+	-	+		+ +	+	-					+		
GREAT LAKES	STEUBEN CO	4050001110060	INJ01P1114_00	SILVER LAKE		2		+ +						1				1					+		
GREAT LAKES	STEUBEN CO	4050001110060	INJ01P1116_00	MINK LAKE		3																			
GREAT LAKES	STEUBEN CO	4050001110060	INJ01P1117_00	BLACK LAKE		3																			
GREAT LAKES	STEUBEN CO	4050001110060	INJ01P1118_00	GOLDEN LAKE		3		+		-				+ +									\rightarrow		
GREAT LAKES GREAT LAKES	STEUBEN CO STEUBEN CO	4050001110060 4050001110060	INJ01P1119_00 INJ01P1120 00	JOHNSON LAKE TAMARACK LAKE	3	3		+	+			_		+ +		+ +	+	-					+		
GREAT LAKES	STEUBEN CO	4050001110060	INJ01P1120_00	BIG BOWER LAKE		3		+	_	+		+ +		+ +	-	+ +	+++	-					+		
GREAT LAKES	NOBLE CO	4050001170010	INJ01P1122_00	SHOCKAPEE LAKE		3																			
GREAT LAKES	NOBLE CO	4050001170010	INJ01P1123_00	CREE LAKE		2																			
GREAT LAKES	NOBLE CO	4050001170060	INJ01P1124_00	WIBLE LAKE		3			_	\perp		\perp		+		+ +		_					\rightarrow	·	-
GREAT LAKES GREAT LAKES	NOBLE CO	4050001170010 4050001170020	INJ01P1125_00 INJ01P1126 00	TAMARACK LAKE MUD LAKE		3		+++	+	+		+++				+ +	+++						+	!	
GREAT LAKES	LAGRANGE CO	4050001170020	INJ01P1127_00	NAUVOO LAKE		3			_					1 1									\rightarrow		
GREAT LAKES	LAGRANGE CO	4050001170020	INJ01P1128_00	ADAMS LAKE	3	3	2																		
GREAT LAKES	LAGRANGE CO	4050001170020	INJ01P1129_00	EVE LAKE			3	\perp	_	\perp		\perp				\perp	\perp						\longrightarrow		
GREAT LAKES GREAT LAKES	LAGRANGE CO LAGRANGE CO	4050001170020 4050001120020	INJ01P1130_00 INJ01P1131_00	BLACKMAN LAKE CASE LAKE			3	+	-	+		+			_	+ +	+++	-		+++			+		-
GREAT LAKES	LAGRANGE CO	4050001120020	INJ01P1131_00	ROYER LAKE		_	3	+ +					5A	1				1					+		
GREAT LAKES	LAGRANGE CO	4050001120030	INJ01P1133_00	FISH LAKE		2	2						5A												
GREAT LAKES	LAGRANGE CO	4050001120010	INJ01P1134_00	WEIR LAKE	3																				
GREAT LAKES	LAGRANGE CO	4050001120010	INJ01P1135_00	CLINE LAKE	3				_	\perp				+ +									\rightarrow	·	-
GREAT LAKES GREAT LAKES	LAGRANGE CO STEUBEN CO	4050001110120 4050001110080	INJ01P1136_00 INJ01P1137 00	MONGO RESERVOIR SHALLOW LAKE	3			+ +	_	-		+ +	-			+ +	+ +			1			+		
GREAT LAKES	STEUBEN CO	4050001110080	INJ01P1138_00	DEEP LAKE	3			+	+	\top		\dashv		1 1		+	++			+ +			+		
GREAT LAKES	STEUBEN CO	4050001110080	INJ01P1139_00	BEAVER DAM LAKE	3	_																			
GREAT LAKES	LAGRANGE CO	4050001090060	INJ01P1140_00	WALL LAKE	3	_		\perp		\perp		\perp		+		+	\perp			\bot			\dashv	7	
GREAT LAKES GREAT LAKES	STEUBEN CO LAGRANGE CO	4050001090060 4050001090060	INJ01P1141_00 INJ01P1142_00	BROWN LAKE FENNELL LAKE	3			++	_	+		++		+		+	++			++		\vdash	+		+
GREAT LAKES	LAGRANGE CO	4050001090060	INJ01P1142_00	GREENFIELD MILLS LAKE	3			++	+	+	 	++	_	+ +		+ +	++			++	+		+		+
GREAT LAKES	STEUBEN CO	4050001090060	INJ01P1144_00	LIME LAKE	5A	_							5A												
GREAT LAKES	STEUBEN CO	4050001080010	INJ01P1145_00	PLEASANT, LAKE	3	_				\blacksquare															
GREAT LAKES	STEUBEN CO	4050001080010	INJ01P1146_00	BARTON LAKE	3			++	_	+		+	-	+		++	++	_		+	-	\vdash	\rightarrow		
GREAT LAKES GREAT LAKES	STEUBEN CO LAGRANGE CO	4050001080010 4050001090100	INJ01P1147_00 INJ01P1148 00	HOG LAKE CEDAR LAKE	3			+	_	+		+	-	+		+ +	++	-		+	-	\vdash	++		+
GREAT LAKES	LAGRANGE CO	4050001090100	INJ01P1149_00	DUFF LAKE	3			+ +	\dashv			++		+		+ +	++			++		f	+		+
GREAT LAKES	LAGRANGE CO	4050001090100	INJ01P1150_00	METEER LAKE	3																				
GREAT LAKES	LAGRANGE CO	4050001120010	INJ01P1151_00	LANE LAKE	3			\perp		\perp		\perp		\perp		+	\perp			+			\longrightarrow		
GREAT LAKES GREAT LAKES	LAGRANGE CO LAGRANGE CO	4050001120010 4050001120010	INJ01P1152_00 INJ01P1153_00	ONTARIO MILLPOND DONALDSON LAKE	3	_		++	_	+		++		+		++	++	_		++	_	\vdash	+		
GREAT LAKES	LAGRANGE CO	4050001120010	INJ01P1153_00	TROXEL LAKE	3			++	+	+	\vdash	+	_	+ +	_	++	++	_	+	+	_	++	++		
GREAT LAKES	LAGRANGE CO	4050001120010	INJ01P1155_00	NASBY RESERVOIR	3									1											
GREAT LAKES	LAGRANGE CO	4050001120050	INJ01P1156_00	STILL LAKE	3																				
GREAT LAKES	LAGRANGE CO	4050001120050	INJ01P1157_00	NORTH TWIN LAKE	5A			++		+		\dashv	5A	+		+	++			+			\longrightarrow		
GREAT LAKES GREAT LAKES	LAGRANGE CO LAGRANGE CO	4050001120050 4050001120050	INJ01P1158_00 INJ01P1159 00	SOUTH TWIN LAKE PIGEON LAKE	3			++	+	+	\vdash	+		+	_	+	++		+	+		\vdash	+		_
SHETT LAKES	E GRANGE CO	.550001120050	1.13011 1133_00	P. OCCOTT D INC	3	-	-										\perp		<u> </u>						

BAS	SIN COUNTY	HYDROLOGIC UNIT CODE	ASSESSMENT UNIT ID	ASSESSMENT UNIT NAME	, gai	A RECE		pride de la constante de la co	Lind Of Series	get of			ARBITA IN	RANGE COOL	Operation of the control of the cont	Sed Fight				\$2 2 Kg 2 Kg	and sit	1, 2, 1, 2, 1, 1, 1, 1, 1, 1, 1, 1, 1, 1, 1, 1, 1,	TEMPORTURE	diffed
GREAT LAKES	LAGRANGE CO	4050001120040	INJ01P1160_00	BUCK LAKE		3	3									ĺ								i
GREAT LAKES	LAGRANGE CO	4050001140020	INJ01P1161_00	RAINBOW LAKE			3																	
GREAT LAKES	LAGRANGE CO	4050001120070	INJ01P1162_00	COTTON LAKE			3		_	+	_	+				_								
GREAT LAKES GREAT LAKES	LAGRANGE CO LAGRANGE CO	4050001120070 4050001140060	INJ01P1163_00 INJ01P1164_00	MUD LAKE CASS LAKE			3		_	+ +	-	+ +			++	-	+ +		-					
GREAT LAKES	ELKHART CO	4050001140060	INJ01P1165_00	HUNTER LAKE			3																	
GREAT LAKES	LAGRANGE CO	4050001140060	INJ01P1166_00	EAST LAKE	3	3	3																	
GREAT LAKES	LAGRANGE CO	4050001120080	INJ01P1167_00	GOOSE POND	_	-	3																	
GREAT LAKES	LAGRANGE CO	4050001120080	INJ01P1168_00	BROKESHA LAKE	_	3	3			+	_		_				+ +							
GREAT LAKES GREAT LAKES	LAGRANGE CO LAGRANGE CO	4050001120080 4050001120080	INJ01P1169_00 INJ01P1170_00	STONE LAKE FISH LAKE		3	3		-	+ +	-	+				-	+ +							
GREAT LAKES	ELKHART CO	4050001120080	INJ01P1171 00	INDIANA LAKE		-	3			1 1		1 1			+ +									
GREAT LAKES	ELKHART CO	4050001130020	INJ01P1172_00	ROUND LAKE			3																	
GREAT LAKES	ELKHART CO	4050001150040	INJ01P1173_00	HEATON LAKE			3																	
GREAT LAKES	ELKHART CO	4050001150050	INJ01P1174_00	SIMONTON LAKE			5B	\vdash	_	+		+		\vdash	+		5B	+	_	$\vdash \vdash$		\bot		
GREAT LAKES GREAT LAKES	ELKHART CO ST JOSEPH CO	4050001220020 4050001240040	INJ01P1175_00 INJ01P1176_00	BOOT LAKE PINHOOK LAKE		3		+	_	+	-	+		\vdash	+	+	+	++	_	\vdash		+		
GREAT LAKES	ST JOSEPH CO	4050001240040	INJ01P1176_00	SAINT JOSEPHS LAKE		3		+	\dashv	+		+ +		\vdash	++	-+	+ +	+	\dashv			+ +		
GREAT LAKES	ST JOSEPH CO	4050001240040	INJ01P1178_00	SAINT MARYS LAKE		3																		
GREAT LAKES	ST JOSEPH CO	4050001240030		CATFISH LAKE		3	3																	
GREAT LAKES	KOSCIUSKO CO	4050001200040	INJ01P1180_00	DEWART LAKE		2						\perp			\perp	-	+	\perp				+ $+$		
GREAT LAKES	KOSCIUSKO CO KOSCIUSKO CO	4050001200020 4050001200020	INJ01P1181_00	BONER LAKE SYRACUSE LAKE		-	3		_	+		+ +	_			_	+		-					
GREAT LAKES GREAT LAKES	KOSCIUSKO CO	4050001200020	INJ01P1182_00 INJ01P1183_00	PAPAKEECHIE LAKE		_	3		_	+	-	+++			+++	-		-				+ +		
GREAT LAKES	KOSCIUSKO CO	4050001200020	INJ01P1184_00	HAMMOND LAKE		3				1 1		1 1								5A				
GREAT LAKES	KOSCIUSKO CO	4050001200020	INJ01P1185_00	ALLEN LAKE	3	2	3																	
GREAT LAKES	KOSCIUSKO CO	4050001200020	INJ01P1186_00	ROTHENBERGER LAKE		_	3													5A				
GREAT LAKES	KOSCIUSKO CO	4050001200020	INJ01P1187_00	BARREL AND A HALF LAKE SPEAR LAKE			2		_	+		+ +	_			_	+		-	5A				
GREAT LAKES GREAT LAKES	KOSCIUSKO CO KOSCIUSKO CO	4050001200020 4050001200020	INJ01P1188_00 INJ01P1189 00	SHOCK LAKE		_	2		+	+ +		+ +							-					
GREAT LAKES	KOSCIUSKO CO	4050001200020	INJ01P1190_00	PRICE LAKE			3		+															
GREAT LAKES	KOSCIUSKO CO	4050001200020	INJ01P1191_00	WYLAND LAKE	3	3	3																	
GREAT LAKES	NOBLE CO	4050001200010	INJ01P1192_00	HARPER LAKE	-	3	3																	
GREAT LAKES GREAT LAKES	NOBLE CO NOBLE CO	4050001200010 4050001200010	INJ01P1193_00 INJ01P1194_00	KNAPP LAKE MOSS LAKE	5A 3	3	3		_	+ +		+ +	5A	 	+++	_	+ +		_			-		
GREAT LAKES	NOBLE CO	4050001200010	INJ01P1194_00	HINDMAN LAKE		3	3		-	+ +	-	+ +	5A		+++	-	+ +	+ +						
GREAT LAKES	NOBLE CO	4050001200010	INJ01P1196_00	GORDY LAKE		-	3			1 1			5A											i l
GREAT LAKES	NOBLE CO	4050001200010	INJ01P1197_00	DUELY LAKE		3	3																	
GREAT LAKES	NOBLE CO	4050001200010	INJ01P1198_00	VILLAGE LAKE			3			\perp		\perp	5A		\perp		\bot							
GREAT LAKES GREAT LAKES	NOBLE CO NOBLE CO	4050001180020 4050001180020	INJ01P1199_00 INJ01P1200 00	HIGH LAKE BEAR LAKE		3			_	+		+ +	_			_	+		-					
GREAT LAKES	NOBLE CO	4050001180020	INJ01P1200_00	WOLF LAKE	3	_			+	+ +		+ +				-			-					
GREAT LAKES	NOBLE CO	4050001180020	INJ01P1202 00	CUB LAKE	3	_			+															
GREAT LAKES	NOBLE CO	4050001180020	INJ01P1203_00	DEEP LAKE	3	3	3																	
GREAT LAKES	NOBLE CO	4050001180030	INJ01P1204_00	HAWK LAKE	3							\perp			\perp	-	+ $+$	\perp	-			+ $+$		
GREAT LAKES GREAT LAKES	NOBLE CO NOBLE CO	4050001180030 4050001180050	INJ01P1205_00 INJ01P1206 00	MARL LAKE PLEASANT LAKE	3	_		\vdash	+	++	_	+ +		\vdash	+	-	+	+		 		+		
GREAT LAKES	NOBLE CO	4050001180050	INJ01P1206_00	WHIRLEDGE LAKE	3	_		+	+	++	+	++		\vdash	+	-+	++	+	_			++		
GREAT LAKES	NOBLE CO	4050001180050	INJ01P1208_00	LOWER LONG LAKE	3	_						<u> </u>					<u> </u>			5A				
GREAT LAKES	NOBLE CO	4050001180050	INJ01P1209_00	RUSSELL LAKE	3	_																		
GREAT LAKES	NOBLE CO	4050001180050		UPPER LONG LAKE	3					+		+		\vdash	\dashv		\perp			5A				
GREAT LAKES GREAT LAKES	NOBLE CO NOBLE CO	4050001180030 4050001180030	INJ01P1211_00 INJ01P1212_00	PORT MITCHELL LAKE SCHAUWEKER LAKE	3	_		 	+	++	_	+ +		\vdash	+		+ +	+ +	-	5A		-		
GREAT LAKES	NOBLE CO	4050001180030	INJ01P1212_00	MILLERS LAKE	3	_		+	+	++	+	++	+	\vdash	+	-+	++	+	-			++		
GREAT LAKES	NOBLE CO	4050001180030	INJ01P1214_00	BASS LAKE	3	_			\dashv	+		+ +			\dashv		+					+		
GREAT LAKES	NOBLE CO	4050001180030	INJ01P1215_00	BARTLEY LAKE	3	_																		
GREAT LAKES	NOBLE CO	4050001180050	INJ01P1216_00	LITTLE LAKE	3	_		$\perp \perp$		+	_	\perp		$\vdash \vdash$	\rightarrow		+	\bot				1		
GREAT LAKES GREAT LAKES	NOBLE CO NOBLE CO	4050001180030 4050001180030	INJ01P1217_00 INJ01P1218_00	SILVER LAKE PETTY LAKE	3	_		\vdash	_	+		+		\vdash	+	-+	++	+	+	\vdash		+		
GREAT LAKES	NOBLE CO	4050001180030	INJ01P1218_00	WILLIAMS LAKE	3			+	+	++	+	+		\vdash	+	-+	++	+	_			++		
GREAT LAKES	NOBLE CO	4050001180030	INJ01P1220_00	NORMAN LAKE	3	3	3		\dashv	+		+ +			\dashv		+					+		
GREAT LAKES	NOBLE CO	4050001180030	INJ01P1221_00	MUNCIE LAKE	3	3	3																	
GREAT LAKES	NOBLE CO	4050001180030	INJ01P1222_00	MILLER LAKE	3	_		$\Box \Box$		$oxed{\Box}$		$\perp \perp$		\Box				\bot		5A				
GREAT LAKES	NOBLE CO	4050001180010	INJ01P1223_00 INJ01P1224 00	RIVIR LAKE MUD LAKE	3	_		\vdash		+		\perp			5B		+	+		5A 5A				
GREAT LAKES	NOBLE CO	4050001180010																						

BASIN	COUNTY	HYDROLOGIC UNIT CODE	ASSESSMENT UNIT ID		kai	ste de de	St.	and the state of t	2 Superous	Sound State				clandi ni	ALCE!	Control of the second	E LEST	ELIZATE		1 1 1 1 1 1 1 1 1 1 1 1 1 1 1 1 1 1 1	2015	A STATE STAT	ga ti dina	st. Julio
GREAT LAKES	NOBLE CO	4050001180010	INJ01P1226_00	SAND LAKE	3	3 3							\perp								5A			
GREAT LAKES GREAT LAKES	NOBLE CO	4050001180010 4050001180010	INJ01P1227_00	BOWEN LAKE DOCK LAKE	-	3 3		_	_	+++			+			+ +			-		5A			_
GREAT LAKES GREAT LAKES	NOBLE CO	4050001180010	INJ01P1228_00 INJ01P1229_00	FINSTER LAKE	3			_		 	+		+			+ +					ЭА			-
GREAT LAKES	NOBLE CO	4050001180010	INJ01P1230_00	SUCKER LAKE		3 3										1 1								-
GREAT LAKES	NOBLE CO	4050001180010	INJ01P1231_00	SUMMIT LAKE	3	3 3																		
GREAT LAKES	NOBLE CO	4050001180010	INJ01P1232_00	LONG LAKE		3 2							\perp			\perp					5A			
GREAT LAKES	NOBLE CO	4050001180020	INJ01P1233_00	BRISTOL LAKE		3 3		_					+			+ +			_					
GREAT LAKES GREAT LAKES	NOBLE CO NOBLE CO	4050001180040 4050001180040	INJ01P1234_00 INJ01P1235_00	INDIAN LAKE BUSHONG LAKE	-	3 3		+		+			+	_		+			-	 	-			
GREAT LAKES	NOBLE CO	4050001180040	INJ01P1236_00	SKINNER LAKE	-	3 2																		
GREAT LAKES	NOBLE CO	4050001180040	INJ01P1237_00	SWEET LAKE	3	3 3																		
GREAT LAKES	NOBLE CO	4050001170070	INJ01P1238_00	SACARIDER LAKE		3 3																		
GREAT LAKES GREAT LAKES	NOBLE CO	4050001170050	INJ01P1239_00	BIXLER LAKE HENDERSON LAKE	-	3 2 3 5B		-					+			+		5B	-		-			
GREAT LAKES GREAT LAKES	NOBLE CO	4050001170050 4050001170050	INJ01P1240_00 INJ01P1241 00	LITTLE WHITFORD LAKE		3 5B		-					+			+ +		36						
GREAT LAKES	NOBLE CO	4050001170050	INJ01P1242 00	ROUND LAKE		3 3																		
GREAT LAKES	NOBLE CO	4050001170050	INJ01P1243_00	LITTLE LONG LAKE	3	3 3																		
GREAT LAKES	NOBLE CO	4050001170060	INJ01P1244_00	DUCK LAKE	3	3 3					\Box		$\perp \top$			$\perp \Box$					\Box			
GREAT LAKES	NOBLE CO	4050001170050	INJ01P1245_00	BECK LAKE		3 3			_				+			+ +			-					
GREAT LAKES GREAT LAKES	NOBLE CO NOBLE CO	4050001170050 4050001170070	INJ01P1246_00 INJ01P1247 00	HALL LAKE MUNK LAKE		3 3		+	-				+			+ +			-					
GREAT LAKES	NOBLE CO	4050001170060	INJ01P1248 00	SYLVAN LAKE		3 5B				1			+ +			1 1		5B						
GREAT LAKES	NOBLE CO	4050001170060	INJ01P1249_00	SPRING LAKE	3	3 3																		
GREAT LAKES	NOBLE CO	4050001170060	INJ01P1250_00	BARR LAKE	3																			
GREAT LAKES	NOBLE CO	4050001170060	INJ01P1251_00	LATTA LAKE		3 3			_				+			+ +			-					
GREAT LAKES GREAT LAKES	NOBLE CO	4050001170060 4050001170060	INJ01P1252_00 INJ01P1253 00	NEWMAN LAKE GRANNIS LAKE	3	3 3		+	-				+			+ +			-					
GREAT LAKES	NOBLE CO	4050001170060	INJ01P1254 00	AXEL LAKE	3																			
GREAT LAKES	NOBLE CO	4050001170060	INJ01P1255_00	NEEDHAM LAKE	3	3 3																		
GREAT LAKES	NOBLE CO	4050001170060	INJ01P1256_00	MOORE LAKE	3																			
GREAT LAKES	NOBLE CO	4050001170040	INJ01P1257_00	JONES LAKE		3 3		-					+			+			-		-			
GREAT LAKES GREAT LAKES	NOBLE CO	4050001170070 4050001170070	INJ01P1258_00 INJ01P1259 00	WALDRON LAKE STEINBARGER LAKE		3 3				+ +	+		+ +			+ +								
GREAT LAKES	NOBLE CO	4050001170040	INJ01P1260_00	MIRROR LAKE	-	3 3							1 1											
GREAT LAKES	LAGRANGE CO	4050001170030	INJ01P1261_00	MESSICK LAKE		3 3								5A										
GREAT LAKES	LAGRANGE CO	4050001170030	INJ01P1262_00	HACKENBURG LAKE	5A						\perp		\perp	5A										
GREAT LAKES GREAT LAKES	LAGRANGE CO LAGRANGE CO	4050001170020 4050001170020	INJ01P1263_00 INJ01P1264_00	DALLAS LAKE WESTLER LAKE	5A 3	3 2			_				+	5A		+ +			-					
GREAT LAKES	LAGRANGE CO	4050001170020	INJ01P1264_00	POND LIL LAKE	3			-	_				+			+ +			-					
GREAT LAKES	LAGRANGE CO	4050001170020	INJ01P1266_00	ATWOOD LAKE		3 2																		
GREAT LAKES	LAGRANGE CO	4050001170020	INJ01P1267_00	WITMER LAKE		3 3								5A										
GREAT LAKES GREAT LAKES	LAGRANGE CO	4050001170030	INJ01P1268_00	GOOSE POND		3 3		_					+			+ +			_					
GREAT LAKES GREAT LAKES	LAGRANGE CO LAGRANGE CO	4050001170030 4050001170030	INJ01P1269_00 INJ01P1270 00	QUOG LAKE MARTIN LAKE		2 3				+ +	+		+ +			+ +								
GREAT LAKES	NOBLE CO	4050001170030	INJ01P1271_00	INDIAN LAKE		3 3		\dashv	\dashv	 	+		++			+ +						1 1 1		
GREAT LAKES	NOBLE CO	4050001190050	INJ01P1272_00	DAVIS LAKE		3 3																		
GREAT LAKES	NOBLE CO	4050001190010	INJ01P1273_00	ENGLE LAKE		3 3		\perp	_	+	+		+			+			_		\vdash			
GREAT LAKES GREAT LAKES	NOBLE CO NOBLE CO	4050001180060 4050001180060	INJ01P1274_00 INJ01P1275 00	DIAMOND LAKE EAGLE LAKE		3 3		+	+	+ +	+		+	-		+ +	\dashv	\vdash	+		\vdash	 		
GREAT LAKES	NOBLE CO	4050001180000	INJ01P1276_00	SPARTA LAKE		3 3		-	\dashv	+ +			+ +			1 1						 		
GREAT LAKES	ELKHART CO	4050001210050	INJ01P1277_00	YELLOW CREEK LAKE	3	3 3																		
GREAT LAKES	ELKHART CO	4050001210010	INJ01P1278_00	GOSHEN POND		3 3																		
GREAT LAKES	ELKHART CO	4050001210030	INJ01P1279_00	NORTON LAKE		3 3		_	_	\vdash	+		+			+			_		\vdash			
GREAT LAKES GREAT LAKES	ELKHART CO ELKHART CO	4050001210030 4050001150030	INJ01P1280_00 INJ01P1281 00	BUTTS LAKE WOLF LAKE		3 3		+	+	+ +	+		+			+		\vdash	+		\vdash	 		
GREAT LAKES	ELKHART CO	4050001130030	INJ01P1281_00	GOOSE POND		3 3		_		+ +	+		+ +			1 1						 		
GREAT LAKES	ELKHART CO	4050001140070	INJ01P1283_00	DOCK LAKE		3 3		止																
GREAT LAKES	LAGRANGE CO	4050001140010	INJ01P1284_00	EMMA LAKE		3 3					\Box		$\perp \top$			$\perp \Box$					\Box			
GREAT LAKES	ELKHART CO	4050001190030	INJ01P1285_00	FISH LAKE		3 3		_	_	\vdash	+		+			+			_		\vdash			
GREAT LAKES GREAT LAKES	NOBLE CO NOBLE CO	4050001180030 4050001180050	INJ01P1286_00 INJ01P1287 00	BARBARA, LAKE RICHARD GRIEGER LAKE		3 3		+	\dashv	+ +	+		+ +	-		+			+		 	 		
GREAT LAKES	NOBLE CO	4050001180040	INJ01P1288_00	MARVIN MORGAN DAM		3 3		\dashv	\dashv		\top		+ +			1 1						 		
GREAT LAKES	STEUBEN CO	4050001110030	INJ01P1289_00	GORDON T ANDERSON EARTHEN DAM	3	3 3																		
GREAT LAKES	NOBLE CO	4050001170050	INJ01P1290_00	MAXLER, LAKE		3 3					\Box		$+$ \top			$\perp \Box$					igsquare			
GREAT LAKES	NOBLE CO	4050001200010	INJ01P1294_00	LITTLE BAUSE LAKE	3	3 3																		

BASIN		HYDROLOGIC UNIT CODE	ASSESSMENT UNIT ID	ASSESSMENT UNIT NAME		Suric it	St.	Marion Leave	Suria Schill	ide di	d disput		er dan	ş, Şirin İnderile İn	John John John John John John John John					CODE PART	**************************************	* 68 6 / 1 51 0 0 1 1 1	t, strik, dydd
GREAT LAKES	NOBLE CO	4050001170070	INJ01P1295_00	TAMARACK LAKE	3	+ -	3			\vdash			+ +			+				_			
GREAT LAKES GREAT LAKES	NOBLE CO NOBLE CO	4050001200010 4050001180010	INJ01P1296_00 INJ01P1330 00	RIDER LAKE FINSTER LAKE	3	3	2	-	 	 	-		+ +			+ +							
GREAT LAKES	LAGRANGE CO	4050001170020	INJ01P1331_00	DOLLAR LAKE			3	-					1 1										
GREAT LAKES	KOSCIUSKO CO	4050001200020	INJ01P1332_00	LONG LAKE	3	3	3																
GREAT LAKES			INJ01R1_01		3	3	3																
GREAT LAKES	ELKHART CO	4050001230010	INJ01R1_T1292	UNNAMED DITCH	3	3	3			\vdash			1										
GREAT LAKES GREAT LAKES			INJ01R4_T1004		3	3 5A	3			\vdash	_	5A	+			+++	-					-+-	
GREAT LAKES			INJ01T1_T1002A INJ01T1_T1002B		3	5A	3			\vdash		5A 5A	+			+ +							
GREAT LAKES			INJ01T1_T1002C		3	5A	3					5A											
GREAT LAKES	ST JOSEPH CO	4050001240050	INJ01T5_00	JUDAY CREEK TRIBS	3	3	3																
GREAT LAKES	ST JOSEPH CO	4050001240060	INJ01T6_00	STATE LINE/BERTRAND (MI) AND OTHER TRIBS	3	+ -	3																
OHIO TRIBUTARIE		51402010102	INJE0112_T1012	CANEY BRANCH	3		3		+	\vdash		1	+			+		$\vdash \vdash$	+				
UPPER ILLINOIS UPPER ILLINOIS	MARSHALL CO MARSHALL CO	7120001020010 7120001020010	INK0111_01 INK0111 02	SHERMAN EMMONS DITCH PINE CREEK, SOUTH BRANCH	3	9	3		+	\vdash		5A	+			++	-	\vdash	+		 		+
UPPER ILLINOIS	ST JOSEPH CO	7120001020010	INK0111_02 INK0112_01	JORDANS CREEK	2	4A	-	\dashv		 	_	4A	+	\dashv	- -	+	+	 	++	+	 		+ +
UPPER ILLINOIS	ST JOSEPH CO	71200010102	INK0112_02	YELLOW BANK CREEK	2	4A						4A		\neg		1 1							1
UPPER ILLINOIS	ST JOSEPH CO	71200010102	INK0112_02A	YELLOW BANK CREEK	2							4A											
UPPER ILLINOIS	ST JOSEPH CO	71200010103	_	PINE CREEK	2	4A			\perp	\sqcup		4A	+	\Box		\bot		$oxed{\Box}$	\perp				
UPPER ILLINOIS	ST JOSEPH CO	71200010103	_	PINE CREEK	2	5A	3			\vdash		5A	+			+				_			
UPPER ILLINOIS UPPER ILLINOIS	ST JOSEPH CO ST JOSEPH CO	71200010103 71200010103	INK0113_T1001 INK0113_T1002	LEMERT DITCH PINE CREEK - UNNAMED TRIBUTARY	2	4A 4A	3	-	 	\vdash		4A 4A	+ +			+ +				+		-	
UPPER ILLINOIS	31703211100	71200010103		POTATO CREEK (UPSTREAM OF WORSTER LAKE)	2	_	3		+ +			70				+ +							
UPPER ILLINOIS		71200010104	INK0114_02	POTATO CREEK (DOWNSTREAM OF WORSTER LAKE)	5A	5A	5B					5A		5A		1 1	5B						
UPPER ILLINOIS		71200010104	INK0114_02A	POTATO CREEK - UNNAMED TRIBUTARY	2	3	3																
UPPER ILLINOIS		71200010104	INK0114_T1001	WORSTER LAKE - UNNAMED TRIBUTARY	2		3			\perp			\perp										
UPPER ILLINOIS UPPER ILLINOIS		71200010104 71200010104	INK0114_T1002	POTATO CREEK- UNNAMED TRIBUTARY SPUD RUN	2		3			\vdash		5A 5A	+ +			+				_		-+-	
UPPER ILLINOIS		71200010104	INK0114_T1003 INK0115 01	POTATO CREEK	5A		5B			\vdash		4A	+	5A		+ +	5B						
UPPER ILLINOIS		71200010105	INK0115_01	KANE DITCH	2	4A	3					4A	1 1	3/1			35						
UPPER ILLINOIS		71200010105	INK0115_T1002	KARLOFFEL CREEK (UPSTREAM OF RUPET LAKE)	2	4A	3					4A											
UPPER ILLINOIS		71200010105	INK0115_T1003	RUPEL LAKE - UNNAMED TRIBUTARY DITCH	2	4A	3			\perp		4A	\perp										
UPPER ILLINOIS	LA DORTE CO	71200010105	INK0115_T1004	KARLOFFEL CREEK (NORTH LIBERTY)	2	4A 4A	3			\vdash		4A 4A	+ +			+				_		-+-	
UPPER ILLINOIS UPPER ILLINOIS	LA PORTE CO LA PORTE CO	71200010106 71200010106	INK0116_01 INK0116_01A	CANAL DITCH - UNNAMED TRIBUTARY CANAL DITCH - UNNAMED TRIBUTARY	3	4A	3		- - - 	\vdash	_	4A 4A	+ +		-	+++				-			
UPPER ILLINOIS	LA PORTE CO	71200010106	INK0116_T1001	PINE CREEK-HORACE MILLER DITCH	2	4A	3					4A											
UPPER ILLINOIS	LA PORTE CO	71200010106	INK0116_T1002	CANAL DITCH - UNNAMED TRIBUTARY	3	4A	3					4A											
UPPER ILLINOIS	LA PORTE CO	71200010106	INK0116_T1002A	CANAL DITCH - UNNAMED TRIBUTARY	3	4A	3					4A											
UPPER ILLINOIS	LA PORTE CO LA PORTE CO	71200010106	INK0116_T1003	CANAL DITCH - UNNAMED TRIBUTARY PINE CREEK-HORACE MILLER DITCH	3		3			\vdash		4A 4A	+ +			+				_		-+-	
UPPER ILLINOIS UPPER ILLINOIS	ST JOSEPH CO	71200010106 71200010201		GEYER DITCH - UNNAMED TRIBUTARY	3	4A 3		-				4A	+ +			+ +							
UPPER ILLINOIS	ST JOSEPH CO	71200010201	_	GEYER DITCH - UNNAMED TRIBUTARY		3			1 1							+ +							
UPPER ILLINOIS	ST JOSEPH CO	71200010201		GEYER DITCH - UNNAMED TRIBUTARY	3	3	3																
UPPER ILLINOIS	ST JOSEPH CO	71200010201	INK0121_02A	GEYER DITCH - UNNAMED TRIBUTARY		3										\perp							
UPPER ILLINOIS	ST JOSEPH CO	71200010201	INK0121_02B	GEYER DITCH - UNNAMED TRIBUTARY		3			+	\vdash		+	+	-		+	_		+				
UPPER ILLINOIS UPPER ILLINOIS	ST JOSEPH CO ST JOSEPH CO	71200010201 71200010201	INK0121_02C INK0121_02D	GEYER DITCH - UNNAMED TRIBUTARY GEYER DITCH - UNNAMED TRIBUTARY		3		+	++-	\vdash	-	+ +	+	+	+	+	-	\vdash	+	+	 		
UPPER ILLINOIS	ST JOSEPH CO	71200010201	INK0121_02E	GEYER DITCH - UNNAMED TRIBUTARY		3				+	_	+ +	+	\dashv	+	+ +			++			-+-	
UPPER ILLINOIS	ST JOSEPH CO	71200010201	INK0121_02F	GEYER DITCH - UNNAMED TRIBUTARY		3														\perp			
UPPER ILLINOIS	ST JOSEPH CO	71200010201	INK0121_02G	GEYER DITCH - UNNAMED TRIBUTARY		3										\Box							
UPPER ILLINOIS	ST JOSEPH CO	71200010202	INK0122_01	GEYER DITCH - UNNAMED TRIBUTARY		3			+	\vdash		+	+	-		+			+				
UPPER ILLINOIS UPPER ILLINOIS	ST JOSEPH CO ST JOSEPH CO	71200010202 71200010203	INK0122_02 INK0123 01	CHAIN-O-LAKES GEYER DITCH		3 4A			+	\vdash		4A	+			++	5B	\vdash	+	-	 		+
UPPER ILLINOIS	ST JOSEPH CO	71200010203	INK0123_01 INK0123_01A	GEYER DITCH - UNNAMED TRIBUTARY		4A 4A		_		\vdash	_	4A 4A	+			++	5B	\vdash	++	+	 		+ + -
UPPER ILLINOIS	ST JOSEPH CO	71200010203	INK0123_01B	GEYER DITCH - UNNAMED TRIBUTARY		4A						4A	+			+ +	5B						
UPPER ILLINOIS	ST JOSEPH CO	71200010203	INK0123_01C	GEYER DITCH - UNNAMED TRIBUTARY		4A						4A					5B						
UPPER ILLINOIS	ST JOSEPH CO	71200010203	INK0123_T1001	GEYER DITCH - UNNAMED TRIBUTARY		4A			\perp	\sqcup		4A	+	\Box		\bot	5B	$oxed{\Box}$	\perp				
UPPER ILLINOIS	ST JOSEPH CO ST JOSEPH CO	71200010203 71200010203	INK0123_T1002	GEYER DITCH - UNNAMED TRIBUTARY		4A 4A			++-	\vdash	_	4A 4A	+			+	5B 5B	\vdash	+	-	 		
UPPER ILLINOIS UPPER ILLINOIS	ST JOSEPH CO	71200010203	INK0123_T1003 INK0123_T1004	GEYER DITCH - UNNAMED TRIBUTAR GEYER DITCH - UNNAMED TRIBUTAR		4A 4A			+ + -	+	-	4A 4A	+	-	-	+	5B	 	++-			-+-	
UPPER ILLINOIS	ST JOSEPH CO	71200010203	INK0124_03	NIESPODZIANY DITCH		4A		\dashv				4A	+	5A		+	133					-	1
UPPER ILLINOIS	ST JOSEPH CO	71200010204	INK0124_03A	NIESPODZIANY DITCH - UNNAMED TRIBUTARY	3	4A	3					4A											
UPPER ILLINOIS	ST JOSEPH CO	71200010204	INK0124_03B	NIESPODZIANY DITCH - UNNAMED TRIBUTARY		4A						4A	$\perp \Box$			\bot							
UPPER ILLINOIS UPPER ILLINOIS	ST JOSEPH CO ST JOSEPH CO	71200010204 71200010204	INK0124_03C INK0124_03D	NIESPODZIANY DITCH - UNNAMED TRIBUTARY NIESPODZIANY DITCH - UNNAMED TRIBUTARY		4A 4A			+	\vdash	-	4A 4A	+	-	-+	+		\vdash	+	+			

BASIN	COUNTY	HYDROLOGIC UNIT CODE	ASSESSMENT UNIT ID		/,	out Lite	St. 159	Suprior Supri	A STATE OF THE STA				cynudy habita'	A STATE OF THE STA	COMMUNICO COMPANION CONTRACTOR CO	RE STEELS	Junited Jea Junited Jea Jea Jea Jea Jea Jea Jea Jea Jea Jea	A ST ST ST ST ST ST ST ST ST ST ST ST ST	Class Arts		St. Line of the control of the contr
UPPER ILLINOIS	ST JOSEPH CO ST JOSEPH CO	71200010204	INK0124_03E	NIESPODZIANY DITCH - UNNAMED TRIBUTARY NIESPODZIANY DITCH - UNNAMED TRIBUTARY	3	4A 4A	3	\vdash	-	_	4.4		_		+		+				
UPPER ILLINOIS UPPER ILLINOIS	ST JOSEPH CO	71200010204 71200010205	INK0124_T1005 INK0125 04	DIXON DITCH	3	3 3	3		+++	_	44		-		+	- + - + -	+		+		
UPPER ILLINOIS	ST JOSEPH CO	71200010205	INK0125_05	DIXON DITCH	_		3		 							1 1					
UPPER ILLINOIS	ST JOSEPH CO	71200010205	INK0125_06	DIXON DITCH	3	3	3														
UPPER ILLINOIS	ST JOSEPH CO	71200010206	INK0126_01	KANKAKEE RIVER CANAL	5A		3				4.4		5A								
UPPER ILLINOIS	ST JOSEPH CO	71200010206	INK0126_02	KANKAKEE RIVER - UNNAMED TRIBUTARY	2	4A	3				4A				+				_		
UPPER ILLINOIS UPPER ILLINOIS	ST JOSEPH CO LA PORTE CO	71200010206 71200010207	INK0126_02A INK0127 01	KANKAKEE RIVER - UNNAMED TRIBUTARY LITTLE KANKAKEE RIVER - UNNAMED TRIBUTARY	5A	4A 3	3	\vdash		_	4A	+ +	5A	+ + -	+		+				
UPPER ILLINOIS	LA PORTE CO	71200010207	INK0127_01	LITTLE KANKAKEE RIVER - UNNAMED TRIBUTARY	3	3	3					+ +					+ +				
UPPER ILLINOIS	LA PORTE CO	71200010207	INK0127_01B	LITTLE KANKAKEE RIVER - UNNAMED TRIBUTARY	3	3	3										1 1				
UPPER ILLINOIS	LA PORTE CO	71200010207	INK0127_01C	LITTLE KANKAKEE RIVER - UNNAMED TRIBUTARY	3	3	3														
UPPER ILLINOIS	LA PORTE CO	71200010207	INK0127_01D	LITTLE KANKAKEE RIVER - UNNAMED TRIBUTARY	3	3	3								4		+				
UPPER ILLINOIS	LA PORTE CO LA PORTE CO	71200010207 71200010207	INK0127_01E	LITTLE KANKAKEE RIVER - UNNAMED TRIBUTARY	3	3	3					+			+		+++		+		
UPPER ILLINOIS UPPER ILLINOIS	LA PORTE CO	71200010207	INK0127_01F INK0127_01G	LITTLE KANKAKEE RIVER - UNNAMED TRIBUTARY LITTLE KANKAKEE RIVER - UNNAMED TRIBUTARY	3	3	3		+++			++	_	+ + -	+		++			+ + + +	
UPPER ILLINOIS	LA PORTE CO	71200010207	INK0127_01H	LITTLE KANKAKEE RIVER - UNNAMED TRIBUTARY	3	3	3		 	_		+	\dashv		1 1		+			 	
UPPER ILLINOIS	LA PORTE CO	71200010207	INK0127_01I	LITTLE KANKAKEE RIVER - UNNAMED TRIBUTARY	3	3	3														
UPPER ILLINOIS	LA PORTE CO	71200010207	INK0127_02	LITTLE KANKAKEE RIVER - UNNAMED TRIBUTARY	3																
UPPER ILLINOIS		71200010208	_	LITTLE KANKAKEE RIVER	3	4A		\vdash		_	4.4				+		+				
UPPER ILLINOIS UPPER ILLINOIS	LA PORTE CO	71200010208 71200010208	INK0128_01A INK0128 02	LITTLE KANKAKEE RIVER LITTLE KANKAKEE RIVER	2 2	4A 4A	3		- - - 	-	44		5A	+ + -	+		+			 	
UPPER ILLINOIS	LA PORTE CO	71200010208	INK0128_02A	LITTLE KANKAKEE RIVER-UNNAMED TRIBUTARY	3	4A	3				44						++				
UPPER ILLINOIS	LA PORTE CO	71200010208	INK0128_02B	MILL CREEK	2	4A	3				4.4										
UPPER ILLINOIS		71200010208	INK0128_T1001	COLLINS DITCH	_		3				4.4		5A								
UPPER ILLINOIS	LA PORTE CO	71200010208	INK0128_T1002	LITTLE KANKAKEE RIVER-UNNAMED TRIBUTARY	2	4A	3	\vdash	-	_	4.4		_		+		+				
UPPER ILLINOIS UPPER ILLINOIS	LA PORTE CO LA PORTE CO	71200010208 71200010208	INK0128_T1003 INK0128_T1003A	FISH CREEK FISH CREEK		3	3		- - - 	-	1	+ +	-	+ + -	+		+			 	
UPPER ILLINOIS	LA PORTE CO	71200010208	INK0128_T1003/t	MILL CREEK	2		3										++				
UPPER ILLINOIS	LA PORTE CO	71200010209	INK0129_M1001	KANKAKEE RIVER	2	4A	5B				4.4					5E	3				
UPPER ILLINOIS	LA PORTE CO	71200010208	INK0129_M1001A	KANKAKEE RIVER CANAL - UNNAMED DITCH	2	4A	_				4.4					5E					
UPPER ILLINOIS	LA PORTE CO	71200010208	INK0129_M1001B	KANKAKEE RIVER CANAL - UNNAMED DITCH	2		5B	\vdash	-	_	4.4		_		+	5E					
UPPER ILLINOIS UPPER ILLINOIS	LA PORTE CO LA PORTE CO	71200010209 71200010209	INK0129_M1001C INK0129_M1001D	KANKAKEE RIVER - UNNAMED TRIBUTARY KANKAKEE RIVER - UNNAMED TRIBUTARY	3		5B 5B		- - - 	-	44		-	+ + -	+	5E	+			 	
UPPER ILLINOIS	LA PORTE CO	71200010208	INK0129_M1001E	KANKAKEE RIVER - UNNAMED TRIBUTARY	2		5B				44			1		5E	+				
UPPER ILLINOIS	LA PORTE CO	71200010208	INK0129_M1001F	KANKAKEE RIVER - UNNAMED TRIBUTARY	2	4A	5B				4.4					5E	3				
UPPER ILLINOIS	LA PORTE CO	71200010208	INK0129_M1001G	KANKAKEE RIVER - UNNAMED TRIBUTARY	2		5B			_	4.4		_			5E					
UPPER ILLINOIS	LA PORTE CO LA PORTE CO	71200010208 71200010208	INK0129_M1001H	KANKAKEE RIVER - UNNAMED TRIBUTARY	2		5B 5B		+++	_	4.4		_	+ +		5E					
UPPER ILLINOIS UPPER ILLINOIS	ST JOSEPH CO	71200010208	INK0129_M1001I INK0129_T1001	KANKAKEE RIVER - UNNAMED TRIBUTARY RHODA DITCH	3		5B		+++		44		_			5E					
UPPER ILLINOIS	ST JOSEPH CO	71200010209	_	RHODA DITCH - UNNAMED TRIBUTARY	3	4A	_				44			1							
UPPER ILLINOIS	LA PORTE CO	71200010208	INK0129_T1002	BARRINGER DITCH	2	4A	5B				4.4					5E	3				
UPPER ILLINOIS	ST JOSEPH CO	71200010209	_	KALE LAKE INLET		4A				_	4.4		_				+				
UPPER ILLINOIS UPPER ILLINOIS	ST JOSEPH CO ST JOSEPH CO	71200010301 71200010301	INK0131_01 INK0131 T1001	LATERAL NO 5 - UNNAMED TRIBUTARY FISHER GORDON DITCH	_	5A 5A		\vdash		-	5A		_	+	+		++	++	+	 	
UPPER ILLINOIS	31303211100	71200010301	INK0131_T1001	I SHER GORDON DITCH	_	3	_				1 3	+					+ +				
UPPER ILLINOIS	MARSHALL CO	71200010302	INK0132_01	YELLOW RIVER	_	4A					4.4						<u> </u>				
UPPER ILLINOIS	MARSHALL CO	71200010302	INK0132_T1001	SARAH HERSCHBERGER DITCHE		4A					4.4										
UPPER ILLINOIS	MARSHALL CO	71200010302	_	YELLOW RIVER - UNNAMED TRIBUTARY	_	4A		\vdash	+	-	4A			+-	+	-+	++	+	_	 	
UPPER ILLINOIS UPPER ILLINOIS	MARSHALL CO MARSHALL CO	71200010303 71200010302	INK0133_01 INK0133_01A	ARMEY DITCH - HEADWATERS WILHELM-KURTZ DITCH - UNNAMED DITCH	_	4A 3		 	 	-	4A	++	+	+ + -	+	- 	+	++-		+ + + + -	
UPPER ILLINOIS	MARSHALL CO	71200010302	INK0133_01A INK0133 T1001	ZEIGER DITCH		4A			+++	\dashv	4.4	++	\dashv	+ + -	+		+	+		 	
UPPER ILLINOIS	MARSHALL CO	71200010304	INK0134_01	YELLOW RIVER - UNNAMED TRIBUTARY	_	3						<u> </u>					<u> </u>				
UPPER ILLINOIS	MARSHALL CO	71200010304	INK0134_01A	YELLOW RIVER - UNNAMED TRIBUTARY		3									Ш						
UPPER ILLINOIS	MARSHALL CO	71200010304	INK0134_02	YELLOW RIVER - UNNAMED TRIBUTARY		3		\vdash	+		++	++		+-	+	-+-	++	+		 	
UPPER ILLINOIS UPPER ILLINOIS	MARSHALL CO MARSHALL CO	71200010304 71200010304	INK0134_02A INK0134_02A1	YELLOW RIVER - UNNAMED TRIBUTARY YELLOW RIVER - UNNAMED TRIBUTARY	_	3		\vdash	+	-	+ +	+	+	+ + -	+	++	+	+	+	+ + + +	
UPPER ILLINOIS	MARSHALL CO	71200010304	INK0134_02A1	YELLOW RIVER - UNNAMED TRIBUTARY	_	3		 	- - - 		1 1	+ +	-	+ + -	+		+ +	++		 	
UPPER ILLINOIS	MARSHALL CO	71200010304	INK0134_03A	YELLOW RIVER - UNNAMED TRIBUTARY	_	3															
UPPER ILLINOIS	MARSHALL CO	71200010304	INK0134_03B	YELLOW RIVER - UNNAMED TRIBUTARY	_	3									Ш						
UPPER ILLINOIS	MARSHALL CO	71200010304	INK0134_T1001	LEHMAN DITCH		3		$\vdash \vdash$	+	\perp	1	+	\bot	+	+		+	\bot	_		
UPPER ILLINOIS UPPER ILLINOIS		71200010305 71200010305	INK0135_01 INK0135_01A	BUNCH DITCH, WEST BRANCH BUNCH DITCH, WEST BRANCH - UNNAMED TRIBUTARY	_	4A 4A		\vdash	+	_	4A 4A		5A	+	+	+	++	+		 	
UPPER ILLINOIS		71200010305	INK0135_01A INK0135_02	BUNCH DITCH, WEST BRANCH BUNCH DITCH, EAST BRANCH	_	4A		\vdash	+++	_	44		5A		+	- - 	++	+	+	+ + + +	
UPPER ILLINOIS		71200010305	_	MATTINGLY DITCH	_	4A			+ + +		44		5A		\dagger		+			 	
UPPER ILLINOIS	LA PORTE CO	7120001030050	INK0135_T1029	Unnamed stream between unnamed lake and Crane Lake	3	3	3														

BASIN	COUNTY	HYDROLOGIC UNIT CODE	ASSESSMENT UNIT ID		/,		\$\\\\\\\\\\\\\\\\\\\\\\\\\\\\\\\\\\\\\	de los	THE STREET STREET	Strate St		(SET)		COMMI			A SE A SE SE	OF PART		ST. LEBELLE ST. ST. ST. ST. ST. ST. ST. ST. ST. ST.
UPPER ILLINOIS		71200010306	INK0136_01	DOUSMAN - TRAUX DITCHES	3	5A 5A	3	_	$\overline{}$	+	5A 5A	_	+	_	 					
UPPER ILLINOIS UPPER ILLINOIS		71200010306 71200010306	INK0136_02 INK0136 T1001	FLAUGEL DITCH LAKE ARM	2	5A	3	-	- - - 	+++	5A 5A		+ + +		+ + + +					
UPPER ILLINOIS	MARSHALL CO	71200010307	INK0137_01	KINNEY DITCH	2	4A	3		 		4A		1 1 1		 					
UPPER ILLINOIS	MARSHALL CO	71200010307	INK0137_T1001	SECHRIST DITCH	2	4A	3				4A									
UPPER ILLINOIS	MARSHALL CO	71200010307	INK0138_01	UNSICKER-CRAIG DITCH		5A	3				5A		4C							
UPPER ILLINOIS	MARSHALL CO	71200010308	INK0138_T1001	WHISHLER DITCH	3	3	3	_			\rightarrow		+							
UPPER ILLINOIS UPPER ILLINOIS	MARSHALL CO MARSHALL CO	71200010308 71200010308	INK0138_T1002 INK0138_T1003	UNSICKER-CRAIG DITCH - UNNAMED TRIBUTARY BROCK DITCH	3 4C	3	3	-+		+++	++	+	4C	+		_				
UPPER ILLINOIS	MARSHALL CO	71200010308	INK0138_T1003	BORDER DITCH	4C		3	_		+ +	+		4C 4C	+		-				
UPPER ILLINOIS	MARSHALL CO	71200010308	INK0138_T1005	PORTER DITCH	4C		3						4C							
UPPER ILLINOIS		71200010309	INK0139_01	YELLOW RIVER	2	4A	3				4A									
UPPER ILLINOIS		71200010309	INK0139_02	YELLOW RIVER	2	4A	3			\perp	4A				+					
UPPER ILLINOIS		71200010309	INK0139_02A	BOWSER DITCH -UNNAMED TRIBUTARY	2	5A	3	_		+++	5A	_	+ + +	-	+ + + + +	_				
UPPER ILLINOIS UPPER ILLINOIS		71200010309 71200010309	INK0139_T1001 INK0139_T1002	KIMBLE DITCH SELLS DITCH	3	3 4A	3	\dashv	+++	+	4A	+	+ + +	+	+ + + +		+		+++	
UPPER ILLINOIS		71200010309	INK0139_T1002A	MARTIN DITCH - UNNAMED TRIBUTARY	3	3	3	\neg	 	++			 		 		+ +			
UPPER ILLINOIS		71200010309	INK0139_T1002B	MARTIN DITCH - UNNAMED TRIBUTARY	3		3													
UPPER ILLINOIS		71200010309	INK0139_T1002C	MARTIN DITCH - UNNAMED TRIBUTARY	_	3	•		\bot	+			1 1		+	\bot	\perp		-	
UPPER ILLINOIS	MARSHALL CO	71200010310	INK013A_01	YELLOW RIVER	2	5A 3	3	+	+++	+	5A	_		-	+		+ +			
UPPER ILLINOIS UPPER ILLINOIS	MARSHALL CO MARSHALL CO	71200010310 71200010310	INK013A_T1001 INK013A_T1002	YELLOW RIVER - UNNAMED TRIBUTARY ALDERFER DITCH	_		3	-	- - - 	+ +			+ + +	+	 	-				
UPPER ILLINOIS	MARSHALL CO	71200010310	INK013A_T1003	STONE DITCH	2		3		 				1 1 1		1 1 1 1					
UPPER ILLINOIS	MARSHALL CO	71200010310	INK013A_T1004	CREWS DITCH	2	3	3													
UPPER ILLINOIS	MARSHALL CO	71200010310	INK013A_T1004A	CREWS DITCH - UNNAMED TRIBUTARY	_	-	3		\perp						\bot					
UPPER ILLINOIS	MARSHALL CO	71200010311	INK013B_04	SELTENRIGHT DITCH	2	4A	3		+	+	4A 5A	-		-	+ + + +	_				
UPPER ILLINOIS UPPER ILLINOIS	MARSHALL CO MARSHALL CO	71200010311 71200010311	INK013B_T1004 INK013B_T1005	RIGHTLY DITCH YELLOW RIVER - UNNAMED TRIBUTARY	2	5A 5A	3	-	- - - 	+ +	5A 5A		+ + +	+	 	-				
UPPER ILLINOIS	WINTED CO	71200010312	INK013C_01	YELLOW RIVER	2		3		 		4A		1 1 1		1 1 1 1					
UPPER ILLINOIS		71200010312	INK013C_T1001	DANIELS DITCH	2	4A	3				4A									
UPPER ILLINOIS		71200010312	INK013C_T1002	YELLOW RIVER - UNNAMED TRIBUTARY	2	4A	3		\perp		4A				\bot					
UPPER ILLINOIS		71200010312	INK013C_T1003	SELTENRIGHT DITCH	2	4A 4A	3		+	+	4A 4A	-		-	+ + + +	_				
UPPER ILLINOIS UPPER ILLINOIS		71200010312 71200010312	INK013C_T1004 INK013C_T1005	GREER DITCH ZIMMER DITCH	2	4A 4A	3	-	- - - 	+ +	4A 4A		+ + +	+	 	-				
UPPER ILLINOIS	LA PORTE CO	71200010401	INK0141_01	KANKAKEE RIVER - UNNAMED TRIBUTARY	3	3	3						1 1 1		1 1 1					
UPPER ILLINOIS	LA PORTE CO	71200010401	INK0141_T1001	RIDGE RUN	3	3	3													
UPPER ILLINOIS	LA PORTE CO	71200010401	INK0141_T1001A	RIDGE RUN - UNNAMED TRIBUTARY	3		3		\perp						\bot					
UPPER ILLINOIS	LA PORTE CO	71200010401 71200010401	INK0141_T1002	KANKAKEE RIVER - UNNAMED TRIBUTARY BRECKENFIDGE DITCH - RIDGE RUN	3	3	3	-	+	+++			+ + +	-	+ + + +	_				
UPPER ILLINOIS UPPER ILLINOIS	LA PORTE CO	71200010401	INK0141_T1003 INK0142 01	KINGSBURY CREEK	4C	3 5A	3		- - - 	+++	5A		4C		+ + + +					
UPPER ILLINOIS	LA PORTE CO	71200010403	INK0143_01	TRAVIS DITCH	_	5A	-				5A		5A		1 1 1					
UPPER ILLINOIS	LA PORTE CO	71200010403	INK0143_01A	TRAVIS DITCH - UNNAMED TRIBUTARY	5A	5A	3				5A		5A							
UPPER ILLINOIS	LA PORTE CO	71200010403	_	STONE LAKE OUTLET - LILY LAKE INLET	_	3				\perp					+					
UPPER ILLINOIS UPPER ILLINOIS	LA PORTE CO LA PORTE CO	71200010403 71200010404	INK0143_01C INK0144 01	CRANE LAKE OUTLET - ARTIFICIAL PATH SALISBURY DITCH		3 5A	-	-	- - -	++	5A	+	+++	+	+ + + + +	-	++		- 	
UPPER ILLINOIS	LA PORTE CO	71200010404	INK0144_01 INK0144 T1001	RIDGEWAY ARM	_	5A		\dashv	- - -	+ +	5A 5A	+	+ + +	_	+ + + +	_	+ +			
UPPER ILLINOIS	LA PORTE CO	71200010405	INK0145_M1002	KANKAKEE RIVER	_	4A					4A									
UPPER ILLINOIS	LA PORTE CO	71200010405	INK0145_M1002A	KANKAKEE RIVER - UNNAMED TRIBUTARY	_	4A		\bot		$\perp \perp \uparrow$	4A									
UPPER ILLINOIS	LA PORTE CO	71200010405	INK0145_M1002B	KANKAKEE RIVER - UNNAMED TRIBUTARY	_	4A			+	+	4A		+		 		+	+		
UPPER ILLINOIS UPPER ILLINOIS	LA PORTE CO LA PORTE CO	71200010405 71200010405	INK0145_M1002C INK0145_T1001	KANKAKEE RIVER KANKAKEE RIVER - UNNAMED TRIBUTARY	_	4A 4A		\dashv	 	+	4A 4A	-	+ + +	+	+ + + +	-+	+ +	+	 	
UPPER ILLINOIS	LA PORTE CO	71200010405	INK0145_T1001	KANKAKEE RIVER- UNNAMED TRIBUTARY	_	4A		\dashv	- - -	+ +	4A 4A	+	+ + +	_	+ + + +	_	+ +			
UPPER ILLINOIS	LA PORTE CO	71200010405	_	KANKAKEE RIVER - UNNAMED TRIBUTARY	_	4A					4A	丄								
UPPER ILLINOIS	LA PORTE CO	71200010405	INK0145_T1003	KANKAKEE RIVER- UNNAMED TRIBUTARY		4A		\Box			4A									
UPPER ILLINOIS	LA PORTE CO	71200010405	INK0145_T1003A	KANKAKEE RIVER - UNNAMED TRIBUTARY	_	4A		_	+	+	4A 4A	_	+	+	+	-+	+			
UPPER ILLINOIS UPPER ILLINOIS	LA PORTE CO LA PORTE CO	71200010405 71200010405	INK0145_T1004 INK0145_T1004A	KANKAKEE RIVER- UNNAMED TRIBUTARY KANKAKEE RIVER - UNNAMED TRIBUTARY	_	4A 4A		\dashv	 	++	4A 4A	_	+ + +	_	+ + + +	+	+ +		 	
UPPER ILLINOIS	LA PORTE CO	71200010405	INK0145_T1004A	JENSEN DITCHE	_	4A		-+	 	++	4A 4A	_	+ + +		+ + + +	- -	+ + -	+	- 	
UPPER ILLINOIS	LA PORTE CO	71200010405	INK0145_T1006	KYLE DITCH	3						4A	丄								
UPPER ILLINOIS	LA PORTE CO	71200010405	INK0145_T1007	KANKAKEE RIVER -UNNAMED TRIBUTARY	3						4A									
UPPER ILLINOIS	LA PORTE CO	71200010405	INK0145_T1008	KANKAKEE RIVER - UNNAMED TRIBUTARY	_	4A		-+	+++	+	4A	_	+	_	+		+	+	-+++	
UPPER ILLINOIS UPPER ILLINOIS	LA PORTE CO LA PORTE CO	71200010405 71200010405	INK0145_T1009 INK0145_T1010	LONG DITCH KANKAKEE RIVER - UNNAMED TRIBUTARY	_	4A 4A		-+	- - - 	+	4A 4A	-	+ + +	-	+ + + +	-+	++-	+	- 	
UPPER ILLINOIS	LA PORTE CO	71200010405		KANKAKEE RIVER - UNNAMED TRIBUTARY	_	4A 4A		\dashv	+++	+	4A 4A	-	+ + +	+	+ + + +		++-			
UPPER ILLINOIS	LA PORTE CO	71200010406	INK0146_01	MILL CREEK	_	3									<u> </u>					
UPPER ILLINOIS	LA PORTE CO	71200010406	INK0146_T1001	MILL CREEK - UNNAMED TRIBUTARY	2	3	3													

UPPER ILLINOIS	The control of the co
UPPER ILLINOIS	
UPPER ILLINOIS	
UPPER ILLINOIS	
UPPER ILLINOIS 71200010407 INK0147_01 MILL CREEK 3 2 3	
UPPER ILLINOIS 7120010407 INK0147_02 KANKAKEE RIVER - UNNAMED TRIBUTARY 2 2 3 3	
UPPER ILLINOIS 71200010407 INK0147_T1002 MILL CREEK - UNNAMED TRIBUTARY 2 5A 3 3 0 5A 0 5A UPPER ILLINOIS 71200010407 INK0147_T1002A MILL CREEK - UNNAMED TRIBUTARY 3 3 3 3 3 0 0	
UPPER ILLINOIS 71200010407 INK0147_T1002A MILL CREEK - UNNAMED TRIBUTARY 3 4	
UPPER ILLINOIS 7120010407 INK0147_T1003 HICKLESON DITCH 3 2 3 2 3 0 <th< td=""><td></td></th<>	
UPPER ILLINOIS LA PORTE CO 71200010408 INK0148_M1003 KANKAKEE RIVER 2 4A 2 4A 4A 5A UPPER ILLINOIS LA PORTE CO 71200010408 INK0148_M1003B KANKAKEE RIVER- UNNAMED TRIBUTARY 3 5A 3 5A	
UPPER ILLINOIS LA PORTE CO 71200010408 INK0148_M1003C KANKAKEE RIVER- UNNAMED TRIBUTARY 3 5A 3 5A 3 UPPER ILLINOIS LA PORTE CO 71200010408 INK0148_T1001 KANKAKEE RIVER- UNNAMED TRIBUTARY 3 5A 3 5A 3	
UPPER ILLINOIS LA PORTE CO 71200010408 INK0148_T1001 KANKAKEE RIVER- UNNAMED TRIBUTARY 3 5A 3 5A 3	
UPPER ILLINOIS	
UPPER ILLINOIS LA PORTE CO 71200010408 INK0148_T1003 KANKAKEE RIVER- UNNAMED TRIBUTARY 3 5A 3 5A 3	
UPPER ILLINOIS LA PORTE CO 71200010408 INK0148_T1004 KANKAKEE RIVER- UNNAMED TRIBUTARY 3 5A 3 5A 5A 5A UPPER ILLINOIS LA PORTE CO 71200010408 INK0148 T1005 KANKAKEE RIVER- UNNAMED TRIBUTARY 3 5A 3 5A	
UPPER ILLINOIS LA PORTE CO 71200010408 INK0148_T1005 KANKAKEE RIVER- UNNAMED TRIBUTARY 3 5A 3 3 5A 3 5A 5A 3 UPPER ILLINOIS LA PORTE CO 71200010408 INK0148_T1006 KANKAKEE RIVER- UNNAMED TRIBUTARY 3 5A 3 5	
UPPER ILLINOIS MARSHALL CO 71200010501 INK0151_01 WOLF CREEK	
UPPER ILLINOIS MARSHALL CO 71200010501 INK0151_01A WOLF CREEK - UNNAMED TRIBUTARY 3 4A 3 4A 4A	
UPPER ILLINOIS MARSHALL CO 71200010501 INK0151_T1001 WOLF CREEK - UNNAMED TRIBUTARY 2 4A 3 4A 4A UPPER ILLINOIS MARSHALL CO 71200010501 INK0151 T1002 MYERS DITCH 2 4A 3 4A	
OFFER ILLINOIS IMAKSTALL CO /1200010501 INK0151_11002 INTERS DITCH 2 4A 3 4A 4A 4A UPPER ILLINOIS MARSHALL CO 71200010501 INK0151 T1003 LEFERT DITCH 2 4A 3 4A 4A 1	
UPPER ILLINOIS MARSHALL CO 71200010501 INK0151_T1004 WOLF CREEK - UNNAMED TRIBUTARY 2 4A 3 4A	
UPPER ILLINOIS MARSHALL CO 71200010501 INK0151_T1005 HARTMAN DITCH 2 4A 3 4A 4A	
UPPER ILLINOIS MARSHALL CO 71200010311 INK0152_01 YELLOW RIVER 2 5A 3 3 3 3 3 5A 5A UPPER ILLINOIS MARSHALL CO 7120001060010 INK0152_01A YELLOW RIVER - UNNAMED TRIBUTARY 3 3 3 3 3 3 3 3 3 3 3 3 3 3 3 3 3 3 3 3 3 3 3 3	
UPPER ILLINOIS MARSHALL CO 712000100010 INK0152_012 YELLOW RIVER ON MARSHALL CO 712000100010 SA	
UPPER ILLINOIS MARSHALL CO 7120001060010 INK0152_T1001 YELLOW RIVER - UNNAMED TRIBUTARY 3 3 3 3	
UPPER ILLINOIS MARSHALL CO 71200010503 INK0153_01 YELLOW RIVER 2 4A 5B 4A 4A 4A UPPER ILLINOIS MARSHALL CO 71200010503 INK0153_T1001 CLIFTON BRANCH 2 4A 5B 4A 4A <td> 5B</td>	5B
UPPER ILLINOIS MARSHALL CO 71200010503 INK0153_T1001 CLIFTON BRANCH 2 4A 5B 4A 4A 4A UPPER ILLINOIS MARSHALL CO 71200010503 INK0153_T1002 LOWRY DITCH 2 4A 5B 4A 4A<	58 58
UPPER ILLINOIS ST JOSEPH CO 7120001050030 INK0153_T1016 UNNAMED DITCH	
UPPER ILLINOIS STARKE CO 71200010504 INK0154_01 EAGLE CREEK 2 4A 2 4A 4A 4A	
UPPER ILLINOIS STARKE CO 71200010504 INK0154_02 EAGLE CREEK (DOWNSTREAM OF CRABB DITCH) 3 4A 2 4A 4A 4A UPPER ILLINOIS STARKE CO 71200010504 INK0154_T1001 COOL CREEK - UNNAMED DITCH 2 4A 3 4A 4A 4A	
OFFER ILLINOIS STARKE CO /1200010504 INK0154 T1001 COOL CREEK - ONNAMINED DITCH UPPER ILLINOIS STARKE CO 71200010504 INK0154 T1001A COOL DITCH - UNNAMED TRIBUTARY 3 5A 3 5A 5A	
UPPER ILLINOIS STARKE CO 71200010504 INK0154_T1002 EAGLE CREEK - UNNAMED TRIBUTARY 3 4A 3 4A 3	
UPPER ILLINOIS STARKE CO 71200010504 INK0154_T1003 ANDERSON DITCH 3 4A 3	
UPPER ILLINOIS STARKE CO 71200010504 INK0154_T1004 CRABB DITCH 3 4A 3 4A 3 4A 4 4A 4 4A 4 UPPER ILLINOIS STARKE CO 71200010504 INK0154_T1005 EAGLE CREEK - UNNAMED TRIBUTARY 3 4A 3 4A 3 4A 4	
UPPER ILLINOIS STARKE CO 71200010504 INK0154_T1006 HOWARD DITCH 3 4A 3 4A 3	
UPPER ILLINOIS 71200010505 INK0155_03 YELLOW RIVER 2 4A 5B 4A 4A	5B
UPPER ILLINOIS 71200010505 INK0155_03A YELLOW RIVER - UNNAMED DITCH (OAK GROVE, IN) 2 4A 5B 4A 4A 4A UPPER ILLINOIS 71200010505 INK0155_T1004 YELLOW RIVER - UNNAMED TRIBUTARY DITCH 2 4A 5B 4A 4A 4A	5B
OFFER ILLINOIS 71200010505 INK0135_11004 FELLOW RIVER - ONINAIMED TRIBUTARY DITCH 2 4A 5B 4A 4A UPPER ILLINOIS 71200010505 INK0155_T1005 BOLEN DITCH 2 4A 5B 4A 4A	58
UPPER ILLINOIS 71200010505 INK0155_T1006 YELLOW RIVER - UNNAMED TRIBUTARY 2 4A 5B 4A	5B
UPPER ILLINOIS 71200010506 INK0156_01 YELLOW RIVER 2 4A 5B 4A	5B
UPPER ILLINOIS STARKE CO 71200010506 INK0156_01A YELLOW RIVER - UNNAMED TRIBUTARY 2 5A 3 3 5A 5A UPPER ILLINOIS 71200010506 INK0156 T1001 YELLOW RIVER - UNNAMED TRIBUTARY 2 4A 5B 4A 4A	5B
UPPER ILLINOIS 71200010506 INK0156_T1002 CANNON DITCH 2 4A 5B 4A 4A	5B 5B
UPPER ILLINOIS 71200010506 INK0156_T1003 CAVANAUGH DITCH 2 4A 5B 4A 4A	5B
UPPER ILLINOIS STARKE CO 71200010601 INK0161_01 BOGUS RUN 2 4A 3 4A 4A UPPER ILLINOIS STARKE CO 71200010601 INK0161_T1001 IOUGIS DITCH 2 4A 3 4A 3	
UPPER ILLINOIS STARKE CO 71200010601 INK0161_T1001 LOUGIS DITCH 3 4A 3 4A 3 4A <	
UPPER ILLINOIS STARKE CO 7120001601 INK0161_T1002A BOGUS RUN - UNNAMED TRIBUTARY 3 4A 3 4A 4A	
UPPER ILLINOIS STARKE CO 71200010601 INK0161_T1003 BEEBE DITCH 3 4A 3 4A 4A	
UPPER ILLINOIS STARKE CO 71200010601 INK0161_T1004 BOGUS RUN - UNNAMED TRIBUTARY 3 4A 3 4B 3 4B 3 4B 4B 3 4B 4B 3 4B 4B 3 4B 4B 3 4B 4B 3 4B 4B 3 4B 4B 3 4B 4B 3 4B 4B 3 4B 4B 3 4B 4B 3 4B 3B	
OPPER ILLINOIS STARKE CO /1200010602 INK0162_01 CEDAR LAKE DITCH 3 3 3 3 3 5 3 3 3 5 4 3 3 5 4 3 5 5 4 5	
UPPER ILLINOIS STARKE CO 71200010602 INK0162_01B CEDAR LAKE DITCH-UNNAMED TRIBUTARY 3 5A 3 5A 3	
UPPER ILLINOIS STARKE CO 71200010602 INK0162_01C CEDAR LAKE DITCH-UNNAMED TRIBUTARY 3 5A 3 5A	
UPPER ILLINOIS STARKE CO 71200010602 INK0162_01D CEDAR LAKE DITCH-UNNAMED TRIBUTARY 3 5A 3 5A 5A 5A UPPER ILLINOIS STARKE CO 71200010602 INK0162_01E CEDAR LAKE DITCH-UNNAMED TRIBUTARY 3 5A 3 5A 3	
OPPER ILLINOIS STARKE CO /1200010602 INK0162_01E CEDAR DAKE DITCH-ONNAMED TRIBUTARY 3 3 3 3 3 3 3 3 UPPER ILLINOIS STARKE CO 71200010602 INK0162_02 BOGUS RUN - UNNAMED TRIBUTARY 3 3 3 3 3 3 3 3 1 1 1 1 1 1 1 1 1 1 1 1 1 1 1 1 1 1 1	
UPPER ILLINOIS STARKE CO 71200010602 INK0162_02A CEDAR LAKE DITCH 3 3 3 3	

BASIN	COUNTY	HYDROLOGIC UNIT CODE	ASSESSMENT UNIT ID	ASSESSMENT UNIT NAME		, gr	\$\\\\\\\\\\\\\\\\\\\\\\\\\\\\\\\\\\\\\	geil	188		Jule	\$ \ \ \ \ \ \ \ \ \ \ \ \ \ \ \ \ \ \ \	Julie /	girl ss	AND THE SECOND S	LEGICAL COLORS	urier St. 189	JE JULIE	Scille of the S	andristo sit		te light spirit
						SPILL SE	STORY STINGS	andul Shi	JAN ORIG	864 M	SOUTH	8) 8) E)		AND TOP	ME REENT	THE SE		7/	/ / 1	<i>"//</i>	"//	\\\\\\\\\\\\\\\\\\\\\\\\\\\\\\\\\\\\\\
UPPER ILLINOIS	STARKE CO	71200010602	INK0162 02B	BOGUS RUN - UNNAMED TRIBUTARY	3	2	28/ 28/ 48/	<u> </u>	CKI,	3/ 30/	42/ 6	% <u> </u>	HAL WA	/ KIC/ 40/	40/ 40	/ %/ <	<u> </u>	//		//	_/_	
UPPER ILLINOIS	STARKE CO	71200010602	INK0162_02B	BOGUS RUN - UNNAMED TRIBUTARY	3	3	3		+	+ +			+ +	++				++		+ +		
UPPER ILLINOIS	STARKE CO	71200010602	INK0162_T1001	BOGUS RUN - UNNAMED TRIBUTARY	3	3	3															
UPPER ILLINOIS	STARKE CO	71200010602	INK0162_T1002	BOGUS RUN - UNNAMED TRIBUTARY	3		3															
UPPER ILLINOIS	STARKE CO STARKE CO	71200010602	INK0162_T1003	BOGUS RUN - UNNAMED TRIBUTARY	3	3 4A	3	+ +	-	+	4A		+++	++	+++		+++	++		+ +		
UPPER ILLINOIS UPPER ILLINOIS	STARKE CO STARKE CO	71200010603 71200010603	INK0163_01 INK0163_02	KANKAKEE RIVER - UNNAMED TRIBUTARY KANKAKEE RIVER - UNNAMED DITCH	_	4A 4A	3	+ +	-	+ +	4A 4A		+ +	++			+ +			+ +		1
UPPER ILLINOIS	STARKE CO	71200010603	INK0163_T1001	KANKAKEE RIVER - UNNAMED TRIBUTARY	_	4A	3	1 1			4A									1		
UPPER ILLINOIS	STARKE CO	71200010603	INK0163_T1002	COTTONWOOD DITCH	2	4A	3				4A											
UPPER ILLINOIS	STARKE CO	71200010603	INK0163_T1003	KANKAKEE RIVER - UNNAMED TRIBUTARY		4A	3		_		4A				\rightarrow							
UPPER ILLINOIS UPPER ILLINOIS	STARKE CO STARKE CO	71200010603 71200010603	INK0163_T1004 INK0163_T1005	PRETTYMAN DITCH KANKAKEE RIVER - UNNAMED DITCH	2	4A 4A	3	+ +	+	+	4A 4A		+ +	+				+++		+ +		
UPPER ILLINOIS	STARRE CO	71200010603	INK0164 01	BOGUS RUN	2	_	3	+ +	+	+ +	4A		1 1	++								
UPPER ILLINOIS		71200010604	INK0164_T1001	PINE CREEK	3	_	3				4A											
UPPER ILLINOIS		71200010604	INK0164_T1001A	PINE CREEK - UNNAMED TRIBUTARY	3		3			\bot \top	4A	$\Box \Box$	\bot				$\perp \perp \Gamma$	\bot \top		$\perp T$		
UPPER ILLINOIS	CTARVE CO	71200010604	INK0164_T1002	PINE CREEK - UNNAMED TRIBUTARY	_		3	+		++	4A	\vdash	+	++	+		+	++	+	+		
UPPER ILLINOIS UPPER ILLINOIS	STARKE CO STARKE CO	71200010701 71200010701	INK0171_01 INK0171_T1001	MORSE DITCH BOOTS DITCH	3		3	+ +	+	+ +	4A 4A	 	+ +	++	+ +	-	+ +	+	++-	+ +		1
UPPER ILLINOIS	STARKE CO	71200010701	INK0171_T1001	ROBBINS DITCH - UNNAMED TRIBUTARY		4A		+ +		+ +	4A	 	+ +	++	+ +	- 	+ +	+	++	+ +		1
UPPER ILLINOIS	STARKE CO	71200010702	INK0172_01	ROBBINS DITCH - UNNAMED TRIBUTARY	2	4A	3				4A											
UPPER ILLINOIS	STARKE CO	71200010702	INK0172_T1001	CARLSON DITCH	_		3				4A											
UPPER ILLINOIS	STARKE CO STARKE CO	71200010702	INK0172_T1002	KOONTZ LAKE INLET ROBBINS BRANCH - UNNAMED TRIBUTARY		5A 4A	3	+ +	-	+ +	5A 4A		+++	++			+ +			+ +		
UPPER ILLINOIS UPPER ILLINOIS	STARKE CO	71200010702 71200010702	INK0172_T1003 INK0172_T1004	ROBBINS BRANCH - UNNAMED TRIBUTARY	3	4A	3	+ +	+	+ +	4A 4A		+	++				+++		+ +		
UPPER ILLINOIS	STARKE CO	71200010702	INK0172_T1005	AMY KELLY DITCH	3		3				4A									1 1		
UPPER ILLINOIS	STARKE CO	71200010703	INK0173_01	ROBBINS DITCH	2	4A	3				4A											
UPPER ILLINOIS	STARKE CO	71200010703	INK0173_T1001	BENNINGHOFF DITCH	_		3	\perp		\perp	4A		\perp	\perp			\perp			1		
UPPER ILLINOIS UPPER ILLINOIS	STARKE CO STARKE CO	71200010703 71200010703	INK0173_T1002 INK0173_T1003	GROSHANS DITCH ROBBINS DITCH - UNNAMED TRIBUTARY	_		3	+ +	+	+	4A 4A		+					++		+		
UPPER ILLINOIS	STARKE CO	71200010703	_	DANIELSON DITCH	3	4A	3			+ +	4A											
UPPER ILLINOIS	STARKE CO	71200010703	INK0173_T1005	KANKAKEE RIVER - UNNAMED TRIBUTARY	3	4A	3				4A											
UPPER ILLINOIS	STARKE CO	71200010703	_	SHEARIN DITCH	3	4A	3	\perp		\perp	4A		\perp	\perp			\perp	\perp				
UPPER ILLINOIS	STARKE CO STARKE CO	71200010704 71200010704	INK0174_01 INK0174 M1004	NEWSTON DITCH KANKAKEE RIVER	3	4A 4A	2	+ +	-	+ +	4A 4A		+++	++			+ +			+ +		
UPPER ILLINOIS UPPER ILLINOIS	STARKE CO	71200010704	INK0174_N1004	COX DITCH	3	4A	3	+ +	+	+ +	4A		+	++			+ +			+ +		
UPPER ILLINOIS	STARKE CO	71200010704	_	BAILEY DITCH	3		3				4A											
UPPER ILLINOIS	STARKE CO	71200010704	INK0174_T1003	KANKAKEE RIVER - UNNAMED TRIBUTARY	3		3				4A											
UPPER ILLINOIS	STARKE CO	71200010705	INK0175_M1005	KANKAKEE RIVER - UNNAMED TRIBUTARY	_		2		_	+	4A		5A				++					
UPPER ILLINOIS UPPER ILLINOIS	STARKE CO STARKE CO	71200010705 71200010705	INK0175_M1005A INK0175_T1001	KANKAKEE RIVER - UNNAMED TRIBUTARY KANKAKEE RIVER - UNNAMED TRIBUTARY	3		3	+ +	+	+	4A 4A		+ +	+				+++		+ +		
UPPER ILLINOIS	LA PORTE CO	71200010703	INK0181_01	SHELDON ARM		5A					5A		1 1									1
UPPER ILLINOIS	LA PORTE CO	71200010801	INK0181_01A	SHELDON ARM - UNNAMED TRIBUTARY		5A					5A											
UPPER ILLINOIS	LA PORTE CO	71200010801	INK0181_01B	SHELDON ARM - UNNAMED TRIBUTARY		5A		\perp		\perp	5A		\perp	\perp			\perp			1		
UPPER ILLINOIS UPPER ILLINOIS	LA PORTE CO LA PORTE CO	71200010801 71200010802	INK0181_T1001 INK0182 01	RICE DITCH HANNA ARM OF TUESBURG DITCH		5A 4A		++	+	++	5A 4A	\vdash	+	+	+		+	++	++	++		
UPPER ILLINOIS	LA PORTE CO	71200010802	INK0182_01	KANKAKEE RIVER - UNNAMED TRIBUTARY	_	4A		+ +	\dashv	+ +	4A	 	+	++	+ +	-	+ +	+	++-	+ +		
UPPER ILLINOIS	LA PORTE CO	71200010802	INK0182_T1001	DAVIDSON DRAIN	3	4A	3				4A											
UPPER ILLINOIS	LA PORTE CO	71200010802	INK0182_T1001A	DAVIDSON DRAIN - UNNAMED TRIBUTARY	_	5A		$+$ \top		$+ \top$	5A	\Box	$+ \mathbb{I}$	$+$ \top	\bot \Box		$+ \Gamma$	$+ \top$	\perp	$+ \top$		
UPPER ILLINOIS UPPER ILLINOIS	LA PORTE CO LA PORTE CO	71200010802 71200010802	INK0182_T1002 INK0182_T1003	HANNA ARM OF TUESBURG DITCH WILLIAM ARM OF TUESBURG DITCH		4A 4A		+	+	+ +	4A 4A	 	+	+			+ +	+	+	+		
UPPER ILLINOIS	LA PORTE CO	71200010802	INK0182_11003	WILLIAM ARM OF TUESBURG DITCH KUEHN DITCH		3 AA		++	+	++	4A		+	+	+	_	++	++	++	++	+	1
UPPER ILLINOIS	LA PORTE CO	71200010803	INK0183_T1001	KUEHN DITCH		3				<u> </u>										<u> </u>		
UPPER ILLINOIS	LA PORTE CO	71200010804	INK0184_01	PITNER DITCH		5A	_				5A											
UPPER ILLINOIS	LA PORTE CO	71200010804	INK0184_01A	STOLTZ ARM - UNNAMED TRIBUTARY		3		++		++	_	\vdash	+	+	+		++	++	+	++		
UPPER ILLINOIS UPPER ILLINOIS	LA PORTE CO LA PORTE CO	71200010804 71200010804	INK0184_01B INK0184_T1001	GUSE ARM - UNNAMED DITCH PITNER DITCH-UNNAMED TRIBUTARY		3		+	+	++	-	\vdash	++	+	+		+	++	+	++		
UPPER ILLINOIS	STARKE CO	71200010804	INK0184_11001	KANKAKEE RIVER - UNNAMED TRIBUTARY		2		+ +	+	+ +		 	+ +	++	+ +	-	 	+	++-	+ +		
UPPER ILLINOIS	STARKE CO	71200010805	_	MARSH DITCH	_	2																
UPPER ILLINOIS	STARKE CO	71200010805	INK0185_T1002	KANKAKEE RIVER - UNNAMED DITCH		2				$\perp \top$			\bot				$\perp \perp \Gamma$	\bot		\bot \top		
UPPER ILLINOIS	LA PORTE CO	71200010806	INK0186_M1006	KANKAKEE RIVER	_	4A :		++		++	4A	\vdash	5A	+	+	5B	+	++	+	+		
UPPER ILLINOIS UPPER ILLINOIS	LA PORTE CO LA PORTE CO	71200010806 71200010806	INK0186_T1001 INK0186_T1002	GREEN DITCH ORIGER DITCH		4A 4A		+ +	+	+ +	4A 4A	+ +	+	++	+ +	-	+ +	+	++	+ +		
UPPER ILLINOIS	LA PORTE CO	71200010806	INK0186_T1003	KANKAKEE RIVER - UNNAMED TRIBUTARY	_	4A		+ +	\dashv	+	4A		+ +	++				+		+		1
UPPER ILLINOIS	LA PORTE CO	71200010806	INK0186_T1004	KANKAKEE RIVER - UNNAMED TRIBUTARY	3	4A	3				4A											
UPPER ILLINOIS	LA PORTE CO	71200010806	INK0186_T1005	KANKAKEE RIVER - UNNAMED TRIBUTARY		4A		\perp	\perp	\perp	4A		\bot		\perp		\perp		\perp	+		
UPPER ILLINOIS	LA PORTE CO	71200010806	INK0186_T1006	KANKAKEE RIVER - UNNAMED TRIBUTARY	3	4A	5				4A											

BASIN	COUNTY	HYDROLOGIC UNIT CODE	ASSESSMENT UNIT ID		/	Sour Sec	St of St of	S. June Toda	de de la la la la la la la la la la la la la	South Child	Serie of		EL CO	gidi gigai	ate of	Solved Will	Z / JEST STATE OF THE STATE OF	Control of Septiments	a strissie	**************************************	OES PARS	A SE SE SE SE SE SE SE SE SE SE SE SE SE	or the state of th	şşquudi
UPPER ILLINOIS	LA PORTE CO	71200010806	INK0186_T1007	KANKAKEE RIVER - UNNAMED TRIBUTARY	3	4A	3	\vdash			+	4A		+										
UPPER ILLINOIS UPPER ILLINOIS	LA PORTE CO LA PORTE CO	71200010806 71200010806	INK0186_T1008 INK0186_T1009	KANKAKEE RIVER - UNNAMED TRIBUTARY KANKAKEE RIVER - UNNAMED TRIBUTARY	3		3				+	4A 4A	+	+ +				-			+ -			_
UPPER ILLINOIS	JASPER CO	71200010800	INK0180_11003	KANKAKEE RIVER	2		2				+ +	4A												
UPPER ILLINOIS	JASPER CO	71200010807	INK0187_M1007A	KANKAKEE RIVER -UNNAMED DITCH	3		3					4A												
UPPER ILLINOIS	JASPER CO	71200010807	INK0187_M1007B	KANKAKEE RIVER - UNNAMED DITCH	3		3					4A												
UPPER ILLINOIS	JASPER CO	71200010807	INK0187_M1007C	KANKAKEE RIVER - UNNAMED DITCH	3		3		_		+	4A	_	\perp										
UPPER ILLINOIS UPPER ILLINOIS	JASPER CO JASPER CO	71200010807 71200010807	INK0187_M1007D INK0187_T1001	KANKAKEE RIVER - UNNAMED DITCH PAYNE DITCH	3		3		-		+ +	4A 4A	+	+ +				-	-					_
UPPER ILLINOIS	JASPER CO	71200010807	INK0187_T1001A	PAYNE DITCH, WEST ARM - UNNAMED DITCH	3	4A	3				1 1	4A	+	1 1										1
UPPER ILLINOIS	JASPER CO	71200010807	INK0187_T1002	ELKHEIM DITCH	2	4A	3					4A												
UPPER ILLINOIS	JASPER CO	71200010807	INK0187_T1003	KANKAKEE RIVER - UNNAMED DITCH	3		3					4A												
UPPER ILLINOIS	JASPER CO	71200010807	INK0187_T1004	KANKAKEE RIVER - UNNAMED DITCH	3		3		_		+	4A	_	\perp										
UPPER ILLINOIS UPPER ILLINOIS	JASPER CO JASPER CO	71200010807 71200010807	INK0187_T1005 INK0187_T1006	RASSMUSSEN DITCH KANKAKEE RIVER - UNNAMED DITCH	3		3				+	4A 4A	+-	+				_	-	-	+			
UPPER ILLINOIS	PORTER CO	71200010807	INK0187_11000	KANKAKEE RIVER - UNNAMED DITCH	3		3				+ +	4A	+	+ +										
UPPER ILLINOIS	PORTER CO	71200010808	INK0188_01A	KANKAKEE RIVER - UNNAMED DITCH	3						1 +			 										
UPPER ILLINOIS	PORTER CO	71200010808	INK0188_T1001	LEE DITCH	3																			
UPPER ILLINOIS	PORTER CO	71200010808	INK0188_T1002	KANKAKEE RIVER - UNNAMED DITCH	3						\perp	<u> </u>	\perp	+										\perp
UPPER ILLINOIS	PORTER CO	71200010809	INK0189_M1008 INK0189_M1008A	KANKAKEE RIVER	_	5A 5A			-		+	5A 5A	_	+				5B 5B	-					
UPPER ILLINOIS UPPER ILLINOIS	PORTER CO PORTER CO	71200010809 71200010809	INK0189_M1008A	KANKAKEE RIVER - UNNAMED TRIBUTARY KANKAKEE RIVER - UNNAMED TRIBUTARY	2		5B		-		+ +	5A	+	+				5B						+
UPPER ILLINOIS	PORTER CO	71200010809	INK0189_M1008C	KANKAKEE RIVER - UNNAMED TRIBUTARY	2							5A						5B						
UPPER ILLINOIS	JASPER CO	71200010809	INK0189_M1008D	KANKAKEE RIVER - UNNAMED TRIBUTARY	3	3	3																	
UPPER ILLINOIS	JASPER CO	71200010809	INK0189_T1001	KANKAKEE RIVER - UNNAMED TRIBUTARY	_		3																	
UPPER ILLINOIS	JASPER CO	71200010809	INK0189_T1002	SANDS DITCH	3		3		_		+		_	+				_	-					
UPPER ILLINOIS UPPER ILLINOIS	JASPER CO JASPER CO	71200010809 71200010809	INK0189_T1003 INK0189_T1004	KANKAKEE RIVER - UNNAMED TRIBUTARY KANKAKEE RIVER - UNNAMED TRIBUTARY	3		3		_		+		-	+				-						_
UPPER ILLINOIS	JASPER CO	71200010809	INK0189_T1005	FISHER DITCH	3		3				1 1		+	1 1										
UPPER ILLINOIS	JASPER CO	71200010809	INK0189_T1006	KANKAKEE RIVER - UNNAMED TRIBUTARY	3	3	3																	
UPPER ILLINOIS		71200010901	INK0191_01	WOLF CREEK	_	3	3																	
UPPER ILLINOIS		71200010901	INK0191_T1001	LATERAL NO. 77	3		3		_		+		_	\perp										
UPPER ILLINOIS UPPER ILLINOIS		71200010901 71200010901	INK0191_T1002 INK0191_T1003	SCHRADER DITCH WOLF CREEK - UNNAMED TRIBUTARY (WHEATFIELD, IN)	3		3				+		+-	+				_	-		+			
UPPER ILLINOIS	PORTER CO	71200010901	INK0191_11003	SLOCUM DITCH	2		3				+ +													
UPPER ILLINOIS	JASPER CO	71200010902	INK0192_01	WOLF CREEK	54		5B					5A 4A						5B						
UPPER ILLINOIS	JASPER CO	71200010902	INK0192_T1001	WOLF CREEK	2	4A	5B					4A						5B						
UPPER ILLINOIS	JASPER CO	71200010902	INK0192_T1002	WOLF CREEK	2		5B				1	4A						5B	_					
UPPER ILLINOIS UPPER ILLINOIS		71200010903 71200010903	INK0193_01 INK0193_02	HODGE DITCH HODGE DITCH	5A		3		-			5A 5A	_	+					-					_
UPPER ILLINOIS		71200010903	INK0193_02 INK0193 T1001	JAMES DITCH	_	1 5A	-					5A 5A	+	+ +										+
UPPER ILLINOIS		71200010903	INK0193_T1002	DELEHANTY DITCH		5A						5A 5A												
UPPER ILLINOIS		71200010903	INK0193_T1003	JAMES DITCH		5A						5A 5A												
UPPER ILLINOIS	JASPER CO	71200010904	INK0194_01	HODGE DITCH	_	4A			_		\perp	4A		\perp										
UPPER ILLINOIS	JASPER CO JASPER CO	71200010904 71200010904	INK0194_T1001	COOK DITCH	_	3		\vdash	-	\vdash	+	+	_	+		\vdash					+			+
UPPER ILLINOIS UPPER ILLINOIS	JASPER CO JASPER CO	71200010904	INK0194_T1002 INK0194_T1003	HODGE DITCH - UNNAMED TRIBUTARY HOBBS DITCH	_	3			-		+	++	_	+ +								- -		+
UPPER ILLINOIS	JASPER CO	71200010904	INK0194_T1004	SARGENT DITCH		3					1 +			 										
UPPER ILLINOIS	JASPER CO	71200010904	INK0194_T1005	WESNER DITCH	_	3																		
UPPER ILLINOIS			INK019F_02			3		\Box			$+$ \top	\perp	\perp	 	\perp		\bot					\bot		$\perp \perp \perp$
UPPER ILLINOIS UPPER ILLINOIS	LA PORTE CO	71200011001	INK01A1_03	SLOCUM DITCH		4A 4A		+	-	 	+	4A 4A	+	5A		\vdash		-	+	 				+
UPPER ILLINOIS UPPER ILLINOIS	LA PORTE CO	71200011001	INK01A1_T1001 INK01A1 T1009	SLOCUM DITCH - UNNAMED DITCH	_	5A		+-+	+	 	+ +	5A	+	+ +	_	\vdash	-	-+	+	 		 		+
UPPER ILLINOIS	2 02.00	71200011001	INK01A1_11009	CROOKED CREEK, WEST BRANCH		3			+	 	+ +	3/1	\top	5A	+			_		 		 		+
UPPER ILLINOIS		71200011002	INK01A2_T1001	CROOKED CREEK, WEST BRANCH - UNNAMED TRIBUTARY		3								5A										
UPPER ILLINOIS	PORTER CO	71200011003	INK01A3_03	CROOKED CREEK - UNNAMED TRIBUTARY		5A		\Box			$+$ \top	5A	\perp	5A	\perp		\bot	5B				\bot		$\perp \perp \perp$
UPPER ILLINOIS	PORTER CO	71200011003	INK01A3_T1005	FORBES DITCH		3		\vdash	-	\vdash	++	+	+	5A			-			\vdash	1			+
UPPER ILLINOIS UPPER ILLINOIS	PORTER CO PORTER CO	71200011003 71200011004	INK01A3_T1006 INK01A4 01	CROOKED CREEK CROOKED CREEK		3 A 5A		++	+	+	++	5A	+	5A 5A	_	\vdash	-	5B	-	+	+	- -		
UPPER ILLINOIS	PORTER CO	71200011004	INK01A4_01 INK01A4 T1001	CROOKED CREEK		1 5A				 	+ +	5A	+	5A				33	+		+	- -		+
UPPER ILLINOIS	PORTER CO	71200011004	INK01A4_T1002	KOSELKE DITCH - UNNAMED TRIBUTARY		5A						5A		5A					1					
UPPER ILLINOIS	PORTER CO	71200011004	INK01A4_T1003	KOSELKE DITCH	_	5A						5A		5A										
UPPER ILLINOIS	PORTER CO	71200011004	INK01A4_T1003A	KOSELKE DITCH - UNNAMED TRIBUTARY	_	5A		\vdash		\vdash	+	5A	\bot	5A		$\perp \perp$		\perp	4		\perp			
UPPER ILLINOIS UPPER ILLINOIS	PORTER CO PORTER CO	71200011005 71200011005	INK01A5_01 INK01A5 T1001	GREIGER DTICH GREIGER DTICH	_	4A 4A		+	-	\vdash	++	4A 4A	_	+					+		+	- - 		
UPPER ILLINOIS	PORTER CO	71200011005	INK01A5_11001 INK01A6 01	HEINOLD DITCH - UNNAMED TRIBUTARY		4A 4A		+	+	+ +	+	4A 4A	+	+ +		\vdash		5B	+	+ + -	+	- - 		+

BASIN	COUNTY	HYDROLOGIC UNIT CODE	ASSESSMENT UNIT ID	ASSESSMENT UNIT NAME	/	Sunite it	\$ \ \ \ \ \ \ \ \ \ \ \ \ \ \ \ \ \ \ \	SHE PLES	THE STATE OF THE S		4%/ 4%/	Julie Orde	en canul	zy giri padei	10 10 10 10 10 10 10 10 10 10 10 10 10 1	AUTHER A	The state of the s	Judica J	STE PERM			A STATE OF THE STA	od tillight	unclus soluted
UPPER ILLINOIS	PORTER CO	71200011006	INK01A6_T1001	HANNON DITCH	2	4A	3		+++			4A	1		+ +			+ +					+	
UPPER ILLINOIS UPPER ILLINOIS	PORTER CO	71200011006 71200011007	INK01A6_T1002 INK01A7 01	HEINOLD DITCH COBB DITCH	2 5A		3	-			-	4A 5A	+	5A	+	-	+ +	+					+	
UPPER ILLINOIS		71200011007	INK01A7_01	COBB DITCH	2		3			_	+	JA	+ +	JA	+ +	+	+ +	+ +					+++	
UPPER ILLINOIS		71200011007	INK01A7_03	LUDINGTON DITCH	5A		3							5A	1 1									
UPPER ILLINOIS		71200011007	INK01A7_T1001	SELVERS CREEK	5A	5A	3					5A		5A										
UPPER ILLINOIS	PORTER CO	71200011008	INK01A8_01	SANDY HOOK DITCH	3	3	3				\perp													
UPPER ILLINOIS	PORTER CO	71200011008	INK01A8_T1001	SANDY HOOK DITCH - UNNAMED TRIBUTARY	3	3	3		-	_	+	_	+		+			+			_			
UPPER ILLINOIS UPPER ILLINOIS	PORTER CO PORTER CO	71200011008 71200011009	INK01A8_T1002 INK01A9_01	JONES DITCH CORNELL DITCH	2	3 4A	3	-	- - - 	-	+	4A	+ +		+ +	-		+ +				+ + +	+	
UPPER ILLINOIS	PORTER CO	71200011009	INK01A9_01A	CORNELL DITCH	2	4A	3		1 1 1	_	-	4A	1 1		1 1									
UPPER ILLINOIS	PORTER CO	71200011009	INK01A9_T1001	CORNELL DITCH	2	4A	3					4A	1 1		1 1									
UPPER ILLINOIS	PORTER CO	71200011009	INK01A9_T1002	PHILLIPS DITCH	2	4A	3					4A												
UPPER ILLINOIS	PORTER CO	71200011010	INK01AA_M1009	KANKAKEE RIVER	2	+ +	5B				+	4A			\perp	_	5B							
UPPER ILLINOIS	PORTER CO	71200011010	INK01AA_T1001	PLEASANT TOWNSHIP DITCH BREYFOGEL DITCH	3	3	3		+	-	+	-	+		++		+	+	-	-	_		+	\longrightarrow
UPPER ILLINOIS UPPER ILLINOIS	PORTER CO PORTER CO	71200011010 71200011010	INK01AA_T1002 INK01AA_T1003	COBB CREEK - UNNAMED TRIBUTARY (HEBRON, IN)	3	3		-	- - - 	_	+ +	_	+	-	++	-	+ +	+ +	-	 		+ + +	+ -	
UPPER ILLINOIS	PORTER CO	71200011010	INK01AA_T1003	COBB CREEK	3		3	-	 	\dashv	+	\dashv	† †		+ +			+ +			+	 	+	
UPPER ILLINOIS	NEWTON CO	71200011101	INK01B1_01	TYLER DITCH	2	4A	3					4A												
UPPER ILLINOIS	NEWTON CO	71200011101	_	EVERS DITCH	3	5A						5A												
UPPER ILLINOIS	NEWTON CO	71200011101	INK01B1_T1002	OTIS DITCH	3	5A			+	_		5A	+		+	_		+						
UPPER ILLINOIS UPPER ILLINOIS	NEWTON CO NEWTON CO	71200011101 71200011101	INK01B1_T1003 INK01B1 T1003A	HIBLER DITCH BOYLE DITCH	3	5A 5A	3	_		_		5A 5A	+		+	_	+	+			+-			
UPPER ILLINOIS	NEWTON CO	71200011101	INK01B1_T1003A	BOYLE DITCH	3		3			_		5A	+ +		+ +	+	+ +	+ +					++-	
UPPER ILLINOIS	NEWTON CO	71200011102	INK01B2_01	MOFFITT DITCH			3				1 1				1 1									
UPPER ILLINOIS	NEWTON CO	71200011102	INK01B2_02	KNIGHT DITCH	3	3	3																	
UPPER ILLINOIS	NEWTON CO	71200011102	INK01B2_T1001	STOVER DITCH - UNNAMED DITCH	3		3								1									
UPPER ILLINOIS UPPER ILLINOIS	NEWTON CO NEWTON CO	71200011102 71200011102	INK01B2_T1002 INK01B2_T1003	STOVER DITCH - UNNAMED DITCH MOFFIT DITCH - UNNAMED DITCH		3	3	_		_	+ +	_	+		+	_		+ +	-				+	
UPPER ILLINOIS	NEWTON CO	71200011102	INK01B2_T1003	MOFFIT DITCH - UNNAMED DITCH	3		3	-+	+++	_	+ +	_	+		+	_		+ +						
UPPER ILLINOIS	NEWTON CO	71200011102	INK01B2_T1005	WENTWORTH DITCH		3	3				1 1				1 1									
UPPER ILLINOIS	NEWTON CO	71200011102	INK01B2_T1006	KNIGHT DITCH	3	3	3																	
UPPER ILLINOIS	LAKE CO	71200011103	INK01B3_01	HIBLER DITCH - UNNAMED TRIBUTARY	3	3	3				+				\perp	_	 	\perp					\perp	
UPPER ILLINOIS UPPER ILLINOIS	LAKE CO	71200011103 71200011103	INK01B3_M1010 INK01B3 T1003	KANKAKEE RIVER BROWN LEVEE DITCH	3	4A 3	5B	_		_	+	4A	+		+	_	5B	+ +			+-			
UPPER ILLINOIS	LAKE CO	71200011103	INK01B3_T1003	BROWN LEVEE DITCH	3	4A	3				+ +	4A			1 1			+ +						
UPPER ILLINOIS	LAKE CO	71200011103	INK01B3_T1005	BROWN LEVEE DITCH	3	4A	3					4A			1 1									
UPPER ILLINOIS	LAKE CO	71200011103	INK01B3_T1006	KANKAKEE RIVER - UNNAMED TRIBUTARY DITCH SYSTEM	3	3	3																	
UPPER ILLINOIS	LAKE CO	71200011103	INK01B3_T1007	BROWN LEVEE DITCH - UNNAMED TRIBUTARY	3	3	3								1									
UPPER ILLINOIS UPPER ILLINOIS	LAKE CO	71200011103 71200011103	INK01B3_T1008 INK01B3_T1009	BROWN LEVEE DITCH - UNNAMED TRIBUTARY KANKAKEE RIVER	3		3		-	_	+	_	+		+		+ +	+					+	
UPPER ILLINOIS	LAKE CO	71200011103	_	KANKAKEE RIVER - UNNAMED TRIBUTARY		3		-	+++	-	+ +	-	+ +		+ +	-		+ +			+		+	
UPPER ILLINOIS	LAKE CO	71200011103	_	KANKAKEE RIVER - UNNAMED TRIBUTARY DITCH SYSTEM		3							1 1		1 1									
UPPER ILLINOIS	LAKE CO	71200011103	INK01B3_T1012	KANKAKEE RIVER - UNNAMED TRIBUTARY	3	3	3																	
UPPER ILLINOIS	LAKE CO	71200011103	_	KANKAKEE RIVER - UNNAMED TRIBUTARY		3																		
UPPER ILLINOIS	LAKE CO	71200011103 71200011103	INK01B3_T1014 INK01B3_T1015	KANKAKEE RIVER - UNNAMED TRIBUTARY KANKAKEE RIVER - UNNAMED TRIBUTARY DITCH SYSTEM		3		_	+		++		+		++		+	+	-	+		 	+	
UPPER ILLINOIS UPPER ILLINOIS	NEWTON CO	71200011103	INK01B3_11015	GREGORY DITCH		3			- - - 	-	+		+		+ +	-		+ +					+	
UPPER ILLINOIS	NEWTON CO	71200011102	INK01C1_01	GREGORY DITCH - UNNAMED TRIBUTARY		3		+	+++	_	++	\dashv	+ +	-	+	\dashv	+ +	+	+	 	+	 	+ + -	
UPPER ILLINOIS	NEWTON CO	71200011102	INK01C1_T1002	TEMPLETON DITCH		3		士																
UPPER ILLINOIS	NEWTON CO	71200011102	INK01C1_T1003	HANLEY DITCH		3																		
UPPER ILLINOIS	NEWTON CO	71200011202	INK01C2_01	MUD LAKE DITCH		3		\dashv	+		++	-	+		+	-	+	+		+	-	++-	+	
UPPER ILLINOIS UPPER ILLINOIS	NEWTON CO NEWTON CO	71200011202 71200011202		BEAVER LAKE DITCH BEAVER LAKE DITCH - UNNAMED TRIBUTARY		3			- - - 	_	++	_	+		++	-	++	+	-	+		 	+	
UPPER ILLINOIS	INE VV I OIN CO	71200011202	INK01C2_11002	BOGUS ISLAND DITCH		4A		-+	- - - 	+	+	4A	+ +	_	+	-	++	+ +	-	 	+	 	+ + -	
UPPER ILLINOIS		71200011203	INK01C3_05	LAWLER DITCH		4A						4A									1			
UPPER ILLINOIS		71200011203	INK01C3_T1001	BOGUS ISLAND DITCH - UNNAMED TRIBUTARY								4A												
UPPER ILLINOIS		71200011203	INK01C3_T1002	REDDEN DITCH		4A			\bot			4A			\perp		+	+	-			+	+	
UPPER ILLINOIS		71200011203	INK01C3_T1003	BOGUS ISLAND DITCH - UNNAMED TRIBUTARY SYSTEM	3	4A 3		-+	+		+	4A	+		+	_	+	+		-	_	 	+	
UPPER ILLINOIS UPPER ILLINOIS			INK01C4_01 INK01C4_02			3		+	+++	+	+	+	+	-	+	-	+ +	+ +	-	 	+	+ + +	+ +	
UPPER ILLINOIS	LAKE CO	71200011204	INK01C4_02	WILLIAMS DITCH		3		_	+ + +		+ +	_	+		+	+	5B	. 	-	 	+	 	+ + -	
UPPER ILLINOIS	LAKE CO	71200011204	INK01C4_06A	WILLIAMS DITCH		3																		
UPPER ILLINOIS	LAKE CO	71200011204		WILLIAMS DITCH		3																		
UPPER ILLINOIS	LAKE CO	71200011204 71200011204	_	WILLIAMS DITCH - UNNAMED TRIBUTARY FULLER DITCH		3			\rightarrow		+		+		+		+	+		+		+	+	

															-MANU		Įį į į		/5/		8 8 8
BASIN	COUNTY	HYDROLOGIC UNIT CODE	ASSESSMENT UNIT ID	ASSESSMENT UNIT NAME		Life	SS SS SS	STANGEN STANGE	E-Sight IV	M die			GER / STATE	St. Shift					COL SUR		
						ONE LEG		MIC.	AE MINOR	DMIL TIORIL	OPP OT			STA STREET LEET	SAN	1 1 1 1 1 1 1 1 1 1 1 1 1 1 1 1 1 1 1	5E/ /	///	//		
UPPER ILLINOIS	LAKE CO	71200011204	INK01C4_T1002A	FULLER DITCH - UNNAMED TRIBUTARY	3	3	3	/ */				87 E/	*/ */					- 			
UPPER ILLINOIS	LAKE CO	71200011204	INK01C4_T1003	WILLIAMS DITCH - UNNAMED TRIBUTARY	_		3														
UPPER ILLINOIS	LAKE CO	71200011205	INK01C5_M1011	KANKAKEE RIVER	_	4A					++	4A	\perp			5B					
UPPER ILLINOIS UPPER ILLINOIS	LAKE CO	71200011205 71200011205	INK01C5_M1011A INK01C5 M1011B	KANKAKEE RIVER - UNNAMED TRIBUTARY KANKAKEE RIVER - UNNAMED TRIBUTARY	_	3					++		+		+	5B 5B					
UPPER ILLINOIS	LAKE CO	71200011205	INK01C5_T1001	KANKAKEE RIVER - UNNAMED TRIBUTARY	_	3										5B					
UPPER ILLINOIS	LAKE CO	71200011205	INK01C5_T1002	KANKAKEE RIVER - UNNAMED TRIBUTARY	_	3										5B					
UPPER ILLINOIS	LAKE CO	71200011205	INK01C5_T1003	BOGUS ISLAND DITCH	_	4A		\vdash			+ +	4A	+		_	5B					
UPPER ILLINOIS UPPER ILLINOIS	LAKE CO	71200011205 71200011205	INK01C5_T1004 INK01C5 T1005	KANKAKEE RIVER - UNNAMED TRIBUTARY BEST DITCH	_	3		\vdash			++	+	+		+	5B 5B	_				
UPPER ILLINOIS	LAKE CO	71200011203	INK01C3_11003	STONY RUN, EAST BRANCH	_	5A					+ +	5A	1 1			1 35					
UPPER ILLINOIS		71200011301	INK01D1_T1001B	STONY RUN, EAST BRANCH - UNNAMED TRIBUTARY	3	3	3														
UPPER ILLINOIS		71200011301	INK01D1_T1003	STONY RUN, EAST BRANCH - UNNAMED TRIBUTARY	_	5A	3					5A									
UPPER ILLINOIS		71200011301	INK01D1_T1004	STONY RUN, EAST BRANCH - UNNAMED TRIBUTARY	_	5A	3	\vdash	-		+ +	5A 5A	+	-+-	-						
UPPER ILLINOIS UPPER ILLINOIS		71200011301 71200011301	INK01D1_T1005 INK01D1 T1005A	STONY RUN, EAST BRANCH (UPSTREAM OF BIG BASS LAKE) STONY RUN, EAST BRANCH (UPSTREAM OF BIG BASS LAKE) - UNNAMED TRIBUTARY	_	5A 5A	3	\vdash	+		+ +	5A 5A	+	++	+	+ + + +		++			
UPPER ILLINOIS		71200011301	INK01D1_T1005A	STONY RUN, EAST BRANCH (UPSTREAM OF BIG BASS LAKE)	_	5A	3				+	5A	+		1	 		+		 	
UPPER ILLINOIS		71200011302	INK01D2_03	STONY RUN HEADWATER	2		3					4A									
UPPER ILLINOIS		71200011302	INK01D2_04	STONY RUN	_	4A	3		\Box		\perp	4A	$\perp \perp $		\bot	+					
UPPER ILLINOIS UPPER ILLINOIS		71200011302 71200011302	INK01D2_T1007 INK01D2_T1008	STONY RUN- UNNAMED TRIBUTARY STONY RUN- UNNAMED TRIBUTARY	2		3	 	-		++	4A 4A	+		+	+ + + +		++	-	+ + + + -	
UPPER ILLINOIS		71200011302	INK01D2_11008	SPRING RUN	_		3				+ +	4A	+		+	+ + + +					
UPPER ILLINOIS		71200011303	INK01D3_T1013	SPRING RUN - UNNAMED TRIBUTARY	_		3														
UPPER ILLINOIS		71200011303	INK01D3_T1014	SPRING RUN - UNNAMED TRIBUTARY	_	3															
UPPER ILLINOIS	LAKE CO	71200011304	INK01D4_02	GREISEL DITCH	_	2			-				\perp								
UPPER ILLINOIS UPPER ILLINOIS	LAKE CO	71200011304	INK01D4_T1004 INK01D4_T1005	GREISEL DITCH	_	3 4A		\vdash			+	4A	+		-						
UPPER ILLINOIS	LAKE CO	71200011304	INK01D4_11003	SINGLETON DITCH	_	4A						4A	+ +	5A							
UPPER ILLINOIS		71200011305	INK01D5_T1001	LITTLE DITCH	5A	4A	3					4A		5A							
UPPER ILLINOIS		71200011305	INK01D5_T1002	BRYANT DITCH		4A						4A		5A							
UPPER ILLINOIS	LAKECO	71200011305	INK01D5_T1003	VANATTI DITCH	5A		3				+	4A 4A	+	5A	_						
UPPER ILLINOIS UPPER ILLINOIS	LAKE CO	71200011306 71200011306	INK01D6_02A INK01D6_04	CEDAR LAKE - UNNAMED INLET STREAM CEDAR CREEK (UPSTREAM OF CEDAR LAKE)	3		3				+ +	4A 4A	+	- -	+	+ + + +				 	
UPPER ILLINOIS		71200011306	INK01D6_04A	CEDAR CREEK (UPSTREAM OF CEDAR LAKE)		4A	3					4A				 					
UPPER ILLINOIS		71200011306	INK01D6_04B	CEDAR CREEK (UPSTREAM OF CEDAR LAKE)	3	4A	3					4A									
UPPER ILLINOIS		71200011306	INK01D6_05	CEDAR CREEK	3		3		-			4A	\perp								
UPPER ILLINOIS UPPER ILLINOIS		71200011306 71200011306	INK01D6_05A INK01D6_06	CEDAR CREEK CEDAR LAKE (DOWNSTREAM OF CEDAR LAKE)	3	4A 5A	3	\vdash			+	4A 5A	+		-						
UPPER ILLINOIS		71200011306	INK01D6_00	CEDAR CARE (DOWNSTREAM OF CEDAR CARE)	5A		3				1 1	4A	+ +	5A							
UPPER ILLINOIS			INK01D6_T1001		3	3	3														
UPPER ILLINOIS			INK01D6_T1002		_	3															
UPPER ILLINOIS UPPER ILLINOIS		71200011306	INK01D6_T1003 INK01D6_T1004	FOSS DITCH		3 4A					+	4A	+		_						
UPPER ILLINOIS		71200011306	INK01D6_T1004	BIG BASS LAKE UNNAMED INLET	_	4A 4A					+ +	4A 4A	+	- -	+	+ + + +				 	
UPPER ILLINOIS		71200011306	INK01D6_T1006	MCCONNELL DITCH	_	4A						4A									
UPPER ILLINOIS		71200011305	INK01D7_03	BROWN DITCH	_	2								5A							
UPPER ILLINOIS		71200011305	INK01D7_04	BROWN DITCH		2			-		++	+	+	-	+	+		++	_	+	
UPPER ILLINOIS UPPER ILLINOIS		71200011305 71200011305	INK01D7_T1004 INK01D7_T1005	BROWN DITCH - UNNAMED TRIBUTARY TULLY DITCH	_	2		\vdash	\dashv		5.	A	+	5A 5A	+	+ + + +		++	-	 	
UPPER ILLINOIS	LAKE CO	71200011303	INK01D7_11003	WEST CREEK		4A			\dashv		+ + 3	4A		3/1	+	 				 	
UPPER ILLINOIS	LAKE CO	71200011308	INK01D8_01A	WEST CREEK - UNNAMED TRIBUTARY	5A	4A	3					4A		5A							
UPPER ILLINOIS	LAKE CO	71200011308	INK01D8_01B	WEST CREEK - UNNAMED TRIBUTARY	_	4A		\Box	\Box		$+ \top$	4A	\perp	5A	\perp	 		$+$ \top			
UPPER ILLINOIS UPPER ILLINOIS	LAKE CO	71200011308 71200011308	INK01D8_T1006 INK01D8_T1007	BULL RUN WEST CREEK - UNNAMED TRIBUTARY	_	4A 4A			\dashv		++	4A 4A	+	5A	+	+ + + +		++		+ + + + -	
UPPER ILLINOIS UPPER ILLINOIS	LAKE CO	71200011308	INK01D8_11007	WEST CREEK - UNNAMED TRIBUTARY		4A 4A			+		++	4A 4A		5A SA	+	+ + +		++		 	
UPPER ILLINOIS	LAKE CO	71200011308	INK01D8_T1009	WEST CREEK - UNNAMED TRIBUTARY	_	4A						4A		5A	土	<u> </u>					
UPPER ILLINOIS	LAKE CO	71200011308	INK01D8_T1010	WEST CREEK - UNNAMED TRIBUTARY		4A						4A		5A							
UPPER ILLINOIS		71200011309	INK01D9_03	WEST CREEK	_	5A		\vdash	\dashv		++	5A	+	E A		+ + + +		++			
UPPER ILLINOIS UPPER ILLINOIS		71200011309 71200011309	INK01D9_T1009 INK01D9 T1010	WEST CREEK - UNNAMED TRIBUTARY WEST CREEK - UNNAMED TRIBUTARY	_	5A 5A		 	\dashv		+ +	5A 5A	+	5A 5A	+	+ + +		+		 	
UPPER ILLINOIS		71200011309	INK01D9_T1011	WEST CREEK - UNNAMED TRIBUTARY		5A			\dashv		+ +	5A		5A		 				 	
UPPER ILLINOIS		71200011309	INK01D9_T1012	WEST CREEK - UNNAMED TRIBUTARY	_	5A						5A		5A							
UPPER ILLINOIS		71200011309	INK01D9_T1013	WEST CREEK - UNNAMED TRIBUTARY		5A			\Box		$\perp \perp$	5A	\perp	5A		+ $+$ $-$		\bot		+	
UPPER ILLINOIS UPPER ILLINOIS		71200011309 71200011309	INK01D9_T1014 INK01D9 T1014A	WEST CREEK - UNNAMED TRIBUTARY WEST CREEK - UNNAMED TRIBUTARY		5A 5A	3		\dashv		++	5A 5A	+	5A 5A	+	+ + + +		++		+ + + + -	
UPPER ILLINOIS		71200011309	INK01D9_11014A INK01D9_T1015	WEST CREEK - UNNAMED TRIBUTARY	_	5A 5A		\vdash	\dashv		++	5A 5A	+	5A SA	+	+ + +	-+	++	-	 	
3. I ER ILLINOIS		. 1200011303		The same of the sa	JA	JA						JA		J, 1							

	ASIN	COUNTY	HYDROLOGIC UNIT CODE	ASSESSMENT UNIT ID	ASSESSMENT UNIT NAME	\ \sqrt{e}	duricult	\$ 159 85 000 000 85 000 000 85 000 000	SHE MATE	And Andreas			REI V		COMMUNICONS CONTRACTOR IN		untik Steriks	\$\ \ \ \ \ \ \ \ \ \ \ \ \ \ \ \ \ \ \	DE PART	A Judy Strict Strict	ST LEBELLE OF STREET
UPPER ILLING			71200011310	_	WEST CREEK	2	4A 4A	2	_		+	4A 4A	-	5A	_				+		
UPPER ILLING			71200011310 71200011311		WEST CREEK - UNNAMED TRIBUTARY SINGLETON DITCH	2 2	4A	3	-	+++	+	4A 4A	+	JA	+				+		
UPPER ILLING			71200011311		SINGLETON DITCH	2	4A	3	_			4A	+	1 1 1	+						
UPPER ILLING	DIS LAI	KE CO	71200011311		SINGLETON DITCH	2	4A	3				4A									
UPPER ILLINC	DIS		71200011311	_	BRUCE DITCH	2	4A	3				4A									
UPPER ILLINC			71200011311		BRUCE DITCH - UNNAMED TRIBUTARY	2	4A	3				4A			_						
UPPER ILLING		KE CO	71200011311	_	BAILEY DITCH	3	4A 5A	3			+	4A 5A	-		-						
UPPER ILLING		KE CO KE CO	71200011312 71200011312	INK01DC_01 INK01DC_T1001	SINGLETON DITCH HAYDEN DITCH	3	5A	3	-	+++	+	5A 5A	+		+				+		
UPPER ILLINC		KE CO	71200011312	_	HAYDEN DITCH	3	5A	3				5A									
UPPER ILLING	DIS LAI	KE CO	7120001130060	INK01P1022_00	CEDAR LAKE	3	3	5B								5B					
UPPER ILLINC		KE CO	7120001130060		DALECARLIA, LAKE	3	3	3													
UPPER ILLINC		PORTE CO	7120001030050	INK01P1026_00	UNNAMED LAKE	3	3	3		+++	-			+++	+	++-			-		
UPPER ILLING		PORTE CO	7120001030050 7120001030050	INK01P1027_00 INK01P1028 00	ORR LAKE UNNAMED LAKE	3	3	3			-			+++	+	++-	\vdash		+		
UPPER ILLING		PORTE CO	7120001030050	_	CRANE LAKE	3		3	+	- - - 	\dashv			+ + +	+	 	 	++-	+		
UPPER ILLING		PORTE CO	7120001030050	_	STONE LAKE	_		5B								5B					
UPPER ILLINC		PORTE CO	7120001030050		UNNAMED LAKE		3														
UPPER ILLINC		PORTE CO	7120001030050	_	LILY LAKE	_	3				\perp		_								
UPPER ILLING		PORTE CO	7120001030050	_	UNNAMED LAKE	3		3		-	+		_		-				+		
UPPER ILLING		PORTE CO ARKE CO	7120001030050 7120001040010		PINE LAKE KOONTZ LAKE	3		2	-	- - - 	-			+ + +	+				5A		
UPPER ILLING		ARSHALL CO	7120001040010	_	LAWRENCE LAKE	5A		3					+	5A	+				JA		
UPPER ILLINC		ARSHALL CO	7120001060080		MYERS LAKE			3						5A							
UPPER ILLINC		ARSHALL CO	7120001060080	_	HOLEM LAKE	3	2	3													
UPPER ILLINC		ARSHALL CO	7120001060080		COOK LAKE	3		2											5A		
UPPER ILLING		ARSHALL CO ARSHALL CO	7120001060080 7120001060080	_	KREIGHBAUM LAKE LATONKA LAKE		3	3	-+	+	+		-	+	+		-		5A		
UPPER ILLING		ARKE CO	7120001060080	_	EAGLE LAKE	3	3	3					+	1 1 1	+						
UPPER ILLINC		ARKE CO	7120001060080	INK01P1044_00	UNNAMMED LAKE TO EAGLE CREEK	3	3	3													
UPPER ILLINC		ARSHALL CO	7120001060080	INK01P1045_00	THOMAS LAKE	3	2	3													
UPPER ILLINC		ARSHALL CO	7120001060080	INK01P1046_00	ZEHNER MILLPOND	3	3	3		-	-			+	-						
UPPER ILLING		PORTE CO	7120001010080 7120001010080	INK01P1047_00 INK01P1048_00	FINGER LAKE SILVER LAKE	3	3	3	-		+			+ + +	+						
UPPER ILLING		PORTE CO	7120001010080	INK01P1049_00	HUNT LAKE	3	3	3					+	1 1 1	+						
UPPER ILLINC		PORTE CO	7120001010040	INK01P1050_00	SAUGANY LAKE		2	3													
UPPER ILLINC		PORTE CO	7120001010040	INK01P1051_00	HUDSON LAKE		2	3													
UPPER ILLINC		JOSEPH CO	7120001010050		SOUTH CLEAR LAKE	3	3	3											-		
UPPER ILLING		JOSEPH CO JOSEPH CO	7120001010050 7120001010050		MUD LAKE TWIN LAKES	3	3	3	-				_	+++	+-		-		+		
UPPER ILLINC		JOSEPH CO	7120001010050		NORTH CHAIN LAKE	_	2								3	5B					
UPPER ILLINC		JOSEPH CO	7120001010050		SOUTH CHAIN LAKE		3														
UPPER ILLINC		JOSEPH CO	7120001010070	_	LOST LAKE		3														
UPPER ILLING		PORTE CO	7120001010080		CLEAR LAKE		3		_	+	-			+++	-	++-	\vdash	+			
UPPER ILLING		PORTE CO	7120001010130 7120001010130		UPPER FISH LAKE LOWER FISH LAKE		3		\dashv	+++	+	 	+	+ $+$ $+$	+	5B	 	+	5A		
UPPER ILLING		JOSEPH CO	7120001010130		DIME LAKE		3			- - - 	\dashv			+++	+	1 36					
UPPER ILLINC		JOSEPH CO	7120001010100		DOLLAR LAKE		3														
UPPER ILLINC		JOSEPH CO	7120001010100	_	KALE LAKE		3														
UPPER ILLINC		JOSEPH CO	7120001010020		SOMMERS LAKE		3			\longrightarrow	\perp			+		+	\vdash				
UPPER ILLING		JOSEPH CO JOSEPH CO	7120001010020 7120001020040		WHARTON LAKE WORSTER LAKE		3		-+	+++				+	+	5B			+		
UPPER ILLINC		JOSEPH CO	7120001020040		MOON LAKE		3		-+	+++			-	+	+	38			+		
UPPER ILLINC		JOSEPH CO	7120001050060		PLEASANT LAKE		3	_	-	 			+	 	+	 			5A		
UPPER ILLINC	DIS ST.	JOSEPH CO	7120001050060	INK01P1069_00	RIDDLES LAKE		3												5A		
UPPER ILLINC		JOSEPH CO	7120001050060		DIPPER LAKE		3		\Box	\bot	\Box			\bot \bot \bot			$\perp \perp \Gamma$				
UPPER ILLING		JOSEPH CO	7120001020050		RUPELLAKE	_	3			+	+	\vdash	_	+	_	+	\vdash	+			
UPPER ILLING		JOSEPH CO ARSHALL CO	7120001020060 7120001050090	INK01P1072_00 INK01P1073_00	HARDYS LAKE LAKE OF THE WOODS	_	3		\dashv	- - - 	++	 		+ + +	+	5B	 	+	5A		
UPPER ILLINC		ARSHALL CO	7120001030030		GILBERT LAKE		3		-+	- - - 	++	 	+	+ + +	+		 	++-	5A		
UPPER ILLINC		ARSHALL CO	7120001060070	INK01P1075_00	FLAT LAKE	_	3												5A		
UPPER ILLINC		ARSHALL CO	7120001060010		DIXON LAKE		3												5A		
UPPER ILLING		ARSHALL CO	7120001060010		PRETTY LAKE		2			+	\dashv	\vdash		+	+		\vdash	+	+		
UPPER ILLING		ARKE CO ARKE CO	7120001070010 7120001070010		BASS LAKE ROUND LAKE		3		+	+++	+	 	+	+ $+$ $+$	+	5B	 	+	+		

BASIN	COUNTY	HYDROLOGIC UNIT CODE	ASSESSMENT UNIT ID	ASSESSMENT UNIT NAME		Į, Š	\$\\\\\\\\\\\\\\\\\\\\\\\\\\\\\\\\\\\\\	or to de la constitución de la c	ggat ²	und sof		igi) ord			ofic con	ATHER STATES	durite 1	Sur se la regional de la companya della companya della companya de la companya della companya de	REDE PAR	* / ** / ** / ** / ** / ** / ** / ** /	
						ouricity	ST SE	CMAI	SANTA CHILD	CHICKION C	RY AY		Set CARIL	STAT MRAIRED		Lange Color Color			//		
UPPER ILLINOIS	LAKE CO	7120001130040	INK01P1080_00	REDWING LAKE	3	3 3	Y					\'\'\'\'\'\'\'\'\'\'\'\'\'\'\'\'\'\'\'	YY				Y				
UPPER ILLINOIS	LAKE CO	7120001130040	INK01P1081_00	BEL AIRE, LAKE		3 3															
UPPER ILLINOIS UPPER ILLINOIS	LAKE CO PORTER CO	7120001130020 7120001090150	INK01P1082_00 INK01P1083_00	FISHER POND DOG LAKE		3 3		_		-	\vdash		+		\vdash		+		-		
UPPER ILLINOIS	LAKE CO	7120001090130	INK01P1083_00	HOLIDAY, LAKE		3 3		_					+	_			+ +		-	 	
UPPER ILLINOIS	PORTER CO	7120001130010	INK01P1086_00	LAKE ON THE GREEN		3 3															
UPPER ILLINOIS	PORTER CO	7120001130010	INK01P1087_00	BIG BASS LAKE	_	3 3															
UPPER ILLINOIS	PORTER CO	7120001090110	INK01P1088_00	ELIZA, LAKE		3 3		_		-	\vdash		+		- FD	56			-		
UPPER ILLINOIS UPPER ILLINOIS	PORTER CO PORTER CO	7120001090060 7120001090060	INK01P1089_00 INK01P1090 00	FLINT LAKE DEEP LAKE		3 5E		-		-			+ +		5B	51	1			 	
UPPER ILLINOIS	PORTER CO	7120001090060	INK01P1091_00	LONG LAKE	_	2 5E									5B	56	3				
UPPER ILLINOIS	PORTER CO	7120001090060	INK01P1092_00	CANADA LAKE	3	3 3															
UPPER ILLINOIS	PORTER CO	7120001090060	INK01P1093_00	MUD LAKE		3 3			\perp				\perp		\perp						
UPPER ILLINOIS	PORTER CO	7120001090060	INK01P1094_00	MINK LAKE	_	3 3		_	_	-			-		 		+ +		-		
UPPER ILLINOIS UPPER ILLINOIS	PORTER CO LA PORTE CO	7120001090050 7120001030110	INK01P1095_00 INK01P1096_00	CLEAR LAKE UNION MILLS		3 3		-	+		 	+ +	+ +	-	+	- - - 	+ +			 	
UPPER ILLINOIS	LA PORTE CO	7120001030110	INK01P1090_00	HORSESHOE LAKE		3 3		$\neg \vdash$	++		 	+ +	+ +			 	+ +		+	 	
UPPER ILLINOIS	LA PORTE CO	7120001030060	INK01P1098_00	FISHTRAP LAKE	3	3 3															
UPPER ILLINOIS	LA PORTE CO	7120001030060	INK01P1099_00	LOWER LAKE		3 3															
UPPER ILLINOIS	LA PORTE CO	7120001030050	INK01P1100_00	CLEAR LAKE CHAMBERLAIN LAKE		3 3		_	_	-			-		 		+ +		-		
UPPER ILLINOIS UPPER ILLINOIS	ST JOSEPH CO PORTER CO	7120001010060 7120001090060	INK01P1101_00 INK01P1109 00	MOSS LAKE		3 3							+ +		+ +		+ +				
UPPER ILLINOIS	PORTER CO	7120001130010	INK01P1110_00	BIG BASS LAKE		3 3							1 1								
UPPER ILLINOIS	MARSHALL CO	7120001060080	INK01P1111_00	SCHORI LAKE	3	3 3															
UPPER ILLINOIS	MARSHALL CO	7120001060080	INK01P1115_00	MILL POND		3 3															
UPPER ILLINOIS UPPER ILLINOIS	JASPER CO JASPER CO	7120002010010 7120002010010	INK0211_01	RYAN DITCH SLOUGH DITCH		3 3		_	_	-			-		 		+ +		-		
UPPER ILLINOIS	JASPER CO	7120002010010	INK0211_02 INK0211 T1001	KRAISINGER DITCH		3 3							+ +		+ +		+ +				
UPPER ILLINOIS	JASPER CO	7120002010010	INK0211_T1002	WASHBURN LATERAL		3 3											1 1				
UPPER ILLINOIS	JASPER CO	7120002010010	INK0211_T1003	SLARIN LATERAL	3	3 3															
UPPER ILLINOIS	JASPER CO	7120002010010	INK0211_T1004	HERSHMAN DITCH		3 3				_	\vdash		\perp								
UPPER ILLINOIS UPPER ILLINOIS	JASPER CO JASPER CO	7120002010010 7120002010010	INK0211_T1005 INK0211 T1006	HERSHMAN LATERAL GUILD LATERAL	_	3 3	_	_					+		\vdash		+++		-		
UPPER ILLINOIS	JASPER CO	7120002010010	INK0211_11000	OLIVER DITCH	_	5A 3	_					5A	+ +	_			+ +				
UPPER ILLINOIS	JASPER CO	7120002010020	INK0212_02	JUNGLES DITCH		5A 3						5A									
UPPER ILLINOIS	JASPER CO	7120002010020	INK0212_T1001	DAVIS DITCH		5A 3						5A									
UPPER ILLINOIS	JASPER CO	7120002010020	INK0212_T1002	GRANT DITCH		5A 3		_				5A	+			+			_		
UPPER ILLINOIS UPPER ILLINOIS	JASPER CO JASPER CO	7120002010020 7120002010020	INK0212_T1003 INK0212_T1004	LATERAL NO. 77-UNNAMED TRIBUTARY LATERAL NO. 77-UNAMMED TRIBUTARY	3	5A 3		_	+ +	-	 	5A 5A	+	_	 		+ +	+++	-		
UPPER ILLINOIS	JASPER CO	7120002010020	INK0212_11004	OLIVER DITCH	2	4A 3		_				4A								 	
UPPER ILLINOIS	JASPER CO	7120002020040	INK0213_T1001	GROVE LATERAL	3	5A 3						5A									
UPPER ILLINOIS	JASPER CO	7120002010020	INK0213_T1002	GRIGGS DITCH		4A 3						4A									
UPPER ILLINOIS	JASPER CO	7120002010020	INK0213_T1003	CALLAHAN DITCH SLOUGH LATERAL	_	4A 3		_		_		4A 4A	+		\vdash		+ +				
UPPER ILLINOIS UPPER ILLINOIS	JASPER CO JASPER CO	7120002010020 7120002010020	INK0213_T1004 INK0213_T1005	JUNGLES DITCH		4A 3						4A 4A	+ +		+ +		+ +				
UPPER ILLINOIS	JASPER CO	7120002010020	INK0213_T1006	PULLEN DITCH	_	4A 3		\neg				4A	+ +				+ +				
UPPER ILLINOIS			INK0221_01			5A 3						5A									
UPPER ILLINOIS			INK0221_T1004			5A 3		_	\bot		\vdash	5A	\perp			\bot	+		_		
UPPER ILLINOIS UPPER ILLINOIS	JASPER CO	7120002030020	INK0221_T1005 INK0221 T1006	KEEFE DITCH-UNNAMED TRIBUTARY		5A 3			++	-	\vdash	5A 5A	+	_	++	- - - 	++		+	 	
UPPER ILLINOIS	JASPER CO	7120002030020	INK0221_11000	SLOUGH CREEK		3 3		-	++-		 	- 54	+ +		+ +	- - - - - - - - - - 	+ +			 	
UPPER ILLINOIS	JASPER CO	7120002030020	INK0222_T1009	OBRIEN DITCH	_	5A 3						5A									
UPPER ILLINOIS	JASPER CO	7120002030020	INK0222_T1010	SLOUGH CREEK-UNNAMED TRIBUTARY	_	5A 3						5A									
UPPER ILLINOIS	JASPER CO	7120002030020	INK0222_T1011	SLOUGH CREEK-UNNAMED TRIBUTARY		5A 3			+		\vdash	5A	+		\vdash	-	++			 	
UPPER ILLINOIS UPPER ILLINOIS	JASPER CO	7120002030010	INK0222_T1012 INK0222_T1013	SLOUGH CREEK-UNNAMED TRIBUTARY		5A 3		-	++-		 	5A	+ +	-	++	- - - 	+ +			 	
UPPER ILLINOIS	JASPER CO	7120002030010	INK0222_T1013	JORDAN CREEK	_	5A 3		\neg	+ +		 	5A	+ +	_			+ +				
UPPER ILLINOIS	JASPER CO	7120002030020	INK0222_T1015	RINGEISEN DITCH	2	3 3	1														
UPPER ILLINOIS	JASPER CO	7120002030020	INK0222_T1016	TYLER DITCH		5A 3			\perp		\vdash	5A	\bot			\perp	\bot			+	
UPPER ILLINOIS UPPER ILLINOIS	JASPER CO JASPER CO	7120002030040 7120002030040	INK0223_01 INK0223 T1001	BICE DITCH BICE DITCH-UNNAMED TRIBUTARY	_	5A 3			+		 	5A 5A	+	_	 	- - - 	+			 	
UPPER ILLINOIS	JASER CO	,120002030040	INK0223_11001 INK0224 01	DICE DITCH ONWARIED INDUTANT		4A 3		\dashv		A	40		+	-+	+	- - - 	++		+	 	
UPPER ILLINOIS	JASPER CO	7120002030060	INK0224_T1001	CARPENTER CREEK		4A 3			 		 	4A	1 1		\dagger	1 1 1	+ +			 	
UPPER ILLINOIS			INK0224_T1002		_	4A 3						4A									
UPPER ILLINOIS	JASPER CO	7120002030070	INK0225_02	CARPENTER CREEK	_	4A 3			5	A	5.4		+		į	5A	+				
UPPER ILLINOIS		1	INK0225_T1010		3	4A 3						4A									

BASIN	COUNTY	HYDROLOGIC UNIT CODE	ASSESSMENT UNIT ID	ASSESSMENT UNIT NAME		A SOUT SEC	154 155 154 156 154 br>156 156 156 156 156 156 156 156	Surior Mark	Land of	Maria Cristo	<u> </u>		guite de chi	COMMUNICO COSOLINE COTALME					AL STATE STATE OF STA	St. Lind of Classical Control of
UPPER ILLINOIS	LACRER CO		INK0225_T1011	CARRENTER CREEK LIMITARY	3	4A	3				4A	_	+							
UPPER ILLINOIS	JASPER CO		INK0225_T1012 INK0225_T1013	CARPENTER CRREK-UNNAMED TRIBUTARY	3		3				4A 4A		+++	-		_	++-			
UPPER ILLINOIS UPPER ILLINOIS			INK0225_T1013		3		3		+		4A 4A		+++	+						
UPPER ILLINOIS	JASPER CO		INK0225_T1015	CARPENTER CREEK-UNNAMED TRIBUTARY	3		3				4A		1 1 1							
UPPER ILLINOIS	JASPER CO	7120002030080	INK0225_T1016	CARPENTER CREEK-UNNAMED TRIBUTARY	2	4A	3				4A									
UPPER ILLINOIS	JASPER CO	7120002030080	INK0225_T1017	CARPENTER CREEK-UNNAMED TRIBUTARY	2		3				4A									
UPPER ILLINOIS	JASPER CO	7120002030080	INK0225_T1018	CARPENTER CREK-UNNAMED TRIBUTARY	2		3				4A		+		 					
UPPER ILLINOIS	JASPER CO	7120002030050	INK0226_05	SLOUGH CREEK	2		5B			_	4A 4A	_	+		5B 5B		++-	-		
UPPER ILLINOIS UPPER ILLINOIS	JASPER CO JASPER CO	7120002030050 7120002030050	INK0226_T1001 INK0226_T1002	SLOUGH CREEK BICE DITCH	2	-	5B		-	-	4A 4A	_	+ + +	+	5B	-		+		
UPPER ILLINOIS	JASPER CO	7120002030050	INK0226_T1002	SLOUGH CREEK-UNNAMED TRIBUTARY	3	4A	3				4A		+ + +		1 35					
UPPER ILLINOIS	JASPER CO	7120002030050	INK0226_T1004	SLOUGH CREEK-UNNAMED TRIBUTARY	3		3				4A									
UPPER ILLINOIS	JASPER CO	7120002030050	INK0226_T1005	SLOUGH CREEK-UNNAMED TRIBUTARY	2	4A	5B				4A				5B					
UPPER ILLINOIS	JASPER CO	7120002020010	INK0231_01	IROQUOIS RIVER	2		3													
UPPER ILLINOIS	JASPER CO	7120002020010	INK0231_T1001	THOMPSON DITCH	3		3	\vdash	\rightarrow		 		+					\vdash		
UPPER ILLINOIS	JASPER CO	7120002020010	INK0231_T1002	ROWAN DITCH	5A		3	\vdash	-		5A 5A	+	+	5A	 	-	+	\vdash		
UPPER ILLINOIS UPPER ILLINOIS	JASPER CO JASPER CO	7120002020040 7120002020040	INK0232_01 INK0232_T1001	RYAN DITCH VANATTA LATERAL	3						5A 5A	_	+	-						
UPPER ILLINOIS	JASPER CO	7120002020040	INK0232_T1001	RECORD LATERAL	3			\vdash	++		5A	\dashv	+++		 			\vdash		
UPPER ILLINOIS	JASPER CO	7120002020040	INK0232_T1003	CAVENDISH DITCH	3						5A									
UPPER ILLINOIS	JASPER CO	7120002010020	INK0232_T1004	CALLAHAN DITCH	3	5A	3				5A									
UPPER ILLINOIS	JASPER CO	7120002010020	INK0232_T1005	RYAN DITCH-UNNAMED DITCH	3		3				5A									
UPPER ILLINOIS	JASPER CO	7120002020040	_	RYAN DITCH-UNNAMED DITCH	3		3		\perp		5A		\bot							
UPPER ILLINOIS	JASPER CO	7120002020040	INK0232_T1007	SLOUGH LATERAL	3		3				5A 4A	_	+	-				\vdash		
UPPER ILLINOIS UPPER ILLINOIS	JASPER CO JASPER CO	7120002020020 7120002020030	INK0233_02 INK0233 T1003	IROQUOIS RIVER BRUNER DITCH	3		3		+		4A		+++	+						
UPPER ILLINOIS	JASPER CO	7120002020030	INK0233_T1003	IROQUOIS RIVER-UNNAMED TRIBUTARY			3						+ + +							
UPPER ILLINOIS	JASPER CO	7120002020030	INK0233_T1005	DAVISON DITCH	3		3													
UPPER ILLINOIS	JASPER CO	7120002020030	INK0233_T1006	IROQUOIS RIVER	3	3	3													
UPPER ILLINOIS	JASPER CO	7120002020020	INK0233_T1007	ROCKWELL DITCH	_	3	3													
UPPER ILLINOIS	JASPER CO	7120002020020	INK0233_T1008	ROCKWELL DITCH-UNNAMED TRIBUTARY	3		3					_	+							
UPPER ILLINOIS UPPER ILLINOIS			INK0234_01 INK0234 T1001		3	4A 4A	3		-		4A 4A		+++	+		_				
UPPER ILLINOIS			INK0234_T1001		3	4A	3				4A 4A	-	+++	+						
UPPER ILLINOIS			INK0234 t1003		3	4A	3				4A									
UPPER ILLINOIS			INK0234_T1004		3	4A	3				4A									
UPPER ILLINOIS			INK0234_T1005		3	4A	3				4A									
UPPER ILLINOIS			INK0235_01		2		5B				4A		\bot		5B					
UPPER ILLINOIS			INK0235_02		2		5B		\rightarrow	_	4A	_	+	+	5B	_				
UPPER ILLINOIS UPPER ILLINOIS			INK0235_T1001 INK0235_T1002		3	4A 5A			-	-	4A 5A	_	+ + +	+	 	-		+		
UPPER ILLINOIS			INK0235_T1002			5A					5A		+++	+		-		+		
UPPER ILLINOIS	JASPER CO	7120002040030	INK0241_01	CURTIS CREEK	5A	4A	3			5A	5A 4A		5A	5A						
UPPER ILLINOIS	JASPER CO	7120002040020	INK0241_T1001	CURTIS CREEK-UNNAMED TRIBUTARY		4A					4A									
UPPER ILLINOIS	JASPER CO	7120002040020	INK0241_T1002	ELIJAH DITCH	_	4A			\bot		4A		+		\vdash \vdash \vdash \vdash					
UPPER ILLINOIS	JASPER CO	7120002040020	INK0241_T1003	LONG DITCH		4A		\vdash	\dashv	EA	5A 4A		+	F 4			+	\vdash		
UPPER ILLINOIS UPPER ILLINOIS	JASPER CO NEWTON CO	7120002040030 7120002040040	INK0241_T1004 INK0242 01	YEOMAN DITCH IROQUOIS RIVER		4A 5A		\vdash	++	5A	5A 4A 5A	-	5A	5A	5B	-	+	+	 	
UPPER ILLINOIS	NEWTON CO	7120002040040	INK0242_01 INK0242_T1001	TURNER DITCH	_	5A		\vdash	++	-	5A	\dashv					+ + -	\vdash		
UPPER ILLINOIS	NEWTON CO	7120002040040	INK0242_T1002	IROQUOIS RIVER-UNNAMED TRIBUTARY	_	5A			++		5A		 		 					
UPPER ILLINOIS			INK0243_01			4A					4A									
UPPER ILLINOIS	JASPER CO	7120002040020	INK0243_01A	HUNTER DITCH-UNNAMED TRIBUTARY		4A		\Box	\bot		4A		+					\Box		
UPPER ILLINOIS	JASPER CO	7120002040050	INK0243_02	GUSHWA DITCH		4A		$\vdash \vdash$	\perp		4A	_	+	_	+		+	\vdash		
UPPER ILLINOIS UPPER ILLINOIS			INK0243_T1001 INK0243_T1002			4A 4A		\vdash		_	4A 4A	-	+++	+	 		+	\vdash		
UPPER ILLINOIS			INK0243_11002 INK0243_T1003			4A 4A		\vdash	++	_	5A 4A	\dashv	5A	+	 	-+	++-	\vdash	 	-
UPPER ILLINOIS	JASPER CO	7120002040050	INK0243_T1004	HUNTER DITCH		4A		\vdash	++		4A	\dashv	 		 	-				
UPPER ILLINOIS	NEWTON CO	7120002040100	INK0244_01	DARROCH DITCH	3						4A									
UPPER ILLINOIS	NEWTON CO	7120002040080	INK0244_T1001	BOWER DITCH		4A					4A									
UPPER ILLINOIS	NEWTON CO	7120002040060	INK0245_01	IROQUOIS RIVER		4A		\sqcup	\perp		4A		5A	_	5B					
UPPER ILLINOIS	NEWTON CO	7120002040060	INK0245_T1001	MOSQUITO CREEK		4A		\vdash	\dashv		4A		 	-			+	\vdash		
UPPER ILLINOIS UPPER ILLINOIS	NEWTON CO NEWTON CO	7120002040060 7120002040070	INK0245_T1002 INK0245_T1003	SIMONIN DITCH IROQUOIS RIVER-UNNAMED TRIBUTARY		4A 4A		\vdash	\dashv	_	5A 4A 4A	+	+++	_	 		++-	\vdash		
UPPER ILLINOIS	NEWTON CO	7120002040070	INK0245_11003	HICKORY BRANCH	_	4A 4A		\vdash	\dashv	_	4A 4A	\dashv	+ + +	+	 	-+	++-	\vdash		
UPPER ILLINOIS	NEWTON CO	7120002040080		JONES DITCH		4A		\vdash			4A	\dashv	 		 			\vdash		

BASIN	COUNTY	HYDROLOGIC UNIT CODE	ASSESSMENT UNIT ID	ASSESSMENT UNIT NAME		acuricult acc	\$ 1 \$ 1 \$ 1 \$ 1 \$ 1 \$ 1 \$ 1 \$ 1 \$ 1 \$ 1	and all all all				get dans	in self self	COMMUNA COMMUNA COSCILLATION	LE LEST CONTROL OF STATE OF ST	Marter L	\$ 10 S 10 S 10 S 10 S 10 S 10 S 10 S 10	* 12 14 14 15 15 15 15 15 15	* * * * * * * * * *	
UPPER ILLINOIS	NEWTON CO	7120002040080	INK0245_T1006	BARTEN DITCH	2	4A (3		777		4A	ì				Ϋ́			<u> </u>	
UPPER ILLINOIS			INK0251_01		2	5A	3				5A									
UPPER ILLINOIS			INK0251_02		5A		3				5A 5A		5A	5A						
UPPER ILLINOIS	NEWTON CO	7120002050030	INK0252_03	HAMBRIDGE DITCH	2		3		\rightarrow		4A	+				_				
UPPER ILLINOIS	NEWTON CO	7120002050030	INK0252_04	WHALEY DITCH	5A		3 5B		+++		4A 4A	+	5A		5B					
UPPER ILLINOIS UPPER ILLINOIS	NEWTON CO NEWTON CO	7120002050010 7120002050010	INK0253_01 INK0253 T1001	IROQUOIS RIVER-UNNAMED TRIBUTARY MCCRAY DITCH	3		3		- - - 	+ +	4A	+ -			36	'				
UPPER ILLINOIS	NEWTON CO	7120002050010	INK0253_T1001	STROLE DITCH	3	3	3		 							+ +			1 1 1	
UPPER ILLINOIS	NEWTON CO	7120002050010	INK0253_T1003	IROQUOIS RIVER-UNNAMED TRIBUTARY	3	3	3													
UPPER ILLINOIS	NEWTON CO	7120002050010	INK0253_T1004	IROQUOIS RIVER-UNNAMED TRIBUTARY	3	3	3													
UPPER ILLINOIS			INK0254_01		2		3		\bot											
UPPER ILLINOIS			INK0254_T1001		5A		3		+			+	5A			_				
UPPER ILLINOIS			INK0255_04 INK0255_T1005		2 5A		3		+++		4A 4A	+	5A			+				
UPPER ILLINOIS UPPER ILLINOIS			INK0255_11005		2 2		3	+	- - - 	+	4A 4A	+	JA	+	 	+	++		+ + + +	
UPPER ILLINOIS			INK0255_T1007		5A		3	\dashv	 	+ +	5A 4A	+	5A	5A		+ +			 	
UPPER ILLINOIS			INK0255_T1008		5A		3				5A 4A		5A	5A		1				
UPPER ILLINOIS			INK0256_01		2	4A	3				4A									
UPPER ILLINOIS			INK0256_T1003		2					\Box	4A					\perp				
UPPER ILLINOIS	NEWTON CO	7120002050090	INK0256_T1004	SHELDON CREEK	3			\perp	-	\dashv	4A	+		\perp		+			 	
UPPER ILLINOIS	NEWTON CO	7420002050040	INK0256_T1004A	IDOOLIOIS BIVED	3				$\overline{}$		5A	+		+		+				
UPPER ILLINOIS UPPER ILLINOIS	NEWTON CO	7120002050040	INK0257_04 INK0257_T1001	IROQUOIS RIVER	3		5B		+	+	5A 5A	+		+	5B	'			 	
UPPER ILLINOIS	NEWTON CO	71200020508	INK0257_11001	IROQUOIS RIVER - UNNAMED TRIBUTARY (IN-IL STATE LINE)	3		3		+++		JA	+		+		+				
UPPER ILLINOIS	BENTON CO	7120002070010	INK0271 01	SUGAR CREEK, UPPER	_	2	-		 							+ +			1 1 1	
UPPER ILLINOIS	BENTON CO	7120002070010	INK0271_02	SUGAR CREEK	3		3													
UPPER ILLINOIS	BENTON CO	7120002070030	INK0272_03	MUD CREEK	2	4A	3				4A									
UPPER ILLINOIS			INK0272_03A		3		3				4A									
UPPER ILLINOIS	BENTON CO	7120002070030	INK0272_T1007	MUD CREEK-UNNAMED TRIBUTARY	2		3		+		4A	\perp				+				
UPPER ILLINOIS	BENTON CO	7120002070030	INK0272_T1008	MUD CREEK-UNNAMED TRIBUTARY	2		3		+++		4A 4A	+		+		+ +				
UPPER ILLINOIS UPPER ILLINOIS	BENTON CO BENTON CO	7120002070030 7120002070040	INK0272_T1009 INK0272_T1010	MUD CREEK-UNNAMED TRIBUTARY COON CREEK	3		3		- - - 	+ +	4A 4A	+ -				+ +				
UPPER ILLINOIS	BENTON CO	7120002070040	INK0272_T1010	GRETENCORD DITCH	3	4A	3		 		4A					+ +			1 1 1	
UPPER ILLINOIS	BENTON CO	7120002070060	INK0273_01	FINIGAN DITCH	2	4A	3				4A									
UPPER ILLINOIS	BENTON CO	7120002070060	INK0273_02	MUD CREEK	2	4A	3				4A									
UPPER ILLINOIS			INK0274_01		2		3													
UPPER ILLINOIS			INK0274_T1001		2		3		+		5A	+	-			_				
UPPER ILLINOIS UPPER ILLINOIS			INK0274_T1002 INK0274_T1003		2		3	-	+++	_		+		+		+				
UPPER ILLINOIS			INK0274_11003		2		5B	-	+++		4A	+		+	5B					
UPPER ILLINOIS			INK0275_T1001		2						4A				5B	_				
UPPER ILLINOIS			INK0275_T1002		2	4A	5B				4A				5B	3				
UPPER ILLINOIS			INK0275_T1003		_	4A					4A				5B					
UPPER ILLINOIS			INK0275_T1004		_	4A		_	-	\dashv	4A	+	-	_	5B				 	
UPPER ILLINOIS			INK0275_T1005		_	4A			+++		4A 4A	+		+	5B					
UPPER ILLINOIS UPPER ILLINOIS	BENTON CO	7120002070080	INK0275_T1006 INK0276 01	SUGAR CREEK-UNNAMED TRIBUTARY	_	3 3		+	- - -	+	4A	+	- 	+	5B	' 	+++	-	+ + + +	
UPPER ILLINOIS	BENTON CO	7120002070080	INK0276_01	SUGAR CREEK-UNNAMED TRIBUTARY	_	3		\dashv	 	+ +	- - -			+		+ +	+ +		 	
UPPER ILLINOIS	BENTON CO	7120002070080	_	SUGAR CREEK-UNNAMED TRIBUTARY	_	3										1				
UPPER ILLINOIS	BENTON CO	7120002090030	INK027A_01	COON CREEK	_	3														
UPPER ILLINOIS	NEWTON CO	7120002150020	INK02D1_01	NARROWS DITCH	_	5A				$\perp \perp \rfloor$	5A	\bot				$\perp \perp \perp$	\Box			
UPPER ILLINOIS	NEWTON CO	7120002150010	INK02D1_02	WENTWORTH CREEK	_	5A		\perp	+	\perp	5A	+	5A		\vdash	+			+	
UPPER ILLINOIS UPPER ILLINOIS	NEWTON CO NEWTON CO	7120002150020 7120002150020	INK02D1_T1001 INK02D1 T1002	LINTNER DITCH NARROWS DITCH-UNNAMED TRIBUTARY	_	5A 5A		+	- - -	+	5A 5A	+		+-	 	+	+		+ + + +	
UPPER ILLINOIS	NEWTON CO	7120002150020	INK02D1_T1002	NARROWS DITCH-UNNAMED TRIBUTARY	_	5A		+	- - - 	+	5A 5A	+	- 	+	 	+	++		+ + + +	
UPPER ILLINOIS	NEWTON CO	7120002150020	INK02D1_T1003	SPITLER DITCH	_	5A		\dashv	 	+ +	5A	+	- -	+	 	+ +	1		 	
UPPER ILLINOIS	NEWTON CO	7120002150010	INK02D1_T1005	WENTWORTH CREEK-UNNAMED TRIBUTARY	_	5A		\neg		\neg	5A									
UPPER ILLINOIS	NEWTON CO	7120002150010	INK02D1_T1006	HANGER CREEK	3	5A					5A									
UPPER ILLINOIS	NEWTON CO	7120002150010	INK02D1_T1007	BERGREN DITCH	3			\Box	\bot	$\perp \perp 1$	5A	$\perp \Box$				\perp				
UPPER ILLINOIS	NEWTON CO	7120002150010	INK02D1_T1008	BOLLEY DITCH	_	5A		\perp	-	\dashv	5A	+	-	\perp		+			 	
UPPER ILLINOIS	NEWTON CO NEWTON CO	7120002150030 7120002150030	INK02D2_01 INK02D2_01A	BEAVER CREEK BEAVER CREEK-UNNAMED TRIBUTARY	_	4A 4A		-		+	4A 4A	+		+	5B	'			+ + + +	
UPPER ILLINOIS UPPER ILLINOIS	NEWTON CO	7120002150030	INK02D2_01A INK02D2_T1001	SHEEP DITCH	_	4A 4A		+	- - - 	+ +	4A 4A	+	 	+	5B	.		-	+ + + +	
UPPER ILLINOIS	NEWTON CO	7120002150030	INK02D2_T1001	BEAVER CREEK-UNNAMED TRIBUTARY	_	4A		+	- - -	+ +	4A 4A	+				+			 	
UPPER ILLINOIS	NEWTON CO	7120002150030	INK02D2_T1003	BEAVER CREEK-UNNAMED TRIBUTARY	_	4A		\neg	- - -	\dashv	4A				5B	1			 	
UPPER ILLINOIS	NEWTON CO	7120002150030	INK02D2_T1004	DEARDURFF DITCH	3	4A	5B				4A				5B	3				

BASIN	COUNTY	HYDROLOGIC UNIT CODE	ASSESSMENT UNIT ID	ASSESSMENT UNIT NAME		S. S. S.	St. J. St	Marie de	got Jave Jag de	\$ \$ \$ \$ \$ \$ \$ \$ \$ \$ \$ \$ \$ \$ \$ \$ \$ \$ \$		et Jagus		Control (Control)		SH ISS	ate durité la	9 A. K.S.	11 12 12 12 12 12 12 12 12 12 12 12 12 1	A Life State
						ONE STORY	ist sign	NIGHT	PRINCE CHOS	Con of		Set M	str north side)	OP NO		¥ /	///		"////	
UPPER ILLINOIS	NEWTON CO	7120002150030	INK02D2_T1005	BEAVER CREEK-UNNAMED TRIBUTARY		4A 3		Í			4A									
UPPER ILLINOIS	NEWTON CO	7120002150030	INK02D2_T1006	BEAVER CREEK-UNNAMED TRIBUTARY		4A 3		_	+		4A			+ +						
UPPER ILLINOIS UPPER ILLINOIS	NEWTON CO NEWTON CO	7120002150040 7120002150040	INK02D3_01 INK02D3 T1001	BEAVER CREEK SALISBURY DITCH		4A 3		-	+ + +	+	4A 4A			+	+++		+ + -			
UPPER ILLINOIS	NEWTON CO	7120002150040	INK02D3_T1002	CARLSON DITCH		4A 3					4A			1 1						
UPPER ILLINOIS			INK02D4_01		5A	3 3					5A		5A							
UPPER ILLINOIS	NEWTON CO	7120002150010	INK02D4_01A	HOUSEWORTH DITCH-UNNAMED TRIBUTARY		3 3		_		\perp										
UPPER ILLINOIS UPPER ILLINOIS			INK02D4_01B			3 3		_	+	+		+ +		+ +		_				
UPPER ILLINOIS	NEWTON CO	7120002150010	INK02D4_01C INK02D4_01D	HOUSEWORTH DITCH-UNNAMED TRIBUTARY		3 3		-	+ + +	+++	+++	+ +		+ +						
UPPER ILLINOIS	NEWTON CO	7120002150010	INK02D4_01E	HOUSEWORTH DITCH-UNNAMED TRIBUTARY		3 3			1 1 1											
UPPER ILLINOIS			INK02D4_T1001		3	3 3	1													
UPPER ILLINOIS			INK02D4_T1002			3 3		_		\perp										
UPPER ILLINOIS	NEWTON CO	7120002150010	INK02D4_T1003	HOUSEWORTH DITCH LINNAMED TRIBUTARY		3 3		-	+	+				+			+ +			
UPPER ILLINOIS UPPER ILLINOIS	NEWTON CO NEWTON CO	7120002150010 7120002150070	INK02D4_T1004 INK02D4_T1005	HOUSEWORTH DITCH-UNNAMED TRIBUTARY HOOPER BRANCH		3 3		+	+ + +	+		+ +	- - 	+	- - - 	+	+ + -	+ +	 	- -
UPPER ILLINOIS	NEWTON CO	7120002150070	INK02D4_11003	LITTLE BEAVER CREEK-UNNAMED TRIBUTARY		3 3		\dashv	 	+ +		1 1	++	+	 	+	1		+ + + +	
UPPER ILLINOIS	NEWTON CO	7120002150060	INK02P1022_00	J.C. MURPHY LAKE	3	3 3														
UPPER ILLINOIS	NEWTON CO	7120002150060	INK02P1023_00	GOOSE POND SWAMP		3 3	1			\perp		\perp								
UPPER ILLINOIS	NEWTON CO	7120002150040	INK02P1024_00	CORY LAKE		3 3		_	+	\perp	-+-	+ +		+				-		
UPPER ILLINOIS UPPER ILLINOIS	NEWTON CO JASPER CO	7120002040080 7120002010010	INK02P1025_00 INK02P1026_00	RIVERSIDE LAKE JASPER PULASKI FISH AND WILDLIFE		3 3			+ + +	+		+		+		_	+ + -	+ +		
UPPER ILLINOIS	LAKE CO	7120002010010	INK0332 T1001	HART DITCH		3 3		_	+ + +	+ +										
UPPER ILLINOIS	LAKE CO	71200030304	INK0333_01	CADY MARSH DITCH		3 3			5A		5A		5A	5A						
UPPER ILLINOIS	LAKE CO	7120003030030	INK0333_T1003	DYER DITCH		3 3							5A							
UPPER ILLINOIS	LAKE CO	71200030303	INK0333_T1004	CADY MARSH DITCH - UNNAMMED TRIBUTARY		5A 3		_	+	\perp	5A	+		+						
UPPER ILLINOIS UPPER ILLINOIS	LAKE CO LAKE CO	71200030304 71200030304	INK0334_02 INK0334_T1002	HART DITCH DYER DITCH		5A 3		-	+	+	5A 5A	+ +	5A 5A	5A 5A					- 	
UPPER ILLINOIS	LAKE CO	71200030304	INK0334_T1002	DYER DITCH - UNNAMED TRIBUTARY		5A 3			+ + +	++	5A	+ +	5A 5A	5A			+ +		- 	-
UPPER ILLINOIS	LAKE CO	71200030304	INK0334_T1002B	DYER DITCH - UNNAMED TRIBUTARY		3 3						1 1		1						
UPPER ILLINOIS	LAKE CO	71200030304	INK0334_T1002C	DYER DITCH - UNNAMED TRIBUTARY	3	3 3	1													
UPPER ILLINOIS	LAKE CO	71200030304	INK0334_T1003	HART DITCH - UNNAMED TRIBUTARY		5A 3			+	\perp	5A		5A	5A						
UPPER ILLINOIS UPPER ILLINOIS	LAKE CO LAKE CO	71200030304 71200030304	INK0334_T1004 INK0334_T1006	HART DITCH - UNNAMED TRIBUTARY SCHOON DITCH		3 3 5A 3		-	+	+	5A	+ +	5A	5A					- 	
UPPER ILLINOIS	LAKE CO	71200030304	INK0334_11000	LITTLE CALUMET RIVER		4A 5		_	5A	+ +	5A 4A	+ +	5A 5A	5A	5B					
UPPER ILLINOIS	LAKE CO	71200030305	INK0335_01A	LITTLE CALUMET RIVER - UNNAMED TRIBUTARY		3 3								1						
UPPER ILLINOIS	LAKE CO	71200030305	INK0335_T1001	LITTLE CALUMET RIVER - UNNAMED TRIBUTARY DITCHES TRIBS	3	3 3														
UPPER ILLINOIS	LAKE CO	71200030305	INK0335_T1002	LITTLE CALUMET RIVER - UNNAMED TRIBUTARY DITCHES		3 3		_		\perp							1 1			
UPPER ILLINOIS GREAT LAKES	LAKE CO LAKE CO	71200030304 71200030406	INK0335_T1003 INK0346 01	LITTLE CALUMET RIVER - UNNAMED TRIBUTARY GRAND CALUMET RIVER	3	3 3 5A 5I		-	+	+	5A 5A		5A	+	5A 5B		5A			
UPPER ILLINOIS	LAKE CO	71200030406	INK0346_01 INK0346_02	GRAND CALOWET RIVER		3 5I		5/		+	5A 5A		5A 5A	+	5A 5B		JA	+ +		
UPPER ILLINOIS			INK0346 03			3 51		5/			1 1		5A	1 1	5A 5B					
UPPER ILLINOIS			INK0346_04			3 5		5/	1				5A		5A 5B					
UPPER ILLINOIS			INK0347_01			5A 5I		5/	5A	\perp	5A 5A	+	5A	5A	5B					
GREAT LAKES OHIO TRIBUTARIES	LAKE CO RIPLEY CO	51401010201	INM00G1000_00 INN0121 01	LAKE MICHIGAN INDIAN KENTUCK CREEK		3 51		-	+	+		+ +	5B	+	5B				- 	
OHIO TRIBUTARIES	RIPLEY CO	51401010201	INN0121_01 INN0121 02	INDIAN KENTUCK CREEK		5A 3		+	+ + +	+	5A	+ +	5A	5A	- - - 	+	++-	+	- 	
OHIO TRIBUTARIES	RIPLEY CO	51401010201	INN0121_T1001	BENHAM BRANCH		3 3		\top	1 1 1	\dashv		1 1			 	_	1			
OHIO TRIBUTARIES	RIPLEY CO	51401010201	INN0121_T1002	VESTAL BRANCH	5A	2 3	1						5A	5A						
OHIO TRIBUTARIES	JEFFERSON CO	51401010202	INN0122_01	WILSON FORK		5A 3		\perp	\bot \bot	+	5A		5A	+	\bot	\perp		\Box		
OHIO TRIBUTARIES OHIO TRIBUTARIES	JEFFERSON CO RIPLEY CO	51401010202 51401010202	INN0122_02 INN0122_T1001	WILSON FORK WILSON FORK - UNNAMED TRIBUTARY		3 3			+ + +	+		+	5A	+		+	+	+		
OHIO TRIBUTARIES OHIO TRIBUTARIES	JEFFERSON CO	51401010202	INN0122_11001 INN0122_T1002	BLACK BRANCH		3 3		+	+ + +	+		+		+	- - - 	+	+ + -	+ -		
OHIO TRIBUTARIES	JEFFERSON CO	51401010202	INN0122_T1002	SALEM BRANCH		3 3			+ + +	+ +		+		+	 	+	1	+	+ + + +	
OHIO TRIBUTARIES	JEFFERSON CO	51401010202	INN0122_T1004	MILLER BRANCH		3 3														
OHIO TRIBUTARIES	JEFFERSON CO	51401010203	INN0123_01	WEST FORK INDIAN KENTUCK CREEK		5A 3				\bot	5A		5A	5A						
OHIO TRIBUTARIES	JEFFERSON CO	51401010203	INN0123_T1001	WEST FORK INDIAN KENTUCK CREEK - UNNAMED TRIBUTARY		3 3			+ + +	+	-	+	5A	+	-	-	++	+ -		
OHIO TRIBUTARIES OHIO TRIBUTARIES	JEFFERSON CO JEFFERSON CO	51401010204 51401010204	INN0124_01 INN0124_02	WEST FORK INDIAN KENTUCK CREEK WEST FORK INDIAN KENTUCK CREEK		3 3 2 3		+	+ + +	+		+ +	+	5A	- - - 	+	+ + -	+ +	 	
OHIO TRIBUTARIES	JEFFERSON CO	51401010204	INN0124_02 INN0124 T1001	TODDYS BRANCH		2 3		\dashv	+ + +	+ +		+ +	5A	JA	- - - 	+	+ + -	+ - 1	- 	
OHIO TRIBUTARIES	JEFFERSON CO	51401010204	INN0124_T1002	RAZOR FORK		2 3														
OHIO TRIBUTARIES	JEFFERSON CO	51401010204	INN0124_T1003	DRY FORK		2 3														
OHIO TRIBUTARIES	JEFFERSON CO	51401010204	INN0124_T1004	SCHNAPPS CREEK		3 3			+	\dashv		1	\perp	+			1	\perp		
OHIO TRIBUTARIES OHIO TRIBUTARIES	JEFFERSON CO JEFFERSON CO	51401010204 51401010204	INN0124_T1005 INN0124_T1006	TURKEY RUN WOLF RUN		3 3		\dashv	+	+		+ +	++	+		-	++-	1	- 	
OHIO TRIBUTARIES	JEFFERSON CO	51401010204	INN0124_11006 INN0125 01	INDIAN KENTUCK CREEK		2 3		+	+ + +	+	- - 	+	5A	+	- - - 	+	++	+ +	- 	
SING IMBUIANES	3E1 1 ENGOTA CO	31-01010203		THE STATE OF CHEEK	JA	1 2 3							5/1					1		

BASIN	COUNTY	HYDROLOGIC UNIT CODE	ASSESSMENT UNIT ID	ASSESSMENT UNIT NAME	/ N	Je de J	St. Off. Off.	A PARTICIAL PROPERTY AND INC.	A. A. H. H. O. H.	Santa los				daniti (no net de la como de l	COMMUNICATION OF THE PROPERTY			SE GAL	14 24 24 24 24 24 24 24 24 24 24 24 24 24	\$	THE THE PROPERTY OF THE PARTY O
OHIO TRIBUTARIES	JEFFERSON CO	51401010205	INN0125_02	INDIAN KENTUCK CREEK		2 3	3		_				+			4				-		
OHIO TRIBUTARIES OHIO TRIBUTARIES	JEFFERSON CO JEFFERSON CO	51401010204 51401010205	INN0125_03 INN0125 T1001	INDIAN KENTUCK CREEK INDIAN KENTUCK CREEK		3 3	3			+ +			+ +		+ +		 		+		 	
OHIO TRIBUTARIES	JEFFERSON CO	51401010205	INN0125_T1001	CANAAN BRANCH		2 3							++			+	 				1 1 1	
OHIO TRIBUTARIES	JEFFERSON CO	51401010205	INN0125_T1003	HANNIBAL BRANCH	2	2 3	3															
OHIO TRIBUTARIES	JEFFERSON CO	51401010205	INN0125_T1004	INDIAN KENTUCK CREEK - UNNAMED TRIBUTARY	_	3 3																
OHIO TRIBUTARIES OHIO TRIBUTARIES	JEFFERSON CO JEFFERSON CO	51401010205 51401010205	_	SEALS FORK BRUSHY FORK		2 3				+			+	5A	+ +	-			+	-		
OHIO TRIBUTARIES	JEFFERSON CO	51401010205	_	LITTLE BRUSHY FORK	_	2 3			_		-		+++	JA.	+ +	+				-	+ + + +	
OHIO TRIBUTARIES	JEFFERSON CO	51401010205	_	BRUSHY FORK	_	2 3							+ +									
OHIO TRIBUTARIES	JEFFERSON CO	51401010206	INN0126_01	INDIAN KENTUCK CREEK	2	3 3	3															
OHIO TRIBUTARIES	JEFFERSON CO	51401010206	INN0126_02	INDIAN KENTUCK CREEK		3 3				\perp			++									
OHIO TRIBUTARIES OHIO TRIBUTARIES	JEFFERSON CO JEFFERSON CO	51401010206 51401010206	INN0126_T1001 INN0126_T1002	MOLLYS RUN INDIAN KENTUCK CREEK - UNNAMED TRIBUTARY		3 3				+ +	_		+		+ +	-	+	+ +	+		+ + + +	
OHIO TRIBUTARIES	JEFFERSON CO	51401010206	_	DRY FORK		2 3			_		-		+++	40	.	+				-	+ + + +	
OHIO TRIBUTARIES	JEFFERSON CO	51401010206		DOE RUN		3 3	3						+ +	 ``							1 1 1	
OHIO TRIBUTARIES	JEFFERSON CO	51401010206	INN0126_T1005	LOST FORK CREEK	_	2 3	3															
OHIO TRIBUTARIES	JEFFERSON CO	51401010301	INN0131_01	GREEN VALLEY CREEK	_	3 3	3						\perp									
OHIO TRIBUTARIES OHIO TRIBUTARIES	JEFFERSON CO JEFFERSON CO	51401010301	INN0131_02	GREEN VALLEY CREEK BEE CAMP CREEK		3 3	3			+	+	\vdash	+	-	+ +	+-	+	+	+	-		
OHIO TRIBUTARIES	JEFFERSON CO	51401010301 51401010301	INN0131_03 INN0131_04	EAGLE HOLLOW CREEK	_	3 3			-				++						+	-	+ + +	
OHIO TRIBUTARIES	JEFFERSON CO	51401010301	INN0131_04	WRIGHT BRANCH	_	3 3							+ +				 				 	
OHIO TRIBUTARIES	JEFFERSON CO	51401010301	INN0131_T1002A	OHIO RIVER - UNNAMED TRIBUTARY	_	3 3	3															
OHIO TRIBUTARIES	JEFFERSON CO	51401010301	INN0131_T1003A	OHIO RIVER - UNNAMED TRIBUTARY		3 3																
OHIO TRIBUTARIES	JEFFERSON CO	51401010301	_	OHIO RIVER - UNNAMED TRIBUTARY		3 3							+				\vdash		\perp		+	
OHIO TRIBUTARIES OHIO TRIBUTARIES	JEFFERSON CO JEFFERSON CO	51401010301 51401010301	_	BEE CAMP CREEK EAGLE HOLLOW CREEK	_	3 3			-	+ +	+		+	-	+ +	+		+ +	+	-	+ + + +	
OHIO TRIBUTARIES	JEFFERSON CO	51401010301		OHIO RIVER - UNNAMED TRIBUTARY		3 3							+ +								 	
OHIO TRIBUTARIES	JEFFERSON CO	51401010302	INN0132_01	CROOKED CREEK		3 3																
OHIO TRIBUTARIES	JEFFERSON CO	51401010302	INN0132_02	CROOKED CREEK - UNNAMED TRIBUTARY	_	3 3	3															
OHIO TRIBUTARIES	JEFFERSON CO	51401010302	INN0132_03	CROOKED CREEK		3 3							+						\perp			
OHIO TRIBUTARIES OHIO TRIBUTARIES			INN0132_04 INN0132_05		_	3 3	_		_	+	_		+	-	+ +					+	+ + + +	
OHIO TRIBUTARIES			INN0132_05			3 3							+ +								 	
OHIO TRIBUTARIES			INN0132_07		3	3 3	3															
OHIO TRIBUTARIES			INN0132_08		_	3 3							\perp									
OHIO TRIBUTARIES	JEFFERSON CO	51401010302	_	BIG CLIFTY CREEK	_	3 3			_				+		+ +					_	 	
OHIO TRIBUTARIES OHIO TRIBUTARIES	JEFFERSON CO JEFFERSON CO	51401010302 51401010302	INN0132_10 INN0132_11	BIG CLIFTY CREEK BIG CLIFTY CREEK	_	3 3	3		-	+ +	-		+		1		 	+ +	+		 	
OHIO TRIBUTARIES	JEFFERSON CO	51401010302		CROOKED CREEK - UNNAMED TRIBUTARY		3 3	3						+ +		1		 				1 1 1	
OHIO TRIBUTARIES	JEFFERSON CO	51401010302	INN0132_T1002	CROOKED CREEK - UNNAMED TRIBUTARY	3	3 3	3															
OHIO TRIBUTARIES	JEFFERSON CO	51401010302		CROOKED CREEK		3 3																
OHIO TRIBUTARIES	JEFFERSON CO	51401010302		CROOKED CREEK - UNNAMED TRIBUTARY		3 3							+						\perp			
OHIO TRIBUTARIES OHIO TRIBUTARIES	JEFFERSON CO JEFFERSON CO	51401010302 51401010302	INN0132_T1005 INN0132_T1006	CROOKED CREEK CROOKED CREEK	_	3 3		-+	+	+	+	 	++	+	+	+	+ + +	+	+	+	+ + + +	
OHIO TRIBUTARIES	JEFFERSON CO	51401010302	_	LITTLE CLIFTY CREEK	_	3 3			_	+ +			+ +		+ +	+	 	+ +	+ +		+ + + +	
OHIO TRIBUTARIES	JEFFERSON CO	51401010302		LITTLE CLIFTY CREEK	_	3 3														L		
OHIO TRIBUTARIES	JEFFERSON CO	51401010302		LITTLE CLIFTY CREEK		3 3				$\perp \Gamma$			$+$ \perp		$\perp \Gamma$			+ T	\bot			
OHIO TRIBUTARIES	IEEEEDSON CO	51401010202	INN0132_T1010	OHIO DIVER - LINNAMED TRIBLITARY		5A 3		-+	+	+	+	5A	\ 	5A	+ +	+	+++	+	+	+	+ + + +	
OHIO TRIBUTARIES OHIO TRIBUTARIES	JEFFERSON CO JEFFERSON CO	51401010302 51401010302		OHIO RIVER - UNNAMED TRIBUTARY HAPPY VALLEY CREEK		3 3		_	+	+ +			+	+	+ +	+	 	+	+	+	+ + +	
OHIO TRIBUTARIES	JEFFERSON CO	51401010302	_	HAPPY VALLEY CREEK		3 3			-	+ +			+ +	+	+ +		 	+ +	+ +	+	 	
OHIO TRIBUTARIES	JEFFERSON CO	51401010304		CHAIN MILL CREEK		3 3																
OHIO TRIBUTARIES	JEFFERSON CO	51401010304		BIG SALUDA CREEK	_	3 3					\perp		$\perp \perp$			4						
OHIO TRIBUTARIES	JEFFERSON CO	51401010304		LITTLE SALUDA CREEK		3 3			_	++	+	\vdash	++		+	_	 	++	+	-	 	
OHIO TRIBUTARIES OHIO TRIBUTARIES	JEFFERSON CO JEFFERSON CO	51401010304 51401010304		OHIO RIVER - UNNAMED TRIBUTARY OHIO RIVER - UNNAMED TRIBUTARY		3 3		_	-	+ +	+		+	_	+ +	+	 	+ +	+		+ + +	
OHIO TRIBUTARIES	JEFFERSON CO	51401010304		OHIO RIVER - UNNAMED TRIBUTARY	_	3 3			_	+ +			+ +		+ +	+	 	+ +	+ +		+ + + +	
OHIO TRIBUTARIES	JEFFERSON CO	51401010304		FARLEY CREEK	3	3 3	3															
OHIO TRIBUTARIES	JEFFERSON CO	51401010304		LEE CREEK		3 3				$\perp \Gamma$			$+$ \perp		$\perp \Gamma$			+ T	\bot			
OHIO TRIBUTARIES	JEFFERSON CO	51401010304		OHIO RIVER - UNNAMED TRIBUTARY		3 3				++		\vdash	++	_	++	-	++-	++	+	+	 	
OHIO TRIBUTARIES OHIO TRIBUTARIES	JEFFERSON CO CLARK CO	51401010304 51401010305		OHIO RIVER - UNNAMED TRIBUTARY SQUAW CREEK		3 3		-	_	+ +		 	+		+ +	+	 	+ +	+	+	+ + +	
OHIO TRIBUTARIES	JEFFERSON CO	51401010303		EAST FORK FOURTEEN MILE CREEK	_	3 3		_	-	+ +			+ +		+ +	+	 	+ +	+ +		+ + + +	
OHIO TRIBUTARIES	JEFFERSON CO	51401010401		EAST FORK FOURTEEN MILE CREEK - UNNAMED TRIBUTARY		3 3														L		
OHIO TRIBUTARIES			INN0141_T1002		5A	5A 3	3					5A 5A		5A								

OHIO PRINTARES CAPACCO S-140010402 INVOISE TOTAL PRINTARES CAPACCO S-140010402 INVOISE TOTAL PRINTARES CAPACCO S-140010402 INVOISE TOTAL PRINTARES CAPACCO S-140010403 INVOISE CAPACCO S-140010404 CAPACCO		
OHO TRIBUTARIES CLARK CO \$4,000000403 NONCLE\$ TOUR NOCLE\$ TOUR NONCLE\$ TO		
DIGNOT PRINTANES CARRECO CARRE		
Description Description		
CHING TRIBUTARIES CLARK CC S.400010403 NNO.143 T1001 NNO.143 T1005 N		
DHO TRBUTARIES CLARK CO		
CHAPT CO		
CHAPT CO		
CHARCO \$1401010403 NN0143-T1005 FOURTEENNILE CREEK - UNNAMED TRIBUTARY 3 2 3 3		
DHI-DITEUTARIES CLARK CO SA01010403 INN0143 T1006 INN0144 D DOURTERMILE CREEK 3		
OHIO TRIBUTABLES CLARK CO		
OHIO TRIBUTARIES CLARK CO SA001010040 NN0144, 1300 NN0144, 13001 SA SA SA SA SA SA SA S		
OHIO TRIBUTARIES NINO144 T1001 NINO144 T1003 YANKEE CREEK SA SA SA SA SA SA SA S		
OHIO TRIBUTARIES CLARK CO S14001010404 NN0144 T1003 TANKEE CREEK S.A.		
OHIO TRIBUTARIES CLARK CO		
CHO TRIBUTARIES CLARK CO S1401010404 INN0144_T1005 BIG BRANCH 3 3 3 3 3 3 3 3 3		
OHIO TRIBUTARIES CLARK CO		
DHIO TRIBUTARIES CLARK CO \$1401010404 INN0144 T1007 FOURTEEMMILE CREEK - UNNAMED TRIBUTARY 3 3 3 3 3 3 3 3 3 3 3		
OHIO TRIBUTARIES CLARK CO S1401010404 INN0144_T1008 FOURTEENMILE CREEK - UNNAMED TRIBUTARY 3 3 3 3 3 1 1 1 1 1 1		
OHIO TRIBUTARIES CLARK CO 51401010601 INN0161_01 CAMP CREEK 3 3 3 3 0 0 0 0 0 0 0 0 0 0 0 0 0 0 0		
OHIO TRIBUTARIES CLARK CO \$1401010601 INN0161_01 CAMP CREEK 3 <		
OHIO TRIBUTARIES CLARK CO \$1401016601 INN0161_02 CAMP CREEK 3 <		
OHIO TRIBUTARIES		
OHIO TRIBUTARIES CLARK CO \$1401010601 INN0161_T1002 LITTLE CAMP CREEK 3		
OHIO TRIBUTARIES CLARK CO 51401010602 INN0162_01 KNOB CREEK 5A 3		
OHIO TRIBUTARIES CLARK CO 51401010602 INN0162_T1001A OHIO RIBUTARY 3		
OHIO TRIBUTARIES CLARK CO 51401010603 INN0163_01 BULL CREEK 3 5A 3 5A 3 </td <td></td> <td></td>		
OHIO TRIBUTARIES CLARK CO 51401010603 INN0163_02 BULL CREEK 3 <		
OHIO TRIBUTARIES CLARK CO 51401010603 INN0163_T1001A OHIO RIVER - UNNAMED TRIBUTARY 3		
OHIO TRIBUTARIES CLARK CO 51401010603 INN0163_T1002 LITTLE BULL CREEK 3 4 1 1 2 2 2 2 2 2 2 2 2 3 3 3 3 3 3 3 3 3 3 3 3 3 3 3 3 3 3 3		
OHIO TRIBUTARIES CLARK CO 51401010604 INN0164_01 JENNY LIND CREEK 3 4 1 2 2 3		
OHIO TRIBUTARIES CLARK CO 51401010604 INN0164_T1001A OHIO RIVER - UNNAMED TRIBUTARY 3 3 3 3		
OHIO TRIBUTARIES CLARK CO 51401010604 INN0164_T1002A LITTLE BATTLE CREEK 3 3 3 3 3 3 3 3 3 3 3 3 OHIO TRIBUTARIES CLARK CO 51401010604 INN0164_T1003A BATTLE CREEK 3 3 3 3 3 3 3 3 3 3 3 3 3 3 3		
OHIO TRIBUTARIES CLARK CO 5140101605 INN0165 01 LENTZIER CREEK 3 3 3 3 3		
OHIO TRIBUTARIES CLARK CO 51401010605 INN0165_02 LENTZIER CREEK 3 3 3 3		
OHIO TRIBUTARIES CLARK CO 51401010605 INN0165_03 LENTZIER CREEK 3 3 3 3		
OHIO TRIBUTARIES CLARK CO 51401010605 INN0165_04 LANCASSANGE CREEK 3 5A 3 5A 3 5A 3 5A 3 5A 3 5A 3 5A 3 5		
OHIO TRIBUTARIES CLARK CO 51401010605 INN0165_05 LANCASSANGE CREEK 2 5A 3 5A		+++++
OHIO TRIBUTARIES CLARK CO 51401010005 INN0165 T1001 LENTZIER CREEK 3 3 3 3 0 0 0		
OHIO TRIBUTARIES CLARK CO 51401010605 INN0165_T1002 LENTZIER CREEK 3 3 3 3		
OHIO TRIBUTARIES INN0165_T1003 3 3 3 3		
OHIO TRIBUTARIES CLARK CO 51401010605 INN0165_T1004A LANCASSANGE CREEK 3 3 3 3		
OHIO TRIBUTARIES CLARK CO 51401010605 INN0165_T1004B LANCASSANGE CREEK 3 <td></td> <td>+ + + + + + + + + + + + + + + + + + + +</td>		+ + + + + + + + + + + + + + + + + + + +
OHIO TRIBUTARIES CLARK CO 51401010605 INN0165_T1005 LANCASSANGE CREEK 3	 	+ + + + + + + + + + + + + + + + + + + +
OHIO TRIBUTARIES CLARK CO 51401010605 INN0165_T1007 LANCASSANGE CREEK 3 3 3 3 0 0 0 0 0 0 0 0 0 0 0 0 0 0 0	 	
OHIO TRIBUTARIES CLARK CO 51401010605 INN0165_T1008 LANCASSANGE CREEK 3 3 3 3		
OHIO TRIBUTARIES INN0171_01 2 3 3 IIIIIIIIIIIIIIIIIIIIIIIIIIIIIIIIIIII		
OHIO TRIBUTARIES CLARK CO 51401010701 INN0171_04 MUDDY FORK		
OHIO TRIBUTARIES CLARK CO 51401010701 INN0171_05 MUDDY FORK 5A 3 3 5A 5A 5A 5A 5A 5A 5A 5A 5A 5A 5A 5A 5A		+ + + + + + + + + + + + + + + + + + + +
OHIO TRIBUTARIES CLARK CO 51401010701 INN0171_06 MUDDY FORK 3 3 3 3 3 3 5 3 3 5 3 3 3 5 3 3 5 3 3 5 3 3 3 5 3 3 5 3 3 5 3 3 5 3 3 5 3 3 5 3 3 5 3 3 5 3 3 5 4 1 2 4 3 4 1 2 4 3 4 3 3 5 3 3 5 4 3 4 3 4 3 4 4 3 4 <	 	
OHIO TRIBUTARIES CLARK CO 51401010701 INN0171 T1004 SOUDERS BRANCH 3 3 3 3 1	 	
OHIO TRIBUTARIES CLARK CO 51401010701 INN0171_T1005 FORDYCE BROOK		
OHIO TRIBUTARIES CLARK CO 51401010701 INN0171_T1006 DRY FORK 3 3 3 3	<u> </u>	
OHIO TRIBUTARIES CLARK CO 51401010702 INN0172_01 MUDDY FORK 2 3 3		
OHIO TRIBUTARIES CLARK CO 51401010702 INN0172_02 MUDDY FORK 2 3 3 INN0172_02 MUDDY FORK - UNNAMED TRIBUTARY (KOESTER HOLLOW) OHIO TRIBUTARIES CLARK CO 51401010702 INN0172_T1001 MUDDY FORK - UNNAMED TRIBUTARY (KOESTER HOLLOW) 3 <td></td> <td> </td>		

BASIN	COUNTY	HYDROLOGIC UNIT CODE	ASSESSMENT UNIT ID	ASSESSMENT UNIT NAME		stic ste	15 15 16 16 16 16 16 16 16 16 16 16 16 16 16	HON SE	Jour Marie	Seld S		Oute of the	Caract		SIL CHANGE		A LEST LEST	i dutie	José Zaré	it less littles of	St. Control of Control
	0.454.00				4	8/ 48/	454 4781	MG,	Paris (PG) (A)	*/ &}	1 40/ 9	3/5/	KEY YEE	My, MC	/\oj/,	10 10 10 10 10 10 10 10 10 10 10 10 10 1	% //	//	\angle	////	
OHIO TRIBUTARIES OHIO TRIBUTARIES	CLARK CO CLARK CO	51401010702 51401010702	INN0172_T1002 INN0172_T1003	MUDDY FORK - UNNAMED TRIBUTARY MUDDY FORK - UNNAMED TRIBUTARY	_	3 3		-	+ + +		-		+ +	+							
OHIO TRIBUTARIES	CLARK CO	51401010702	INN0172_T1004A	MUDDY FORK - UNNAMED TRIBUTARY	_	3 3															
OHIO TRIBUTARIES	CLARK CO	51401010702	INN0172_T1005	MUDDY FORK - UNNAMED TRIBUTARY	_	3 3															
OHIO TRIBUTARIES	CLARK CO	51401010702	INN0172_T1006	MUDDY FORK - UNNAMED TRIBUTARY	_	3 3			+				\vdash			+					
OHIO TRIBUTARIES OHIO TRIBUTARIES	CLARK CO CLARK CO	51401010702 51401010702	INN0172_T1007 INN0172_T1008	PERSIMMON RUN MUDDY FORK - UNNAMED TRIBUTARY (MONEY HOLLOW)	_	3 3		+	+ + +				+ +	++				+ +			
OHIO TRIBUTARIES	CLARK CO	51401010702	INN0172_T1008A	MUDDY FORK - UNNAMED TRIBUTARY (MONEY HOLLOW)	_	3 3			1 1 1												
OHIO TRIBUTARIES	CLARK CO	51401010702	INN0172_T1008B	MUDDY FORK - UNNAMED TRIBUTARY (MONEY HOLLOW)	_	3 3															
OHIO TRIBUTARIES	CLARK CO	51401010702	INN0172_T1008C	MUDDY FORK - UNNAMED TRIBUTARY (MONEY HOLLOW)	_	3 3		+	+		_		+	\perp	_						
OHIO TRIBUTARIES OHIO TRIBUTARIES	CLARK CO CLARK CO	51401010702 51401010702	INN0172_T1009 INN0172_T1010	KELLY BRANCH BIG RUN	_	3 3		+	+ + +	-	-		+	++	+	+ + +					
OHIO TRIBUTARIES	CLARK CO	51401010702	INN0172_T1010A	THOMAS BRANCH	_	3 3			1 1 1												
OHIO TRIBUTARIES	CLARK CO	51401010702	INN0172_T1010B	INLET TO DEAM LAKE	_	3 3															
OHIO TRIBUTARIES	CLARK CO	51401010702	INN0172_T1010C	INLET TO DEAM LAKE	_	3 3			+				\vdash			+					
OHIO TRIBUTARIES OHIO TRIBUTARIES	CLARK CO CLARK CO	51401010702 51401010702	INN0172_T1010D INN0172_T1010E	INLET TO DEAM LAKE INLET TO DEAM LAKE	_	3 3		+	+ + +	+	-	 	+	++	+	+ + +	 	+ +			
OHIO TRIBUTARIES	CLARK CO	51401010702	INN0172_T1010L	BIG RUN	_	3 3		+	+ + +	\dashv			+	++	\dashv	 		+ +			
OHIO TRIBUTARIES	CLARK CO	51401010703	INN0173_01	MUDDY FORK	2	3 3															
OHIO TRIBUTARIES	CLARK CO	51401010703	INN0173_02	MUDDY FORK	_	3 3			\bot				$\perp \perp$	\perp							
OHIO TRIBUTARIES OHIO TRIBUTARIES	CLARK CO CLARK CO	51401010805 51401010703	INN0173_03 INN0173 T1001	MUDDY FORK MUDDY FORK - UNNAMED TRIBUTARY	_	5A 2		-	+ + +			5A	+ +	5A	-						
OHIO TRIBUTARIES	CLARK CO	51401010703	INN0173_T1001	TURKEY RUN	_	3 3		+	+ + +		-		+ +	++	_						
OHIO TRIBUTARIES	CLARK CO	51401010703	INN0173_T1003	MUDDY FORK - UNNAMED TRIBUTARY	_	3 3															
OHIO TRIBUTARIES	CLARK CO	51401010703	INN0173_T1004	MUDDY FORK - UNNAMED TRIBUTARY	_	3 3															
OHIO TRIBUTARIES	CLARK CO	51401010703	INN0173_T1005	MUDDY FORK - UNNAMED TRIBUTARY	_	3 3		-	+		-		+	\perp	_						
OHIO TRIBUTARIES OHIO TRIBUTARIES	WASHINGTON CO CLARK CO	51401040703 51401010703	INN0173_T1005A INN0173_T1006	HIGHLAND CREEK - UNNAMED TRIBUTARY ANSON BRANCH	_	3 3		+	+ + +	-	-		+		-	 					
OHIO TRIBUTARIES	CLARK CO	51401010703	INN0173_T1007A	MUDDY FORK - UNNAMED TRIBUTARY	_	3 3		+	+ + +						+						
OHIO TRIBUTARIES	CLARK CO	51401010703	INN0173_T1008	MUDDY FORK - UNNAMED TRIBUTARY	3	3 3															
OHIO TRIBUTARIES	CLARK CO	51401010703	INN0173_T1009	ELK RUN		3 3			\bot				$\perp \perp$		_						
OHIO TRIBUTARIES OHIO TRIBUTARIES	CLARK CO CLARK CO	51401010801 51401010801	INN0181_01 INN0181_02	MILLER FORK MILLER FORK	_	5A 3		-	+ + +		5A 5A	5A 5A		5A 5A	_						
OHIO TRIBUTARIES	CLARK CO	51401010801	INN0181_02	MILLER FORK		5A 3		+	+ + +		5A	5A 5A		5A .	_						
OHIO TRIBUTARIES	CLARK CO	51401010801	INN0181_04	MILLER FORK	_	5A 3					5A	5A		5A							
OHIO TRIBUTARIES	CLARK CO	51401010801	INN0181_T1001	MILL BRANCH		3 3			\bot		5A			5A							
OHIO TRIBUTARIES OHIO TRIBUTARIES	CLARK CO	51401010801	INN0181_T1002 INN0181_T1003	MILLER FORK - UNNAMED TIRBUTARY		3 3		-	+ + +		5A		+ +	5A	-						
OHIO TRIBUTARIES	CLARK CO	51401010801	INN0181_T1003	WOLF RUN	3	3 3		+	+ + +		JA.			JA	_						
OHIO TRIBUTARIES	CLARK CO	51401010801	INN0181_T1005	WOLF RUN	3	3 3			1 1 1												
OHIO TRIBUTARIES	CLARK CO	51401010801	INN0181_T1006	RAIN RUN	_	3 3															
OHIO TRIBUTARIES	CLARK CO	51401010801	INN0181_T1007	CANEY FORK	_	3 3			+				-	FA							
OHIO TRIBUTARIES OHIO TRIBUTARIES	CLARK CO CLARK CO	51401010801 51401010801	INN0181_T1008 INN0181_T1009	LODGE CREEK GUERNSEY CREEK		3 3		+	+ + +	+	5A 5A	 		5A 5A	+	+ + +	 	+ +			
OHIO TRIBUTARIES	CLARK CO	51401010801	INN0181_T1010	LODGE CREEK	_	3 3					5A			5A							
OHIO TRIBUTARIES	CLARK CO	51401010801	INN0181_T1011	MILLER FORK		3 3								\Box							
OHIO TRIBUTARIES	CLARK CO	51401010802	INN0182_01	SILVER CREEK	_	3 3		_	+	_	_	\vdash	\vdash	++	+		\vdash	+			
OHIO TRIBUTARIES OHIO TRIBUTARIES	CLARK CO CLARK CO	51401010802 51401010802	INN0182_02 INN0182 T1001	SILVER CREEK SILVER CREEK - UNNAMED TRIBUTARY	_	3 3		_	+ + +	+		 	+	++	+	 	 	+ +			
OHIO TRIBUTARIES	CLARK CO	51401010802		SILVER CREEK - UNNAMED TRIBUTARY	_	3 3		+	+ + +	\dashv			+	++	+	1 1		+ +			
OHIO TRIBUTARIES	CLARK CO	51401010802	INN0182_T1003	CLEGG CREEK	_	3 3															
OHIO TRIBUTARIES	CLARK CO	51401010802		SILVER CREEK - UNNAMED TRIBUTARY	_	3 3		_	+++	_	_	FA	++	-		+		+			
OHIO TRIBUTARIES OHIO TRIBUTARIES	CLARK CO CLARK CO	51401010803 51401010803	INN0183_01 INN0183 T1001	BLUE LICK CREEK LEFT BRANCH BLUE LICK CREEK	_	5A 3		+	+	+		5A 5A	++	5A	+	+ + +	 	+	+		
OHIO TRIBUTARIES	CLARK CO	51401010803	INN0183_T1001	RIGHT BRANCH BLUE LICK CREEK		5A 3		+	+ + +	-+		5A	++	++	+	 	 	+ +			
OHIO TRIBUTARIES	CLARK CO	51401010803	INN0183_T1003	BARTLE KNOB RUN	3	5A 3						5A									
OHIO TRIBUTARIES	CLARK CO	51401010803	INN0183_T1004	STICKY BRANCH	_	5A 3			+			5A	$\perp \perp$	\bot	\perp	+	$oxed{\Box}$	\perp			
OHIO TRIBUTARIES OHIO TRIBUTARIES	CLARK CO CLARK CO	51401010803 51401010804	INN0183_T1005 INN0184 01	BOWERY CREEK SINKING FORK	_	5A 3		+	+++	+	-	5A 5A	++	++	+	+ + -		+			
OHIO TRIBUTARIES	CLARK CO	51401010804	INN0184_01 INN0184 02	SINKING FORK	_	3 3		+	+ + +	+	_	JA	++	++	+	+ + +	 	++-			
OHIO TRIBUTARIES	CLARK CO	51401010804	INN0184_T1001	SINKING FORK - UNNAMED TRIBUTARY		3 3															
OHIO TRIBUTARIES	CLARK CO	51401010804	INN0184_T1002	SUGAR RUN	_	5A 3				\Box		5A		5A					\Box		
OHIO TRIBUTARIES	CLARK CO	51401010804	INN0184_T1003	CARR PEYTON BRANCH	_	3 3		_	+	_	_	\vdash	++	+	-		$\vdash \vdash$	+			
OHIO TRIBUTARIES OHIO TRIBUTARIES	CLARK CO CLARK CO	51401010804 51401010804	INN0184_T1004 INN0184_T1005	SINKING FORK - UNNAMED TRIBUTARY SINKING FORK - UNNAMED TRIBUTARY	_	3 3		+	+ + +	+	-		++	++	+	+ + +	 	++-			
OHIO TRIBUTARIES			INN0185_01		_	5A 2						5A		5A							

BASIN	COUNTY	HYDROLOGIC UNIT CODE	ASSESSMENT UNIT ID	ASSESSMENT UNIT NAME		strength of	A Jan Jan Jan Jan Jan Jan Jan Jan Jan Jan	THOM SE	South White Ser			Seleta /		COMM STICOMM STICOMM		STEP ST	te dan se la	20 AND	in les literes de	St. Life Life St. Co.
					1	8 48 /	451 478)	MG	Price Price	08, 40,	\ \\\\\\\\\\\\\\\\\\\\\\\\\\\\\\\\\\\\	[ki] .	HELL MAY MIC	12/	40/ 10/ 10/ 4	<u> </u>	//		/////	
OHIO TRIBUTARIES OHIO TRIBUTARIES	CLARK CO CLARK CO	51401010805 51401010805	INN0185_02 INN0185_03	SILVER CREEK SILVER CREEK	_	5A 2	2	-	+	+	5A 5A		5A							
OHIO TRIBUTARIES	CLARK CO	51401010805	INN0185_03	SILVER CREEK	_	3 3	3		+ + +	1 1	JA	-	JA		+ + +		+ + -			
OHIO TRIBUTARIES	CLARK CO	51401010805	INN0185_T1002	SILVER CREEK - UNNAMED TRIBUTARY	_	3 3	3													
OHIO TRIBUTARIES	CLARK CO	51401010805	_	SILVER CREEK - UNNAMED TRIBUTARY		2 3							5A							
OHIO TRIBUTARIES	CLARK CO	51401010805	INN0185_T1004	SILVER CREEK	_	3 3		_	+ + + -	+	-	_	5A				+ + -			
OHIO TRIBUTARIES OHIO TRIBUTARIES	CLARK CO CLARK CO	51401010805 51401010805	INN0185_T1005 INN0185_T1006A	SILVER CREEK - UNNAMED TRIBUTARY CAMP RUN	_	3 3		-		+ +		-								
OHIO TRIBUTARIES	CLARK CO	51401010805	INN0185_T1007	PLEASANT RUN	_	3 3				1 1										
OHIO TRIBUTARIES	CLARK CO	51401010805	INN0185_T1008	PLEASANT RUN	3	3 3	3													
OHIO TRIBUTARIES	CLARK CO	51401010806	INN0186_01	SILVER CREEK	_	5A 2				\perp	5A	_	\perp							
OHIO TRIBUTARIES	CLARK CO CLARK CO	51401010806 51401010806	INN0186_02 INN0186_03	SILVER CREEK SILVER CREEK	_	5A 2		-		+	5A 5A	_	+	_			1 1			
OHIO TRIBUTARIES OHIO TRIBUTARIES	CLARK CO	51401010806	INN0186_03	SILVER CREEK	_	5A 2		+	+ + +	+	5A		+ + +	_	+ + +		+ + -			
OHIO TRIBUTARIES	CLARK CO	51401010806	INN0186_05	SILVER CREEK	_	5A 2			 	++	5A		 		1 1 1					
OHIO TRIBUTARIES	CLARK CO	51401010806	INN0186_06	SILVER CREEK		5A 2					5A		5A							
OHIO TRIBUTARIES	CLARK CO	51401010806	INN0186_07	SILVER CREEK	_	2 5			+	+	-		+		5B			$oxed{\Box}$	\bot	
OHIO TRIBUTARIES	FLOYD CO CLARK CO	51401010806	INN0186_08	SILVER CREEK SILVER CREEK - UNNAMED TRIBUTARY	_	3 3	В	-		+		_	+	_	5B		1 1			
OHIO TRIBUTARIES OHIO TRIBUTARIES	CLARK CO	51401010806 51401010806	INN0186_T1001 INN0186 T1002	LICK RUN	_	3 3	3	+		+ +		_	+ + +		+ + +					
OHIO TRIBUTARIES	CLARK CO	51401010806	INN0186_T1003	LICK RUN - UNNAMED TRIBUTARY	_	3 3				1 1										
OHIO TRIBUTARIES	CLARK CO	51401010806	INN0186_T1004	SILVER CREEK - UNNAMED TRIBUTARY		3 3	3													
OHIO TRIBUTARIES	CLARK CO	51401010806	INN0186_T1005	PLUM RUN	_	3 2	2					_								
OHIO TRIBUTARIES OHIO TRIBUTARIES	CLARK CO FLOYD CO	51401010806 51401010806	INN0186_T1006 INN0186_T1007	JACOBS CREEK	_	3 2		-		+ +		-					-			
OHIO TRIBUTARIES	FLOYD CO	51401010806	INN0186_T1007	JACOBS CREEK	_	3 3		-	+ + +	+					+ + +		+ +			
OHIO TRIBUTARIES	FLOYD CO	51401010806	INN0186_T1009	JACOBS CREEK		3 3				1 1										
OHIO TRIBUTARIES	FLOYD CO	51401010806	INN0186_T1010	LEWIS BRANCH	_	3 3	3													
OHIO TRIBUTARIES	FLOYD CO	51401010806	INN0186_T1011	CHAPEL BRANCH	_	3 3						_								
OHIO TRIBUTARIES OHIO TRIBUTARIES	FLOYD CO FLOYD CO	51401010806 51401010806	INN0186_T1012 INN0186_T1013	BALD KNOB CREEK SLATE RUN		3 3		-		+ +		-					-			
OHIO TRIBUTARIES	FLOYD CO	51401010806	INN0186_T1013	BLACKISTON RUN	_	3 3		-	+ + +	+					+ + +		+ +			
OHIO TRIBUTARIES	FLOYD CO	51401010806	INN0186_T1015	BLACKISTON RUN	_	3 3				1 1										
OHIO TRIBUTARIES	FLOYD CO	51401010806	INN0186_T1016A	BLACKISTON RUN - UNNAMED TRIBUTARY	_	3 3														
OHIO TRIBUTARIES	FLOYD CO	51401010904	INN0194_01	FALL RUN	_	3 3		_	+	+		_								
OHIO TRIBUTARIES OHIO TRIBUTARIES	FLOYD CO FLOYD CO	51401010904 51401010904	INN0194_02 INN0194_03	FALL RUN FALL RUN	_	3 3		-	+ + + -	+	-	_			+ + +		+ + -			
OHIO TRIBUTARIES	CLARK CO	51401010904	INN0194_03	MILL CREEK		3 3		1	+ + + +	1 1										
OHIO TRIBUTARIES	FLOYD CO	51401010904	INN0194_T1002	FALLING RUN	3	5A 3	3				5A									
OHIO TRIBUTARIES	FLOYD CO	51401010806	INN0194_T1003	FALL RUN - UNNAMED TRIBUTARY		3 3														
OHIO TRIBUTARIES	FLOYD CO	51401010904	INN0194_T1004	MIDDLE CREEK	_	3 3		_		+		_					+ + -			
OHIO TRIBUTARIES OHIO TRIBUTARIES	FLOYD CO FLOYD CO	51401010904 51401010904	INN0194_T1005 INN0194_T1006	VINCENNES RUN FRENCH CREEK		3 3		+	+ + +	+ +		-			+ + +		+ +			
OHIO TRIBUTARIES	FLOYD CO	51401010904	INN0194_T1007	MIDDLE CREEK		3 3		+	+ + +	++	++		+ + +	-	1 1		+ +	\vdash	 	
OHIO TRIBUTARIES	HARRISON CO	51401010904	INN0194_T1007A	OHIO RIVER - UNNAMED TRIBUTARY	3	3 3	3													
OHIO TRIBUTARIES	HARRISON CO	51401010904	INN0194_T1008A	OHIO RIVER - UNNAMED TRIBUTARY	_	3 3			+	+	-		+		+			igspace	\bot	
OHIO TRIBUTARIES OHIO TRIBUTARIES	HARRISON CO HARRISON CO	51401010904 51401010904	INN0194_T1009A INN0194_T1010	OHIO RIVER - UNNAMED TRIBUTARY OHIO RIVER - UNNAMED TRIBUTARY	_	3 3		+	+ + -	++	+	_	+++	_	+ + -		++	\vdash	- 	
OHIO TRIBUTARIES	HARRISON CO	51401010904	INN0194_T1010	OHIO RIVER - UNNAMED TRIBUTARY	_	3 3		+	+ + +	+ +	++		+ + +		+ + +		+	+ +		
OHIO TRIBUTARIES	HARRISON CO	51401010904	INN0194_T1012A	EVERSOLE CREEK	_	3 3		╧												
OHIO TRIBUTARIES	HARRISON CO	51401010904	INN0194_T1013A	FOURMILE CREEK	_	3 3														
OHIO TRIBUTARIES	HARRISON CO	51401010904	INN0194_T1014A	FOURMILE CREEK	_	3 3		_					+							
OHIO TRIBUTARIES OHIO TRIBUTARIES	HARRISON CO HARRISON CO	51401010904 51401010904	INN0194_T1015 INN0194_T1016	FOURMILE CREEK - UNNAMED TRIBUTARY MACAULEY CREEK	_	3 3		+	+ + +	++	+	_	+++	_	+ + -		++	\vdash	- 	
OHIO TRIBUTARIES	HARRISON CO	51401010905	INN0195 01	KNOB CREEK		3 3		+		+ +			+ + +							
OHIO TRIBUTARIES	HARRISON CO	51401010905	INN0195_02	KNOB CREEK	_	3 3		丄												
OHIO TRIBUTARIES	HARRISON CO	51401010905	INN0195_03	KNOB CREEK	_	3 3			\bot \bot \bot	$+$ \top	\Box				\bot \bot \bot			$oxed{\Box}$		
OHIO TRIBUTARIES	HARRISON CO	51401010905	INN0195_T1001	KNOB CREEK - UNNAMED TRIBUTARY VNOR CREEK - LINNAMED TRIBUTARY (RECOVERINGE)	_	3 3		+	+++	++	\dashv	_	+ + +	_	+ + +		+ +	+	++++	
OHIO TRIBUTARIES OHIO TRIBUTARIES	HARRISON CO HARRISON CO	51401010905 51401010905	INN0195_T1002 INN0195_T1003	KNOB CREEK - UNNAMED TRIBUTARY (BROCK RIDGE) KNOB CREEK - UNNAMED TRIBUTARY	_	3 3		+	+ + +	+ +	++	+	+ + +	_	+ + +		+ +	+		
OHIO TRIBUTARIES	HARRISON CO	51401010905	INN0195_T1004	KNOB CREEK - UNNAMED TRIBUTARY	_	3 3		+	+ + +	+ +	++	+	+ + +	_	1 1 1		+ +		 	
OHIO TRIBUTARIES			INN01EB_T1002A		_	3 3														
OHIO TRIBUTARIES			INN01EB_T1002B			3 3				\bot \bot								\Box		
OHIO TRIBUTARIES	CLARK CO	5140101130050	INN01P1001_00	DEAM LAKE	_	3 3		+	+ + + -	++	\dashv		+				+	\vdash		
OHIO TRIBUTARIES OHIO TRIBUTARIES	JEFFERSON CO FLOYD CO	5140101030080 5140101150070	INN01P1004_00 INN01P1005 00	JEFFERSON LAKE ARROWHEAD LAKE	_	3 3		+	+ + +	+ +	++	+	+ + +	_	+ + +		+ +	+		
OHIO INIBUTARIES	וינטוט כט	2140101130070	IIAIA01L1002_00	ANNOWHEAD LAKE	3	3 3	,			1 1										

OHIO TRIBUTARIES OHIO TRIBUTARIES OHIO TRIBUTARIES OHIO TRIBUTARIES OHIO TRIBUTARIES	CLARK CO CLARK CO CLARK CO				P.		st of of	SHIC WATE	the sight	Serie Chi		9041 2010 2010 2010 2010	\$0140 \$0140 \$0140	ekit ik	Strain Markey	Signal Signal	WIRELIE	N. WEGGER	s / isul		ONE!	THE STATE OF THE S	STATE STATE OF THE	357
OHIO TRIBUTARIES OHIO TRIBUTARIES		5140101140150	_	SILVER LAKE	3	3	3							+		-	+							\perp
OHIO TRIBUTARIES		5140101080010 5140101080010	INN01P1007_00 INN01P1008 00	JACK PINE LAKE	3	3	3			+				+		+ +	+ +			+ +				
	CLARK CO	5140101140080	INN01P1009_00	SHADY HOLLOW LAKE		3	3			1 1				+ +										
	CLARK CO	5140101140040	INN01P1010_00	SCHLAMM LAKE	3	3	3																	
OHIO TRIBUTARIES	CLARK CO	5140101140040	INN01P1011_00	FRANKE LAKE	3	3	3																	
OHIO TRIBUTARIES	CLARK CO	5140101140010	INN01P1012_00	BIG BASS LAKE	3	3	3							+		\vdash	+							
OHIO TRIBUTARIES OHIO TRIBUTARIES	CLARK CO CLARK CO	5140101130010 5140101130010	INN01P1013_00 INN01P1014 00	MUDDY FORK LAKE NO. 1 MUDDY FORK LAKE NO. 2	3	3	3	\vdash	-	+	-	-		+		+	+	-		+ +				
OHIO TRIBUTARIES	CLARK CO	5140101130010	INN01P1014_00	MUDDY FORK LAKE NO. 3	3	3	3							+ +										
OHIO TRIBUTARIES	CLARK CO	5140101130040	INN01P1016_00	MONEY HOLLOW LAKE	3	3	3																	
OHIO TRIBUTARIES	CLARK CO	5140101130060	INN01P1017_00	HIDE-AWAY LAKE	3	3	3																	
OHIO TRIBUTARIES	FLOYD CO	5140101140170	INN01P1018_00	BILLS LAKES	3	3	3					_												
OHIO TRIBUTARIES OHIO TRIBUTARIES	CLARK CO RIPLEY CO	5140101130060 5140101030010	INN01P1019_00 INN01P1020 00	SILVER CREEK CONSERVATION CLUB LAKE JAMES SPEER LAKE	3	3	3	\vdash	-	+	-	-	-	+		+ +	+	-		+ +				
OHIO TRIBUTARIES	RIPLEY CO	5140101030010	INN01P1020_00	WOOD LAKE	3		3		-		-	-		+		+ +	+++							
OHIO TRIBUTARIES	JEFFERSON CO	5140101040060	INN01P1022_00	IND-KY ELECTRIC CORP. TAILINGS POND	3	3	-			\dashv							+							
OHIO TRIBUTARIES	CLARK CO	5140101140080	INN01P1023_00	JAMES COVERT LAKE	3	3	3																	
OHIO TRIBUTARIES	CLARK CO	5140101130040	INN01P1024_00	MUDDY FORK LAKE NO. 5		3				\bot				\perp		\bot	+	-						
OHIO TRIBUTARIES	CLARK CO	5140101130040	INN01P1025_00	JAMES HAAS LAKE SKI STARLITE LAKE NO. 1	3	3	3		_	_		_		+		 	+ +	-		+ +				
OHIO TRIBUTARIES OHIO TRIBUTARIES	CLARK CO CLARK CO	5140101130060 5140101130060	INN01P1026_00 INN01P1027 00	SKI STARLITE LAKE NO. 2	3		3							+										+
OHIO TRIBUTARIES	FLOYD CO	5140101150070	INN01P1028_00	PLEASANT VALLEY YOUTH CAMP LAKE	3		3					1												
OHIO TRIBUTARIES	SWITZERLAND CO	5140101030090	INN01P1029_00	NEW NORTH LAKE	3	3	3																	
OHIO TRIBUTARIES	CLARK CO	5140101140040	INN01P1038_00	OAK LAKE		-	3																	
OHIO TRIBUTARIES	LIARRICONICO	F1401040101	INN0411_03	MOCOLIITO CDEEK	3	2	3				-	-				\vdash	+							
OHIO TRIBUTARIES OHIO TRIBUTARIES	HARRISON CO HARRISON CO	51401040101 51401040101	INN0411_04 INN0411_05	MOSQUITO CREEK MOSQUITO CREEK		3	3			+						 	+ +							+
OHIO TRIBUTARIES	HARRISON CO	51401040101	INN0411_T1001	WEST BRANCH MOSQUITO CREEK		3	3					1												
OHIO TRIBUTARIES	HARRISON CO	51401040101	INN0411_T1001A	MOSQUITO CREEK - UNNAMED TRIBUTARY	3	3	3																	
OHIO TRIBUTARIES	HARRISON CO	51401040101	INN0411_T1002	WEST BRANCH MOSQUITO CREEK		3	3					_												
OHIO TRIBUTARIES OHIO TRIBUTARIES	HARRISON CO HARRISON CO	51401040101 51401040101	INN0411_T1002A INN0411_T1003	WEST BRANCH MOSQUITO CREEK WEST BRANCH MOSQUITO CREEK - UNNAMED TRIBUTARY	3	3	3		-		-	-				+ +	+++							
OHIO TRIBUTARIES	HARRISON CO	51401040101	INN0411_11003	WEST BRANCH MOSQUITO CREEK - UNNAMED TRIBUTARY	3	3	3										+ +							_
OHIO TRIBUTARIES	HARRISON CO	51401040101	INN0411_T1004B	WEST BRANCH MOSQUITO CREEK - UNNAMED TRIBUTARY	3	3	3																	
OHIO TRIBUTARIES	HARRISON CO	51401040101	INN0411_T1005	LITTLE MOSQUITO CREEK	3	3	3																	
OHIO TRIBUTARIES OHIO TRIBUTARIES	HARRISON CO HARRISON CO	51401040102 51401040102	INN0412_01 INN0412_T1001A	OHIO RIVER - UNNAMED TRIBUTARY	3	3	3				-			+		\vdash	+							
OHIO TRIBUTARIES	HARRISON CO	51401040102	INN0412_T1001A	OHIO RIVER - UNNAMED TRIBUTARY OHIO RIVER - UNNAMED TRIBUTARY	3	3	3		-		_	-		+		+ +	+++							+
OHIO TRIBUTARIES	HARRISON CO	51401040102	INN0412_T1003	OHIO RIVER - UNNAMED TRIBUTARY	3		3					1												
OHIO TRIBUTARIES	HARRISON CO	51401040107	INN0417_01	OHIO RIVER - UNNAMED TRIBUTARY		3																		
OHIO TRIBUTARIES	HARRISON CO	51401040107	INN0417_T1001A	OHIO RIVER - UNNAMED TRIBUTARY		3						_				\vdash	\perp							
OHIO TRIBUTARIES OHIO TRIBUTARIES	HARRISON CO HARRISON CO	51401040102 51401040102	INN0417_T1002A INN0417_T1003A	OHIO RIVER - UNNAMED TRIBUTARY OHIO RIVER - UNNAMED TRIBUTARY		3			-		-	-				+ +	+++							
OHIO TRIBUTARIES	HARRISON CO	51401040102	INN0417_T1003A	BIG RUN		3		\vdash		++		+	 	+		 	+ +	++		+ + -	 			+
OHIO TRIBUTARIES	HARRISON CO	51401040102	INN0417_T1005A	OHIO RIVER - UNNAMED TRIBUTARY	3	3	3																	
OHIO TRIBUTARIES	HARRISON CO	51401040201	INN0421_01	BUCK CREEK		3		\Box		$+$ $\overline{-}$			$\vdash \vdash$	\perp		$+$ Γ	$+$ \Box	\dashv			igsquare			\perp
OHIO TRIBUTARIES OHIO TRIBUTARIES	HARRISON CO HARRISON CO	51401040201 51401040201	INN0421_02 INN0421_03A	BUCK CREEK MIDDLE FORK BUCK CREEK		3		\vdash		+		+	\vdash	+		+	+	\dashv				- - 		
OHIO TRIBUTARIES	HARRISON CO	51401040201	INN0421_03A INN0421_04A	MIDDLE FORK BUCK CREEK MIDDLE FORK BUCK CREEK		3		\vdash	-+	+	-+	+	\vdash	+		\vdash	+	\dashv	_		+	+++		
OHIO TRIBUTARIES	HARRISON CO	51401040201	INN0421_04B	MIDDLE FORK BUCK CREEK		3				1 1							1 1							
OHIO TRIBUTARIES	HARRISON CO	51401040201	INN0421_05	MIDDLE FORK BUCK CREEK		3																		
OHIO TRIBUTARIES	FLOYD CO	51401040201	INN0421_T1001	BUCK CREEK - UNNAMED TRIBUTARY		3		\vdash		\dashv		_	\vdash	+		+-	+	\dashv		+	\vdash			\perp
OHIO TRIBUTARIES OHIO TRIBUTARIES	FLOYD CO HARRISON CO	51401040201 51401040201	INN0421_T1002 INN0421_T1003	BUCK CREEK - UNNAMED TRIBUTARY BLACK CREEK		3	_	\vdash		+		+	\vdash	+		\vdash	+	\dashv		+	\vdash			
OHIO TRIBUTARIES	HARRISON CO	51401040201	INN0421_T1003	BUCK CREEK - UNNAMED TRIBUTARY		3		\vdash		++		+	 	+		 	++	++		+ + -	 			+
OHIO TRIBUTARIES	HARRISON CO	51401040201	INN0421_T1005	UNION CREEK		3																		
OHIO TRIBUTARIES	HARRISON CO	51401040201	INN0421_T1006A	SPRING MILLS LAKE - UNNAMED INLET		3																		
OHIO TRIBUTARIES	HARRISON CO	51401040202	INN0422_01	SOUTH FORK BUCK CREEK		3		\vdash		+		_	\vdash	+		+	+	-		+ + -	-			+
OHIO TRIBUTARIES OHIO TRIBUTARIES	HARRISON CO HARRISON CO	51401040202 51401040202	INN0422_01A INN0422_02	SOUTH FORK BUCK CREEK - UNNAMED TRIBUTARY SOUTH FORK BUCK CREEK		3		\vdash	_	+	_		 	+		 	+			+ + -	+ +			+
OHIO TRIBUTARIES	HARRISON CO	51401040202	INN0422_02 INN0422_T1001	SANDY BRANCH		3		\vdash		++				+		 	+ +	++		+ + -	t			+
OHIO TRIBUTARIES	HARRISON CO	51401040202	INN0422_T1002	BUCK CREEK - UNNAMED TRIBUTARY		3																		
OHIO TRIBUTARIES	HARRISON CO	51401040204	INN0423_01A	BUCK CREEK - UNNAMED TRIBUTARY		3		\Box		$+$ $\overline{-}$			$\vdash \vdash$	\perp		$+$ Γ	$+$ \Box	\dashv			igsquare			
OHIO TRIBUTARIES OHIO TRIBUTARIES	HARRISON CO HARRISON CO	51401040204 51401040204	INN0424_01 INN0424_T1001A	BUCK CREEK - UNNAMED TRIBUTARY BUCK CREEK - UNNAMED TRIBUTARY		3		\vdash		+		+	 	+		+	+	\dashv		+ + -	\vdash			+

BASIN	COUNTY	HYDROLOGIC UNIT CODE	ASSESSMENT UNIT ID	ASSESSMENT UNIT NAME	/	durie Jr.	St. Long.	Superior Superior	ist supply	garlandig				nuit, nuit,	10 0 0 0 0 0 0 0 0 0 0 0 0 0 0 0 0 0 0	MATERIAL STREET	HE ST ST ST ST ST ST ST ST ST ST ST ST ST			OF PAR	A STATE OF S	St. 12 July 10 15 July	şdited
OHIO TRIBUTARIES	HARRISON CO	51401040204	_	MAYS BRANCH	3	3	3																
OHIO TRIBUTARIES	HARRISON CO HARRISON CO	51401040204	INN0424_T1002B INN0424_T1003A	MAYS BRANCH	3	3	3	-			+ +				+++	-							+
OHIO TRIBUTARIES OHIO TRIBUTARIES	HARRISON CO	51401040204 51401040204	INN0424_T1003A INN0424_T1004A	BUCK CREEK - UNNAMED TRIBUTARY BUCK CREEK - UNNAMED TRIBUTARY	_	3	3			+ +	+ +				+++	+							+
OHIO TRIBUTARIES	HARRISON CO	51401040205	INN0425_01	BUCK CREEK	2	2	2				1 1												
OHIO TRIBUTARIES	HARRISON CO	51401040205	INN0425_02	BUCK CREEK	5A	5A	2					5A		5A									
OHIO TRIBUTARIES	HARRISON CO	51401040205	INN0425_03	BUCK CREEK	5A		2					5A		5A									
OHIO TRIBUTARIES	HARRISON CO	51401040205	INN0425_T1001A	BUCK CREEK - UNNAMED TRIBUTARY	2	2	3																
OHIO TRIBUTARIES	HARRISON CO	51401040205	INN0425_T1002A	BUCK CREEK - UNNAMED TRIBUTARY	3	3	3	-			+				+	_				+			+
OHIO TRIBUTARIES OHIO TRIBUTARIES	FLOYD CO FLOYD CO	51401040301 51401040301	INN0431_01 INN0431_02	INDIAN CREEK INDIAN CREEK	5A 5A	3 5A	3			+ +	+	5A		5A 5A	+++	5A				+			+
OHIO TRIBUTARIES	FLOYD CO	51401040301	INN0431_02	INDIAN CREEK	5A	5A	3				+ +	5A		5A		5A			+ +				+
OHIO TRIBUTARIES	FLOYD CO	51401040301	INN0431 04	INDIAN CREEK	5A		3					5A		5A		5A							
OHIO TRIBUTARIES	CLARK CO	51401040301	INN0431_T1001	INDIAN CREEK - UNNAMED TRIBUTARY	3	3	3																
OHIO TRIBUTARIES	CLARK CO	51401040301	INN0431_T1002	INDIAN CREEK - UNNAMED TRIBUTARY	3	3	3				\bot \Box			$\perp \top$	$\perp \Box$								
OHIO TRIBUTARIES	CLARK CO	51401040301	INN0431_T1003	INDIAN CREEK - UNNAMED TRIBUTARY	3	-	3			\perp	1			+ $+$	\bot	\perp	$\sqcup \sqcup \Box$		\perp	$oldsymbol{\perp}$	-		\perp
OHIO TRIBUTARIES	CLARK CO	51401040301	INN0431_T1004	INDIAN CREEK - UNNAMED TRIBUTARY	3		3	\vdash		+	+			++	+	-	\vdash		+	+			+
OHIO TRIBUTARIES OHIO TRIBUTARIES	CLARK CO CLARK CO	51401040301 51401040301	INN0431_T1005 INN0431 T1006	INDIAN CREEK - UNNAMED TRIBUTARY		3	3				+			+ +	+++	-			+ +				+
OHIO TRIBUTARIES	CLARK CO	5140104080010	INN0431_T1006	INDIAN CREEK - UNNAMED TRIBUTARY LITTLE INDIAN CREEK		3				++-	+	_	 	++	++	+	++	_	+	+	- -		+
OHIO TRIBUTARIES			INN0431_T1008		3		3																
OHIO TRIBUTARIES	FLOYD CO	51401040301	INN0431_T1009	LITTLE INDIAN CREEK	3	3	3																
OHIO TRIBUTARIES	FLOYD CO	51401040301	INN0431_T1010	JAMES BRANCH	3	3	3																
OHIO TRIBUTARIES	FLOYD CO	51401040301	INN0431_T1011	INDIAN CREEK - UNNAMED TRIBUTARY	3		3																
OHIO TRIBUTARIES	FLOYD CO	51401040301	INN0431_T1012	INDIAN CREEK - UNNAMED TRIBUTARY	_	-	3				\perp				\perp								
OHIO TRIBUTARIES	FLOYD CO	51401040301	INN0431_T1013	INDIAN CREEK - UNNAMED TRIBUTARY	3	3	3				+			_	-	_				+			+
OHIO TRIBUTARIES OHIO TRIBUTARIES	FLOYD CO FLOYD CO	51401040301 51401040301	INN0431_T1014 INN0431 T1015	INDIAN CREEK - UNNAMED TRIBUTARY INDIAN CREEK - UNNAMED TRIBTUARY	3	3	3				+			+ +	+++	-			+ +				+
OHIO TRIBUTARIES	FLOYD CO	51401040301	INN0431_11013	LITTLE INDIAN CREEK		3	3				+ +				+	+			+ +				+
OHIO TRIBUTARIES	FLOYD CO	51401040302	INN0432_02	LITTLE INDIAN CREEK	2	3	3																
OHIO TRIBUTARIES	FLOYD CO	51401040302	INN0432_03	LITTLE INDIAN CREEK	2	3	3																
OHIO TRIBUTARIES	FLOYD CO	51401040302	INN0432_04	LITTLE INDIAN CREEK	2	3	3																
OHIO TRIBUTARIES	FLOYD CO	51401040302	INN0432_05	LITTLE INDIAN CREEK	2	3	3									_							+
OHIO TRIBUTARIES OHIO TRIBUTARIES	FLOYD CO FLOYD CO	51401040302 51401040302	INN0432_06 INN0432_07	LITTLE INDIAN CREEK LITTLE INDIAN CREEK	3	3	3				+ +				+++	-							+
OHIO TRIBUTARIES	FLOYD CO	51401040302	INN0432_07	LITTLE INDIAN CREEK	3	3	3				+			+++	+++				+ +				+
OHIO TRIBUTARIES	FLOYD CO	51401040302	INN0432_00	LITTLE INDIAN CREEK		3	3																+
OHIO TRIBUTARIES	FLOYD CO	51401040302	INN0432_T1002	ATKINS RUN	3	3	3																
OHIO TRIBUTARIES	FLOYD CO	51401040302	INN0432_T1003	CROOKED RUN	3	3	3																
OHIO TRIBUTARIES	FLOYD CO	51401040302	INN0432_T1004	LITTLE INDIAN CREEK - UNNAMED TRIBUTARY	3	-	3																
OHIO TRIBUTARIES	FLOYD CO	51401040302	_	FLOYDS KNOBS LAKE OUTLET	_	3																	+
OHIO TRIBUTARIES OHIO TRIBUTARIES	FLOYD CO FLOYD CO	51401040302 51401040302		LITTLE INDIAN CREEK - UNNAMED TRIBUTARY LITTLE INDIAN CREEK - UNNAMED TRIBUTARY	_	3					+			+	+++	_				+			+
OHIO TRIBUTARIES	FLOYD CO	51401040302	_	LITTLE INDIAN CREEK - UNNAMED TRIBUTARY	_	3				++-	+			++	++	_	\vdash	_	++-	+	- -		+
OHIO TRIBUTARIES	FLOYD CO	51401040302	_	LITTLE INDIAN CREEK - UNNAMED TRIBUTARY		3				+	+ +			++	+				+ +	1 1			+ 1
OHIO TRIBUTARIES	FLOYD CO	51401040302	INN0432_T1010	LITTLE INDIAN CREEK - UNNAMED TRIBUTARY	3	3	3																
OHIO TRIBUTARIES	FLOYD CO	51401040302	INN0432_T1011	LITTLE INDIAN CREEK - UNNAMED TRIBUTARY	_	3				$\perp \perp \perp$	$\perp \Box$			$\perp \top$	\bot \bot \bot								
OHIO TRIBUTARIES	FLOYD CO	51401040302	INN0432_T1012	YELLOW FORK	_	3				\bot	+			++	+	\perp	$\sqcup \sqcup$		+	\perp			+
OHIO TRIBUTARIES	FLOYD CO	51401040302	INN0432_T1013	YELLOW FORK	_	3				+	+		\vdash	++	++	+	\vdash		+	+			+
OHIO TRIBUTARIES OHIO TRIBUTARIES	FLOYD CO FLOYD CO	51401040302 51401040302	INN0432_T1014 INN0432_T1015	YELLOW FORK YELLOW FORK	_	3			-+	+	+	-	 	++	++	+	 		+ +	+	 		+
OHIO TRIBUTARIES	FLOYD CO	51401040302	INN0432_T1015	YELLOW FORK - UNNAMED TRIBUTARY	_	3			- -	++	+ +	_		++	++	+		_	+ +	+	- -		+
OHIO TRIBUTARIES	FLOYD CO	51401040302	INN0432_T1017	YELLOW FORK - UNNAMED TRIBUTARY	_	3					+ +			++	+	\neg			+ +		 		+ 1
OHIO TRIBUTARIES	FLOYD CO	51401040302	INN0432_T1018	YELLOW FORK - UNNAMED TRIBUTARY	3	3	3																
OHIO TRIBUTARIES	FLOYD CO	51401040302	INN0432_T1018A	YELLOW FORK - UNNAMED TRIBUTARY	_	3				$\perp \perp \Gamma$	\bot \top			$\perp \top$	\bot					$\perp \Box$			
OHIO TRIBUTARIES	FLOYD CO	51401040302	INN0432_T1019	YELLOW FORK - UNNAMED TRIBUTARY	_	3				+	+			++	++				+	+	-+		1
OHIO TRIBUTARIES	FLOYD CO	51401040302	INN0432_T1020	YELLOW FORK - UNNAMED TRIBUTARY	_	3				+	+			++	++	+	\vdash		+	+	- - - 		+
OHIO TRIBUTARIES OHIO TRIBUTARIES	FLOYD CO FLOYD CO	51401040302 51401040302	INN0432_T1021 INN0432_T1022	BRAZILS LAKE OUTLET LITTLE INDIAN CREEK - UNNAMED TRIBUTARY	_	3			-	+ +	+ +		 	+ +	+	+	 		+ +	+	 		+
OHIO TRIBUTARIES	FLOYD CO	51401040302	INN0432_T1022	LITTLE INDIAN CREEK - UNNAMED TRIBUTARY	_	3			_	+ +	+ +			+ +	++	+			+ +	+	 		+
OHIO TRIBUTARIES	FLOYD CO	51401040303	INN0433_01	INDIAN CREEK	_	5A				 	+ +	5A		+ +	+ +	\neg			1		- - - - - - - - - 		+
OHIO TRIBUTARIES			INN0433_02		3	5A	3					5A											
OHIO TRIBUTARIES	CLARK CO	51401040303	INN0433_T1001	BANNAMON CREEK	_	3					$\perp \Box$			\bot \bot	$\perp \Box$								\perp
OHIO TRIBUTARIES	CLARK CO	51401040303		BANNAMON CREEK	_	3		\vdash		+	+			+	+	-	\vdash		+	+			+
					_			\vdash	-+	+	+		\vdash	++	++	-	\vdash		+	+			+
OHIO TRIBUTARIES			INN0433_T1001 INN0433_T1001A INN0433_T1002		3 3	3	3 3 3					5A											

BASIN	COUNTY	HYDROLOGIC UNIT CODE	ASSESSMENT UNIT ID	ASSESSMENT UNIT NAME	N	diricité de la constitución de l	St St St St St St St St St St St St St S	STANGE WAS	Set Sugar	San Sign	Signal Si			e Land	st neretal	John John John John John John John John	ALIE OF	THE STATE OF THE S	SI LES		CODE PAR	on of the state of			run desdited
OHIO TRIBUTARIES	CLARK CO	51401040303	INN0433_T1004	BANNAMON CREEK - UNNAMED TRIBUTARY		3	3					+													
OHIO TRIBUTARIES OHIO TRIBUTARIES	CLARK CO CLARK CO	51401040303 51401040303	INN0433_T1005 INN0433_T1006	THOMPSON CREEK THOMPSON CREEK	3	3	3	\vdash		+	-	+	-	+	-		+			+ +		+ +			
OHIO TRIBUTARIES	FLOYD CO	51401040303	INN0433_T1000	MIDDLE FORK INDIAN CREEK		5A	3	+ +		+ +	+	+ + ;	5A	+ +			+			+ +	-	+ +			
OHIO TRIBUTARIES	CLARK CO	51401040303	INN0433_T1008	MIDDLE FORK INDIAN CREEK - UNNAMED TRIBUTARY	3	3	3																		
OHIO TRIBUTARIES	CLARK CO	51401040303	INN0433_T1009	MIDDLE FORK INDIAN CREEK - UNNAMED TRIBUTARY	3	3	3																		
OHIO TRIBUTARIES	CLARK CO	51401040303	INN0433_T1010	MIDDLE FORK INDIAN CREEK - UNNAMED TRIBUTARY	3	3	3					+		\vdash			\perp								
OHIO TRIBUTARIES	CLARK CO	51401040303	INN0433_T1011	MIDDLE FORK INDIAN CREEK - UNNAMED TRIBUTARY	3	3	3	-				+	_	+			+				_	 			
OHIO TRIBUTARIES OHIO TRIBUTARIES	FLOYD CO	51401040303	INN0433_T1012 INN0433_T1016	CAMPBELL BRANCH	3	3	3		-			+ +	-	+ +			+ +								
OHIO TRIBUTARIES	CLARK CO	51401040303	INN0433_T1017	MILLER BRANCH	3	3	3					1 1					1 1								
OHIO TRIBUTARIES	FLOYD CO	51401040303	INN0433_T1018	JERSY PARK CREEK	3	3	3																		
OHIO TRIBUTARIES	FLOYD CO	51401040303	INN0433_T1019	JERSY PARK CREEK	3	3	3																		
OHIO TRIBUTARIES			INN0433_T1020		3	3	3	\vdash	_	+		+ +	_	+	-		+					+ +		+-	
OHIO TRIBUTARIES OHIO TRIBUTARIES	+		INN0433_T1021 INN0433_T1022		3	3	3	+ +	+	+		+ +	+	++	-	_	+		 	+ +	+		++-	+ +	
OHIO TRIBUTARIES	FLOYD CO	51401040304	INN0434_01	INDIAN CREEK	3	5A			-+	++		1 !	5A			-	+ +				+				
OHIO TRIBUTARIES	FLOYD CO	51401040304	INN0434_02	INDIAN CREEK	3	5A	_						5A												
OHIO TRIBUTARIES	FLOYD CO	51401040304	INN0434_T1001	INDIAN CREEK - UNNAMED TRIBUTARY	3	3		$\sqcup T$		\bot \bot		$\perp \top$		oxdot			\bot \bot \bot			\bot \top					
OHIO TRIBUTARIES	FLOYD CO	51401040304	INN0434_T1001A	INDIAN CREEK - UNNAMED TRIBUTARY	_	3		\vdash			_	+	_	+			+				_	 			
OHIO TRIBUTARIES OHIO TRIBUTARIES	FLOYD CO FLOYD CO	51401040304 51401040304	INN0434_T1001B INN0434_T1002	INDIAN CREEK - UNNAMED TRIBUTARY INDIAN CREEK - UNNAMED TRIBUTARY	3		3			+	-	+	-	+	-		+			+ +		+ +			
OHIO TRIBUTARIES	FLOYD CO	51401040304	INN0434_T1003	INDIAN CREEK - UNNAMED TRIBUTARY	3		3		-			+ +		1 1			+ +					1			
OHIO TRIBUTARIES	FLOYD CO	51401040304	INN0434_T1004	INDIAN CREEK - UNNAMED TRIBUTARY	3	3	3																		
OHIO TRIBUTARIES	FLOYD CO	51401040304	INN0434_T1005	INDIAN CREEK - UNNAMED TRIBUTARY			3																		
OHIO TRIBUTARIES	FLOYD CO	51401040304	INN0434_T1006	INDIAN CREEK - UNNAMED TRIBUTARY		3	3	\vdash				+	_	\vdash			+					-			
OHIO TRIBUTARIES OHIO TRIBUTARIES	FLOYD CO FLOYD CO	51401040304 51401040304	INN0434_T1007 INN0434_T1008	INDIAN CREEK - UNNAMED TRIBUTARY GEORGETOWN CREEK		3	3			_	-	+ +	_	+ +			+ +					+ +			
OHIO TRIBUTARIES	FLOYD CO	51401040304	INN0434_T1008	GEORGETOWN CREEK		3	3					+ +		1 1			+ +					+ +			
OHIO TRIBUTARIES	FLOYD CO	51401040304	INN0434_T1010	GEORGETOWN CREEK - UNNAMED TRIBUTARY	3	3	3																		
OHIO TRIBUTARIES	FLOYD CO	51401040304	INN0434_T1010A	GEORGETOWN CREEK - UNNAMED CREEK		3	3																		
OHIO TRIBUTARIES	FLOYD CO	51401040304	INN0434_T1011	GEORGETOWN CREEK	3	3	3	\vdash				+	_	\vdash			+					-			
OHIO TRIBUTARIES OHIO TRIBUTARIES	FLOYD CO FLOYD CO	51401040304 51401040304	INN0434_T1012 INN0434_T1013	GEORGETOWN CREEK - UNNAMED TRIBUTARY GEORGETOWN CREEK	3	3	3			+	-	+	-	+	-		+			+ +		+ +			
OHIO TRIBUTARIES	12012 00	31401040304	INN0434_T1014	SCONGETOWN CREEK	3	3	3										1 1								
OHIO TRIBUTARIES	FLOYD CO	51401040304	INN0434_T1014A	RICHLAND CREEK (UPSTREAM OF GREENVILLE RESERVOIR)	3	3	3																		
OHIO TRIBUTARIES			INN0434_T1015A		_	3	3					\perp		$\perp \perp$											
OHIO TRIBUTARIES			INN0434_T1016		3	3	3	\vdash			-	+	-				+					+ +			
OHIO TRIBUTARIES OHIO TRIBUTARIES	FLOYD CO	51401040304	INN0434_T1017 INN0434_T1018	RICHLAND CREEK - UNNAMED TRIBUTARY	3	3	3				-	+ +	-				+ +					+ +			
OHIO TRIBUTARIES	12010 00	51401040504	INN0434_T1019	MICHELIA CREEK CHANNED TRIBOTANT	_	3	_										1 1								
OHIO TRIBUTARIES	FLOYD CO	51401040304	INN0434_T1020	RICHLAND CREEK - UNNAMED TRIBUTARY	3	3	3																		
OHIO TRIBUTARIES	FLOYD CO	51401040304	_	RICHLAND CREEK - UNNAMED TRIBUTARY		3																			
OHIO TRIBUTARIES OHIO TRIBUTARIES	HARRISON CO HARRISON CO	51401040401 51401040401	INN0441_01 INN0441 02	INDIAN CREEK INDIAN CREEK		5A 5A		-	_	++			5A 5A	++	-		+			+	-		+	+	
OHIO TRIBUTARIES	HARRISON CO	51401040401	INN0441_02 INN0441 T1001	INDIAN CREEK - UNNAMED TRIBUTARY	_	3 3		+	+	++	+	+++	<i>y</i> (1	++	\dashv	+	+		 	+	+		+	++	
OHIO TRIBUTARIES	FLOYD CO	51401040304	INN0441_T1002	CORN CREEK	_	3						<u> </u>													
OHIO TRIBUTARIES	HARRISON CO	51401040401	INN0441_T1003	CORN CREEK - UNNAMED TRIBUTARY		3	_		Ţ							Ţ									
OHIO TRIBUTARIES	HARRISON CO	51401040401	INN0441_T1004	CORN CREEK		3	_	-		++		+	_	++			+			+		 	+		
OHIO TRIBUTARIES OHIO TRIBUTARIES	HARRISON CO HARRISON CO	51401040401 51401040304	INN0441_T1005 INN0441_T1006A	CORN COB - UNNAMED TRIBUTARY CORN CREEK - UNNAMED TRIBUTARY		3	_	+	+	++	-	+	+	++	-	_	+			+	+	+	+	+	
OHIO TRIBUTARIES	HARRISON CO	51401040304	INN0441_T1006A	CORN CREEK - UNNAMED TRIBUTARY		3		1	-+	++		+ +		+ +			+ +			+ +	+				
OHIO TRIBUTARIES	HARRISON CO	51401040401	INN0441_T1008	CORN CREEK		3	_					<u> </u>													
OHIO TRIBUTARIES	HARRISON CO	51401040304	INN0441_T1009	CORN COB - UNNAMED TRIBUTARY		3	_																		
OHIO TRIBUTARIES	FLOYD CO	51401040304	INN0441_T1010	CORN COB - UNNAMED TRIBUTARY		3		-		++		+	_	++			+		\vdash	+		 	+		
OHIO TRIBUTARIES OHIO TRIBUTARIES	HARRISON CO HARRISON CO	51401040402 51401040402	INN0442_01 INN0442_02	SMITH CREEK LITTLE INDIAN CREEK		3	_	+ +	+	+		+ +	+	++	-	_	+		 	+ +	+		++-	+	
OHIO TRIBUTARIES	HARRISON CO	51401040402	INN0442_02	LITTLE INDIAN CREEK		3		 	+	++		+ +	+	+		+	+ +			+ +	+		+ +	+ +	
OHIO TRIBUTARIES	HARRISON CO	51401040402	INN0442_04	LITTLE INDIAN CREEK	3	3	3				丄														
OHIO TRIBUTARIES	HARRISON CO	51401040402	INN0442_05	LITTLE INDIAN CREEK	_	3		\Box		$\bot \bot$		$\perp \perp \perp$					$\perp \perp \top$					$oxed{\Box}$			
OHIO TRIBUTARIES	HARRISON CO	51401040402	INN0442_T1001	WOERTZ CREEK	_	3		\vdash		++		++	_	\vdash		_	+				-	\vdash			
OHIO TRIBUTARIES OHIO TRIBUTARIES	HARRISON CO FLOYD CO	51401040402 51401040304	INN0442_T1002 INN0442_T1002A	WOERTZ CREEK WOERTZ CREEK		3	_	\vdash		++		+	_	+	-		+			+	-	++		+	
OHIO TRIBUTARIES	FLOYD CO	51401040304		WOERTZ CREEK		3	_	\vdash	_	++	_	++	_				+			+++		+ +			
OHIO TRIBUTARIES	FLOYD CO	51401040304	_	WOERTZ CREEK - UNNAMED TRIBUTARY		3	_																		
OHIO TRIBUTARIES	HARRISON CO	51401040402	INN0442_T1004	PANTHER CREEK	3	3	3																		

BASIN	COUNTY	HYDROLOGIC UNIT CODE	ASSESSMENT UNIT ID	ASSESSMENT UNIT NAME		Schrick Sec	A STATE OF THE STA	Solution School Services	ST STREET OF	July Sign	10 10 10 10 10 10 10 10		in the state of th		Country Country Country				Jdi zur	A LOS COLOR SOLOR	ST LEAST ST. ST. ST. ST. ST. ST. ST. ST. ST. S
OHIO TRIBUTARIES	FLOYD CO	51401040304	INN0442_T1004A	PANTHER CREEK - ARTIFICIAL PATH	3	3	3					\perp	_								
OHIO TRIBUTARIES	HARRISON CO	51401040402	INN0442_T1005	LAZY CREEK	3		3		_		+ +	++	-	+++	_						
OHIO TRIBUTARIES OHIO TRIBUTARIES	FLOYD CO FLOYD CO	51401040304 51401040304	INN0442_T1006 INN0442_T1007	LAZY CREEK - UNNAMED TRIBUTARY LAZY CREEK - UNNAMED TRIBUTARY	_	3	3		_		+ +	+	-	 	-	- -	 				
OHIO TRIBUTARIES	HARRISON CO	51401040304	INN0442_T1007	LAZY CREEK - UNNAMED TRIBUTARY	3	3	3				1 1			 							
OHIO TRIBUTARIES	HARRISON CO	51401040304	INN0442_T1009	LAZY CREEK - UNNAMED TRIBUTARY	3	3	3														
OHIO TRIBUTARIES	HARRISON CO	51401040304	INN0442_T1010	LAZY CREEK - UNNAMED TRIBUTARY	3	3	3														
OHIO TRIBUTARIES	HARRISON CO	51401040304	INN0442_T1011	LAZY CREEK - UNNAMED TRIBUTARY	3	3	3														
OHIO TRIBUTARIES	HARRISON CO	51401040304	INN0442_T1012	LAZY CREEK - UNNAMED TRIBUTARY	3	3	3	\perp			\perp	\perp	_	+++							
OHIO TRIBUTARIES	HARRISON CO	51401040402	INN0442_T1013	LITTLE INDIAN CREEK - UNNAMED TRIBUTARY	3	3	3				+ +		-	+			 				
OHIO TRIBUTARIES OHIO TRIBUTARIES	HARRISON CO HARRISON CO	51401040304 51401040304	INN0442_T1014 INN0442_T1015A	LITTLE INDIAN CREEK - UNNAMED TRIBUTARY LITTLE INDIAN CREEK - UNNAMED SINKING STREAM	3	3	3		-		+ +	+++	-	 							
OHIO TRIBUTARIES	HARRISON CO	51401040403	INN0443 01	INDIAN CREEK	2		2				1 1	5A									
OHIO TRIBUTARIES	HARRISON CO	51401040403	INN0443_02	INDIAN CREEK	2	5A	2					5A									
OHIO TRIBUTARIES	HARRISON CO	51401040403	INN0443_03	INDIAN CREEK	3		2					5A									
OHIO TRIBUTARIES	HARRISON CO	51401040403	INN0443_04	INDIAN CREEK	2		2					5A									
OHIO TRIBUTARIES	HARRISON CO	51401040403	INN0443_05	INDIAN CREEK	5A		2		\bot	$oxed{\Box}$	$\perp \perp $	5A			5A						
OHIO TRIBUTARIES	HARRISON CO	51401040403	INN0443_T1001	CRANDALL BRANCH	2		2				\perp	5A	_	 					_		
OHIO TRIBUTARIES OHIO TRIBUTARIES	HARRISON CO HARRISON CO	51401040403 51401040403	INN0443_T1002 INN0443_T1004	CRANDALL BRANCH RACCOON BRANCH		5A 5A			-	 	+ +	5A 5A	-	5A 5A	+			++-	+	 	
OHIO TRIBUTARIES	HARRISON CO	51401040403	INN0443_T1004 INN0443_T1005	RACCOUN BRANCH - UNNAMED TRIBUTARY	3A		3		-		+ +	JA	-	JA							
OHIO TRIBUTARIES	HARRISON CO	5140104090060	INN0443_T1005	BRUSH HEAP CREEK	3		3		_		+ +	++	+		-		 				
OHIO TRIBUTARIES	HARRISON CO	51401040403	INN0443_T1007	BRUSH HEAP CREEK - UNNAMED TRIBUTARY	3		3														
OHIO TRIBUTARIES	HARRISON CO	51401040403	INN0443_T1008	BRUSH HEAP CREEK - UNNAMED TRIBUTARY	3	3	3														
OHIO TRIBUTARIES	HARRISON CO	5140104090060	INN0443_T1009	BRUSH HEAP CREEK			3														
OHIO TRIBUTARIES	PERRY CO	51401041404	INN0444_01	POISON CREEK		2	3	\perp			5		_	+++							
OHIO TRIBUTARIES	PERRY CO	51401041404	INN0444_02	POISON CREEK		2	3				5		_	+++		-+					
OHIO TRIBUTARIES OHIO TRIBUTARIES	PERRY CO PERRY CO	51401041404 51401041404	INN0444_03 INN0444_04	POISON CREEK POISON CREEK	5A 5A		3		_		5		-	+++	_						
OHIO TRIBUTARIES	PERRY CO	51401041404	INN0444_04	POISON CREEK	5A		3				5		-	+ + +							
OHIO TRIBUTARIES	PERRY CO	51401041404	INN0444 T1001	LONG RUN		2	3				5										
OHIO TRIBUTARIES	PERRY CO	51401041404	INN0444_T1002	POISON CREEK - UNNAMED TRIBUTARY	5A	2	3				5	Α									
OHIO TRIBUTARIES	PERRY CO	51401041404	INN0444_T1003	HORSE MILL BRANCH	3	3	3														
OHIO TRIBUTARIES	PERRY CO	51401041404	INN0444_T1004	TRIGGER BRANCH	5A		3	\perp			5		_	+++							
OHIO TRIBUTARIES	PERRY CO	51401041404	INN0444_T1005	WHEATLY BRANCH	5A		3				5		-	+			 				
OHIO TRIBUTARIES OHIO TRIBUTARIES	PERRY CO PERRY CO	51401041404 51401041404	INN0444_T1007 INN0444_T1008	CANEY BRANCH POISON CREEK - UNNAMED TRIBUTARY	5A		3		_		5	A	-	 	-	- -	 				
OHIO TRIBUTARIES	HARRISON CO	51401040501	INN0444_11008	SAND HILL - UNNAMED SINKING STREAM	3		3		_		+ +	++	+		+		 				
OHIO TRIBUTARIES	HARRISON CO	51401040501	INN0451 02	SAND HILL - UNNAMED SINKING STREAM	3	3	3														
OHIO TRIBUTARIES	HARRISON CO	5140104100010	INN0451_03	INDIAN CREEK	5A	2	5B								5A	5B					
OHIO TRIBUTARIES	HARRISON CO	51401040501	INN0451_T1001A	SAND HILL - UNNAMED SINKING STREAM	_	3															
OHIO TRIBUTARIES	HARRISON CO	51401040501	_	SAND HILL - UNNAMED SINKING STREAM		3		\perp			\perp	\perp	_	+++							
OHIO TRIBUTARIES	HARRISON CO	51401040501	_	SAND HILL - UNNAMED SINKING STREAM		3					+ +		-	+			 				
OHIO TRIBUTARIES OHIO TRIBUTARIES	HARRISON CO HARRISON CO	51401040501 51401040501	INN0451_T1003A INN0451_T1004A	SAND HILL - UNNAMED SINKING STREAM SAND HILL - UNNAMED SINKING STREAM		3			+	 	+ +	++	+	+++	+	++-	+ +		+		
OHIO TRIBUTARIES	HARRISON CO	51401040501	INN0451_T1005A	SAND HILL - UNNAMED SINKING STREAM		3			-	 	+ +	++	+	 	-	+ +					
OHIO TRIBUTARIES	HARRISON CO	51401040501	INN0451_T1006A	SAND HILL - UNNAMED SINKING STREAM		3															
OHIO TRIBUTARIES	HARRISON CO	51401040502	INN0452_01	INDIAN CREEK		2									5A	5B					
OHIO TRIBUTARIES	HARRISON CO	51401040502	INN0452_02	INDIAN CREEK		2			\bot	$oxed{\Box}$	$\perp \perp $	\perp			5A	5B					
OHIO TRIBUTARIES	HARRISON CO	51401040502	INN0452_03	INDIAN CREEK		2				\vdash	+-	+	_	+++	5A	5B	\vdash	\perp	-		
OHIO TRIBUTARIES	HARRISON CO HARRISON CO	5140104100030 51401040502	INN0452_04 INN0452_05	INDIAN CREEK-DEVILS BACKBONE INDIAN CREEK		2 2			-+	\vdash	+	++	_	++	+	5B 5B	 	+	+	 	
OHIO TRIBUTARIES OHIO TRIBUTARIES	HARRISON CO	51401040502	INN0452_05 INN0452_06	INDIAN CREEK		2			+	 	++	++	+	+ + +	+	5B	+ +	+	+		
OHIO TRIBUTARIES	HARRISON CO	51401040502	INN0452_07	INDIAN CREEK		2					1	++	+			5B			1		
OHIO TRIBUTARIES	HARRISON CO	51401040502	INN0452_08	INDIAN CREEK		2										5B					
OHIO TRIBUTARIES	HARRISON CO	51401040502	INN0452_T1002	INDIAN CREEK - UNNAMED TRIBUTARY		3															
OHIO TRIBUTARIES	HARRISON CO	51401040502	INN0452_T1003	INDIAN CREEK - UNNAMED TRIBUTARY	_	3			\perp	oxdot	$\bot\bot$	$\bot\bot$		$\sqcup \sqcup$	\bot		$\perp \perp$	\bot			
OHIO TRIBUTARIES	HARRISON CO	51401040502	INN0452_T1003A	INDIAN CREEK - UNNAMED TRIBUTARY		3			$-\!\!\!+\!\!\!\!-$	\vdash	+	++	_	++	+	-+	\vdash	+	_		
OHIO TRIBUTARIES OHIO TRIBUTARIES	HARRISON CO HARRISON CO	51401040502 51401040502	INN0452_T1004 INN0452_T1005	INDIAN CREEK - UNNAMED TRIBUTARY INDIAN CREEK - UNNAMED TRIBUTARY		3			-	\vdash	+ +	++	+	++	+	++-	+ +	+	+	 	
OHIO TRIBUTARIES	HARRISON CO	51401040502	INN0452_T1005	INDIAN CREEK - UNNAMED TRIBUTARY		3					++	++	+	+++	+	- 	+		+	 	
OHIO TRIBUTARIES	HARRISON CO	51401040502	INN0452_T1007	INDIAN CREEK - UNNAMED TRIBUTARY	_	3						+				1 1					
OHIO TRIBUTARIES	HARRISON CO	51401040502	INN0452_T1008	INDIAN CREEK - UNNAMED TRIBUTARY	_	3															
OHIO TRIBUTARIES	HARRISON CO	51401040502	INN0452_T1009	INDIAN CREEK - UNNAMED TRIBUTARY		3															
OHIO TRIBUTARIES	HARRISON CO	51401040502	INN0452_T1010	INDIAN CREEK - UNNAMED TRIBUTARY (BLUE SPRING HOLLOW)		3			-	$oxed{oxed}$	\bot	\bot	_			5B					
OHIO TRIBUTARIES OHIO TRIBUTARIES	HARRISON CO HARRISON CO	51401040502 51401040502	INN0452_T1008 INN0452_T1009 INN0452_T1010	INDIAN CREEK - UNNAMED TRIBUTARY INDIAN CREEK - UNNAMED TRIBUTARY	3 3	3	3 3 5B									5B 5B					

	COUNTY	HYDROLOGIC UNIT CODE	ASSESSMENT UNIT ID	ASSESSMENT UNIT NAME	\$\\\\\\\\\\\\\\\\\\\\\\\\\\\\\\\\\\\\\	St. St. St. St. St. St. St. St. St. St.			S. S. S. S. S. S. S. S. S. S. S. S. S. S				\$2 ² 2642/	** \$\frac{1}{2} \frac{1}{2}	St. List Joseph St. List Josep
OHIO TRIBUTARIES	HARRISON CO	51401040502	INN0452_T1012A	INDIAN CREEK - UNNAMED TRIBUTARY (BLUE SPRING HOLLOW)	3 3 3		\bot						\perp		
OHIO TRIBUTARIES	HARRISON CO	51401040502	INN0452_T1013A	INDIAN CREEK - UNNAMED TRIBUTARY (BLUE SPRING HOLLOW)	3 3 3				-+-				+ +		
OHIO TRIBUTARIES OHIO TRIBUTARIES	HARRISON CO WASHINGTON CO	51401040502 51401040601	INN0452_T1014A INN0461_01	INDIAN CREEK - UNNAMED TRIBUTARY (BLUE SPRING HOLLOW) POPLAR BRANCH	3 3 3								+		
OHIO TRIBUTARIES	WASHINGTON CO	51401040601	INN0461_01	POPLAR BRANCH	3 3 3						+ + -		+ +		
OHIO TRIBUTARIES	WASHINGTON CO	51401040601	INN0461_03	SOUTH FORK BLUE RIVER	2 3 3		1 1 1								
OHIO TRIBUTARIES	WASHINGTON CO	51401040601	INN0461_04	SOUTH FORK BLUE RIVER	3 3 3										
OHIO TRIBUTARIES	WASHINGTON CO	51401040601	INN0461_T1001	SOUTH POPLAR BRANCH	3 3 3										
OHIO TRIBUTARIES	WASHINGTON CO	51401040601	INN0461_T1002	MIDDLE POPLAR BRANCH	3 3 3										
OHIO TRIBUTARIES	WASHINGTON CO	51401040601	INN0461_T1003	POPLAR BRANCH	3 3 3										
OHIO TRIBUTARIES	WASHINGTON CO	51401040601	INN0461_T1004	SPRINGLE CREEK	3 3 3		+++			+++			+ +		
OHIO TRIBUTARIES OHIO TRIBUTARIES	WASHINGTON CO WASHINGTON CO	51401040601 51401040601	INN0461_T1005 INN0461_T1006	SPRINGLE CREEK SPRINGLE CREEK	3 3 3 3	- - - - - - - - - 	+ + -			 	+ + -		+ +		
OHIO TRIBUTARIES	WASHINGTON CO	51401040601	INN0461_T1007	SPRINGLE CREEK	3 3 3						+ + -		+ +		
OHIO TRIBUTARIES	WASHINGTON CO	51401040601	INN0461 T1008	SPRINGLE CREEK	3 3 3		1 1 1								
OHIO TRIBUTARIES	WASHINGTON CO	51401040601	INN0461_T1009	SOUTH FORK BLUE RIVER - UNNAMED TRIBUTARY	3 3 3										
OHIO TRIBUTARIES	WASHINGTON CO	51401040601	INN0461_T1010	NORTH HONEY RUN	2 3 3										
OHIO TRIBUTARIES	WASHINGTON CO	51401040601	INN0461_T1011	HONEY RUN	2 3 3										
OHIO TRIBUTARIES	WASHINGTON CO	51401040601	INN0461_T1012	HONEY RUN	2 3 3	\longrightarrow	+		\longrightarrow	\vdash	\perp	\vdash	++		
OHIO TRIBUTARIES	WASHINGTON CO	51401040601	INN0461_T1013	WHISKEY RUN	2 3 3					+	+ + -		+		
OHIO TRIBUTARIES	WASHINGTON CO	51401040601	INN0461_T1014	WHISKEY RUN SOUTH FORK BLUE RIVER - UNNAMED TRIBUTARY	2 3 3 3 3		+++			+++			+ +		
OHIO TRIBUTARIES OHIO TRIBUTARIES	WASHINGTON CO WASHINGTON CO	51401040601 51401040601	INN0461_T1015 INN0461_T1016	SOUTH FORK BLUE RIVER - UNNAMED TRIBUTARY SOUTH FORK BLUE RIVER - UNNAMED TRIBUTARY	3 3 3		+ + + -			 			 		
OHIO TRIBUTARIES	WASHINGTON CO	51401040601	INN0461_T1017	JEFF BRANCH	2 3 3		+ + + -								
OHIO TRIBUTARIES	WASHINGTON CO	51401040601	INN0461 T1018	JEFF BRANCH	2 3 3		1 1 1								
OHIO TRIBUTARIES	WASHINGTON CO	51401040601	INN0461_T1019	JEFF BRANCH	3 3 3										
OHIO TRIBUTARIES	WASHINGTON CO	51401040601	INN0461_T1020	SOUTH FORK BLUE RIVER	3 3 3										
OHIO TRIBUTARIES	WASHINGTON CO	51401040601	INN0461_T1021	JEFF BRANCH - UNNAMED TRIBUTARY	3 3 3										
OHIO TRIBUTARIES	WASHINGTON CO	51401040601	INN0461_T1022	JEFF BRANCH - UNNAMED TRIBUTARY	3 3 3										
OHIO TRIBUTARIES	WASHINGTON CO	51401040601	_	JEFF BRANCH - UNNAMED TRIBUTARY	2 3 3	-	+		-+-	+++			+		
OHIO TRIBUTARIES OHIO TRIBUTARIES	WASHINGTON CO WASHINGTON CO	51401040601 5140104130040	INN0461_T1023A INN0462 01	JEFF BRANCH - UNNAMED TRIBUTARY SOUTH FORK BLUE RIVER	3 3 3		+ + + -			 	+ + -		+		
OHIO TRIBUTARIES	WASHINGTON CO	51401040602	INN0462_02	SOUTH FORK BLUE RIVER	3 3 3		+ + + -								
OHIO TRIBUTARIES	WASHINGTON CO	51401040602	INN0462_03	SOUTH FORK BLUE RIVER	3 3 3		1 1 1								
OHIO TRIBUTARIES	WASHINGTON CO	51401040602	INN0462_04	SOUTH FORK BLUE RIVER	3 3 3										
OHIO TRIBUTARIES	WASHINGTON CO	51401040602	INN0462_05	SOUTH FORK BLUE RIVER	3 3 3										
OHIO TRIBUTARIES	WASHINGTON CO	51401040602	INN0462_T1001	SOUTH FORK BLUE RIVER - UNNAMED TRIBUTARY	3 3 3		\bot								
OHIO TRIBUTARIES	WASHINGTON CO	51401040602	INN0462_T1002	SOUTH FORK BLUE RIVER - UNNAMED TRIBUTARY	3 3 3	-	+		-+	+			1		
OHIO TRIBUTARIES	WASHINGTON CO WASHINGTON CO	51401040602 51401040602	INN0462_T1003 INN0462_T1004	SOUTH FORK BLUE RIVER - UNNAMED TRIBUTARY	3 3 3								 		
OHIO TRIBUTARIES OHIO TRIBUTARIES	WASHINGTON CO	51401040602	INN0462_T1004	SOUTH FORK BLUE RIVER SOUTH FORK BLUE RIVER - UNNAMED TRIBUTARY	3 3 3	- - - - - - - - - 	 		- - -	 	+ + -		1		
OHIO TRIBUTARIES	WASHINGTON CO	51401040602	_	SOUTH FORK BLUE RIVER - UNNAMED TRIBUTARY	3 3 3						+ + -				
OHIO TRIBUTARIES	WASHINGTON CO	51401040602		SOUTH FORK BLUE RIVER - UNNAMED TRIBUTARY	3 3 3		1 1 1		1 1						
OHIO TRIBUTARIES	WASHINGTON CO	51401040602	INN0462_T1007	SOUTH FORK BLUE RIVER - UNNAMED TRIBUTARY	3 3 3										
OHIO TRIBUTARIES	WASHINGTON CO	51401040602	INN0462_T1008	SOUTH FORK BLUE RIVER - UNNAMED TRIBUTARY	3 3 3										
OHIO TRIBUTARIES	WASHINGTON CO	51401040602	INN0462_T1009	SOUTH FORK BLUE RIVER - UNNAMED TRIBUTARY	3 3 3	-	+	$\sqcup \sqcup \Box$			\perp	\vdash	\vdash	-	
OHIO TRIBUTARIES	WASHINGTON CO	51401040602	INN0462_T1010	SOUTH FORK BLUE RIVER - UNNAMED TRIBUTARY	3 3 3		 	\vdash		 	+	 	++		
OHIO TRIBUTARIES OHIO TRIBUTARIES	WASHINGTON CO	51401040602	INN0462_T1011 INN0462_T1011A	SOUTH FORK BLUE RIVER - UNNAMED TRIBUTARY	3 3 3		++-		-+-	 	+	 	++	- - - 	
OHIO TRIBUTARIES			INN0462_T1011A INN0462_T10112		3 3 3		+ + +		- - 	 	+ + -	 	++	- 	
OHIO TRIBUTARIES	WASHINGTON CO	51401040602	INN0462_T1013	SOUTH FORK BLUE RIVER - UNNAMED TRIBUTARY	3 3 3	 	 		 	 	+ + -		+	 	
OHIO TRIBUTARIES	WASHINGTON CO	51401040602	INN0462_T1014	SOUTH FORK BLUE RIVER - UNNAMED TRIBUTARY	3 3 3		 			 	1			- - - 	
OHIO TRIBUTARIES			INN0462_T1015		3 3 3										
OHIO TRIBUTARIES			INN0462_T1016		3 3 3										
OHIO TRIBUTARIES	#1.01/F		INN0462_T1017		3 3 3	\longrightarrow	+		\longrightarrow	\vdash	\perp	\vdash	\vdash		
OHIO TRIBUTARIES	FLOYD CO	51401040603		BEAR CREEK BEAR CREEK	3 5A 3	-+-+	5A 5A		-+-	+++	+ + -	+	++	- - - -	
OHIO TRIBUTARIES OHIO TRIBUTARIES	FLOYD CO WASHINGTON CO	51401040603 51401040603	_	BEAR CREEK	3 5A 3 2 5A 3	- - - 	5A 5A	\vdash		 	+	 	+	- - - 	
OHIO TRIBUTARIES	WASHINGTON CO	51401040603	INN0463_03	BEAR CREEK	2 5A 3		5A 5A		- - 	 	+ + -	 	++	- 	
OHIO TRIBUTARIES	FLOYD CO	51401040603	INN0463_04	BEAR CREEK - UNNAMED TRIBUTARY	3 3 3	 	+ + + +	 		 		 	++	 	
OHIO TRIBUTARIES	FLOYD CO	51401040603	_	BEAR CREEK - UNNAMED TRIBUTARY	3 3 3		 			 			\dagger	- - - 	
OHIO TRIBUTARIES	WASHINGTON CO	51401040603	INN0463_T1003	BEAR CREEK - UNNAMED TRIBUTARY	3 3 3										
OHIO TRIBUTARIES	WASHINGTON CO	51401040603		BEAR CREEK - UNNAMED TRIBUTARY	3 3 3										
OHIO TRIBUTARIES	WASHINGTON CO	51401040603	_	LITTLE BEAR CREEK	3 5A 3	\perp	5A	-	\perp	\Box	\perp	\square	\sqcup	\bot	
OHIO TRIBUTARIES OHIO TRIBUTARIES	WASHINGTON CO WASHINGTON CO	51401040603 51401040603	INN0463_T1005 INN0463_T1006	LITTLE BEAR CREEK BEAR CREEK - UNNAMED TRIBUTARY	3 5A 3 3 3 3	-	5A		-	+	+		+	-	

BASIN	COUNTY	HYDROLOGIC UNIT CODE	ASSESSMENT UNIT ID	ASSESSMENT UNIT NAME	\ \ \ \ \ \ \ \ \ \ \ \ \ \ \ \ \ \ \	suricité	Sty Sty Sty Sty Sty Sty Sty Sty Sty Sty	Suprida Suprida	Sagari Sagari	String of String	a de de de de de de de de de de de de de		ALL CO	gir grandi	Soft Soft	ANTERIOR SELECTION OF THE PROPERTY OF THE PROP	TO SEP SEP SEP SEP SEP SEP SEP SEP SEP SEP			2014	A PROPERTY OF THE PROPERTY OF	ST THE THE ST TH	alteol
OHIO TRIBUTARIES	WASHINGTON CO	51401040604	INN0464_01	SOUTH FORK BLUE RIVER	3	3	3											+ +					
OHIO TRIBUTARIES	WASHINGTON CO	51401040604	INN0464_02	SOUTH FORK BLUE RIVER	3	3	3				+	++	_					+					
OHIO TRIBUTARIES OHIO TRIBUTARIES	WASHINGTON CO WASHINGTON CO	51401040604 51401040604	INN0464_03 INN0464 T1001	SOUTH FORK BLUE RIVER SOUTH FORK BLUE RIVER - UNNAMED TRIBUTARY	_		3	\vdash			+ +	++	-			+ + -		+					
OHIO TRIBUTARIES	WASHINGTON CO	51401040604	INN0464 T1002	SOUTH FORK BLUE RIVER - UNNAMED TRIBUTARY	3	3	3											+ +					
OHIO TRIBUTARIES	WASHINGTON CO	51401040604	INN0464_T1003	SOUTH FORK BLUE RIVER - UNNAMED TRIBUTARY	3	3	3																
OHIO TRIBUTARIES	WASHINGTON CO	51401040604	INN0464_T1004	DUTCH CREEK	3	3	3																
OHIO TRIBUTARIES	WASHINGTON CO	51401040604	INN0464_T1005	PUNCH RUN	3	3	3	\sqcup															
OHIO TRIBUTARIES	WASHINGTON CO	51401040604	INN0464_T1006	PUNCH RUN	3	3	3	\vdash										+					
OHIO TRIBUTARIES	WASHINGTON CO	51401040604	INN0464_T1007	PUNCH RUN - UNNAMED TRIBUTARY	3	3	3	\vdash			+	-+		+				+					
OHIO TRIBUTARIES OHIO TRIBUTARIES	WASHINGTON CO WASHINGTON CO	51401040604 51401040604	INN0464_T1008 INN0464_T1009	PUNCH RUN - UNNAMED TRIBUTARY PUNCH RUN - UNNAMED TRIBUTARY	3	3	3	\vdash	-		+	+	-					+					
OHIO TRIBUTARIES	WASHINGTON CO	51401040604	INN0464_T1009	PUNCH RUN - UNNAMED TRIBUTARY	3	3	3				+++							+++					
OHIO TRIBUTARIES	HARRISON CO	51401040605	INN0465 01	PALMYRA KARST AREA - UNNAMED SINKING STREAM	3	3	3				+ +					+ + -		+					
OHIO TRIBUTARIES	HARRISON CO	51401040605	INN0465 T1001A	PALMYRA KARST AREA - UNNAMED SINKING STREAM	3	3	3																
OHIO TRIBUTARIES	HARRISON CO	51401040605	INN0465_T1002A	PALMYRA KARST AREA - UNNAMED SINKING STREAM	3	3	3																
OHIO TRIBUTARIES	HARRISON CO	51401040605	INN0465_T1003A	PALMYRA KARST AREA - UNNAMED SINKING STREAM	3	3					$\perp \Box$							$\perp \Box$					
OHIO TRIBUTARIES	WASHINGTON CO	51401040606	_	SOUTH FORK BLUE RIVER	_		2	$\sqcup \bot$		\vdash	$\bot \bot$	$\perp \perp$		$\perp \perp \perp$		\bot	_	+					\square
OHIO TRIBUTARIES	WASHINGTON CO	51401040606	INN0466_02	SOUTH FORK BLUE RIVER		3		\vdash			\perp					+		+					
OHIO TRIBUTARIES	WASHINGTON CO	51401040606	INN0466_03	SOUTH FORK BLUE RIVER	5A	3		\vdash			+			5A		+		+					
OHIO TRIBUTARIES OHIO TRIBUTARIES	WASHINGTON CO WASHINGTON CO	51401040606 51401040606	INN0466_04 INN0466_05	SOUTH FORK BLUE RIVER SOUTH FORK BLUE RIVER	5A 5A		2	\vdash	-		+	+	-	5A 5A				+					
OHIO TRIBUTARIES	WASHINGTON CO	51401040606	INN0466_06	SOUTH FORK BLUE RIVER	5A		2		-		+ +	++	-	5A		+ + -		+ +					
OHIO TRIBUTARIES	WASHINGTON CO	51401040606	INN0466 07	SOUTH FORK BLUE RIVER	5A	-	2							5A									
OHIO TRIBUTARIES	WASHINGTON CO	51401040606	INN0466_08	SOUTH FORK BLUE RIVER	5A	3	2							5A									
OHIO TRIBUTARIES	WASHINGTON CO	51401040606	INN0466_T1001A	SOUTH FORK BLUE RIVER - UNNAMED TRIBUTARY	3	3	3																
OHIO TRIBUTARIES	WASHINGTON CO	51401040606	INN0466_T1002A	LICKING CREEK	3	3	2																
OHIO TRIBUTARIES	WASHINGTON CO	51401040606	INN0466_T1002B	LICKING CREEK - UNNAMED TRIBUTARY			3	\sqcup															
OHIO TRIBUTARIES	WASHINGTON CO	51401040606	INN0466_T1003	LICKING CREEK - UNNAMED TRIBUTARY		3	3						_			+							
OHIO TRIBUTARIES	WASHINGTON CO	51401040606	INN0466_T1004	LICKING CREEK	3	3	2	\vdash			+	\rightarrow	_			+ + -		+					
OHIO TRIBUTARIES OHIO TRIBUTARIES	WASHINGTON CO WASHINGTON CO	51401040701 51401040701	INN0471_01 INN0471_02	WEST FORK BLUE RIVER WEST FORK BLUE RIVER	3	3	3	 			+ +	\rightarrow				+ + -		+					
OHIO TRIBUTARIES	WASHINGTON CO	51401040701	INN0471_02	WEST FORK BLUE RIVER	3	3	3											+ +					
OHIO TRIBUTARIES	WASHINGTON CO	51401040701	INN0471_04	WEST FORK BLUE RIVER	3	3	3											1 1					
OHIO TRIBUTARIES	WASHINGTON CO	51401040701	INN0471_T1001	WEST FORK BLUE RIVER - UNNAMED TRIBUTARY	3	3	3																
OHIO TRIBUTARIES	WASHINGTON CO	51401040701	INN0471_T1002	WEST FORK BLUE RIVER - UNNAMED TRIBUTARY	3	3	3																
OHIO TRIBUTARIES	WASHINGTON CO	51401040701	INN0471_T1003	WEST FORK BLUE RIVER - UNNAMED TRIBUTARY	_	3	3	\sqcup															
OHIO TRIBUTARIES	WASHINGTON CO	51401040701	INN0471_T1004	WEST FORK BLUE RIVER - UNNAMED TRIBUTARY	3	3	3						_			+							
OHIO TRIBUTARIES	WASHINGTON CO WASHINGTON CO	51401040701 51401040702	INN0471_T1005 INN0472 01	WEST FORK BLUE RIVER - UNNAMED TRIBUTARY	3	3	3	\vdash			+					+		+					
OHIO TRIBUTARIES OHIO TRIBUTARIES	WASHINGTON CO	51401040702	_	MIDDLE FORK BLUE RIVER MIDDLE FORK BLUE RIVER	_	3	-	 			+ +	\rightarrow				+ + -		+					
OHIO TRIBUTARIES	WASHINGTON CO	51401040702		MIDDLE FORK BLUE RIVER		3										+ + -		+ +					
OHIO TRIBUTARIES	WASHINGTON CO	51401040702		MIDDLE FORK BLUE RIVER - UNNAMED TRIBUTARY	_	3																	
OHIO TRIBUTARIES	WASHINGTON CO	51401040702	INN0472_T1002	LOCKWOOD BRANCH		3																	-
OHIO TRIBUTARIES	WASHINGTON CO	51401040702	INN0472_T1003	MIDDLE FORK BLUE RIVER - UNNAMED TRIBUTARY	2	3	3																
OHIO TRIBUTARIES	WASHINGTON CO	51401040702	INN0472_T1004	MIDDLE FORK BLUE RIVER - UNNAMED TRIBUTARY	_	3				\Box	\perp	\bot		oxdot		\perp		\bot	\Box		\bot		
OHIO TRIBUTARIES	WASHINGTON CO	51401040702	INN0472_T1005	MIDDLE FORK BLUE RIVER - UNNAMED TRIBUTARY	_	3		\vdash		\vdash	++	++	-	+		+		+	-+	+			
OHIO TRIBUTARIES OHIO TRIBUTARIES	WASHINGTON CO WASHINGTON CO	51401040702 51401040702	INN0472_T1006 INN0472_T1007	MIDDLE FORK BLUE RIVER - UNNAMED TRIBUTARY MIDDLE FORK BLUE RIVER - UNNAMED TRIBUTARY	_	3		\vdash	_	\vdash	++	++	-	+		+		+	\dashv	+	- - - 		-
OHIO TRIBUTARIES	WASHINGTON CO WASHINGTON CO	51401040702	INN0472_11007 INN0472_T1008	MIDDLE FORK BLUE RIVER - UNNAMED TRIBUTARY MIDDLE FORK BLUE RIVER - UNNAMED TRIBUTARY	_	3		\vdash	+	 	+	++	+	+ + -		+ + -		+	++	+	 		-
OHIO TRIBUTARIES	WASHINGTON CO	51401040703	INN0472_11008	WEST FORK BLUE RIVER	_	3					+	++	_	+ + +		+ + -		+	+++	\dashv	 		-
OHIO TRIBUTARIES	WASHINGTON CO	51401040703	INN0473 02	WEST FORK BLUE RIVER	_	3												1 1					
OHIO TRIBUTARIES	WASHINGTON CO	51401040703	INN0473_03	WEST FORK BLUE RIVER	3	3	3																
OHIO TRIBUTARIES	HARRISON CO	51401040703	INN0473_03A	WEST FORK BLUE RIVER	3	3	3																
OHIO TRIBUTARIES	WASHINGTON CO	51401040703	INN0473_04	WEST FORK BLUE RIVER		3				\Box	\perp	\bot		oxdot		\perp		\bot	\Box		\bot		
OHIO TRIBUTARIES	WASHINGTON CO	51401040703	INN0473_T1001	BROCK CREEK		3		\vdash		\vdash	++	+		+		+		+			$\overline{}$		
OHIO TRIBUTARIES	WASHINGTON CO	51401040703	INN0473_T1002	BROCK CREEK	_	3		\vdash			+	+		+		+ + -		+		+	- 		
OHIO TRIBUTARIES OHIO TRIBUTARIES	WASHINGTON CO WASHINGTON CO	51401040703 51401040703	INN0473_T1003 INN0473_T1004	HIGHLAND CREEK HIGHLAND CREEK	_	3		\vdash	-	\vdash	+	++	-	+		+	-	+	+	+	 		-
OHIO TRIBUTARIES	WASHINGTON CO	51401040703	INN0473_T1004	HIGHLAND CREEK - UNNAMED TRIBUTARY	_	3			_		+	+	_	+ + +		+ + -		+ +	++	+	- 		-
OHIO TRIBUTARIES	WASHINGTON CO	51401040703	INN0473_T1005	WEST FORK BLUE RIVER - UNNAMED TRIBUTARY	_	3		\vdash		 	+ +	+	_	+ + -	 	+ + -	-	+ +	1	-+	 		-
OHIO TRIBUTARIES	WASHINGTON CO	51401040703	INN0473_T1006A	WEST FORK BLUE RIVER - UNNAMED TRIBUTARY		3												<u> </u>					-
OHIO TRIBUTARIES	WASHINGTON CO	51401040703	INN0473_T1007	WEST FORK BLUE RIVER - UNNAMED TRIBUTARY	3	3	3																
OHIO TRIBUTARIES	WASHINGTON CO	51401040703	INN0473_T1008	HOGGATT BRANCH	_	3					$\perp \Box$							$\bot \Box$					
OHIO TRIBUTARIES	WASHINGTON CO	51401040703		HOGGATT BRANCH (NORTH OF LAKE SALINDA)	_	3		$\vdash \vdash$			\perp	\perp		+		\perp		+					
OHIO TRIBUTARIES	WASHINGTON CO	51401040703	INN0473_T1008B	HOGGATT BRANCH (NORTH OF LAKE SALINDA)	3	3	3																

BASIN	COUNTY	HYDROLOGIC UNIT CODE	ASSESSMENT UNIT ID	ASSESSMENT UNIT NAME	4	duricité)	St ALL STREET	PUBLIC AL	a sign	Schrift City	Solici) Solici)			Classift, Linguist	produció	Outer of the state		ST JUNE			2045	AN SEE SEE SEE SEE SEE SEE SEE SEE SEE SE	ST THE THE COLOR OF THE COLOR O
OHIO TRIBUTARIES	WASHINGTON CO	51401040703	INN0473_T1009	LAKE SALINDA-UNNAMED INLET	3	3	3									_							
OHIO TRIBUTARIES OHIO TRIBUTARIES	WASHINGTON CO WASHINGTON CO	51401040703 51401040704	INN0473_T1010 INN0474 01	LAKE SALINDA - UNNAMED INLET MILL CREEK	2	3 5A	3					5A	+	_	+ +	-							
OHIO TRIBUTARIES	WASHINGTON CO	51401040704	INN0474_01	MILL CREEK	2	5A	3				+	5A			+ +	+							
OHIO TRIBUTARIES	WASHINGTON CO	51401040704	INN0474_03	GOOSE CREEK	2	5A	3					5A											
OHIO TRIBUTARIES	WASHINGTON CO	51401040704	INN0474_04	GOOSE CREEK	2	5A	3					5A											
OHIO TRIBUTARIES	WASHINGTON CO	51401040704	INN0474_T1001	MILL CREEK - UNNAMED TRIBUTARY	2	5A	3					5A											
OHIO TRIBUTARIES	WASHINGTON CO	51401040704	INN0474_T1002	GOOSE CREEK	2	5A	3				_	5A	+	_	+ +	_							
OHIO TRIBUTARIES OHIO TRIBUTARIES	WASHINGTON CO WASHINGTON CO	51401040704 51401040704	INN0474_T1003 INN0474_T1004	GOOSE CREEK GOOSE CREEK - UNNAMED TRIBUTARY	2	5A 5A	3 2		\vdash	+	-	5A 5A	+	-	+	-							
OHIO TRIBUTARIES	WASHINGTON CO	51401040704	INN0474_T1005	MILL CREEK - UNNAMED TRIBUTARY	2	5A	3					5A											
OHIO TRIBUTARIES	WASHINGTON CO	51401040704	INN0474_T1006A	MILL CREEK - UNNAMED TRIBUTARY	3	5A	3					5A											
OHIO TRIBUTARIES	WASHINGTON CO	51401040704	INN0474_T1007A	MILL CREEK - UNNAMED TRIBUTARY	3	5A	3					5A											
OHIO TRIBUTARIES	WASHINGTON CO	51401040705	INN0475_T1001A	ROSEBUD UNNAMED SINKING STREAM	3	3	3			\perp			$\perp \perp$		\perp	_							
OHIO TRIBUTARIES OHIO TRIBUTARIES	WASHINGTON CO	51401040705	INN0475_T1002A	ROSEBUD UNNAMED SINKING STREAM	3	3	3		$\vdash \vdash$	+		+	\vdash	-	+	+	 	\vdash	_		$\vdash \vdash$		
OHIO TRIBUTARIES OHIO TRIBUTARIES	WASHINGTON CO WASHINGTON CO	51401040705 51401040705	INN0475_T1002B INN0475_T1003A	ROSEBUD UNNAMED SINKING STREAM ROSEBUD - UNNAMED SINKING STREAM	3	-	3		\vdash	++	-	+ + -	++	+	+ +	+	 	 			\vdash	 	
OHIO TRIBUTARIES	WASHINGTON CO	51401040705	INN0475_T1003A	ROSEBUD - UNNAMED SINKING STREAM			3		\vdash				+	\dashv		+						 	
OHIO TRIBUTARIES	WASHINGTON CO	51401040705	INN0475_T1005A	ROSEBUD SINKHOLE AREA	3	3																	
OHIO TRIBUTARIES	WASHINGTON CO	51401040706	INN0476_01	BLUE RIVER	3	5A						5A	-										
OHIO TRIBUTARIES	WASHINGTON CO	51401040706	INN0476_02	BLUE RIVER	2	5A						5A				_							
OHIO TRIBUTARIES OHIO TRIBUTARIES	WASHINGTON CO WASHINGTON CO	51401040706 51401040706	INN0476_T1001A INN0476_T1002A	BLUE RIVER - UNNAMED TRIBUTARY BLUE RIVER - UNNAMED SINKING STREAMS	3	-	3		\vdash				+	-	+++	-							
OHIO TRIBUTARIES	WASHINGTON CO	51401040706	INN0476_T1002A	BLUE RIVER - UNNAMED SINKING STREAMS BLUE RIVER - UNNAMED SINKING STREAMS	3		3		\vdash		-		+		+ +	+							
OHIO TRIBUTARIES	WASHINGTON CO	51401040801	INN0481 01	SINKING CREEK			3																
OHIO TRIBUTARIES	WASHINGTON CO	51401040801	INN0481_01A	SINKING CREEK	3	3	3																
OHIO TRIBUTARIES	WASHINGTON CO	51401040801	INN0481_T1001A	SINKING CREEK - UNNAMED (SINKING) TRIBUTARY	3	3	3																
OHIO TRIBUTARIES	WASHINGTON CO	51401040801	INN0481_T1002A	SINKING CREEK - UNNAMED (SINKING) TRIBUTARY	_	-	3				_		\vdash		+	_							
OHIO TRIBUTARIES OHIO TRIBUTARIES	WASHINGTON CO WASHINGTON CO	51401040801 51401040801	INN0481_T1003 INN0481_T1003A	SINKING CREEK - UNNAMED TRIBUTARY SINKING CREEK - UNNAMED (SINKING) TRIBUTARY	3	3	3 2		\vdash	+	-	+ + -	+	-	+	-							
OHIO TRIBUTARIES	WASHINGTON CO	51401040801	INN0481_T1003A	SINKING CREEK - UNNAMED (SINKING) TRIBUTARY	_	3	3				-												
OHIO TRIBUTARIES	WASHINGTON CO	51401040802	INN0482_01	HONEY CREEK	3	3	3																
OHIO TRIBUTARIES	ORANGE CO	51401040802	INN0482_01A	HONEY CREEK	3	3	3																
OHIO TRIBUTARIES	WASHINGTON CO	51401040802	INN0482_02	HONEY CREEK	3	3	3		\vdash	-+	-		+	_	+	-							
OHIO TRIBUTARIES OHIO TRIBUTARIES	WASHINGTON CO WASHINGTON CO	51401040802 51401040802	INN0482_03A INN0482_04	HONEY CREEK HONEY CREEK	3	3	3		\vdash		-		+		+ +	+							
OHIO TRIBUTARIES	WASHINGTON CO	51401040802	INN0482_05	HONEY CREEK		3	3																
OHIO TRIBUTARIES	WASHINGTON CO	51401040802	INN0482_T1001	DUCK CREEK	3	3	3																
OHIO TRIBUTARIES	WASHINGTON CO	51401040802	INN0482_T1002	STOLER CREEK	3	3	3																
OHIO TRIBUTARIES OHIO TRIBUTARIES	ORANGE CO WASHINGTON CO	51401040802 51401040802	INN0482_T1003 INN0482_T1004	HONEY CREEK - UNNAMED TRIBUTARY HONEY CREEK - UNNAMED TRIBUTARY	3		3		\vdash	-+			+	_	+	-							
OHIO TRIBUTARIES	WASHINGTON CO	51401040802	_	HONEY CREEK - UNNAMED TRIBUTARY	_	3					-		+ +		+ +	+							
OHIO TRIBUTARIES	WASHINGTON CO	51401040802	_	DRY RUN	_	3	_																
OHIO TRIBUTARIES	ORANGE CO	51401040803	INN0483_01A	CIDER FORK	3	3	3																
OHIO TRIBUTARIES	ORANGE CO	51401040803	INN0483_02A	CIDER FORK		3			Щ	\bot			$\perp \top$		$+ \Gamma$			\Box					
OHIO TRIBUTARIES	ORANGE CO	51401040803	INN0483_03	CIDER FORK	_	3	_			+		+-	\vdash		++	+	 	\vdash	_		$\vdash \vdash$		
OHIO TRIBUTARIES OHIO TRIBUTARIES	CRAWFORD CO CRAWFORD CO	51401040803 51401040803	INN0483_04 INN0483_05	CIDER FORK CIDER FORK	_	3	_		\vdash	++	_	+ + -	+	\dashv	+ +	+	 	 			\vdash	 	_
OHIO TRIBUTARIES	CRAWFORD CO	51401040803	INN0483_06	CIDER FORK		3				++	+	 	+	\dashv	+ +	+	 	 				 	
OHIO TRIBUTARIES	ORANGE CO	51401040803	INN0483_T1001	CIDER FORK - UNNAMED TRIBUTARY		3					工					丄							
OHIO TRIBUTARIES	ORANGE CO	51401040803	INN0483_T1002	CIDER FORK - UNNAMED TRIBUTARY		3	_																
OHIO TRIBUTARIES	ORANGE CO	51401040803	INN0483_T1003A	CIDER FORK - UNNAMED TRIBUTARY	_	3	_				_					_							
OHIO TRIBUTARIES OHIO TRIBUTARIES	ORANGE CO ORANGE CO	51401040803 51401040803	INN0483_T1003B INN0483_T1004A	CIDER FORK - UNNAMED TRIBUTARY CIDER FORK - UNNAMED TRIBUTARY	_	3	_			+	_	+-	++	_	++	+	 	\vdash		\vdash	\vdash	- - - 	
OHIO TRIBUTARIES	ORANGE CO	51401040803	INN0483_T1004A	CIDER FORK - UNNAMED TRIBUTARY		3	_		\vdash	++	+	+ + -	+	\dashv	++	+	+ + -	 				 	+
OHIO TRIBUTARIES	ORANGE CO	51401040803	INN0483_T1007	CIDER FORK - UNNAMED TRIBUTARY	_	3							上十			1							
OHIO TRIBUTARIES	CRAWFORD CO	51401040803	INN0483_T1008	CIDER FORK - UNNAMED TRIBUTARY	3	3	3																
OHIO TRIBUTARIES	CRAWFORD CO	51401040803	INN0483_T1008A	FLOOD CREEK		3			oxdot	\Box		\perp	\vdash		+	_	\perp	$oxed{\Box}$				-	
OHIO TRIBUTARIES	ORANGE CO	51401040803	INN0483_T1008B	FLOOD CREEK	_	3			$\vdash \vdash$	+	_	+ + -	+	-	+	+	 	\vdash			$\vdash \vdash$	- - - 	_
OHIO TRIBUTARIES OHIO TRIBUTARIES	CRAWFORD CO CRAWFORD CO	51401040803 51401040803	INN0483_T1009 INN0483_T1009A	CIDER CREEK - UNNAMED TRIBUTARY CIDER CREEK - UNNAMED TRIBUTARY	_	3	_			++	+	+ + -	++	_	+ +	+	 	 				 	
OHIO TRIBUTARIES	CRAWFORD CO	51401040804	INN0484_03	WHISKEY RUN-BRANDYWINE FORK		3	_			- - 	\dashv		+	\dashv	+ +	+						 	
OHIO TRIBUTARIES	CRAWFORD CO	51401040804	INN0484_04	WHISKEY RUN	3	3	3																
OHIO TRIBUTARIES	CRAWFORD CO	51401040804	INN0484_05	WHISKEY RUN	_	3	_			\Box			oxdot										
OHIO TRIBUTARIES	CRAWFORD CO	51401040804	INN0484_06	WHISKEY RUN	_	3	_			+		+-	\vdash		+	+	 	\vdash					
OHIO TRIBUTARIES	CRAWFORD CO	51401040804	INN0484_07	WHISKEY RUN	3	3	3																

BASIN	COUNTY	HYDROLOGIC UNIT CODE	ASSESSMENT UNIT ID	ASSESSMENT UNIT NAME	/si	ATIC LIFE	15 1 15 1 15 1 15 1 15 1 15 1 15 1 15	ME TON SEE	RECOURT CHELL	nd Okola		SOURCE OF THE SO	į į daga	st stell	SE SELECTION	REP REP	Signification of the second of		Suntitud State of the State of	2 0 14 0 14 0 14 0 14 0 14 0 14 0 14 0 1	and article		ANT CONSTITUTE OF THE PARTY OF
OHIO TRIBUTARIES	CRAWFORD CO	51401040804	INN0484 08	WHISKEY RUN	3	2 (40)	7 87 8	\ \ \ \ \ \ \ \ \ \ \ \ \ \ \ \ \ \ \	787	<u> </u>	/ 35/ 4	8/4/	4 4 4 1 1 1 1 1 1 1 1 1 1 1 1 1 1 1 1 1	141, 4	6/ 40/ N	/ 4/	<u>%</u>	//		/ / /		/ / /	
OHIO TRIBUTARIES	CRAWFORD CO	51401040804	_	WHISKEY RUN		3	3			1 1			+ +					+ +					
OHIO TRIBUTARIES	CRAWFORD CO	51401040804		WHISKEY RUN	3	3	3																
OHIO TRIBUTARIES	CLARK CO	51401040303	INN0484_T1001	THOMPSON CREEK	3	3	3																
OHIO TRIBUTARIES	CRAWFORD CO	51401040803		WHISKEY RUN - UNNAMED TRIBUTARY			3	\perp		\perp			+				+	\perp					
OHIO TRIBUTARIES	CRAWFORD CO	51401040804	_	BRANDYWINE FORK	3	3	3	-		+			+	_				+		\rightarrow			
OHIO TRIBUTARIES OHIO TRIBUTARIES	CRAWFORD CO CRAWFORD CO	51401040804 51401040804	_	BRANDYWINE CREEK BRANDYWINE FORK - UNNAMED TRIBUTARY	3	3	3	-+	_	+	-	+ +	+	-			+	+		++	_		
OHIO TRIBUTARIES	CRAWFORD CO	51401040804	INN0484_T1007	WHISKEY RUN - UNNAMED TRIBUTARY	3	3	3			+ +	_		+ +	-				+ +		++	+		
OHIO TRIBUTARIES	CRAWFORD CO	5140104140080		WHISKEY RUN - UNNAMED TRIBUTARY		3	3																
OHIO TRIBUTARIES	CRAWFORD CO	51401040804	INN0484_T1009	WHISKEY RUN - UNNAMED TRIBUTARY	3	3	3																
OHIO TRIBUTARIES	HARRISON CO	51401040805	INN0485_02	BLUE RIVER			3					5A											
OHIO TRIBUTARIES	HARRISON CO	51401040805		BLUE RIVER			3			\perp		5A											
OHIO TRIBUTARIES	HARRISON CO	51401040805		BLUE RIVER			3	-		+	-+	5A	+		\vdash		+	+		+	-		
OHIO TRIBUTARIES OHIO TRIBUTARIES	HARRISON CO HARRISON CO	51401040805 51401040805	_	BLUE RIVER BLUE RIVER			3	\dashv	-	+	+	5A 5A	+		 		+	+		+	-	+ + +	
OHIO TRIBUTARIES	HARRISON CO	51401040805	_	BLUE RIVER		5A		\dashv		+	-+	5A 5A	+ +	+	 		++	++	+		+	+ + +	
OHIO TRIBUTARIES	HARRISON CO	51401040805	_	BLUE RIVER			3	\dashv			\neg	5A	+ +				 	 			1		
OHIO TRIBUTARIES	HARRISON CO	51401040805	_	BLUE RIVER	2	5A						5A											
OHIO TRIBUTARIES	HARRISON CO	51401040805	_	BLUE RIVER		5A				$\perp \Box$		5A	\bot \bot	5A									
OHIO TRIBUTARIES	HARRISON CO	51401040805		BLUE RIVER - UNNAMED TRIBUTARY			3			$\perp \perp$		+	++		\vdash		\perp	+					
OHIO TRIBUTARIES	HARRISON CO	51401040805	_	BLUE RIVER - UNNAMED TRIBUTARY			3			+ +	_	+ +	+				_				-		
OHIO TRIBUTARIES OHIO TRIBUTARIES	HARRISON CO HARRISON CO	51401040805 51401040805		BLUE RIVER - UNNAMED TRIBUTARY BALDY CREEK			3			+ +	-	+ +	+ +					+ +		+++			
OHIO TRIBUTARIES	HARRISON CO	51401040805	_	BLUE RIVER - UNNAMED TRIBUTARY			3			+ +	_		+ +	-				+ +		++	+		
OHIO TRIBUTARIES	HARRISON CO	51401040805	_	BLUE RIVER - UNNAMED TRIBUTARY		_	3																
OHIO TRIBUTARIES	HARRISON CO	51401040805	INN0485_T1007A	BLUE RIVER - UNNAMED TRIBUTARY	3	3	3																
OHIO TRIBUTARIES	HARRISON CO	51401040805	_	BLUE RIVER - UNNAMED TRIBUTARY			3																
OHIO TRIBUTARIES	HARRISON CO	51401040901		BLUE RIVER	3	_	3					5A	+										
OHIO TRIBUTARIES	HARRISON CO	51401040901	_	BLUE RIVER		5A 3	3	-		+	_	5A	+	-			+	+		\rightarrow	-		
OHIO TRIBUTARIES OHIO TRIBUTARIES	HARRISON CO HARRISON CO	51401040901 5140104150010		BLUE RIVER - UNNAMED TRIBUTARY BLUE RIVER - UNNAMED TRIBUTARY			3			+ +	_		+ +				++	+++		++	+		
OHIO TRIBUTARIES	HARRISON CO	51401040901		BLUE RIVER - UNNAMED TRIBUTARY (SINKING STREAM)	3	3	3			1 1			1 1										
OHIO TRIBUTARIES	HARRISON CO	51401040901		BLUE RIVER - UNNAMED TRIBUTARY (SINKING STREAM)	3	3	3																
OHIO TRIBUTARIES	HARRISON CO	51401040901	_	BLUE RIVER - UNNAMED TRIBUTARY (SINKING STREAM)	3	3	3						\perp										
OHIO TRIBUTARIES	HARRISON CO	51401040901	_	BLUE RIVER - UNNAMED TRIBUTARY (SINKING STREAM)	3	_	3						+				\perp						
OHIO TRIBUTARIES OHIO TRIBUTARIES	HARRISON CO HARRISON CO	51401040901 51401040901	_	BLUE RIVER - UNNAMED TRIBUTARY (SINKING STREAM) BLUE RIVER - UNNAMED TRIBUTARY (SINKING STREAM)		_	3		_	+	-	+ +	+ +				+	+		+++	-		
OHIO TRIBUTARIES	HARRISON CO	51401040901	_	BLUE RIVER - UNNAMED TRIBUTARY (SINKING STREAM)			3						+	-				+ +					
OHIO TRIBUTARIES	HARRISON CO	51401040901	_	BLUE RIVER - UNNAMED TRIBUTARY (SINKING STREAM)			3						+ +										
OHIO TRIBUTARIES	HARRISON CO	51401040901	INN0491_T1003I	BLUE RIVER - UNNAMED TRIBUTARY (SINKING STREAM)	3	3	3																
OHIO TRIBUTARIES	HARRISON CO	51401040901		BLUE RIVER - UNNAMED TRIBUTARY (SINKING STREAM)		3																	
OHIO TRIBUTARIES	HARRISON CO	51401040901	_	BLUE RIVER - UNNAMED TRIBUTARY (SINKING STREAM)		3		\perp		\perp			+							\rightarrow			
OHIO TRIBUTARIES OHIO TRIBUTARIES	HARRISON CO HARRISON CO	51401040901 51401040901	_	BLUE RIVER - UNNAMED TRIBUTARY (SINKING STREAM) BLUE RIVER - UNNAMED TRIBUTARY (SINKING STREAM)		3				+	-+	+	+		\vdash		+	++		++	+	+ + -	
OHIO TRIBUTARIES	HARRISON CO	51401040901	_	BLUE RIVER - UNNAMED TRIBUTARY (SINKING STREAM) BLUE RIVER - UNNAMED TRIBUTARY (SINKING STREAM)		3			-	+	+	+ +	+ +		 		+ +	+			+	+ + -	
OHIO TRIBUTARIES	HARRISON CO	51401040901	_	SLICK RUN		3				+ +	+		+ +				+ +	++		++			
OHIO TRIBUTARIES	CRAWFORD CO	51401040901		SLICK RUN	3	3	3																
OHIO TRIBUTARIES	CRAWFORD CO	51401040901	_	SLICK RUN		3																	
OHIO TRIBUTARIES	CRAWFORD CO	51401040901		SLICK RUN		3		-		+		+	+		\vdash		+	+		\rightarrow			
OHIO TRIBUTARIES	CRAWFORD CO	51401040901		SLICK RUN - UNNAMED TRIBUTARY		3		\dashv	-	+	$-\!\!\!+\!\!\!\!-$	+	+	_	\vdash		+	+		++	-	+	
OHIO TRIBUTARIES OHIO TRIBUTARIES	CRAWFORD CO CRAWFORD CO	51401040901 51401040901	_	SLICK RUN - UNNAMED TRIBUTARY SLICK RUN - UNNAMED TRIBUTARY		3		+	-	+	-+	+ + -	+	-	 		+ +	+		++	+	+ + -	
OHIO TRIBUTARIES	CRAWFORD CO	51401040901	_	SLICK RUN - UNNAMED TRIBUTARY		3		++	_	+	-+	+ + -	+ +				+ +	+ +			+	 	
OHIO TRIBUTARIES	CRAWFORD CO	51401040901		SLICK RUN - UNNAMED TRIBUTARY		3					\neg	 	+ +				+ +	+			_		
OHIO TRIBUTARIES	CRAWFORD CO	51401040901	INN0491_T1013	SLICK RUN - UNNAMED TRIBUTARY		3																	
OHIO TRIBUTARIES	CRAWFORD CO	51401040901	_	SLICK RUN - UNNAMED TRIBUTARY		3				\perp			\perp					$\perp \perp$				igspace	
OHIO TRIBUTARIES	CRAWFORD CO	51401040901	_	SLICK RUN - UNNAMED TRIBUTARY		3		-		+		+-	+	_	$\vdash \vdash$		++	+		\rightarrow			
OHIO TRIBUTARIES OHIO TRIBUTARIES	CRAWFORD CO CRAWFORD CO	51401040901 51401040901	INN0491_T1016 INN0491_T1017	SLICK RUN - UNNAMED TRIBUTARY SLICK RUN - UNNAMED TRIBUTARY		3		-	-	+	-+	+	+	-	\vdash		+	++	+		+	+++	
OHIO TRIBUTARIES	CRAWFORD CO	51401040901		SLICK RUN - UNNAMED TRIBUTARY		3				+		++-	+	-	 		++	++	+	++	-	+++	
OHIO TRIBUTARIES	CRAWFORD CO	51401040901	_	SLICK RUN - UNNAMED TRIBUTARY		3				1 1	-		+ +				+	+					
OHIO TRIBUTARIES	HARRISON CO	51401040902	_	HARRISON SPRING		3																	
OHIO TRIBUTARIES	HARRISON CO	51401040902	_	RAMSKY KARST AREA - UNNAMED SINKING STREAM		3							\bot \bot				\bot \Box	\bot					
OHIO TRIBUTARIES	HARRISON CO	51401040902		RAMSKY KARST AREA - UNNAMED SINKING STREAM		3		-		+	-	+	+		\vdash		+	+		-	_	+	
OHIO TRIBUTARIES	HARRISON CO	51401040902	INN0492_T1003A	RAMSKY KARST AREA - UNNAMED SINKING STREAM	3	3	3																

BASIN	COUNTY	HYDROLOGIC UNIT CODE	ASSESSMENT UNIT ID	ASSESSMENT UNIT NAME				/st/	gei	/ Sig					l en	audité /	RANTISUE /	aunite)	e) unit	\$ \ \ \ \ \ \ \ \ \ \ \ \ \ \ \ \ \ \ \	×/.x	35 15 18 0 S	\$	diregi
2.000					A.	ANTIC LIFE S	rest out	ARTION CONTRACTOR	Paring Ordering	a dissi	Referred to the	1	ikit v	ARTA MARAN		MITRIE A	STATEGIFA			\$\\ \\ \\ \\ \\ \\ \\ \\ \\ \\ \\ \\ \\	SHO	3.6 3.7 3.5 1	Stil tell life dis	
OHIO TRIBUTARIES	HARRISON CO	51401040902	_	RAMSKY KARST AREA - UNNAMED SINKING STREAM		3 3																		
OHIO TRIBUTARIES OHIO TRIBUTARIES	HARRISON CO HARRISON CO	51401040902 51401040902	_	RAMSKY KARST AREA - UNNAMED SINKING STREAM RAMSKY KARST AREA - UNNAMED SINKING STREAM		3 3				+		+	-		+ +		+ +							-
OHIO TRIBUTARIES	HARRISON CO	51401040902		RAMSKY KARST AREA - UNNAMED SINKING STREAM		3 3			+ +	+ +		+ +			+++	-								
OHIO TRIBUTARIES	HARRISON CO	51401040903	_	BLUE RIVER		5A 2	2					5A												
OHIO TRIBUTARIES	HARRISON CO	51401040903	INN0493_02	BLUE RIVER		5A 2						5A												
OHIO TRIBUTARIES	HARRISON CO	51401040903	_	BLUE RIVER	_	5A 2			\perp	_		5A	_	 										1
OHIO TRIBUTARIES OHIO TRIBUTARIES	HARRISON CO HARRISON CO	51401040903 51401040903	_	BLUE RIVER BLUE RIVER		5A 2		-	++-	+		5A 5A	+		+	-		+ +				 		-
OHIO TRIBUTARIES	HARRISON CO	51401040903	_	BLUE RIVER - UNNAMED TRIBUTARY		3 3			+ +	+		JA	+		+ +									
OHIO TRIBUTARIES	HARRISON CO	51401040903	_	BLUE RIVER - UNNAMED TRIBUTARY	3	3 3	3																	
OHIO TRIBUTARIES	HARRISON CO	51401040903	_	BLUE RIVER - UNNAMED TRIBUTARY		3 3																		
OHIO TRIBUTARIES	HARRISON CO	51401040903	_	BLUE RIVER - UNNAMED TRIBUTARY	_	3 3			\perp	_		\perp	_	 										1
OHIO TRIBUTARIES OHIO TRIBUTARIES	HARRISON CO HARRISON CO	51401040903 51401040903	INN0493_T1006 INN0493_T1007A	BLUE RIVER - UNNAMED TRIBUTARY BLUE RIVER - UNNAMED TRIBUTARY (SINKING STREAM)		3 3		_		+		+	-		+	_	++-	+ +		_	-			-
OHIO TRIBUTARIES	HARRISON CO	51401040903	_	BLUE RIVER - UNNAMED TRIBUTARY (SINKING STREAM)		3 3		-		+		+++	-		+ +	-	+ +							
OHIO TRIBUTARIES	HARRISON CO	51401040903		BLUE RIVER - UNNAMED TRIBUTARY		3 3																		
OHIO TRIBUTARIES	CRAWFORD CO	51401040904	INN0494_01	DRY RUN	3	3 3	3																	
OHIO TRIBUTARIES	CRAWFORD CO	51401040904	_	DRY RUN		3 3			+			\perp	_											
OHIO TRIBUTARIES	CRAWFORD CO	51401040904	INN0494_03	DRY RUN		3 3			+	+		+	-	 	+ +		+ +				-			1
OHIO TRIBUTARIES OHIO TRIBUTARIES	CRAWFORD CO CRAWFORD CO	51401040904 51401040904	INN0494_T1001 INN0494_T1004	DRY RUN - UNNAMED TRIBUTARY JORDAN CREEK		3 3		+	++-	+		++	-		+ +									+
OHIO TRIBUTARIES	CRAWFORD CO	51401040904	INN0494_T1006	TEXAS CREEK	_	3 3				1 1														
OHIO TRIBUTARIES	HARRISON CO	51401040905	INN0495_01	BLUE RIVER	5A	5A 5	В					5A		5A			5B							
OHIO TRIBUTARIES	HARRISON CO	51401040905	_	BLUE RIVER		5A 5						5A					5B							
OHIO TRIBUTARIES	HARRISON CO	51401040905	_	BLUE RIVER		5A 5		_		+		5A	_	5A		_	5B				-			
OHIO TRIBUTARIES OHIO TRIBUTARIES	HARRISON CO HARRISON CO	5140104150070 51401040905	INN0495_04 INN0495_T1001	BLUE RIVER HICKMAN BRANCH		5A 5		-	+	+		5A	-	5A	+ +	-	5B	+ +						-
OHIO TRIBUTARIES	HARRISON CO	51401040905	INN0495 T1002	HICKMAN BRANCH	_	3 3		_	+ +	+			+	1 1	+ +									
OHIO TRIBUTARIES	HARRISON CO	51401040905	INN0495_T1003A	HICKMAN BRANCH	3	3 3	3																	
OHIO TRIBUTARIES	HARRISON CO	51401040905	INN0495_T1003B	HICKMAN BRANCH		3 3																		
OHIO TRIBUTARIES	HARRISON CO	51401040905	INN0495_T1004	ROCK CREEK		3 3		_	+	+		+	-		+ +			1						-
OHIO TRIBUTARIES OHIO TRIBUTARIES	HARRISON CO HARRISON CO	51401040905 51401040905	INN0495_T1004A INN0495_T1005	ROCK CREEK BLUE RIVER - UNNAMED TRIBUTARY		3 3		-	++-	+		+	+		+	-		+ +				 		
OHIO TRIBUTARIES	HARRISON CO	51401040905	_	SHARPE CREEK		3 3				1 1														
OHIO TRIBUTARIES	HARRISON CO	51401040905	INN0495_T1007	BLUE RIVER - UNNAMED TRIBUTARY	3	3 3	3																	
OHIO TRIBUTARIES	HARRISON CO	51401041002	INN04A2_01	LICK RUN	_	3 3			\perp			\perp			\perp									
OHIO TRIBUTARIES	HARRISON CO HARRISON CO	51401041002 51401041002	INN04A2_T1001A	OHIO RIVER - UNNAMED SPRING		3 3		_	+	+		+	-		+ +			1						-
OHIO TRIBUTARIES OHIO TRIBUTARIES	HARRISON CO	51401041002	INN04A2_T1002A INN04A2_T1003A	OHIO RIVER - UNNAMED TRIBUTARY OHIO RIVER - UNNAMED TRIBUTARY	_	3 3		+	++-	+		++	-		+ +						-			+
OHIO TRIBUTARIES	HARRISON CO	51401041002	_	OHIO RIVER - UNNAMED TRIBUTARY		3 3	_																	
OHIO TRIBUTARIES	HARRISON CO	51401041002	INN04A2_T1005A	OHIO RIVER - UNNAMED TRIBUTARY	_	3 3																		
OHIO TRIBUTARIES	HARRISON CO	51401041002	INN04A2_T1005B	OHIO RIVER - UNNAMED TRIBUTARY		3 3			\perp	_		\perp	_	 										1
OHIO TRIBUTARIES OHIO TRIBUTARIES	HARRISON CO HARRISON CO	51401041002 51401041002	INN04A2_T1006 INN04A2_T1007	OHIO RIVER - UNNAMED TRIBUTARY OHIO RIVER - UNNAMED TRIBUTARY		3 3		_	+	+		+		+	++	_	+	+	\dashv	-		+ + + +		
OHIO TRIBUTARIES	HARRISON CO	51401041002	INN04A2_T1007	OHIO RIVER - UNNAMED TRIBUTARY		3 3		-	+ + -	+		+ +	+	+ +	+ +		+ + -			-	+	+ + + +		
OHIO TRIBUTARIES	HARRISON CO	51401041002	INN04A2_T1009	OHIO RIVER - UNNAMED TRIBUTARY		3 3							丄											
OHIO TRIBUTARIES	HARRISON CO	51401041002	INN04A2_T1010	OHIO RIVER - UNNAMED TRIBUTARY		3 3				$\perp \Box$		$+ \top$		$\perp \perp$	$+$ \top			$\perp \perp$	\perp			\Box		
OHIO TRIBUTARIES	HARRISON CO HARRISON CO	51401041002		OHIO RIVER - UNNAMED TRIBUTARY		3 3		_	+	+		+	+	\vdash	+	-	+		+		+	+		
OHIO TRIBUTARIES OHIO TRIBUTARIES	HARRISON CO	51401041004 51401041004		POTATO RUN POTATO RUN	_	3 3		_	+ + -	+	_	++	+	+ +	+ +	\dashv	+ + -	+ +	+ +	+	+	+ + + +		\vdash
OHIO TRIBUTARIES	HARRISON CO	51401041004		OHIO RIVER - UNNAMED TRIBUTARY		3 3	_	_	+ + -	+		+ +	+	 	+ +	\dashv	+ + -		+ +			 		
OHIO TRIBUTARIES	HARRISON CO	51401041004	_	OHIO RIVER - UNNAMED TRIBUTARY		3 3																		
OHIO TRIBUTARIES	HARRISON CO	51401041004	_	OHIO RIVER - UNNAMED TRIBUTARY		3 3	_			$\perp \Box$				$oxed{\Box}$	$\perp \perp$									
OHIO TRIBUTARIES	HARRISON CO	51401041004	INN04A4_T1004A	OHIO RIVER - UNNAMED TRIBUTARY		3 3		_	+	+		+		\vdash	++	_	+-	+	\dashv		-	 		
OHIO TRIBUTARIES OHIO TRIBUTARIES	HARRISON CO HARRISON CO	51401041004 51401041004	INN04A4_T1005A INN04A4_T1006A	OHIO RIVER - UNNAMED TRIBUTARY OHIO RIVER - UNNAMED TRIBUTARY		3 3			+ + -	+		+ +	+	 	+ +	+	+ + -		+ +			+ + + +		\vdash
OHIO TRIBUTARIES	HARRISON CO	51401041004		OHIO RIVER - UNNAMED TRIBUTARY		3 3		_	+ +	+		+ +	+	 	+ +	\dashv	+ + -					 		
OHIO TRIBUTARIES	HARRISON CO	51401041004		OHIO RIVER - UNNAMED TRIBUTARY		3 3																		
OHIO TRIBUTARIES	HARRISON CO	51401041004	_	OHIO RIVER - UNNAMED TRIBUTARY		3 3						\bot \top	\bot		$\perp \perp \uparrow$									
OHIO TRIBUTARIES	CRAWFORD CO	51401041101	INN04B1_01	CAMP FORK CREEK		5A 3		_	++	+		5A	+	5A	++	_	+	+	+		-	 		\vdash
OHIO TRIBUTARIES OHIO TRIBUTARIES	CRAWFORD CO CRAWFORD CO	51401041101 51401041101	INN04B1_02 INN04B1_02A	CAMP FORK CREEK CAMP FORK CREEK	_	5A 3		+	+	+	\vdash	5A	+	5A	+	+	+ + -	+ +	+	-	+	+ + + +		+
OHIO TRIBUTARIES	CRAWFORD CO	51401041101	INN04B1_T1001	CAMP FORK CREEK - UNNAMED TRIBUTARY		3 3	_	_	++-	+		+ +	+	 	+ +	\dashv	+ + -				+	 		\vdash
OHIO TRIBUTARIES	CRAWFORD CO	51401041101	INN04B1_T1002	CAMP FORK CREEK - UNNAMED TRIBUTARY		3 3							丄											
OHIO TRIBUTARIES	CRAWFORD CO	51401041101	INN04B1_T1003	BIRD HOLLOW CREEK	3	3 3	B																	

BASIN	COUNTY	HYDROLOGIC UNIT CODE	ASSESSMENT UNIT ID		/	duric ut	i distribution of the second	ON STREET	Ord Strate of Bullet	got l	chickop C	ged diss		RECO.	nuit Lagit seek	10 10 10 10 10 10 10 10 10 10 10 10 10 1	AND COLORS	REALIST OF STATE OF S			Hede Art	**************************************		THE THE STATE OF T	, to the state of
OHIO TRIBUTARIES	CRAWFORD CO	51401041101	INN04B1_T1004	BIRD HOLLOW CREEK	3	3	3		-	+ +	-	\vdash	+	_	+	+		+ +			_				
OHIO TRIBUTARIES OHIO TRIBUTARIES	CRAWFORD CO CRAWFORD CO	51401041101 51401041101	INN04B1_T1005 INN04B1 T1006	BIRD HOLLOW CREEK BIRD HOLLOW CREEK	3	3	3		-	+ +	-		+++		+ +	+++		+ +	+ +		-				
OHIO TRIBUTARIES	CRAWFORD CO	51401041101		DOG CREEK	_		3		+							+ +		+ + -	1						
OHIO TRIBUTARIES			INN04B1_T1008		3	3	3																		
OHIO TRIBUTARIES			INN04B1_T1009		3	3	3																		
OHIO TRIBUTARIES	CRAWFORD CO	51401041101	INN04B1_T1010	BROWNSTOWN CREEK	5A		3								5A										
OHIO TRIBUTARIES			INN04B1_T1011		3	3	3		+	+ +	-		+++		+ +	+		+ +	+ +		-	+ +	++++		
OHIO TRIBUTARIES OHIO TRIBUTARIES			INN04B1_T1012 INN04B1_T1013		3	3	3		+	+ +	+				+ +	+++		+ + -			-	+ +			
OHIO TRIBUTARIES	CRAWFORD CO	51401041102	INN04B2_01	OTTER CREEK	2	3	3											1 1							
OHIO TRIBUTARIES	CRAWFORD CO	51401041102	INN04B2_02	OTTER CREEK	2	3	3																		
OHIO TRIBUTARIES	CRAWFORD CO	51401041102	INN04B2_03	OTTER CREEK	2	3	3																		
OHIO TRIBUTARIES	CRAWFORD CO	51401041102	INN04B2_04	OTTER CREEK	2	3	3		+	+	+	\vdash	++		+	+		+	+	\perp	_	++	+		
OHIO TRIBUTARIES OHIO TRIBUTARIES	CRAWFORD CO CRAWFORD CO	51401041102 51401041102	INN04B2_T1001 INN04B2_T1002	OTTER CREEK - UNNAMED TRIBUTARY OTTER CREEK - UNNAMED TRIBUTARY	3	3	3		+	+	_		++	_	+	+		+	+	++	+	+			
OHIO TRIBUTARIES	CRAWFORD CO	51401041102	_	OTTER CREEK - UNNAMED TRIBUTARY	3		3		+	++-	+	\vdash	++	-	++	+	_	++-	+	++		+++	+++		
OHIO TRIBUTARIES	CRAWFORD CO	51401041102	INN04B2_T1003A	OTTER CREEK					\top	+ +	\top	\vdash	+	\dashv	+ +	\dashv		++-					 		
OHIO TRIBUTARIES	CRAWFORD CO	51401041102	INN04B2_T1005	OTTER CREEK - UNNAMED TRIBUTARY		3									5A										
OHIO TRIBUTARIES	CRAWFORD CO	51401041103	INN04B3_01	BOGARD CREEK	3	3	3																		
OHIO TRIBUTARIES	CRAWFORD CO	51401041103	INN04B3_02	BOGARD CREEK	3		3			\perp	_		\perp		+	+		\perp	+						
OHIO TRIBUTARIES OHIO TRIBUTARIES	CRAWFORD CO CRAWFORD CO	51401041103	INN04B3_03	BOGARD CREEK BOGARD CREEK - UNNAMED TRIBUTARY	5A 3	-	3		+	+ +	-		+++		5A	+		+ +	+ +		-	+ +	++++		
OHIO TRIBUTARIES	CRAWFORD CO	51401041102 51401041102	INN04B3_T1001 INN04B3_T1002	BOGARD CREEK - UNNAMED TRIBUTARY			3		+	+ +	+				+ +	+++		+ + -			-	+ +			
OHIO TRIBUTARIES	CRAWFORD CO	51401041103	INN04B3_T1003	BOGARD CREEK - UNNAMED TRIBUTARY			3		+									1							
OHIO TRIBUTARIES	CRAWFORD CO	51401041103	INN04B3_T1004	BRUSHY FORK	2	3	3																		
OHIO TRIBUTARIES	CRAWFORD CO	51401041102	INN04B3_T1004A	BRUSHY CREEK	3	3	3																		
OHIO TRIBUTARIES	CRAWFORD CO	51401041102	INN04B3_T1004B	BRUSHY CREEK - UNNAMED TRIBUTARY	_	 	3		_							\rightarrow									
OHIO TRIBUTARIES OHIO TRIBUTARIES	CRAWFORD CO CRAWFORD CO	51401041102 51401041102	INN04B3_T1004C INN04B3_T1004D	BRUSHY CREEK - UNNAMED INLET TO ENGLISH RESERVOIR BRUSHY CREEK - UNNAMED INLET TO ENGLISH RESERVOIR	3	3	3		+-		-		-	_		+++	-	+ + -	+ +			+			
OHIO TRIBUTARIES	CRAWFORD CO	51401041102	INN04B3_T1004D	BRUSHY CREEK - UNNAMED TRIBUTARY	_	3	3		+	+ +	+			_	+ +	++	-	+ + -	+ +				+ + +		
OHIO TRIBUTARIES	CRAWFORD CO	51401041102	INN04B3_T1006	BRUSHY CREEK - UNNAMED TRIBUTARY	3	3	3																		
OHIO TRIBUTARIES	CRAWFORD CO	51401041102	INN04B3_T1007	BRUSHY CREEK - UNNAMED TRIBUTARY	3	3	3																		
OHIO TRIBUTARIES	CRAWFORD CO	51401041102	INN04B3_T1008	BRUSHY CREEK - UNNAMED TRIBUTARY	3	3	3			\perp			\perp		\perp	\rightarrow		\perp							
OHIO TRIBUTARIES	CRAWFORD CO	51401041102 51401041104	INN04B3_T1009	BOGARD CREEK - UNNAMED TRIBUTARY	3	3	3		+	+ +	-		+++		+ +	+		+ +	+ +		-	+ +	++++		
OHIO TRIBUTARIES OHIO TRIBUTARIES	CRAWFORD CO CRAWFORD CO	51401041104	INN04B4_01 INN04B4_02	STINKING FORK STINKING FORK		3	3		+	+ +	+				+ +	+++		+ + -			-	+ +			
OHIO TRIBUTARIES	PERRY CO	5140104180100	INN04B4_03	STINKING FORK	3	3	3		+									1							
OHIO TRIBUTARIES	CRAWFORD CO	5140104180100	INN04B4_T1001	STINKING FORK - UNNAMED TRIBUTARY	3	3	3																		
OHIO TRIBUTARIES	CRAWFORD CO	5140104180100	INN04B4_T1001A	STINKING FORK - UNNAMED TRIBUTARY	3	-	3						\perp					\bot							
OHIO TRIBUTARIES	CRAWFORD CO	5140104180100	INN04B4_T1002	RUSSELL BRANCH		3			-		_	\vdash			+	+		+ + -							
OHIO TRIBUTARIES OHIO TRIBUTARIES	CRAWFORD CO CRAWFORD CO	51401041104 5140104180100		REASOR BRANCH POTTS CREEK	_	3			+	+ +	+	\vdash	++	-	+	+	-	+	+ +	+++	-	+	++++		
OHIO TRIBUTARIES	CRAWFORD CO	5140104180100	INN04B4_T1005	STINKING FORK - UNNAMED TRIBUTARY		3			+	1						+ +		+ + -	1 1						
OHIO TRIBUTARIES	CRAWFORD CO	5140104180100	INN04B4_T1006	STINKING FORK - UNNAMED TRIBUTARY	3	3	3																		
OHIO TRIBUTARIES	CRAWFORD CO	5140104180100	INN04B4_T1007	STINKING FORK - UNNAMED TRIBUTARY	_	3				$\perp \perp$		$\Box \Box$	\bot \top		+ T				$\perp \top$			$\perp \perp \perp$			
OHIO TRIBUTARIES	CRAWFORD CO	5140104180100	INN04B4_T1008	STINKING FORK - UNNAMED TRIBUTARY	_	3			_	+-	-	\vdash		_	++	+	$-\!\!\!\!+\!\!\!\!\!-$	+	++	+	_	+	+		
OHIO TRIBUTARIES OHIO TRIBUTARIES	CRAWFORD CO CRAWFORD CO	51401041105 51401041105	INN04B5_01 INN04B5_02	LITTLE BLUE RIVER LITTLE BLUE RIVER	_	5A 5A			+	+	+	\vdash	5A 5A	_	++	+		+	+	++	+	+			
OHIO TRIBUTARIES	CRAWFORD CO	51401041105	INN04B5_02 INN04B5_03	LITTLE BLUE RIVER	_	5A			+	+ +	+	 	5A	+	++	+	-	+ +	+ +	++	+	+ +	- - -		
OHIO TRIBUTARIES	CRAWFORD CO	51401041105	INN04B5_04	LITTLE BLUE RIVER	_	5A			1	1			5A		 	1 1		1			\top	1	- -		
OHIO TRIBUTARIES	CRAWFORD CO	51401041105	INN04B5_05	LITTLE BLUE RIVER	_	5A							5A												
OHIO TRIBUTARIES	CRAWFORD CO	51401041105		LITTLE BLUE RIVER	_	5A			_	\perp	_	$\perp \perp$	5A		+ $+$	\perp		\perp	+ $+$	\perp	\perp	$\perp \perp \downarrow$	\bot		
OHIO TRIBUTARIES	CRAWFORD CO	51401041105	INN04B5_07	LITTLE BLUE RIVER LITTLE BLUE RIVER		3	_		+	+	+	\vdash	++	_	+	+		+	+	+	+	+			
OHIO TRIBUTARIES OHIO TRIBUTARIES	CRAWFORD CO CRAWFORD CO	51401041105 51401041105	INN04B5_08 INN04B5_09	LITTLE BLUE RIVER		3			+	+ +	+		++	_	+ +	++	-	+ +	+ +		+	+ +	+++		
OHIO TRIBUTARIES	CRAWFORD CO	51401041105	INN04B5_09	LITTLE BLUE RIVER		3			+	+ +	_		++	_	+ +	++	-	+ +	+ +		+	+ +	+ + +		
OHIO TRIBUTARIES	CRAWFORD CO	51401041105	INN04B5_11	LITTLE BLUE RIVER	_	3			1																
OHIO TRIBUTARIES	CRAWFORD CO	51401041105	INN04B5_12	LITTLE BLUE RIVER	_	3																			
OHIO TRIBUTARIES	CRAWFORD CO	51401041105	INN04B5_T1001	LITTLE BLUE RIVER (OXBOW)	_	3				\perp		\Box	\perp		$\perp \perp \perp$	\perp		$\perp \perp \perp$	$\perp \perp \perp$			$\perp \perp \downarrow$	\bot		
OHIO TRIBUTARIES	CRAWFORD CO	51401041105	INN04B5_T1002	LITTLE BLUE RIVER - UNNAMED TRIBUTARY		3			+	+	+	\vdash	++	-	+	+	-	+	+	+	+	+			
OHIO TRIBUTARIES OHIO TRIBUTARIES	CRAWFORD CO CRAWFORD CO	51401041105 51401041105	INN04B5_T1003 INN04B5_T1004	LITTLE BLUE RIVER - UNNAMED TRIBUTARY LITTLE BLUE RIVER - UNNAMED TRIBUTARY	_	3			+	+ +	+	+	+	+	+ +	+	-	+ +	+ +	++	+	+ +	+ + +		
OHIO TRIBUTARIES	CRAWFORD CO	51401041105	INN04B5_T1004	LITTLE BLUE RIVER - UNNAMED TRIBUTARY	_	3			+	+ +	+	\vdash	+	\dashv	+ +	++		+ + -	+ +	++	+	+ +	+++		
OHIO TRIBUTARIES	CRAWFORD CO	51401041105	INN04B5_T1006	LITTLE BLUE RIVER - UNNAMED TRIBUTARY	_	3			┸																
OHIO TRIBUTARIES	CRAWFORD CO	51401041105	INN04B5_T1007	LITTLE BLUE RIVER - UNNAMED TRIBUTARY	3	3	3																		

										//		///				anunités /	Į siti /					
BASIN	COUNTY	HYDROLOGIC UNIT CODE	ASSESSMENT UNIT ID	ASSESSMENT UNIT NAME		(A)	\$ 18 18 18 18 18 18 18 18 18 18 18 18 18	APTION SE	Jugger /			,	GEN /	<i>//</i>	NOTIC ON	JED JEZ HE	ki nigo gain		S WATER!	des/	1	STATE AND SOUTH
						Chill State	ST ST ST	ICMA!	KININGHIA (AD)	WILL CHICK	ORPER DION	\$ 55 E	Skir of	ABITAT MAPARA		MERCE TO	NING GRET			//		/ ti/ title/
OHIO TRIBUTARIES	CRAWFORD CO	51401041105	INN04B5_T1008	LITTLE BLUE RIVER - UNNAMED TRIBUTARY	_	3 3	3	Ì														
OHIO TRIBUTARIES	CRAWFORD CO	51401041105	INN04B5_T1009	LITTLE BLUE RIVER - UNNAMED TRIBUTARY	_	3 3	3		\perp		 											
OHIO TRIBUTARIES OHIO TRIBUTARIES	CRAWFORD CO CRAWFORD CO	51401041105 51401041105	INN04B5_T1010 INN04B5_T1010A	LITTLE BLUE RIVER - UNNAMED TRIBUTARY LITTLE BLUE RIVER - UNNAMED TRIBUTARY	_	3 3		_	+	-			-		+ +	+						
OHIO TRIBUTARIES	CRAWFORD CO	51401041105	INN04B5 T1011	LITTLE BLUE RIVER - UNNAMED TRIBUTARY	_	3 3																
OHIO TRIBUTARIES	CRAWFORD CO	51401041105	INN04B5_T1012	LITTLE BLUE RIVER - UNNAMED TRIBUTARY	3	3 3	3															
OHIO TRIBUTARIES	CRAWFORD CO	51401041105	INN04B5_T1013	LITTLE BLUE RIVER - UNNAMED TRIBUTARY	_	3 3																
OHIO TRIBUTARIES	CRAWFORD CO	51401041106	INN04B6_01	TURKEY FORK	_	2 3		_	+		 					+			+ +			
OHIO TRIBUTARIES OHIO TRIBUTARIES	CRAWFORD CO CRAWFORD CO	51401041106 51401041106	INN04B6_02 INN04B6_03	TURKEY FORK JABY CREEK	_	2 3			+ +		 				+ +	1			1			
OHIO TRIBUTARIES	CRAWFORD CO	51401041106	INN04B6_04	TURKEY FORK	_	2 3																
OHIO TRIBUTARIES	CRAWFORD CO	51401041106	INN04B6_T1001	TURKEY CREEK - UNNAMED TRIBUTARY	3	3 3	3															
OHIO TRIBUTARIES	CRAWFORD CO	51401041106	INN04B6_T1002	TURKEY CREEK - UNNAMED TRIBUTARY	_	3 3																
OHIO TRIBUTARIES	CRAWFORD CO	51401041106	INN04B6_T1003	JABY CREEK	_	2 3				_			_		+ +	_						
OHIO TRIBUTARIES OHIO TRIBUTARIES	CRAWFORD CO CRAWFORD CO	51401041106 51401041106	INN04B6_T1004 INN04B6_T1004A	JABY CREEK - UNNAMED TRIBUTARY JABY CREEK - UNNAMED TRIBUTARY		3 3			++	_	\vdash	++	+	\vdash	++	+	\dashv		+	+	- -	
OHIO TRIBUTARIES	CRAWFORD CO	51401041106	INN0486_T1004A	JABY CREEK	_	2 3		+	+	-	+ +	+	+		+ +	\dashv	++	_	+ + -	+ +		
OHIO TRIBUTARIES	CRAWFORD CO	51401041106	INN04B6_T1006	TURKEY FORK - UNNAMED TRIBUTARY	_	2 3	3		1 1						1	+ +			1			
OHIO TRIBUTARIES	CRAWFORD CO	51401041106	INN04B6_T1006A	TURKEY FORK - UNNAMED TRIBUTARY	_	3 3	3															
OHIO TRIBUTARIES	CRAWFORD CO	51401041106	INN04B6_T1007	TURKEY FORK - UNNAMED TRIBUTARY	_	2 3			+		\vdash	+	_	\vdash	++	\dashv	\dashv		+	+		
OHIO TRIBUTARIES OHIO TRIBUTARIES	CRAWFORD CO CRAWFORD CO	51401041106 51401041107	INN04B6_T1008 INN04B7 01	LOW GAP BRANCH LITTLE BLUE RIVER	_	2 3			+++		 					-	-		+ +			
OHIO TRIBUTARIES	CRAWFORD CO	51401041107	INN04B7_01 INN04B7_02	LITTLE BLUE RIVER	_	2 5		_									5B					
OHIO TRIBUTARIES	CRAWFORD CO	51401041107	INN04B7_03	LITTLE BLUE RIVER	_	2 5											5B					
OHIO TRIBUTARIES	CRAWFORD CO	51401041107	INN04B7_T1001	LITTLE BLUE RIVER - UNNAMED TRIBUTARY	3	3 3	3															
OHIO TRIBUTARIES	CRAWFORD CO	51401041107	INN04B7_T1002	LITTLE BLUE RIVER - UNNAMED TRIBUTARY		3 3	\rightarrow		\perp		\perp				\perp	\perp						
OHIO TRIBUTARIES	CRAWFORD CO	51401041107	INN04B7_T1003	LITTLE BLUE RIVER - UNNAMED TRIBUTARY	_	3 3				_			_		+ +							
OHIO TRIBUTARIES OHIO TRIBUTARIES	CRAWFORD CO CRAWFORD CO	51401041107 51401041107	INN04B7_T1004 INN04B7_T1005	MILL CREEK MILL CREEK - UNNAMED TRIBUTARY	_	3 3			+		 					+			1			
OHIO TRIBUTARIES	CRAWFORD CO	51401041107	INN04B7_T1006	MILL CREEK - UNNAMED TRIBUTARY	_	3 3																
OHIO TRIBUTARIES	CRAWFORD CO	51401041107	INN04B7_T1007	MILL CREEK - UNNAMED TRIBUTARY	3	3 3	3															
OHIO TRIBUTARIES	CRAWFORD CO	51401041107	INN04B7_T1008	MILL CREEK - UNNAMED TRIBUTARY	_	3 3	\rightarrow															
OHIO TRIBUTARIES	CRAWFORD CO	51401041107	INN04B7_T1009	MILL CREEK - UNNAMED TRIBUTARY		3 3		_	+	-	\vdash		-		+							
OHIO TRIBUTARIES OHIO TRIBUTARIES	CRAWFORD CO CRAWFORD CO	51401041107 51401041107	INN04B7_T1010 INN04B7_T1011	MILL CREEK - UNNAMED TRIBUTARY LITTLE BLUE RIVER - UNNAMED TRIBUTARY	_	3 3		_														
OHIO TRIBUTARIES	PERRY CO	51401041201	INN04C1_01	OIL CREEK	_	3 3																
OHIO TRIBUTARIES	PERRY CO	51401041201	INN04C1_02	OIL CREEK		2 3	3				ţ	5A										
OHIO TRIBUTARIES	PERRY CO	51401041201	INN04C1_T1001	EWING CREEK	_	3 3	3		\perp		\perp					\perp						
OHIO TRIBUTARIES OHIO TRIBUTARIES	PERRY CO PERRY CO	51401041201 51401041201	INN04C1_T1002 INN04C1_T1003	SPRINKLE CREEK JUBIN CREEK	3	3 3	3	_	+		 					+			+ +			
OHIO TRIBUTARIES	PERRY CO	51401041201	INN04C1_T1003	DRY RUN		3 3		_														
OHIO TRIBUTARIES	PERRY CO	51401041201	INN04C1 T1005	CHESTNUT FORK	_	3 3																
OHIO TRIBUTARIES	PERRY CO	51401041202	INN04C2_01	LITTLE OIL CREEK	5A	5A 3	3				į	5A 5A		5A								
OHIO TRIBUTARIES	PERRY CO	51401041202	INN04C2_02	LITTLE OIL CREEK		5A 3			\perp			5A 5A		5A	\perp	\dashv	\dashv		 	+		
OHIO TRIBUTARIES OHIO TRIBUTARIES	PERRY CO	51401041202	INN04C2_T1001 INN04C2_T1002	LITTLE OIL CREEK - UNNAMED TRIBUTARY	_	5A 3		_	++	_	++:	5A 5A	_	\vdash	+	+	\dashv		+ +	+ +	- - 	
OHIO TRIBUTARIES	PERRY CO	51401041202	INN04C2_T1002 INN04C2_T1003	LITTLE OIL CREEK - UNNAMED TRIBUTARY	_	3 3		\dashv	++	_	++	+	+	\vdash	++	+	\dashv	_	++-	+		
OHIO TRIBUTARIES	PERRY CO	51401041202	INN04C2_T1004	BEAR CREEK	_	3 3			1 1						1 1	+ +			 			
OHIO TRIBUTARIES	PERRY CO	51401041202	INN04C2_T1005	LITTLE OIL CREEK - UNNAMED TRIBUTARY	_	3 3																
OHIO TRIBUTARIES	PERRY CO	51401041203	INN04C3_01	OIL CREEK	_	2 3			+		\vdash	+		F.	+	\rightarrow	-		+	+		
OHIO TRIBUTARIES OHIO TRIBUTARIES	PERRY CO PERRY CO	51401041203 51401041203	INN04C3_02 INN04C3_03	OIL CREEK OIL CREEK-CLOVER LICK	_	3 3		_	+		+	+	_	5A	+	+			+	+		
OHIO TRIBUTARIES	PERRY CO	51401041203	INN04C3_03 INN04C3 T1001	OIL CREEK - UNNAMED TRIBUTARY	_	3 3		+	+	_	+ +	+	+		++	+	++	_	+ +	+ +		
OHIO TRIBUTARIES	PERRY CO	51401041203	INN04C3_T1002	BALD KNOB CREEK	_	3 3			+							+ +			1			
OHIO TRIBUTARIES	PERRY CO	51401041203	INN04C3_T1003	INDIAN FORK		3 3																
OHIO TRIBUTARIES	PERRY CO	51401041203	INN04C3_T1004	INDIAN FORK - UNNAMED TRIBUTARY	_	3 3			\perp						\perp	\dashv	\dashv		 	+		
OHIO TRIBUTARIES OHIO TRIBUTARIES	PERRY CO PERRY CO	51401041203 51401041203	INN04C3_T1005 INN04C3_T1006	INDIAN FORK - UNNAMED TRIBUTARY ASH HOUSE BRANCH	_	3 3		+	+	-	\vdash	+	_	 	+ +	+	\dashv		+ +	+		
OHIO TRIBUTARIES OHIO TRIBUTARIES	PERRY CO	51401041203	INN04C3_T1006 INN04C3_T1007	OIL CREEK - UNNAMED TRIBUTARY	_	3 3		+	+	-	++	++	+	 	+ +	++	+	-	+ +	+ +		
OHIO TRIBUTARIES	PERRY CO	51401041203	INN04C3_T1007	WEBB BRANCH	_	3 3		\dashv	+				+		+	+ +	\dashv		+ +	1 1		
OHIO TRIBUTARIES	PERRY CO	51401041203	INN04C3_T1009	CLOVER LICK CREEK	3	3 3	3															
OHIO TRIBUTARIES	PERRY CO	51401041203	INN04C3_T1010	OIL CREEK - UNNAMED TRIBUTARY	_	3 3			\bot \top		$\Box \top$			$\Box \Box$	$\perp T$	\Box				\bot		
OHIO TRIBUTARIES	HARRISON CO	5140104140010	INN04E1_T1040	BLUE RIVER	_	5A 3		_	++	_	\vdash	5A	_	\vdash	++	\dashv	\dashv		+-	+ 1		
OHIO TRIBUTARIES OHIO TRIBUTARIES	CRAWFORD CO CRAWFORD CO	51401041203 51401041203	INN04E3_T1001A INN04E3_T1002A	OHIO RIVER - UNNAMED TRIBUTARY OHIO RIVER - UNNAMED TRIBUTARY	_	3 3		_	+	-	\vdash	++	_		+ +	+	\dashv		+ + -	+ +		
OHIO TRIBUTARIES	CRAWFORD CO	51401041203		OHIO RIVER - UNNAMED TRIBUTARY	_	3 3		-	+ +						+ +	+ +		-	+ +	+		
				1																		

BASIN	COUNTY	HYDROLOGIC UNIT CODE	ASSESSMENT UNIT ID		\$º	STILL SEE	SE USS	Jane Ton	tel supri	a de soule de	display del	Sold Sold		SET CON	alit in	A COLO	CHINGED SOLIT MEET	CHILLS TO STATE OF THE STATE OF	Se de la la la la la la la la la la la la la	A SHIESTE		\$5 ² 20.045	AND STATE OF THE S		INCO SOLIO
OHIO TRIBUTARIES		51401041203	INN04E3_T1004A	OHIO RIVER - UNNAMED TRIBUTARY	3	3 3	3					_		_	+		\vdash	_		_					
OHIO TRIBUTARIES OHIO TRIBUTARIES	CRAWFORD CO PERRY CO	51401041203 51401041203	INN04E3_T1005A INN04E3_T1006A	OHIO RIVER - UNNAMED TRIBUTARY OHIO RIVER - UNNAMED TRIBUTARY		3 3	3					-	+ +	-	+		 								
OHIO TRIBUTARIES	PERRY CO	51401041203	INN04E3_T1000A	OHIO RIVER - UNNAMED TRIBUTARY		3 3	3					_	1 1	+	1 1		 								
OHIO TRIBUTARIES	PERRY CO	51401041203	INN04E3_T1008A	OHIO RIVER - UNNAMED TRIBUTARY	3	3 3	3																		
OHIO TRIBUTARIES		51401041203	INN04E3_T1009A	OHIO RIVER - UNNAMED TRIBUTARY	3	3 3	3																		
OHIO TRIBUTARIES	PERRY CO	51401041203	INN04E3_T1010A	OHIO RIVER - UNNAMED TRIBUTARY	3	3 3	3	\sqcup							\perp										
OHIO TRIBUTARIES	PERRY CO	51401041403	INN04E3_T1011A	MILL CREEK	3	3 3	3	\vdash			_		+ +	-	+		+ +	-						+ -	
OHIO TRIBUTARIES OHIO TRIBUTARIES		51401041203 51401041203	INN04E3_T1012A INN04E3_T1012B	KNOB CREEK MILL CREEK	3	3 3	3					-	+ +	-	+		 							+ +	
OHIO TRIBUTARIES		51401041203	INN04E3_T1013A	OHIO RIVER - UNNAMED TRIBUTARY	3	3 3	3					_	1 1	+	1 1		 								
OHIO TRIBUTARIES		51401041203	INN04E3_T1014A	LITTLE POISON CREEK	3	3 :	3																		
OHIO TRIBUTARIES	PERRY CO	51401041203	INN04E5_T1001A	OHIO RIVER - UNNAMED TRIBUTARY	3	3 3	3																		
OHIO TRIBUTARIES		51401041405	INN04E5_T1002A	OHIO RIVER - UNNAMED TRIBUTARY	3	3 3	3	\vdash	\perp				+		+		\vdash	_		_					
OHIO TRIBUTARIES		51401041405	INN04E5_T1003A	OHIO RIVER - UNNAMED TRIBUTARY	3	3 3	3	\vdash	\vdash	-		_	+	_	++		\vdash	\dashv	-	-		\vdash		+	
OHIO TRIBUTARIES OHIO TRIBUTARIES		5140104080060	INN04J4_T1002 INN04P1009 00	ULRICH LAKE	3	3 3	_	\vdash	- 				+ +	+	++	-	+	\dashv	+	-		+ +			+
OHIO TRIBUTARIES		5140104080000	INN04P1010 00	BRAZILS LAKE		3 3						_	+ +	_	+			\dashv	+	1			+ + +		
OHIO TRIBUTARIES		5140104050040	INN04P1011_00	FARRIS LAKE		3 3	_								上十										
OHIO TRIBUTARIES	FLOYD CO	5140104080060	INN04P1012_00	FLOYDS KNOBS LAKE	3	3 3	3																		
OHIO TRIBUTARIES		5140104080090	INN04P1013_00	GEORGETOWN LAKE	3		3	\sqcup							\perp										
OHIO TRIBUTARIES		5140104080070	INN04P1014_00	GREENVILLE RESERVOIR	_		3			\rightarrow		_	+	_	+	_	\vdash		_	+					
OHIO TRIBUTARIES OHIO TRIBUTARIES		5140104080070 5140104100040	INN04P1015_00 INN04P1016_00	MOUNT SAINT FRANCES LAKE OVERFLOW POND	3		3	\vdash		+		-	+ +		+	-	+ +	-	-	-				+ +	
OHIO TRIBUTARIES		5140104100040	INN04P1017_00	PALMYRA LAKE			3			+++	-	-	+ +	-	+ +	-	+ +		-	+					
OHIO TRIBUTARIES		5140104090090	INN04P1018_00	PINE SPRINGS LAKE		3 3	3								1 1		1 1								
OHIO TRIBUTARIES	HARRISON CO	5140104010010	INN04P1019_00	SAINT PETERS LAKE	3	3 3	3																		
OHIO TRIBUTARIES	HARRISON CO	5140104130070	INN04P1020_00	BUFFALO TRACE LAKE	_	3 3	3								\perp										
OHIO TRIBUTARIES	CLARK CO	5140104080050	INN04P1021_00	STUMBLER LAKE		3 3	3					_		_	+		\vdash	_		_					
OHIO TRIBUTARIES		5140104080040 5140104150060	INN04P1022_00 INN04P1023_00	SCOTTSVILLE LAKE WYANDOTTE LAKE	3	3 3	3	\vdash			_		+ +	-	+		+ +	-						+ +	
OHIO TRIBUTARIES		5140104180070	INN04P1023_00	ENGLISH RESERVOIR	3		3 3				-	-		_	+		+ +								
OHIO TRIBUTARIES		5140104180010	INN04P1025 00	TIMBERLIN LAKE	3	3 3	3								1 1		1 1								
OHIO TRIBUTARIES		5140104130040	INN04P1026_00	SOUTH BOSTON LAKE	3	3 3	3																		
OHIO TRIBUTARIES		5140104090060	INN04P1027_00	CORYDON WATERWORKS RESERVOIR NO. 2	3	3 :	3 3								\perp										
OHIO TRIBUTARIES		5140104090060	INN04P1028_00	CORYDON WATERWORKS RESERVOIR NO. 1	3	3 3	3 3	F.A.				_		_	+		\vdash	_							
OHIO TRIBUTARIES OHIO TRIBUTARIES		5140104120040 5140104130040	INN04P1029_00 INN04P1030 00	SALINDA, LAKE HEINE LAKE	3		3 5A	5A			-		+ +		+ +		 	-	-				5A		
OHIO TRIBUTARIES		5140104130030	INN04P1031 00	BURL JEAN LAKE	3	3 :	3								+ +										
OHIO TRIBUTARIES	WASHINGTON CO	5140104130040	INN04P1032_00	JORDON PEKIN LAKE	3	3 3	3																		
OHIO TRIBUTARIES		5140104080050	_	HUBER BROTHERS LAKE		3 3	_																		
OHIO TRIBUTARIES		5140104090090		LANESVILLE RESERVOIR	_	3 3	_	\vdash					+ +	_	+										
OHIO TRIBUTARIES OHIO TRIBUTARIES		5140104090090 5140104080060	INN04P1035_00 INN04P1036_00	LUTHERAN LAMENS LAKE PATTISON LAKE		3 3						-	+ +	_	+	_	+			+					
OHIO TRIBUTARIES		5140104080060	INN04P1036_00	FLOYDS KNOBS WATER SUPPLY LAKE		3 3	_		 	+	_		+ +	\dashv	++	-	+ +	\dashv	-+			1 1	- - - - - - - - - 		
OHIO TRIBUTARIES		5140104050020	_	SEVEN SPRINGS LAKE	_	3 3																			
PATOKA RIVER	ORANGE CO	51202090101	INP0911_01	PATOKA RIVER	_	5A 3	_						5A												
PATOKA RIVER	ORANGE CO	51202090101	INP0911_02	PATOKA RIVER	_	2 3	_	\vdash	-	-			+	-	+		\vdash	-					-++-		
PATOKA RIVER PATOKA RIVER	ORANGE CO ORANGE CO	51202090101 51202090101	INP0911_T1001 INP0911 T1002	FUDGE CREEK PATOKA RIVER - UNNAMED TRIBUTARY	_	2	_	\vdash	-	-		_	+	_	++	_	\vdash	-	-	-		 		+	
PATOKA RIVER	ORANGE CO	51202090101	INP0911_11002	PATOKA RIVER - UNNAMED TRIBUTARY	_	3 3	_	\vdash	\vdash	+	-+	-	+	+	+ +	_	+	\dashv	-+	+		1	- 	+	
PATOKA RIVER	ORANGE CO	51202090101	INP0911_T1004	PATOKA RIVER - UNNAMED TRIBUTARY		2 :	_			\dashv	-+			\dashv	+ +	_		\dashv	\dashv						
PATOKA RIVER	ORANGE CO	51202090101	INP0911_T1005	BACON CREEK	2	2	3																		
PATOKA RIVER	ORANGE CO	51202090101	INP0911_T1006	BACON CREEK - UNNAMED TRIBUTARY		3 3		oxdot	\Box T	$\perp \perp \exists$			$\perp \Gamma$		$+ \top$		$\perp \perp$	$\perp \perp = 1$				Щ	\bot	\bot	
PATOKA RIVER	ORANGE CO	51202090102	INP0912_01	PATOKA RIVER		5A 3		$\vdash \vdash$		-		5A			++	_	\vdash	\dashv	+	_	\vdash	 		+	
PATOKA RIVER PATOKA RIVER	ORANGE CO ORANGE CO	51202090102 51202090102	INP0912_02 INP0912_T1001	PATOKA RIVER HOGS DEFEAT CREEK		2 3		\vdash	\vdash	+		5A 5A		_	++	_	++	\dashv	+	-	 		- -	+	
PATOKA RIVER	ORANGE CO	51202090102	INP0912_T1001	UNDERWOOD HOLLOW	_	5A 3	_	 	\vdash			_	5A	+	+ +		+ +	\dashv	-+					+ +	
PATOKA RIVER	ORANGE CO	51202090102	INP0912_T1003	DILLARD CREEK		2						5A			+				\top				1 1 1		
PATOKA RIVER	ORANGE CO	51202090102	INP0912_T1004	PATOKA RIVER - UNNAMED TRIBUTARY		2 3	_					5A													
PATOKA RIVER	ORANGE CO	51202090102	INP0912_T1005	PATOKA RIVER - UNNAMED TRIBUTARY	_	2 3	_	\Box		-		5A			\perp			\Box	-			igspace	-		
PATOKA RIVER	ORANGE CO	51202090102	INP0912_T1006	YOUNGS CREEK	_	2 3	_	\vdash	\vdash	-		5A	+	_	++		\vdash	\dashv	-	-		\vdash			
PATOKA RIVER PATOKA RIVER	CRAWFORD CO CRAWFORD CO	5120209010070 51202090103	INP0913_T1001 INP0913_T1002	SYCAMORE CREEK PATOKA RIVER INLET	_	3	_	\vdash	\vdash	+			++	_	++	_	++	\dashv	+	-	 		- -	+	
PATOKA RIVER	CRAWFORD CO	51202090103		PATOKA RIVER INLET	_	3 3	_	 	 				+ +	_	+		+ +	\dashv	\dashv			 	- - - - - - - - - 		
PATOKA RIVER	CRAWFORD CO	51202090103		PATOKA RIVER INLET	_	3 3	_	\vdash					1		+ +								1 1 1		

Description																and different for the second	LINE OF THE PROPERTY OF THE PR	LEE!		//		\$ \ \\ \\ \\ \\ \\ \\ \\ \\ \\ \\ \\ \\	JEO!
Proceedings Proceedings Process Proces	BASIN	COUNTY	HYDROLOGIC UNIT CODE	ASSESSMENT UNIT ID	ASSESSMENT UNIT NAME		SUBTICITE!	St JSt St METION CO	Seriour Series Co	32 32 32 S	/ 44/ 59/		CARMITÉ SE	ANGEL SECTION	SOLIED SOLIE	THE CHAIN	SI I SI	2 (4 (2 (2 (2 (2 (2 (2 (2 (2 (2 (2 (2 (2 (2	cidi (Akir)	AND SHOR STATE STATE	Silvini virili si	3/	
Part Part	PATOKA RIVER	CRAWFORD CO	51202090103	INP0913 T1005	PATOKA RIVER INLET	3	3	3 8	/ PY/	<i>\$</i> \$\ \(\frac{\partial}{\partial}\)	/ &/	47 47 4	×/ «/	41, 14,	/ N/ N	/ 8/ 4	/ %/ «/		+				
December December		_		_		_		3		 													
				_		_																	
December December				_		_				+++	_	+ +	+ +				+		+ +			+	\vdash
Transport Tran				_		_							+ +										
Miles		_		_				3															
March Marc				_		_																	
March Marc		_		_		_				+							+++						
Proceedings Proceedings Proceedings Processing		_		_		_				+		+ +	+ +				 		+ +			+ + -	
Property Property				_		_		\rightarrow											1 1				
Property April Prop	PATOKA RIVER	ORANGE CO	51202090104	INP0914_T1008	INELT TO PATOKA LAKE	3	3	3															
Process 1000				_				3	-	+			++	\dashv			+++		+			 	
Miles Mile				_		_		3	_	+++	_			\dashv	_	5Δ	++		+	+	 	+	
MARCHAND MARCHEST MARCHAND				_				3	_	 	\dashv			++	-		 		+ +			+ + -	
MATCH MARCH MARC				_		5A	5A :	3				5A											
MYSOLAMPS MYS						_		3		\perp		$\perp \top$	$\perp T$	\Box	\top		\perp		$\perp \top$				\Box
MOTOR ACCESS 1,0000000000 MOTORS 1,0000000000 MOTORS 1,0000000000 MOTORS 1,0000000000 MOTORS 1,000000000 MOTORS 1,0000000000 MOTORS 1,0000000000 MOTORS 1,000000000 MOTORS 1,0000000000 MOTORS 1,0000000000 MOTORS 1,000000000 MOTORS 1,0000000000 MOTORS 1,0000000000 MOTORS 1,000000000 MOTORS 1,000000000000000000000000000000000000				_		_		3	-	+++		++-	+ +				+		+ +				
## APPER DOUBLE CO 1200000200 IMPRES 2 1		_		_		_		3		+		+ +	+ +				 		+ +				
NATIONAL PROPERTY OCCURRENCE OF 1333000000 MORPHS TODGE AND AND ADMINISTRATION OF THE PROPERTY		_		_		_													1 1				
ACTION ADVISED. CONTROLLED		_		_		_		3															
MOVEMBER (MANY GROUP OF JAMES 1989) MIRPOR (1989) MIRROR (1989) MIRPOR (1989) MIRROR (1989) MIRPOR (1989) MIRROR (_		_		_				\perp		\perp											\vdash
MATCHA MENTER TOURISS CO. MATCHA MENTER TOURISS				_						+	_		+ +				+	-		-			
NOTICE ADDRESS OF NOTICE CORES				_		_				+++									+ +				
PATOLA MAYER CAMAMET CO \$1200000000 PATOLA LARGE MAYER CAMAMAD TRAIL TAKEN C		DUBOIS CO		_	PAINTER CREEK	3	3	3															
APACIDA RANGE CO \$12,00090005 RP0991 (12008 DORAN BRANGE) T. S.				_						\bot													
APTIONA AWER COMMANG CO \$120,000165 PROPERTY 1		_		_					-	+++		++-	+ +				+		+ +				$\overline{}$
HACTICA RIVER DURISCY CO. \$12,000000000 PROPERLY DO. \$12,0000000000 PROPERLY DO. \$12,00000000000 PROPERLY DO. \$12,00000000000 PROPERLY DO. \$12,000000000000 PROPERLY DO. \$12,000000000000 PROPERLY DO. \$12,000000000000 PROPERLY DO. \$12,000000000000 PROPERLY DO. \$12,00000000000 PROPERLY DO. \$12,00000000000000 PROPERLY DO. \$12,000000000000000000000000000000000000						_		\rightarrow	+	+++			+ +					-	+ +				
PATOLA RIVER 0.MBGS CO \$12,0200002010 NP9921 00 PATONA RIVER 0.MBGS CO \$12,0200002011 NRIVER	_		_				3																
PATOMA RIVER DUBOIS CO \$12020002031 NR0921_012 MALL CREEK LIMBARD TRIBUTARY \$3 3 3 3 3 3 3 3 3				_		_																	
PATONA RIVER DRANGE CO \$1320200021 NP0921 QJ MALL CREEK - UNMAND TRIBUTARY \$3 \$3 \$1 \$1 \$1 \$1 \$1 \$1		_		_		_		-		+			+ +				+++			-			
PATORA RIVER DURIDIS CO \$12020002031 NP0921, D22 NALL CREE. LUNAMOD TRIBUTARY \$3 3 3 3 \$		_		_		_		-		+++	-	JA.	+ +	JA				-		-			
PATOM RIVER DUBDIS CO \$1202090201 MP0921 103 MALL CREEK MAL CREEK MALL				_		_		3				5A		5A									
PATOKA RIVER DUBOIS CO \$1202090201 NN9021_T1003 HALCREEK - UNINAMED TRIBUTARY \$A \$A \$B \$B \$B \$B \$B \$B \$B \$B \$B \$B \$B \$B \$B																							
PATOKA RIVER				_						+	_						+++			-	4C		
AFTOKA RIVER DUBOIS CO S1202000202 NP0922 01A STRAIGHT RIVER - UNAMED TRIBUTARY 3 3 3 3 3 3 3 3 3										+++				5A		5A	 		+ +				
PATOKA RIVER OURDIS CO \$1202090202 NP0922 T1002 FLAT CREEK SA SA SA SA SA SA SA S									\dashv	 				5A		<u> </u>	 		+ +			1	
PATOKA RIVER OURDIS CO \$1202090202 NP0922 T1002 FLAT CREEK SA 2 3 3 3 3																							
PATOKA RIVER DUBOIS CO \$1202090202		_		_						+		5A	+	5A		5A	+++		+				
PATOKA RIVER DUBOIS CO \$12020902040 NP0924_1004 JAIN CREEK 3 5 5 5 5 5 5 5 5 5				_		_			_	+++	-	++-	+	5A		5A	 	-	+ +	-		+ -	
PATOKA RIVER DUBOIS CO \$1202090301 INP0931_01						_			-	 		5A	+	 	_		 		+ +			+	
PATOKA RIVER SPENCER CO \$1202090301 INP0931_T10011 HUNLEY CREEK - UNNAMED TRIBUTARY 3 3 3 3		_		INP0924_00		_																	
PATOKA RIVER SPENCER CO 5120209301 INP0931_T1001A HUNLEY CREEK - UNNAMED TRIBUTARY 3 3 3 3 3						_			\perp	+		5A	1 1	4C 5A		5A	+		+				
PATOKA RIVER SPENCER CO \$1202090301 INP0931_T1001B HUNLEY CREEK - UNNAMED TRIBUTARY 3 3 3 3 4 5 5 5 5 5 5 5 5 5 5 5 5 5 5 5				_					+	+++	+	+	++	+	-		+++	_	+ +	-		+	$\overline{}$
PATOKA RIVER SPENCER CO 51202090301 INP0931_T1001C HUNLEY CREEK - UNNAMED TRIBUTARY 3 3 3 3 0 0 0 0 0 0 0 0 0 0 0 0 0 0 0										+ + +		++-	++	++	+		 		+ +	+		+ -	
PATOKA RIVER DUBOIS CO 51202090301 INP0931_T1003 GREEN CREEK 5A 5A 3				INP0931_T1001C	HUNLEY CREEK - UNNAMED TRIBUTARY																		
PATOKA RIVER DUBOIS CO 51202090302 INP0932_01 BRUNER CREEK				_						+							\Box		+				——]
PATOKA RIVER DUBOIS CO \$1202090302 INP0932_02 BRUNER CREEK \$A \$A \$A \$B \$A \$B \$B <th< td=""><td></td><td></td><td></td><td></td><td></td><td></td><td></td><td></td><td>_</td><td>+</td><td>_</td><td></td><td></td><td>5A</td><td></td><td>5A</td><td>++</td><td></td><td>++</td><td></td><td></td><td>+</td><td></td></th<>									_	+	_			5A		5A	++		++			+	
PATOKA RIVER DUBOIS CO 51202090302 INP0932_T1001 SHORT CREEK PATOKA RIVER SPENCER CO 51202090301 INP0932_T1002 BRUNER CREEK - UNNAMED TRIBUTARY 3 <th< td=""><td></td><td></td><td></td><td>_</td><td></td><td></td><td></td><td></td><td>_</td><td> </td><td>\dashv</td><td></td><td></td><td>5A</td><td>-</td><td>5A</td><td> </td><td></td><td>+ +</td><td></td><td></td><td>+ + -</td><td>$\overline{}$</td></th<>				_					_	 	\dashv			5A	-	5A	 		+ +			+ + -	$\overline{}$
PATOKA RIVER DUBOIS CO 51202090303 INP0933_01 HUNLEY CREEK 5A 2 2 5A 5				_																			
PATOKA RIVER DUBOIS CO 51202090303 INP0933_01A HUNLEY CREEK - UNNAMED TRIBUTARY 3 3 3 3 3 9				_		_			\Box					\Box									
PATOKA RIVER DUBOIS CO 51202090303 INP0933_02 HUNLEY CREEK 5A 3 2 5A 5						_			+	+	-	5A	++	5A			++	+	+ +	-		1	\vdash
PATOKA RIVER DUBOIS CO 51202090303 INP0933_T1001 INDIAN CREEK 5A 5A 2 5A 5A 5A 5A 5A 5A										 	-+	5A	+	5A	-	5A	+ + +		+ +		 	+ -	
PATOKA RIVER DUBOIS CO 51202000303 IND093 T1002 HUNLEY CREEK - LINNAMED TRIBLITARY															<u>_</u> L								
ILUTONO LINETU PODDO CO PITENCOZODO PILALOZO TATOS PILALOZO INDIANIED ILUDOLANI	PATOKA RIVER	DUBOIS CO	51202090303	INP0933_T1002	HUNLEY CREEK - UNNAMED TRIBUTARY	3	3	3															

BASIN	COUNTY	HYDROLOGIC UNIT CODE	ASSESSMENT UNIT ID	ASSESSMENT UNIT NAME		producting supplies	Or Sulfite Sulfit Sulfi		Obst. 2104	183 E	di kir	44/ 14	RANKED BY	Control (C)	LEST THE ST	Set durity Set durity			kris bir		oda in in	RECOGNICATION THE CONTRACTOR OF THE CONTRACTOR O
PATOKA RIVER	DUBOIS CO	51202090303	_	HUNLEY CREEK - UNNAMED TRIBUTARY	5A 3 2 5A 3 3		-		5	5A		5A		5A 5A	+		+		_			
PATOKA RIVER PATOKA RIVER	DUBOIS CO	5120209030030	INP0933_T1063 INP0933_T1064	UNNAMED TRIB D/S BRIEDENBAGH LAKE	5A 3 3		+		+ +			5A	\vdash	JA	+ +		+ +	+++	_	+ + +		
PATOKA RIVER	DUBOIS CO	51202090401	_	DILLON CREEK	2 3 3							371			+ +							
PATOKA RIVER	DUBOIS CO	51202090401	_	CANE CREEK	2 3 3																	
PATOKA RIVER	DUBOIS CO	51202090401		GEORGE CREEK	2 3 3		_		+			\perp		\perp	\perp		\perp					
PATOKA RIVER PATOKA RIVER	DUBOIS CO DUBOIS CO	51202090402 51202090402		PATOKA RIVER PATOKA RIVER	2 2 2 3 5A 2		-			5A	\vdash	+			+		+ +	+++		+ + +		
PATOKA RIVER	DUBOIS CO	51202090402		DAVIS CREEK	2 3 3		+		1 1	JA		+			+ +		+ +	+ +		+ + +		
PATOKA RIVER	DUBOIS CO	51202090402		DAVIS CREEK - UNNAMED TRIBUTARY	3 3 3												1 1					
PATOKA RIVER	DUBOIS CO	51202090403	_	PATOKA RIVER	5A 5A 2					5A		5A										
PATOKA RIVER	DUBOIS CO	51202090403	_	POLSON CREEK	5A 5A 3		_			5A		5A			\perp		+	\perp				
PATOKA RIVER	DUBOIS CO DUBOIS CO	51202090403 51202090403	_	BAUER CREEK	3 5A 3 3 3 3		+		+ +	5A		+	\vdash		+ +		+	+++		+ + +		
PATOKA RIVER PATOKA RIVER	DUBOIS CO	51202090403	_	BEAVER CREEK RESERVOIR INLET BEAVER CREEK RESERVOIR INLET	3 3 3		+	+++	++	\dashv	\vdash	+	\vdash	++	++	\dashv	++	+	\dashv	+++	+	
PATOKA RIVER	DUBOIS CO	51202090403		BEAVER CREEK RESERVOIR INLET	3 3 3		1			\dashv		\dashv			+ +		+	+ +		 		
PATOKA RIVER	DUBOIS CO	51202090403	INP0943_T1006	TEDER CREEK	5A 3 3									5A								
PATOKA RIVER	DUBOIS CO	51202090403		BEAVER CREEK	2 3 3							\perp			\perp							
PATOKA RIVER	DUBOIS CO	51202090404	_	PATOKA RIVER	5A 5A 5B 5A 5A 5B		-		+	5A 5A		5A 5A		+		5B 5B	+		_			
PATOKA RIVER PATOKA RIVER	DUBOIS CO DUBOIS CO	51202090404 51202090404		PATOKA RIVER JASPER BROOK	2 3 3		+		+ +	5A		5A			+ +	5В	+ +	+ +				
PATOKA RIVER	DUBOIS CO	51202090404	_	PATOKA RIVER - UNNAMED TRIBUTARY	3 3 3										+ +		+ +			1 1 1		
PATOKA RIVER	DUBOIS CO	51202090404	_	CLINE BROOK	3 3 3																	
PATOKA RIVER	DUBOIS CO	51202090404		BUFFALO STREAM	5A 5A 3					5A		5A		5A								
PATOKA RIVER	DUBOIS CO	51202090405	_	ELL CREEK	5A 3 3		-	+++				\perp		5A	+		++-	+++		+		
PATOKA RIVER PATOKA RIVER	DUBOIS CO DUBOIS CO	51202090404 51202090404		ELL CREEK - UNNAMED TRIBUTARY ELL CREEK - UNNAMED TRIBUTARY	3 3 3		+	 	+ +			+			+ +		+ +	+ +		+ + +		
PATOKA RIVER	DUBOIS CO	51202090405	_	HUNTINGBURG LAKE OUTLET	5A 3 3		+		1 !	5A	4	IC 5A			+ +					+ + +		
PATOKA RIVER	DUBOIS CO	51202090404	_	HUNTINGBURG LAKE OUTLET - UNNAMED TRIBUTARY	3 3 3												1 1					
PATOKA RIVER	DUBOIS CO	51202090405	INP0945_T1002	ELL CREEK - UNNAMED TRIBUTARY	3 3 3																	
PATOKA RIVER	DUBOIS CO	51202090405		ELL CREEK - UNNAMED TRIBUTARY	3 3 3		-	+++				\perp			+	50	++-	+++		+		
PATOKA RIVER PATOKA RIVER	DUBOIS CO DUBOIS CO	51202090406 51202090406	_	PATOKA RIVER PATOKA RIVER	3 5A 5B 5A 5A 5B		-	 		5A 5A		5A	\vdash			5B 5B	+ +	+++		+ + +		
PATOKA RIVER	DUBOIS CO	51202090406	_	PATOKA RIVER	5A 5A 5B		+			5A 5A		5A		5A		5B	+ +	+ +		+ + +		
PATOKA RIVER	DUBOIS CO	51202090406	_	DICK CREEK	5A 5A 3					5A				5A								
PATOKA RIVER	DUBOIS CO	51202090406	INP0946_T1002	CROOKED CREEK	5A 5A 3					5A				5A								
PATOKA RIVER	DUBOIS CO	51202090406	_	CROOKED CREEK - UNNAMED TRIBUTARY	3 3 3		_						\vdash	\perp	+	_	+ +			1 1		
PATOKA RIVER PATOKA RIVER	DUBOIS CO PIKE CO	51202090406 51202090501	_	ALTAR CREEK FLAT CREEK	5A 3 3 2 2 2		+	 	+ +			5A			+ +	-	+ +	+ +		+ + +		
PATOKA RIVER	PIKE CO	51202090406		FLAT CREEK - UNNAMED TRIBUTARY	3 3 3										+ +					1 1 1		
PATOKA RIVER	PIKE CO	51202090406	INP0951_T1002	FLAT CREEK - UNNAMED TRIBUTARY	3 3 3																	
PATOKA RIVER	PIKE CO	51202090406		FLAT CREEK - UNNAMED TRIBUTARY	3 3 3										\perp							
PATOKA RIVER	PIKE CO	51202090406	_	FLAT CREEK - UNNAMED TRIBUTARY	3 3 3		-		+ + ,	5A	\vdash			+	+		+	+	_			
PATOKA RIVER PATOKA RIVER	PIKE CO PIKE CO	51202090502 51202090406		FLAT CREEK FLAT CREEK - UNNAMED TRIBUTARY	5A 2 2 3 3 3		+	 	+ + +	DA	 	5A	\vdash	++	+	_	+ +	+	+	+ + +	+	
PATOKA RIVER	PIKE CO	51202090502		FLAT CREEK - UNNAMED TRIBUTARY	5A 2 2		1	 	1 !	5A		5A	\vdash		+	\dashv	+ +	+ +		1 1		
PATOKA RIVER	PIKE CO	51202090502	INP0952_T1003	BONE CREEK	5A 2 2					5A		5A										
PATOKA RIVER	PIKE CO	51202090502		FLAT CREEK - UNNAMED TRIBUTARY	5A 2 2		_			5A	$oxed{\Box}$	5A			+		+	\perp		\perp	\perp	
PATOKA RIVER PATOKA RIVER	PIKE CO DUBOIS CO	51202090502 51202090503		FLAT CREEK - UNNAMED TRIBUTARY FLAT CREEK	5A 2 2 5A 5A 3		+-	++-	+ + !	5A 5A	\vdash	5A 5A		5A 5A	+	_	+	+	-	+ + +	+	
PATOKA RIVER	PIKE CO	51202090503		COUNTY DITCH	3 3 3		+	+++	++	JA.	\vdash	JA.	\vdash	JA	+	\dashv	++	+	\dashv	+++	+	
PATOKA RIVER	PIKE CO	51202090406		FLAT CREEK - UNNAMED TRIBUTARY	3 3 3		1			\dashv		\dashv			+ +		+	+ +		 		
PATOKA RIVER	PIKE CO	51202090503		SULPHUR SPRINGS BROOK	3 5A 3					5A												
PATOKA RIVER	PIKE CO	51202090503		FLAT CREEK - UNNAMED TRIBUTARY	5A 3 3				\bot		\vdash		$\vdash \vdash$	5A	+		+				\perp	
PATOKA RIVER PATOKA RIVER	PIKE CO PIKE CO	51202090503 51202090503		LITTLE FLAT CREEK LITTLE FLAT CREEK	4C 5A 3		+	++-	+	5A 5A	4	IC I	\vdash		+		+	+	4C 4C		+	
PATOKA RIVER	PIKE CO	5120209060010		PATOKA RIVER-MILLERSPORT TRIBUTARYS	2 3 3		+	 	+	JA	4		\vdash	++	++	\dashv	+	+	40	+++	++	
PATOKA RIVER	PIKE CO	51202090601		CUP CREEK	5A 5A 3		1	 		5A		5A	\vdash		+	\dashv	+ +	+ +		1 1		
PATOKA RIVER	PIKE CO	51202090601	INP0961_T1001	CUP CREEK - UNNAMED TRIBUTARY	5A 5A 3					5A		5A										
PATOKA RIVER	PIKE CO	51202090601		BEADENS CREEK	3 3 3			\Box	\perp	\perp	\Box	$\perp \perp \downarrow$		\perp	\bot		\perp	\perp				
PATOKA RIVER	DUBOIS CO	51202090602		PATOKA RIVER	2 5A 5B		_	++-	+	5A		+	\vdash	+		5B	+ +	+		+ + +	+	
PATOKA RIVER PATOKA RIVER	PIKE CO DUBOIS CO	51202090602 51202090602	_	PATOKA RIVER PATOKA RIVER - UNNAMED TRIBUTARY	2 5A 5B 3 3 3		+	 	+ +	5A	 	+	\vdash	++	+	5B	+ +	+ +	-	+ + +		
PATOKA RIVER	DUBOIS CO	51202090602		PATOKA RIVER - UNNAMED TRIBUTARY	3 3 3		+	 	+ +	\dashv	 	+	\vdash	++	+ +		+ +	+ +	-	+ + +		
PATOKA RIVER	DUBOIS CO	51202090602		PATOKA RIVER - UNNAMED TRIBUTARY	3 3 3																	
PATOKA RIVER	DUBOIS CO	51202090602	INP0962_T1004	PATOKA RIVER - UNNAMED TRIBUTARY	3 3 3																	

BASIN	COUNTY	HYDROLOGIC UNIT CODE	ASSESSMENT UNIT ID		/	duricuté)	\$ \$ \$ \$ \$ \$ \$ \$ \$ \$	Brion Lea	And State of	Serie of		ER CO	ati spried dice	Sandred States		MATERIAL STATES	Se Julie	Ledi 2pt	* *	St. Leafing of the control of the co
PATOKA RIVER	PIKE CO	51202090602	INP0962_T1005	ROCK CREEK	_	5A	3		+		5A 5A	_	5A							
PATOKA RIVER	PIKE CO	5120209060020	INP0962_T1010	PATOKA RIVER PATOKA RIVER	3		iB B			+		-	+ + + -		5B 5B			_		
PATOKA RIVER PATOKA RIVER	PIKE CO PIKE CO	51202090603 51202090603	INP0963_01 INP0963_02	PATOKA RIVER			iB			+ +	++	+	5A		5B		++			
PATOKA RIVER	PIKE CO	51202090603	INP0963 03	PATOKA RIVER	5A		iB						5A		5B					
PATOKA RIVER	PIKE CO	51202090603	INP0963_T1001	PATOKA RIVER - UNNAMED TRIBUTARY	2	2	3													
PATOKA RIVER	PIKE CO	51202090603	INP0963_T1002	PATOKA RIVER - UNNAMED TRIBUTARY	3	3	3													
PATOKA RIVER	PIKE CO	51202090603	INP0963_T1003	LICK CREEK	5A		3	_				_	5A			1				
PATOKA RIVER PATOKA RIVER	PIKE CO PIKE CO	51202090603 51202090603	INP0963_T1004 INP0963_T1005	BRUSTER BRANCH MILL CREEK	5A	2	3			+		-	5A 5A			+ +		_		
PATOKA RIVER	PIKE CO	51202090604	INP0964_01	PATOKA RIVER	5A		3	-	+++	+		+	5A 5A	+		+ +			 	
PATOKA RIVER	PIKE CO	51202090604	INP0964 01A	PATOKA RIVER - UNNAMED TRIBUTARY	3	3	3													
PATOKA RIVER	PIKE CO	51202090604	INP0964_02	PATOKA RIVER	5A	2 !	БВ						5A		5B					
PATOKA RIVER	PIKE CO	51202090604	INP0964_T1001	STONE COE CREEK	2	2	3	\bot		$\perp \top$				$oxed{\Box}$		$+ \Box$				
PATOKA RIVER	PIKE CO	51202090604	INP0964_T1002	PATOKA RIVER - UNNAMED TRIBUTARY	3	3	3		+	+	+	_	+	+	-+-	+	++	_	+ $+$ $+$ $+$	
PATOKA RIVER PATOKA RIVER	PIKE CO PIKE CO	51202090604 51202090604	INP0964_T1003 INP0964_T1003A	BARREN DITCH BARREN DITCH - UNNAMED TRIBUTARY	3		3	+	 	++	++	+	+ + -	+		+	++	+	+ + + + + + + + + + + + + + + + + + + +	
PATOKA RIVER	PIKE CO	51202090604	INP0964_T1003A	BARREN DITCH - UNNAMED TRIBUTARY	_		3	\dashv	 	+ +		+	 	+ +		+	++	+	 	
PATOKA RIVER	PIKE CO	51202090604	INP0964_T1005	SUGAR CREEK	_	3	-													
PATOKA RIVER	PIKE CO	51202090604	INP0964_T1005A	SUGAR CREEK - UNNAMED TRIBUTARY	_	3	3													
PATOKA RIVER	PIKE CO	51202090604	INP0964_T1006	PATOKA RIVER - UNNAMED TRIBUTARY	3		3		\bot	\perp	\perp					\perp				
PATOKA RIVER	PIKE CO	51202090605	INP0965_01	PATOKA RIVER	2		3 S	_	+	+	+	-		+	5B	+ +				
PATOKA RIVER PATOKA RIVER	PIKE CO PIKE CO	51202090605 51202090605	INP0965_T1001 INP0965_T1002	FLAT CREEK FLAT CREEK			3	-	+++	+ +		_	+ + + -			+ +				
PATOKA RIVER	PIKE CO	51202090605	INP0965_T1003	FLAT CREEK - UNNAMED TRIBUTARY		2	-		 				 			+ +				
PATOKA RIVER	PIKE CO	51202090605	INP0965_T1004	PATOKA RIVER - UNNAMED TRIBUTARY	2	2	3													
PATOKA RIVER	PIKE CO	5120209060060	INP0966_T1013	PATOKA RIVER	_		БВ								5B					
PATOKA RIVER	PIKE CO	5120209060080	INP0968_00	SUGAR CREEK (PIKE COUNTY)	_		3		+		5A 5A	_			-+	+		_		
PATOKA RIVER PATOKA RIVER	PIKE CO PIKE CO	51202090701 51202090701	INP0971_01 INP0971 T1001	SOUTH FORK PATOKA RIVER PATOKA RIVER, SOUTH FORK - UNNAMED TRIBUTARY	5A 5A	5A 2	3	-	 	+ +	5A 5A	+	5A 5A			+ +	++	2	5A	
PATOKA RIVER	PIKE CO	51202090701	INP0971 T1002	PATOKA RIVER, SOUTH FORK - UNNAMED TRIBUTARY	3	3	3		 	1 1			JA			1 1			 	
PATOKA RIVER	PIKE CO	51202090701	INP0971_T1003	PATOKA RIVER, SOUTH FORK - UNNAMED TRIBUTARY	3	3	3													
PATOKA RIVER	PIKE CO	51202090701	INP0971_T1004	HOUCHIN DITCH	5A		3						5A							
PATOKA RIVER	PIKE CO PIKE CO	51202090702	INP0972_01	PATOKA RIVER, SOUTH FORK	5A	5A 3	3	_	+	+	5A	-	5A	+		+ +				
PATOKA RIVER PATOKA RIVER	PIKE CO	51202090701 51202090702	INP0972_01A INP0972_T1001	PATOKA RIVER, SOUTH FORK - UNNAMED TRIBUTARY ROUGH CREEK	5A		3	-	+++	+		+	5A	+		+ +			 	
PATOKA RIVER	WARRICK CO	51202090702	INP0972_T1001A	ROUGH CREEK - UNNAMED TRIBUTARY	3	3	3		1 1 1	1 1						1 1				
PATOKA RIVER	PIKE CO	51202090702	INP0972_T1002	PATOKA RIVER, SOUTH FORK - UNNAMED TRIBUTARY	3	3	3													
PATOKA RIVER	PIKE CO	51202090702	INP0972_T1003	HONEY CREEK	5A		3				5A		5A							
PATOKA RIVER PATOKA RIVER	PIKE CO	51202090702	INP0972_T1004	HONEY CREEK HONEY CREEK - UNNAMED TRIBUTARY	_	-	3	_	+	+	+	-	5A	+		+ +				
PATOKA RIVER	PIKE CO PIKE CO	51202090702 5120209070020	INP0972_T1005 INP0972_T1022	SOUTH FORK PATOKA RIVER	_	3 5A				+ +	5A	+	5A			+ +	++			
PATOKA RIVER	GIBSON CO	51202090703	INP0973 01	PATOKA RIVER, SOUTH FORK	_	5A			 		5A		5A			+ +				
PATOKA RIVER	GIBSON CO	51202090703	INP0973_T1001	HAT CREEK	5A	2	3						5A							
PATOKA RIVER	GIBSON CO	51202090703	INP0973_T1002	WHEELER CREEK	_	2			+	$+$ \top	\perp		5A	$oxed{\Box}$		$+ \Box$	$\perp \perp \perp$			
PATOKA RIVER	PIKE CO	51202090703	INP0973_T1002A	WHEELER CREEK - UNNAMED TRIBUTARY PATOKA RIVER. SOUTH FORK - UNNAMED TRIBUTARY	_	3		+	 	++	++	+	 	1	+	+	+	+	 	
PATOKA RIVER PATOKA RIVER	PIKE CO GIBSON CO	51202090703 51202090703	INP0973_T1003 INP0973_T1004	LICK CREEK	_	2		\dashv	 	++	+	+	5A	+		+	++	+	+ + + + +	
PATOKA RIVER	PIKE CO	51202090703	INP0973_T1004	TURKEY CREEK	_	3		\dashv	 	++		+	5A 5A	+ +		+	++	+	 	
PATOKA RIVER	GIBSON CO	51202090801	INP0981_01	KEG CREEK, EAST FORK	5A	5A	3	止			5A		5A	5A						
PATOKA RIVER	GIBSON CO	51202090801		KEG CREEK, WEST FORK		2		5	A				5A	5A						
PATOKA RIVER	PIKE CO	51202090802	INP0982_01	PATOKA RIVER		2 5		\dashv	1 1 5	++		+	5A		5B	+	\perp	+	+	
PATOKA RIVER PATOKA RIVER	GIBSON CO PIKE CO	51202090802 51202090802	INP0982_T1001 INP0982_T1002	HURRICANE CREEK ROBINSON CREEK	_	3		+	5A	++	5A	+	5A	5A		+	+	+	+ + + + +	
PATOKA RIVER	PIKE CO	51202090802	INP0982_11002	BUCK CREEK		3		+	+++	+	++		+ + +	+		+	++	+	+ + + + +	
PATOKA RIVER	GIBSON CO	51202090802	INP0982_T1004	BIG CREEK	_	2		\dashv	5A	1 1	5A		5A	5A		1 1			 	
PATOKA RIVER	GIBSON CO	51202090803	INP0983_01	LOST CREEK	_	2														
PATOKA RIVER	GIBSON CO	51202090803	INP0983_T1001	WABASH AND ERIE CANAL	_	2		\perp	+	\perp	$\perp \perp \perp$		 			\perp	\perp		+	
PATOKA RIVER PATOKA RIVER	PIKE CO PIKE CO	51202090803 51202090803	INP0983_T1002	LOST CREEK - UNNAMED TRIBUTARY	_	3		+	 	+	+	+	+ + + -	+		+		+	+ + + + + +	
PATOKA RIVER	PIKE CO	51202090803	INP0983_T1003 INP0983_T1004	LOST CREEK - UNNAMED TRIBUTARY MORROW LATERAL	_	3		\dashv	 	+ +		+	 	+		+		+	+ + + + + +	
PATOKA RIVER	GIBSON CO	51202090804	INP0984_01	PATOKA RIVER	_	5A 5		\dashv	 	+ +	5A	+	5A	1 1	5B	† †	++	+	 	
PATOKA RIVER	GIBSON CO	51202090804	INP0984_T1001	PATOKA RIVER - UNNAMED TRIBUTARY	5A	2	3				5A		5A							
PATOKA RIVER	GIBSON CO	51202090804	INP0984_T1002	YELLOW CREEK	_	2		\bot			5A		5A	$oxed{\Box}$		$+ \Box$				
PATOKA RIVER	GIBSON CO	51202090804	INP0984_T1003	GOOSE CREEK	_	2		+	+	+	5A	+	5A	+		+		+	 	
PATOKA RIVER	GIBSON CO	51202090805	INP0985_01	PATOKA RIVER	5A	2 5	ов						5A		5B			1		

BASIN	COUNTY	HYDROLOGIC UNIT CODE	ASSESSMENT UNIT ID	ASSESSMENT UNIT NAME	/¢	articular de la seconda de la	St. J.St.	SIC MOTO	Supply Su	A CONTROL OF THE PROPERTY OF T	SI SOLIT		the chair	y, de de de de de de de de de de de de de	Connect of Sold and			2.85 July 12.	RICHE PART	4 1 1 2 1 1 1 1 1 1 1 1 1 1 1 1 1 1 1 1	St. Ling of the St. St. St. St. St. St. St. St. St. St.
	PIKE CO	51202090805	INP0985_01A	PATOKA RIVER	3	3 3	3			\perp		\perp					\perp				
PATOKA RIVER PATOKA RIVER			INP0985_T1001 INP0985_T1003		5A 5A	2 3	3			+ +	5A 5A			5A 5A		++	+	++			
PATOKA RIVER	GIBSON CO	51202090805	INP0985_11003	HOUCHINS DITCH		2 3	3			+ +	JA.		+ +	5A			+ +	+++			
PATOKA RIVER	PIKE CO	51202090805	INP0985_T1006	PATOKA RIVER - UNNAMED TRIBUTARY	3	3 3	3							1 1							
PATOKA RIVER	GIBSON CO	51202090805	INP0985_T1007	INDIAN CREEK	2	2 3	3														
PATOKA RIVER	PIKE CO	51202090805	INP0985_T1008	PATOKA RIVER - UNNAMED TRIBUTARY	3	3 3	3														
PATOKA RIVER	GIBSON CO	5120209080050	INP0985_T1017	PATOKA RIVER - CUTOFF BY HOUCHINS DT		5A 5	iB					5A		5A		5E	3				
PATOKA RIVER	GIBSON CO	51202090805	INP0986_02	INDIAN CREEK	2	2 3	3	_		+	_		+	FA		5E	+		_		
PATOKA RIVER PATOKA RIVER	GIBSON CO GIBSON CO	51202090806 51202090806	INP0986_03 INP0986_T1001	PATOKA RIVER TRIPPET DITCH	5A 2	2 5	3	-		+ +	-	+ + -		5A		56	'	- - 			
	PIKE CO	51202090806	INP0986 T1002	TRIPPET DITCH - UNNAMED TRIBUTARY	3	3 3	3			1 1			1 1		+		1 1				
	PIKE CO	51202090806	INP0986_T1003	TRIPPET DITCH - UNNAMED TRIBUTARY	3	3 3	3						1 1								
PATOKA RIVER	GIBSON CO	51202090806	INP0986_T1004	TRIPPET DITCH	2	2 3	3														
	PIKE CO	51202090806	INP0986_T1005	PATOKA RIVER - UNNAMED TRIBUTARY	3	3 3	3														
PATOKA RIVER	GIBSON CO	5120209080060	INP0986_T1018	PATOKA RIVER - DOWNSTREAM HOUCHINS DT		3 5	_		\perp	+		\perp	+		4	5E					
PATOKA RIVER	GIBSON CO	51202090807	INP0987_01	PATOKA RIVER		2 5	_	+	+	+ +	-	+ +	+	5A	+	5E	5	+		+ + + + +	
PATOKA RIVER PATOKA RIVER	PIKE CO GIBSON CO	51202090807 51202090807	INP0987_01A INP0987_02	PATOKA RIVER - UNNAMED TRIBUTARY PATOKA RIVER	3 5A	3 3	-	+	++	+	-	+ +	+	5A	+	5E	+	+	-	+ + + +	+ + -
	PIKE CO	51202090807	INP0987_02 INP0987_T1001	HULL DITCH		3 3			 	+ +		 	+ +	J. 1	+		+	++		 	
PATOKA RIVER	GIBSON CO	5120209080080	INP0988_00	PATOKA RIVER-PATOKA TO WABASH R TRIBUTARYS	2		3			 	\neg		1 1			 	1 1			 	
PATOKA RIVER	DUBOIS CO	5120209020110	INP09P1001_00	PATOKA RESERVOIR	3	2 2	2 3														
PATOKA RIVER	ORANGE CO	5120209010080	INP09P1026_00	OLINGER LAKE	3	3 3	3														
PATOKA RIVER	DUBOIS CO	5120209020040	INP09P1027_00	DUBOIS COMMUNITY CLUB LAKE	3	3 3	3			\perp	_		+				\perp	\perp			
PATOKA RIVER	DUBOIS CO	5120209020080	INP09P1028_00	LOTTES LAKE BEAVER CREEK LAKE		3 3	3			+	-	1	+	-+-	+	++-	+	-+			
PATOKA RIVER PATOKA RIVER	DUBOIS CO DUBOIS CO	5120209020070 5120209020080	INP09P1029_00 INP09P1030 00	JASPER LAKE	3	3 3	3			+ +	-		+ +	- - 			+ +	+++			
PATOKA RIVER	DUBOIS CO	5120209030030	INP09P1031 00	BRIEDENBAUGH LAKE	3		3			1 1			1 1		+		1 1				
PATOKA RIVER	DUBOIS CO	5120209020080	INP09P1032_00	RUXER LAKE	3		3														
PATOKA RIVER	DUBOIS CO	5120209030010	INP09P1033_00	HABIG LAKE	3	3 3	3														
PATOKA RIVER	DUBOIS CO	5120209030030	INP09P1034_00	OLINGER LAKE	3		3														
PATOKA RIVER	DUBOIS CO	5120209030050	INP09P1035_00	BIRK LAKE	3	3 3	3	_			_	+		-+-	_	$\overline{}$	+				
PATOKA RIVER PATOKA RIVER	DUBOIS CO DUBOIS CO	5120209030010 5120209030040	INP09P1036_00 INP09P1037 00	SCHNELLVILLE LAKE SAINT ANTHONY SCHOOL LAKE	3	3 3	3 2	-		-	_	+	+		+		+				
PATOKA RIVER	DUBOIS CO	5120209030050	INP09P1037_00	SAINT ANTHONY CONSERVATION CLUB LAKE	3	3 3	3	-		+ +	+	+ + -	+ +		+		+	++	-		
PATOKA RIVER	DUBOIS CO	5120209040020	INP09P1039_00	HOLIDAY LAKE	3	3 3	3														
PATOKA RIVER	DUBOIS CO	5120209040020	INP09P1040_00	FERDINAND OLD LAKE			3 3														
PATOKA RIVER	DUBOIS CO	5120209040070	INP09P1041_00	HUNTINGBURG LAKE		3 3	3 3														
	PIKE CO	5120209060060	INP09P1042_00	MALLARD (SEVEN) LAKE	3	3 3	3			+			1 1	-	-						
	PIKE CO PIKE CO	5120209060020 5120209060020	INP09P1043_00 INP09P1044 00	HELMERICH, LAKE WILLIAM, LAKE	3	3 3	-			+ +	-		+ +	+		++	+	++			
	PIKE CO	5120209060020		EDWARD, LAKE		3 3		-		+ +	+	+ + -	+ +		+		+	++	-		
	PIKE CO	5120209060030		OXLEY LAKE		3 3															
	PIKE CO	5120209070030	INP09P1047_00	ENOS LAKE		3 3															
	PIKE CO	5120209070050	INP09P1048_00	GREY LAKE		3 3				$\perp \perp$			$oxedsymbol{oxedsymbol{\square}}$		\perp						
	PIKE CO	5120209060050	INP09P1049_00	AUGUSTA LAKE		3 3			+	++	$-\!\!\!\!\!+\!\!\!\!\!\!-$	+	+	+	+	 	+	+	_	 	
PATOKA RIVER PATOKA RIVER	PIKE CO GIBSON CO	5120209060050 5120209070050	INP09P1050_00 INP09P1051 00	WHITE OAK LAKE OLD LAKE		3 3		+	++	+	-	+ +	+	++	+	 	+	++	-	+ + + +	
PATOKA RIVER	GIBSON CO	5120209070050	INP09P1051_00	NEW LAKE		3 3	_	-+	++-	+ +	-	+ + -	+		+	 	+ +	++		 	
PATOKA RIVER	GIBSON CO	5120209080060	INP09P1053_00	GIBSON LAKE		3 3				 			1 1			 	1 1			 	
PATOKA RIVER	PIKE CO	5120209060080	INP09P1054_00	TWIN PITS WEST		3 3															
	PIKE CO	5120209060080	INP09P1055_00	TWIN PITS EAST		3 3		\Box		\bot \bot			$oxed{\Box}$								
	DUBOIS CO	5120209040070	INP09P1056_00	SOHRAB AMINI LAKE		3 3			+	+-+	-	+	+	-	+	+	+	+	_	+	
	PIKE CO PIKE CO	5120209060010 5120209060020	INP09P1057_00 INP09P1058 00	ROY W. RUMMEL LAKE MOLLY LAKE		3 3	_	-+	++	+-+	-	+	+	++	+	 	++	++		+ + + +	
PATOKA RIVER	PIKE CO	5120209060020	INP09P1058_00	FRANK LAKE		3 3		-+	++-	+ +	-	+ + -	+		+	 	+ +	++		 	
PATOKA RIVER	PIKE CO	5120209080010	INP09P1060_00	ROBINSON CREEK SEDIMENT POND		3 3				 			1 1			 	1 1			 	
PATOKA RIVER	PIKE CO	5120209050020	INP09P1061_00	DAVIS LAKE		3 3															
PATOKA RIVER	PIKE CO	5120209060040	INP09P1062_00	BLACK BEAUTY LAKE		3 3		\bot		$\bot \bot$		$\perp \perp \Box$	$oxed{\Box}$				\bot	\bot			
PATOKA RIVER	GIBSON CO	5120209080060	INP09P1063_00	CAMP CARSON LAKE		3 3			\rightarrow	+	_	+	+	-	+-	++-	+	\rightarrow	_	 	
OHIO TRIBUTARIES OHIO TRIBUTARIES	DEARBORN CO DEARBORN CO	50902030301 50902030301	INV0331_01 INV0331 T1001	EAST FORK TANNERS CREEK EAST FORK TANNERS CREEK		3 3		-+	++	+-+	-	+	+	++	+	 	++	++		+ + + +	
OHIO TRIBUTARIES	DEARBORN CO	50902030301		EAST FORK TANNERS CREEK - UNNAMED TRIBUTARY		3 3		-+	++-	+ +	-	+ + -	+		+	 	+ +	++		 	
OHIO TRIBUTARIES	DEARBORN CO	50902030301		TURKEY RUN		3 3				 			1 1			 	1 1			 	
OHIO TRIBUTARIES	DEARBORN CO	50902030302		WEST FORK TANNERS CREEK		5A 3						5A									
OHIO TRIBUTARIES	DEARBORN CO	50902030302	INV0332_02	WEST FORK TANNERS CREEK	3	5A 3	3					5A									

AGE MATERIAL COUNTY MORROUGE UNIT CODE AGE	
DOT TIPLE TIPLE TOTAL	
DIGIT TREPLATION DUAL-POWN OF DESCRIPTION	
Description: Desc	
DITCH TIMESTAMES DARADHOR OF STREET STREET DARADES CORES	
MODIT PRINTANES DARAGEMENT CO 2000/2003/02 MODITARY M	
Descriptor Transfer Descriptor Descrip	
GRIOT TREPLYANES CLARAGENIC CO SOSPICIOLOGIC TROUBLE TOURNES TOU	
Description Description	
Dept Dept	
CHI-DITENTIANES ORAMORNICO 05092039303 Nov933, 102 NATE FORE TAMBES CREEK 1 3 3 3 3	
SHORDPAINCO SHORDPAINCO	
Control Print Control Prin	
Child Direct Part Chil	
OHIO TREUTANES DARBORN CO 5000203033 NO333 TOS CAST FORK TANNES CREEK NAMED TREUTANY NAMED TRE	+ + + + + + + - +
DIABORNIC DIAB	
Deal of Insultaries Dear Deal of Seption D	+++++
DHO TRIBUTANES DEARBORN CO S0002030303 NO0333, T1008 SLAB CAMP CREEK 5A 2 3 3 4	
DITABLE DEARDONN CO S000/2030303 NV0333 T1009 BRUSHY FORK CREEK 3 3 2 2 1	
DITAIL PRINCE DEABORN CO S092030304 NV0334 02 NV0334 02 NV0334 02 NV0334 03 TANKES CREEK SA Z SB N N SA Z SB N SA Z SB N SB SB N SB SB N SB SB	
DHIOTRIBUTARIES DARRORNI CO SO002030304 NN0334 0.3 TANNERS CREEK SA 2 58	
OHIO TRIBUTARIES DEARBORN CO \$0902033040 NNV334 04 TANNERS CREEK 3 2 58	
OHIO TRIBUTARIES DEARBORN CO 50902030304 NV0334_01 TANNERS CREEK 3 2 58	+++++
Dead Dead Dead Dead Dead Dead Dead Dead Dead Dead Dead Dead Dead Dead Dead	
DEABBORN CO 50902030304 INV0334_T1003 SALT FORK SALT FOR	
OHIO TRIBUTARIES DEARBORN CO 50902030304 INV0334_T1003 SALT FORK S	
Chio Tributaries Dearborn CO S0002030304 INV0334_T1005 TURKEY FORK (DOWNSTREAM LMH UTILITIES) 48 5A 3	
OHIO TRIBUTARIES DEARBORN CO 50902030304 INV0334_T1005 TURKEY FORK (UPSTREAM LMH UTILITIES) 48 5A 3 4B 5A	
OHIO TRIBUTARIES DEARBORN CO S0902030304 INV0334_T1006 SALT FORK 3 3 3 3 3 0 0 0 0 0 0	+++++
OHIO TRIBUTARIES DEARBORN CO S0902030304 INV0334_T1008 SALT FORK S	
OHIO TRIBUTARIES DEARBORN CO 50902030401 INV0334_T1010 NORTH HOGAN CREEK 3 3 3 3 NORTH HOGAN CREEK NORTH HOGAN	
OHIO TRIBUTARIES INV0334_T1010 3	
OHIO TRIBUTARIES DEARBORN CO 50902030401 INV0341_01 NORTH HOGAN CREEK 3	
OHIO TRIBUTARIES DEARBORN CO 50902030401 INV0341_02 NORTH HOGAN CREEK 3	
OHIO TRIBUTARIES DEARBORN CO 50902030401 INV0341_03 LITTLE HOGAN CREEK 3 5A 3 5A 5A 3	
OHIO TRIBUTARIES DEARBORN CO 5090203040010 INV0341_T1001 MAHLER CREEK 3	
OHIO TRIBUTARIES DEARBORN CO 5090203040020 INV0341_T1002 NORTH HOGAN CREEK - UNNAMED TRIBUTARY 3	
OHIO TRIBUTARIES DEARBORN CO 50902030401 INV0341_T1003 LITTLE HOGAN CREEK - UNNAMED TRIBUTARY 3	
OHIO TRIBUTARIES DEARBORN CO 50902030401 INV0341_T1004 BURTON BRANCH 3 5A 3 5A 5A 5A 5A OHIO TRIBUTARIES DEARBORN CO 50902030401 INV0341_T1005 LITTLE HOGAN CREEK - UNNAMED TRIBUTARY 3 5A 3 5A 3 5A 5A </td <td> </td>	
OHIO TRIBUTARIES DEARBORN CO 50902030401 INV0341_T1005 LITTLE HOGAN CREEK - UNNAMED TRIBUTARY 3 5A 3 5A 3	+++++
	+++++
OHIO TRIBUTARIES RIPLEY CO 50902030402 INV0342_01 SOUTH HOGAN CREEK 5A 3 3 3 3 3 4 5A	
OHIO TRIBUTARIES DEARBORN CO 50902030402 INV0342_02 SOUTH HOGAN CREEK 5A 5A 3 5A 5A 5A	
OHIO TRIBUTARIES RIPLEY CO 50902030402 INV0342_T1001 SOUTH HOGAN CREEK - UNNAMED TRIBUTARY 3 3 3 3	
OHIO TRIBUTARIES DEARBORN CO 50902030402 INV0342_T1002 SOUTH HOGAN CREEK - UNNAMED TRIBUTARY 3 3 3 3 3 3 3 3 3 3 3 3 3 OHIO TRIBUTARIES DEARBORN CO 50902030402 INV0342_T1002A SOUTH HOGAN CREEK - UNNAMED TRIBUTARY 3 3 3 3 3 3 3 3 3 3 3 3 3 3 3 3 3 3 3	+++++
OHIO TRIBUTARIES RIPLEY CO 50902030402 INV0342_T1003 SOUTH HOGAN CREEK - UNNAMED TRIBUTARY 3 3 3 3 3 SOUTH HOGAN CREEK - UNNAMED TRIBUTARY 3 3 3 3 SOUTH HOGAN CREEK - UNNAMED TRIBUTARY 3 3 3 3 SOUTH HOGAN CREEK - UNNAMED TRIBUTARY 3 3 3 3 SOUTH HOGAN CREEK - UNNAMED TRIBUTARY 3 3 3 3 SOUTH HOGAN CREEK - UNNAMED TRIBUTARY 3 3 3 SOUTH HOGAN CREEK - UNNAMED TRIBUTARY 3 3 3 SOUTH HOGAN CREEK - UNNAMED TRIBUTARY 3 SOUTH HOGAN CREEK - UNNAMED TRIBU	+++++
OHIO TRIBUTARIES RIPLEY CO 50902030402 INV0342_T1004 SOUTH HOGAN CREEK - UNNAMED TRIBUTARY 3 3 3 3 1	
OHIO TRIBUTARIES RIPLEY CO 50902030402 INV0342_T1005 SOUTH HOGAN CREEK - UNNAMED TRIBUTARY 3 3 3 3	
OHIO TRIBUTARIES RIPLEY CO 50902030402 INV0342_T1006 SOUTH HOGAN CREEK - UNNAMED TRIBUTARY 3 3 3 3	
OHIO TRIBUTARIES DEARBORN CO 50902030402 INV0342_T1007 WHITAKER CREEK 5A 5A 3	
OHIO TRIBUTARIES DEARBORN CO 50902030402 INV0342_T1008 WHITAKER CREEK 5A 5A 3 SA 5A 5A 5A SA	+++++
OHIO TRIBUTARIES INVO342_T1010 WHITAKEK CREEK - DINVANIED TRIBUTARY 3 3 3 3 1 1 1 1	+++++
OHIO TRIBUTARIES INV0342_T1011 3 3 3 3 1	
OHIO TRIBUTARIES DEARBORN CO 50902030403 INV0343_01 SOUTH HOGAN CREEK 5A 5A 3 5A 5A 5A 5A	
OHIO TRIBUTARIES DEARBORN CO 50902030403 INV0343_02 SOUTH HOGAN CREEK 3 3 5B 5B 5B	
OHIO TRIBUTARIES DEARBORN CO 50902030403 INV0343_03 SOUTH HOGAN CREEK 3 3 5B 5B 5B 5B 5B 5B 5B 5B 5B 5B 5B 5B 5B	
OHIO TRIBUTARIES DEARBORN CO 50902030403 INV0343_T1001 SOUTH HOGAN CREEK - UNNAMED TRIBUTARY (SIEFER HOLLOW) 3 3 3 3 3 3 3 3 OHIO TRIBUTARIES DEARBORN CO 50902030403 INV0343_T1002 SOUTH HOGAN CREEK - UNNAMED TRIBUTARY (LOVE HOLLOW) 3 3 3 3 3 3 3 3 3 3 3 3 3 3 3 3 3 3 3 3 3 3 3 3 3 3 3 3 3 3 3 3 3 3 3 3 3 3 3 3 3 3 3 3 3 3 3 3 3 3 3 3 3 3 3 3 3 3 3 3 3 3 3 3 3 3 3 3 3 3 3 3 3 3 3 3 3 3 3 3 3 3 3 3 3 3 3 3 3 3 3 3 3 3 3 3 3 3 3 3 3 3 3 3 3 3 3 3 3 3 3 3 3 3 3 3 3 3 3 3 3 3 3 3 3 3 3 3 3 3 3 3 3 3 3 3 3 3 3 3 3 3 3 3 3 3 3 3 3 3 3 3 3 3 3 3 3 3 3 3 3 3 3 3 3 3 3 3 3 3 3 3 3 3 3 3 3 3 3 3 3 3 3 3 3 3 3 3 3 3 3 3 3 3 3 3 3 3 3 3 3 <t< td=""><td></td></t<>	

BASIN	COUNTY	HYDROLOGIC UNIT CODE	ASSESSMENT UNIT ID	ASSESSMENT UNIT NAME	₽¢	John Je Carl	\$\ \ \ \ \ \ \ \ \ \ \ \ \ \ \ \ \ \ \	ALCO ALCON	Superior States		Slove S		sty chair		COMMUNICATION OF THE PROPERTY				OF PAR	THE PROPERTY OF THE PROPERTY O	St. J.
OHIO TRIBUTARIES	DEARBORN CO	50902030403	INV0343_T1003	LONG BRANCH	3	3 3	3			\perp		 		 							
OHIO TRIBUTARIES	DEARBORN CO	50902030403	INV0343_T1004	ALLEN BRANCH	5A 3	5A 3	3	_			5A	5A	+	5A							
OHIO TRIBUTARIES OHIO TRIBUTARIES	DEARBORN CO DEARBORN CO	50902030403 50902030403	INV0343_T1005 INV0343_T1006	FOX BRANCH ALLEN BRANCH		3 3	3	_		 	-	+ +	+	5A		 					
OHIO TRIBUTARIES	DEARBORN CO	50902030403	INV0343_T1007	ALLEN BRANCH - UNNAMED TRIBUTARY	3	3 3	3	_						1 3/1		1 1 1					
OHIO TRIBUTARIES	DEARBORN CO	50902030403	INV0343_T1008	ALLEN BRANCH - UNNAMED TRIBUTARY	3	3 3	3														
OHIO TRIBUTARIES	DEARBORN CO	50902030403	INV0343_T1009	ALLEN BRANCH - UNNAMED TRIBUTARY	3	3 3	3														
OHIO TRIBUTARIES	DEARBORN CO	50902030403	INV0343_T1010	SOUTH HOGAN CREEK - UNNAMED TRIBUTARY		3 5										5B					
OHIO TRIBUTARIES	DEARBORN CO	50902030403	INV0343_T1011	SOUTH HOGAN CREEK - UNNAMED TRIBUTARY	3	3 5		_		+	_	+	+		_	5B					
OHIO TRIBUTARIES OHIO TRIBUTARIES	DEARBORN CO DEARBORN CO	50902030403 50902030403	INV0343_T1012 INV0343_T1013	SOUTH HOGAN CREEK - UNNAMED TRIBUTARY SOUTH HOGAN CREEK - UNNAMED TRIBUTARY	3	3 5		-		+ +	+	+ +	+	 	-	5B 5B			+ -		
OHIO TRIBUTARIES	DEARBORN CO	50902030403	INV0343_T1013	SOUTH HOGAN CREEK - UNNAMED TRIBUTARY	3	3 5										5B					
OHIO TRIBUTARIES	DEARBORN CO	50902030403	INV0343_T1015	SOUTH HOGAN CREEK - UNNAMED TRIBUTARY	3	3 5										5B					
OHIO TRIBUTARIES	DEARBORN CO	50902030403	INV0343_T1016	SOUTH HOGAN CREEK - UNNAMED TRIBUTARY	3	3 5	В									5B					
OHIO TRIBUTARIES	DEARBORN CO	50902030403	INV0343_T1017	SOUTH HOGAN CREEK - UNNAMED TRIBUTARY	3	3 5				$\perp \perp$		$oxed{oxed}$				5B			\perp	-	
OHIO TRIBUTARIES	DEARBORN CO	50902030403	INV0343_T1018	SOUTH HOGAN CREEK - UNNAMED TRIBUTARY		3 3		-	+	\vdash	_	\vdash	_	+++	_	+		+	+	-+++	
OHIO TRIBUTARIES OHIO TRIBUTARIES	DEARBORN CO DEARBORN CO	50902030404 50902030404	INV0344_01 INV0344_02	NORTH HOGAN CREEK NORTH HOGAN CREEK		2 2		+	+	++	_	\vdash	+	+++	+	5B		+	+	- 	
OHIO TRIBUTARIES	DEARBORN CO	50902030404	INV0344_02	HOGAN CREEK		3 5		_		+ +	-	+ +	+			5B					
OHIO TRIBUTARIES	DEARBORN CO	50902030404	INV0344 T1001	NORTH HOGAN CREEK - UNNAMED TRIBUTARY (POSSUM RIDGE)		2 2										1 32					
OHIO TRIBUTARIES	DEARBORN CO	50902030404	INV0344_T1002	NORTH HOGAN CREEK - UNNAMED TRIBUTARY (SHORT RIDGE)	3	2 2	2														
OHIO TRIBUTARIES	DEARBORN CO	50902030404	INV0344_T1003	ELK RUN	3	2 2	2														
OHIO TRIBUTARIES	DEARBORN CO	50902030404	INV0344_T1004	NORTH HOGAN CREEK - UNNAMED TRIBUTARY		3 5		_					_		_	5B					
OHIO TRIBUTARIES	DEARBORN CO	50902030404	INV0344_T1005	NORTH HOGAN CREEK - UNNAMED TRIBUTARY		3 5		_		+	_	5A	+		_	5B					
OHIO TRIBUTARIES OHIO TRIBUTARIES	DEARBORN CO RIPLEY CO	50902030404 50902030501	INV0344_T1006 INV0351 01	GOOSE RUN LAUGHERY CREEK	3	5A 5	8	_		 	-	5A	+	 		5B					
OHIO TRIBUTARIES	DECATUR CO	50902030501	INV0351_01	LAUGHERY CREEK	3	3 2	2	_		 		 	+		+						
OHIO TRIBUTARIES	DECATUR CO	50902030501	INV0351_T1001	LAUGHERY CREEK - UNNAMED TRIBUTARY	3	3 3	3														
OHIO TRIBUTARIES	DECATUR CO	50902030501	INV0351_T1002	LAUGHERY CREEK - UNNAMED TRIBUTARY	3	3 3	3														
OHIO TRIBUTARIES	RIPLEY CO	50902030501	INV0351_T1003	TUB CREEK		5A 2	2					5A		5A							
OHIO TRIBUTARIES	DECATUR CO	50902030501	INV0351_T1004	TUB CREEK - UNNAMED TRIBUTARY		3 3	3	_					_	\square	_						
OHIO TRIBUTARIES OHIO TRIBUTARIES	RIPLEY CO RIPLEY CO	50902030502 50902030502	INV0352_01 INV0352_02	LITTLE LAUGHERY CREEK LITTLE LAUGHERY CREEK	3	3 3	5	+		+	+	+ +	+		-						
OHIO TRIBUTARIES	RIPLEY CO	50902030502	INV0352_02	LITTLE LAUGHERY CREEK	3	3 3	3	_			+										
OHIO TRIBUTARIES	FRANKLIN CO	50902030502	INV0352_T1001	LITTLE LAUGHERY CREEK - UNNAMED TRIBUTARY	3	3 3	3														
OHIO TRIBUTARIES	FRANKLIN CO	50902030502	INV0352_T1002	LITTLE LAUGHERY CREEK - UNNAMED TRIBUTARY (BATESVILLE)	3	3 3	3														
OHIO TRIBUTARIES	RIPLEY CO	50902030502	INV0352_T1003	LITTLE LAUGHERY CREEK - UNNAMED TRIBUTARY (BATESVILLE)		3 3	3														
OHIO TRIBUTARIES	FRANKLIN CO	50902030502	INV0352_T1004	LITTLE LAUGHERY CREEK - UNNAMED TRIBUTARY LITTLE LAUGHERY CREEK - UNNAMED TRIBUTARY	3	3 3	3	-		+	-	+	-		-						
OHIO TRIBUTARIES OHIO TRIBUTARIES	FRANKLIN CO FRANKLIN CO	50902030502 50902030502	INV0352_T1005 INV0352_T1006	LITTLE LAUGHERY CREEK - UNNAMED TRIBUTARY	3	3 3	2	-		+ +	+	+ +	+	 	-	 			+ -		
OHIO TRIBUTARIES	FRANKLIN CO	50902030502	INV0352_T1007	LITTLE LAUGHERY CREEK - UNNAMED TRIBUTARY		3 3		_						 							
OHIO TRIBUTARIES	RIPLEY CO	50902030502	_	BOBS CREEK		3 3															
OHIO TRIBUTARIES	RIPLEY CO	50902030502		BOBS CREEK		3 3															
OHIO TRIBUTARIES	FRANKLIN CO	50902030502	INV0352_T1008B	BOBS CREEK		3 3		-	+	\vdash	_	\vdash	_	+++	_	+		+	+	-+++	
OHIO TRIBUTARIES OHIO TRIBUTARIES	FRANKLIN CO FRANKLIN CO	50902030502 50902030502	INV0352_T1009A INV0352_T1010A	BIRSCHOFF RESERVOIR - UNNAMED INLET BIRSCHOFF RESERVOIR - UNNAMED INLET		3 3		-+	++	\vdash	+	\vdash	+-	+++		 		+	+		
OHIO TRIBUTARIES	I NAINKLIN CU	30302030302	INV0352_11010A	DINSCHOLL RESERVOIR - ORIVARIVED INTEL		3 3		-	++	++	+	++	+	 	+	+ + +		+			
OHIO TRIBUTARIES	RIPLEY CO	50902030502	INV0352_T1012	LITTLE LAUGHERY CREEK - UNNAMED TRIBUTARY		3 3		$\neg \vdash$				 		 		 		1			
OHIO TRIBUTARIES			INV0352_T1013			3 3															
OHIO TRIBUTARIES			INV0352_T1014			3 3		\Box		$\perp \perp \Gamma$		$\perp \Box$		\Box		+					
OHIO TRIBUTARIES	RIPLEY CO	50902030503		RIPLEY CREEK		3 3		-	+	\vdash	_	\vdash	_	+++	_	+		+	+	-+++	
OHIO TRIBUTARIES OHIO TRIBUTARIES	RIPLEY CO RIPLEY CO	50902030503 50902030503		RIPLEY CREEK RIPLEY CREEK - UNNAMED TRIBUTARY		3 3		-+	++	\vdash	+	\vdash	+-	+++		 		+	+		
OHIO TRIBUTARIES	RIPLEY CO	50902030503	_	RIPLEY CREEK - UNNAMED TRIBUTARY RIPLEY CREEK - UNNAMED TRIBUTARY		3 3		-	++	++	+	++	+	 	+	+ + +		+			
OHIO TRIBUTARIES	RIPLEY CO	50902030503	_	RIPLEY CREEK - UNNAMED TRIBUTARY		3 3		\dashv			+	 	+	 	+	 			+		
OHIO TRIBUTARIES	RIPLEY CO	50902030503	INV0353_T1004	RIPLEY CREEK - UNNAMED TRIBUTARY	3	3 3	3														
OHIO TRIBUTARIES	RIPLEY CO	50902030503	INV0353_T1005	RIPLEY CREEK - UNNAMED TRIBUTARY		3 3		二厂		$\perp \perp \Gamma$				\Box							
OHIO TRIBUTARIES	RIPLEY CO	50902030504	INV0354_01	RIPLEY CREEK		3 3		-	+	\vdash	_	\vdash	_	+++	_	+		+	+	-+++	
OHIO TRIBUTARIES OHIO TRIBUTARIES	RIPLEY CO RIPLEY CO	50902030504 50902030504	INV0354_01A INV0354_02	RIPLEY CREEK RIPLEY CREEK		3 3		-+	++	++	-	++	+-	 	-	 	\vdash	++		- 	
OHIO TRIBUTARIES	RIPLEY CO	50902030504	INV0354_02	RIPLEY CREEK		3 3		+	++-	+ +	+	 	+	 	+	 	 	+	+	- 	
OHIO TRIBUTARIES	RIPLEY CO	50902030504	INV0354_T1001	NORTH BRANCH RIPLEY CREEK		3 3		-				 	1	 		 				- 	
OHIO TRIBUTARIES	RIPLEY CO	50902030504	INV0354_T1002	NORTH BRANCH RIPLEY CREEK		3 3															
OHIO TRIBUTARIES	RIPLEY CO	50902030504		NORTH BRANCH RIPLEY CREEK - UNNAMED TRIBUTARY		3 3				\vdash	_	\vdash		+++		+					
OHIO TRIBUTARIES	RIPLEY CO	50902030504		NORTH BRANCH RIPLEY CREEK - UNNAMED TRIBUTARY		3 3		+	+	+	+	 	+	+++	-	+		+	+		
OHIO TRIBUTARIES	RIPLEY CO	50902030504	INV0354_T1005	NORTH BRANCH RIPLEY CREEK - UNNAMED TRIBUTARY	3	3 3	5														

BASIN	COUNTY	HYDROLOGIC UNIT CODE	ASSESSMENT UNIT ID	ASSESSMENT UNIT NAME		, cuffe i	town and	and the state of t	Jugar ¹	u dis			Oddet /	audi 1	Joseph Joseph	Control	REAL SELECTION OF THE PROPERTY	Alunter		NETICLE SESTICION	QAH5	1, 15 10 10 10 10 10 10 10 10 10 10 10 10 10	\$ 12 1 1 1 1 1 1 1 1 1 1 1 1 1 1 1 1 1 1	, kal
					/	ONE SECTION		NOW!	ZWWO!	MIL CHICKLY	ORPET TO			A PRITA	A PARECIS OF	OP!X	RE TAIL ST		//	//	/	Ÿ///	/ /	
OHIO TRIBUTARIES	RIPLEY CO	50902030504	INV0354_T1006	NORTH BRANCH RIPLEY CREEK - UNNAMED TRIBUTARY	3	3 :	3					V		\ \ \ \ \ \ \ \ \ \ \ \ \ \ \ \ \ \ \										
OHIO TRIBUTARIES	RIPLEY CO	50902030504	INV0354_T1007	NORTH BRANCH RIPLEY CREEK - UNNAMED TRIBUTARY		3 :	3	_			\perp					1								
OHIO TRIBUTARIES OHIO TRIBUTARIES	RIPLEY CO RIPLEY CO	50902030504 50902030504	INV0354_T1008 INV0354_T1009	RIPLEY CREEK - UNNAMED TRIBUTARY RIPLEY CREEK - UNNAMED TRIBUTARY	_	3 3		_	+ +		+					+ +		+ +			-			
OHIO TRIBUTARIES	RIPLEY CO	50902030504	INV0354_T1010	RIPLEY CREEK - UNNAMED TRIBUTARY	_	3										1 1								
OHIO TRIBUTARIES	RIPLEY CO	50902030504	INV0354_T1011	RIPLEY CREEK - UNNAMED TRIBUTARY		3																		
OHIO TRIBUTARIES OHIO TRIBUTARIES	RIPLEY CO RIPLEY CO	50902030504 50902030505	INV0354_T1012 INV0355 01	RIPLEY CREEK - UNNAMED TRIBUTARY LAUGHERY CREEK	_	3 3		_	+		+	_				+ +								
OHIO TRIBUTARIES	RIPLEY CO	50902030505	INV0355_01	LAUGHERY CREEK		3 3					+					+								
OHIO TRIBUTARIES	RIPLEY CO	50902030505	INV0355_03	LAUGHERY CREEK	2	3 2	2																	
OHIO TRIBUTARIES	RIPLEY CO	50902030505	INV0355_04	LAUGHERY CREEK		3 :	-				+					+ +								
OHIO TRIBUTARIES OHIO TRIBUTARIES	RIPLEY CO FRANKLIN CO	50902030505 50902030505	INV0355_05 INV0355_T1001	LAUGHERY CREEK WALNUT FORK	_	3 3	3	+	+	-	+	_		+		+		+	-	+				
OHIO TRIBUTARIES	RIPLEY CO	50902030505	INV0355_T1002	LAUGHERY CREEK - UNNAMED TRIBUTARY			2				1 1													-
OHIO TRIBUTARIES	RIPLEY CO	50902030505	INV0355_T1003	LAUGHERY CREEK - UNNAMED TRIBUTARY	_	3	3																	
OHIO TRIBUTARIES	RIPLEY CO	50902030505	INV0355_T1004	LAUGHERY CREEK - UNNAMED TRIBUTARY	_	3 :					+			_		+ +		+						
OHIO TRIBUTARIES OHIO TRIBUTARIES	RIPLEY CO RIPLEY CO	50902030505 50902030505	INV0355_T1005 INV0355_T1006	LAUGHERY CREEK - UNNAMED TRIBUTARY LAUGHERY CREEK - UNNAMED TRIBUTARY		3 3	3	_	+ +		+	_		+		+	++	+		+ +				
OHIO TRIBUTARIES	RIPLEY CO	50902030506	INV0356_01	LAUGHERY CREEK	_		3 3				1 1			5A		1 1								
OHIO TRIBUTARIES	RIPLEY CO	50902030506	INV0356_02	LAUGHERY CREEK		5A :	3					5A												
OHIO TRIBUTARIES	RIPLEY CO	50902030506	INV0356_T1001	JERICHO CREEK		3 3	3	_	+	_	+	_		_		+		+	_	+				
OHIO TRIBUTARIES OHIO TRIBUTARIES	RIPLEY CO RIPLEY CO	50902030506 50902030506	INV0356_T1002 INV0356_T1003	JERICHO CREEK - UNNAMED TRIBUTARY JERICHO CREEK - UNNAMED TRIBUTARY	_	3 3	3	+		_	+					+		+	+	+	-	- - - 		
OHIO TRIBUTARIES	RIPLEY CO	50902030506	INV0356_T1004	LAUGHERY CREEK - UNNAMED TRIBUTARY		3	3				1 1													
OHIO TRIBUTARIES	RIPLEY CO	50902030506	_	PLUM CREEK	_	3																		
OHIO TRIBUTARIES OHIO TRIBUTARIES	RIPLEY CO RIPLEY CO	50902030506 50902030506	INV0356_T1006 INV0356_T1007	PLUM CREEK HICKORY LICK CREEK	_	3 3	-	_	+ +		+	+		-		+		+++				- - - 		
OHIO TRIBUTARIES	RIPLEY CO	50902030506	INV0356_11007	PLUM CREEK - UNNAMED TRIBUTARY	_	3 3		+		_	+					+		+	+	+	-	- - - 		
OHIO TRIBUTARIES	RIPLEY CO	50902030506	INV0356_T1009	PLUM CREEK - UNNAMED TRIBUTARY	_	3																		
OHIO TRIBUTARIES	RIPLEY CO	50902030506	INV0356_T1010	PLUM CREEK - UNNAMED TRIBUTARY		3 :					\perp					\perp		\perp						
OHIO TRIBUTARIES OHIO TRIBUTARIES	RIPLEY CO RIPLEY CO	50902030506 50902030506	INV0356_T1011 INV0356_T1012	CASTATORS CREEK CASTATORS CREEK		3 3		_	-	_	+			-		+		+	-	+				
OHIO TRIBUTARIES	RIPLEY CO	50902030506	INV0356 T1013	CASTATORS CREEK	_		3	_			+					+ +					-			
OHIO TRIBUTARIES	RIPLEY CO	50902030506	INV0356_T1013A	CASTATORS CREEK - UNNAMED TRIBUTARY	3	3	3																	
OHIO TRIBUTARIES	RIPLEY CO	50902030506	INV0356_T1014	CASTATORS CREEK		3 3		_	+	_	+	_		_		+		+	_	+				
OHIO TRIBUTARIES OHIO TRIBUTARIES	RIPLEY CO RIPLEY CO	50902030506 50902030506	INV0356_T1015 INV0356_T1016	CASTATORS CREEK - UNNAMED TRIBUTARY CASTATORS CREEK - UNNAMED TRIBUTARY		3 3		_			+					+		+ +			-			
OHIO TRIBUTARIES	RIPLEY CO	50902030507	INV0357_01	LAUGHERY CREEK	_	2																		
OHIO TRIBUTARIES	RIPLEY CO	50902030506	INV0357_T1001	LAUGHERY CREEK - UNNAMED TRIBUTARY		3	3																	
OHIO TRIBUTARIES OHIO TRIBUTARIES	RIPLEY CO RIPLEY CO	50902030506 50902030507	INV0357_T1002 INV0357_T1003	LAUGHERY CREEK - UNNAMED TRIBUTARY FALLING TIMBER CREEK		3 3	3	_	+		+	_		-		+		+	_					
OHIO TRIBUTARIES	RIPLEY CO	50902030507	INV0357_T1003	CEDAR CREEK	_	3 3					+					+ +								
OHIO TRIBUTARIES	RIPLEY CO	50902030506	INV0357_T1004B	VERSAILLES STATE PARK RESERVOIR - UNNAMED INLET	3	3	3																	-
OHIO TRIBUTARIES	RIPLEY CO	50902030601	INV0361_01	LAUGHERY CREEK	_	2 :			\perp					_					_					
OHIO TRIBUTARIES OHIO TRIBUTARIES	RIPLEY CO RIPLEY CO	50902030601 50902030601	INV0361_02 INV0361 T1001	LAUGHERY CREEK LAUGHERY CREEK - UNNAMED TRIBUTARY	_	3		_	+	-	+			+		+		+	-	+				
OHIO TRIBUTARIES	RIPLEY CO	50902030601	INV0361_T1002	TURKEY CREEK	_	3					1 1													-
OHIO TRIBUTARIES	RIPLEY CO	50902030601	INV0361_T1003	LITTLE TURKEY CREEK	_	3																		
OHIO TRIBUTARIES OHIO TRIBUTARIES	RIPLEY CO RIPLEY CO	50902030601 50902030601	INV0361_T1004 INV0361_T1005	TURKEY CREEK GOOSE CREEK	_	3 3			+	_	+	-	\vdash	_		+	+	++	_	+				
OHIO TRIBUTARIES	RIPLEY CO	50902030601	INV0361_11005	RACOON CREEK	_	2		+		_	+					+		+	+	+	-	- - - 		
OHIO TRIBUTARIES	RIPLEY CO	50902030601	INV0361_T1007	LITTLE RACCOON CREEK	_	2										1 1								
OHIO TRIBUTARIES	RIPLEY CO	50902030601		LAUGHERY CREEK - UNNAMED TRIBUTARY	_	3																		
OHIO TRIBUTARIES OHIO TRIBUTARIES	OHIO CO	50902030602 50902030602	INV0362_01 INV0362_02	BEAR CREEK BEAR CREEK		3 3	_	-	+		+	-	\vdash			+		+		+	_	- - - 		
OHIO TRIBUTARIES	OHIO CO	50902030602	INV0362_02	BEAR CREEK		3 3		-	+ +		+					+		+ +		+ +		- 		
OHIO TRIBUTARIES	RIPLEY CO	50902030602	INV0362_T1001	MOSQUITO CREEK	3	3	3																	
OHIO TRIBUTARIES	SWITZERLAND CO	50902030602	INV0362_T1002	UHLMAN CREEK	_	3			+		1 -	-				+	-+	+		+	_	+		
OHIO TRIBUTARIES OHIO TRIBUTARIES	SWITZERLAND CO RIPLEY CO	50902030602 50902030602	INV0362_T1003 INV0362_T1004	BEAR CREEK - UNNAMED TRIBUTARY BLACK CREEK		3 3		+	+	-	+				 	+		+		+	-	 		
OHIO TRIBUTARIES	ОНЮ СО	50902030602	INV0362_T1005	BEAR BRANCH		5A :	_	\dashv	+ +	\dashv	+ +	5A		5A		+	++	+		+	-+	 		
OHIO TRIBUTARIES	DEARBORN CO	50902030603	INV0363_01	HAYES BRANCH	_	5A :						5A		5A										
OHIO TRIBUTARIES	DEARBORN CO	50902030603	INV0363_02	HAYES BRANCH		5A :			+		+	5A		5A		+	-+	+		+		-		
OHIO TRIBUTARIES OHIO TRIBUTARIES	DEARBORN CO RIPLEY CO	50902030603 50902030603	INV0363_T1001 INV0363_T1002	HAYES BRANCH - UNNAMED TRIBUTARY HAYES BRANCH - UNNAMED TRIBUTARY	_	3 3		+	+ +		++				 	+	++	+		+		- 		
OHIO TRIBUTARIES	DEARBORN CO	50902030603		PETER CREEK	_	3																		

									st.							MANUALITY		JATER		\$\\ \&\\ \&\\ \&\\ \&\\ \&\\ \&\\ \&\\				31/
BASIN	COUNTY	HYDROLOGIC UNIT CODE	ASSESSMENT UNIT ID	ASSESSMENT UNIT NAME		ANTIC LIFE LA	St. St. St. St. St. St. St. St. St. St.	CMPTER C	SERVEDING STRIP	M DISOL	Ref South			ALEITA' MAPA	ALCO TO SECONDA	SOLINE CO			Stell Inty	ESTON OF	\$ \ 2\ 2\		Ten the distriction	
OHIO TRIBUTARIES	DEARBORN CO	50902030603	INV0363_T1004	BOYD BRANCH	3	3 3	3 7					ĬĬ												
OHIO TRIBUTARIES	DEARBORN CO	50902030603	INV0363_T1005	DROEGE CREEK		3 3	3																	
OHIO TRIBUTARIES OHIO TRIBUTARIES	DEARBORN CO DEARBORN CO	50902030603 50902030603	_	HAYES BRANCH - UNNAMED TRIBUTARY HAYES BRANCH - UNNAMED TRIBUTARY		3 3		-	+			+		+ +								+ + + +		
OHIO TRIBUTARIES	DEARBORN CO	50902030603	_	HAYES BRANCH - UNNAMED TRIBUTARY		3 3		+	+ +			+	-	+ +	-						+			
OHIO TRIBUTARIES	DEARBORN CO	50902030604	_	BOBB BRANCH		3 3	-																	
OHIO TRIBUTARIES	DEARBORN CO	50902030604	INV0364_01	LAUGHERY CREEK		3 2																		
OHIO TRIBUTARIES	DEARBORN CO	50902030604	INV0364_02	LAUGHERY CREEK		3 5							_	+	5B							 		
OHIO TRIBUTARIES OHIO TRIBUTARIES	DEARBORN CO RIPLEY CO	50902030604 5090203070040	INV0364_03 INV0364_T1001	LAUGHERY CREEK CEASER CREEK		3 5		+	+			+	-	+ +	5B		5B					+ + + +		
OHIO TRIBUTARIES	RIPLEY CO	5090203070040	INV0364 T1002	CAESAR CREEK - UNNAMED TRIBUTARY		3 3			+ +			+ +		1 1								 		
OHIO TRIBUTARIES	RIPLEY CO	5090203070040	INV0364_T1003	CAESAR CREEK - UNNAMED TRIBUTARY	3	3 3	3																	
OHIO TRIBUTARIES	RIPLEY CO	5090203070040	INV0364_T1004	CAESAR CREEK - UNNAMED TRIBUTARY		3 3																		
OHIO TRIBUTARIES	OHIO CO	5090203070040	_	BELL BRANCH		3 3							_	+								 		
OHIO TRIBUTARIES OHIO TRIBUTARIES	DEARBORN CO DEARBORN CO	50902030604 50902030604	INV0364_T1006 INV0364_T1007	LAUGHERY CREEK - UNNAMED TRIBUTARY (BAUM HOLLOW) MUD LICK		3 5		-	++-			+++	_	+ +	5B 5B		5B	+				 		
OHIO TRIBUTARIES	OHIO CO	50902030004	_	SOUTH FORK LAUGHERY CREEK		3 3			++-			+			36		36							
OHIO TRIBUTARIES	ОНІО СО	50902030701	INV0371_02	SOUTH FORK LAUGHERY CREEK		5A 3	3					5A												
OHIO TRIBUTARIES	ОНІО СО	50902030701	INV0371_T1001	SUGAR BRANCH		3 3	3																	
OHIO TRIBUTARIES	OHIO CO	50902030701	INV0371_T1002	MIRE BRANCH		3 3		_	+												_			
OHIO TRIBUTARIES OHIO TRIBUTARIES	OHIO CO	50902030701 50902030701	INV0371_T1003 INV0371_T1004	WILLOW CREEK MURRAY BRANCH		3 3		_	+			+++		+ +							-	+ + + +		
OHIO TRIBUTARIES	OHIO CO	50902030701	INV0371_11004	LONG BRANCH	_	5A 3	3	+	++-			5A	_	+ +	-						-	+ + + +		
OHIO TRIBUTARIES	OHIO CO	50902030701	_	MUD LICK CREEK		5A 3	3					5A		1 1										
OHIO TRIBUTARIES	DEARBORN CO	50902030702	INV0372_01	LAUGHERY CREEK	2	3 5	В								5B		5B							
OHIO TRIBUTARIES	DEARBORN CO	50902030702	INV0372_02	LAUGHERY CREEK	_	2 5			++			+		5A	5B									
OHIO TRIBUTARIES	DEARBORN CO	50902030702	INV0372_03	LAUGHERY CREEK		2 3		_	+			+	_	5A 5A										
OHIO TRIBUTARIES OHIO TRIBUTARIES	DEARBORN CO OHIO CO	50902030702 50902030702	INV0372_04 INV0372_T1001	LAUGHERY CREEK LAUGHERY CREEK - UNNAMED TRIBUTARY		3 3			+			+++		5A								+ + + +		
OHIO TRIBUTARIES	DEARBORN CO	50902030702	_	GOODPASTURE BRANCH		3 3								1 1										
OHIO TRIBUTARIES	OHIO CO	50902030702	INV0372_T1003	LAUGHERY CREEK - UNNAMED TRIBUTARY	3	3 3	3																	
OHIO TRIBUTARIES	DEARBORN CO	50902030702	INV0372_T1004	LAUGHERY CREEK - UNNAMED TRIBUTARY		3 3	-		++			+		\perp										
OHIO TRIBUTARIES	OHIO CO DEARBORN CO	50902030702	_	KINNET BRANCH		3 3		_	+	_		+		+ +	-			1			-			
OHIO TRIBUTARIES OHIO TRIBUTARIES	OHIO CO	50902030702 50902030702	INV0372_T1006 INV0372_T1007	LAUGHERY CREEK - UNNAMED TRIBUTARY LAUGHERY CREEK - UNNAMED TRIBUTARY		3 3		+	++-			++	_	+ +	-						-	+ + + +		
OHIO TRIBUTARIES	ОНІО СО	50902030702	INV0372_T1008	LAUGHERY CREEK		3 3																		
OHIO TRIBUTARIES	DEARBORN CO	50902030702	INV0372_T1009	LAUGHERY CREEK - UNNAMED TRIBUTARY		3 3	3																	
OHIO TRIBUTARIES	DEARBORN CO	50902030702	INV0372_T1010	LAUGHERY CREEK - UNNAMED TRIBUTARY		3 3	3		+			\perp												
OHIO TRIBUTARIES OHIO TRIBUTARIES	DEARBORN CO DEARBORN CO	50902030802 50902030802	INV0382_01 INV0382_02	WILSON CREEK WILSON CREEK		3 3	3	-	+			+		+ +								+ + + +		
OHIO TRIBUTARIES	DEARBORN CO	50902030802	INV0382_02 INV0382_03	WILSON CREEK		3 3		+	++-			++	_	+ +	-						-	+ + + +		
OHIO TRIBUTARIES	DEARBORN CO	50902030802	INV0382_04	WILSON CREEK		3 3																		
OHIO TRIBUTARIES	DEARBORN CO	50902030802	INV0382_T1001	WILSON CREEK - UNNAMED TRIBUTARY		3 3																		
OHIO TRIBUTARIES	DEARBORN CO	50902030802	INV0382_T1002	WILSON CREEK - UNNAMED TRIBUTARY		3 3		_	+	_		++	_	+	_		+	+	+		-	+ + + +		
OHIO TRIBUTARIES OHIO TRIBUTARIES	DEARBORN CO DEARBORN CO	50902030802 50902030802	INV0382_T1003 INV0382_T1004	WILSON CREEK - UNNAMED TRIBUTARY WILSON CREEK - UNNAMED TRIBUTARY		3 3		+	+	+	\vdash	++	+	++	-	\vdash	+	+ +	+		+	+ + + +		\longrightarrow
OHIO TRIBUTARIES	DEARBORN CO	50902030802	INV0382_T1004	WILSON CREEK - UNNAMED TRIBUTARY	_	3 3		+	+ +			++	\dashv	+			++-	+ +	+ +		+	+ + + +		
OHIO TRIBUTARIES	DEARBORN CO	50902030802	INV0382_T1006	WILSON CREEK - UNNAMED TRIBUTARY	_	3 3																		
OHIO TRIBUTARIES	DEARBORN CO	50902030802	_	WILSON CREEK - UNNAMED TRIBUTARY		3 3						_		$\perp \top$				$\perp \top$						
OHIO TRIBUTARIES OHIO TRIBUTARIES	OHIO CO	50902030803 50902030803	_	ARNOLD CREEK ARNOLD CREEK	_	3 3		+	+	_		++	_	++		\vdash	+	+	+		-	+ + + +		
OHIO TRIBUTARIES	OHIO CO	50902030803		NORTH BRANCH ARNOLD CREEK		3 3		_	+			+	-	+ +								 		
OHIO TRIBUTARIES	ОНЮ СО	50902030803	_	ARNOLD CREEK		3 3		+	+ +			++	\dashv	++			++-	+ +				 		
OHIO TRIBUTARIES	OHIO CO	50902030803	INV0383_05	ARNOLD CREEK	3	3 3	3																	
OHIO TRIBUTARIES	OHIO CO	50902030803	_	ARNOLD CREEK		3 3		\perp	\perp	_		\bot					\perp		\bot			\bot \bot \bot \bot		
OHIO TRIBUTARIES OHIO TRIBUTARIES	OHIO CO	50902030803 50902030803	_	ARNOLD CREEK - UNNAMED TRIBUTARY WOLFPEN CREEK		3 3		+	++	+		++	_	++	-		+	+	+		+	+ + + +		
OHIO TRIBUTARIES	OHIO CO	50902030803		HENSCHEN BRANCH		3 3		+	++			++	_	++			++-	+ +			+	+ + + +		
OHIO TRIBUTARIES	OHIO CO	50902030803		DRY BROOK		3 3			+ +			++		+								 		
OHIO TRIBUTARIES	OHIO CO	50902030803		DRY BROOK	3	3 3	3																	
OHIO TRIBUTARIES			INV0384_03			3 5		\perp	\bot			\bot		$\perp \perp$	5B		5B	\perp	\bot			+		
OHIO TRIBUTARIES OHIO TRIBUTARIES	OHIO CO	50902030804 50902030804	_	ISLAND BRANCH ISLAND BRANCH		3 3		+	+	+		+	_	+			+	+ +	+		+	+		
OHIO TRIBUTARIES OHIO TRIBUTARIES	OHIO CO	50902030804		ISLAND BRANCH - UNNAMED TRIBUTARY		3 3		-	+ +	+		+	_	++			+	+ +	+ +		+	+ + + +		=
OHIO TRIBUTARIES	оню со	50902030804	_	ISLAND BRANCH - UNNAMED TRIBUTARY		3 3		\top	+			++	\dashv	+							+	 		\dashv
OHIO TRIBUTARIES	ОНІО СО	50902030804	INV0384_T1007	ISLAND BRANCH - UNNAMED TRIBUTARY	3	3 3	3																	

BASIN	COUNTY	HYDROLOGIC UNIT CODE	ASSESSMENT UNIT ID		/k	Juric Ject	SE LONG CON	STANTON STANTON	Let sign	gout can can	display de la company de la co	SIGNA S		iri krei ciani		SOL SOL	ALIE SUSSI	Control of the state of the sta	A I I SHIP A	stantisticist stantisticist	2012		ST THE PROPERTY OF THE PROPERT	, told
OHIO TRIBUTARIES	OHIO CO	50902030804	_	BUCK RUN		3	3					_		+			+							
OHIO TRIBUTARIES OHIO TRIBUTARIES	OHIO CO	50902030804 50902030804	INV0384_T1009 INV0384_T1010A	BUCK RUN OHIO RIVER - UNNAMED TRIBUTARY		3	3					-		+			+ + -		+					
OHIO TRIBUTARIES	SWITZERLAND CO	50902030805	INV0385_02	GRANTS CREEK			3							1 1			+ + -							
OHIO TRIBUTARIES	SWITZERLAND CO	50902030805	INV0385_03	GRANTS CREEK	3	2	3																	
OHIO TRIBUTARIES	OHIO CO	50902030805	INV0385_04	GRANTS CREEK	3	2	3																	
OHIO TRIBUTARIES	SWITZERLAND CO	50902030805	INV0385_T1007	GRANTS CREEK - UNNAMED TRIBUTARY	3	2	3																	
OHIO TRIBUTARIES	SWITZERLAND CO	50902030805	INV0385_T1008	GRANTS CREEK - UNNAMED TRIBUTARY	3	3	3					_		+			+							
OHIO TRIBUTARIES OHIO TRIBUTARIES	OHIO CO SWITZERLAND CO	50902030805	INV0385_T1009	GRANTS CREEK - UNNAMED TRIBUTARY MARBLE BRANCH	3	2	3					-		+			+		-					
OHIO TRIBUTARIES	SWITZERLAND CO	50902030805 50902030805	INV0385_T1010 INV0385_T1011	LONG BRANCH	3	2	3					-		+			+ + -							
OHIO TRIBUTARIES	OHIO CO	50902030804	INV0388 T1001A	OHIO RIVER - UNNAMED TRIBUTARY	3	3	3							1 1										-
OHIO TRIBUTARIES	ОНІО СО	50902030804	INV0388_T1002A	NORTH BRANCH	3	3	3																	
OHIO TRIBUTARIES	ОНІО СО	50902030804	INV0388_T1003A	OHIO RIVER - UNNAMED TRIBUTARY	3	3	3																	
OHIO TRIBUTARIES	OHIO CO	50902030804	INV0388_T1004	OHIO RIVER - UNNAMED TRIBUTARY	3		3			\perp	_			\perp		\vdash	\perp		\perp		\sqcup	\longrightarrow		
OHIO TRIBUTARIES	OHIO CO	50902030804	INV0388_T1005A	OHIO RIVER - UNNAMED TRIBUTARY			3			\dashv		-		+		\vdash	+		+		$\vdash \vdash$			
OHIO TRIBUTARIES OHIO TRIBUTARIES	SWITZERLAND CO SWITZERLAND CO	50902030901 50902030901	INV0391_01 INV0391_02	INDIAN CREEK WEST FORK INDIAN CREEK	3	3	3			++	-	+		+		 	+++		+		\vdash	 		
OHIO TRIBUTARIES	SWITZERLAND CO	50902030901	INV0391_02	WEST FORK INDIAN CREEK		3	-				-	+		+ +										-
OHIO TRIBUTARIES	SWITZERLAND CO	50902030901	_	WEST FORK INDIAN CREEK	3	3	3																	
OHIO TRIBUTARIES	SWITZERLAND CO	50902030901	INV0391_T1001	INDIAN CREEK - UNNAMED TRIBUTARY	3	3	3																	
OHIO TRIBUTARIES	SWITZERLAND CO	50902030901	INV0391_T1002	INDIAN CREEK - UNNAMED TRIBUTARY		3	3																	
OHIO TRIBUTARIES	SWITZERLAND CO	50902030901	INV0391_T1003	INDIAN CREEK - UNNAMED TRIBUTARY	3	_	3										\perp		_					
OHIO TRIBUTARIES	SWITZERLAND CO	50902030901	INV0391_T1004	INDIAN CREEK - UNNAMED TRIBUTARY		-	3					_		+			+		+					
OHIO TRIBUTARIES OHIO TRIBUTARIES	SWITZERLAND CO SWITZERLAND CO	50902030901 50902030901	INV0391_T1005 INV0391_T1005A	INDIAN CREEK - UNNAMED TRIBUTARY CAMP LIVINGSTON LAKE - UNNAMED INLET		3	3					-		+			+ + -		+					
OHIO TRIBUTARIES	SWITZERLAND CO	50902030901	INV0391_T1005B	CAMP LIVINGSTON LAKE - UNNAMED INLET		3	3							+			+ + -							
OHIO TRIBUTARIES	SWITZERLAND CO	50902030901	INV0391_T1006	INDIAN CREEK - UNNAMED TRIBUTARY			3																	
OHIO TRIBUTARIES	SWITZERLAND CO	50902030901	INV0391_T1007	WEST FORK INDIAN CREEK - UNNAMED TRIBUTARY	3	3	3																	
OHIO TRIBUTARIES	SWITZERLAND CO	50902030901	INV0391_T1008	WEST FORK INDIAN CREEK	3	3	3																	
OHIO TRIBUTARIES	SWITZERLAND CO	50902030901	INV0391_T1009	WEST FORK INDIAN CREEK - UNNAMED TRIBUTARY		3	3					_		+			+							
OHIO TRIBUTARIES OHIO TRIBUTARIES	SWITZERLAND CO SWITZERLAND CO	50902030901 50902030901	INV0391_T1010 INV0391_T1011	WEST FORK INDIAN CREEK - UNNAMED TRIBUTARY WEST FORK INDIAN CREEK - UNNAMED TRIBUTARY	3	3	3				_	-		+			+							
OHIO TRIBUTARIES	SWITZERLAND CO	50902030902	INV0391_11011	INDIAN CREEK	3	3	3				-	+		+ +			+ + -							-
OHIO TRIBUTARIES		50902030902	INV0392_02	INDIAN CREEK		2	3								5A									
OHIO TRIBUTARIES	SWITZERLAND CO	50902030902	INV0392_03	INDIAN CREEK	2	2	3																	
OHIO TRIBUTARIES	SWITZERLAND CO	50902030902	INV0392_T1001	TUMBLEBUG CREEK		3	3																	
OHIO TRIBUTARIES	SWITZERLAND CO	50902030902	INV0392_T1002	UPPER INDIAN CREEK		3	3			\perp		_		+			+							
OHIO TRIBUTARIES OHIO TRIBUTARIES	SWITZERLAND CO SWITZERLAND CO	50902030902 50902030902	INV0392_T1002A INV0392_T1002B	LAKE GENEVA - UNNAMED INLET LAKE GENEVA - UNNAMED INLET	3	3	3				_	-		+			+							
OHIO TRIBUTARIES	SWITZERLAND CO	50902030902	INV0392_T1002B	LAKE GENEVA - UNNAMED INLET	_	3	_				-	+		+ +			+ + -							
OHIO TRIBUTARIES	SWITZERLAND CO	50902030902	_	UPPER INDIAN CREEK - UNNAMED TRIBUTARY		3																		
OHIO TRIBUTARIES	SWITZERLAND CO	50902030902	INV0392_T1004	UPPER INDIAN CREEK	3	3	3																	
OHIO TRIBUTARIES	SWITZERLAND CO	50902030902		ABES BRANCH		3																		
OHIO TRIBUTARIES	SWITZERLAND CO	50902030902	_	PENDLETON RUN		3						_		+			+							
OHIO TRIBUTARIES OHIO TRIBUTARIES	SWITZERLAND CO SWITZERLAND CO	5090203200060 5090203150010	INV0392_T1007 INV03A4 01	LONG RUN GOOSE CREEK		2					-	+		+			+ + -							
OHIO TRIBUTARIES	SWITZERLAND CO	50902031004	INV03A4_01	WADE CREEK		3				++	_	-		+			1 1 1		+			+ + +		-
OHIO TRIBUTARIES	SWITZERLAND CO	50902031004		OHIO RIVER - UNNAMED TRIBUTARY		3																		
OHIO TRIBUTARIES	SWITZERLAND CO	50902031004		OHIO RIVER - UNNAMED TRIBUTARY		3																		
OHIO TRIBUTARIES	SWITZERLAND CO	50902031004		OHIO RIVER - UNNAMED TRIBUTARY		3											\perp							
OHIO TRIBUTARIES OHIO TRIBUTARIES	SWITZERLAND CO SWITZERLAND CO	50902031005	INV03A5_01	BRYANT CREEK BRYANT CREEK		2				\dashv		-		+		\vdash	+		+		$\vdash \vdash$			
OHIO TRIBUTARIES OHIO TRIBUTARIES	SWITZERLAND CO	50902031005 50902031005	INV03A5_02 INV03A5_T1001	BRYANT CREEK - UNNAMED TRIBUTARY		3					-	+		+			+ + -							
OHIO TRIBUTARIES	SWITZERLAND CO	50902031005		BRYANT CREEK - UNNAMED TRIBUTARY		3	_			++	_	_		+		 	+		+			- - - 		-
OHIO TRIBUTARIES	SWITZERLAND CO	50902031005	INV03A5_T1003	SAND RUN		2																		
OHIO TRIBUTARIES	SWITZERLAND CO	50902031006	INV03A6_01	TURTLE CREEK		3																		
OHIO TRIBUTARIES	SWITZERLAND CO	50902031006	INV03A6_T1001	TURTLE CREEK - UNNAMED TRIBUTARY		3				\bot				\perp		$oxed{\Box}$	\bot		\perp			\bot		
OHIO TRIBUTARIES	SWITZERLAND CO	50902031006	INV03A6_T1002A	OHIO RIVER - UNNAMED TRIBUTARY		3				\dashv		-		+		\vdash	+		+		$\vdash \vdash$			
OHIO TRIBUTARIES OHIO TRIBUTARIES	SWITZERLAND CO SWITZERLAND CO	50902031006 50902031007	INV03A6_T1003A INV03A7 01	OHIO RIVER - UNNAMED TRIBUTARY LOG LICK CREEK		3			\vdash	+		_	++-	+		\vdash	+		+		\vdash	- - - 		
OHIO TRIBUTARIES	SWITZERLAND CO	50902031007	INV03A7_01	LOG LICK CREEK		3				++	_	\dashv		+		 	+		+			- - - 		
OHIO TRIBUTARIES	SWITZERLAND CO	50902031007	INV03A7_03	LOG LICK CREEK		5A							5A	1 1										
OHIO TRIBUTARIES	SWITZERLAND CO	50902031007	INV03A7_04	LOG LICK CREEK		5A							5A											
OHIO TRIBUTARIES	SWITZERLAND CO	50902031007	INV03A7_T1001	THURSTON CREEK		3				\bot				\perp		$oxed{\Box}$	\bot		\perp			\bot		
OHIO TRIBUTARIES	SWITZERLAND CO	50902031007	INV03A7_T1002	MILL CREEK	3	3	3																	

BASIN	COUNTY	HYDROLOGIC UNIT CODE	ASSESSMENT UNIT ID	ASSESSMENT UNIT NAME		/5	(\$)		gapi ¹			/ <u>k</u>	/ 2/			COMMUN	ALIES	şuel (guai		Junte C	\$ \ \ \ \ \ \ \ \ \ \ \ \ \ \ \ \ \ \ \	3, 35 to to to	8 4 4 4 4 4 4 4 4 4 4 4 4 4 4 4 4 4 4 4	
					\rac{\k_{2}}{2}	AEGED S	ish sigh	STION STATES	KANALOHIA CECI	ALIDED CHICKEN	GRAFE OF			CARHION HARRING	MP ARED BIO	OSOL M	ATRICATION OF THE PROPERTY OF	Si Vale	REPLIED S		×/	\\\\\\\\\\\\\\\\\\\\\\\\\\\\\\\\\\\\\\	SIL FINE VINCE	<i>y</i>
OHIO TRIBUTARIES	SWITZERLAND CO	50902031007	INV03A7_T1003	LOG LICK CREEK - UNNAMED TRIBUTARY		5A 3						5A												
OHIO TRIBUTARIES OHIO TRIBUTARIES	SWITZERLAND CO SWITZERLAND CO	50902031008 50902031008	INV03A8_01 INV03A8_02	PLUM CREEK PLUM CREEK		3 3		_	+ +		+ +	-	 		+ +	+	 	+ +						
OHIO TRIBUTARIES	SWITZERLAND CO	50902031008	INV03A8_02 INV03A8_T1001	PLUM CREEK - UNNAMED TRIBUTARY		3 3		-			+ +			-	+ +			+++	-					_
OHIO TRIBUTARIES	SWITZERLAND CO	50902031008	INV03A8_T1002	PLUM CREEK - UNNAMED TRIBUTARY		3 3					1 1													
OHIO TRIBUTARIES	SWITZERLAND CO	50902031008	INV03A8_T1003	PLUM CREEK - UNNAMED TRIBUTARY	_	3 3																		
OHIO TRIBUTARIES	SWITZERLAND CO	50902031008	INV03A8_T1004	BROAD RUN		3 3										_								
OHIO TRIBUTARIES OHIO TRIBUTARIES	SWITZERLAND CO SWITZERLAND CO	50902031008	INV03A8_T1005 INV03A8_T1006	BEETREE RUN HOG RUN		3 3		_		-	+	_	+		+ +	-	++-	++	-					
OHIO TRIBUTARIES	SWITZERLAND CO	50902031008 50902031009	INV03A8_11006	HUNT CREEK		3 3		+			+ +				+ +	-		++						_
OHIO TRIBUTARIES	SWITZERLAND CO	50902031009	INV03A9_T1001A	OHIO RIVER - UNNAMED TRIBUTARY		3 3					1 1					1								
OHIO TRIBUTARIES	SWITZERLAND CO	50902031010	INV03AA_01	TUCKER RUN	3	3 3																		
OHIO TRIBUTARIES	SWITZERLAND CO	50902031010	INV03AA_T1001A	OHIO RIVER - UNNAMED TRIBUTARY		3 3																		
OHIO TRIBUTARIES	SWITZERLAND CO	50902031010	INV03AA_T1002A	OHIO RIVER - UNNAMED TRIBUTARY		3 3		+	++	_	++	_	++	-	+	_	+	+			+ +			+
OHIO TRIBUTARIES OHIO TRIBUTARIES	SWITZERLAND CO SWITZERLAND CO	50902031010 50902031010	INV03AA_T1003A INV03AA T1004A	OHIO RIVER - UNNAMED TRIBUTARY OHIO RIVER - UNNAMED TRIBUTARY		3 3		+	+	-	++	-	++	+	+	+	+ +	+	+	\vdash	+ +	+ + +		+
OHIO TRIBUTARIES	SWITZERLAND CO	50902031010	INV03AA_T1004A	OHIO RIVER - UNNAMED TRIBUTARY		3 3		_	+ +	_	+	-	++		+ +	+	 	+ +	+	 	+ +	- - - - - - - - - -		+
OHIO TRIBUTARIES	SWITZERLAND CO	50902031010	INV03AA_T1006A	OHIO RIVER - UNNAMED TRIBUTARY		3 3												<u> </u>						
OHIO TRIBUTARIES	SWITZERLAND CO	50902031010	INV03AA_T1006B	OHIO RIVER - UNNAMED TRIBUTARY		3 3																		
OHIO TRIBUTARIES	SWITZERLAND CO	50902031010	INV03AA_T1007A	OHIO RIVER - UNNAMED TRIBUTARY		3 3					+					_		+						
OHIO TRIBUTARIES OHIO TRIBUTARIES	SWITZERLAND CO RIPLEY CO	50902031010 5090203060160	INV03AA_T1008A INV03P1001 00	OHIO RIVER - UNNAMED TRIBUTARY VERSAILLES LAKE		3 3		_		-	+	_	+		+ +	-	++-	++	-					
OHIO TRIBUTARIES	RIPLEY CO	5090203060130	INV03P1001_00	PARADISE LAKE	3						+ +							+ +						
OHIO TRIBUTARIES	RIPLEY CO	5090203060060	INV03P1003_00	BISCHOFF RESERVOIR		3 3	3				1 1													
OHIO TRIBUTARIES	RIPLEY CO	5090203060050	INV03P1004_00	SYCAMORE LAKE		3 3																		
OHIO TRIBUTARIES	RIPLEY CO	5090203060060	INV03P1005_00	OSER RESERVOIR		3 3					+					_		+						
OHIO TRIBUTARIES OHIO TRIBUTARIES	RIPLEY CO RIPLEY CO	5090203060060 5090203060060	INV03P1006_00 INV03P1007 00	LIBERTY PARK RESERVOIR FELLER RESERVOIR		3 3		_	+ +	_	+ +		 		+ +	-	+ +	+ +	_					
OHIO TRIBUTARIES	RIPLEY CO	5090203060060	INV03P1007_00	HAHN RESERVOIR		3 3		+			+		+ +	-	+ +	+		+++	-					_
OHIO TRIBUTARIES	RIPLEY CO	5090203060060	INV03P1009_00	MOLLENKRAMER RESERVOIR		3 3	3				1 1													
OHIO TRIBUTARIES	RIPLEY CO	5090203060080	INV03P1010_00	BROUGHTON LAKE		3 3																		
OHIO TRIBUTARIES	DEARBORN CO	5090203030020	INV03P1011_00	J MAXWELL POND		3 3					+					_		+						
OHIO TRIBUTARIES OHIO TRIBUTARIES	SWITZERLAND CO DEARBORN CO	5090203200040 5090203030060	INV03P1012_00 INV03P1013 00	GENEVA, LAKE PERRINE, LAKE		3 3		_		-	+	_	+		+ +	-	++-	++	-					
OHIO TRIBUTARIES	DEARBORN CO	5090203030000	INV03P1013_00	ROSEANNA, LAKE		3 3					1 1					+		+ +	1					-
OHIO TRIBUTARIES	DEARBORN CO	5090203070070	INV03P1015_00	DILLDEAR, LAKE	3	3 3																		
OHIO TRIBUTARIES	SWITZERLAND CO	5090203080010	INV03P1016_00	DANIEL D BRAY LAKE		3 3																		
OHIO TRIBUTARIES	SWITZERLAND CO	5090203200010	INV03P1017_00	EDWIN PRAY LAKE		3 3							-			_		+	_					
OHIO TRIBUTARIES OHIO TRIBUTARIES	SWITZERLAND CO DEARBORN CO	5090203200010 5090203030050	INV03P1018_00 INV03P1019 00	CAMP LIVINGSTON LAKE LAKE IN THE PINES (BAR-K-LAKE)	_	3 3		_		-	+	_	+		+ +	-	++-	++	-					
OHIO TRIBUTARIES	DEARBORN CO	5090203030050	INV03P1019_00	KIMBERLY LAKE	_	3 3					+ +							+ +						
OHIO TRIBUTARIES	RIPLEY CO	5090203040070	INV03P1021_00	MILAN LAKE		3 3					1 1													
OHIO TRIBUTARIES	SWITZERLAND CO	5090203150090	INV03P1041_00	TURTLE CREEK EMBAYMENT		3 3																		
OHIO TRIBUTARIES	SWITZERLAND CO	5090203150080	INV03P1042_00	BRYANTS CREEK EMBAYMENT		3 3		_	+		+		++		+	+	+-	++	_	\vdash	+			
OHIO TRIBUTARIES OHIO TRIBUTARIES	SWITZERLAND CO SWITZERLAND CO	5090203150030 5090203150010	INV03P1043_00 INV03P1044_00	WADE CREEK EMBAYMENT GOOSE CREEK EMBAYMENT		3 3		+	+	-	++	-	++	+	+	+	+ +	+	+	\vdash	+ +	+ + +		+
OHIO TRIBUTARIES	OHIO CO	5090203130010	INV03P1044_00	ARNOLD'S CREEK EMBAYMENT		3 3		_	+ +	_	+	-	++		+ +	+	 	+ +	+	 	+ +	- - - - - - - - - -		+
	RANDOLPH CO	51202010101	INW0111_01	WHITE RIVER		4A 3						4A												
	RANDOLPH CO	51202010101	INW0111_02	OWL CREEK		4A 3			\bot \bot		$+ \top$	4A			$\perp \top$			$\perp \perp$			$oxed{\Box}$			
WHITE RIVER, WEST FORK		5120201010010	_	WHITE RIVER		5A 3		+	+	_	++	5A		-	+	+	+	F.D.			+ +			+
WHITE RIVER, WEST FORK WHITE RIVER, WEST FORK		51202010102 51202010102	INW0112_01 INW0112_T1003	WHITE RIVER WHITE RIVER - UNNAMED TRIBUTARY		4A 5B		+	+	-	++	4A 4A		+	+	+	+ +	5B	+	\vdash	+ +	+ + +		+
WHITE RIVER, WEST FORK		51202010102	INW0112_T1003	PEACH CREEK		4A 3		\vdash	+ +	_	+	4A		\vdash	+ +	+	 	+ +			1 1			+
WHITE RIVER, WEST FORK		51202010102	_	SALT CREEK		4A 3						4A						<u> </u>						
	RANDOLPH CO	51202010102	INW0112_T1006	SUGAR CREEK		4A 3						4A												
	RANDOLPH CO	51202010103	INW0113_01	WHITE RIVER		4A 5B		_	+		+	4A			+	+	+-	5B	_	\vdash	+			
	RANDOLPH CO RANDOLPH CO	51202020103 51202010104	INW0113_T1004 INW0114 01	EIGHTMILE CREEK CABIN CREEK		4A 3		_	++	-+	++	4A 4A		_	++	+	++	++	_	++	+			+
	RANDOLPH CO	51202010104	INW0114_01 INW0114 T1005	LAMB DITCH		3 3		-	+	\dashv	+	44	+ +		+ +	+	+ +	+ +	\dashv		1 1			+
· ·	RANDOLPH CO	51202010105	INW0115_01	WHITE RIVER		4A 5B			1 1		+ +	4A	+			\top	 	5B	1		1 1			
	RANDOLPH CO	51202010105	INW0115_T1006	SPARROW CREEK		4A 3						4A												
	RANDOLPH CO	51202010105	INW0115_T1007	WHITE RIVER - UNNAMED TRIBUTARY		3 3			\perp		$\perp \perp$		\Box			\perp	 	\perp		\Box	\perp			\perp
	RANDOLPH CO RANDOLPH CO	5120201010050 51202010106	INW0115_T1112 INW0116 01	UNNAMED TRIBUTARY (FARMLAND) LITTLE WHITE RIVER		3 3 4A 3		_	+		++	4A	++	_		+	+ +	+ +	_	+	1 1			+
								+	+ +	_	++	4A	++	+	+ +	+	+ +	+	+	+ + -	+			+
WHITE RIVER, WEST FORK		51202010106	_	POPLAR RUN		4A 3			+ +		+	4A	 		1			1 1						
WHITE RIVER, WEST FORK	RANDOLPH CO	51202010106	INW0116_01A	LITTLE WHITE RIVER - UNNAMED TRIBUTARY	3	3 3																		

BASIN	COUNTY	HYDROLOGIC UNIT CODE	ASSESSMENT UNIT ID	ASSESSMENT UNIT NAME		ST. SE	de se	or sir		\$ \$ \$ \$ \$ \$ \$ \$ \$ \$ \$ \$ \$ \$ \$ \$ \$ \$ \$		SET CART		Connection			S A SE SE	Jdi 2 pr	* \$ \$ \$ \$ \$ \$ \$ \$ \$ \$ \$ \$ \$ \$ \$ \$ \$ \$	A LEWISH BULL OF STATE OF STAT
WHITE RIVER, WEST FORK	RANDOLPH CO	51202010107	INW0117 01	STONEY CREEK	2	4A 3		*/		7 97	4A	<u> </u>	/ K/ K/	\ <u>\\\\\\\\\\\\\\\\\\\\\\\\\\\\\\\\\\\\</u>					/ 	
WHITE RIVER, WEST FORK	DELAWARE CO	51202010107	INW0117_T1001	LITTLE STONEY CREEK		4A 3					4A									
	DELAWARE CO	51202010108	INW0118_01	PRAIRIE CREEK		2 3														
WHITE RIVER, WEST FORK		51202010108	INW0118_T1001	FELTON CREEK		3 3		-				_		-						
WHITE RIVER, WEST FORK		51202010108	INW0118_T1002	PRAIRIE CREEK		3 3		+		+ +		_			++++		+ +			
WHITE RIVER, WEST FORK WHITE RIVER, WEST FORK	DELAWARE CO DELAWARE CO	51202010108 51202010108	INW0118_T1003 INW0118 T1004	HUFFMAN CREEK BURLINGTON RUN		3 3		+		+ +		-					+ +			
WHITE RIVER, WEST FORK	DELAWARE CO	51202010108	INW0118_T1005	CARMICHAEL DITCH		3 3		1						+	 					
WHITE RIVER, WEST FORK	DELAWARE CO	51202010108	INW0118_T1006	CUNNINGHAM DITCH	3	3 3														
WHITE RIVER, WEST FORK	RANDOLPH CO	51202010109	INW0119_01	WHITE RIVER		4A 5B					4A				5B					
WHITE RIVER, WEST FORK	DELAWARE CO	51202010109	INW0119_T1007	WHITE RIVER - UNNAMED TRIBUTARY		3 3		-				_		-						
WHITE RIVER, WEST FORK	DELAWARE CO	51202010109	INW0119_T1008	MUD CREEK		4A 3 4A 5B		+			4A 4A	-		-			+	-		
WHITE RIVER, WEST FORK WHITE RIVER, WEST FORK	DELAWARE CO DELAWARE CO	51202010110 51202010110	INW011A_01 INW011A_T1008	WHITE RIVER MEDFORD DRAIN		4A 3B		+		+ +	4A 4A	-			5B		+ +			
WHITE RIVER, WEST FORK	DELAWARE CO	51202010110	INW011A T1009	WHITE RIVER - UNNAMED TRIBUTARY		3 3		+			-7/1				 					
WHITE RIVER, WEST FORK	DELAWARE CO	5120201010100	INW011A_T1111	ARBOGAST DITCH		3 3		1						1						
WHITE RIVER, WEST FORK	DELAWARE CO	51202010111	INW011B_01	WHITE RIVER		4A 5B					4A		5A		5B					
WHITE RIVER, WEST FORK	DELAWARE CO	51202010111	INW011B_T1001	MUNCIE CREEK		4A 3					4A									
WHITE RIVER, WEST FORK	HENRY CO	51202010201	INW0121_01	BUCK CREEK		5A 3		+	\vdash	+	5A	_		+	 	_		+		
WHITE RIVER, WEST FORK WHITE RIVER, WEST FORK	HENRY CO DELAWARE CO	51202010201 51202010201	INW0121_T1001 INW0122_01	LITTLE BUCK CREEK BELL CREEK		3 3 5A 3		+		+ +	5A	-		_				+		
WHITE RIVER, WEST FORK	DELAWARE CO	51202010201	INW0122_01	NO NAME CREEK		5A 3		+			5A 5A	+		+				+		
WHITE RIVER, WEST FORK	DELAWARE CO	51202010203	INW0123_02	BELL CREEK		5A 3					5A									
WHITE RIVER, WEST FORK	DELAWARE CO	51202010203	INW0123_T1001	WILLIAMS CREEK	2	5A 3					5A									
WHITE RIVER, WEST FORK	DELAWARE CO	51202010204	INW0124_01	BUCK CREEK		5A 5B					5A		5A		5B					
WHITE RIVER, WEST FORK		51202010301	INW0131_01	KILLBUCK CREEK		4A 3		_		+	4A	_								
	DELAWARE CO	51202010301	INW0131_T1001	MUD CREEK		2 3		+		+	4A	_								
WHITE RIVER, WEST FORK WHITE RIVER, WEST FORK	DELAWARE CO	51202010302 51202010301	INW0132_01 INW0132_01A	JAKES CREEK JAKES CREEK - UNNAMED TRIBUTARY		4A 3 3 3		+		+ +	4A	-		+	 		+ +			
WHITE RIVER, WEST FORK	DELAWARE CO	51202010301	INW0133_01	KILLBUCK CREEK		4A 2		+			4A				 					
WHITE RIVER, WEST FORK	DELAWARE CO	51202010302	INW0133_01A	JAKES CREEK - UNNAMED TRIBUTARY		3 3														
WHITE RIVER, WEST FORK	DELAWARE CO	51202010303	INW0133_T1001	PLEASANT RUN CREEK		4A 2					4A									
WHITE RIVER, WEST FORK	MADISON CO	51202010304	INW0134_01	LITTLE KILLBUCK CREEK		4A 3					4A	_								
WHITE RIVER, WEST FORK	DELAWARE CO	51202010305	INW0135_01	WHITE RIVER		4A 5B		+		+	4A	_	5A	5A	5B					
WHITE RIVER, WEST FORK WHITE RIVER, WEST FORK	DELAWARE CO MADISON CO	51202010305 51202010306	INW0135_T1001 INW0136 01	YORK PRAIRIE CREEK WHITE RIVER		5A 3 4A 5B		+		+ +	5A 4A	-	5A	+	5B		+ +			
WHITE RIVER, WEST FORK	MADISON CO	51202010306	INW0136 T1001	SMALL BRANCH		5A 3		+		 	5A	1	JA	+	1 1 35					
WHITE RIVER, WEST FORK	DELAWARE CO	51202010306	INW0136_T1001A	SMALL BRANCH - UNNAMED TRIBUTARY		3 3														
WHITE RIVER, WEST FORK	MADISON CO	51202010307	INW0137_01	KILLBUCK CREEK	5A	4A 2					4A		5A							
WHITE RIVER, WEST FORK	MADISON CO	51202010307		KILLBUCK CREEK - UNNAMED TRIBUTARY		3 3														
WHITE RIVER, WEST FORK		51202010307	INW0137_02	KILLBUCK CREEK		4A 5B		_			4A	_			5B					
WHITE RIVER, WEST FORK WHITE RIVER. WEST FORK	MADISON CO MADISON CO	51202010308 51202010309	INW0138_01 INW0139 01	WHITE RIVER INDIAN CREEK		4A 5B		+		+ +	4A 4A	-		5A	5B			+		
WHITE RIVER, WEST FORK	MADISON CO	51202010309	INW0139_01 INW013A 01	WHITE RIVER		4A 5B		+	 	+ +	4A 4A	+		+	5B	_	++-	+	- 	
WHITE RIVER, WEST FORK	HAMILTON CO	51202010310	INW013A_02	WHITE RIVER		4A 5B			 		4A			5A					- - - 	
WHITE RIVER, WEST FORK	DELAWARE CO	51202010401	INW0141_01	PIPE CREEK		4A 3					4A									
WHITE RIVER, WEST FORK		51202010401	INW0141_01A	PIPE CREEK - UNNAMED TRIBUTARY		3 3				\perp	\perp				+				\bot	
WHITE RIVER, WEST FORK	MADISON CO	51202010402	INW0142_01	PIPE CREEK		4A 3		+	\square	+	4A	+-		+	 	_		-		
WHITE RIVER, WEST FORK WHITE RIVER, WEST FORK		51202010403 51202010404	INW0143_01 INW0144_01	MUD CREEK PIPE CREEK		3 3 4A 3		1	 	+ +	4A			+	 		+ +		- 	
WHITE RIVER, WEST FORK		51202010404	INW0144_01	PIPE CREEK		4A 3		1		1 +	4A	+			 	+		+	 	
WHITE RIVER, WEST FORK		51202010404	INW0144_T1001	POLECAT CREEK		2 3		1						1						
WHITE RIVER, WEST FORK		51202010404	INW0144_T1002	ALEXANDRIA CREEK		2 3														
WHITE RIVER, WEST FORK		51202010405	INW0145_01	PIPE CREEK		4A 5B		1	-	$\bot\bot$	4A	_	5A	4	5B			-		
WHITE RIVER, WEST FORK WHITE RIVER, WEST FORK	MADISON CO	51202010405 51202010406	INW0145_T1001 INW0146 01	LILLY CREEK PIPE CREEK		3 2 4A 3		+	++-	+	4A	+		+	 		+ +	+	- 	
	MADISON CO	51202010406	INW0146_01 INW0146_T1001	SWANFELT DITCH		2 3		1	 	+ +	4A	+		+	 			+	- 	
WHITE RIVER, WEST FORK	MADISON CO	51202010407	INW0147_01	PIPE CREEK		4A 5B		1		1 +	4A	+			5B	+		+	 	
WHITE RIVER, WEST FORK	MADISON CO	51202010501		BIG DUCK CREEK		4A 3					4A									
WHITE RIVER, WEST FORK	MADISON CO	51202010502	INW0152_01	BIG DUCK CREEK	_	4A 3					4A									
WHITE RIVER, WEST FORK	MADISON CO	51202010502	INW0152_02	LITTLE DUCK CREEK		4A 3		1	\vdash	+	4A	4		4	 			1		
WHITE RIVER, WEST FORK WHITE RIVER, WEST FORK	MADISON CO TIPTON CO	51202010503 51202010503	INW0153_01 INW0153_T1001	DUCK CREEK POLYWOG CREEK		4A 3		+	++-	+	4A 4A	+	5A	+	 		+ +	+	- 	
WHITE RIVER, WEST FORK	HAMILTON CO	51202010503	INW0153_11001 INW0154_01	BEAR CREEK		4A 3		1	 	+ +	4A 4A	+		+	 			+	- 	
WHITE RIVER, WEST FORK	HAMILTON CO	51202010505	INW0155_01	DUCK CREEK		4A 3		1		1 +	4A	+			 	+		+	 	
WHITE RIVER, WEST FORK		51202010505	INW0155_T1001	LAMBERSON DITCH		5A 3					5A	丄	5A							

BASIN	COUNTY	HYDROLOGIC UNIT CODE	ASSESSMENT UNIT ID	ASSESSMENT UNIT NAME	/6	Lity of Leter	ori cari	Or Control	gradie Grande Gradie	STATE OF SECOND				COMMUNICO COSOLINA COTALMA		ANTER SEE SEE SEE SEE SEE SEE SEE SEE SEE S	\$\ \ \ \ \ \ \ \ \ \ \ \ \ \ \ \ \ \ \		THE STATE OF THE S	AST THE THE PARTY OF THE PARTY
WHITE RIVER, WEST FORK	HAMILTON CO	51202010505	INW0155_T1002	LONG BRANCH	2	4A 3					4A									
WHITE RIVER, WEST FORK	MADISON CO	5120201050050	INW0155_T1114	VINSON DRAIN		3 3		_												
WHITE RIVER, WEST FORK WHITE RIVER, WEST FORK	HAMILTON CO	51202010602 51202010602	INW0161_01 INW0162_01	PRAIRIE CREEK CICERO CREEK		4A 3		-	+	+	4A 4A	+ +	5A	5A			+			
· · · · · · · · · · · · · · · · · · ·	TIPTON CO	51202010602	INW0162_01	CICERO CREEK - UNNAMED TRIBUTARY		4A 3		+		+ +	4A 4A	+ +	JA .	JA						
,	MADISON CO	5120201060020	INW0162_T1028	DUCK CREEK - Elwood to Ltl Duck Cr		5A 3					5A		5A							
WHITE RIVER, WEST FORK	TIPTON CO	51202010603	INW0163_01	CICERO CREEK		4A 3					4A									
WHITE RIVER, WEST FORK	TIPTON CO	51202010603	INW0163_T1001	DIXON CREEK		4A 3		-	+		4A						+			
WHITE RIVER, WEST FORK WHITE RIVER, WEST FORK	TIPTON CO TIPTON CO	51202010604 51202010604	INW0164_01 INW0164_T1001	CICERO CREEK CICERO CREEK - UNNAMED TRIBUTARY		4A 3		+	+ + +	+	4A 4A	+ +		+			+		 	
WHITE RIVER, WEST FORK	TIPTON CO	51202010604	INW0164_T1002	BUCK CREEK		4A 3		+			4A			+						
WHITE RIVER, WEST FORK	HAMILTON CO	5120201060040	INW0164_T1030	DUCK CREEK	5A	5A 3					5A		5A							
WHITE RIVER, WEST FORK	TIPTON CO	51202010605	INW0165_01	CICERO CREEK		4A 3					4A									
WHITE RIVER, WEST FORK	TIPTON CO	51202010605	INW0165_01A	CICERO CREEK - UNNAMED TRIBUTARY		4A 3		_		\perp	4A		-	_						
WHITE RIVER, WEST FORK WHITE RIVER, WEST FORK	TIPTON CO TIPTON CO	51202010605 51202010605	INW0165_T1001 INW0165_T1002	TOBIN DITCH BACON PRAIRIE CREEK		5A 3 4A 3		-	+ + +	+	5A 4A	+	-	+		+ +	+			
WHITE RIVER, WEST FORK	HAMILTON CO	51202010605	INW0165_T1002	BUSCHER DITCH		4A 3		+	+ + +		4A	1 1				1				
WHITE RIVER, WEST FORK	HAMILTON CO	51202010606	INW0166_01	CICERO CREEK	2	4A 3					4A									
WHITE RIVER, WEST FORK	HAMILTON CO	51202010606	INW0166_T1001	SLOAN DITCH		4A 3					4A									
WHITE RIVER, WEST FORK	HAMILTON CO	51202010606	INW0166_T1002	WEASEL CREEK		4A 3		_		\perp	4A		-	_						
WHITE RIVER, WEST FORK WHITE RIVER, WEST FORK	HAMILTON CO HAMILTON CO	51202010607 51202010607	INW0167_01 INW0167_T1001	LITTLE CICERO CREEK TETER BRANCH	2	4A 3		-	+ + +	+	4A 4A	+	-	+		+ +	+			
WHITE RIVER, WEST FORK	HAMILTON CO	51202010607	INW0168 01	LITTLE CICERO CREEK		4A 3		+	+++	1 1	4A	1 1					++			
WHITE RIVER, WEST FORK	HAMILTON CO	51202010608	INW0168_T1001	BENNETT DITCH	2	4A 3					4A									
WHITE RIVER, WEST FORK	HAMILTON CO	51202010608	INW0168_T1002	TAYLOR CREEK		4A 3					4A									
WHITE RIVER, WEST FORK	HAMILTON CO	51202010609	INW0169_01	HINKLE CREEK	_	4A 3		-	+	\perp	4A		-	_						
WHITE RIVER, WEST FORK WHITE RIVER, WEST FORK	HAMILTON CO HAMILTON CO	51202010609 51202010610	INW0169_T1001 INW016A 01	JONES DITCH CICERO CREEK	2	4A 3		-	+	+	4A 4A	+ +		-			+			
WHITE RIVER, WEST FORK		51202010610	INW016A_01	BEAR SLIDE CREEK		4A 3		+		+ +	4A 4A	+ +								
WHITE RIVER, WEST FORK	HAMILTON CO	51202010610	INW016A_T1002	MORSE RESERVOIR INLET		4A 3					4A									
WHITE RIVER, WEST FORK	HAMILTON CO	51202010610	INW016A_T1003	SLY RUN		4A 3					4A									
WHITE RIVER, WEST FORK	HAMILTON CO	51202020701	INW0171_01	WHITE RIVER		4A 5B		-	+	\perp	4A		-	_	5B					
WHITE RIVER, WEST FORK WHITE RIVER, WEST FORK	HAMILTON CO HAMILTON CO	51202010701 51202010701	INW0171_02 INW0171 T1001	WHITE RIVER DYERS CREEK		4A 5B		+		-	4A	+ +	-+	+	5B	+ +				
WHITE RIVER, WEST FORK	HAMILTON CO	51202010701	INW0171_T1001	SUGAR RUN		4A 3		+	+++	1 1	4A	1 1					++			
WHITE RIVER, WEST FORK	HAMILTON CO	51202020701	INW0171_T1003	WHITE RIVER - UNNAMED TRIBUTARY	3	3 3														
WHITE RIVER, WEST FORK	MADISON CO	51202010702	INW0172_01	STONY CREEK		4A 2					4A									
WHITE RIVER, WEST FORK	HAMILTON CO	51201010703	INW0173_01	STONY CREEK	_	4A 3		-	+		4A						+			
WHITE RIVER, WEST FORK WHITE RIVER, WEST FORK	HAMILTON CO HAMILTON CO	51202010703 51202020704	INW0173_T1001 INW0174 01	LOCK DITCH STONY CREEK	2	4A 2 4A 5B		+		-	4A 4A	+ +	-+	+	5B	+ +				
WHITE RIVER, WEST FORK		51202020704	_	LEHR DITCH		4A 2		+		+ +	4A 4A	+ +			35					
WHITE RIVER, WEST FORK	HAMILTON CO	51202010704	INW0174_T1002	STONY CREEK - UNNAMED TRIBUTARY		4A 2					4A									
WHITE RIVER, WEST FORK	HAMILTON CO	51202010705	INW0175_01	WHITE RIVER		4A 5B					4A		5A		5B					
WHITE RIVER, WEST FORK	HAMILTON CO	51202010705	INW0175_02	WHITE RIVER		2 5B		-	+	+	+	+	++		5B	+	++	_		
WHITE RIVER, WEST FORK WHITE RIVER, WEST FORK	HAMILTON CO HAMILTON CO	51202010705 51202010705	INW0175_T1001 INW0175_T1002	WHITE RIVER - UNNAMED TRIBUTARY INGERMAN DITCH		3 3 5A 3		+	+ + +	+	5A	+ +	- - 	+	 	+ +	+		 	+ -
WHITE RIVER, WEST FORK		51202010705	INW0175_T1002A	INGERMAN DITCH - UNNAMED TRIBUTARY		3 3		1	+ + +	+	35		++			+ +	+		 	
WHITE RIVER, WEST FORK	HAMILTON CO	51202010705	INW0175_T1003	MALLORY GRANGER DITCH	2	5A 3					5A									
WHITE RIVER, WEST FORK		51202010705		MALLROY GRANGER DITCH - UNNAMED TRIBUTARY		3 3		_	+	+	-+	\perp	\perp	4		+	+		 	
WHITE RIVER, WEST FORK WHITE RIVER, WEST FORK		51202010705 51202010801	INW0175_T1004 INW0181 01	SHOEMAKER DITCH FALL CREEK	_	3 3 5A 2		+	+	+	5A	+ +	++	+	 	+	++	_	+ + + +	+
WHITE RIVER, WEST FORK		51202010801	INW0181_01 INW0181 T1001	HONEY CREEK		5A 2		+	+ + +	+	5A 5A	++	++	+	 	+	++	-	 	+ + -
WHITE RIVER, WEST FORK		51202010802	INW0182_01	SLY FORK		5A 3		1	 		5A		5A	1	 		+		 	
WHITE RIVER, WEST FORK	MADISON CO	51202010803	INW0182_01A	SLY FORK - UNNAMED TRIBUTARY		3 3														
WHITE RIVER, WEST FORK	HENRY CO	51202010803	INW0183_01	FALL CREEK		5A 2		_	+	\perp	5A	\perp					+			
WHITE RIVER, WEST FORK WHITE RIVER, WEST FORK	HENRY CO HENRY CO	51202010803 51202010803	INW0183_T1001 INW0183_T1002	SUGAR CREEK DEER CREEK		5A 2 5A 2		+	+	+	5A 5A	+	+	+-	 	+	++		 	
WHITE RIVER, WEST FORK	HENRY CO	51202010803	INW0183_11002	MECHANICSBUIRG DRAIN		3 2		+	+++	+	JA	+			 	+ +	++		+ + + +	+ + -
WHITE RIVER, WEST FORK	HENRY CO	51202010803	INW0183_T1004	MUD CREEK		5A 2			1 1 1		5A						+ +		 	
WHITE RIVER, WEST FORK	HENRY CO	51202010803	INW0183_T1005	LITTLE CREEK	5A	5A 2					5A		5A							
WHITE RIVER, WEST FORK	MADISON CO	51202010804	INW0184_01	FALL CREEK		5A 2		_	+	+	5A	\perp	5A	_		+	+			
WHITE RIVER, WEST FORK	MADISON CO	51202010804	INW0184_T1001	SPRING BRANCH PRAIRIE CREEK		2 3 5A 3		+	+	+	FA	+	EA	+		+	++			
WHITE RIVER, WEST FORK WHITE RIVER, WEST FORK	MADISON CO MADISON CO	51202010805 51202010804	INW0184_T1002 INW0184_T1003	STANLEY DITCH		3 3		+	+ + +	+ -	5A	+ +	5A	+	 	+ +	+		 	
WHITE RIVER, WEST FORK	TIPTON CO	512020108040	INW0184_T1117	LEAVELL DITCH		2 3		1	+ + +		++	+ +	++			+ +	+		 	
WHITE RIVER, WEST FORK	MADISON CO	51202010805	INW0185_01	LICK CREEK	2	5A 3					5A									

BASIN	COUNTY	HYDROLOGIC UNIT CODE	ASSESSMENT UNIT ID	ASSESSMENT UNIT NAME	/3	St. Leef	di se la se	or single	grid Spile Sol	get dis		get days	S. John J. C. S.	County of the sol		Land Control of Contro		antiè cié	2015	ar les liter de	S. L.
WHITE RIVER, WEST FORK	MADISON CO	51202010805	INW0185_T1001	CHADWICK DITCH	2	5A 3					5A					1			-		
	MADISON CO	51202010805	INW0185_T1002	FORT DITCH	_	5A 3					5A										
	MADISON CO	51202010806	INW0186_01	FOSTER BRANCH		5A 3				\perp	5A	+	5A					\perp			
WHITE RIVER, WEST FORK WHITE RIVER, WEST FORK		51202010807 51202010807	INW0187_01 INW0187 T1001	LICK CREEK MINGLE DITCH		5A 3 3 3		+	+++	+ +	5A	+	++	_	+	+		+++	_	- - - 	
	MADISON CO	51202010807	INW0187_T1001	MANIFOLD DITCH		3 3		+	+ + +			+	++	+	+ + +			+++	-	 	
	HANCOCK CO	51202010807	INW0187_T1003	MCFADDEN DITCH		3 3		+	 			1 1			1 1 1					 	
	MADISON CO	51202010808	INW0188_01	FALL CREEK	2	5A 2					5A										
WHITE RIVER, WEST FORK	MADISON CO	51202010808	INW0188_02	FALL CREEK	2	5A 2					5A										
	HAMILTON CO	51202010808	INW0188_03	FALL CREEK		2 2						\perp									
	HAMILTON CO	51202010808	INW0188_T1001	JACKSON DITCH	_	2 3		+		+			5A	_	 		\vdash	+			
	HAMILTON CO MARION CO	51202010808	INW0188_T1002 INW0189 01	FLATFORK CREEK FALL CREEK		2 3 2 5B		+	+	+			5A 5A	_	+++,	iB		++			
	HAMILTON CO	51202010809 51202010809	INW0189_01	THORPE CREEK		2 36		+-	+ + +	+++			5A 5A	_	+ + + +	ю		+			
	HAMILTON CO	51202010809	INW0189 T1002	BEE CAMP CREEK		2 3		+					5A		1 1 1						
	HANCOCK CO	51202010809	INW0189_T1003	NORTH FORK		2 3		1					5A								
WHITE RIVER, WEST FORK	HANCOCK CO	51202010809	INW0189_T1004	DRY BRANCH		2 3							5A								
	HAMILTON CO	51202010901	INW0191_01	MUD CREEK		2 3						\perp									
	MARION CO	51202010901	INW0192_01	INDIAN CREEK		2 5B		_	+			+-+	5A		1 1 5	iB		+			
	MARION CO MARION CO	51202010902 51202010902	INW0192_02 INW0192_03	INDIAN CREEK INDIAN CREEK	_	5A 3 5A 3		+		+ +	5A 5A	+			+ + +			+			
	MARION CO	51202010902	INW0192_03	MITTHOEFER DITCH	_	3 3		+			JA	+	++		+ + +			++			
	HANCOCK CO	51202010902	INW0192 T1002	STEELE DITCH		2 3		+	 			1 1			1 1 1					 	
	MARION CO	51202010902	INW0192_T1003	BELLS RUN		3 3															
WHITE RIVER, WEST FORK	MARION CO	51202010902	INW0192_T1003A	BELLS RUN - UNNAMED TRIBUTARY		3 3															
WHITE RIVER, WEST FORK		51202010902	INW0192_T1004	INDIAN BRANCH	_	5A 3				\perp	5A	+	\rightarrow					\perp			
	MARION CO	51202010903	INW0193_01	MUD CREEK		2 3		_	+	\vdash		+-+			+			+			
WHITE RIVER, WEST FORK WHITE RIVER, WEST FORK	HAMILTON CO	51202010903 51202010903	INW0193_T1001 INW0193_T1001A	SAND CREEK SAND CREEK - UNNAMED TRIBUTARY		3 3		+	+	+		+	++	_	+	_		++			
	MARION CO	51202010904	INW0193_11001A	FALL CREEK		2 5B		+		+ +	+ +	+ +	5A	+		В		++			
	MARION CO	51202010904	INW0194_02	FALL CREEK		4A 5B					4A	1 1				В					
WHITE RIVER, WEST FORK	MARION CO	51202010904	INW0194_02A	FALL CREEK - UNNAMED TRIBUTARY	3	3 3															
	MARION CO	51202010904	INW0194_03	FALL CREEK		4A 5B					4A					iB					
	MARION CO	51202010904	INW0194_03A	FALL CREEK - UNNAMED TRIBUTARY	_	3 3		_		 		+			+	_					
	MARION CO MARION CO	51202010904 51202010904	INW0194_03B INW0194_T1001	FALL CREEK - UNNAMED TRIBUTARY LAWRENCE CREEK	_	3 3 4A 3		+	+	+	4A	+	++	_	+	_		++			
	MARION CO	51202010904	INW0194_T1001 INW0194_T1002	BLUE CREEK	_	3 3		+		+ +	4A	+ +	++		+ + +	+		+++			
	MARION CO	51202010904	INW0194_T1003	DEVON CREEK		4A 3		+	 		4A	1 1			1 1 1					 	
	HAMILTON CO	51202011001	INW01A1_01	COOL CREEK	2	5A 3					5A										
WHITE RIVER, WEST FORK	HAMILTON CO	51202011001	INW01A1_02	COOL CREEK	2	5A 3					5A										
WHITE RIVER, WEST FORK		51202011001	INW01A1_T1001	GRASSY BRANCH		5A 3					5A	\perp									
	HAMILTON CO	51202011001	INW01A1_T1003	COOL CREEK - UNNAMED TRIBUTARY		5A 3		_	+	\vdash	5A	+-+			 			+			
WHITE RIVER, WEST FORK WHITE RIVER, WEST FORK		51202011002 51202011002	INW01A2_01 INW01A2_T1001	WHITE RIVER VESTAL DITCH		4A 5B 2 3		-	+ + + -	+	4A	+	+	-	+ + + + -	iB	\vdash	+			
WHITE RIVER, WEST FORK	TIAIVIILTOIV CO	51202011002	INW01A2_T1001	VESTALDITOT	_	3 3		+	1 1 1			1 1			1 1 1						
WHITE RIVER, WEST FORK	MARION CO	51202011003	INW01A3_01	WHITE RIVER		4A 5B					4A	1 1				БВ					
WHITE RIVER, WEST FORK		51202011003	INW01A3_01A	WHITE RIVER - UNNAMED TRIBUTARY	_	3 3															
	MARION CO	51202011003	INW01A3_T1001	CHEENEY CREEK		2 3		_	+	+	$\bot\bot$	\perp	\perp		$\bot\bot\bot$	\perp	\vdash	\perp	_		
WHITE RIVER, WEST FORK		51202011003	INW01A3_T1002	HEATH DITCH BEHNER BROOK	_	3 3		+	+	+	+	+	+	+	+	\dashv	\vdash	+	+	+	
WHITE RIVER, WEST FORK WHITE RIVER, WEST FORK		51202011003 51202011003	INW01A3_T1003 INW01A3_T1004	CARMEL CREEK		3 3 5A 3		-	+ + + -	+	5A	+	5A	-	+ + +	+	\vdash	+			
WHITE RIVER, WEST FORK		51202011003	INW01A3_T1004	FALL CREEK		5A 2		+	+ + +	++	5A		5A 5A	+	+ + +	+	\vdash	+	+	- 	
WHITE RIVER, WEST FORK		51202011004	INW01A4 01	WILLIAMS CREEK		2 3					+ -	1 1	-								
WHITE RIVER, WEST FORK	MARION CO	51202011004	INW01A4_02	WILLIAMS CREEK	2	2 3															
WHITE RIVER, WEST FORK		51202011004	INW01A4_02A	WILLIAMS CREEK		3 3				$\perp \perp \Gamma$											
WHITE RIVER, WEST FORK		51202011004	INW01A4_T1001	SPRING MILL RUN		2 3		+	+	+	+	+	\rightarrow	\perp	+	\dashv	\vdash	+	_		
	MARION CO MARION CO	51202011005 51202011005	INW01A5_01	CROOKED CREEK CROOKED CREEK		2 3		+	+	+	+	+	+	+	+	\dashv	\vdash	+	+	- - - 	
	MARION CO	51202011005	INW01A5_02 INW01A5 T1001	PAYNE BRANCH		2 3		+	+ + +	+ +	+ + -	+	++	+	+ + +	\dashv	 	++	-	- 	
	MARION CO	51202011005	INW01A5_T1001	HOWARD JOHNSON DITCH	_	3 3		+	1 1 1	 	+ + -	+	+		+ + +	\dashv		+++	-+	 	
	MARION CO	51202011006	INW01A6_01	WHITE RIVER		4A 5B		1	 		4A	1 1		5A		В				- - - 	
	HAMILTON CO	51202011006	INW01A6_01A	WHITE RIVER - UNNAMED TRIBUTARY		3 3															
WHITE RIVER, WEST FORK		1	INW01A6_01B		_	3 3			\perp	$\perp \perp$	\perp	\perp	$\perp \perp \perp$		+	$oldsymbol{\perp}$		\bot		\bot	
								+	+	+		+	+	+	 	. D	\vdash	+	_	- - - 	
								+	+ + + -	+	4A	+	+	-	+ + + + 5	D D	\vdash	+	+		
WHITE RIVER, WEST FORK WHITE RIVER, WEST FORK	MARION CO MARION CO	51202011006 51202011006 51202011006	INW01A6_01B INW01A6_01C INW01A6_02	WHITE RIVER - UNNAMED TRIBUTARY WHITE RIVER DRY RUN	3 3 2						4A					iB .					

BASIN	COUNTY	HYDROLOGIC UNIT CODE	ASSESSMENT UNIT ID	ASSESSMENT UNIT NAME		ST LEGE	BACONSTAND	Od of the state of	ggit	1 1 1 1 1 1 1 1 1 1 1 1 1 1 1 1 1 1 1	* 50 01 01 01 01 01 01 01 01 01 01 01 01 01	get cland		Country Country Cotal ne	CHAPT ST		C MILES	odi out	AN SELECTION SO	S. Life the Constitution of the Constitution o
WHITE RIVER, WEST FORK	MARION CO	51202011006	INW01A6_T1002	BROADRIPPLE TRIBUTARY	5A	5A 3	3			ĭĭ	5A	Ϋ́		5A						
WHITE RIVER, WEST FORK	1	51202011101	INW01B1_01	EAGLE CREEK		5A 3					5A									
WHITE RIVER, WEST FORK	BOONE CO	51202011102	INW01B2_01	MOUNTS RUN		5A 3		-	+++	+	5A	+	-				+			
WHITE RIVER, WEST FORK WHITE RIVER, WEST FORK	BOONE CO	51202011103 51202011103	INW01B3_01 INW01B3 T1001	EAGLE CREEK KREAGER DITCH		5A 3 5A 3		+-	+	+	5A 5A	+	5A	+			+			
WHITE RIVER, WEST FORK	BOONE CO	51202011103	INW01B3_T1001	FINLEY CREEK		5A 3		+	+++	+ +	5A	1 1								
WHITE RIVER, WEST FORK	HAMILTON CO	51202011104	INW01B4_01	LITTLE EAGLE CREEK		5A 3		+			5A									
WHITE RIVER, WEST FORK	BOONE CO	51202011104	INW01B4_02	LITTLE EAGLE CREEK	3	5A 3					5A									
WHITE RIVER, WEST FORK	BOONE CO	51202011104	INW01B4_02A	LITTLE EAGLE CREEK		3 3														
WHITE RIVER, WEST FORK	HAMILTON CO	51202011104	INW01B4_T1001	WOODRUFF BRANCH		5A 3		-	+		5A	+						_		
WHITE RIVER, WEST FORK WHITE RIVER, WEST FORK	BOONE CO BOONE CO	51202011105 51202011105	INW01B5_00 INW01B5_01	LENOX DITCH EAGLE CREEK		5A 3 5A 2		+	+ + +		5A 5A	+		+			+ +	-		
WHITE RIVER, WEST FORK	BOONE CO	51202011105	INW01B5_01A	EAGLE CREEK - UNNAMED TRIBUTARY		3 3		+	+ + +		JA	+		+						
WHITE RIVER, WEST FORK	BOONE CO	51202011105	INW01B5_T1001	LENOX DITCH		5A 3		1	1 1 1		5A									
WHITE RIVER, WEST FORK	BOONE CO	51202011105	INW01B5_T1002	HOLLIDAY CREEK	2	5A 3					5A									
WHITE RIVER, WEST FORK	BOONE CO	51202011105	INW01B5_T1003	JACKSON RUN		5A 3					5A									
WHITE RIVER, WEST FORK	BOONE CO	51202011106	INW01B6_01	FISHBACK CREEK		5A 3		4	+	\perp	5A	+	\perp	_			+			
WHITE RIVER, WEST FORK	MARION CO	51202011106	INW01B6_02	FISHBACK CREEK		5A 3 3 3		-	+	+	5A	+		+				-		
WHITE RIVER, WEST FORK WHITE RIVER, WEST FORK	BOONE CO MARION CO	51202011106 5120201110060	INW01B6_02A INW01B6_T1057	FISHBACK CREK - UNNAMED TRIBUTARY MINNIE CREEK TRIBUTARYS		5A 3		+	+ + +	+ +	5A	+ +								
WHITE RIVER, WEST FORK	BOONE CO	51202011107	INW01B7_01	EAGLE CREEK		5A 2		+	 		5A	+ +								
WHITE RIVER, WEST FORK	MARION CO	51202011107	INW01B7_02	EAGLE CREEK		5A 2					5A	1 1								
WHITE RIVER, WEST FORK	MARION CO	51202011107	INW01B7_02A	EAGLE CREEK - UNNAMED TRIBUTARY	3	3 3														
WHITE RIVER, WEST FORK	HAMILTON CO	51202011107	INW01B7_T1001	LONG BRANCH		5A 3					5A	\perp								
WHITE RIVER, WEST FORK		51202011107	INW01B7_T1001A	LONG BRANCH - UNNAMED TRIBUTARY		3 3		-	+			+						_		
WHITE RIVER, WEST FORK WHITE RIVER, WEST FORK	MARION CO	51202011107 51202011108	INW01B7_T1002 INW01B8 T1001	IRISHMAN RUN BUSHS RUN		5A 3 3 3		+	+++	+	5A	+		+			++-			
WHITE RIVER, WEST FORK	HENDRICKS CO	51202011108	INW01B8_T1001	CREST BRANCH		3 3		+	+ + +			+		+						
WHITE RIVER, WEST FORK		51202011108	INW01B8 T1003	EAGLE CREST BRANCH		3 3		1	1 1 1			1 1								
WHITE RIVER, WEST FORK	MARION CO	51202011108	INW01B8_T1004	HILL CREEK	3	3 3														
WHITE RIVER, WEST FORK	MARION CO	51202011108	INW01B8_T1005	LILLY CREEK	_	3 3														
WHITE RIVER, WEST FORK	MARION CO	51202011108	INW01B8_T1006	DELONG CREEK	_	3 3		-	+++	+		+					+			
WHITE RIVER, WEST FORK WHITE RIVER, WEST FORK	MARION CO MARION CO	51202011108	INW01B8_T1007 INW01B8 T1008	DANDY CREEK WOOD BRANCH		3 3		+	+++	+++		+					+			
WHITE RIVER, WEST FORK	HENDRICKS CO	51202011108 51202011108	INW01B8_T1008	SCHOOL BRANCH		5A 3		+	+++	+	5A	+		+			++-			
WHITE RIVER, WEST FORK	MARION CO	51202011109	INW01B9_01	LITTLE EAGLE CREEK	_	5A 3					5A									
WHITE RIVER, WEST FORK	MARION CO	51202011109	INW01B9_02	LITTLE EAGLE CREEK	5A	5A 3					5A		5A							
WHITE RIVER, WEST FORK	MARION CO	51202011109	INW01B9_T1001	GUION CREEK	_	5A 3					5A		5A							
WHITE RIVER, WEST FORK	MARION CO	51202011109	INW01B9_T1002	DRY RUN	3	3 3			+	\perp		\perp								
WHITE RIVER, WEST FORK WHITE RIVER, WEST FORK	MARION CO	51202011109 51202011110	INW01B9_T1002A INW01BA 01	DRY RUN - UNNAMED TRIBUTARY EAGLE CREEK	_	3 3 5A 5B		-	+	+++	5A	+			5B			-		
WHITE RIVER, WEST FORK	MARION CO	51202011110	INW01BA_01	EAGLE CREEK - UNNAMED TRIBUTARY		3 3		+	+ + +		JA	+		+	36					
WHITE RIVER, WEST FORK	MARION CO	51202011110	INW01BA 02	EAGLE CREEK		5A 5B		1	1 1 1		5A	1 1		5A	5B					
WHITE RIVER, WEST FORK	MARION CO	51202011110	INW01BA_T1001	MARIO CREEK		3 3														
WHITE RIVER, WEST FORK	MARION CO	51202011110	INW01BA_T1002	UNION CREEK		3 3			\bot \bot	\perp	\perp	+	\perp				\perp			
WHITE RIVER, WEST FORK	MARION CO	51202011110	INW01BA_T1003	FARLEY CREEK MILL RUN		3 3		+-	+	++	+	+	+	+			+	-		
WHITE RIVER, WEST FORK WHITE RIVER, WEST FORK	MARION CO MARION CO	51202011110 51202011110	INW01BA_T1004 INW01BA T1005	LYNN CREEK		3 3		+	+ + +	+		+	- - 	+	 	-	+ +			
WHITE RIVER, WEST FORK		51202011110	INW01BA_T1007	NEELD DITCH		3 3		+	+ + +	+ +		+ +		+	 		+ +		 	
WHITE RIVER, WEST FORK	MARION CO	51202011201	INW01C1_01	WHITE RIVER	2	4A 5B					4A				5B					
WHITE RIVER, WEST FORK		51202011201	INW01C1_T1001	POQUES RUN		5A 3					5A		5A							
WHITE RIVER, WEST FORK		51202011202	INW01C2_01	PLEASANT RUN		4A 3		4	+	\perp	4A		5A	_			+			
WHITE RIVER, WEST FORK WHITE RIVER, WEST FORK		51202011202 51202011202	INW01C2_01A INW01C2_02	PLEASANT RUN PLEASANT RUN		4A 3		+	+++	+	4A 4A		5A 5A	+	 		+	+	 	
	MARION CO	51202011202	INW01C2_02 INW01C2_02A	PLEASANT RUN - UNNAMED TRIBUTARY		3 3		+	+ + +	+	44	+	<i>JA</i>	+	 	-	+ +			
WHITE RIVER, WEST FORK		51202011202	INW01C2_02A	BEAN CREEK		5A 3		+	+ + +	+ +	5A	+ +	5A	+	 		+ +		 	
WHITE RIVER, WEST FORK	MARION CO	51202011202	INW01C2_T1001A	BEAN CREEK - UNNAMED TRIBUTARY		3 3						╧								
WHITE RIVER, WEST FORK	MARION CO	51202011203	INW01C3_01	LICK CREEK		2 3				\bot		\Box	5A							
WHITE RIVER, WEST FORK	MARION CO	51202011203	INW01C3_01A	LICK CREEK - UNNAMED TRIBUTARY		3 3		+	+	+	-	+	FA	_	\vdash		+			
WHITE RIVER, WEST FORK WHITE RIVER, WEST FORK	MARION CO MARION CO	51202011203 51202011203	INW01C3_02 INW01C3 T1001	LICK CREEK FISHER CREEK		3 3		+	+++	+		+	5A	+	 		+	+	 	
WHITE RIVER, WEST FORK	MARION CO	51202011203	INW01C3_11001 INW01C3_T1002	BEECH CREEK		2 3		+	+ + +	++		+ +	5A	+	 	-	+		 	
WHITE RIVER, WEST FORK	BOONE CO	5120201120030	_	EAGLE CREEK		5A 3		1	 	+	5A	1 1	+		 		+		 	
WHITE RIVER, WEST FORK	MARION CO	51202011204	INW01C4_01	LITTLE BUCK CREEK		2 3							5A							
WHITE RIVER, WEST FORK	MARION CO	51202011204	INW01C4_01A	LITTLE BUCK CREEK - UNNAMED TRIBUTARY		3 3				\bot		\Box								
WHITE RIVER, WEST FORK	MARION CO	51202011202	INW01C4_02A	PLEASANT RUN - UNNAMED TRIBUTARY	3	3 3														

		HYDROLOGIC UNIT CODE	ASSESSMENT UNIT ID	ASSESSMENT UNIT NAME	/,	Surie de	St St St	Selic Marie	Transfer Contract	A DESCRIPTION OF THE PROPERTY	8		A CHANGE		COMMUNICOLOGICAL CONTRACTOR CONTR		STEP INST		\$2 ARKS	A Sept Sept Sept Sept Sept Sept Sept Sept	S Light Subject of the subject of th
WHITE RIVER, WEST FORK	MARION CO	51202011204	INW01C4_T1001	HARTING DITCH	3	3	3						+ +		_						
WHITE RIVER, WEST FORK WHITE RIVER, WEST FORK	MARION CO MARION CO	51202011204 51202011204	INW01C4_T1002 INW01C4 T1005	DERBYSHIRE CREEK DOLLAR HIDE CREEK	_	3 5A	3			+		5A	+	5A	-						
WHITE RIVER, WEST FORK	MARION CO	51202011204	INW01C5_01	WHITE RIVER	_		5B			+ +		4A		5A	+	5B		+ + -			
WHITE RIVER, WEST FORK	MARION CO	51202011205	INW01C5_02	WHITE RIVER	5A		5B					4A		5A		5B					
WHITE RIVER, WEST FORK	MARION CO	51202011205	INW01C5_02A	WHITE RIVER - UNNAMED TRIBUTARY	3	3	3														
WHITE RIVER, WEST FORK	MARION CO	51202011205	INW01C5_03	WHITE RIVER	2		5B									5B					
WHITE RIVER, WEST FORK	MARION CO	51202011205	INW01C5_T1001	HIGHLAND CREEK	2	+ +	5B		-	+			+			5B					
WHITE RIVER, WEST FORK WHITE RIVER, WEST FORK	MARION CO MARION CO	51202011205 51202011205	INW01C5_T1002 INW01C5_T1003	HAUEISEN DITCH STATE DITCH	3 5A	3 5A	3		++-	+		5A	+	5A	-			+ + -			
WHITE RIVER, WEST FORK	MARION CO	51202011205	INW01C5_T1003A	STATE DITCH	3	3	3					JA	1 1	JA	+						
WHITE RIVER, WEST FORK	MARION CO	51202011205	INW01C5_T1006	MANN CREEK	3	3	3														
WHITE RIVER, WEST FORK	MARION CO	51202011205	INW01C5_T1007	SWAMP CREEK	3	3	3														
WHITE RIVER, WEST FORK	MARION CO	51202011205	INW01C5_T1008	HARNESS DITCH	_		3	\vdash		+			\perp								
WHITE RIVER, WEST FORK	MARION CO	51202011206	INW01C6_01	PLEASANT RUN CREEK PLEASANT RUN CREEK	5A 5A		3	\vdash	-	\vdash		5A 4A		5A 5A	+	+		+	+		
WHITE RIVER, WEST FORK WHITE RIVER, WEST FORK	JOHNSON CO JOHNSON CO	51202011206 51202011206	INW01C6_02 INW01C6 T1001	PLEASANT RUN CREEK PLEASANT CREEK	5A 5A		-			++		5A		5A 5A	+	 	-	+ +	+	- 	
WHITE RIVER, WEST FORK	MARION CO	51202011206	INW01C6 T1002	BUFFALO CREEK	5A							5A		5A							
WHITE RIVER, WEST FORK	HENDRICKS CO	51202011301	INW01D1_01	WHITE LICK CREEK, WEST FORK	2							5A									
WHITE RIVER, WEST FORK	HENDRICKS CO	51202011301	INW01D1_T1001	KENNEY DITCH	_	3	3														
WHITE RIVER, WEST FORK	HENDRICKS CO	51202011301	INW01D1_T1002	WHITE LICK CREEK, WEST FORK - UNNAMED TRIBUTARY	3										_						
WHITE RIVER, WEST FORK WHITE RIVER, WEST FORK	HENDRICKS CO BOONE CO	51202011301 51202011302	INW01D1_T1003 INW01D2_01	HUGHES BRANCH WHITE LICK CREEK	2		3			+		5A	+		-						
WHITE RIVER, WEST FORK	HENDRICKS CO	51202011302	INW01D2_01	WHITE LICK CREEK	2	5A	3		++-	+ +		5A	+ +		+	 					
WHITE RIVER, WEST FORK	BOONE CO	51202011302	INW01D2 T1001	ETTER DITCH		5A	3					5A	1 1								
WHITE RIVER, WEST FORK	BOONE CO	51202011302	INW01D2_T1002	WILEY THOMPSON DITCH	2	5A	3					5A									
WHITE RIVER, WEST FORK	HENDRICKS CO	51202011302	INW01D2_T1003	BEAMAN DITCH	2		3					5A									
WHITE RIVER, WEST FORK	HENDRICKS CO	51202011303	INW01D3_01	WHITE LICK CREEK	2		3		\rightarrow	-		5A	1		-						
WHITE RIVER, WEST FORK WHITE RIVER, WEST FORK	HENDRICKS CO HENDRICKS CO	51202011303 51202011303	INW01D3_02 INW01D3 T1001	WHITE LICK CREEK WHITE LICK CREEK - UNNAMED TRIBUTARY	3	5A 3	3		++-	+		5A	+		-			+ + -			
WHITE RIVER, WEST FORK	HENDRICKS CO	51202011303	INW01D3_T1001	WHITE LICK CREEK - UNNAMED TRIBUTARY		3	3														
WHITE RIVER, WEST FORK	HENDRICKS CO	51202011303	INW01D3_T1003	WHITE LICK CREEK - UNNAMED TRIBUTARY	2	3	3														
WHITE RIVER, WEST FORK	HENDRICKS CO	51202011303	INW01D3_T1004	WHITE LICK CREEK - UNNAMED TRIBUTARY	2	3	3														
WHITE RIVER, WEST FORK WHITE RIVER, WEST FORK	HENDRICKS CO	51202011303	INW01D3_T1005	WHITE LICK CREEK - UNNAMED TRIBUTARY	3		3			+			+ +		-						
WHITE RIVER, WEST FORK	HENDRICKS CO HENDRICKS CO	51202011303 51202011304	INW01D3_T1006 INW01D4 01	ABNER CREEK WHITE LICK CREEK, WEST FORK	2	3 5A	3					5A	+ +		+						
WHITE RIVER, WEST FORK	HENDRICKS CO	51202011304	INW01D4_01	WHITE LICK CREEK, WEST FORK	2	5A	3					5A	1 1		+						
WHITE RIVER, WEST FORK	HENDRICKS CO	51202011304	INW01D4_T1001	WHITE LICK CREEK, WEST FORK - UNNAMED TRIBUTARY	2	5A	3					5A									
WHITE RIVER, WEST FORK	HENDRICKS CO	51202011305	INW01D5_01	WHITE LICK CREEK	5A		3								5A						
		51202011305	INW01D5_02	WHITE LICK CREEK	2		3		\rightarrow	-		5A	1		-						
WHITE RIVER, WEST FORK WHITE RIVER, WEST FORK	HENDRICKS CO	51202011305 51202011305	_	COSNER BRANCH WHITE LICK CREEK - UNNAMED TRIBUTARY	3	5A 3				+		5A	+		-						
	HENDRICKS CO	51202011306		WHITE LICK CREEK		5A				+ +		5A	+ +		+			+ + -			
	HENDRICKS CO	51202011306	INW01D6_02	WHITE LICK CREEK		5A						5A									
WHITE RIVER, WEST FORK	HENDRICKS CO	51202011306	INW01D6_T1001	CLARKS CREEK	_	5A						5A									
WHITE RIVER, WEST FORK	HENDRICKS CO	51202011306	INW01D6_T1002	GEORGE CREEK		3		\vdash		\vdash		 	+	\perp	+	+		+	+		
WHITE RIVER, WEST FORK WHITE RIVER, WEST FORK	HENDRICKS CO MORGAN CO	51202011307 51202011307	INW01D7_01 INW01D7_02	MCCRACKEN CREEK MCCRACKEN CREEK		5A 5A		\vdash	+	++		5A 5A	++	++	+	+ + + +	_	+	+	- 	
WHITE RIVER, WEST FORK	HENDRICKS CO	51202011307	INW01D7_02 INW01D7 T1001	MCCRACKEN CREEK - UNNAMED TRIBUTARY	_	5A		\vdash	+	++	_	5A 5A	++	++	+	 	\dashv	++-	+ +	- 	
WHITE RIVER, WEST FORK	MARION CO	512020113070	INW01D7_T1120	MARS DITCH	_	5A						5A	<u> </u>	5A	╛						
WHITE RIVER, WEST FORK	HENDRICKS CO	51202011308	INW01D8_01	WHITE LICK CREEK, EAST FORK		3								5A							
WHITE RIVER, WEST FORK	MARION CO	51202011308		WHITE LICK CREEK, EAST FORK	_	3			\perp	$oxed{\Box}$		1	+ T	5A	\bot	$+$ \Box		\perp	\perp		
WHITE RIVER, WEST FORK	MARION CO HENDRICKS CO	51202011308	INW01D8_02A INW01D8 T1001	WHITELICK CREEK, EAST FOR - UNNAMED TRIBUTARY COX DITCH	_	5A 5A		\vdash	-	++		5A 5A	++		+	+	_	+ +	+		
WHITE RIVER, WEST FORK WHITE RIVER, WEST FORK	HENDRICKS CO	51202011308 51202011308	INW01D8_T1001 INW01D8_T1002	AVON CREEK		5A 5A		\vdash	- - -	+	-	5A 5A	++		+-	 	_	+ + -	+	- 	
WHITE RIVER, WEST FORK	HENDRICKS CO	51202011308	INW01D8_T1003	SALEM CREEK		5A				+		5A	+		+	 		+ +		 	
WHITE RIVER, WEST FORK	MARION CO	51202011108	INW01D8_T1008	WOOD BRANCH	_	3															
WHITE RIVER, WEST FORK	HENDRICKS CO	51202011309	INW01D9_01	WHITE LICK CREEK, EAST FORK		5A				$oxed{\Box}$		5A	\bot $\overline{\bot}$								
WHITE RIVER, WEST FORK	HENDRICKS CO	51202011309	INW01D9_02	WHITE LICK CREEK, EAST FORK		5A		\vdash	+	\vdash		5A	+	+	+	 		+	+		$\overline{}$
WHITE RIVER, WEST FORK WHITE RIVER, WEST FORK	MORGAN CO MORGAN CO	51202011309 51202011309	INW01D9_T1001 INW01D9_T1002	STERLING RUN SILON CREEK		3 5A		\vdash	+	++		5A	+	++	+	 		+ +	+ +	- 	
	MORGAN CO	51202011309	INW01D3_11002	WHITE LICK CREEK		5A			_	+		5A	+ +		+	 		+ + -		 	
WHITE RIVER, WEST FORK		51202011310	INW01DA_02	WHITE LICK CREEK	_	5A						5A		5A							
WHITE RIVER, WEST FORK		51202011310		WHITE LICK CREEK	_	5A						5A			5A						
WHITE RIVER, WEST FORK WHITE RIVER, WEST FORK		51202011310 51202011310		WHITE LICK CREEK - UNNAMED TRIBUTARY WHITE LICK CREEK - UNNAMED TRIBUTARY	_	3		\vdash	-	\vdash		+-	+	\perp	+	+		+	+	-+	

BASIN	COUNTY	HYDROLOGIC UNIT CODE	ASSESSMENT UNIT ID	ASSESSMENT UNIT NAME	/,	duri sede	St. JS.	Surior Surior	State Of State of Sta	Self Cart	1 1 1 1 1 1 1 1 1 1 1 1 1 1 1 1 1 1 1		cladidi ,	greet steel	Connuni Connuni Connuni Connuni		Marital Land			r or a	de di di de di di di di di di di di di di di di di	SO LEMENT	and the state of t
· ·	MORGAN CO	51202011310	INW01DA_T1002	WHITE LICK CREEK - UNNAMED TRIBUTARY		3	3																
WHITE RIVER, WEST FORK	MORGAN CO	51202011310	INW01DA_T1003	WHITE LICK CREEK - UNNAMED TRIBUTARY	_	3 :	3		+	_	+	+	_	+	\vdash		+		_	+			\rightarrow
WHITE RIVER, WEST FORK WHITE RIVER, WEST FORK	MORGAN CO MORGAN CO	51202011310 51202011310	INW01DA_T1004 INW01DA_T1005	ORCHARD CREEK MONICAL BRANCH	_	3 :	3 B	_	+	_	5A	+	_	+ +	\vdash	5B	+ +			+ +			+
WHITE RIVER, WEST FORK	JOHNSON CO	51202011310	INW01E1 01	HONEY CREEK	2	2 :	3		+ + +		JA					35	1 1						+
WHITE RIVER, WEST FORK	JOHNSON CO	51202011401	INW01E1_02	HONEY CREEK	2	2 :	3																
WHITE RIVER, WEST FORK	JOHNSON CO	51202011401	INW01E1_T1001	TURKEY PEN CREEK	2	2 :	3																
WHITE RIVER, WEST FORK	JOHNSON CO	51202011401	INW01E1_T1002	MESSERSMITH CREEK	2	2 :	3								\perp								
WHITE RIVER, WEST FORK	JOHNSON CO	51202011402	INW01E2_01	WHITE RIVER	5A	4A 5			+	_		5A	_	+ +	ΕΛ.	5B			_				\rightarrow
WHITE RIVER, WEST FORK WHITE RIVER, WEST FORK	MORGAN CO JOHNSON CO	51202011402 51202011402	INW01E2_02 INW01E2_T100	WHITE RIVER NORTH BLUFF CREEK	2	4A 5	3		+++	-	4A	5A	-		5A	58	+ +						+
WHITE RIVER, WEST FORK	MARION CO	51202011402	INW01E2_T1001	GOOSE CREEK	2	2	3										1 1						
WHITE RIVER, WEST FORK	MARION CO	51202011402	INW01E2_T1002	PROSEPCT BRANCH	_	2	3										1 1						
WHITE RIVER, WEST FORK	JOHNSON CO	51202011402	INW01E2_T1003	NORTH BLUFF CREEK	2	2	3																
WHITE RIVER, WEST FORK	JOHNSON CO	51202011402	INW01E2_T1004	BLUFF CREEK	_	2	3		\bot \bot \bot			\perp			$oldsymbol{oldsymbol{\sqcup}}$		\bot						\Box
WHITE RIVER, WEST FORK	JOHNSON CO	51202011403	INW01E3_01	CROOKED CREEK	2	5A :			+		5A			\vdash	+		+			+	+		\perp
WHITE RIVER, WEST FORK WHITE RIVER, WEST FORK	MORGAN CO JOHNSON CO	51202011403 51202011404	INW01E3_02 INW01E4_01	CROOKED CREEK STOTTS CREEK, SOUTH PRONG	2	5A :	_		+++	_	5A	++	+	++-	+		+	+	-	+	+	 	+
WHITE RIVER, WEST FORK	MORGAN CO	51202011404	INW01E4_01 INW01E4_02	STOTTS CREEK, SOUTH FORK	_	5A :	_	-+	+++	_	5A	+	_	+	+		+ +		_	+			+
WHITE RIVER, WEST FORK	JOHNSON CO	51202011404	INW01E4_T1002	KOOTS FORK	_	3			1 1 1		1 1 5.						1 1						
WHITE RIVER, WEST FORK	MORGAN CO	51202011404	INW01E4_T1003	LOST CREEK	2	3	3																
WHITE RIVER, WEST FORK	MORGAN CO	51202011404	INW01E4_T1004	BUCK CREEK	3	3	3																
WHITE RIVER, WEST FORK	MORGAN CO	51202011405	INW01E5_01	STOTTS CREEK	2	5A :	_		+++		5A						+						
WHITE RIVER, WEST FORK	JOHNSON CO	51202011405	INW01E5_T1001	STOTTS CREEK, NORTH PRONG	_	5A :	_		+	_	5A	+	5A 5A		\vdash		+		_	+			\rightarrow
WHITE RIVER, WEST FORK WHITE RIVER, WEST FORK	JOHNSON CO MORGAN CO	51202011405 51202011405	INW01E5_T1002 INW01E5_T1003	STOTTS CREEK, NORTH PRONG HENDERSON CREEK	_	3	3	_	 	-	+ +	+	5A		+		+ +			+ +			+
WHITE RIVER, WEST FORK	MORGAN CO	51202011405	INW01E5_T1004	STOTTS CREEK, NORTH PRONG	2	5A :	3				5A						1 1						
WHITE RIVER, WEST FORK	MORGAN CO	51202011406	INW01E6_01	CLEAR CREEK	2	4A :	3				4A						1 1						
WHITE RIVER, WEST FORK	MORGAN CO	51202011406	INW01E6_T1001	CLEAR CREEK, EAST FORK	2	4A :	3				4A												
WHITE RIVER, WEST FORK	MORGAN CO	51202011406	INW01E6_T1001A	CLEAR CREEK, EAST FORK - UNNAMED TRIBUTARY	3	3	3																
WHITE RIVER, WEST FORK	MORGAN CO	51202011406	INW01E6_T1002	CLEAR CREEK, WEST FORK	_	5A :	3		+++		5A	+	_		\vdash		+						
WHITE RIVER, WEST FORK WHITE RIVER, WEST FORK	MORGAN CO MORGAN CO	51202011406 51202011406	INW01E6_T1002A INW01E6 T1003	CLEAR CREEK, WEST FORK - UNNAMED TRIBUTARY GRASSY FORK	2	3 3 4A	3		+	-	4A	+	-	+	+		+ +		-				\rightarrow
WHITE RIVER, WEST FORK	MORGAN CO	51202011406	INW01E6_T1003A	GRASSY FORK - UNNAMED TRIBUTARY	3	3	3		+++		1 44	+ +			+		+ +						+
WHITE RIVER, WEST FORK	MORGAN CO	51202011407	INW01E7_02	WHITE RIVER		4A 5	В				4A		5A			5B	1 1						
WHITE RIVER, WEST FORK	MORGAN CO	51202011407	INW01E7_02A	WHITE RIVER - UNNAMED TRIBUTARY	3	3	3																
WHITE RIVER, WEST FORK	MORGAN CO	51202011407	INW01E7_03	WHITE RIVER	2	4A 5	В				4A					5B							
WHITE RIVER, WEST FORK	MORGAN CO	51202011407	INW01E7_03A	WHITE RIVER - UNNAMED TRIBUTARY	3	3	3		+++			+	_		\vdash		+						
WHITE RIVER, WEST FORK WHITE RIVER, WEST FORK	MORGAN CO	51202011407 51202011407	INW01E7_T1001 INW01E7_T1002	SINKING CREEK WHITE RIVER - UNNAMED TRIBUTARY	2	2 :	3		+		++-	+++	_				+ +			+++			+
WHITE RIVER, WEST FORK		51202011407	INW01F1 01	SYCAMORE CREEK	_	4A :			+++	-	4A	+			+		+ +		-	+ +			+
WHITE RIVER, WEST FORK		51202011501	_	SYCAMORE CREEK	_	4A :					4A				\vdash		1 1						-
WHITE RIVER, WEST FORK	MORGAN CO	51202011501	INW01F1_03	SYCAMORE CREEK	2	2	3																
WHITE RIVER, WEST FORK		51202011501		SYCAMORE CREEK - UNNAMED TRIBUTARY	_	3			\bot \bot \bot			$+$ \top			$oxedsymbol{\square}$		\bot	\Box		\bot \bot			
	MORGAN CO	51202011501		DRY FORK		4A :			+		4A			+	+		+	-		+	+		
	MORGAN CO MORGAN CO	51202011502 51202011502	INW01F2_01 INW01F2_02	LAMBS CREEK LAMBS CREEK	_	4A 5		-+	+++	-	4A 4A		5A	5B	+	5B	+		-	+ +	- - -		
WHITE RIVER, WEST FORK	MORGAN CO	51202011502	INW01F2_T1001	INLET TO PATTON LAKE	_	3 :		_	+ + +		1 1 7	+ +	+	1 1 38			+			+ +	++-		+
	MORGAN CO	51202011502	INW01F2_T1002	INLET TO PATTON LAKE	_	3																	
WHITE RIVER, WEST FORK	MORGAN CO	51202011502	INW01F2_T1003	LAMBS CREEK	_	3																	
	MORGAN CO	51202011502	INW01F2_T1004	GOOSE CREEK		4A :		_	+		4A	+	\bot	+	\perp		+	\perp		\bot	\bot		
	MORGAN CO	51202011502		GOOSE CREEK - UNNAMED TRIBUTARY	_	3 :			+	_	4A	+	-	+	+	5A 5B	+			+	+		+
WHITE RIVER, WEST FORK WHITE RIVER, WEST FORK	MORGAN CO MORGAN CO	51202011503 51202011503	INW01F3_01 INW01F3_02	WHITE RIVER WHITE RIVER		4A 5		-+	+++	-	4A 4A		-	+ + -	5A	5A 5B			-	+ +	- - -		
	MORGAN CO	51202011503	INW01F3_02	WHITE RIVER - UNNAMED TRIBUTARY	_	3 :	_	_	+++	_	1 1 7	+ +	_	+ + -	1 20		+	+++		+ +	 		
WHITE RIVER, WEST FORK	MORGAN CO	51202011503	INW01F3_02B	WHITE RIVER - UNNAMED TRIBUTARY		3																	
	MORGAN CO	51202011503	INW01F3_03	WHITE RIVER	_	4A 5					4A					5B							
WHITE RIVER, WEST FORK	MORGAN CO	51202011503	INW01F3_03A	WHITE RIVER - UNNAMED TRIBUTARY	_	3 :			\bot		1 -	\perp	\perp	\perp	\Box		\perp	\Box			\bot		
· ·	MORGAN CO	51202011503	INW01F3_T1001	WHITE RIVER - UNNAMED TRIUBTARY		2 :			+++		1 14	+ +	-	+ +	+		+			+ +	+		
WHITE RIVER, WEST FORK WHITE RIVER, WEST FORK	MORGAN CO	51202011503 5120201150120	INW01F3_T1002 INW01FC T1088	HIGHLAND CREEK WHITE LICK CREEK	_	5A :		-+	+++	-	4A 5A		-	+ + -	+		+		-	+ +	- - -		
	HENDRICKS CO	5120201150120		EAST FORK WHITE LICK CREEK		5A :		_	+ + +		5A		5A	1			+			+ +	++-		
WHITE RIVER, WEST FORK		51202011601	INW01G1_01	INDIAN CREEK	_	4A :					4A				1		1 1						
WHITE RIVER, WEST FORK		51202011601	INW01G1_02	INDIAN CREEK	_	4A :					4A												
WHITE RIVER, WEST FORK		51202011601	-	PITCHER HOLLOW	_	3 :			+++		+	\perp			+		+			\bot	\rightarrow		
WHITE RIVER, WEST FORK	JOHNSON CO	51202011601	INW01G1_T1002	CALLON HOLLOW	3	3	3																

BASIN	COUNTY	HYDROLOGIC UNIT CODE	ASSESSMENT UNIT ID	ASSESSMENT UNIT NAME	60	A LOS OF THE PROPERTY OF THE P	AND SEPTION OF THE PROPERTY OF	on on one	STATE OF STA	Solico So		A SEE CO	yaditi ngi	de de la como de la co	Solitoria Solito	ST ST ST	LACE SE	IN SE	Will spill	2 20.4%	* 15 15 15 15 5	A Legistration of the legi
WHITE RIVER, WEST FORK	JOHNSON CO	51202011601	INW01G1_T1003	GOOSE CREEK	2	4A 3		Ĭ			4A											
WHITE RIVER, WEST FORK	JOHNSON CO	51202011601	INW01G1_T1003A	GOOSE CREEK		3 3					 		+									
WHITE RIVER, WEST FORK WHITE RIVER, WEST FORK	JOHNSON CO	51202011601 51202011601	INW01G1_T1004 INW01G1_T1005	BARNES CREEK BEAR CREEK		4A 3 4A 3		+	+	-	4A 4A	+	+	-		++	-					
WHITE RIVER, WEST FORK		51202011601	INW01G1_T100G	LONG RUN		4A 3		+	1 1 1	_	4A	+	+ +									
WHITE RIVER, WEST FORK	MORGAN CO	51202011602	INW01G2_01	INDIAN CREEK	3	4A 3					4A											
WHITE RIVER, WEST FORK	MORGAN CO	51202011602	INW01G2_T1001	CROOKED CREEK		5A 3					5A		+			\perp						
· ·	MORGAN CO	51202011602	INW01G2_T1001A	CROOKED CREEK LINNAMED TRIBUTARY		3 3		+	+	_	+	-	+			+++						
WHITE RIVER, WEST FORK WHITE RIVER, WEST FORK	MORGAN CO MORGAN CO	51202011602 51202011602	INW01G2_T1002 INW01G2_T1003	CROOKED CREEK - UNNAMED TRIBUTARY PIKE CREEK		4A 3		+	+ + +	-	4A		+				-					
WHITE RIVER, WEST FORK	MORGAN CO	51202011602	INW01G2_T1004	OLIVER CREEK		4A 3					4A		1 1									
WHITE RIVER, WEST FORK	MORGAN CO	51202011602	INW01G2_T1005	INDIAN TRACE CREEK	3	3 3																
WHITE RIVER, WEST FORK	MORGAN CO	51202011602	INW01G2_T1006	SEDWICH DITCH		4A 3					4A		+									
WHITE RIVER, WEST FORK WHITE RIVER, WEST FORK	MORGAN CO MORGAN CO	51202011602 51202011603	INW01G2_T1007 INW01G3_01	CAMP CREEK INDIAN CREEK		4A 3		+	+	_	4A 4A	_	+			++	-					
WHITE RIVER, WEST FORK	MORGAN CO	51202011603	INW01G3_01	INDIAN CREEK		4A 3		+	+++	-	4A 4A	+	+				-					
WHITE RIVER, WEST FORK	MORGAN CO	51202011603	INW01G3_T1001	INDIAN CREEK - UNNAMED TRIBUTARY		4A 3					4A		1 1									
WHITE RIVER, WEST FORK	MORGAN CO	51202011603	INW01G3_T1001A	INDIAN CREEK - UNNAMED TRIBUTARY	3	3 3																
WHITE RIVER, WEST FORK	MONROE CO	51202011603	INW01G3_T1002	ROBERTSON CREEK		4A 3					4A		+									
WHITE RIVER, WEST FORK WHITE RIVER, WEST FORK	MORGAN CO JOHNSON CO	51202011603 51202011601	INW01G3_T1003 INW01G3_T1003A	SAND CREEK GOOSE CREEK		4A 3 3 3		+	+	-	4A	+	+	-		++	-					
WHITE RIVER, WEST FORK	MORGAN CO	51202011601	INW01G3_T1003A	INDIAN CREEK - UNNAMED TRIBUTARY		4A 3		+	+ + +		4A	+	+ +				-					
WHITE RIVER, WEST FORK	MORGAN CO	51202011701	INW01H1_01	LITTLE INDIAN CREEK		3 3							1 1									
WHITE RIVER, WEST FORK	MORGAN CO	51202011701	INW01H1_T1001	DEADMAN HOLLOW		3 3																
	MORGAN CO	51202011701	INW01H1_T1002	LITTLE INDIAN CREEK - UNNAMED TRIBUTARY		3 3		+	+	_	+++		+									
	MORGAN CO MORGAN CO	51202011701 51202011701	INW01H1_T1003 INW01H1 T1004	JORDON CREEK - UNNAMED TRIBUTARY JORDON CREEK		3 3		+	+ + +	-	+ + +	+	+ +			+					 	
WHITE RIVER, WEST FORK	JOHNSON CO	51202011701	INW01H1_T1004	LICK CREEK AND UNNAMED TRIBUTARIES		4A 3		+	+	+	4A		+ +									
WHITE RIVER, WEST FORK		5120201170010	INW01H1_T1097	INDIAN CREEK ABOVE LAMB LAKE		4A 3					4A											
WHITE RIVER, WEST FORK	JOHNSON CO	5120201170010	INW01H1_T1098	UNNAMED TRIBUTARIES TO INDIAN CREEK		4A 3					4A											
WHITE RIVER, WEST FORK	MORGAN CO	51202011702	INW01H2_01	WHITE RIVER		4A 5B		-	+		4A		+				БВ					
WHITE RIVER, WEST FORK WHITE RIVER, WEST FORK	MORGAN CO MORGAN CO	51202011702 51202011702	INW01H2_T1001 INW01H2 T1002	BURKHART CREEK BRYANT CREEK		3 3		+	+ + +	-	+ + +	+	+ +			+					 	
WHITE RIVER, WEST FORK	JOHNSON CO	512020117020	INW01H2_T1098	INDIAN CREEK		4A 3		+	+ + +		4A	+	+ +									
WHITE RIVER, WEST FORK	MORGAN CO	51202011703	INW01H3_01	WHITE RIVER	2	4A 5B					4A						БВ					
WHITE RIVER, WEST FORK	MORGAN CO	51202011703	INW01H3_T1001	FALL CREEK		3 3		\perp			\bot											
WHITE RIVER, WEST FORK WHITE RIVER, WEST FORK	MORGAN CO MORGAN CO	51202011703	INW01H3_T1002	POCKET HOLLOW BUTLER CREEK		2 3		+	+	_	+	-	+			+++						
WHITE RIVER, WEST FORK	OWEN CO	51202011703 51202011703	INW01H3_T1003 INW01H3 T1003A	BUTLER CREEK - UNNAMED TRIBUTARY		3 3		+	+ + +	-	+ + +		+				-					
WHITE RIVER, WEST FORK	JOHNSON CO	5120201170030	INW01H3_T1096	UNNAMED TRIBUTARIES TO INDIAN CREEK		4A 3					4A		1 1									
WHITE RIVER, WEST FORK	MORGAN CO	5120201170030	INW01H3_T1097	LONG RUN CREEK		4A 3					4A											
	MORGAN CO	5120201170030	INW01H3_T1098	BEAR CREEK		4A 3				_	4A		+			\perp						
WHITE RIVER, WEST FORK WHITE RIVER, WEST FORK		51202011601 51202011704	INW01H3_T1099 INW01H4 01	INDIAN CREEK WHITE RIVER		4A 3 4A 5B		+	+++	_	4A 4A	+	++	-	\vdash		SB S	\vdash	\dashv		- 	
	OWEN CO	51202011704	INW01H4_T1001	WHITE RIVER - UNNAMED TRIBUTARY		3 3		+	+ + +	\neg	1 70	+	+ +	+		++	-		++	-+	 	
WHITE RIVER, WEST FORK	OWEN CO	51202011704	INW01H4_T1002	INDIAN CREEK	2	2 3																
WHITE RIVER, WEST FORK		51202011704	INW01H4_T1002A	INDIAN CREEK - UNNAMED TRIBUTARY		3 3			\bot			\perp	\bot			\perp		\sqcup	\bot		$\overline{}$	
WHITE RIVER, WEST FORK WHITE RIVER, WEST FORK	MORGAN CO	5120201170040 5120201170040	INW01H4_T1100 INW01H4_T1102	INDIAN CREEK PIKE CREEK		4A 3		+	+	-	4A 4A	+	+	-		++	-	\vdash			- 	
WHITE RIVER, WEST FORK		5120201170040	INW01H4_11102 INW01H5 T1101	INDIAN CREEK		4A 3		+	+++	+	4A 4A	+	+	-	\vdash	++	+	++		-+	- 	
WHITE RIVER, WEST FORK		5120201170050	INW01H5_T1102	INDIAN TRACE CREEK AND UNNAMED TRIBUTARIES		4A 3		╛			4A											
WHITE RIVER, WEST FORK		5120201170050	INW01H5_T1103	SEDWICK DITCH		4A 3					4A											
WHITE RIVER, WEST FORK		5120201170060	INW01H6_T1101	ROBERTSON CREEK UNNAMED TRIBUTARIES TO INDIAN CREEK		4A 3		+	+	_	4A	+	+	-		++		\vdash	\dashv		$\overline{}$	
WHITE RIVER, WEST FORK WHITE RIVER, WEST FORK	MORGAN CO	5120201170060 5120201170070	INW01H6_T1103 INW01H7 T1101	UNNAMED TRIBUTARIES TO INDIAN CREEK UNNAMED TRIBUTARIES TO INDIAN CREEK		4A 3		+	+ $+$ $+$	+	4A 4A	+	+	-	\vdash	++		\vdash	\dashv	\dashv	- 	
WHITE RIVER, WEST FORK		5120201170070	INW01H7_T1101	SARTOR DITCH		4A 3		+	+ + +	_	4A	+	+ +	1						-+	 	
	HAMILTON CO	5120201080110	INW01P1036_00	MORSE RESERVOIR	3	2 5B		_									БВ				5A	
	MARION CO	5120201100150	INW01P1048_00	GEIST RESERVOIR		3 5B		_	+		+		$+$ \top				БВ	$oxed{\Box}$	\bot \bot \bot		5A	
	MARION CO MORGAN CO	5120201120100 5120201160040	INW01P1069_00 INW01P1125 00	EAGLE CREEK RESERVOIR PATTON LAKE		3 5B 3 3	5A 5A	1	+	+	++	+	+		\vdash		SB .	\vdash			5A	
WHITE RIVER, WEST FORK	MORGAN CO	5120201160040	INW01P1125_00	ARENS LAKE		3 3		+	+ + +	\dashv	+++	+	+	_	\vdash	++	+	++	++	\dashv	- 	
	MORGAN CO	5120201160010	INW01P1127_00	ARNOLD LAKE		3 3							<u> </u>									
WHITE RIVER, WEST FORK	MARION CO	5120201090080	INW01P1128_00	BACON SWAMP		3 3																
WHITE RIVER, WEST FORK	MARION CO	5120201120140	INW01P1129_00	BLUE LAKE		3 3		+	+	_	++	\perp	+			+	_	\vdash			$\overline{}$	
	MORGAN CO	5120201150120 5120201180040	INW01P1130_00	BRAY LAKE BRYANT CREEK LAKE		3 3		+	+ + +	+	 	+	+	-	\vdash	+		++	++	-+	- 	
WHITE RIVER, WEST FORK	MONROE CO	5120201180040	INW01P1131_00	BRYANT CREEK LAKE	3	3 3																

BASIN	COUNTY	HYDROLOGIC UNIT CODE	ASSESSMENT UNIT ID	ASSESSMENT UNIT NAME	/kg	or accept	St. Consti	Merical Strates	2 Supper	put line	os out	S JOST	8 (d) (d) (d) (d)	det de la constitución de la con	git gree	active se	nadatilités nadatilités nadatilités nadatilités	Legion Control	Julie J	255 14		/ \\\\\\\\\\\\\\\\\\\\\\\\\\\\\\\\\\\\	A PORT STATE OF STATE	Telliffe Color
WHITE RIVER, WEST FORK	DELAWARE CO	5120201010120	INW01P1132_00	BURLINGTON LAKE	3	3 3			Ţ					Ì										
	MORGAN CO	5120201150170	INW01P1133_00	CROUSE LAKE	_	3 3																		
WHITE RIVER, WEST FORK WHITE RIVER, WEST FORK	MORGAN CO	5120201160060 5120201150100	INW01P1134_00 INW01P1135_00	DALTON LAKE DANVILLE CONSERVATION CLUB LAKE	-	3 3		_	_			_	+	-	1			+				-		
WHITE RIVER, WEST FORK		5120201150100	INW01P1135_00	DONAHUE LAKE	-	3 3		-	-				+ +	-	+			+	+++			-		
WHITE RIVER, WEST FORK	HAMILTON CO	5120201120070	INW01P1137_00	EAGLE LAKE	-	3 3																		
WHITE RIVER, WEST FORK	JOHNSON CO	5120201170010	INW01P1138_00	EARLHAM LAKE	3	3 3	3																	
	MORGAN CO	5120201150120	INW01P1139_00	ECHO LAKE		3 3			_			_	+											
WHITE RIVER, WEST FORK WHITE RIVER, WEST FORK	JOHNSON CO	5120201040020 5120201140050	INW01P1140_00 INW01P1141 00	EMERALD LAKE FANKBONER LAKE		3 3			-					-	+ +			++-	+++					
WHITE RIVER, WEST FORK	MARION CO	5120201140030	INW01P1141_00	FOREST LAKE		3 3									1 1				+ +					
WHITE RIVER, WEST FORK	HENDRICKS CO	5120201150050	INW01P1143_00	FOREST LAKE	3	3 3	3																	
WHITE RIVER, WEST FORK	BROWN CO	5120201170030	INW01P1144_00	FOWLER LAKE	-	3 3																		
WHITE RIVER, WEST FORK	MORGAN CO	5120201140140	INW01P1145_00	FOXCLIFF LAKE	-	3 3		_	_		_	_	+	_	+			+				-	 	
WHITE RIVER, WEST FORK WHITE RIVER, WEST FORK	MORGAN CO MORGAN CO	5120201160020 5120201160020	INW01P1146_00 INW01P1147 00	HART LAKE HILL PLACE LAKE	3	3 3		_	\dashv	++	-+	+	+ +		+	\dashv		++-	+ +	-	+ +		+ + +	
WHITE RIVER, WEST FORK	BOONE CO	5120201100020	INW01P1147_00	HOLIDAY LAKE		3 3		_	\dashv	++	_	\vdash	+ +			\dashv	-+	+ +	+ +		+ +		+ + +	
WHITE RIVER, WEST FORK	MARION CO	5120201110020	INW01P1149_00	INDIAN LAKE	3	3 3	3																	
WHITE RIVER, WEST FORK	HENDRICKS CO	5120201150040	INW01P1150_00	JETO LAKE	-	3 3																		
WHITE RIVER, WEST FORK WHITE RIVER, WEST FORK	DELAWARE CO MORGAN CO	5120201050020	INW01P1151_00	JIM LAKE		3 3			_	+++	_	_	+ +	-	+ +			++-	_				 	
WHITE RIVER, WEST FORK	HENDRICKS CO	5120201160040 5120201150150	INW01P1152_00 INW01P1153_00	KIVETT LAKE KLONDIKE POND		3 3		-	-				+ +	-	+			+	+++			-		
WHITE RIVER, WEST FORK	MORGAN CO	5120201150120	INW01P1154_00	BODONA, LAKE		3 3													+ +					
WHITE RIVER, WEST FORK	JOHNSON CO	5120201140050	INW01P1155_00	DILLMAN, LAKE	-	3 3																		
	MORGAN CO	5120201160060	INW01P1156_00	EDGEWOOD, LAKE	-	3 3				\perp				_					+					
WHITE RIVER, WEST FORK WHITE RIVER, WEST FORK	HENDRICKS CO HAMILTON CO	5120201150040 5120201090040	INW01P1157_00 INW01P1158 00	VIEW, LAKE WOODLAND, LAKE	_	3 3			_	+		_	+	-	+			+	+++			-		
WHITE RIVER, WEST FORK	JOHNSON CO	5120201030040	INW01P1158_00	LAMB LAKE	-	3 3									1 1				+ +					
WHITE RIVER, WEST FORK		5120201150160	INW01P1160_00	LAMBERT LAKE	-	3 3																		
WHITE RIVER, WEST FORK	HENDRICKS CO	5120201150050	INW01P1161_00	LEDGEWOOD LAKE		3 3																		
WHITE RIVER, WEST FORK	MORGAN CO	5120201140040	INW01P1162_00	LEONA LAKE		3 3		_	_	+		_	+	-	+			+	+			-		
WHITE RIVER, WEST FORK WHITE RIVER, WEST FORK	MORGAN CO MORGAN CO	5120201170050 5120201140050	INW01P1163_00 INW01P1164_00	LITTLE NEBO LAKE LOWER PARADISE LAKE		3 3		-	-				+ +	-	+			+	+++			-		
WHITE RIVER, WEST FORK	MORGAN CO	5120201150180	INW01P1165_00	MANN LAKE		3 3																		
WHITE RIVER, WEST FORK	MARION CO	5120201120100	INW01P1166_00	MANOR LAKE		3 3	3																	
WHITE RIVER, WEST FORK	MORGAN CO	5120201160020	INW01P1167_00	OLD SWIMMIN HOLE LAKE		3 3			_			_												
WHITE RIVER, WEST FORK WHITE RIVER, WEST FORK	MORGAN CO HENDRICKS CO	5120201170050 5120201120100	INW01P1168_00 INW01P1169_00	PAINTED HILLS LAKE PENN LAKE	-	3 3		-	-	++	-	+		-	+ +				+ +			+	 	
WHITE RIVER, WEST FORK	DELAWARE CO	5120201010130	INW01P1170 00	PHILLIPS QUARRY LAKE		3 3																		
WHITE RIVER, WEST FORK	MARION CO	5120201120090	INW01P1171_00	PINS WAY LAKE	3	3 3	3																	
WHITE RIVER, WEST FORK		5120201150170	_	POPLAR GROVE LAKE	-	3 3				\perp			+											
WHITE RIVER, WEST FORK WHITE RIVER, WEST FORK		5120201010110 5120201100030	INW01P1173_00 INW01P1174_00	PRAIRIE CREEK RESERVOIR ROC MAR TON LAKE		3 2		_	-		-	+	+ +	-	1				+					
WHITE RIVER, WEST FORK		5120201100030	INW01P1174_00	ROSS WISE LAKE	-	3 3									1 1				+ +					
	BOONE CO	5120201120080	INW01P1176_00	RUSSELL LAKE	3	3 3	3																	
WHITE RIVER, WEST FORK	MORGAN CO	5120201160020	INW01P1177_00	TWIN LAKES		3 3				+			$\perp \perp$					$\perp \perp$	$+ \top$					
WHITE RIVER, WEST FORK WHITE RIVER, WEST FORK	MORGAN CO MARION CO	5120201160020 5120201130100	INW01P1178_00 INW01P1179 00	SHANON LAKE SHANNON LAKE	-	3 3			-	+	_	-	+		++	\dashv		+	+	_	+	+	 	_
WHITE RIVER, WEST FORK		5120201130100	INW01P1179_00	SMITH LAKE	-	3 3		+	+	+	\dashv	+	++	+	++	\dashv	+	++-	++	\dashv	+	+	 	-
WHITE RIVER, WEST FORK		5120201140050	INW01P1181_00	SOUTH LAKE DILLMAN	3	3 3	3																	
WHITE RIVER, WEST FORK		5120201160060	INW01P1182_00	SPRING LAKE	-	3 3			$\Box \Box$				\bot \top		$\perp \top$						$\bot \top$			
WHITE RIVER, WEST FORK		5120201150090		STOUT LAKE	-	3 3			+	+		+	++	_	++	\dashv	_	+	++		+			
WHITE RIVER, WEST FORK WHITE RIVER, WEST FORK		5120201090070 5120201160020	INW01P1184_00 INW01P1185 00	SULLIVAN LAKE SYCAMORE LAKE	-	3 3			\dashv	++	-	+	+ +		+ +	\dashv		++-	+ +		+ +		+ + +	
WHITE RIVER, WEST FORK		5120201100020	INW01P1186_00	TEETERS LAKE	-	3 3		_	\dashv	++	-+	+	+ +	+	+	+	\dashv	+ +	+ +		+ +	+	+ + +	
WHITE RIVER, WEST FORK		5120201150180	INW01P1187_00	THREE POINT LAKE	-	3 3																		
WHITE RIVER, WEST FORK		5120201120100	INW01P1188_00	TRADERS POINT LAKE	-	3 3			\perp	+		+	+		++	-		+	+			_	+	
WHITE RIVER, WEST FORK WHITE RIVER, WEST FORK	MORGAN CO	5120201140100 5120201140040	INW01P1189_00 INW01P1190 00	TWIN OAKS LAKE LOWER SPRING LAKE	-	3 3		_	+	++		+	+	+	+	\dashv	_	+	++	_	+		++++	_
	MORGAN CO	5120201140040	INW01P1190_00	UPPER WILDWOOD LAKE	-	3 3		_	\dashv	+ +	-+	+	+ +		+ +	\dashv		+	+ +		+ +			
	MORGAN CO	5120201150160		WALNUT GROVE LAKE	-	3 3																		
	MARION CO	5120201120110	INW01P1193_00	WEST LAKE ARMS	-	3 3				$+$ \Box			$\perp \perp$			\Box			$+ \top$					
	MORGAN CO MORGAN CO	5120201160040 5120201170040	INW01P1194_00 INW01P1195_00	WHIPPOORWILL LAKE WHITLEY LAKE	-	3 3		_	+	+	\dashv	+	+ +	_	++	\dashv	_	+	+	_	+ +	+	+	
	MORGAN CO	5120201170040	INW01P1195_00	WILDWOOD LAKE	-	3 3		-+	\dashv	++	-	+	+	+	++	\dashv	+	+	++	_	+	+	+++	
WHITE RIVER, WEST FORK		5120201090040	INW01P1197_00	WOODLAND ADDITION LAKE	-	3 3						丄												

BASIN	COUNTY	HYDROLOGIC UNIT CODE	ASSESSMENT UNIT ID	ASSESSMENT UNIT NAME	\$ CO	soit seed	ode de la company	ALGA CONTROL	got due sur	LIN CHECK	\$0 00 00 00 00 00 00 00		REF 2	adi, ata da	40 0 0 0 0 0 0 0 0 0 0 0 0 0 0 0 0 0 0	AND THE PARTY OF T	Siring of the state of the stat			LIGHT SAME	pusque de la companya della companya della companya de la companya de la companya della companya	LE LE PORTO		st. died
WHITE RIVER, WEST FORK		5120201120020	INW01P1198_00	WURSTER LAKE		3 3																		
WHITE RIVER, WEST FORK		5120201140140	INW01P1199_00	VANDENBARK LAKE		3 3					\vdash		_	\perp	\perp				+					
WHITE RIVER, WEST FORK		5120201150180	INW01P1200_00	COX LAKE		3 3		_		_	\vdash	+	_	+	+				+	_				
WHITE RIVER, WEST FORK WHITE RIVER, WEST FORK		5120201130100 5120201010060	INW01P1201_00 INW01P1202_00	LE AN WA LAKE INDIAN TRAIL LAKE		3 3		+		-			-	 	+				+	-				
	MORGAN CO	5120201140040	INW01P1203_00	UPPER SPRING LAKE		3 3							1	 	1 1				+ +					
	MORGAN CO	5120201150160	INW01P1204_00	LAMBERT LAKE		3 3								1 1	1 1				+ +					
WHITE RIVER, WEST FORK	MORGAN CO	5120201160020	INW01P1205_00	MCALLISTER LAKE	3	3 3																		
	MORGAN CO	5120201160020	INW01P1206_00	CAMP MALLORY LAKE	3	3 3																		
	MORGAN CO	5120201160010	INW01P1207_00	CAMP VICTOR LAKE		3 3					\vdash		_	\vdash	\perp				+					
	MORGAN CO	5120201140140	INW01P1208_00	DETURK, LAKE		3 3		_						+	+				+	-				
	MORGAN CO MORGAN CO	5120201140140 5120201170070	INW01P1209_00 INW01P1210_00	WALTON LAKE FISH HATCHERY LAKE		3 3		+		-			-	 	+				+	-				_
	JOHNSON CO	5120201170070	INW01P1210_00	EARLHAM LAKE		3 3		+	+ +	-		+	-	 	+ +				+	+				
	JOHNSON CO	5120201140030	INW01P1212 00	ELMER C. SUMMIT LAKE		3 3																		
	JOHNSON CO	5120201140010	INW01P1213_00	DOTY RUN (CENTER GROVE RESORT) LAKE	3	3 3		丄																
	MARION CO	5120201130010	INW01P1214_00	POGUES RUN LAKE		3 3						\Box												
	MARION CO	5120201090070	INW01P1215_00	COLLEGE PARK LAKE		3 3						\perp		\perp	\perp				\perp					
	HENDRICKS CO MORGAN CO	5120201150100	INW01P1216_00	PROCK LAKE BRIARWOOD LAKE		3 3		+	+	+	\vdash	+	-	\vdash	+	-			+	-	 	+ +		
	MORGAN CO	5120201160040 5120201140050	INW01P1217_00 INW01P1218 00	UPPER PARADISE LAKE		3 3		-	+ +				-	 	+ +				+					_
	BOONE CO	5120201120090	INW01P1219_00	BOONES POND		3 3							1	 	1 1				+ +					
	MONROE CO	5120201180010	INW01P1220_00	CHERRY LAKE		3 3																		
WHITE RIVER, WEST FORK	BROWN CO	51202020101	INW0211_02	BEANBLOSSOM CREEK	2	4A 3						4A												
	BROWN CO	51202020101	INW0211_03	BEANBLOSSOM CREEK, NORTH FORK		4A 3						4A												
	BROWN CO	51202020101	INW0211_03A	BEANBLOSSOM CREEK, NORTH FORK		3 3		_					_	 					+					
	BROWN CO	51202020101	INW0211_03B	BEANBLOSSOM CREEK, NORTH FORK		3 3		-				\perp	-		+				+	-				
WHITE RIVER, WEST FORK WHITE RIVER, WEST FORK	BROWN CO	51202020101 51202020101	INW0211_03C INW0211 T1002	BEANBLOSSOM CREEK, NORTH FORK BEANBLOSSOM CREEK		3 3 4A 3		+		-		4A	-	 	+				+	-				
	BROWN CO	51202020101	INW0211_T1002	BEANBLOSSOM CREEK, EAST FORK		4A 3						4A	1	 	1 1				+ +					
	BROWN CO	51202020101	INW0211_T1004	HOPPERS BRANCH		4A 3						4A												
WHITE RIVER, WEST FORK	BROWN CO	51202020101	INW0211_T1005	DUNNAWAY CREEK	2	4A 3						4A												
	BROWN CO	51202020102	INW0212_01	BEANBLOSSOM CREEK		4A 3						4A												
	BROWN CO	51202020102	INW0212_T1001	LICK CREEK		4A 3		_				4A	_	 					+					
	BROWN CO	51202020102 51202020102	INW0212_T1002	BRIER CREEK BEAR CREEK		3 3 4A 3		-		_		4A	-	 	+++				+	-				
	BROWN CO BROWN CO	51202020102	INW0212_T1003 INW0212_T1003A	BEAR CREEK	3			-	+ +			4A	-	 	+ +				+					
	BROWN CO	51202020102	INW0212_T1003R	BEAR CREEK		3 3		+							+ +									
WHITE RIVER, WEST FORK			INW0212_T1003C		3	3 3																		
WHITE RIVER, WEST FORK		51202020103	INW0213_01	BEANBLOSSOM CREEK	2	4A 3						4A												
WHITE RIVER, WEST FORK		51202020103	INW0213_02	BEANBLOSSOM CREEK		4A 3						4A												
	BROWN CO	5120202010030	INW0213_T1002	BELL CREEK (UPSTREAM OF EDWARD LEWIS LAKE)		4A 3		_				4A	_		_									
WHITE RIVER, WEST FORK WHITE RIVER, WEST FORK	MONROE CO	51202020103	INW0213_T1003 INW0213_T1005	PLUM CREEK		4A 3		+	+	+	 	4A 4A	-	+	+	+		 	+	-	+ +	+ + -		
	BROWN CO	51202020103	INW0213_T1005	INLET TO LAKE LEMON		3 3		\vdash			 	-7/3	1	 	+ +	_			+ +	+	1	+ + -		
	BROWN CO	51202020103	INW0213_T1007	INLET TO LAKE LEMON		3 3						\top			1 1				+ +					
	BROWN CO	51202020103	INW0213_T1008	VAUGHN HOLLOW		3 3																		
	BROWN CO	51202020103	INW0213_T1009	INLET TO LAKE LEMON	-	3 3		\perp	\perp		$oxed{\Box}$				$\perp \perp \downarrow$				\perp					
	BROWN CO	51202020103	INW0213_T1010	INLET TO LAKE LEMON		3 3		-	++		\vdash	+		\vdash	+	_			+		\vdash	+		
WHITE RIVER, WEST FORK WHITE RIVER, WEST FORK		51202020103 51202020103	INW0213_T1011 INW0213_T1012	INLET TO LAKE LEMON INLET TO LAKE LEMON		3 3		+	++	_	\vdash	+	-	++	+	_			++	+-	\vdash	+	 	
WHITE RIVER, WEST FORK		51202020103	INW0213_11012 INW0213_T1013	INLET TO LAKE LEMON		3 3		+	++	+	 	++	+	+ +	+	+			+	+	+ +	++-		
WHITE RIVER, WEST FORK		51202020103		INLET TO LAKE LEMON		3 3		+	++		 				+ +				+ +	+		+ + -		
WHITE RIVER, WEST FORK		51202020103	INW0213_T1015	INLET TO LAKE LEMON		3 3																		
	MONROE CO	51202020103	INW0213_T1016	INLET TO LAKE LEMON		3 3																		
WHITE RIVER, WEST FORK		51202020103	INW0213_T1017	SHUFFLE CREEK		3 3		\perp	\perp	-	\vdash	+	_	\vdash	+				+	_		+		
	MONROE CO MONROE CO	51202020103 51202020103	INW0213_T1018	INLET TO LAKE LEMON RAPID CREEK	-	3 3		+	+	+	\vdash	+	-	\vdash	+	-			+	-	 	+ +		
	MONROE CO	51202020103	INW0213_T1019 INW0213_T1020	INLET TO LAKE LEMON		3 3		+	+ +	+	 	++	-	 	+ +	-		 	+ +	-	 	+ + -		
	MONROE CO	51202020103	INW0213_11020	BEANBLOSSOM CREEK		4A 3		\vdash		1	 	4A	1	 	+ +	_			+ +	+	1 1	1		
	MONROE CO	5120202010050	INW0214_T1001	HONEY CREEK		4A 3						4A												
	MONROE CO	51202020104	INW0214_T1002	HONEY CREEK, EAST FORK		4A 3						4A												
	MONROE CO	51202020104	INW0214_T1003	WOLF CREEK	-	3 3			\perp		$oxed{\Box}$	\perp		$oxed{oxed}$	\bot	\perp			\perp		$oxed{oxed}$	\perp		
								+	++	+	\vdash	++	-	\vdash	+	-	\vdash	\vdash	+	_	\vdash	+		
								+	+	+	\vdash	+	-	++	+	_			++	_	 	++-		
WHITE RIVER, WEST FORK WHITE RIVER, WEST FORK	MONROE CO MONROE CO MONROE CO		_		3 3 3																		_	

BASIN	COUNTY	HYDROLOGIC UNIT CODE	ASSESSMENT UNIT ID	ASSESSMENT UNIT NAME	/	Surie Je	\$1 35 35 SE SE SE SE SE SE SE SE SE SE SE SE SE	Self Met	Supplied Sold St.	Seld See			Clediti Lagitai	Judici Co	COMMUNICOMED OF REPORT AND SOLVED				PART PART	And Silving of the state of the	St. L. Little Co. Co. Co. Co. Co. Co. Co. Co. Co. Co.
WHITE RIVER, WEST FORK	MONROE CO	51202020104	INW0214_T1007	BEANBLOSSOM CREEK - UNNAMED TRIBUTARY	3	3	3														
WHITE RIVER, WEST FORK	MONROE CO	51202020105	INW0215_01	BEANBLOSSOM CREEK	2		3	\vdash			4A	-	\rightarrow	_							
WHITE RIVER, WEST FORK WHITE RIVER, WEST FORK	MONROE CO MONROE CO	51202020105 51202020105	INW0215_T1001 INW0215_T1002	BUCK CREEK MUDDY FORK	2	4A 4A	3	\vdash			4A 4A			_							
WHITE RIVER, WEST FORK	MONROE CO	51202020105	INW0215_T1003	GRIFFY CREEK	2	3	3				1 70		\rightarrow						+		
WHITE RIVER, WEST FORK	MONROE CO	51202020105	INW0215_T1005	GRIFFY LAKE - UNNAMED TRIBUTARY	3	3	3														
WHITE RIVER, WEST FORK	MONROE CO	51202020105	INW0215_T1006	GRIFFY CREEK	2	3	3														
WHITE RIVER, WEST FORK			INW0215_T1006A		3	3	3														
WHITE RIVER, WEST FORK	MONROE CO	51202020106	INW0216_01	BEANBLOSSOM CREEK	2		5B				4A	-				5B					
WHITE RIVER, WEST FORK	MONROE CO	51202020106	INW0216_T1006	STOUT CREEK	3	4A 3	3				4A	+ +	+	_					+		
WHITE RIVER, WEST FORK WHITE RIVER, WEST FORK	MONROE CO MONROE CO	51202020106 51202020106	INW0216_T1007 INW0216_T1008	BEANBLOSSOM CREEK - UNNAMED TRIBUTARY BEANBLOSSOM CREEK - UNNAMED TRIBUTARY	3	3	3					+ +	++	-							
WHITE RIVER, WEST FORK	MONROE CO	51202020106	INW0216_T1008	BEANBLOSSOM CREEK - UNNAMED TRIBUTARY	3		3					1 1	\rightarrow						+		
WHITE RIVER, WEST FORK	MONROE CO	51202020106	INW0216_T1010	BEANBLOSSOM CREEK - UNNAMED TRIBUTARY	3		3														
WHITE RIVER, WEST FORK	MONROE CO	51202020107	INW0217_01	BEANBLOSSOM CREEK	5A	4A	5B				4A		5A			5B					
WHITE RIVER, WEST FORK	MONROE CO	51202020107	INW0217_T1001	INDIAN CREEK	2		3	$\Box \Box$			4A	$+$ \top									
WHITE RIVER, WEST FORK	MONROE CO	51202020107	INW0217_T1002	BEANBLOSSOM CREEK - UNNAMED TRIBUTARY	3	3		$\vdash \vdash$	-		+	+	\perp	_	+			+	\perp		
WHITE RIVER, WEST FORK	MONROE CO	51202020107	INW0217_T1003	BEANBLOSSOM CREEK - UNNAMED TRIBUTARY	3			\vdash			+	+		_							
WHITE RIVER, WEST FORK WHITE RIVER, WEST FORK	MONROE CO MONROE CO	5120202010070 51202020108	INW0217_T1015 INW0218 01	SOUTH FORK GRIFFY CREEK BEANBLOSSOM CREEK	5A 2	3 4A		 	- - 	-	4A	+ +	5A	-		5B		++-		 	
WHITE RIVER, WEST FORK	MONROE CO	51202020108	INW0218_T1002A	JACKS DEFEAT CREEK	3		3				+ +					1 35					
WHITE RIVER, WEST FORK	MONROE CO	51202020108	INW0218_T1007	JACKS DEFEAT CREEK	3	3	3					1 1									
WHITE RIVER, WEST FORK	MONROE CO	51202020108	INW0218_T1008	JACKS DEFEAT CREEK	2	4A	3				4A										
WHITE RIVER, WEST FORK	OWEN CO	51202020202	INW0221_00	BIG CREEK/LIMESTONE CREEK TRIBUTARYS	2	4A	3				4A										
WHITE RIVER, WEST FORK	OWEN CO	51202020201	INW0221_01	MILL CREEK	2		3	\vdash			4A		\rightarrow								
WHITE RIVER, WEST FORK	OWEN CO	51202020201	INW0221_T1001	NAANS BRANCH	2	4A	3				4A	-	+	_					+		
WHITE RIVER, WEST FORK WHITE RIVER, WEST FORK	OWEN CO OWEN CO	51202020201 51202020202	INW0221_T1002 INW0222 01	LITTLE MILL CREEK WHITE RIVER	2 5A	4A 4A	5B	 	- - - 		4A 4A		5A	5R	5A	5B			+		
WHITE RIVER, WEST FORK	MONROE CO	51202020202	INW0222_T1001	BIG CREEK	2	4A	3				4A		JA.	36	JA	35					
WHITE RIVER, WEST FORK	OWEN CO	51202020202	INW0222_T1002	LIMESTONE CREEK	2	4A	3				4A										
WHITE RIVER, WEST FORK	OWEN CO	51202020202	INW0222_T1003	WHITE RIVER - UNNAMED TRIBUTARY	3	3	3														
WHITE RIVER, WEST FORK	OWEN CO	51202020202	INW0223_01	WHITE RIVER	3	4A	3				4A		\perp								
WHITE RIVER, WEST FORK	OWEN CO	51202020202	INW0223_T1001	LITTENS BRANCH	3	3	3						\rightarrow								
WHITE RIVER, WEST FORK WHITE RIVER, WEST FORK	OWEN CO OWEN CO	51202020203 51202020203	INW0223_T1002 INW0223_T1003	FALL CREEK AND OTHER TRIBUTARYS MCCORMICKS CREEK	2 5A	4A 4A	3	\vdash			5A 4A	-	5A	_							
WHITE RIVER, WEST FORK	OWEN CO	51202020203	INW0224 01	RATTLESNAKE CREEK	2	4A	3				3A 4A		JA	-							
WHITE RIVER, WEST FORK	OWEN CO	51202020204	INW0224 02	RATTLESNAKE CREEK	2	4A	3				4A										
WHITE RIVER, WEST FORK	OWEN CO	51202020205	INW0225_01	WHITE RIVER	5A	4A	5B				4A			5B	5A	5B					
WHITE RIVER, WEST FORK	OWEN CO	51202020205	INW0225_T1001	ELLISTON CREEK	2	4A	3				4A										
WHITE RIVER, WEST FORK		51202020205	INW0225_T1002	WHITE RIVER - UNNAMED TRIBUTARY	3		3					\perp									
WHITE RIVER, WEST FORK		51202020205	INW0225_T1003	MCBRIDE BRANCH	2			\vdash			4A 4A		\rightarrow	_							
WHITE RIVER, WEST FORK WHITE RIVER, WEST FORK		51202020206 51202020206	INW0226_01 INW0226_01A	RACCOON CREEK RACCOON CREEK - UNNAMED TRIBUTARY		4A 3	_	\vdash			4A	+ +		_							
	OWEN CO	51202020206	INW0226_01A	LITTLE RACCOON CREEK		4A	_				4A	+ +	+								
WHITE RIVER, WEST FORK	OWEN CO	51202020207	INW0227_01	RACCOON CREEK		4A			- - - 		4A									 	
WHITE RIVER, WEST FORK	OWEN CO	51202020207	INW0227_02	RACCOON CREEK		4A					4A										
WHITE RIVER, WEST FORK	GREENE CO	51202020207	INW0227_T1001	LICK CREEK		4A			$\bot\bot\bot$		4A		\perp					\bot		+ $+$ $+$ $-$	
WHITE RIVER, WEST FORK	OWEN CO	51202020208	INW0228_01	FISH CREEK, EAST FORK	_	4A		\vdash	$\overline{}$		4A	+ +	++	-	\vdash		\vdash	+	_		
WHITE RIVER, WEST FORK WHITE RIVER, WEST FORK	OWEN CO OWEN CO	51202020208 51202020208	INW0228_01A INW0228 T1001	FISH CREEK, EAST FORK FISH CREEK, EAST FORK - UNNAMED TRIBUTARY	_	3		\vdash	+++		+	+	++	-	\vdash	- - 	\vdash	+	+	 	
WHITE RIVER, WEST FORK	OWEN CO	51202020208	INW0228_T1001 INW0228_T1002	FISH CREEK, EAST FORK - UNNAMED TRIBUTARY FISH CREEK, WEST FORK	_	4A		\vdash	+++	- -	4A	++	++	_		 	\vdash	++-	+-	 	
	OWEN CO	51202020209	INW0229_01	FISH CREEK		4A		\vdash	+ + +	- -	4A		1 1	-					+	 	
WHITE RIVER, WEST FORK	OWEN CO	51202020209	INW0229_02	FISH CREEK	5A	4A	3				4A		5A								
WHITE RIVER, WEST FORK	OWEN CO	51202020209	INW0229_T1001	LICK CREEK		4A		$\Box \Box$			4A										
	OWEN CO	40400010102	INW0229_T1002	FISH CREEK - UNNAMED TRIBUTARY		4A		$\vdash \vdash$	\longrightarrow		4A		\perp	_				\bot			
WHITE RIVER, WEST FORK	OWEN CO	51202020209	INW0229_T1003	WEST FORK CREEK		4A 4A		$\vdash \vdash$	+++		4A 4A		+	-	+		-	+	+	 	
WHITE RIVER, WEST FORK WHITE RIVER, WEST FORK	OWEN CO	51202020209	INW0229_T1004 INW022A 01	MACK CREEK		4A 4A		\vdash	+++	-+	4A 4A		+	5B	+	5B	\vdash	+	+-	 	
WHITE RIVER, WEST FORK	OWEN CO	51202020210	INW022A_01 INW022A T1001	MILLS CREEK	_	4A 4A			- - - 	+	4A 4A		++	38		38	\vdash	+	+	 	
WHITE RIVER, WEST FORK	OWEN CO	51202020210	INW022A_T1002	WHITE RIVER - UNNAMED TRIBUTARY		3					 "	1 1	+	_						 	
WHITE RIVER, WEST FORK		51202020210	INW022A_T1003	GOOSE CREEK	2	4A	3				4A										
WHITE RIVER, WEST FORK		5120202020090	INW022A_T1004	JACK CREEK	_	4A		\Box	\bot		4A	$+$ \top	\bot \bot					\bot			
WHITE RIVER, WEST FORK		51202020210	INW022A_T1005	JACK CREEK - UNNAMED TRIBUTARY		3		\vdash	+++		 .	+	\dashv		1	\vdash		\bot	_	+	
WHITE RIVER, WEST FORK WHITE RIVER, WEST FORK		5120202020100 5120202020100	INW022A_T1025 INW022A_T1060	EAST FORK FISH CREEK UNNAMED BRANCH EAST FORK FISH CREEK	_	4A 4A		\vdash	+++	_	4A 4A		5A		1	 		+	+	 	
WHITE RIVER, WEST FORK		5120202020100	INW022A_11060	WHITE RIVER		4A 4A		\vdash	+++		4A 4A		JA	_		5B	\vdash	+		 	

BASIN	COUNTY	HYDROLOGIC UNIT CODE	ASSESSMENT UNIT ID	ASSESSMENT UNIT NAME	/,	Suricité de la constitution de l	\$\\\\\\\\\\\\\\\\\\\\\\\\\\\\\\\\\\\\\	ARTION PLEASE	September Septem			REL CARM		COMMUNICO COMPANION COMPAN	E SE SE SE SE SE SE SE				to st less	ALITY SECTION	ST LENGTHER OF STATE
WHITE RIVER, WEST FORE		51202020211	INW022B_T1002	BUCKHALL CREEK	2	4A	3				4A					\perp					
WHITE RIVER, WEST FOR		51202020211	INW022B_T1003	GOOSE CREEK CLARK CREEK	2	4A 4A	3	_	+	+++	4A 4A	+		+		+				+++	
WHITE RIVER, WEST FORE WHITE RIVER, WEST FORE		51202020211 51202020301	INW022B_T1004 INW0231_01	RICHLAND CREEK		4A 5	SR I				4A 4A	+		5A	5B		+++			 	
WHITE RIVER, WEST FORE		51202020301	INW0231_01A	RICHLAND CREEK	3	3	3							5,1	1 1 3						
WHITE RIVER, WEST FORI	K GREENE CO	51202020301	INW0231_02	RICHLAND CREEK	2	4A 5	В				4A				5B	3					
WHITE RIVER, WEST FOR		51202020301	INW0231_T1001	RICHLAND CREEK - UNNAMED TRIBUTARY	5A		3				4A		5A								
WHITE RIVER, WEST FOR		51202020301	INW0231_T1002	LITTLE RICHLAND CREEK	3	4A	3			\perp	4A	+	-+-	+		+					
WHITE RIVER, WEST FORE WHITE RIVER, WEST FORE		51202020302 51202020302	INW0232_01 INW0232_02	RICHLAND CREEK RICHLAND CREEK	2	4A 4A	2			+	4A 4A	+		+		+			+ +		
WHITE RIVER, WEST FORE		51202020302	INW0232_T1001	RICHLAND CREEK - UNNAMED TRIBUTARY	2	4A	3				4A	+	1								
WHITE RIVER, WEST FORI	K GREENE CO	51202020302	INW0232_T1002	BLACKEMAN HOLLOW	3	4A	3				4A										
WHITE RIVER, WEST FORI		51202020302	INW0232_T1003	RICHLAND CREEK - UNNAMED TRIBUTAR	3	-	3														
WHITE RIVER, WEST FORI		51202020303	INW0233_01	BRIDGE CREEK	_	4A	3				4A	+	5A	+		+					
WHITE RIVER, WEST FORE WHITE RIVER, WEST FORE		51202020303 51202020303	INW0233_T1001 INW0233_T1002	BRIDGE CREEK BRIDGE CREEK - UNNAMED TRIBUTARY	3	3	3	-	- - - 	++	+	+	+	+		++	+	-	+	++	
WHITE RIVER, WEST FOR		51202020303	INW0233_11002	BEECH CREEK	2	4A		+	+++	+	4A	+ +		+		+	++	-	+ + -	 	
WHITE RIVER, WEST FORI		51202020304	INW0234_02	BEECH CREEK	2	4A					4A	1		1							
WHITE RIVER, WEST FOR		51202020304	INW0234_T1001	LAWRENCE HOLLOW	3	3	3														
WHITE RIVER, WEST FORI		51202020403	INW0234_T1002	SLOAN DITCH - UNNAMED TRIBUTARY	_	3						\perp									
WHITE RIVER, WEST FORE		51202020403 51202020403	INW0234_T1003	SLOAN DITCH - UNNAMED TRIBUTARY SLOAN DITCH - UNNAMED TRIBUTARY	3		3	_				+		+		+	+++				
WHITE RIVER, WEST FOR		51202020403	INW0234_T1004 INW0234_T1005	LATTAS CREEK - UNNAMED TRIBUTARY	3		3	-				+		+		+					
WHITE RIVER, WEST FORE		51202020305	INW0235_01	RICHLAND CREEK	2		2				4A										
WHITE RIVER, WEST FOR	K GREENE CO	51202020305	INW0235_T1001	DRY BRANCH	2	2	2														
WHITE RIVER, WEST FORE		51202020305	INW0235_T1002	CAMP CREEK	2		2			\perp	4A	\perp				\perp	\perp				
WHITE RIVER, WEST FORI		51202020305	INW0235_T1003	RICHLAND CREEK - UNNAMED TRIBUTARY	2	4A	3			+	4A	+		+		+					
WHITE RIVER, WEST FORE WHITE RIVER, WEST FORE		51202020306 51202020306	INW0236_01 INW0236_T1001	CLIFTY BRANCH CLIFTY BRANCH	_	2 4A	3				4A	+	5A	+		+					
WHITE RIVER, WEST FORE		51202020306	INW0236_T1002	CLIFTY BRANCH	5A		3				4A	1	<u> </u>	5A							
WHITE RIVER, WEST FOR		51202020306	INW0236_T1003	STALCUP BRANCH	2	4A	3				4A										
WHITE RIVER, WEST FORE		51202020307	INW0237_01	PLUMMER CREEK	5A		3				4A		5A			\perp					
WHITE RIVER, WEST FORE WHITE RIVER, WEST FORE		51202020307 51202020307	INW0237_02 INW0237 T1001	PLUMMER CREEK DRY BRANCH	5A 3	2 4A	3	_			4A	+	5A	+ -		+					
WHITE RIVER, WEST FOR		51202020307	INW0237_T1001	BLACK ANKLE CREEK	2	4A	3				4A	+				+ +					
WHITE RIVER, WEST FORE		51202020307	INW0237_T1003	BLACK ANKLE CREEK - UNNAMED TRIBUTARY	5A		3					1 1	5A								
WHITE RIVER, WEST FOR	K GREENE CO	51202020308	INW0238_01	RICHLAND CREEK	2	4A	3				4A										
WHITE RIVER, WEST FORI		51202020308	INW0238_T1001	RICHLAND CREEK - UNNAMED TRIBUTARY	3		3					\perp									
WHITE RIVER, WEST FORE WHITE RIVER, WEST FORE		51202020308 51202020308	INW0238_T1002 INW0238_T1003	RICHLAND CREEK - UNNAMED TRIBUTARY RICHLAND CREEK - UNNAMED TRIBUTARY	3	3	3	_				+		+		+	+++				
WHITE RIVER, WEST FOR		51202020308	INW0238_T1003	WILDCAT BRANCH		4A	•				4A	+	5A			+ +					
WHITE RIVER, WEST FORE		51202020308	INW0238_T1005	RITTER BRANCH	_	4A					4A	1 1									
WHITE RIVER, WEST FORI		51202020308	INW0238_T1006	ORE BRANCH		4A					4A		5A								
WHITE RIVER, WEST FOR		51202020308	_	RICHLAND CREEK - UNNAMED TRIBUTARY	_	3					- -	+	-+	+		+					
WHITE RIVER, WEST FORE WHITE RIVER, WEST FORE		51202020309 51202020309	INW0239_01 INW0239_T1001	PLUMMER CREEK FLYBLOW BRANCH	_	4A 4A				+	4A 4A	+	5A	+		+	-		+ +		
WHITE RIVER, WEST FOR		51202020309	INW0239_T1001	PLUMMER CREEK - UNNAMED TRIBUTARY	_	3		+	+++	++	70	+ +	3/1	+		+ +	++		+ + -	 	
WHITE RIVER, WEST FOR		51202020309	INW0239_T1003	PLUMMER CREEK - UNNAMED TRIBUTARY	3	3	3														
WHITE RIVER, WEST FORI		51202020309	INW0239_T1004	LETSINGER BRANCH	_	4A					4A	\bot		$\perp \Box$		\bot \bot					
WHITE RIVER, WEST FORE		51202020309 51202020309	INW0239_T1005 INW0239_T1006	PLUMMER CREEK - UNNAMED TRIBUTARY BURCHAM BRANCH	_	3 4A		+	+++	++	4A	+		+		+					
WHITE RIVER, WEST FOR		51202020309	INW0239_11006	PLUMMER CREEK - UNNAMED TRIBUTARY		4A 4A		-			4A 4A	+	- -	+		+ +	+++				
WHITE RIVER, WEST FORE		51202020309	INW0239_T1007	PLUMMER CREEK - UNNAMED TRIBUTARY	_	3		\dashv	+ + +	++	-70	+		+		+ +	1				
WHITE RIVER, WEST FOR		51202020401	INW0241_01	LATTAS CREEK	_	2															
WHITE RIVER, WEST FORE		51202020401	INW0241_01A	LATTAS CREEK		3				$+$ \Box		$+\Box$		$\perp \Box$		\bot					
WHITE RIVER, WEST FORE		51202020401 51202020401	INW0241_01B INW0241 T1001	LATTAS CREEK LATTAS CREEK		2		+	+++	++	+	+		+		+					
WHITE RIVER, WEST FORE WHITE RIVER, WEST FORE		51202020401	INW0241_11001 INW0241 T1002	KISLING CREEK	_	3		\dashv	+ + +	++	- - 	+	- 	+		+	++	-		 	
WHITE RIVER, WEST FOR		51202020401	INW0241_T1003	WHORLEY DITCH		3		\dashv	+ + +	++	++	1	++	+		+ +	+ +		+ +		
WHITE RIVER, WEST FOR		51202020301	INW0241_T1019	RICHLAND CREEK	2	4A 5	БВ				4A				5B	3					
WHITE RIVER, WEST FORI		5120202040010	INW0241_T1164	LITTLE RICHLAND CREEK	_	4A					4A	\bot	5A	$\perp \Box$		\bot \bot					
WHITE RIVER, WEST FORI		51202020402	INW0242_01	LATTAS CREEK	_	4A			+	++	4A	+	EA	+	-+-	+	\dashv		+ + -		
WHITE RIVER, WEST FORE WHITE RIVER, WEST FORE		51202020402 51202020403	INW0242_T1001 INW0243 01	MILLER CREEK LATTAS CREEK	_	4A 2		+	+++	++	4A	+	5A	+		+	+	-	+ + -	+ + +	
WHITE RIVER, WEST FOR		51202020403	INW0243_01 INW0243_T1001	SLOAN DITCH	_	2		+	+++	++	 	+ +	- -	+		+ +	++		+ + -	 	
WHITE RIVER, WEST FORE		51202020404	INW0244_01	WHITE RIVER		2 5								5A	5B	3					

BASIN	COUNTY	HYDROLOGIC UNIT CODE	ASSESSMENT UNIT ID	ASSESSMENT UNIT NAME	\ \(\sigma \)	duric ité	St. 155 grand Cons	BUC MOTE	Suprice of the supric	and so	[2] [2]		gir dan	att are produced as	Stil Sold		A SE SE SE SE SE SE SE SE SE SE SE SE SE		k / 1t /	Heling String St	S LEE SHE STEEL STEEL SHEEL SH
· · · · · · · · · · · · · · · · · · ·	GREENE CO	51202020404	INW0244_01A	WHITE RIVER		3	3					\perp				\bot	\perp		\perp		
WHITE RIVER, WEST FORK	GREENE CO	51202020404	INW0244_T1001	BUCHER DITCH MILLER BRANCH		2	3			+ +		+ +	_			+	-		+ +		
WHITE RIVER, WEST FORK WHITE RIVER, WEST FORK	GREENE CO GREENE CO	51202020404 5120202040050	INW0244_T1002 INW0245_01	RITTER BRANCH	3	2 4A	3			1 1		4A	+	 		+ + +					
WHITE RIVER, WEST FORK	DAVIESS CO	51202020501	INW0251_01	FIRST CREEK	2	4A	3					4A				 				1 1 1	
WHITE RIVER, WEST FORK	GREENE CO	51202020501	INW0251_01A	INLET TO LAKE GREENWOOD	3	3	3									1 1 1					
WHITE RIVER, WEST FORK	GREENE CO	51202020501	INW0251_01B	INLET TO LAKE GREENWOOD	3	3	3														
WHITE RIVER, WEST FORK	GREENE CO	51202020501	INW0251_01C	INLET TO LAKE GREENWOOD	3	3	3														
WHITE RIVER, WEST FORK	GREENE CO	51202020501	INW0251_01D	INLET TO LAKE GREENWOOD	3	3	3					\perp							\perp		
WHITE RIVER, WEST FORK	GREENE CO	51202020501	INW0251_01E	INLET TO LAKE GREENWOOD	3	3	3			+		+ +	-	\vdash		+	-		-		
WHITE RIVER, WEST FORK WHITE RIVER, WEST FORK	GREENE CO GREENE CO	51202020501 51202020501	INW0251_01F INW0251_01G	INLET TO LAKE GREENWOOD FIRST CREEK - UNNAMED TRIBUTARY	3	3	3					+ +	-			+ + +	+ -		+ +	- 	
WHITE RIVER, WEST FORK	MARTIN CO	51202020501	INW0251_010	FIRST CREEK	2		3					4A	-			+ + +			+ +		
WHITE RIVER, WEST FORK	MARTIN CO	51202020501	INW0251_T1001	INLET TO GREENWOOD LAKE	2	4A	3					4A				 				1 1 1	
WHITE RIVER, WEST FORK	GREENE CO	51202020501	INW0251_T1003	CULPEPPER BRANCH	3	3	3					1	1			 				- 	
WHITE RIVER, WEST FORK	DAVIESS CO	51202020501	INW0251_T1004	FIRST CREEK - UNNAMED TRIBUTARY	2	4A	3					4A									
WHITE RIVER, WEST FORK	GREENE CO	51202020502	INW0252_01	DOANS CREEK	_	2						\bot \bot									
WHITE RIVER, WEST FORK	GREENE CO	51202020502	INW0252_02	DOANS CREEK	_		3		$\bot\bot$	\bot		$\bot\bot$	\perp	$\sqcup \sqcup$		+	\perp	$oxed{oxed}$	\perp		
WHITE RIVER, WEST FORK	GREENE CO	51202020502	INW0252_T1001	BOGARD CREEK	_	2			\rightarrow			 -	_			+					
WHITE RIVER, WEST FORK	GREENE CO	51202020503	INW0253_01	FIRST CREEK	2	4A			+	+		4A 4A	-		-	+	_				
WHITE RIVER, WEST FORK WHITE RIVER, WEST FORK	DAVIESS CO GREENE CO	51202020503 51202020503	INW0253_02 INW0253_03	FIRST CREEK FIRST CREEK	2	4A 4A	3	-+	+	+		4A 4A	-		-	+ + +	+		+		
WHITE RIVER, WEST FORK	GREENE CO	51202020503	INW0253_03	FIRST CREEK-UNNAMED TRIBUTARYS	2	4A	3			+ +		4A	+				+		+ +		
WHITE RIVER, WEST FORK	DAVIESS CO	51202020503	INW0253_T1002	FIRST CREEK - UNNAMED TRIBUTARY	3		3					 "`				1 1 1					
WHITE RIVER, WEST FORK	GREENE CO	51202020503	INW0253_T1003	FIRST CREEK - UNNAMED TRIBUTARY	3	4A	3					4A									
WHITE RIVER, WEST FORK	GREENE CO	51202020504	INW0254_01	WHITE RIVER	2	2 !	5B									5	В				
WHITE RIVER, WEST FORK	GREENE CO	51202020504	INW0254_02	WHITE RIVER	3	3	3														
WHITE RIVER, WEST FORK	GREENE CO	51202020504	INW0254_T1001	WHITE RIVER - UNNAMED TRIBUTARY	_		3		\perp							\bot					
WHITE RIVER, WEST FORK	GREENE CO	51202020504	INW0254_T1002	GILBERT CREEK	_		3		\rightarrow				_			+	_			\longrightarrow	
WHITE RIVER, WEST FORK	GREENE CO	51202020504	INW0254_T1003	NEDIGH DITCH	2	2 4A	3		-			4A	-	F.A.		+			+ +		
WHITE RIVER, WEST FORK WHITE RIVER, WEST FORK	GREENE CO GREENE CO	51202020505 51202020505	INW0255_01 INW0255_T1001	FOURMILE CREEK HALL BRANCH	5A		3		- - 	+ +		4A 4A	+	5A 5A		+ + +	-			- 	
WHITE RIVER, WEST FORK	GREENE CO	51202020505	INW0255_T1001	TIMMONS DITCH	5A	4A	3			1 1		4A	1	5A		+ + +					
WHITE RIVER, WEST FORK	GREENE CO	51202020504	INW0255_T1003	FOURMILE CREEK - UNNAMED TRIBUTARY	3	3	3					+ " +		571		1 1 1					
WHITE RIVER, WEST FORK	GREENE CO	51202020506	INW0256_01	WHITE RIVER	5A	4A !	5B					4A		5A		5	В				
WHITE RIVER, WEST FORK	DAVIESS CO	51202020506	INW0256_T1001	WEAVER DITCH	2	2	3														
WHITE RIVER, WEST FORK	DAVIESS CO	51202020506	INW0256_T1002	VETREES DITCH	_	2	3														
WHITE RIVER, WEST FORK	GREENE CO	51202020506	INW0256_T1003	VERTREES DITCH - UNNAMED TRIBUTARY		3	3		\rightarrow				_			+	_			\longrightarrow	
WHITE RIVER, WEST FORK	DAVIESS CO DAVIESS CO	5120202050060 51202020507	INW0256_T1031 INW0257 01	FIRST CREEK-LAKE GREENWOOD OUTLET SMOTHERS CREEK	3	3	3		+	+		+ +	-		-	+	_				
WHITE RIVER, WEST FORK WHITE RIVER, WEST FORK		51202020507	INW0257_01 INW0257_02	SMOTHERS CREEK	_	3	_		- - 	+ +		+ +	+	\vdash		+ + +	-			- 	
· · · · · · · · · · · · · · · · · · ·	GREENE CO	51202020506	_	SMOTHERS CREEK - UNNAMED TRIBUTARY	_	3	_		+			1 1				+ + +					
WHITE RIVER, WEST FORK		51202020507		KANE DITCH	_	3										1 1 1					
	GREENE CO	51202020506		HAYS DITCH	_	3							1					<u></u> †_			
WHITE RIVER, WEST FORK	GREENE CO	51202020506	INW0257_T1004	EPSOM LATERAL		3															
	DAVIESS CO	51202020507	INW0257_T1005	FINDLEY LATERAL		3			\perp	\perp		\perp		$\sqcup \sqcup \Box$		\bot	$\perp \perp $	$oxed{oxed}$	\bot	\bot	
WHITE RIVER, WEST FORK	GREENE CO	51202020506	INW0257_T1006	SMOTHERS CREEK - UNNAMED TRIBUTARY	_	3							_			+ + + -			-	\rightarrow	
WHITE RIVER, WEST FORK WHITE RIVER, WEST FORK	DAVIESS CO GREENE CO	51202020508 51202020508	INW0258_01 INW0258_T1001	WHITE RIVER WHITE RIVER - UNNAMED TRIBUTARY	_	3	_	\vdash	++	+		++	+	$\vdash\vdash\vdash$		5	В	\vdash	+		
	GREENE CO	51202020508	INW0258_11001 INW0258_T1057	UNNAMED TRIBUTARY OF FOUR MILE CREEK	_	2		\vdash	++	+	_	++	+	 		+ + +	+	+ +	+		
WHITE RIVER, WEST FORK		-1202020000	INW0258_T1057	STATE OF THE CITED	_	3		\vdash		+ +		+ +	+		+	+ + +		 	+	+ + +	
	GREENE CO	51202020601	INW0261 01	BLACK CREEK		3															
	GREENE CO	51202020601	INW0261_02	BLACK CREEK	_	3															
WHITE RIVER, WEST FORK	SULLIVAN CO	51202020601		BLACK CREEK - UNNAMED TRIBUTARY		3															
WHITE RIVER, WEST FORK	GREENE CO	51202020601	INW0261_T1003	BLACK CREEK - UNNAMED TRIBUTARY	_	3			\perp	\perp		\perp		$\sqcup \sqcup \Box$		\bot	$\perp \perp $	$oxed{oxed}$	\bot	\bot	
WHITE RIVER, WEST FORK	SULLIVAN CO	51202020601	INW0261_T1004	BLACK CREEK - UNNAMED TRIBUTARY		3		\vdash	-	+		+	+	$\vdash\vdash\vdash$		+	+	\vdash	+	-+	
	GREENE CO	51202020601	INW0261_T1005	BLACK CREEK - UNNAMED TRIBUTARY	_	3		\vdash		+		+ +	+	\vdash		+	+		+ -		
WHITE RIVER, WEST FORK WHITE RIVER, WEST FORK	GREENE CO GREENE CO	51202020601 51202020601	INW0261_T1006 INW0261_T1007	BLACK CREEK - UNNAMED TRIBUTARY HAMILTON DITCH		3		\vdash	+	+	_	+	+	\vdash	-+	+ + +	+	+ +	+	+ + +	
· · · · · · · · · · · · · · · · · · ·	GREENE CO	51202020603	INW0261_11007	BLACK CREEK-BREWER DITCH		3		\vdash	++-	+ +		+ +	+	5A	_	+ + +	+	 		- 	
WHITE RIVER, WEST FORK		51202020602	INW0262_01	BUCK CREEK		4A		\vdash		+ +		4A	+			 		 		 	
WHITE RIVER, WEST FORK		51202020602	INW0262_02	BUCK CREEK	_	3									1						
WHITE RIVER, WEST FORK	GREENE CO	51202020602	INW0262_03	BEEHUNTER DITCH	3	3	3														
WHITE RIVER, WEST FORK		51202020602		BEEHUNTER DITCH	_	3															
WHITE RIVER, WEST FORK		51202020602		BEEHUNTER DITCH	_	3			$\bot\bot$	\bot		+		$\sqcup \sqcup$		+	\perp	$oxed{oxed}$	\bot		
WHITE RIVER, WEST FORK	GREENE CO	51202020602	INW0262_T1002	WELLS DITCH	3	3	3														

BASIN	COUNTY	HYDROLOGIC UNIT CODE	ASSESSMENT UNIT ID	ASSESSMENT UNIT NAME	/,	SURTICULAR SECTION	\$5 \$5 \$5 \$5 \$5 \$5 \$5 \$5	STATE WAS	STATE STATE OF THE	Joseph Con Control of the Control of				s, let acid	COMMUNICO COMMUNICATION OF THE PROPERTY OF THE	LE STATE OF			CODES PART	# # # # # # # # # #	St. Little Little Control
WHITE RIVER, WEST FORK	GREENE CO	51202020603	INW0263_01	BLACK CREEK	_	3	3							5A							
WHITE RIVER, WEST FORK	GREENE CO	51202020603	INW0263_02	SPENCER CREEK	_	3	3	\vdash		\vdash	\rightarrow			5A				\perp	_		
WHITE RIVER, WEST FORK	GREENE CO	51202020603	INW0263_03	BREWER DITCH	3	3	3	\vdash	\perp	-			+	-+-	-			+			
WHITE RIVER, WEST FORK WHITE RIVER, WEST FORK	SULLIVAN CO	51202020603	INW0263_T1001	SPENCER CREEK BREWER DITCH - UNNAMED TRIBUTARY	3	3	3	-		-	\rightarrow	_	+ +		+			+	_		
WHITE RIVER, WEST FORK	GREENE CO GREENE CO	51202020603 51202020603	INW0263_T1002 INW0263_T1003	BREWER DITCH - UNNAMED TRIBUTARY BREWER DITCH - UNNAMED TRIBUTARY	3	3	3		 	 			+ +		+		-	+	+	 	
WHITE RIVER, WEST FORK	GREENE CO	51202020603	INW0263_T1003	BREWER DITCH - UNNAMED TRIBUTARY	3		3				+		+ +		+			+	+		
WHITE RIVER, WEST FORK	DAVIESS CO	51202020604	INW0264_01	BLACK CREEK	2	4A	3					4A	1 1						1		
WHITE RIVER, WEST FORK	GREENE CO	51202020604	INW0264 T1001	RAMSEY DITCH	3	3	3						1 1								
WHITE RIVER, WEST FORK	GREENE CO	51202020604	INW0264_T1002	CALICO SLASH DITCH	3	3	3														
WHITE RIVER, WEST FORK	KNOX CO	51202020605	INW0265_01	BLACK CREEK	2	4A	3					4A	1 1								
WHITE RIVER, WEST FORK	DAVIESS CO	51202020605	INW0265_T1001	SINGER DITCH	2	4A	3					4A									
WHITE RIVER, WEST FORK	DAVIESS CO	51202020605	INW0265_T1002	HILL DITCH	2	4A	3					4A									
WHITE RIVER, WEST FORK		51202020701	INW0271_01	PRAIRIE CREEK	3	4A	3	\sqcup	\longrightarrow	$\sqcup \bot$	\rightarrow	4A	+	\bot				$\bot\bot$	_		
WHITE RIVER, WEST FORK	_	51202020701	INW0271_02	FLAT CREEK	5A		3	\vdash	-	\vdash	5A	4A	+	-	5A			+	-	+++-	
WHITE RIVER, WEST FORK	DAVIESS CO	51202020701	INW0271_T1001	PRAIRIE CREEK	3		3	\vdash	-+-	\vdash	\dashv	_	+	-+-	+	 		++-	-	 	
WHITE RIVER, WEST FORK	DAVIESS CO DAVIESS CO	51202020701	INW0271_T1002	PRAIRIE CREEK - UNNAMED TRIBUTARY FLAT CREEK	3 5A	3 4A		\vdash		\vdash	5A	4A	+		5A	 	-	+	-	 	
WHITE RIVER, WEST FORK WHITE RIVER, WEST FORK	DAVIESS CO	51202020701 51202020701	INW0271_T1003 INW0271 T1004	FLAT CREEK - UNNAMED TRIBUTARY	3 3			\vdash		\vdash	JA	44	+ +)A	 		++-		 	
WHITE RIVER, WEST FORK	DAVIESS CO	51202020701	INW0271_11004	PRAIRIE CREEK	3	4A		\vdash		 	++	4A	+ +		+		_	+ +		 	
WHITE RIVER, WEST FORK			INW0272_02		3	4A		\vdash	1 1	\vdash	-	4A	+ +	 	1			+ +		 	
WHITE RIVER, WEST FORK	DAVIESS CO	51202020702	INW0272_02A	PRAIRIE CREEK - UNNAMED TRIBUTARY	3	3	3						1 1								
WHITE RIVER, WEST FORK	DAVIESS CO	51202020702	INW0272_02B	PRAIRIE CREEK - UNNAMED TRIBUTARY	3	3	3														
WHITE RIVER, WEST FORK	DAVIESS CO	51202020702	INW0272_02C	PRAIRIE CREEK - UNNAMED TRIBUTARY	3	3	3														
WHITE RIVER, WEST FORK	DAVIESS CO	51202020702	INW0272_02D	PRAIRIE CREEK - UNNAMED TRIBUTARY	3	3	3														
WHITE RIVER, WEST FORK	DAVIESS CO	51202020702	INW0272_T1001	PRAIRIE CREEK - UNNAMED TRIBUTARY	_		3														
WHITE RIVER, WEST FORK	DAVIESS CO	51202020702	INW0272_T1002	PRAIRIE CREEK - UNNAMED TRIBUTARY	3		3	\perp		\perp	\perp								_		
WHITE RIVER, WEST FORK	DAVIESS CO	51202020702	INW0272_T1003	PRAIRIE CREEK - UNNAMED TRIBUTARY	_		3	\vdash	\perp	-			+	-+-	-			+			
WHITE RIVER, WEST FORK	DAVIESS CO	51202020702	INW0272_T1004	PRAIRIE CREEK - UNNAMED TRIBUTARY	3	4A 3	3	-	-	\vdash	\rightarrow	4A	+ +	-	+		-	++-	-		
WHITE RIVER, WEST FORK WHITE RIVER, WEST FORK	DAVIESS CO DAVIESS CO	51202020702 51202020702	INW0272_T1004A INW0272_T1004B	PRAIRIE CREEK - UNNAMED TRIBUTARY PRAIRIE CREEK - UNNAMED TRIBUTARY		3	3				$\overline{}$		+ +		+			+	-	 	
WHITE RIVER, WEST FORK	DAVIESS CO	51202020702	INW0273_01	PRAIRIE CREEK, SOUTH FORK	3	4A	3					4A	1 1						1		
WHITE RIVER, WEST FORK	DAVIESS CO	51202020703	INW0273 02	DRINKEN CREEK	3	4A	3					4A	1 1								
WHITE RIVER, WEST FORK	DAVIESS CO	51202020703	INW0273_T1001	PRAIRIE CREEK - UNNAMED TRIBUTARY	3	3	3														
WHITE RIVER, WEST FORK	DAVIESS CO	51202020703	INW0273_T1002	FOBERTY CREEK	3	3	3														
WHITE RIVER, WEST FORK	DAVIESS CO	51202020704	INW0274_01	PRAIRIE CREEK, NORTH FORK	3	4A	3					4A									
WHITE RIVER, WEST FORK	DAVIESS CO	51202020704	INW0274_T1001	PRAIRIE CREEK -UNNAMED TRIBUTARY	3		3	\vdash		\vdash	\perp		\perp					\perp	_		
WHITE RIVER, WEST FORK	DAVIESS CO	51202020704	INW0274_T1002	PRAIRIE CREEK -UNNAMED TRIBUTARY	3		3	\vdash		\vdash	\rightarrow		+ +		+			+	-		
WHITE RIVER, WEST FORK		51202020704 51202020704	INW0274_T1003 INW0274_T1004	PRAIRIE CREEK - UNNAMED TRIBUTARY PRAIRIE CREEK - UNNAMED TRIBUTARY	3	4A 3	3	-		-	\rightarrow	4A	+ +		+			+	_		
WHITE RIVER, WEST FORK WHITE RIVER, WEST FORK	_	51202020704	-	BARNES BRANCH	3	4A	-				$\overline{}$	4A	+ +		+			+	-	 	
WHITE RIVER, WEST FORK	_	51202020705	_	PRAIRIE CREEK, SOUTH FORK	_	4A					+++	4A	+ +		+		-	+++	-		
WHITE RIVER, WEST FORK		51202020705	-	PRAIRIE CREEK, SOUTH FORK		4A						4A	+ +					+ +		 	
WHITE RIVER, WEST FORK	DAVIESS CO	51202020705		ANTIOCH CREEK	3	4A	3					4A									
WHITE RIVER, WEST FORK	DAVIESS CO	51202020705	INW0275_T1002	EAGEN DITCH	5A	4A	3					4A			5A						
WHITE RIVER, WEST FORK	_	51202020706	INW0276_01	PRAIRIE CREEK, NORTH FORK		4A						4A		5A	5A						
WHITE RIVER, WEST FORK		51202020706	INW0276_02	PRAIRIE CREEK, NORTH FORK	_	4A					_	4A		5A	5A						
WHITE RIVER, WEST FORK		51202020706		PRAIRIE CREEK, NORTH FORK - UNNAMED TRIBUTARY	_	4A		\vdash	-	$\vdash \vdash$	_	4A	+	-	5A			5/	4	+++-	
WHITE RIVER, WEST FORK	_	51202020706	_	PRAIRIE CREEK, NORTH FORK - UNNAMED TRIBUTARY	_	4A		\vdash		\vdash		4A	+		+			+			
WHITE RIVER, WEST FORK WHITE RIVER, WEST FORK	_	51202020706 51202020706	INW0276_T1003 INW0276_T1004	PRAIRIE CREEK, NORTH FORK - UNNAMED TRIBUTARY PRAIRIE CREEK, NORTH FORK - UNNAMED TRIBUTARY	_	4A 3		\vdash		\vdash	+	4A	+		+		_	+	-	+ + + + -	
WHITE RIVER, WEST FORK		51202020707	INW0276_11004	PRAIRIE CREEK	_	4A			 	 		4A	+ +	5A	+		-	+	+	 	
WHITE RIVER, WEST FORK		51202020707	INW0277_01 INW0277_01A	PRAIRIE CREEK - UNNAMED TRIBUTARY	_	3 3		\vdash	 	\vdash	\dashv	70	+		+	 	_	+	+	 	
WHITE RIVER, WEST FORK	_	51202020707	INW0277_T1001	PRAIRIE CREEK - UNNAMED TRIBUTARY	_	4A		\vdash	1 1	\vdash	++	4A	+ +	 	1			+ +		 	
WHITE RIVER, WEST FORK		51202020707	INW0277_T1002	PRAIRIE CREEK - UNNAMED TRIBUTARY	_	4A						4A	1 1								
WHITE RIVER, WEST FORK	DAVIESS CO	51202020707	INW0277_T1003	PRAIRIE CREEK - UNNAMED TRIBUTARY	2	4A	3					4A									
WHITE RIVER, WEST FORK		51202020707	INW0277_T1004	HAWES DITCH	_	2				$oxed{\Box}$											
WHITE RIVER, WEST FORK		51202020801	INW0281_01	POLLARD DITCH	_	3		\sqcup	\bot	$\sqcup \bot$	\rightarrow		\bot	\bot				$\bot\bot$	_		
WHITE RIVER, WEST FORK		51202020801	INW0281_02	POLLARD DITCH	_	3		\vdash	-	\vdash	\dashv		+	-+-	+			+	-	 	
WHITE RIVER, WEST FORK		51202020801		POLLARD DITCH - UNNAMED TRIBUTARY	_	3		\vdash	-+-	\vdash	\dashv	_	+	-+-	+	 		++-	-	 	
WHITE RIVER, WEST FORK WHITE RIVER, WEST FORK	_	51202020801 5120202080020	INW0281_T1002 INW0282 00	POLLARD DITCH - UNNAMED TRIBUTARY BARNES CREEK AND OTHER TRIBUTARYS	_	3 4A		\vdash		\vdash	++	4A	+ +	 	+	 	-	+	+	 	
WHITE RIVER, WEST FORK		5120202080020	INW0282_00	INDIAN CREEK	_	3		\vdash		\vdash		77.	+ +	- - -	+			++-		 	
WHITE RIVER, WEST FORK		51202020802	INW0282_01A	INDIAN CREEK - UNNAMED TRIBUTARY	_	3		\vdash			\dashv		+ +					+ +		 	
WHITE RIVER, WEST FORK		51202020802	INW0282_01B	INDIAN CREEK - UNNAMED TRIBUTARY	_	3							1 1								
WHITE RIVER, WEST FORK	DAVIESS CO	51202020802	INW0282_01C	INDIAN CREEK - UNNAMED TRIBUTARY	3	3	3														

BASIN	COUNTY	HYDROLOGIC UNIT CODE	ASSESSMENT UNIT ID	ASSESSMENT UNIT NAME	/	Sugaria de Co	St. JS. St. St. St. St. St. St. St. St. St. S	Self Mari	Surface School	A CONTRACTOR OF THE PROPERTY O	d distriction		get 12 get	is an area of	Conner of the Co		Se Les Les		durici ci	3/2K/	** \$\frac{1}{2} \frac{1}{2}	ST LEWIST LINE OF STREET
· · · · · · · · · · · · · · · · · · ·	KNOX CO	51202020802	INW0282_T1001	MARSH DITCH	_	3	3					\bot	\perp	\perp				\perp				
WHITE RIVER, WEST FORK WHITE RIVER, WEST FORK	DAVIESS CO	51202020802	INW0282_T1001A	MARSH DITCH - UNNAMED TRIBUTARY	3	3	3			+			+ +		-			+ +				
WHITE RIVER, WEST FORK	DAVIESS CO DAVIESS CO	51202020802 51202020802	INW0282_T1001B INW0282_T1001C	MARSH DITCH - UNNAMED TRIBUTARY MARSH DITCH - UNNAMED TRIBUTARY		-	3		- - -	+		+ +	+ +	-	-	1 1		+ +				
WHITE RIVER, WEST FORK	DAVIESS CO	51202020802	INW0282_T1001D	MARSH DITCH - UNNAMED TRIBUTARY	3		3					1 1	+ +		1	1 1 1		1 1				
WHITE RIVER, WEST FORK	KNOX CO	51202020802	INW0282_T1002	MILLER DITCH	2	3	3															
WHITE RIVER, WEST FORK	DAVIESS CO	51202020802	INW0282_T1002A	MILLER DITCH - UNNAMED TRIBUTARY	3	3	3															
WHITE RIVER, WEST FORK	DAVIESS CO	51202020803	INW0283_01	WHITE RIVER	5A	4A .	5B					4A		5A			5B					
WHITE RIVER, WEST FORK	KNOX CO	51202020803	INW0283_02	WHITE RIVER	2		5B			\vdash		4A	\perp		_		5B	\perp				
WHITE RIVER, WEST FORK	DAVIESS CO	51202020803	INW0283_02A	WHITE RIVER - UNNAMED TRIBUTARY	3	3	3	\vdash	+	+		+ +	+					+ +				
WHITE RIVER, WEST FORK WHITE RIVER, WEST FORK	KNOX CO DAVIESS CO	51202020803 51202020803	INW0283_T1001 INW0283_T1002	POLLARD DITCH SMOTHERS CREEK	2	3	3			+		+ +	+		-			+ +				
WHITE RIVER, WEST FORK	KNOX CO	51202020804	INW0285_11002	WHITE RIVER	_	4A	5B		+++	+		4A		5A	-		5B	+ +		-		
WHITE RIVER, WEST FORK	KNOX CO	51202020804	INW0284_T1001	BENS CREEK	2	3	3					1771		5/1			35					
WHITE RIVER, WEST FORK	DAVIESS CO	5120202080050	INW0285_T1050	SOUTH FORK PRAIRIE CREEK	3	4A	3			+		4A	1 1					\top			- - - 	
WHITE RIVER, WEST FORK	DAVIESS CO	51202020901	INW0291_01	VEALE CREEK	2	4A	3					4A										
WHITE RIVER, WEST FORK	DAVIESS CO	51202020901	INW0291_T1001	VEALE CREEK - UNNAMED TRIBUTARY	3	3						$\perp \top$	\perp									
WHITE RIVER, WEST FORK	DAVIESS CO	51202020901	INW0291_T1002	VEALE CREEK - UNNAMED TRIBUTARY	_	3		$\sqcup \bot$	$\bot\bot$	\vdash		\bot	\bot	$\bot\bot$		+		+	-		\bot	
WHITE RIVER, WEST FORK	DAVIESS CO	51202020901	INW0291_T1003	HURRICANE BRANCH	_	3	•		+	\perp		 -				+		+ +				
WHITE RIVER, WEST FORK	DAVIESS CO	51202020902	INW0292_01	VEALE CREEK	3	4A	_			+ +		4A	-		-	+ + +		+ +				
WHITE RIVER, WEST FORK WHITE RIVER, WEST FORK	DAVIESS CO DAVIESS CO	51202020902 51202020902	INW0292_T1001 INW0292_T1002	VEALE CREEK - UNNAMED TRIBUTARY VEALE CREEK - UNNAMED TRIBUTARY	3		3	\vdash		+	_	+ +	+		-	+ + +		+				
WHITE RIVER, WEST FORK	DAVIESS CO	51202020902	INW0292_T1002	VEALE CREEK - UNNAMED TRIBUTARY VEALE CREEK - UNNAMED TRIBUTARY	3		3			+ +		+ +	+ +	++		+ + +		+ +				
WHITE RIVER, WEST FORK	DAVIESS CO	5120202090010	INW0293 01	WHITE RIVER			5B 3							5A		1 1 1	5B					
WHITE RIVER, WEST FORK	DAVIESS CO	51202020903	INW0293_T1001	HAWKINS CREEK	5A	4A	3				5A	4A		5A								
WHITE RIVER, WEST FORK	DAVIESS CO	51202020903	INW0293_T1002	HAWKINS CREEK - UNNAMED TRIBUTARY	3	3	3															
WHITE RIVER, WEST FORK	DAVIESS CO	51202020903	INW0293_T1003	PATRICK DITCH			3															
WHITE RIVER, WEST FORK	KNOX CO	51202020904	INW0294_01	ROBERSON DITCH	3		3		\bot			4A										
WHITE RIVER, WEST FORK	KNOX CO	51202020904	_	FLAT CREEK	3		3		+	-		4A			_	+		+ +				
WHITE RIVER, WEST FORK	KNOX CO	5120202090050	INW0295_00	ROBERSON DITCH WITH INDIAN AND FLAT CREEK TRIBUTARIES	2	4A 4A	3		-	+	_	4A 4A			-	+ + +		+ +				
WHITE RIVER, WEST FORK WHITE RIVER, WEST FORK	KNOX CO	51202020905 51202020905	INW0295_01 INW0295_T1001	KESSINGER DITCH KESSINGER DITCH - UNNAMED TRIBUTARY	5A		3		- - -	+ +	5A				-	+ + +		+ +	5A	-		
WHITE RIVER, WEST FORK	KNOX CO	51202020906	INW0295_11001	POND CREEK	2	4A	3				- JA	4A	1 1		1			1 1	37.			
WHITE RIVER, WEST FORK	KNOX CO	51202020906	INW0296_T1001	OPOSSUM BRANCH	2	4A	3					4A										
WHITE RIVER, WEST FORK	KNOX CO	51202020906	INW0296_T1002	FRICK DITCH	2	2	3															
WHITE RIVER, WEST FORK	KNOX CO	51202020907	INW0297_01	WHITE RIVER	5A	2	5B							5A			5B					
WHITE RIVER, WEST FORK	DAVIESS CO	51202020907	INW0297_02	WHITE RIVER	_		5B		\bot					5A			5B					
WHITE RIVER, WEST FORK			INW0297_T1001		2		3		+	-					_	+		+ +				
WHITE RIVER, WEST FORK WHITE RIVER, WEST FORK	DAVIESS CO	51202020907	INW0297_T1002 INW0297_T1039	JACKSON POND - UNNAMED TRIBUTARY	3	3	3			+ +		+ +	-		-	+ + +		+ +				
WHITE RIVER, WEST FORK			INW0297_11039		_	2	-		- - -	+ +		+ +			-	+ + +		+ +		-		
WHITE RIVER, WEST FORK	DAVIESS CO	5120202090070	_	KESSINGER DITCH	_	4A				1 1		4A				+ + +		1 1				
WHITE RIVER, WEST FORK		51202021001	INW02A1 01	WHITE RIVER	_	4A						4A		5A		1 1 1	5B					
WHITE RIVER, WEST FORK	KNOX CO	51202021001	INW02A1_01A	WHITE RIVER - UNNAMED TRIBUTARY	3	3	3															
WHITE RIVER, WEST FORK	PIKE CO	51202021001	INW02A1_T1001	WHITE RIVER - UNNAMED TRIBUTARY	3	3	3															
	PIKE CO	51202021001	INW02A1_T1002	PRIDES CREEK	_	2			\perp	\perp		\perp	\bot	-		+		\perp	-		\bot	
· · · · · · · · · · · · · · · · · · ·	KNOX CO	5120202100020	INW02A1_T1003	PRIDES CREEK - UNNAMED TRIBUTARY	_	2		\vdash	+	\vdash		++	+	++		+		+	-			
	PIKE CO	51202021001	INW02A1_T1004	PRIDES CREEK	_	3		\vdash	+	+		+	+	+	-	+ + +		+	-+	-+	- 	
· · · · · · · · · · · · · · · · · · ·	PIKE CO PIKE CO	51202021001 51202021001	INW02A1_T1005 INW02A1_T1006	PRIDES CREEK - UNNAMED TRIBUTARY PRIDES CREEK - UNNAMED TRIBUTARY	_	3		\vdash	++-	+	-	+ +	+ +	- - 	\dashv	+ + +	-	+	++	-+	 	
	KNOX CO	51202021001	INW02A1_11000	WILSON CREEK	_	2		\vdash	++-	+ +	_	+ +	+ +	- - 	\dashv	+ + +	_	+	\dashv	-	- 	
WHITE RIVER, WEST FORK		51202021002	INW02A2_01	WILSON CREEK - UNNAMED TRIBUTARY	_	3		\vdash		+	-	+ +	+ +	- - 	_	 	-	+		-+	 	
	KNOX CO	51202021002	INW02A2_T1002	MCCOY CREEK	_	2																
WHITE RIVER, WEST FORK	PIKE CO	51202021002	INW02A2_T1003	WILSON CREEK - UNNAMED TRIBUTARY	3	3	3															
· · · · · · · · · · · · · · · · · · ·	PIKE CO	51202021001	INW02A2_T1058	PRIDES CREEK	_	2				\Box		$\perp \perp$	\bot \bot	$\perp \perp \perp$				$\perp \perp$				
	KNOX CO	51202021001	INW02A3_01	WHITE RIVER	_	4A :		\vdash	+	\vdash		4A	+	5A		+	5B	+	-			
	PIKE CO	51202021003	INW02A3_T1001	WHITE RIVER - UNNAMED TRIBUTARY	_	2		\vdash	-	\vdash		+	+	+	_	+		+	-			
WHITE RIVER, WEST FORK WHITE RIVER, WEST FORK	PIKE CO KNOX CO	51202021003 51202021003	INW02A3_T1001A INW02A3_T1002	WHITE RIVER - UNNAMED TRIBUTARY WHITE RIVER - UNNAMED TRIBUTARY	_	2		\vdash	++	+		+	+	++	-	+		+	-+		- 	
· · · · · · · · · · · · · · · · · · ·	KNOX CO	51202021003	INW02A3_T1002 INW02A3_T1002A	WHITE RIVER - UNNAMED TRIBUTARY WHITE RIVER - UNNAMED TRIBUTARY	_	3		\vdash	++-	+	+	+ +	+	++	+	+ + +	-	++	++		+++	
WHITE RIVER, WEST FORK		51202021003	INW02A3_T1002A	BUCKHORN CREEK	_	3		\vdash	++	+	_	+ +	+	++	+	+ + +	-	+	\dashv	\dashv	- 	
WHITE RIVER, WEST FORK		51202021003	INW02A3_T1004	BRUSH CREEK	_	2				+		1	+ +					\dagger				
WHITE RIVER, WEST FORK		51202021003	INW02A3_T1005	WHITE RIVER - UNNAMED TRIBUTARY	_	2																
WHITE RIVER, WEST FORK	PIKE CO	5120202100060	INW02A4_01	HARBIN CREEK	_	4A						4A										
WHITE RIVER, WEST FORK		51202021004		HARBIN CREEK - UNNAMED TRIBUTARY	_	3			\perp			\bot	\perp	\perp		\bot		\bot			\bot	
WHITE RIVER, WEST FORK	PIKE CO	51202021004	INW02A4_01B	HARBIN CREEK - UNNAMED TRIBUTARY	3	3	3															

BASIN	C	OUNTY HYDROLOGIC L	NIT CODE ASSESSMEI	NT UNIT ID	ASSESSMENT UNIT NAME	/	polyric lift	JSE RESTORED	St John St Joh	A SIGN SIGN	SON CHO					ang die	Contraction of the second seco		ISSUE GEO GEO GEO GEO GEO GEO GEO GEO GEO GE			COE SAIN	r sistin		EN SELECTION SEL
WHITE RIVER, WEST		51202021004	INW02A4_03		HARBIN CREEK - UNNAMED TRIBUTARY	3	3	3					\perp		\perp	\perp		+							_
WHITE RIVER, WEST					CONGER CREEK	3		3				_	+ + +	4A	\vdash	+++			-			-			+
WHITE RIVER, WEST		51202021004 51202021004	INW02A4_T3 INW02A4_T3		LITTLE CONGER CREEK CONGER CREEK	2		3					+ + +	4A		+++		+ +							
WHITE RIVER, WEST			INW02A4_T		CONGER CREEK - UNNAMED TRIBUTARY	3		3						-				1 1							
WHITE RIVER, WEST	T FORK GIBSON	CO 5120202100060	INW02A4_T	1003	HARBIN CREEK - UNNAMED TRIBUTARY	2	4A	3					1 4	4A											
WHITE RIVER, WEST			INW02A5_03		UPPER RIVER DESHEE	2		3																	
WHITE RIVER, WEST			INW02A5_02		UPPER RIVER DESHEE	2		3										+							
WHITE RIVER, WEST			INW02A5_03		UPPER RIVER DESHEE	3		3				_	+	_	\vdash	+		+				_			
WHITE RIVER, WEST			INW02A5_T2		UPPER RIVER DESHEE - UNNAMED TRIBUTARY WILLIAMS DITCH	2		3				+	+ +	-		+		+ +				_			
WHITE RIVER, WEST			INW02A5_T		MUDDY RUN	2		3					+ +			1 1		1 1							
WHITE RIVER, WEST			INW02A6_03		WHITE RIVER	3		3																	
WHITE RIVER, WEST	T FORK KNOX C	51202021006	INW02A6_03	lA.	WHITE RIVER - UNNAMED TRIBUTARY	3	3	3																	
WHITE RIVER, WEST			INW02A6_03		WHITE RIVER - UNNAMED TRIBUTARY	3		3		Ш			\bot			$\perp \perp \downarrow$		\bot	\Box						
WHITE RIVER, WEST			INW02A6_02		WHITE RIVER	2				$\vdash \vdash$			+++	4A	\vdash	+		++	5B		+	_	\square		+
WHITE RIVER, WEST			INW02A6_02 INW02A6_02		WHITE RIVER - UNNAMED TRIBUTARY WHITE RIVER - UNNAMED TRIBUTARY	3		3		\vdash		-	+	-	\vdash	+		++	\dashv		+	+-	 	+	+ + +
WHITE RIVER, WEST			INW02A6_02		WHITE RIVER - UNNAMED TRIBUTARY	_	3	-					+ +			+++		+ +							
WHITE RIVER, WEST			INW02A6 03		WHITE RIVER	2							1 4	4A					5B						
WHITE RIVER, WEST			INW02A6_T		WHITE RIVER - UNNAMED TRIBUTARY	3	3	3																	
WHITE RIVER, WEST	T FORK GIBSON	CO 51202021006	INW02A6_T	1002	ROBB CREEK	2	2	3																	
WHITE RIVER, WEST			INW02A6_T		ROB CREEK - UNNAMED TRIBUTARY	2		3																	
WHITE RIVER, WEST			INW02A7_0:		WHITE RIVER	_		5B								5A	5A		5B						
WHITE RIVER, WEST			INW02A7_03		WHITE RIVER - UNNAMED TRIBUTARY	3		3					+ +		-	-		+				-			
WHITE RIVER, WEST			INW02A7_03 INW02A7_03		WHITE RIVER - UNNAMED TRIBUTARY WHITE RIVER - UNNAMED TRIBUTARY	3		3					+ +			+++		+ +							
WHITE RIVER, WEST			INW02A7_0		BROWN DITCH	_		3				+	+ +	+		+ +		+ +				+			
WHITE RIVER, WEST					LEMON, LAKE	3		2																	
WHITE RIVER, WEST	T FORK DAVIESS	CO 5120202080010	INW02P1045	_00	PRAIRIE CREEK RESERVOIR NO. A-4-1 (FISHER DAM)	3	4A	3					4	4A											
WHITE RIVER, WEST				_	PRAIRIE CREEK RESERVOIR NO. B-3-2 (PRICE DAM)	3		3																	
WHITE RIVER, WEST					GREENWOOD LAKE	3		3 3								_									
WHITE RIVER, WEST				_	AMAZON LAKE BEAN BLOSSOM LAKE	3		3				_	+ +	_	\vdash	+++			-			-			
WHITE RIVER, WEST				_	BEAR CREEK LAKE	3		3				-	+			+++		+ +							
WHITE RIVER, WEST					BEECHWOOD LAKE	3		3																	
WHITE RIVER, WEST					BOAT LAKE	3	3	3																	
WHITE RIVER, WEST	T FORK KNOX C	5120202100120	INW02P1070	_00	CLAYPOOL POND	3	3	3																	
WHITE RIVER, WEST					CLEAR POND	3		3																	
WHITE RIVER, WEST					COTTONS LITTLE PINE LAKE	3		3				_	+	_	\vdash	+		+				_			
WHITE RIVER, WEST					COUNTY LINE LAKE CRESTVIEW LAKE	_	3					+	+ +	-		+		+ +				_			
WHITE RIVER, WEST					EGENOLF LAKE	_	3					+	+ +	+		+ +		+ +				+			
WHITE RIVER, WEST				_	FARM POND	_	3																		
WHITE RIVER, WEST					GALLA HUE VALLEY LAKE		3																		
WHITE RIVER, WEST					GREYBROOK LAKE	_	3			\sqcup			+		$\perp \perp$	\dashv		+	\dashv		+	_	 		+
WHITE RIVER, WEST					GRIFFY RESERVOIR HAPPY LANDING LAKE	_	3			$\vdash\vdash$		_	+	-	+	+	5B	+	\dashv	_	+	-	 	 	+
WHITE RIVER, WEST					HARMONS LAKE	_	3			\vdash		+	+ +	-	+ +	++	-	+	+ +		+ +	-	 		+
WHITE RIVER, WEST				_	INDIAN POND	_	3					\dashv	+ +	+	 	++		+ +	+ +		+ +	+	 		1
WHITE RIVER, WEST					PRAIRIE CREEK RESERVOIR NO. B-3-1 (MONTGOMERY DAM)	_	3																		
WHITE RIVER, WEST				_	LASALLE, LAKE	_	3																		
WHITE RIVER, WEST				_	LAZY LAKE	_	3			Ш			$+$ \top		$\perp T$	\bot		+ I	\bot		$+ \mathbb{T}$				
WHITE RIVER, WEST					LITTLE FOX LAKE	_	3	_		$\vdash \vdash$			+		\vdash	+		++	\dashv		+	_	\square		+
WHITE RIVER, WEST					LONG POND LONG POND	_	3			\vdash		-	+	-	++	+		++	\dashv	_	++	-	 	 	+ + +
WHITE RIVER, WEST					LONG POND (HILLENBRAND)	_	3					+	+	+	++	+	_	++	\dashv	_	++	+	 		+ +
WHITE RIVER, WEST					LUTHERAN HILLS LAKE	_	3			H		-	+ +	+	 	++		+ +	+ +			+			+
WHITE RIVER, WEST					MELTON POND	_	3						1 +							†					
WHITE RIVER, WEST				_	MORE LAKE	_	3																		
WHITE RIVER, WEST				_	MOSES LAKE	_	3			Ш			\bot		\Box	\bot		\bot	\bot						
WHITE RIVER, WEST					NARROW LAKE	_	3			\vdash	\vdash		+	-	\vdash	+		++	\dashv		+	_		+	
WHITE RIVER, WEST					OBERLIN LAKE PRIDES CREEK LAKE	_	3			\vdash		-	++	-	\vdash	+		++	\dashv		+	+-	 	+	+ -
WHITE RIVER, WEST				_	RESERVOIR NUMBER 29	_	3			$\vdash \vdash$		_	+ +	_	 	+	_	+	\dashv		+	+	 	 	+ +
	T FORK GREENE			_	RESERVOIR NUMBER 26	_	3					\neg	+ +	\neg				+	\dashv						1

BASIN	COUNTY	HYDROLOGIC UNIT CODE	ASSESSMENT UNIT ID	ASSESSMENT UNIT NAME	\sum_ks	Junit Lege	St. John John John John John John John John	Suprod Line to	a Superi	Ser Contract	Seldt Gee	FR DOXII	8 (j. j.)	RECONSTITUTE OF THE PROPERTY O	and mer	aldici de	Sandaring Selifed	A ST ST ST	A SE SE SE SE SE SE SE SE SE SE SE SE SE			2011/2	in les lines of	S. Ledge de de	Soluted
WHITE RIVER, WEST FORK		5120202010010	INW02P1100_00	SMITH LAKE		3	3																		
	DAVIESS CO	5120202080080 5120202060010	INW02P1101_00	SWAN POND T LAKE		3	3	\vdash	_	+++	_		-		+ +			_	+		-	-			_
WHITE RIVER, WEST FORK WHITE RIVER, WEST FORK	SULLIVAN CO OWEN CO	5120202060010	INW02P1102_00 INW02P1103 00	THOMAS LAKE			3		-	+++		-	+		+ +				+++			-			
WHITE RIVER, WEST FORK		5120202020040	INW02P1104_00	TIMBER RIDGE LAKE		3									1 1										
WHITE RIVER, WEST FORK	MONROE CO	5120202010070	INW02P1105_00	UNIVERSITY LAKE	_	3	_																		
WHITE RIVER, WEST FORK	DAVIESS CO	5120202090070	INW02P1106_00	WONDER POND		3 :	_	\vdash	_	\perp				_					\perp						
WHITE RIVER, WEST FORK WHITE RIVER, WEST FORK	BROWN CO DAVIESS CO	5120202010010 5120202080050	INW02P1107_00 INW02P1108 00	WOODLAND LAKE PRAIRIE CREEK RESERVOIR NO. B-2-1 (CROPP DAM)		3		\vdash		+		-	+		+ +			+	+++		-	-			
WHITE RIVER, WEST FORK	DAVIESS CO	5120202080030	INW02P1108_00	PRAIRIE CREEK RESERVOIR NO. B-2-1 (CROFF DAIN) PRAIRIE CREEK RESERVOIR NO. B-4-7 (O'CONNER DAM)		3 :				++					1 1				++						+
WHITE RIVER, WEST FORK	SULLIVAN CO	5120202060010	INW02P1110_00	GAMBILL LAKE		3																			
WHITE RIVER, WEST FORK	GREENE CO	5120202060010	INW02P1111_00	ROUND LAKE			3																		
WHITE RIVER, WEST FORK	SULLIVAN CO	5120202060010	INW02P1112_00	DOWNING LAKE		3 :		\vdash	_				+	_	+				+						
WHITE RIVER, WEST FORK WHITE RIVER, WEST FORK	SULLIVAN CO SULLIVAN CO	5120202060010 5120202060010	INW02P1113_00 INW02P1114_00	LOW LAKE EDDS LAKE		3	3	\vdash	_	+ +			+ +	-	+ +				+		+++				
WHITE RIVER, WEST FORK	GREENE CO	5120202060010	INW02P1114_00	AIRLINE LAKE			3	 	\dashv	++	-+		+ +	\dashv	++			++-	+ +	-+	++		- 		+
WHITE RIVER, WEST FORK	GREENE CO	5120202060010	INW02P1116_00	CHAPEL LAKE		3	3		丄																
WHITE RIVER, WEST FORK	GREENE CO	5120202060010	INW02P1117_00	RICHARDS LAKE	_	3	3																		
WHITE RIVER, WEST FORK	GREENE CO	5120202060010	INW02P1118_00	WAMPLER LAKE		3 :	3	\vdash	_				+	_	+				+						
WHITE RIVER, WEST FORK WHITE RIVER, WEST FORK	GREENE CO GREENE CO	5120202060010 5120202060010	INW02P1119_00 INW02P1120_00	SCOTT LAKE GOODMAN LAKE		3		\vdash	_	+ +			+ +	-	+ +				+						
WHITE RIVER, WEST FORK	GREENE CO	5120202060010	INW02P1121_00	STAR LAKE		3 :			_	+ +					1 1				+ +						
WHITE RIVER, WEST FORK	GREENE CO	5120202060020	INW02P1122_00	TRIMBLE LAKE		3																			
WHITE RIVER, WEST FORK	GREENE CO	5120202060020	INW02P1123_00	CORKY LAKE		3	_												\perp						
WHITE RIVER, WEST FORK	SULLIVAN CO	5120202060010	INW02P1124_00	SMELDLEY LAKE		3 :	_		_	+			+		+										
WHITE RIVER, WEST FORK WHITE RIVER, WEST FORK	SULLIVAN CO SULLIVAN CO	5120202060010 5120202060020	INW02P1125_00 INW02P1126 00	LYNN LAKE MOTORBOAT LAKE		3		\vdash	-	+			+ +	-	+ +				+			-			
WHITE RIVER, WEST FORK	SULLIVAN CO	5120202060020	INW02F1120_00	TWIN LAKE		3 :	_		_	+ +									+ +						
WHITE RIVER, WEST FORK		5120202060020	INW02P1128_00	BENEFIEL LAKE		3	_												1 1						
WHITE RIVER, WEST FORK	GREENE CO	5120202040050	INW02P1129_00	JACKSON LAKE	_	3																			
WHITE RIVER, WEST FORK	KNOX CO	5120202100040	INW02P1130_00	HALFMOON POND	_	3 :		\vdash	_	+					 				+						
WHITE RIVER, WEST FORK WHITE RIVER, WEST FORK	GIBSON CO DAVIESS CO	5120202100060 5120202080020	INW02P1131_00 INW02P1132_00	STURGEON LAKE PRAIRIE CREEK RESERVOIR NO. A-2-1 (SWARTZENTRUBER)		3 :	3	\vdash		+		-	+		+ +			+	+++		-	-			
WHITE RIVER, WEST FORK	DAVIESS CO	5120202080020	INW02F1132_00	PRAIRIE CREEK RESERVOIR NO. A-2-1 (GWARTZENTROBER)		3 :	_			++					1 1				++						+
WHITE RIVER, WEST FORK	DAVIESS CO	5120202080020	INW02P1134_00	PRAIRIE CREEK RESERVOIR NO. A-3-2 (VEST)	3	3	3																		
WHITE RIVER, WEST FORK	DAVIESS CO	5120202080020	INW02P1135_00	PRAIRIE CREEK RESERVOIR NO. A-2-3 (GRABER-MILLER)		3	_												\perp						
WHITE RIVER, WEST FORK	DAVIESS CO	5120202080020	INW02P1136_00	PRAIRIE CREEK RESERVOIR NO A-2-2 (KNOPP)			3	\vdash	_	+		_	+		+					_		_			
WHITE RIVER, WEST FORK WHITE RIVER, WEST FORK	GREENE CO GREENE CO	5120202050070 5120202050030	INW02P1137_00 INW02P1138 00	DAV-MAR LAKE JACK WOODWARD LAKE		3 3	3	\vdash	_	+ +			+ +	-	+ +				+						
WHITE RIVER, WEST FORK	GREENE CO	5120202040060	INW02P1139_00	GINGERICH LAKE	-		3		_	+ +					1 1				+ +						
WHITE RIVER, WEST FORK	GREENE CO	5120202010020	INW02P1140_00	S.A. INC. LAKE	3	3	3																		
WHITE RIVER, WEST FORK	BROWN CO	5120202010030	INW02P1141_00	GARTNER (SHADEY OAKS) LAKE		3 :																			
WHITE RIVER, WEST FORK	BROWN CO	5120202010030 5120202020020	INW02P1142_00	EDWARD D. LEWIS LAKE HUNGRY ACRES (SASEK) LAKE		3		\vdash	+	+		-	++	_	++	\perp		+	+	+	+	_			
	BROWN CO OWEN CO	5120202020020	INW02P1143_00 INW02P1144_00	LOCUST LAKE (NAANS BRANCH DAM)		3 3	_	\vdash	+	++	-+	+	+	_	++	+		++-	+	+	+++	+	 		+
	OWEN CO	5120202020050	INW02P1145_00	WAGNER (GABOVITCH) LAKE		3																			
WHITE RIVER, WEST FORK		5120202020030	INW02P1146_00	BUCK (BASS HAVEN) LAKE		3	_		\Box																
	GREENE CO	5120202040030	INW02P1147_00	HIDDEN LAKE		3 :	_	\vdash	_	+		_	+		+			+	+	_	\perp	_	$\overline{}$		
WHITE RIVER, WEST FORK WHITE RIVER, WEST FORK		5120202030020 5120202030020	INW02P1148_00 INW02P1149 00	BEAVER DAM LAKE MONON RESERVOIR		3	_	\vdash	+	+	+	+	+	+	++		\vdash	+	+	+	+	+	+ + +		
WHITE RIVER, WEST FORK		5120202060060	INW02P1149_00	SINGER DITCH (HAWTHORNE MINE DAM) LAKE		3 :	_	 	\dashv	++	_	-	+ +		++			+ +	+ +	+	++		 		+ 1
WHITE RIVER, WEST FORK		5120202060010	INW02P1151_00	CLEAR LAKE		3	_																		
WHITE RIVER, WEST FORK		5120202060020	INW02P1152_00	SHAKE 1		3																			
WHITE RIVER, WEST FORK		5120202060020	INW02P1153_00	SHAKE 2	_	3 :	_	\vdash	\perp	+			+	_	+			+	+	\perp		_			
	GREENE CO SULLIVAN CO	5120202060020 5120202060020	INW02P1154_00 INW02P1155 00	TODD LAKE REDBUD LAKE		3	_	\vdash	+	+	+	+	+	+	++	+	\vdash	+	+	+	+	+	++++		+
	GREENE CO	5120202060060	INW02F1155_00	FRANK LAKE		3 :	_		\dashv	+ +		_	+ +	\dashv	++	+		+ +	+ +	-	+	_	 		+
WHITE RIVER, WEST FORK	SULLIVAN CO	5120202060010	INW02P1157_00	LONNIE LAKE	_	3	_		丄																
	GREENE CO	5120202030020	INW02P1158_00	MIDLAND LAKE		3	_	oxdot	$\Box \Box$				$\perp T$		$\perp \top$										
	SULLIVAN CO	5120202060020	INW02P1159_00	SOUTH LAKE		3 :	_	\vdash	\perp	+		_	+		+			+	+	-	\perp	_	$\overline{}$		\perp
WHITE RIVER, WEST FORK WHITE RIVER, WEST FORK	GREENE CO SULLIVAN CO	5120202060020 5120202060020	INW02P1160_00 INW02P1161 00	GRAVEYARD LAKE HALE LAKE		3	_	\vdash	+	+	-+	+	+ +	-	+			++-	+	-	+	+	 		+
	GREENE CO	5120202060020	INW02P1162_00	MAYFIELD LAKE		3 :	_	\vdash	\dashv	++	$\neg \vdash$	\dashv	+ +	\top					+ +	\dashv		-	 		
	SULLIVAN CO	5120202060010	INW02P1163_00	WILLOW LAKE	_	3	_																		
	BOONE CO	51202030101	INW0311_01	EDLIN DITCH		4A :	_	\Box		$\perp \Box$			4A		$\perp T$										
WHITE RIVER, WEST FORK			INW0311_T1001		3	3 :	3																		

BASIN	COUNTY	HYDROLOGIC UNIT CODE	ASSESSMENT UNIT ID		₽ ^C		tet sig	A PLANTER	September Children Children	Solid Solid	% 4% E		cyandr , transia	ne ne de la como de la	COMMUNICO CONTRACTOR OF THE PROPERTY OF THE PR				CORE PART	A SECOLO	St. L.
	BOONE CO	5120203010030	INW0311_T1002	GRASSY BRANCH		4A 2	!		\perp		4A			+	_	+					
WHITE RIVER, WEST FORK	HENDRICKS CO	51202030102	INW0312_01	BIG WALNUT CREEK, EAST FORK		4A 2		_		_	4A	-	_	+	-		+ +		-		
WHITE RIVER, WEST FORK WHITE RIVER, WEST FORK	HENDRICKS CO HENDRICKS CO	51202030102 51202030103	_	BIG WALNUT CREEK, MIDDLE FORK RAMP RUN		3 2								+ +	-		+ +				
WHITE RIVER, WEST FORK	HENDRICKS CO	51202030103	INW0313_01 INW0313_T1001	RAMP RUN - UNNAMED TRIBUTARY		3 2			- 	+		 		+ +	-	 					
WHITE RIVER, WEST FORK	HENDRICKS CO	5120203010080	INW0313_T1001	HUNT CREEK		3 2		_		+		 	_	+ +	+		+ +		+		
WHITE RIVER, WEST FORK	HENDRICKS CO	512020301000	INW0313_T1003	HUNT CREEK - UNNAMED TRIBUTARY	3	3 3		_						1 1							
WHITE RIVER, WEST FORK	HENDRICKS CO	5120203010040	INW0314 01	BIG WALNUT CREEK	2	4A 2					4A										
WHITE RIVER, WEST FORK	BOONE CO	51202030104	INW0314_T1001	CUNNINGHAM DITCH	2	4A 2	2				4A										
WHITE RIVER, WEST FORK	HENDRICKS CO	5120203010060	INW0316_00	EAST FORK BIG WALNUT CREEK-ROSS DITCH	2	4A 3					4A										
WHITE RIVER, WEST FORK	PUTNAM CO	51202030201	INW0321_01	OWL CREEK	2	4A 3					4A										
WHITE RIVER, WEST FORK	PUTNAM CO	51202030201	INW0321_02	OWL CREEK	2	4A 3					4A	$\perp \perp$	_	\bot			\perp				
WHITE RIVER, WEST FORK	PUTNAM CO	51202030201	INW0321_T1002	GLENN FLINT LAKE - UNNAMED INLET STREAM	3	3 3			\perp	_				+							
WHITE RIVER, WEST FORK	PUTNAM CO	51202030201	INW0321_T1003	OWL CREEK - UNNAMED TRIBUTARY		4A 3			+++	+	4A	\vdash	+	++-	+	++-	+	++	-		
WHITE RIVER, WEST FORK WHITE RIVER, WEST FORK	PUTNAM CO PUTNAM CO	51202030201 51202030201	INW0321_T1004 INW0321_T1005	OWL CREEK - UNNAMED TRIBUTARY OWL CREEK - UNNAMED TRIBUTARY	2	3 3 4A 3		-+	- - - 	_	4A	\vdash	+	+	+	+	+	++	+		
WHITE RIVER, WEST FORK	PUTNAM CO	51202030201	INW0321_T1005	OWL CREEK - UNNAMED TRIBUTARY	3	3 3		-	+++		4A	+	+	+	+	+ + +	+	+	+		
WHITE RIVER, WEST FORK	PUTNAM CO	51202030201	INW0321_T1007	OWL CREEK - UNNAMED TRIBUTARY	_	4A 3		-	 		4A	+	\vdash	1 1	+	 	+ +	+ +	+		
WHITE RIVER, WEST FORK	PUTNAM CO	51202030201	INW0321_T1008	OWL CREEK - UNNAMED TRIBUTARY		3 3		\neg	 		 		\top			1					
WHITE RIVER, WEST FORK	PUTNAM CO	51202030201	INW0321_T1009	OWL CREEK - UNNAMED TRIBUTARY	3	3 3															
WHITE RIVER, WEST FORK	PUTNAM CO	51202030201	INW0321_T1010	OWL CREEK - UNNAMED TRIBUTARY	3	3 3	3														
WHITE RIVER, WEST FORK	PUTNAM CO	51202030201	INW0321_T1011	OWL CREEK - UNNAMED TRIBUTARY	3	3 3	}														
WHITE RIVER, WEST FORK	PUTNAM CO	51202030201	INW0321_T1012	OWL CREEK - UNNAMED TRIBUTARY	3	3 3	:														
WHITE RIVER, WEST FORK	PUTNAM CO	5120203030020	INW0322_01	LITTLE WALNUT CREEK		4A 3	1				4A										
WHITE RIVER, WEST FORK	PUTNAM CO	51202030202	INW0322_02	LITTLE WALNUT CREEK		4A 3				_	4A	 									
WHITE RIVER, WEST FORK	PUTNAM CO	51202030202	INW0322_03	JONES CREEK		4A 3				_	4A	\vdash	_	+	-		+ +				
WHITE RIVER, WEST FORK WHITE RIVER, WEST FORK	PUTNAM CO PUTNAM CO	51202030202 51202030202	INW0322_04 INW0322_04A	JONES CREEK JONES CREEK - UNNAMED TRIBUTARY		4A 3		_		_	4A	-	_	+	-		+ +		-		
WHITE RIVER, WEST FORK	PUTNAM CO	51202030202	INW0322_04A	JONES CREEK - UNNAMED TRIBUTARY		3 3		_		_			_	+ +	-	 	+ +				
WHITE RIVER, WEST FORK	PUTNAM CO	51202030202	INW0322_04B	JONES CREEK - UNNAMED TRIBUTARY	3	3 3								1 1							
WHITE RIVER, WEST FORK	PUTNAM CO	51202030202	INW0322_05	FALLS BRANCH		4A 3					4A										
WHITE RIVER, WEST FORK	PUTNAM CO	51202030202	INW0322_T1001	WALNUT CREEK - UNNAMED TRIBUTARY	3	3 3															
WHITE RIVER, WEST FORK	PUTNAM CO	51202030202	INW0322_T1003	LITTLE WALNUT CREEK - UNNAMED TRIBUTARY	2	5A 3					5A										
WHITE RIVER, WEST FORK	PUTNAM CO	51202030202	INW0322_T1004	FALLS BRANCH - UNNAMED TRIBUTARY	3	3 3	:														
WHITE RIVER, WEST FORK	PUTNAM CO	51202030203	INW0323_01	LITTLE WALNUT CREEK		4A 3				_	4A		_		_						
WHITE RIVER, WEST FORK	PUTNAM CO	51202030203	INW0323_02	LONG BRANCH	2	4A 3					4A					+					
WHITE RIVER, WEST FORK WHITE RIVER, WEST FORK	PUTNAM CO PUTNAM CO	51202030203 51202030203	INW0323_T1001 INW0323_T1002	LEATHERMAN CREEK LEATHERMAN CREEK - UNNAMED TRIBUTARY	3	4A 3		_		_	4A	-	_	+	-		+ +		-		
WHITE RIVER, WEST FORK	PUTNAM CO	51202030203	INW0323_T1002	LEATHERMAN CREEK	2	4A 3				-	4A		-	+ +	-		+ +	++-			
WHITE RIVER, WEST FORK	TOTIVAIVI CO	51202030203	INW0323_T1004	LEATHERWINI CREEK	3	3 3					1 70			1 1							
WHITE RIVER, WEST FORK			INW0323 T1006		3	3 3															
WHITE RIVER, WEST FORK			INW0323_T1007		3	3 3															
WHITE RIVER, WEST FORK			INW0323_T1008			3 3															
WHITE RIVER, WEST FORK	PUTNAM CO	51202030203	INW0323_T1009	LONG BRANCH - UNNAMED TRIBUTARY		4A 3					4A			\bot							
WHITE RIVER, WEST FORK			INW0323_T1010			3 3				_		 									
WHITE RIVER, WEST FORK WHITE RIVER, WEST FORK		5120203020030		PLUM CREEK DEER CREEK		4A 3		-+	- - - 	+	4A	\vdash	+	+	-	++-	+	+	-		
	PUTNAM CO PUTNAM CO	51202030301 51202030301	INW0331_01 INW0331_02	DEER CREEK LITTLE DEER CREEK		2 2		+	+ + +	+	 	+	+	+	+	+ + +	+	+	+		
	PUTNAM CO	51202030301		DEER CREEK		3 3		\dashv	- - -		\vdash	+	+	++-	+	 	+	++	+	 	
	PUTNAM CO	51202030301		DYER CREEK		3 3		\neg	+ + +	+	 		+	+ +	+	 	+ +	+ +	+		
	PUTNAM CO	51202030301		DEER CREEK - UNNAMED TRIBUTARY	2	2 2															
WHITE RIVER, WEST FORK	PUTNAM CO	51202030302	INW0332_01	DEER CREEK	2	2 2	!														
	PUTNAM CO	51202030302	INW0332_02	LIMESTONE CREEK		2 2															
WHITE RIVER, WEST FORK	PUTNAM CO	51202030302	-	WALLACE BRANCH		2 2		_	+		$\vdash \vdash$	$\sqcup \bot$		$\bot\bot$		$\bot\bot\bot$	$\bot\bot$	\bot			
	PUTNAM CO	51202030302	INW0332_T1002	OWL BRANCH		2 2			+++		$\vdash \vdash$	\vdash	\perp	+	_	++-	++	+	-		
WHITE RIVER, WEST FORK	PUTNAM CO PUTNAM CO	51202030302	INW0332_T1003 INW0332_T1004	DEER CREEK - UNNAMED TRIBUTARY DEER CREEK - UNNAMED TRIBUTARY		3 3			+++	+	\vdash	\vdash	+	++-	+	++-	+	++	-		
WHITE RIVER, WEST FORK WHITE RIVER, WEST FORK	PUTNAM CO	51202030302 51202030302	INW0332_11004 INW0332_T1005	LIMESTONE CREEK, LOWER - UNNAMED TRIBUTARY		3 3		+	+++	+	 	+	+	+	+	+ + +	+ +	+	-		
	PUTNAM CO	51202030302	INW0332_T1003	LIMESTONE CREEK, UPPER - UNNAMED TRIBUTARY		2 2		\dashv	+++	\dashv	 	++	+	+ +	+	 	+ +	++-	-		
	PUTNAM CO	51202030303	INW0333_01	DEER CREEK		4A 3		\neg	 	_	4A		\top	+		 	+ +				
WHITE RIVER, WEST FORK		51202030303	INW0333_02	DEER CREEK		4A 3					4A			1 1			1				
WHITE RIVER, WEST FORK	PUTNAM CO	51202030303	INW0333_T1001	MOSQUITO CREEK	2	4A 3					4A										
WHITE RIVER, WEST FORK		51202030303		DEER CREEK - UNNAMED TRIBUTARY		3 3						oxdot					$\perp \perp \uparrow$				
WHITE RIVER, WEST FORK		51202030303		ROCKY CREEK		4A 3		_	+	\bot	4A			\bot	_	+	+	\bot			
WHITE RIVER, WEST FORK		51202030303		DEWEESE CREEK - UNNAMED TRIBUTARY		5A 3				+	5A	\vdash	+	+	_	 	+	+	-		
WHITE RIVER, WEST FORK	PUTNAMI CU	51202030303	INW0333_T1004A	DEWEESE CREEK - UNNAMED TRIBUTARY	3	3 3															

		HYDROLOGIC UNIT CODE	ASSESSMENT UNIT ID	ASSESSMENT UNIT NAME	/	durite life	SE JOSE ATTOMATE	JAPTION TO SELECTION OF THE PROPERTY OF THE PR	A STREET SOUTH	M DESCH	See OOM		get capul	S. S. S. S. S. S. S. S. S. S. S. S. S. S	SOTI COM		ALIEN SE SESTION SE SESTION SE SESTION SE SESTION SE SESTION SE SE SE SE SE SE SE SE SE SE SE SE SE		Still ORE	STATE OF STA
WHITE RIVER, WEST FOR		51202030303	_	DEER CREEK - UNNAMED TRIBUTARY	3	3	3			\perp		 				+	 			
WHITE RIVER, WEST FOR		51202030303	INW0333_T1006	LEATHERWOOD CREEK	_	4A	3	\vdash		+	\vdash	4A	+							
WHITE RIVER, WEST FOR		5120203030030	INW0333_T1008	JONES CREEK	5A 2	4A 4A	3	\vdash		+	\vdash	4A 4A	+	5A					+	
WHITE RIVER, WEST FOR WHITE RIVER, WEST FOR		51202030401 51202030401	INW0341_01 INW0341 T1001	BIG WALNUT-BARNARD TRIBUTARIES BIG WALNUT CREEK - UNNAMED TRIBUTARY	2	4A	2	\vdash		+ +		4A 4A	+ +							
WHITE RIVER, WEST FOR		51202030401	INW0341_T1001	BIG WALNUT CREEK - UNNAMED TRIBUTARY	3	3	3			+ +		 7	+ +		-	+ + +				
WHITE RIVER, WEST FOR		51202030401	INW0341_T1002	BIG WALNUT CREEK - UNNAMED TRIBUTARY	3	3	3			+ +		1	1 1							
WHITE RIVER, WEST FOR		51202030401	INW0341 T1004	BIG WALNUT CREEK	3	3	3			1 1										
WHITE RIVER, WEST FOR	K HENDRICKS CO	51202030401	INW0341_T1005	BIG WALNUT CREEK - UNNAMED TRIBUTARY	3	3	3													
WHITE RIVER, WEST FOR	K PUTNAM CO	5120203040010	INW0341_T1006	BIG WALNUT CREEK	2	4A	5B					4A			5B					
WHITE RIVER, WEST FOR		51202030401	INW0341_T1007	BIG WALNUT CREEK - UNNAMED TRIBUTARY	2	4A	2					4A								
WHITE RIVER, WEST FOR		51202030401	INW0341_T1008	BIG WALNUT CREEK - UNNAMED TRIBUTARY	3	3	3	\vdash		\perp	\vdash									
WHITE RIVER, WEST FOR		51202030401	INW0341_T1009	BIG WALNUT CREEK - UNNAMED TRIBUTARY	3		3	\vdash	-				+						-	
WHITE RIVER, WEST FOR		51202030401	INW0341_T1010	BIG WALNUT CREEK - UNNAMED TRIBUTARY	3	3	3						+							
WHITE RIVER, WEST FOR WHITE RIVER, WEST FOR		51202030401 51202030401	INW0341_T1011 INW0341 T1012	BIG WALNUT CREEK - UNNAMED TRIBUTARY BIG WALNUT CREEK - UNNAMED TRIBUTARY	3	-	3	\vdash	+	+ +	 	+	+ +			+ + +	+	++-		- - -
WHITE RIVER, WEST FOR		51202030401	_	MAIDEN RUN	_	2		\vdash		+	\vdash		+	5A	+	+ + +	++	+	+	
WHITE RIVER, WEST FOR		5120203040010	INW0342_01	CLEAR CREEK	2	4A		\vdash		+ +	 	4A	+ +			+ + +	+ +	++-		
WHITE RIVER, WEST FOR		51202030402	INW0342 02	CLEAR CREEK	2	4A				1 1		4A								
WHITE RIVER, WEST FOR	K PUTNAM CO	51202030402	INW0342_02A	CLEAR CREEK - UNNAMED TRIBUTARY	3	3	3													
WHITE RIVER, WEST FOR	K PUTNAM CO	51202030402	INW0342_02C	CLEAR CREEK - UNNAMED TRIBUTARY	3	3	3													
WHITE RIVER, WEST FOR	K PUTNAM CO	51202030402	INW0342_02D	CLEAR CREEK - UNNAMED TRIBUTARY	3	3	3													
WHITE RIVER, WEST FOR		51202030402	INW0342_02E	CLEAR CREEK - UNNAMED TRIBUTARY	3	-	3	\perp		\perp			\perp							
WHITE RIVER, WEST FOR		51202030402	INW0342_T1001	CLEAR CREEK	2		3			1 1		4A								
WHITE RIVER, WEST FOR		51202030402	INW0342_T1002	CLEAR CREEK - UNNAMED TRIBUTARY	_	-	3	\vdash		+	\vdash	- 40	+						+	
WHITE RIVER, WEST FOR WHITE RIVER, WEST FOR		51202030402 51202030402	INW0342_T1003 INW0342_T1004	CLEAR CREEK - UNNAMED TRIBUTARY MILLER CREEK	2	4A 5A	3	\vdash		+	\vdash	4A 5A	+							
WHITE RIVER, WEST FOR		51202030402	INW0342_T1004	CLEAR CREEK - UNNAMED TRIBUTARY			3	\vdash		+ +		JA	+ +							
WHITE RIVER, WEST FOR		5120203040020	INW0342_T1007	BIG WALNUT CREEK	_	4A	-			+ +		4A	+ +		5B					
WHITE RIVER, WEST FOR		51202030403	INW0343 01	BIG WALNUT CREEK	2	4A	3					4A	1 1							
WHITE RIVER, WEST FOR	K PUTNAM CO	51202030403	INW0343_T1001	PLUM CREEK	2	4A	3					4A								
WHITE RIVER, WEST FOR		51202030403	INW0343_T1002	BLEDSOE BRANCH	2	4A	3					4A								
WHITE RIVER, WEST FOR		51202030404	INW0344_01	BIG WALNUT CREEK	2	4A	3	\vdash		\perp	\vdash	4A								
WHITE RIVER, WEST FOR		51202030404	INW0344_01A	BIG WALNUT CREEK - UNNAMED TRIBUTARY	2	3	3			+ +			+				+ +			
WHITE RIVER, WEST FOR WHITE RIVER, WEST FOR		51202030404 51202030404	INW0344_T1001 INW0344_T1002	DRY BRANCH SNYDER BRANCH	2	3	3			+ 1			+ +							
WHITE RIVER, WEST FOR		51202030405	INW0345_01	BIG WALNUT CREEK	_	3	3			+ +										
WHITE RIVER, WEST FOR		51202030405	INW0345_01A	BIG WALNUT CREEK - UNNAMAED TRIBUTARY	3	3	3			1 1										
WHITE RIVER, WEST FOR	K PUTNAM CO	51202030405	INW0345_02	BIG WALNUT CREEK	5A	3	3								5	A				
WHITE RIVER, WEST FOR	K PUTNAM CO	51202030405	INW0345_02A	BIG WALNUT CREEK - UNNAMED TRIBUTARY	3	3	3													
WHITE RIVER, WEST FOR		51202030405	INW0345_02B	BIG WALNUT CREEK - UNNAMED TRIBUTARY	_	3														
WHITE RIVER, WEST FOR		51202030405		BIG WALNUT CREEK - UNNAMED TRIBUTARY	_	3		\perp		\perp			\perp							
WHITE RIVER, WEST FOR		51202030405		SNAKE RUN	_	3			-				+							
WHITE RIVER, WEST FOR WHITE RIVER, WEST FOR		51202030405 51202030405	INW0345_T1002 INW0345_T1003	MAIDEN RUN JOHNSON BRANCH	_	3 5A		\vdash		+	\vdash	5A	+							
WHITE RIVER, WEST FOR		51202030501	INW0351 01	MILL CREEK, EAST FORK	_	4A	_			+ 1		4A	+ +	5A						
WHITE RIVER, WEST FOR		51202030501	INW0351_01	MILL CREEK, EAST FORK	_	4A		\vdash		+	 	4A		5A	-+	+++	+ +	+ +		
WHITE RIVER, WEST FOR		51202030501	_	MILL CREEK, EAST FORK - UNNAMED TRIBUTARY	_	5A						5A	1 1							
WHITE RIVER, WEST FOR	K HENDRICKS CO	51202030501	INW0351_T1002	MILL CREEK, EAST FORK - UNNAMED TRIBUTARY	3	3	3													
WHITE RIVER, WEST FOR		51202030501	INW0351_T1003	MILL CREEK, EAST FORK - UNNAMED TRIBUTARY	_	3														
WHITE RIVER, WEST FOR		51202030501		MILL CREEK, EAST FORK - UNNAMED TRIBUTARY	_	3														
WHITE RIVER, WEST FOR		5120203060010	INW0352_01	MILL CREEK	_	4A		\vdash	-	+	\vdash	4A	+	\rightarrow	\perp	+	+	+		
WHITE RIVER, WEST FOR		51202030502		MILL CREEK - UNNAMED TRIBUTARY	_	3		\vdash	-+-	+	\vdash	4A	+	-+	+	+	+ +	+	+	
WHITE RIVER, WEST FOR WHITE RIVER, WEST FOR		51202030502 51202030502	INW0352_T1002 INW0352_T1003	CRITTENDEN CREEK CRITTENDEN CREEK - UNNAMED TRIBUTARY	_	4A 3	_	\vdash	++	+	$\vdash\vdash$	4A	+	\dashv		++-	++	++	+	
WHITE RIVER, WEST FOR		51202030502	INW0352_T1003	CRITTENDEN CREEK - UNNAMED TRIBUTARY CRITTENDEN CREEK - UNNAMED TRIBUTARY	_	3		\vdash		+	\vdash	++-	+ +	\dashv		+ + +	++	++-		
WHITE RIVER, WEST FOR		512020305020	_	LITTLE DEER CREEK		2		\vdash		+ +	 	+ +	+ +	5A		+ + +	+ +	++-		
WHITE RIVER, WEST FOR		51202030503	INW0353_01	MILL CREEK	_	4A				+ +		4A	1 1	1		 				
WHITE RIVER, WEST FOR		51202030503	INW0353_01A	MILL CREEK - UNNAMED TRIBUTARY	_	4A						4A								
WHITE RIVER, WEST FOR		51202030503	INW0353_T1001	MILL CREEK - UNNAMED TRIBUTARY	_	4A						4A								
WHITE RIVER, WEST FOR		51202030503	_	MILL CREEK - UNNAMED TRIBUTARY	_	4A		\Box		$oxed{\Box}$		4A	$oldsymbol{\perp}$	\Box			$\perp \perp \Gamma$			
WHITE RIVER, WEST FOR		51202030503	INW0353_T1003	MILL CREEK - UNNAMED TRIBUTARY	_	4A		$\sqcup \bot$	\perp	\bot	\vdash	4A	+	-		+		\bot		
WHITE RIVER, WEST FOR		51202030503		MILL CREEK - UNNAMED TRIBUTARY	_	4A		\vdash	-	+	$\vdash \vdash$	4A	+	\dashv		+	++	+		
WHITE RIVER, WEST FOR WHITE RIVER, WEST FOR		51202030503 51202030504	INW0353_T1005 INW0354_01	MILL CREEK - UNNAMED TRIBUTARY MUD CREEK	_	4A 4A		\vdash		+	\vdash	4A 4A	+ +	\dashv		+++	+			
WHITE RIVER, WEST FOR		51202030504	_	MUD CREEK	_	4A 4A		\vdash		+ +	 	4A 4A	+ +	++		+ + +	+ +	++-		

The Part No. 19 The Part N	BASIN	COUNTY	HYDROLOGIC UNIT CODE	ASSESSMENT UNIT ID	ASSESSMENT UNIT NAME		AND STATE OF	July State of July State of St			AST ST. ST.	E SE	ged de la constitución de la con	ST SE ST	162 2kg 2k	RIS TOTAL	3 200 11 12 18 18 18 18 18 18 18 18 18 18 18 18 18	, sedited
## PRINCES OF THE PRI							SOLL STORY SHOWN OF	suit side of		Ret JABITA NO				///	// 🏋 /	//		
Company Comp	WHITE RIVER, WEST FORK	HENDRICKS CO	51202030504	INW0354 T1001	MUD CREEK - UNNAMED TRIBUTARY	3 3 3			 	 					1 1 1			
PRINCE P				_		3 3 3												
DETECT Color Col	· · · · · · · · · · · · · · · · · · ·			_					\bot	\perp								
Description of the Control of The				_					+	+++					+ + +			
DET STATE AND ADDRESS 1985-1985 1985									+++	+++					+ + +	-		-
Mart Port Port Mart				_						1 1 1					1 1 1			
Description Description	WHITE RIVER, WEST FORK	MORGAN CO	51202030506	INW0356_01	LAKE DITCH	2 2 3												
Part Part March				_					+	+								
Design Control Contr				_					+	+		-	+			-		_
MITTOWN AND PRODUCT CONTROLLED CONTROL									- - - - - - - - - - 	+++								
Part 16 No. WITE 100. Part				_														
PRINT FIG. 4827-506 MORROW DISSESSMENT	WHITE RIVER, WEST FORK			INW0357_02														
PATE BRIG MET FORM Primark C) \$2,000,00007 MANUST 1000 MANUST				_			\vdash	-+-	+	+++	+	-	\rightarrow	-	+	_		
Pure No. No. 17 Pure No. 1				_			 	++	 	+++	- - - 	+	+	++	+++	-		
PAPER BOOK METTONS PAPER							 	+	 	+ + +	- - - 	++	++					
WITH EARTH AND PROPERTY PROPERTY OF COLUMN WASHINGTON WASHINGT									4A									
### BYES ### ST 105		1	51202030508	INW0358_01A														
Destrict More March March				_						+								
WORTH BURK, WIST FORK PUTTAM CG 1.500000000 WORDS, TIOD WORDS,				_						+++					+ + +			
NIVET BURK WEST FORK										+ + +			+++		+ + +			_
Mort River, Wish Force Purphase Co.				_					1 177	1 1 1					1 1 1			
WHITE RAPE, WAST PORK. PUTHAN CO. \$120000510 NAVOSHA, GLI. AM. INC. CEFF. UNIAMAD TRIBUTARY 3 3 3 3 3	WHITE RIVER, WEST FORK	PUTNAM CO		_	HIGGINS BRANCH	2 4A 3			4A									
WHET RIPE, WEST PORE, PUTNAM CG 31,002,005.010 MINOSEA, TOTAL WILL CREEK, LUMANADO TRIBUTARY 3 3 3 3 3				_						\perp								
WORTE RIVER, MET (CIRC) FUNDAM CO \$1207000513 MONESSA, TOOL MILE CREEK - LUMBAND TREATMENT 3 3 3 3 3				_				-+	4A	+		-	\rightarrow					
WHITE FLORE, WEST FOOK PUTNAM CO \$1,000,0054,1000 MILCEREX - UNMAND TREUTARY 3 3 3									+++	+					+ + +			-
WINTER FORM, ENT FORM CONTROL ST200200510 NVMSSA, TODO WINTER FORM, ENT FORM CONTROL ST200200510 NVMSSA, TODO WINTER FORM, ENT FORM CONTROL ST200200510 NVMSSA, TODO WINTER FORM, ENT FORM CONTROL ST200200510 NVMSSA, TODO WINTER FORM, ENT FORM CONTROL ST200200510 NVMSSA, TODO WINTER FORM, ENT FORM CONTROL ST200200511 NVMSSA, TODO WINTER FORM, ENT FORM CONTROL ST200200512 NVMSSA, TODO WINTER FORM, ENT FORM CONTROL ST20020051									 	+ + +					1 1 1			_
WHITE ROYAL MOST FORK PUTMAN CO 1200005510 NW058_T1005 MILE (REFE LINNANDED TRIBUTARY 2 4 5 1 3 3 3 1	WHITE RIVER, WEST FORK	PUTNAM CO	51202030510	INW035A_T1002	MILL CREEK - UNNAMED TRIBUTARY	3 3 3												
WHITE RUNK, WEST FORK. WHITE RUNK, WEST FORK.				_					\bot	\perp								
WHITE REVIE, WIST FORK WHITE				_				-+	1 1 1 1	+		-	\rightarrow					
WHITE BURKE, WEST FORK WINTER SUFE, WITCHAMOR \$ \$1202000511 NINVOSS, \$1100.0 DOE CREEK LINNAMED TRIBUTARY \$ \$ \$ \$ \$ \$ \$ \$ \$ \$ \$ \$ \$ \$ \$ \$ \$ \$ \$		1							4A	+++					+ + +	-		-
WHITE RIVER, WEST FORK UTHANA CO \$1200305511 INV0355E, TIO02 FERGUSON BRANCH UTHANA CO \$1200305511 INV0355E, TIO03 FERGUSON BRANCH UNIVERSITY								4A	+ + +					1 1 1				
WHITE RIVER, WEST FORK UTINAM CO \$1202030511 NV0938, T1003 FERGUSON BRANCH - UNINAMED TRIBUTARY 2 AA 3	WHITE RIVER, WEST FORK	PUTNAM CO	51202030511	INW035B_T1001		3 3 3												
MHTE RIVER, MEST FORK WITH RIVER, MEST FORK										\bot								
WHITE RIVER, WEST FORK DUTNAM CO \$1202030512 INW035S, 17005 DOE CREEK - LUNAMED TRIBUTARY 2 4A, 3	· · · · · · · · · · · · · · · · · · ·			_				-+	4A	+		-	\rightarrow					
WHITE RIVER, WEST FORK WITHAM CO									4A	+++					+ + +	-		+
WHITE RIVER, WEST FORK DWEN CO																		
WHITE RIVER, WEST FORK OWEN CO \$1202030512 NW035C, 02A MILL CREEK - UNNAMED TRIBUTARY 3 3 3 3	· · · · · · · · · · · · · · · · · · ·								4A									
WHITE RIVER, WEST FORK OWEN CO 51202030512 INW035C, 028 MILL CREEK - UNNAMED TRIBUTARY 3 3 3 3 3									+	+								
WHITE RIVER, WEST FORK OWEN CO \$1202030512 INW035C_02C MILL CREEK - UNNAMED TRIBUTARY 3 3 3 3 0 0 0 0 0 0 0 0 0 0 0 0 0 0 0	· · · · · · · · · · · · · · · · · · ·								- - - 	+			+++		+ + +			_
WHITE RIVER, WEST FORK OWEN CO \$1202030512 INW035C_02E MILL CREEK - UNNAMED TRIBUTARY 3 3 3 3 3	· · · · · · · · · · · · · · · · · · ·						 	++	 	+ + +	- - - 	++	++	++	+ + +	+		+
WHITE RIVER, WEST FORK WHITE RIVER, WEST FORK CLAY CO 5120230512 INW035C_03 MILL CREEK - UNNAMED TRIBUTARY 3 3 3 3 3																		
WHITE RIVER, WEST FORK WHITE RIVER, WEST FORK PUTNAM CO 51202030512 INW035C_03 MILL CREEK UNNAMED TRIBUTARY 3 2 3																		
WHITE RIVER, WEST FORK CLAY CO 51202030601 INW0361_01 BIRCH CREEK - UNNAMED TRIBUTARY WHITE RIVER, WEST FORK CLAY CO 51202030601 INW0361_01 BIRCH CREEK - UNNAMED TRIBUTARY WHITE RIVER, WEST FORK CLAY CO 51202030601 INW0361_01B BIRCH CREEK - UNNAMED TRIBUTARY WHITE RIVER, WEST FORK CLAY CO 51202030601 INW0361_01B BIRCH CREEK - UNNAMED TRIBUTARY WHITE RIVER, WEST FORK CLAY CO 51202030601 INW0361_1001 LITTLE BIRCH CREEK - UNNAMED TRIBUTARY WHITE RIVER, WEST FORK CLAY CO 51202030601 INW0361_11001 LITTLE BIRCH CREEK - UNNAMED TRIBUTARY WHITE RIVER, WEST FORK CLAY CO 51202030601 INW0361_11002 BIRCH CREEK, EAST FORK WHITE RIVER, WEST FORK CLAY CO 51202030601 INW0361_11002 BIRCH CREEK, EAST FORK WHITE RIVER, WEST FORK CLAY CO 51202030601 INW0361_11003 BIRCH CREEK, EAST FORK - UNNAMED TRIBUTARY WHITE RIVER, WEST FORK CLAY CO 51202030601 INW0361_11004 BIRCH CREEK, EAST FORK - UNNAMED TRIBUTARY WHITE RIVER, WEST FORK CLAY CO 51202030602 INW0362_01 BIRCH CREEK, EAST FORK - UNNAMED TRIBUTARY WHITE RIVER, WEST FORK CLAY CO 51202030602 INW0362_01 BIRCH CREEK, EAST FORK - UNNAMED TRIBUTARY Z 4A 3									 . .	+	-				+			
WHITE RIVER, WEST FORK CLAY CO 51202030601 INW0361_01 BIRCH CREEK UNNAMED TRIBUTARY 3 3 3 3 3	· · · · · · · · · · · · · · · · · · ·						 	+	4A	+			+	++	+	-		_
WHITE RIVER, WEST FORK	· · · · · · · · · · · · · · · · · · ·						 	++	5A 4A	5A	5A	+	+	++	+++	+	 	
WHITE RIVER, WEST FORK CLAY CO 51202030601 INW0361_01B BIRCH CREEK - UNNAMED TRIBUTARY WHITE RIVER, WEST FORK CLAY CO 51202030601 INW0361_T1001 LITTLE BIRCH CREEK WHITE RIVER, WEST FORK CLAY CO 51202030601 INW0361_T1002 BIRCH CREEK, EAST FORK WHITE RIVER, WEST FORK CLAY CO 51202030601 INW0361_T1003 BIRCH CREEK, EAST FORK - UNNAMED TRIBUTARY WHITE RIVER, WEST FORK CLAY CO 51202030601 INW0361_T1003 BIRCH CREEK, EAST FORK - UNNAMED TRIBUTARY WHITE RIVER, WEST FORK CLAY CO 51202030601 INW0361_T1004 BIRCH CREEK, EAST FORK - UNNAMED TRIBUTARY WHITE RIVER, WEST FORK CLAY CO 51202030602 INW0362_01 BIRCH CREEK WHITE RIVER, WEST FORK CLAY CO 51202030602 INW0362_T1001 PRAIRIE CREEK WHITE RIVER, WEST FORK CLAY CO 51202030602 INW0362_T1001 PRAIRIE CREEK WHITE RIVER, WEST FORK CLAY CO 51202030602 INW0362_T1001 PRAIRIE CREEK							 	\dashv	 " " 	+ + + + + + + + + + + + + + + + + + + +	1 1 3.1	++	++		+++	\top		
WHITE RIVER, WEST FORK CLAY CO 51202030601 INW0361_T1002 BIRCH CREEK, EAST FORK 2 4A 3	· · · · · · · · · · · · · · · · · · ·																	
WHITE RIVER, WEST FORK CLAY CO 51202030601 INW0361_T1003 BIRCH CREEK, EAST FORK - UNNAMED TRIBUTARY 3 3 3 3 1				_						5A	5A		\perp	\perp		\perp		
WHITE RIVER, WEST FORK CLAY CO 51202030601 INW0361_T1004 BIRCH CREEK, EAST FORK - UNNAMED TRIBUTARY 2 4A 3 4A				_			 	++	4A	+++	- - - 	+	+	+	+++	_		+
WHITE RIVER, WEST FORK CLAY CO 51202030602 INW0362_01 BIRCH CREEK 2 4A 3 4A				_			 	++	4A	+ + +	- - - 	++	++		+ + +			
					·													
WHITE RIVER, WEST FORK CLAY CO 151202030602 INW0362 T1002 CROOKED CREEK 2 44 3	· · · · · · · · · · · · · · · · · · ·																	
			51202030602	INW0362_T1002	CROOKED CREEK	2 4A 3	$\sqcup \sqcup \sqcup$	\bot	4A	\bot \bot	\bot	\perp	\perp	\perp	\bot			
WHITE RIVER, WEST FORK CLAY CO 51202030602 INW0362_T1003 BRUSH CREEK WHITE RIVER, WEST FORK HENDRICKS CO 5120203060020 INW0362_T1011 MILL CREEK	· · · · · · · · · · · · · · · · · · ·						 	+		+	-	-+	\rightarrow	+	+	+		
WHITE RIVER, WEST FORK HENDRICKS CO 5120203060020 INW0362_T1011 MILL CREEK WHITE RIVER, WEST FORK PUTNAM CO 5120203060050 INW0365_T1012 MILL CREEK	· · · · · · · · · · · · · · · · · · ·						 	++		+ + +	 	++	++	- - 	+ + +	+		+

BASIN	COUNTY	HYDROLOGIC UNIT CODE	ASSESSMENT UNIT ID	ASSESSMENT UNIT NAME			4	/s/s\/	JRP1.		NAED .		8			//	COMM	and the second	LEST TEST	Junter		Jater			is to the	a odo	st. site out
DAJIN.	COUNT	in skotodic omi cost	ASSESSIMENT ONLY IS	ASSESSMENT ONLY NAME	\ \mathrew{k}	MATICAL RECE	STON LEGION	ON STATE OF	AMMORIA CAS	WHITH CHIC	SI GRY	ODE O		oi/ sti	CHANICE	INPARED AN	BOTIL SO	MERCIRAL S	S MERI OTRI MERI	Set White Set of		\$*\\ \$\\ \	*/	SHOSTHO	1 211 1 1 1 1 1 1 1 1 1 1 1 1 1 1 1 1 1		LETA THE COST
	PUTNAM CO	51202030511	INW036G_00	DOE CREEK-FERGUSON BRANCH	2		3						4A														
	CLAY CO	51202030701	INW0371_01	CROYS CREEK	2	4A 4A			+	_	+		4A 4A		_		 				+ +			+ +	-		
	CLAY CO PUTNAM CO	51202030701 51202030702	INW0371_T1001 INW0372 01	VAN BUREN CREEK CROYS CREEK	_	4A 4A	_		+ +		+	-	4A 4A		5/	A		+	+		+		-				
	CLAY CO	51202030702	INW0372_T1001	BILLY CREEK	2	4A	_						4A								1						
WHITE RIVER, WEST FORK	CLAY CO	51202030702	INW0372_T1002	GUN CREEK	2	4A	3						4A														
	CLAY CO	51202030702	INW0372_T1003	WESLEY DRAIN - UNNAMED TRIBUTARY	_	4A	_		\perp		_		4A						1 1								
	OWEN CO PUTNAM CO	51202030702	INW0372_T1004	CHURCH CREEK - UNNAMED TRIBUTARY CROYS CREEK - UNNAMED TRIBUTARY	3	4A 3	-		+		+	-	4A		_	-	\vdash	-	+		+			+-+			
	OWEN CO	51202030702 51202030703	INW0372_T1005 INW0373_01	JORDAN CREEK	_		3		+ +	_	+	-	4A		-			+	+		+		-				
	CLAY CO	51202030703	INW0373_02	JORDAN CREEK-LOWER	_		3						4A														
WHITE RIVER, WEST FORK	OWEN CO	51202030704	INW0373_T1001	JORDAN CREEK, NORTH FORK	2	4A	3						4A														
	OWEN CO	51202030704	INW0373_T1003	JORDAN CREEK - UNNAMED TRIBUTARY	_		3		\perp		_	_	4A			_			\perp		1			\perp			
	CLAY CO	51202030704	INW0374_01	EEL RIVER	2	4A	3		+	_	+	-	4A			-	 		+	_	+		-	+ +	-	-	
	PUTNAM CO CLAY CO	51202030704 51202030704	INW0374_01A INW0374_02	EEL RIVER EEL RIVER	2		3		+ +	-	+	+	+		_		 	_	++	-	+			+ +	+		
	PUTNAM CO	51202030704	INW0374_02	SLATE RUN	2		3		+ +	-	\dashv		1 1		\dashv				1 1		1 1	-					1
WHITE RIVER, WEST FORK			INW0374_T1002		2	4A	3						4A														
WHITE RIVER, WEST FORK			INW0374_T1003		2	4A	3		\perp				4A				\vdash		$+ \top$		\perp			$+ \top$	\perp		
	CLAY CO	51202030704	INW0374_T1004	MCINTYRE CREEK	2		3		+		_	-	+		_	-		-	+		+		-	+			
	CLAY CO OWEN CO	51202030705 51202030705	INW0375_01 INW0375_T1001	SIXMILE CREEK SIXMILE CREEK - UNNAMED TRIBUTARY	3	3	3		+		+		+				 				+			+ +			
	OWEN CO	51202030705	INW0375_T1001	SIXMILE CREEK - UNNAMED TRIBUTARY	3		3				+										1 1						
WHITE RIVER, WEST FORK	OWEN CO	51202030705	INW0375_T1003	SULLPHUR CREEK	2	3	3																				
	CLAY CO	51202030706	INW0376_01	EEL RIVER	2		2																				
	CLAY CO	51202030706	INW0376_02	EEL RIVER	2		2		+		_	-	4.		-			-	+		+		-	+			
	CLAY CO CLAY CO	51202030706 51202030706	INW0376_T1001 INW0376_T1002	HOG CREEK TURKEY CREEK	3	4A 3	2		+ +	_	+		4A		5/	A					+ +			+ +			
	VIGO CO	51202030801	INW0381 01	SPLUNGE CREEK	2		_				+										1 1						
WHITE RIVER, WEST FORK	VIGO CO	51202030801	INW0381_T1001	SPLUNGE CREEK - UNNAMED TRIBUTARY	2	2	3																				
	VIGO CO	51202030801	INW0381_T1002	OWL CREEK	2		_																				
	VIGO CO	51202030801	INW0381_T1002A	OWL CREEK - UNNAMED TRIBUTARY	3		-				+	-	-		_	_	\vdash	_	+		+		_				
	VIGO CO CLAY CO	51202030801 51202030802	INW0381_T1003 INW0382_01	SPLUNGE CREEK - UNNAMED TRIBUTARY SPLUNGE CREEK	3	3 4A	-		+	-	+	+	4A		-	+	\vdash	+	+		+		-	+			
	CLAY CO	51202030802	INW0382_01	BIG SLOUGH	_		2		+ +		+	1	4A								+						
	CLAY CO	51202030802	INW0382_T1002	LITTLE SLOUGH CREEK	3		3																				
	CLAY CO	51202030802	INW0382_T1003	CLEAR BRANCH	_	4A	2						4A														
	CLAY CO	51202030802	INW0382_T1004	SPLUNGE CREEK - UNNAMED TRIBUTARY	_	-	2				_		4A						1		+			+			
	CLAY CO CLAY CO	51202030802 51202030803	INW0382_T1005 INW0383 01	SPLUNGE CREEK - UNNAMED TRIBUTARY EEL RIVER	2	4A 4A	2		+		+	_	4A 4A		-	-	\vdash	-	+		+		-	+			
WHITE RIVER, WEST FORK		51202030802	INW0383_01	EEL RIVER - UNNAMED TRIBUTARY		3	_		+ +		+	1	7/1								+						
WHITE RIVER, WEST FORK		51202030802	INW0383_01B	EEL RIVER - UNNAMED TRIBUTARY	3	3	3																				
WHITE RIVER, WEST FORK		51202030802	INW0383_T1001	EEL RIVER - UNNAMED TRIBUTARY		3																					
WHITE RIVER, WEST FORK		51202030803	INW0383_T1002	WATKINS CREEK		2			+		+	_	+		_		\vdash	_	++		+		_	++	+		-
	CLAY CO CLAY CO	51202030803 51202030804	INW0383_T1003 INW0384_01	EEL RIVER - UNNAMED TRIBUTARY EEL RIVER - UNNAMED TRIBUTARY		2 4A			+		+	_	4A	\vdash	5/	Δ	\vdash	+	++	-	+		+	++	+		+
WHITE RIVER, WEST FORK		51202030804	INW0384_01 INW0384_T1001	EEL RIVER - UNNAMED TRIBUTARY	_	3 3	_		+ +	-+	+		444	 	1 3/	-	 		+	-	+ +	-+			+		+
WHITE RIVER, WEST FORK		51202030804	INW0384_T1002	EEL RIVER - UNNAMED TRIBUTARY		3																					
WHITE RIVER, WEST FORK		51202030804	INW0384_T1003	EEL RIVER - UNNAMED TRIBUTARY		3					工								\Box		\Box						
WHITE RIVER, WEST FORK		51202030804	INW0384_T1004	EEL RIVER - UNNAMED TRIBUTARY	_	4A	_		+		+	_	4A				\vdash	_	++		+		_	++	+		-
WHITE RIVER, WEST FORK WHITE RIVER. WEST FORK		51202030805 51202030805	INW0385_01 INW0385_T1001	EEL RIVER LAFFERTY DITCH		4A 2			+	+	+	+	4A	\vdash	5/	A	 	+	+	-	+	+	+	+	+	-+	+ -
WHITE RIVER, WEST FORK		51202030805	INW0385_T1001	LAFFERTY DITCH - UNNAMED TRIBUTARY		3			+ +	-+	\dashv	_	+ +				 		+		+						
WHITE RIVER, WEST FORK		51202030805	INW0385_T1002	SUSAN BROTHERS CREEK		3	_																				
WHITE RIVER, WEST FORK		51202030805	INW0385_T1003	WHITE OAK CREEK	_	4A	_						4A														
WHITE RIVER, WEST FORK		51202030806	INW0386_01	LICK CREEK	_	4A	_		+		+	_	4A		_		\vdash	_	+	_	+		_	++	-		
WHITE RIVER, WEST FORK WHITE RIVER, WEST FORK	OWEN CO	51202030806 51202030806	INW0386_02 INW0386_T1001	LICK CREEK, WEST FORK LENNING BRANCH	_	3	_		+		+	_	+		+		\vdash	-	++	_	+		-	++	\dashv		+ -
	OWEN CO	51202030806	INW0386_T1001	LENNING BRANCH - UNNAMED TRIBUTARY	_	3	_		+ +	-+	+		1 1	 	+		 		+	-	+ +	-+			+		+
	OWEN CO	51202030807	INW0387_01	LICK CREEK	_	4A	_						4A														
	OWEN CO	51202030807	INW0387_T1001	HAUSER CREEK	_	2	_																				
	GREENE CO	51202030808	INW0388_01	LAGOON CREEK	_	4A	_		+		+	-	4A	\vdash			\vdash	-	+		+			+	+		
	GREENE CO CLAY CO	51202030808 51202030808	INW0388_T1001 INW0388_T1002	HOWESVILLE DITCH HOWESVILLE DITCH - UNNAMED TRIBUTARY	_	4A 3	_		+	_	+	-	4A		_		\vdash	-	++	-+	+	_		+	+		+ -
	CLAY CO	51202030808	INW0388_T1002	HOWESVILLE DITCH - UNNAMED TRIBUTARY	_	3	_		+	\dashv	+	+	+ +	\vdash	+	+	 	+	++	-	+	\dashv	+	++	+	-+	
	GREENE CO	51202030808	INW0388_T1004	HOWESVILLE DITCH - UNNAMED TRIBUTARY	_	3	_		+		\dashv		1 1						\dagger	\neg	1 1						

BASIN	COUNTY	HYDROLOGIC UNIT CODE	ASSESSMENT UNIT ID	ASSESSMENT UNIT NAME	/,	duaric life	St St St St St St St St St St St St St S	Supprior	the standard of the standard o	S LUCKE				digital distribution of the state of the sta	A COLOR	ANTICAL PROPERTY OF THE PROPER	LOT STORY	Martice		A SECOLO SER	o sir signification	10 0 0 0 0 0 0 0 0 0 0 0 0 0 0 0 0 0 0	A LANGE OF STATE OF S
WHITE RIVER, WEST F		51202030808	INW0388_T1005	HOWESVILLE DITCH - UNNAMED TRIBUTARY	2	4A	3			\perp	+	4A		\perp				+			\bot		
WHITE RIVER, WEST F		51202030808	INW0388_T1006	LAGOON CREEK - UNNAMED TRIBUTARY	_	3	3	-			+	- ,, 	_	+				+		-	+		
WHITE RIVER, WEST F WHITE RIVER, WEST F		51202030809 51202030809	INW0389_01 INW0389_02	EEL RIVER WABASH AND ERIE CANAL	2	4A 2	2			+	+	4A	_	+				+		-	+		
WHITE RIVER, WEST F		51202030809	INW0389_02	WABASH AND ERIE CANAL - UNNAMED TRIBUTARY	3	3	3				+ +		-	+++				+++	+++			-	
WHITE RIVER, WEST F		51202030809	INW0389 T1002	WABASH AND ERIE CANAL - UNNAMED TRIBUTARY	2	2	3																
WHITE RIVER, WEST F		51202030809	INW0389_T1003	WABASH AND ERIE CANAL - UNNAMED TRIBUTARY	3	3	3																
WHITE RIVER, WEST F	ORK CLAY CO	51202030809	INW0389_T1003A	WABASH AND ERIE CANAL - UNNAMED TRIBUTARY	3	3	3																
WHITE RIVER, WEST F		51202030809	INW0389_T1004	EEL RIVER - UNNAMED TRIBUTARY	2	2	3														oxdot		
WHITE RIVER, WEST F		51202030809	INW0389_T1005	POND CREEK	2	2	3						_	+				-					
WHITE RIVER, WEST F		51202030809	INW0389_T1005A	POND CREEK	2	3	3			+ +	+		_	+++				+		_		-+-	
WHITE RIVER, WEST F WHITE RIVER, WEST F		51202030809 51202030809	INW0389_T1006 INW0389_T1007	TURKEY CREEK EEL RIVER - UNNAMED TRIBUTARY	3	3	3			+ + -	+ +			+				+			+ + +		
WHITE RIVER, WEST F		51202030810	INW038A 01	EEL RIVER	2	4A	2				+ +	4A		+ +				+ +	+++		 		
WHITE RIVER, WEST F		51202030810	INW038A_02	LICK CREEK	2	4A	3				+ +	4A		1 1			 	1 1			1 1		
WHITE RIVER, WEST F		51202030810	INW038A_T1001	EEL RIVER - UNNAMED TRIBUTARY	3	3	3													\perp			
WHITE RIVER, WEST F		51202030810	INW038A_T1002	EEL RIVER - UNNAMED TRIBUTARY	2	4A					\bot \top	4A		\bot			\bot	$\perp \top$					
WHITE RIVER, WEST F		51202030810	INW038A_T1003	BEECH CREEK	2	4A				\bot	+	4A		\bot		_	\bot	+ +	\perp		+	\bot	
WHITE RIVER, WEST F		51202030810	INW038A_T1004	BRUSH CREEK	2	4A				+	+	4A		+			+	++	++	_	+	++	
WHITE RIVER, WEST F WHITE RIVER, WEST F		51202030810 51202030811	INW038A_T1005 INW038B 01	LICK CREEK - UNNAMED TRIBUTARY EEL RIVER		3 4A				+	++	4A	+	+	-	5A	++	++	++	+	+	++	
WHITE RIVER, WEST F		51202030811	INW038B_T1001	EEL RIVER - UNNAMED TRIBUTARY	3		3			+ +	+	4A	_	+ +		ЭА		+	++	-	+ + +	++	
WHITE RIVER, WEST F		51202030811	INW038B T1002	LEMON CREEK	2		3				+ +			+ +				+ +	+++		 		
WHITE RIVER, WEST F		51202030811	INW038B_T1003	BUNNELL BRANCH	2	_	3																
WHITE RIVER, WEST F	ORK GREENE CO	51202030811	INW038B_T1004	CORBIN CREEK	2	2	3																
WHITE RIVER, WEST F	ORK CLAY CO	5120203090040	INW0394_T1016	EEL RIVER	5A	4A	2					4A		5A									
WHITE RIVER, WEST F		5120203060170	INW03P1013_00	CAGLES MILL LAKE	3	3	2											\perp					
WHITE RIVER, WEST F		5120203020070	INW03P1028_00	ALBION POND			3				+							+ +					
WHITE RIVER, WEST F		5120203060090	INW03P1029_00	AMY LAKE BAIRE LAKE	3	3	3			+ +	+		_	+++				+		_		-+-	
WHITE RIVER, WEST F WHITE RIVER, WEST F		5120203020030 5120203070060	INW03P1030_00 INW03P1031_00	BARNES LAKE		3	3			+ +	+ +		-	+ +				+		-			
WHITE RIVER, WEST F		5120203080030	INW03P1032_00	DIETZ LAKE	3	3	3				1 1			1 1				+ +					
WHITE RIVER, WEST F		5120203050050	INW03P1033_00	DOGWOOD SPRING LAKE	3	3	3																
WHITE RIVER, WEST F	ORK GREENE CO	5120203090130	INW03P1034_00	DYER LAKE	3	3	3																
WHITE RIVER, WEST F		5120203050020	INW03P1035_00	EDGEWOOD LAKE	3	3	3											\perp					
WHITE RIVER, WEST F		5120203020040	INW03P1036_00	ELMER MARTENS LAKE	3	3	3	-			+							+		_	+		
WHITE RIVER, WEST F		5120203090010	INW03P1037_00	FRENCH LAKE	3	3	3		_	+ +	+ +			+ +		_		+ +	+++	-	+ + +		
WHITE RIVER, WEST F WHITE RIVER, WEST F		5120203030010 5120203050050	INW03P1038_00 INW03P1039 00	GLENN FLINT LAKE GREYHOUND LAKE	3	3	2			+ + -	+ +			+				+			+ + +		
WHITE RIVER, WEST F		5120203030030	INW03P1039_00	HERITAGE LAKE	3		3			+ +	+ +		-	+ +				+ +	+++	-		++	
WHITE RIVER, WEST F		5120203060090	INW03P1041_00	J LAKE		3	3				1 1												
WHITE RIVER, WEST F	ORK MORGAN CO	5120203060110	INW03P1042_00	MAXINE, LAKE	3	3	3																
WHITE RIVER, WEST F		5120203060110	INW03P1043_00	PRIMROSE, LAKE		3																	
WHITE RIVER, WEST F		5120203090080	INW03P1044_00	MUIR LAKE		3				+	+	\dashv		+	-		+	+		\bot	+		
WHITE RIVER, WEST F		5120203020070	INW03P1045_00	OAKALLA LAKE	_	3				+	+	\dashv		+	-		+	+	+	+	+		
WHITE RIVER, WEST F WHITE RIVER, WEST F		5120203050060 5120203070020	INW03P1046_00 INW03P1047 00	QUARRY POND RISSLERS LAKE		3			_	+ +	+	++	_	+		+	+ +	+ +	++	+	+ + +		
WHITE RIVER, WEST F		5120203070020	INW03P1047_00	SALTER LAKE		3			_	+ +	+ +	++	+	+ +		-	+ +	+ +		\dashv	 	+ +	
WHITE RIVER, WEST F		5120203060050		SUNSET LAKE	_	3					+ +	\dashv		+ +			+ +	1 1		1	 		
WHITE RIVER, WEST F		5120203090080	INW03P1050_00	TAPAWINGO LAKE		3														\perp			
WHITE RIVER, WEST F		5120203040010	INW03P1051_00	THOMAS LAKE		3					$\perp \top$	\Box		\bot				$\perp \perp$					
WHITE RIVER, WEST F		5120203030010		VAN BIBBER LAKE	_	3			_	+	+	\dashv		+			\bot	+	\perp		+		
WHITE RIVER, WEST F		5120203060090		WHISPERING WIND LAKE	_	3			-+	+	+	\dashv	_	+			+	+	+	+	+	+	
WHITE RIVER, WEST F WHITE RIVER, WEST F		5120203060160 5120203080050	INW03P1054_00 INW03P1055_00	PARADISE LAKE LAKE OF THE WOODS		3			-+	+	++	++	+	++	_		++	++	++	+	+	++	
WHITE RIVER, WEST F		5120203080030	INW03P1055_00	ALMA LAKE		3			-+	+	+ +	+	+	+			++	+	++	+	+ + +	++	
WHITE RIVER, WEST F		5120203070010	INW03P1057_00	LITTLE WALNUT CREEK RESERVOIR NO. 5	_	3				+ +	+ +		\dashv	+ +			+ +	+ +		+	 	++	
WHITE RIVER, WEST F		5120203030040	INW03P1058_00	LITTLE WALNUT CREEK RESERVOIR NO. 3	_	3					+ +			1 1			 	1 1			1 1		
WHITE RIVER, WEST F	ORK PUTNAM CO	5120203050060	INW03P1059_00	LONE STAR CEMENT PLANT LAKE	3	3	3																
WHITE RIVER, WEST F		5120203050030	INW03P1060_00	GREENCASTLE JAYCEE PARK LAKE	_	3					$\perp \top$	\Box		\bot				$\perp \perp$					
WHITE RIVER, WEST F		5120203060090		ARTHUR FARMER LAKE	_	3		\vdash		+	+	\dashv		+			+	+		+	+		
WHITE RIVER, WEST F		5120203080020		MILLS (ILA MILLS) LAKE	_	3		\vdash		+	+	+	_	+	-		+	+	+	+	+	++	
WHITE RIVER, WEST F		5120203090010 51202040101		HICKORY GROVE POND BLUE RIVER		3 4A		\vdash	-+	+ +	+	4A	+	+	-	-+	+	+	+	+	+ + +	++	
WHITE RIVER, EAST FO		51202040101	_	BLUE RIVER - UNNAMED TRIBUTARY	_	3 3			-+	+	+	A	+	++			++	++	++	+	+ + +	++	
WHITE RIVER, EAST FO		51202040101	_	BLUE RIVER - UNNAMED TRIBUTARY	_	3			_	+ +	+ +		_	+ +				+ +		1	 	+ +	

BASIN	COUNTY	HYDROLOGIC UNIT CODE	ASSESSMENT UNIT ID	ASSESSMENT UNIT NAME	/5	duric uti	Sty Sty Office of the sty of the	BIC MOTO	Surfer School State	Sel SE		A LECT	gudi gagi agi	ALGE TO	Onnunt Solved	E SE	unité	Sign July		846 846 846	A STATE OF THE STA	ST STREET STREET	, stol
WHITE RIVER, EAST FORK	HENRY CO	51202040101	INW0411_T1003	BLUE RIVER - UNNAMED TRIBUTARY	3	3	3																
WHITE RIVER, EAST FORK	HENRY CO	51202040101	INW0411_T1004	COLONY CREEK	_	4A	3			+	4A	_					+ +			-			
WHITE RIVER, EAST FORK WHITE RIVER, EAST FORK	HENRY CO HENRY CO	5120204010020 51202040102	INW0412_01 INW0412_T1003	BIG BLUE RIVER BIG BLUE RIVER	5A 2	4A 4A	2			+ +	4A 4A	_	5A	_		-+-	+			+			
WHITE RIVER, EAST FORK	HENRY CO	51202040102	INW0412_T1003	SUMMIT LAKE RESERVOIR - INLET	3	3	3			1 1	7/		1 1				1 1						-
WHITE RIVER, EAST FORK	HENRY CO	51202040102	INW0412_T1005	SHEETZ DITCH	3	3	3																
WHITE RIVER, EAST FORK	HENRY CO	51202040102	INW0412_T1006	MOON BROOK	3	3	3																
WHITE RIVER, EAST FORK	HENRY CO	51202040103	INW0412_T1007	LICK BRANCH	2	4A	2				4A		\perp										
WHITE RIVER, EAST FORK	HENRY CO	51202040103	INW0413_01	BIG BLUE RIVER	5A		5B		+		4A	_	5A			5B	+ +			_			
WHITE RIVER, EAST FORK WHITE RIVER, EAST FORK	HENRY CO HENRY CO	51202040103 51202040103	INW0413_T1001 INW0413_T1002	MOUND RUN BAKER BRANCH	3	3	3		- - - 	+ +	+	-	+ +	-		-	1 1		 		 		
WHITE RIVER, EAST FORK	HENRY CO	51202040103	INW0413_T1002	GRAY RUN	3	3	3			1 1	++		1 1				1 1						-
WHITE RIVER, EAST FORK	HENRY CO	51202040103	INW0413_T1004	PINK CREEK			3																
WHITE RIVER, EAST FORK	HENRY CO	51202040104	INW0414_01	DUCK CREEK	2	4A	3				4A												
WHITE RIVER, EAST FORK	HENRY CO	51202040104	INW0414_T1004	JAKES BRANCH	2	2	3			\perp			\bot		$oxed{\Box}$		1						
WHITE RIVER, EAST FORK	HENRY CO	5120204010070	INW0414_T1005	DRY FORK	2		3		+	+	4A		+	_	\vdash	-	+	_	\vdash	_	+		
WHITE RIVER, EAST FORK	HENRY CO RUSH CO	5120204010070 51202040105	INW0414_T1006	GOSLIN CREEK	2	4A 4A			- - - 	+	4A 4A		++		\vdash	+	+	-	\vdash	+	+ + -		
WHITE RIVER, EAST FORK WHITE RIVER, EAST FORK	RUSH CO	51202040105	INW0415_01 INW0415_02	BUCK CREEK BUCK CREEK	2	4A 4A		- 	- - -	+ +	4A 4A	+	+ +	+	\vdash	- - 	+		 	+	+ + +		
WHITE RIVER, EAST FORK	HENRY CO	51202040105	INW0415_T1001	BUCK CREEK - UNNAMED TRIBUTARY		3																	
WHITE RIVER, EAST FORK	HENRY CO	5120204010050	INW0416_01	BIG BLUE RIVER	2	4A	5B				4A				2	5B							
WHITE RIVER, EAST FORK	HENRY CO	51202040106	INW0416_02	BIG BLUE RIVER	2	4A	5B				4A					5B							
WHITE RIVER, EAST FORK	HENRY CO	51202040106	INW0416_T1001	WESTWOOD RUN	2		3			\perp	\rightarrow	_	\perp				1 1						
WHITE RIVER, EAST FORK	HENRY CO	51202040106	INW0416_T1002	SAINT CREEK	3	2	3			+	\rightarrow	_	+				+ +			-			
WHITE RIVER, EAST FORK WHITE RIVER, EAST FORK	HENRY CO HENRY CO	51202040106 51202040106	INW0416_T1003 INW0416_T1004	BIG BLUE RIVER - UNNAMED TRIBUTARY BIG BLUE RIVER - UNNAMED TRIBUTARY			3		- 	+	+	_	+		\vdash	++-	+ +			-	 		
WHITE RIVER, EAST FORK	HENRY CO	51202040106	INW0416_T1004	BIG BLUE RIVER - UNNAMED TRIBUTARY			3		 	+ +	++		1 1				1 1			+	 		-
GREAT LAKES	HENRY CO	51202040106	INW0416_T1007	BIG BLUE RIVER - UNNAMED TRIBUTARY	_		3																
WHITE RIVER, EAST FORK	HENRY CO	51202040107	INW0417_01	MONTGOMERY CREEK	2	4A	3				4A												
WHITE RIVER, EAST FORK	HENRY CO	51202040107	INW0417_T1001	CENTRAL CREEK	2	2	3				\rightarrow												
WHITE RIVER, EAST FORK	HENRY CO	51202040108	INW0418_01	BIG BLUE RIVER	_	4A			+	+	4A		+	5B		5B				_			
WHITE RIVER, EAST FORK WHITE RIVER, EAST FORK	RUSH CO RUSH CO	51202040108 51202040108	INW0418_02 INW0418 02A	BIG BLUE RIVER BIG BLUE RIVER - UNNAMED TRIBUTARY	3	4A 3	5B		+	+	4A	-	+	5B		5B	+			-	 		
WHITE RIVER, EAST FORK	RUSH CO	51202040108	INW0418_02A	THREEMILE CREEK	_	2	3			+ +	\rightarrow		+ +										-
WHITE RIVER, EAST FORK	RUSH CO	51202040108	INW0418_T1002	GOOSE CREEK	2	2	3																
WHITE RIVER, EAST FORK	RUSH CO	51202040108	INW0418_T1003	CARTHAGE CREEK	3	3	3																
WHITE RIVER, EAST FORK	RUSH CO	51202040108	INW0418_T1003A	CARTHAGE CREEK - UNNAMED TRIBUTARY	_	3	3						\perp										
WHITE RIVER, EAST FORK	RUSH CO	51202040201	INW0421_01	LITTLE BLUE RIVER	3	4A	3			+	4A	_	+				+ +			-			
WHITE RIVER, EAST FORK WHITE RIVER, EAST FORK	RUSH CO RUSH CO	51202040202 51202040202	INW0422_01 INW0422_T1001	BEAVER MEADOW CREEK LINN CREEK	3	4A 4A	3		- 	+	4A 4A	_	+		\vdash	++-	+ +			-	 		
WHITE RIVER, EAST FORK		51202040203	INW0423_01	LITTLE BLUE RIVER		4A	-			1 1	4A		1 1				1 1			+			
	RUSH CO	51202040203	_	GILSON CREEK	_	4A					4A												
WHITE RIVER, EAST FORK	RUSH CO	51202040203	INW0423_T1001A	GILSON CREEK - UNNAMED TRIBUTARY		4A					4A												
WHITE RIVER, EAST FORK	RUSH CO	51202040203		GILSON CREEK		4A				\perp	4A	_	\perp				1 1						
WHITE RIVER, EAST FORK WHITE RIVER, EAST FORK	SHELBY CO	51202040204 51202040204	INW0424_01	LITTLE BLUE RIVER COTTON RUN		2 2	_			+	\rightarrow	_	+				+ +		\vdash	-			
WHITE RIVER, EAST FORK	SHELBY CO SHELBY CO	51202040204	INW0424_T1001 INW0424_T1002	MANILLA BRANCH	_	2					++		+++				+ +			+			
WHITE RIVER, EAST FORK	SHELBY CO	51202040205	INW0425_01	LITTLE BLUE RIVER	_	4A					4A												
WHITE RIVER, EAST FORK	SHELBY CO	51202040205	INW0425_01A	LITTLE BLUE RIVER - UNNAMED TRIBUTARY	_	3																	
WHITE RIVER, EAST FORK	SHELBY CO	51202040205		LITTLE BLUE RIVER - UNNAMED TRIBUTARY		4A		Ţ	\bot	\bot	4A		\bot \bot		igsqcut	\perp	$+ \mathbb{I}$						
WHITE RIVER, EAST FORK	SHELBY CO	51202040205		LITTLE BLUE RIVER - UNNAMED TRIBUTARY		4A				\perp	4A					-	1			_			
WHITE RIVER, EAST FORK WHITE RIVER, EAST FORK	HANCOCK CO HANCOCK CO	51202040301 51202040301	INW0431_01 INW0431 T1001	BRANDYWINE CREEK WILLOW BRANCH	_	2 2		-	- - -	+	++	_	++		\vdash	+	++		\vdash	+	+ + -		
WHITE RIVER, EAST FORK	HANCOCK CO	51202040301	INW0431_11001	BRANDYWINE CREEK	_	2		-	+++	+	++	_	+	_			++		 	+	+ + +		
WHITE RIVER, EAST FORK	HANCOCK CO	51202040302	INW0432_02	BRANDYWINE CREEK	_	2			 	+ +	 	_	+ +	+			+ +			+	 		
WHITE RIVER, EAST FORK	HANCOCK CO	51202040302	INW0432_T1001	POTTS DITCH TRIBUTARYS	2	2	3																
WHITE RIVER, EAST FORK	HANCOCK CO	51202040302	INW0432_T1002	POTTS DITCH		2				\bot			\bot \bot \bot				$\perp \top$						
WHITE RIVER, EAST FORK	SHELBY CO	51202040303	INW0433_01	BRANDYWINE CREEK		4A			+++	+	4A	-	+			-	+		\vdash	-	+		
WHITE RIVER, EAST FORK WHITE RIVER, EAST FORK	SHELBY CO SHELBY CO	51202040303 51202040303	INW0433_01A INW0433_T1002	BRANDYWINE CREEK WILLIAMSON DITCH	_	3 4A		-	- - -	+	4A	_	++		\vdash	+	++		\vdash	+	+ + -		
WHITE RIVER, EAST FORK	SHELBY CO	51202040303	INW0433_11002 INW0433_T1003	HILLS BRANCH	_	2 2		- 	- - -	+ +	4A	+	+ +	+	\vdash	- - 	+		 	+	+ + +		
WHITE RIVER, EAST FORK	SHELBY CO	51202040304	INW0434_01	BRANDYWINE CREEK	_	4A		\vdash	 	+ +	4A	\dashv	+				+			+	 		
	SHELBY CO	51202040304	INW0434_T1001	SWAMP CREEK	2	2	3																
	SHELBY CO	51202040304	INW0434_T1002	GOODRICH DITCH	_	3				$\perp \Box$			\bot				$\bot \bot$						
	SHELBY CO	51202040304		CLARK DITCH	_	2			+	+	\rightarrow		+	_	\vdash	+	+	_	\vdash	_	+		
WHITE RIVER, EAST FORK	PHETRA CO	51202040304	INW0434_T1004	BRANDYWINE CREEK - UNNAMED TRIBUTARY	3	3	5										1 1						

BASIN	COUNTY	HYDROLOGIC UNIT CODE	ASSESSMENT UNIT ID	ASSESSMENT UNIT NAME		/st	SE SE SE SE SE SE SE SE SE SE SE SE SE S	\$ 10 m Sugar's		S OUT	1501	S OUD	origin .	, sigt		or contraction of the contractio	SCIRA E	SH THE CO	SE LANDER		durite S	idig su	5 or gar	ORUS (LITA)	0 0 0 0 0 0 0 0 0 0 0 0 0 0 0 0 0 0 0	ST. L.	
						JAIR		COM STICK	, mon	SMITH	SKIDY S			\ \\\	GR STR	SVIREY .			WING S		7		//	/ 2K)/		7 /	/ ½/
MULTE DIVED FACT FORK			INDA/OAAA OA		P	2/ 87		/ 43/ 43/	VIN.	<u> </u>	/ <u>@</u> /	40/	35/ 45	'/ &'/	HR!	41, 41,	/ %/	%) Y	/ o /	\ _\ \\\\\\\\\\\\\\\\\\\\\\\\\\\\\\\\\\	/ /	/ /		//		/ /	
WHITE RIVER, EAST FORK WHITE RIVER, EAST FORK	HENRY CO	51202040401	INW0441_01 INW0441 T1001	HENDRICKS BROOK	2	_	5B 3		+	+ +	-+	_	4A 4A		-	+ +	5B			-				+ +	-		
WHITE RIVER, EAST FORK	HANCOCK CO	31202040401	INW0441_T1001	GRAIN CREEK	2	_	3				_	_	4A			1 1								1 1			
WHITE RIVER, EAST FORK			INW0441_T1003			4A	3						4A			1 1											
WHITE RIVER, EAST FORK	HANCOCK CO	51202040402	INW0442_01	SUGAR CREEK	5A	4A	3					5A	4A				5 <i>A</i>										
WHITE RIVER, EAST FORK	MADISON CO	51202040402	INW0442_T1001	HAM DITCH	3	3	3									\perp											
WHITE RIVER, EAST FORK	HANCOCK CO	51202040402	INW0442_T1002	MARSH AND TREES DITCH	2		3		_	+	_	_	4A		_	+		_		_	+			+ +		-	
WHITE RIVER, EAST FORK WHITE RIVER, EAST FORK	HANCOCK CO HANCOCK CO	5120204060030 51202040403	INW0443_01 INW0443_T1001	SUGAR CREEK RICHEY DITCH	2	4A 3	3		+	+	-+		4A		-	+ +								+ +	-		
WHITE RIVER, EAST FORK	HANCOCK CO	51202040403	INW0443_T1001	SHORE DITCH	3				-	+ +	_	_			-	+ +				+	+ +	-		+ +	-	+ +	
WHITE RIVER, EAST FORK	HANCOCK CO	51202040404	INW0444_01	LITTLE SUGAR CREEK		3	_																				
WHITE RIVER, EAST FORK	HANCOCK CO	51202040404	INW0444_T1001	WILSON DITCH	3	3	3																				
WHITE RIVER, EAST FORK	HANCOCK CO	51202040404	INW0444_T1002	THOMPSON DITCH	2																						
WHITE RIVER, EAST FORK	HANCOCK CO	51202040405	INW0445_01	SUGAR CREEK	_	4A	_		+	+	\dashv	-	4A	\vdash		+		+	\vdash		+	-	_	+	_	+	
WHITE RIVER, EAST FORK WHITE RIVER, EAST FORK	SHELBY CO SHELBY CO	51202040405 51202040405	INW0445_02	SUGAR CREEK SUGAR CREEK	2		_		+	+	+	+	4A	\vdash	_	+		+	\vdash	_	+	-+		+		+	
WHITE RIVER, EAST FORK	HANCOCK CO	51202040405	INW0445_03 INW0445_T1001	LEARY WEBER DITCH		3	_		+	++	\dashv	_	+			+	+	+			+	-+	-	+		+	
WHITE RIVER, EAST FORK	HANCOCK CO	5120204060040	INW0445_T1001	PARKER DITCH	2	_	_			+ +	\dashv		+		+	+	+			+	1 1	-		+ +		+	+
WHITE RIVER, EAST FORK	HANCOCK CO	5120204060040	INW0445_T1003	KIRKHOFF DITCH		4A							4A														
WHITE RIVER, EAST FORK	MARION CO	51202040501	INW0451_01	GRASSY CREEK	2	2	_																				
WHITE RIVER, EAST FORK	MARION CO	51202040501	INW0451_02	GRASSY CREEK	2	_	_				\Box					$oxed{\Box}$								$\perp \perp \Gamma$			
WHITE RIVER, EAST FORK	MARION CO	51202040501	INW0451_T1001	MORRIS DITCH	_	3	_		_	1 1	_										+			 			
WHITE RIVER, EAST FORK	MARION CO	51202040501	INW0451_T1002	OPOSSUM RUN	_	2	_			+ +	-					+		+			+ +			+ +	-	-	
WHITE RIVER, EAST FORK WHITE RIVER, EAST FORK	MARION CO HANCOCK CO	51202040501 51202040502	INW0451_T1003 INW0452_01	ZION CREEK BUCK CREEK		2	_		_	+		_	+		_	+		+		-	+			+ +		+	+
WHITE RIVER, EAST FORK	HANCOCK CO	51202040502	INW0452_01	BUCK CREEK	2	_	_		-	+ +	-	-	+		-	+ +		+		-	+ +			+ +	-	+	
WHITE RIVER, EAST FORK	HANCOCK CO	51202040503	INW0453 01	LITTLE SUGAR CREEK, WEST	2	_	3			1 1						1 1					1					1 1	
WHITE RIVER, EAST FORK	HANCOCK CO	51202040503	INW0453_T1001	WEST LITTLE SUGAR CREEK-BUCK CREEK	2	2	3																				
WHITE RIVER, EAST FORK	SHELBY CO	51202040504	INW0454_01	BUCK CREEK	_	4A	3						4A														
WHITE RIVER, EAST FORK	SHELBY CO	51202040504	INW0454_02	BUCK CREEK	3		3			\perp																	
WHITE RIVER, EAST FORK	MARION CO	51202040504	INW0454_T1001	BREIER CREEK		2	_		_	+		_	١.,		_	_				_	1			-	_	1	
WHITE RIVER, EAST FORK WHITE RIVER, EAST FORK	MARION CO SHELBY CO	51202040504 51202040504	INW0454_T1002 INW0454_T1003	DOE CREEK BIG RUN	2	4A 4A	3		_	+		_	4A 4A		_	+		+			+			+ +		+	
WHITE RIVER, EAST FORK	SHELBY CO	51202040504	INW0454_T1003	WILDCAT BROOK	2	_	3		-	+ +	-	-	4A		-	+ +		+		-	+ +			+ +	-	+	+
WHITE RIVER, EAST FORK	MARION CO	51202040504	INW0454 T1005	WILDCAT RUN	2	-	3			1 1						1 1					1					1 1	
WHITE RIVER, EAST FORK	JOHNSON CO	5120204050050	INW0455_T1044	DRIFTWOOD RIVER	2	2	3			1 1																	
WHITE RIVER, EAST FORK	JOHNSON CO	51202040601	INW0461_01	YOUNGS CREEK	2	4A	3						4A														
WHITE RIVER, EAST FORK	JOHNSON CO	51202040601	INW0461_T1004	GRASSY CREEK	2	-	3			\perp																	
WHITE RIVER, EAST FORK	JOHNSON CO	51202040601	INW0461_T1005	GRASSY FORK, EAST	2		3		_	+		_	١.,		_	_				_	1			-	_	1	
WHITE RIVER, EAST FORK WHITE RIVER, EAST FORK	JOHNSON CO	51202040601 51202040602	INW0461_T1006 INW0462 01	MOORES CREEK HURRICANE CREEK	2	4A 4A	_		_	+		_	4A 4A		_	+		+			+			+ +		+	
WHITE RIVER, EAST FORK	JOHNSON CO	31202040002	INW0462_01	HOMMCANE CREEK	_	3	_		-	+ +	-	_	4/4		-	+ +				+	+ +	-		+ +	-	+ +	+
WHITE RIVER, EAST FORK			INW0462 T1002			3	_			1 1						1 1					1					1 1	
WHITE RIVER, EAST FORK	JOHNSON CO	51202040603	INW0463_01	YOUNGS CREEK	2	4A	3						4A														
WHITE RIVER, EAST FORK	JOHNSON CO	51202040603	INW0463_T1001	BREWER DITCH		3	_																				
WHITE RIVER, EAST FORK	JOHNSON CO	51202040603	INW0463_T1002	CANARY DITCH		4A	_		_	+		_	4A								\perp			\perp			
WHITE RIVER, EAST FORK	JOHNSON CO	51202040603	INW0463_T1003	RAY CREEK		4A	_		_	+	_	_	4A		_	+		_		_	+			+ +		-	
WHITE RIVER, EAST FORK WHITE RIVER, EAST FORK	JOHNSON CO JOHNSON CO	51202040604 51202040604	INW0464_01 INW0464_02	YOUNGS CREEK YOUNGS CREEK		4A 4A	_		+	+ +	+	+	4A 4A	\vdash	+	+	-	+	-	-	+	+		+		+ +	+
WHITE RIVER, EAST FORK	JOHNSON CO	51202040604	INW0464_02	YOUNGS CREEK - UNNAMED TRIBUTARY	_	3	_		\dashv	+ +	\dashv	\dashv	7/1			+					+ +	-+	_	+ +	1	+ +	+
WHITE RIVER, EAST FORK	JOHNSON CO	51202040604	INW0464_T1005	BUCKHART CREEK	_	4A	_		\neg	1 1	\dashv		4A											† †	1	1 1	1
WHITE RIVER, EAST FORK	JOHNSON CO	51202040604	INW0464_T1006	BUCKHART CREEK - UNNAMED TRIBUTARY	3	3	3																				
WHITE RIVER, EAST FORK	JOHNSON CO	51202040604	INW0464_T1007	BUCKHART CREEK - UNNAMED TRIBUTARY		3	_									П											
WHITE RIVER, EAST FORK	JOHNSON CO	51202040604	INW0464_T1008	AMITY DITCH	_	2				+			\perp			\perp					$\downarrow \downarrow \downarrow$	_		+		\sqcup	
WHITE RIVER, EAST FORK	SHELBY CO	5120204080030	INW0471_01	SNAIL CREEK		4A	_		_	+	_		4A	\vdash	_	+	-	+	\vdash	_	+		_	+		+	
WHITE RIVER, EAST FORK WHITE RIVER, EAST FORK	JOHNSON CO JOHNSON CO	51202040701 51202040701	INW0471_01A INW0471_T1001	MACDOUGALL DITCH SNODGRASS DITCH	_	3 4A	_		+	+	+	+	4A	\vdash	+	+	-+	+	\vdash	-	+	_	-	+		+	+
WHITE RIVER, EAST FORK	SHELBY CO	51202040701	INW0471_T1001	SEXTON DITCH		4A	_		+	+ +	\dashv	\dashv	4A	\vdash	+	+	-+	+	\vdash	+	+	\dashv	\dashv	+	-	+	+
WHITE RIVER, EAST FORK	SHELBY CO	5120204080030	INW0471_T1002	SNAIL CREEK - UNNAMED TRIBUTARY		3	_		+	1 1	\dashv		 "` 		\dashv	+ +			\vdash		1 1			+ +		+	+
WHITE RIVER, EAST FORK	SHELBY CO	51202040701	INW0471_T1004	DRY FORK		3					\neg						1				1 1			1 1			
WHITE RIVER, EAST FORK	JOHNSON CO	51202040702	INW0472_01	LITTLE SUGAR CREEK		4A				П			4A			Ш					Ш						
WHITE RIVER, EAST FORK	JOHNSON CO	51202040702	INW0472_T1001	LEATHERWOOD CREEK	_	4A	_					5A	4A		5A	1					\bot			$\perp \perp$			
WHITE RIVER, EAST FORK	JOHNSON CO	51202040701	INW0472_T1002	LEATHERWOOD CREEK - UNNAMED TRIBUTARY	_	3	_		\perp	+	\dashv		+	\vdash		+		+	$\vdash \vdash$		+	_		+		+	
WHITE RIVER, EAST FORK WHITE RIVER, EAST FORK	JOHNSON CO JOHNSON CO	51202040702 51202040701	INW0472_T1003 INW0472_T1004	FLAT BRANCH CUTSINGER DITCH	_	2 4A	_		_	+	-+	_	4A		_	+		+		_	+	_	_	+		+	
WITH NIVER, EAST FURK	JOHNSON CO	51202040701	INW0472_11004 INW0473 01	SUGAR CREEK		4A 4A	_		+	+		-	4A 4A	\vdash	+	+	-	+	\vdash		+	-	-	+	_	++	

BASIN	COUNTY	HYDROLOGIC UNIT CODE	ASSESSMENT UNIT ID	ASSESSMENT UNIT NAME		strukt.	E CONTROL STATE	Junte de la la la la la la la la la la la la la	gail suggi	out of	al light	Diff of	GEN COM		40 20 20 20 20 20 20 20 20 20 20 20 20 20		A LEGIST OF A	n teller significant significa	\$\\\\\\\\\\\\\\\\\\\\\\\\\\\\\\\\\\\\\	/ 24 24	THE STATE OF THE S	S. Ling Victorials	Squed
					1	<u>»/ &/</u>	the siles	MOL	Profes (Pri	V 8	1904	89 E9	(4th 1	EL MAL	MGE 101	Marie Vo	\$\\\\\\\\\\\\\\\\\\\\\\\\\\\\\\\\\\\\\	8/ <u>/</u>					
WHITE RIVER, EAST FORK WHITE RIVER, EAST FORK	JOHNSON CO JOHNSON CO	51202040703 51202040704	INW0473_T1001 INW0474 01	SUGAR CREEK - UNNAMED TRIBUTARY SUGAR CREEK		3 3 4A 2		-				4A			+++			\vdash					+
WHITE RIVER, EAST FORK	JOHNSON CO	51202040704		SUGAR CREEK - UNNAMED TRIBUTARY		3 3			+ + +			44	1		+ +								
WHITE RIVER, EAST FORK	SHELBY CO	51202040704		GIBSON DITCH		2 3																	
WHITE RIVER, EAST FORK	SHELBY CO	51202040704	_	MCCUE MEDSKER DITCH		2 3						$\perp \perp$											
WHITE RIVER, EAST FORK	JOHNSON CO	51202040705	INW0475_01	SUGAR CREEK		2 2		_	+			++	_		+						+		
WHITE RIVER, EAST FORK WHITE RIVER, EAST FORK	SHELBY CO SHELBY CO	5120204070050 5120204070050		BIG RUN HUNTER DITCH		3 3		-	+ + +			+ +	-					 			 		+
WHITE RIVER, EAST FORK	JOHNSON CO	51202040705	_	HERRIOTTS CREEK		4A 3						4A									 		
WHITE RIVER, EAST FORK	HANCOCK CO	51202040801	_	SIXMILE CREEK	2	2 3																	
WHITE RIVER, EAST FORK	HANCOCK CO	51202040801	_	SMITH DITCH		2 3			+			++			\perp								
WHITE RIVER, EAST FORK	SHELBY CO	5120204080010	_	SUGAR CREEK-BROAD RIPPLE CAMP		3 2 4A 3		_	+		_	4A	-		+	_				-	+		
WHITE RIVER, EAST FORK WHITE RIVER, EAST FORK	JOHNSON CO	51202040802 51202040802	INW0482_01 INW0482_01A	SIXMILE CREEK RIDGE RUN		4A 3		-	+ + +			4A 4A	-					 			 		+
WHITE RIVER, EAST FORK	RUSH CO	51202040802	_	ANTHONY CREEK		4A 3						4A									 		
WHITE RIVER, EAST FORK	HANCOCK CO	51202040802		DILLY CREEK	2	4A 3						4A											
WHITE RIVER, EAST FORK	HANCOCK CO	51202040803	INW0483_01	NAMELESS CREEK		4A 3						4A			\bot			$\perp \perp$					
WHITE RIVER, EAST FORK	HANCOCK CO	51202040804	_	BIG BLUE RIVER		4A 3		_	+			4A	_		+			\vdash			+		
WHITE RIVER, EAST FORK WHITE RIVER, EAST FORK	JOHNSON CO SHELBY CO	51202040804 51202040804	_	BIG BLUE RIVER - UNNAMED TRIBUTARY BIG BLUE RIVER - UNNAMED TRIBUTARY		4A 3		+	+		-	4A 4A	+		+			+ +	-	+	+ + + +		
WHITE RIVER, EAST FORK	SHELBY CO	51202040804	INW0484_T1003	PRAIRIE BRANCH		4A 3		+	+ + +			4A								+	 		+
WHITE RIVER, EAST FORK	SHELBY CO	51202040805		BIG BLUE RIVER		4A 3						4A											
WHITE RIVER, EAST FORK	SHELBY CO	5120204020070	INW0485_02	BIG BLUE RIVER		4A 3						4A											
WHITE RIVER, EAST FORK	SHELBY CO	51202040805	INW0485_03	BIG BLUE RIVER		2 3			+			 	_		\perp			\vdash					
WHITE RIVER, EAST FORK WHITE RIVER, WEST FORK	SHELBY CO SHELBY CO	51202040805 51202040807	_	BIG BLUE RIVER - UNNAMED TRIBUTARY SHAW DITCH - UNNAMED TRIBUTARY		4A 3		-	+++			4A 4A	-		+++						+		
WHITE RIVER, EAST FORK	SHELBY CO	51202040807	INW0485_T1001A	FORMAN BRANCH	_	2 3		+	+ + +		-	4A	+		+++			 	+	+			
WHITE RIVER, EAST FORK	SHELBY CO	51202040806	INW0486_01	BIG BLUE RIVER		4A 2						4A											
WHITE RIVER, EAST FORK	SHELBY CO	51202040806	INW0486_02	BIG BLUE RIVER	2	4A 5E	3					4A					5B						
WHITE RIVER, EAST FORK	SHELBY CO	51202040806	_	BIG BLUE RIVER - UNNAMED TRIBUTARY		4A 3						4A									\bot		
WHITE RIVER, EAST FORK	SHELBY CO	51202040806	_	BIG BLUE RIVER - UNNAMED TRIBUTARY		4A 3		-	+			4A 4A	-		+			\vdash		-	+		
WHITE RIVER, EAST FORK WHITE RIVER, EAST FORK	SHELBY CO JOHNSON CO	51202040806 51202040807	INW0486_T1003 INW0487 01	HOWELL DITCH BIG BLUE RIVER		2 5		+	+++			4A	+				5B			+	 		+
WHITE RIVER, EAST FORK	SHELBY CO	51202040807	_	SHAW DITCH		2 3		+					+				35				1 1 1 1		+
WHITE RIVER, EAST FORK	SHELBY CO	51202040805	INW0487_T1001A	SHAW DITCH - UNNAMED TRIBUTARY	3	2 3																	
WHITE RIVER, EAST FORK	SHELBY CO	51202040807	_	BIG BLUE RIVER - UNNAMED TRIBUTARY		2 3			+			\perp			\perp								
WHITE RIVER, EAST FORK WHITE RIVER, EAST FORK	JOHNSON CO BARTHOLOMEW CO	5120204090010 51202040901	_	EAST GRASSY CREEK SADDLE CREEK		4A 3		_	+			4A	-					 		-	+		
WHITE RIVER, EAST FORK	BARTHOLOMEW CO	51202040901	INW0491_02 INW0491 T1001	MUD CREEK		3 3		-				++	-		+++			\vdash		+	++++		+
WHITE RIVER, EAST FORK	BARTHOLOMEW CO	51202040901		SADDLE CREEK - UNNAMED TRIBUTARY		3 3															 		+
WHITE RIVER, EAST FORK	BARTHOLOMEW CO	51202040902	INW0492_01	NINEVEH CREEK	2	3 3																	
WHITE RIVER, EAST FORK	BARTHOLOMEW CO	51202040902	INW0492_02	NINEVEH CREEK		3 3						$\perp \perp$											
WHITE RIVER, EAST FORK WHITE RIVER, EAST FORK	BARTHOLOMEW CO BARTHOLOMEW CO	51202040902		NINEVEH CREEK - UNNAMED TRIBUTARY NINEVEH CREEK - UNNAMED TRIBUTARY		3 3			+			+	_		+					-	+		
WHITE RIVER, EAST FORK	BARTHOLOMEW CO	51202040902 51202040903	INW0492_T1002 INW0493_01	DRIFTWOOD RIVER		4A 3		+	+++			4A	+							+	 		+
WHITE RIVER, EAST FORK	BARTHOLOMEW CO	51202040903	INW0493_T1001	DRIFTWOOD RIVER - UNNAMED TRIBUTARY		3 3						+ " +									1 1 1 1		
WHITE RIVER, WEST FORK	BARTHOLOMEW CO	51202040903	INW0493_T1002	LICK CREEK	3	3 3																	
WHITE RIVER, WEST FORK	BARTHOLOMEW CO	51202040903		MUDDY BRANCH		3 3			+			1			\perp			\vdash					
WHITE RIVER, EAST FORK WHITE RIVER, EAST FORK	JOHNSON CO BARTHOLOMEW CO	5120204090030 51202040904		BREWER DITCH DRIFTWOOD RIVER		4A 3		+	+			4A 4A	-		+	-		+	+	+	+ + + + +		+
	BARTHOLOMEW CO	51202040904		DRIFTWOOD RIVER - UNNAMED TRIBUTARY		3 3			+ + +			44	1		+ +								
	BARTHOLOMEW CO	51202040904		DRIFTWOOD RIVER - UNNAMED TRIBUTARY		3 3						1 1											
	BARTHOLOMEW CO	51202040904		CATHERINE CREEK		3 3																	
,	BARTHOLOMEW CO	51202040904		CATHERINE CREEK		3 3			+		_	+		$\vdash \vdash$	+			\vdash	\perp	_	+		1
WHITE RIVER, EAST FORK WHITE RIVER, EAST FORK	BARTHOLOMEW CO BARTHOLOMEW CO	51202040904 51202040904		WOLF CREEK WOLF CREEK		3 3		+	+ + -	-	_	+	-	 	+			+		+	++++		
WHITE RIVER, EAST FORK	JOHNSON CO	5120204090080	INW0494_11006	HERRIOTTS CREEK (DOWNSTREAM OF PISGAH LAKE)		3 3		+	+++	-	_	++	_	 	++	+		+	+	+	+ + + +		+
WHITE RIVER, EAST FORK	HENRY CO	5120204010010		SUMMIT LAKE		3 2		\dashv	+ + +	-+		+	\dashv		++					+	1 1 1		
WHITE RIVER, EAST FORK	JOHNSON CO	5120204100030		BELL LAKE	3	3 3																	
WHITE RIVER, EAST FORK	SHELBY CO	5120204030070		BURNSIDE PIT		3 3		\bot	\bot			$\perp \perp$	\perp						\bot	\bot			
WHITE RIVER, EAST FORK	JOHNSON CO	5120204100020	INW04P1055_00	CAROLYN LAKE		3 3			+			++	_	$\vdash \vdash$	++	_		++	+	+	 		
WHITE RIVER, EAST FORK WHITE RIVER, EAST FORK	HENRY CO BROWN CO	5120204010080 5120204100020		CASTLE LAKE CORDRY LAKE		3 3		+	+ + +	\vdash	+	+	+	\vdash	++	-		+ +	+	+	+ + + +	_	+
WHITE RIVER, EAST FORK	JOHNSON CO	5120204100020		DEARMIN LAKE		3 3		+	1 1	 		+ +	+	\vdash	++			 	+	+	+ + + +		+
WHITE RIVER, EAST FORK	RUSH CO	5120204010140		FRANK ALEXANDER LAKE		3 3														╧			
WHITE RIVER, EAST FORK	HENRY CO	5120204010040	INW04P1060_00	GIBONEY LAKE	3	3 3																	

BASIN	COUNTY	HYDROLOGIC UNIT CODE	ASSESSMENT UNIT ID	ASSESSMENT UNIT NAME	/ N	diricité de la constitución de l	St. St. St. St. St. St. St. St. St. St.	STANGE WAS	de standi	S CHURIDE	Sel so			cinut /	arte ace	Connunt Connunt Conscipling	NE STORY SEE	A SE SE SE SE SE SE SE SE SE SE SE SE SE		Julie Ja	20045	AT STORY OF STATE OF	350H001
WHITE RIVER, EAST FORK	JOHNSON CO	5120204100020	INW04P1061_00	HANTS LAKE		3	3				_												
WHITE RIVER, EAST FORK WHITE RIVER, EAST FORK	JOHNSON CO HENRY CO	5120204100020 5120204010080	INW04P1062_00 INW04P1063_00	HOOD LAKE HAVEN, LAKE	_	3	3	\vdash	-	+	+		\vdash	-	+ +	+		+	\vdash				_
WHITE RIVER, EAST FORK	JOHNSON CO	5120204100020	INW04F1063_00	PEOGA LAKE	-		3		+	+ +	+ +	-		-	+ +	+							
WHITE RIVER, EAST FORK	HANCOCK CO	5120204020010	INW04P1065_00	PERRY LAKE		3	3																
WHITE RIVER, EAST FORK	JOHNSON CO	5120204090080	INW04P1066_00	PISGAH LAKE	3	3	3																
WHITE RIVER, EAST FORK	JOHNSON CO	5120204100020	INW04P1067_00	PRINCES WHITE LAKE	3	3	3																
WHITE RIVER, EAST FORK	JOHNSON CO	5120204100020	INW04P1068_00	RILEY LAKE	3	3	3		_	+			\vdash	_		+					_		
WHITE RIVER, EAST FORK WHITE RIVER, EAST FORK	JOHNSON CO	5120204040030 5120204090070	INW04P1069_00 INW04P1070 00	ROBERTS LAKE SAUNDERS LAKE	3	3	3	\vdash	-	+	+	-	\vdash	-	+ +	+		+	\vdash				+
WHITE RIVER, EAST FORK	HANCOCK CO	5120204060050	INW04P1071 00	SPRING LAKE	3	3	3				1 1					1 1	++						
WHITE RIVER, EAST FORK	JOHNSON CO	5120204100030	INW04P1072_00	STONE ARCH LAKE	3	3	3																
WHITE RIVER, EAST FORK	BARTHOLOMEW CO	5120204100070	INW04P1073_00	THOMPSON LAKE	3	3	3																
WHITE RIVER, EAST FORK	HENRY CO	5120204010050	INW04P1074_00	BIG BLUE RESERVOIR NO. 13	3	3	3																
WHITE RIVER, EAST FORK	BARTHOLOMEW CO	5120204100080	INW04P1075_00	YOUTH CAMP LAKE			3	\vdash		+	+		\vdash		\vdash	+	-++		\vdash			+	
WHITE RIVER, EAST FORK WHITE RIVER, EAST FORK	JOHNSON CO	5120204100080 5120204100020	INW04P1076_00 INW04P1077 00	TERRACE LAKE NORTH EAST LAKE		3	3	 	-+	++	+	_	\vdash	_	+ +	+	++	+	\vdash	+		- 	_
WHITE RIVER, EAST FORK	JOHNSON CO	5120204100020	INW04P1077_00	NORTH LAKE			3	 		+ +	+ +	_			 	+			\vdash	1 1		- 	
WHITE RIVER, EAST FORK	JOHNSON CO	5120204100020	INW04P1079_00	EAST LAKE	_	3	_															<u> </u>	
WHITE RIVER, EAST FORK	JOHNSON CO	5120204090080	INW04P1080_00	BEAVER BOTTOM LAKE	3	3	3																
WHITE RIVER, EAST FORK	JOHNSON CO	5120204090080	INW04P1081_00	MINK MEADOW MARSH			3		_	+			\vdash			\perp			\vdash				
WHITE RIVER, EAST FORK	JOHNSON CO	5120204090080	INW04P1082_00	POSSUM PUDDLE	3		3	\vdash	_	+			\vdash			+			\vdash				
WHITE RIVER, EAST FORK WHITE RIVER, EAST FORK	JOHNSON CO JOHNSON CO	5120204090080 5120204090080	INW04P1083_00 INW04P1084_00	HONKER HAVEN COYOTE MARSH			3		-	+ +	1 1			-	+ + -	+		+	\vdash				+
WHITE RIVER, EAST FORK	JOHNSON CO	5120204090080	INW04F1084_00	MALLARD MARSH			3							-									+
WHITE RIVER, EAST FORK	JOHNSON CO	5120204100010	INW04P1086_00	PLOVER PIT	3	3	3									1 1							
WHITE RIVER, EAST FORK	JOHNSON CO	5120204100010	INW04P1087_00	SANDPIPER PIT		3	3																
WHITE RIVER, EAST FORK	HENRY CO	5120204010040	INW04P1088_00	BIG BLUE RESERVOIR NO. 14			3		_	+			\vdash			\perp			\vdash				
WHITE RIVER, EAST FORK	HENRY CO	5120204010090	INW04P1089_00	BIG BLUE RESERVOIR NO. 7-A		3	3		-	+ +	+ +		 	_		+ +		+				- - - 	
WHITE RIVER, EAST FORK WHITE RIVER, EAST FORK	HENRY CO HENRY CO	5120204010090 5120204010030	INW04P1090_00 INW04P1091 00	RAYSVILLE LAKE BIG BLUE RESERVOIR NO. 15		3	3		-	+ +	1 1			-	+ + -	+		+	\vdash				+
WHITE RIVER, EAST FORK	HANCOCK CO	5120204060030	INW04P1092 00	SUGAR HILLS LAKE	3	3	3									1 1							
WHITE RIVER, EAST FORK	RUSH CO	5120204010130	INW04P1093_00	UPPER BIG BLUE NO. 2	3	3	3																
WHITE RIVER, EAST FORK	RUSH CO	5120204010120	INW04P1094_00	BIG BLUE NO. 3	3	3	3																
WHITE RIVER, EAST FORK	HENRY CO	51202050101	INW0511_01	FLATROCK RIVER	2	4A	3		_	+		4A	\vdash	_		+					_		
WHITE RIVER, EAST FORK WHITE RIVER, EAST FORK	HENRY CO HENRY CO	51202050101 51202050101	INW0511_T1001 INW0511_T1002	MILLVILLE DRAIN PEBBLE RUN	3	3	3	\vdash	-	+	-		\vdash		+ +	+	-+	_					
WHITE RIVER, EAST FORK	HENRY CO	51202050101	INW0511_T1002	MUD RUN	3	4A	3					4A		-									
WHITE RIVER, EAST FORK	HENRY CO	51202050101	INW0511_T1004	GRAVEL RUN	3	3	3									1 1							
	HENRY CO	51202050102	INW0512_00	FLATROCK RIVER-ARMS NO. 1 & 2	2		3					4A											
WHITE RIVER, EAST FORK		5120205010040	INW0512_01	FLATROCK RIVER		4A					_	4A											
	HENRY CO	5120205010040 5120205010070	_	MERCER DITCH FLATROCK RIVER - UNNAMED TRIBUTARY		4A 4A			-	+ +	+ +	4A 4A		_		+ +		+				- - - 	_
	RUSH CO RUSH CO		_	SHAWNEE, NORTH FORK		4A 4A		 	-+	++	+	4A 4A		+	++-	+	++		\vdash	++	-+	- 	+
	FAYETTE CO	51202050103	INW0513_T1001	SHAWNEE NORTH FORK		3				<u> </u>													
WHITE RIVER, EAST FORK			INW0513_T1002			4A						4A											
	RUSH CO	51202050104	INW0514_01	FLATROCK RIVER		4A		\vdash		+	+	4A			+	+		\rightarrow	$\vdash \vdash$				
	RUSH CO RUSH CO	51202050104 51202050104	INW0514_02 INW0514 T1001	FLATROCK RIVER MILES DITCH		4A 4A		 	_	+	+	4A 4A			+ +	+		-	\vdash		_	- 	-
	RUSH CO	51202050104	INW0514_11001 INW0514_T1002	PRINE DITCH		4A 4A	_	 	-	+ +	+	4A 4A			+ +	+		+	\vdash			 	+
	RUSH CO	5120205010090	INW0514_T1002	WIKOFF DITCH		4A	_	 		+ +		4A			 	+					-	 	
WHITE RIVER, EAST FORK	RUSH CO	51202050104	INW0514_T1004	SHANKATANK CREEK	2	2	3																
	RUSH CO	5120205010090		GLIDDEN DITCH		3																	
	RUSH CO	5120205010090		GLIDDEN ARM		3		\vdash		+	+		\vdash		+	+		\rightarrow	$\vdash \vdash$				
	RUSH CO RUSH CO	5120205010130 51202050201	INW051D_T1003 INW0521 01	FLATROCK RIVER-PLUM CREEK CHURCH LITTLE FLATROCK RIVER		4A 3	_	 		++	+	4A	\vdash		+	+		-	\vdash			- 	
	RUSH CO	51202050201	INW0521_01 INW0521 T1001	FRAZEE CREEK		3	_	 	-+	+ +	+	_	+	+	+ +	+	++		\vdash	++	+	- 	+
	RUSH CO	51202050201	INW0521_T1002	LITTLE FLATROCK CREEK - UNNAMED TRIBUTARY		3			\neg	+ +					 	\dagger				+		 	
WHITE RIVER, EAST FORK	RUSH CO	51202050201	INW0521_T1003	LITTLE FLATROCK CREEK - UNNAMED TRIBUTARY	2	3	2																
	RUSH CO	5120205020010	INW0521_T1004	FLATROCK RIVER-GRAVEL PITS		4A		igsquare		$\perp \perp$	$oldsymbol{\perp}$	4A	\Box			$\downarrow \Box$			oxdot	\bot	\Box		
	RUSH CO	51202050202	INW0522_01	LITTLE FLATROCK RIVER		2		\vdash	-+	++	+		\vdash	-	+	+	-+	+	\vdash	+			+
	RUSH CO RUSH CO	51202050202 51202050202	INW0522_T1001 INW0522_T1002	MOORE DITCH LICK CREEK		3		 	-	+ +	+	_	+	+	+ +	+		+	\vdash	++	+	 	+
WHITE RIVER, EAST FORK		51202050202		HURRICANE CREEK		3		 		+ +	+ +		 	_	 	+	- - 		\vdash	++		- 	+
	RUSH CO	5120205020030		FLATROCK RIVER-COVERED BRIDGES		4A						4A											
WHITE RIVER, EAST FORK	RUSH CO	51202050202	INW0531_01	MUD CREEK	3	3	3																

WHITE RIVER, EAST FORK RUSH CO 51202050301 INW0531_T1001 RUSHING RUN 5A AA 3	
WHITE RIVER, EAST FORK RUSH CO 51202050401 INWO531_1001 DAVIS CREEK - UNNAMED TRIBUTARY WHITE RIVER, EAST FORK RUSH CO 51202050401 INWO541_1001 DAVIS CREEK - UNNAMED TRIBUTARY WHITE RIVER, EAST FORK RUSH CO 51202050402 INWO542_01 FLATROCK RIVER WHITE RIVER, EAST FORK RUSH CO 51202050402 INWO542_01 FLATROCK RIVER WHITE RIVER, EAST FORK RUSH CO 51202050402 INWO542_01 FLATROCK RIVER WHITE RIVER, EAST FORK RUSH CO 51202050403 INWO543_01 FLATROCK RIVER WHITE RIVER, EAST FORK RUSH CO 51202050403 INWO543_01 FLATROCK RIVER WHITE RIVER, EAST FORK RUSH CO 51202050403 INWO543_01 FLATROCK RIVER WHITE RIVER, EAST FORK RUSH CO 51202050403 INWO543_01 FLATROCK RIVER WHITE RIVER, EAST FORK RUSH CO 51202050403 INWO543_01 FLATROCK RIVER WHITE RIVER, EAST FORK RUSH CO 51202050403 INWO543_01 FLATROCK RIVER WHITE RIVER, EAST FORK RUSH CO 51202050403 INWO543_01 FLATROCK RIVER WHITE RIVER, EAST FORK RUSH CO 51202050403 INWO543_01 FLATROCK RIVER WHITE RIVER, EAST	
WHITE RIVER, EAST FORK RUSH CO 51202050401 INW0541 1100 DAVIS CREEK - UNNAMED TRIBUTARY WHITE RIVER, EAST FORK RUSH CO 51202050401 INW0541 1100 DAVIS CREEK - UNNAMED TRIBUTARY 2 4A 3 WHITE RIVER, EAST FORK RUSH CO 51202050401 INW0541 1100 DAVIS CREEK - UNNAMED TRIBUTARY 2 4A 3 WHITE RIVER, EAST FORK RUSH CO 51202050402 INW0542 01 FLATROCK RIVER WHITE RIVER, EAST FORK RUSH CO 51202050402 INW0542 01 TURKEY (REEK WHITE RIVER, EAST FORK RUSH CO 51202050403 INW0542 01 TURKEY (REEK WHITE RIVER, EAST FORK RUSH CO 51202050403 INW0542 01 TURKEY (REEK WHITE RIVER, EAST FORK RUSH CO 51202050403 INW0542 01 TURKEY (REEK WHITE RIVER, EAST FORK RUSH CO 51202050403 INW0542 01 TURKEY (REEK WHITE RIVER, EAST FORK RUSH CO 51202050403 INW0542 01 TURKEY (REEK WHITE RIVER, EAST FORK RUSH CO 51202050403 INW0542 01 TURKEY (REEK WHITE RIVER, EAST FORK RUSH CO 51202050403 INW0543 01 TURKEY (REEK WHITE RIVER, EAST FORK RUSH CO 51202050403 INW0543 01 TURKEY (REEK	
WHITE RIVER, EAST FORK RUSH CO 1202050402 INWOS42 11001 FLATROCK RIVER WHITE RIVER, EAST FORK WHITE RIVER, EAST FORK RUSH CO 1202050403 INWOS43 1101 FLATROCK RIVER WHITE RIVER, EAST FORK RUSH CO 1202050403 INWOS43 11001 FLATROCK RIVER WHITE RIVER, EAST FORK RUSH CO 1202050403 INWOS43 11001 FLATROCK RIVER WHITE RIVER, EAST FORK RUSH CO 1202050403 INWOS43 11001 FLATROCK RIVER WHITE RIVER, EAST FORK RUSH CO 1202050403 INWOS43 11001 FLATROCK RIVER 12 4A 3 WHITE RIVER, EAST FORK RUSH CO 12 4A 3 WHITE RIVER, EAST F	
WHITE RIVER, EAST FORK WHITE RIVER, EAST FORK	
WHITE RIVER, EAST FORK SHELBY CO 51202050303 INW0533_T1001 CONNS CREEK - UNNAMED TRIBUTARY WHITE RIVER, EAST FORK SHELBY CO 51202050303 INW0533_T1002 LITTLE CONNS CREEK WHITE RIVER, EAST FORK SHELBY CO 51202050303 INW0533_T1003 LITTLE CONNS CREEK WHITE RIVER, EAST FORK SHELBY CO 51202050303 INW0533_T1003 LITTLE CONNS CREEK WHITE RIVER, EAST FORK SHELBY CO 51202050303 INW0533_T1004 DEER CREEK WHITE RIVER, EAST FORK SHELBY CO 51202050303 INW0533_T1004 DEER CREEK WHITE RIVER, EAST FORK RUSH CO 51202050401 INW0541_01 DAVIS CREEK WHITE RIVER, EAST FORK RUSH CO 51202050401 INW0541_T1001 DAVIS CREEK UNNAMED TRIBUTARY WHITE RIVER, EAST FORK RUSH CO 51202050401 INW0541_T1001 DAVIS CREEK, NORTH BRANCH WHITE RIVER, EAST FORK RUSH CO 51202050402 INW0542_01 FLATROCK RIVER WHITE RIVER, EAST FORK RUSH CO 51202050402 INW0542_02 FLATROCK RIVER WHITE RIVER, EAST FORK RUSH CO 51202050402 INW0542_02 FLATROCK RIVER WHITE RIVER, EAST FORK RUSH CO 51202050402 INW0542_02 FLATROCK RIVER WHITE RIVER, EAST FORK RUSH CO 51202050402 INW0542_T1001 TURKEY CREEK WHITE RIVER, EAST FORK RUSH CO 51202050403 INW0542_T1002 FLATROCK RIVER UNNAMED TRIBUTARY WHITE RIVER, EAST FORK RUSH CO 51202050403 INW0542_T1002 FLATROCK RIVER ON THE RIVER PLATE FORK RUSH CO 51202050403 INW0542_T1002 FLATROCK RIVER ON THE RIVER PLATE FORK RUSH CO 51202050403 INW0543_01 FLATROCK RIVER ON THE RIVER PLATE FORK RUSH CO 51202050403 INW0543_01 FLATROCK RIVER ON THE RIVER PLATE FORK RUSH CO 51202050403 INW0543_01 FLATROCK RIVER ON THE RIVER PLATE FORK RUSH CO 51202050403 INW0543_01 FLATROCK RIVER ON THE RIVER PLATE FORK RUSH CO 51202050403 INW0543_01 FLATROCK RIVER ON THE RIVER PLATE FORK RUSH CO 51202050403 INW0543_01 FLATROCK RIVER ON THE RIVER PLATE FORK RUSH CO 51202050403 INW0543_01 FLATROCK RIVER ON THE RIVER PLATE FORK RUSH CO 51202050403 INW0543_01 FLATROCK RIVER ON THE RIVER PLATE FORK RUSH CO 51202050403 INW0543_01 FLATROCK RIVER ON THE RIVER PLATE FORK RUSH CO 51202050403 INW0543_01 FLATROCK RIVER ON THE RIVER PLATE FORK RUSH CO 51202050403 INW05	
WHITE RIVER, EAST FORK SHELBY CO 51202050303 INW0533_T1002 LITTLE CONNS CREEK WHITE RIVER, EAST FORK SHELBY CO 51202050303 INW0533_T1003 LITTLE CONNS CREEK - UNNAMED TRIBUTARY WHITE RIVER, EAST FORK SHELBY CO 51202050303 INW0533_T1004 DEER CREEK WHITE RIVER, EAST FORK RUSH CO 51202050401 INW0541_01 DAVIS CREEK WHITE RIVER, EAST FORK RUSH CO 51202050401 INW0541_T1001 DAVIS CREEK - UNNAMED TRIBUTARY WHITE RIVER, EAST FORK RUSH CO 51202050401 INW0541_T1002 DAVIS CREEK - UNNAMED TRIBUTARY WHITE RIVER, EAST FORK RUSH CO 51202050401 INW0541_T1002 DAVIS CREEK, NORTH BRANCH WHITE RIVER, EAST FORK RUSH CO 51202050402 INW0542_01 FLATROCK RIVER WHITE RIVER, EAST FORK RUSH CO 51202050402 INW0542_02 FLATROCK RIVER WHITE RIVER, EAST FORK RUSH CO 51202050402 INW0542_T1001 TURKEY CREEK WHITE RIVER, EAST FORK RUSH CO 51202050402 INW0542_T1001 TURKEY CREEK WHITE RIVER, EAST FORK RUSH CO 51202050402 INW0542_T1001 TURKEY CREEK WHITE RIVER, EAST FORK RUSH CO 51202050402 INW0542_T1001 TURKEY CREEK WHITE RIVER, EAST FORK RUSH CO 51202050403 INW0542_T1001 FLATROCK RIVER - UNNAMED TRIBUTARY WHITE RIVER, EAST FORK RUSH CO 51202050403 INW0543_01 FLATROCK RIVER - UNNAMED TRIBUTARY WHITE RIVER, EAST FORK RUSH CO 51202050403 INW0543_01 FLATROCK RIVER - UNNAMED TRIBUTARY 2 4A 3 4A 5B 4A 4A WHITE RIVER, EAST FORK RUSH CO 51202050403 INW0543_01 FLATROCK RIVER - UNNAMED TRIBUTARY 2 4A 3 4A 5B 4A 4A WHITE RIVER, EAST FORK RUSH CO 51202050403 INW0543_01 FLATROCK RIVER - UNNAMED TRIBUTARY 2 4A 3 4A 5B 4A 4A WHITE RIVER, EAST FORK RUSH CO 51202050403 INW0543_01 FLATROCK RIVER - UNNAMED TRIBUTARY 2 4A 3 WHITE RIVER, EAST FORK RUSH CO 51202050403 INW0543_01 FLATROCK RIVER 3 4A 5B 4A 4A WHITE RIVER, EAST FORK RUSH CO 51202050403 INW0543_01 FLATROCK RIVER 3 4A 5B 4A 4A WHITE RIVER, EAST FORK RUSH CO 51202050403 INW0543_01 FLATROCK RIVER 4A 4A WHITE RIVER, EAST FORK RUSH CO 51202050403 INW0543_01 FLATROCK RIVER 4A 5B 4A 5B 4A 4A 4A 4A 4A 4A 4B 4B 4B 4B 4B 4B 4B 4B 4B	
WHITE RIVER, EAST FORK SHELBY CO 51202050303 INW0533_T1003 LITTLE CONNS CREEK - UNNAMED TRIBUTARY 3 3 3 3 3	
WHITE RIVER, EAST FORK SHELBY CO 51202050303 INW0533_T1004 DEER CREEK 2 3 3 1 4 4 9 WHITE RIVER, EAST FORK RUSH CO 51202050401 INW0541_01 DAVIS CREEK 2 4A 3 3 4A	
WHITE RIVER, EAST FORK RUSH CO 51202050401 INW0541_01 DAVIS CREEK WHITE RIVER, EAST FORK RUSH CO 51202050401 INW0541_T1001 DAVIS CREEK - UNNAMED TRIBUTARY 2 4A 3 4A 4	
WHITE RIVER, EAST FORK RUSH CO \$1202050401 INW0541_T1001 DAVIS CREEK - UNNAMED TRIBUTARY 2 4A 3 4A 4A 1 1 WHITE RIVER, EAST FORK RUSH CO \$1202050401 INW0541_T1002 DAVIS CREEK, NORTH BRANCH 2 4A 3 3 4A	
WHITE RIVER, EAST FORK RUSH CO 51202050401 INW0541_T1002 DAVIS CREEK, NORTH BRANCH 2 4A 3 4A <	
WHITE RIVER, EAST FORK RUSH CO 51202050402 INW0542_01 FLATROCK RIVER 3 4A 3 B A A A B	
WHITE RIVER, EAST FORK RUSH CO 51202050402 INW0542_02 FLATROCK RIVER 2 4A 5B 4A 4A 5B WHITE RIVER, EAST FORK RUSH CO 51202050402 INW0542_T1001 TURKEY CREEK 2 4A 3 4A 4A <t< td=""><td></td></t<>	
WHITE RIVER, EAST FORK RUSH CO 51202050402 INW0542_T1001 TURKEY CREEK 2 4A 3 4A 4A 4A WHITE RIVER, EAST FORK RUSH CO 51202050403 INW0542_T1002 FLATROCK RIVER - UNNAMED TRIBUTARY 2 4A 3 4A	
WHITE RIVER, EAST FORK RUSH CO 51202050403 INW0543_01 FLATROCK RIVER 3 4A 5B 4A 5B	
WHITE RIVER, EAST FORK RUSH CO 51202050403 INW0543_T1001 FLATROCK RIVER - UNNAMED TRIBUTARY 3 3 3 3	
WHITE RIVER, EAST FORK RUSH CO 51202050403 INW0543_T1002 FLATROCK RIVER - UNNAMED TRIBUTARY 2 4A 3 4 4 4 4 4 4 4 4 4 4 4 4 4 4 4 4 4	
WHITE RIVER, EAST FORK RUSH CO 51202050403 INW0543_T1002A FLATROCK RIVER - UNNAMED TRIBUTARY 3 3 3 3 4 3<	
WHITE RIVER, EAST FORK RUSH CO 51202050403 INW0543_T1003 FLATROCK RIVER - UNNAMED TRIBUTARY 3 4A 3 4A 4A 4A 4A WHITE RIVER, EAST FORK RUSH CO 51202050403 INW0543_T1004 HARRIGAN BRANCH 2 4A 3 4A	
WHITE RIVER, EAST FORK RUSH CO 51202050405 INW0545_11004 INW0544_01 FLATROCK RIVER 2 4A 5B 4 5B	
WHITE RIVER, EAST FORK RUSH CO 51202050404 INW0544_01A FLATROCK RIVER - UNNAMED TRIBUTARY 3 3 3 3 3 1	
WHITE RIVER, EAST FORK RUSH CO 51202050404 INW0544 T1001 BOB CREEK 2 4A 3 4 4 4 4	
WHITE RIVER, EAST FORK SHELBY CO 51202050405 INW0545 01 FLATROCK RIVER 2 4A 3	
WHITE RIVER, EAST FORK DECATUR CO 51202050405 INW0545_T1001 FLATROCK RIVER - UNNAMED TRIBUTARY 3 3 3 3	
WHITE RIVER, EAST FORK	
WHITE RIVER, EAST FORK SHELBY CO 51202050501 INW0551_01 LEWIS CREEK	
WHITE RIVER, EAST FORK SHELBY CO 51202050501 INW0551_T1001 LEWIS CREEK - UNNAMED TRIBUTARY 3 3 3 3	
WHITE RIVER, EAST FORK SHELBY CO 51202050501 INW0551_T1002 LITTLE LEWIS CREEK 3 3 3 3	
WHITE RIVER, EAST FORK SHELBY CO \$120205050010 INW0551_T1012 FLATROCK RIVER-GENEVA 2 4A 2 4A 4A	
WHITE RIVER, EAST FORK SHELBY CO 51202050502 INW0552_01 SLASH CREEK 2 3 3	
WHITE RIVER, EAST FORK SHELBY CO 51202050502 INW0552_T1001 SLASH CREEK, EAST FORK 2 3 4 4 3 4	
WHITE RIVER, EAST FORK SHELBY CO 51202050502 INW0552_T1002 SLASH CREEK - UNNAMED TRIBUTARY 3 <td></td>	
WHITE RIVER, EAST FORK SHELBY CO	
WHITE RIVER, EAST FORK SHELBY CO 51202050503 INW0553 01 LEWIS CREEK	
WHITE RIVER, EAST FORK SHELBY CO 51202050503 INW0553_02 LEWIS CREEK 2 4A 3 4 4 4 4	
WHITE RIVER, EAST FORK SHELBY CO 51202050503 INW0553_T1001 LEWIS CREEK, SOUTH 2 3 3 3	
WHITE RIVER, EAST FORK SHELBY CO 51202050503 INW0553_T1002 AMOS DITCH	
WHITE RIVER, EAST FORK SHELBY CO \$1202050503 INW0553_T1003 THOMPSON DITCH	
WHITE RIVER, EAST FORK BARTHOLOMEW CO 5120205050170 INW055H_T1016 FLATROCK RIVER-SEC 9 2 4A 3 4A 4A	
WHITE RIVER, EAST FORK SHELBY CO 51202050601 INW0561_01 FLATROCK RIVER 3 2 3	
WHITE RIVER, EAST FORK SHELBY CO 51202050601 INW0561_T1001 FLATROCK RIVER - UNNAMED TRIBUTARY 3 3 3 3 3 4	
WHITE RIVER, EAST FORK BARTHOLOMEW CO 51202050602 INW0562_01 FLATROCK RIVER WHITE RIVER, EAST FORK BARTHOLOMEW CO 51202050602 INW0562_02 HAW CREEK	
WHITE RIVER, EAST FORK SHELBY CO 51202050602 INW0562_02 INW0562_1001 COMPTON DITCH 3 3 3 3 3 3 3 3 3	
WHITE RIVER, EAST FORK BARTHOLOMEW CO 51202050602 INW0502_1001 COWN TOWNSHIP WHITE RIVER, EAST FORK BARTHOLOMEW CO 51202050602 INW0502_11001 COWN TOWNSHIP WHITE RIVER, EAST FORK BARTHOLOMEW CO 51202050602 INW0502_11001 COWN TOWNSHIP WHITE RIVER, EAST FORK BARTHOLOMEW CO 51202050602 INW0502_11001 COWN TOWNSHIP WHITE RIVER, EAST FORK BARTHOLOMEW CO 51202050602 INW0502_11001 COWN TOWNSHIP WHITE RIVER, EAST FORK BARTHOLOMEW CO 51202050602 INW0502_11001 COWN TOWNSHIP WHITE RIVER, EAST FORK BARTHOLOMEW CO 51202050602 INW0502_11001 COWN TOWNSHIP WHITE RIVER, EAST FORK BARTHOLOMEW CO 51202050602 INW0502_11001 COWN TOWNSHIP WHITE RIVER, EAST FORK BARTHOLOMEW CO 51202050602 INW0502_11001 COWN TOWNSHIP WHITE RIVER, EAST FORK BARTHOLOMEW CO 51202050602 INW0502_11001 COWN TOWNSHIP WHITE RIVER, EAST FORK BARTHOLOMEW CO 51202050602 INW0502_11001 COWN TOWNSHIP WHITE RIVER, EAST FORK BARTHOLOMEW CO 51202050602 INW0502_11001 COWN TOWNSHIP WHITE RIVER, EAST FORK BARTHOLOMEW CO 51202050602 INW0502_11001 COWN TOWNSHIP WHITE RIVER, EAST FORK BARTHOLOMEW CO 51202050602 INW0502_11001 COWN TOWNSHIP WHITE RIVER, EAST FORK BARTHOLOMEW CO 51202050602 INW0502_11001 COWN TOWNSHIP WHITE RIVER PROPERTY FORK BARTHOLOMEW CO 51202050602 INW0502_11001 COWN TOWNSHIP WHITE RIVER PROPERTY FORK BARTHOLOMEW CO 51202050602 INW0502_11001 COWN TOWNSHIP WHITE RIVER PROPERTY FORK BARTHOLOMEW CO 51202050602 INW0502_11001 COWN TOWNSHIP WHITE RIVER PROPERTY FORK BARTHOLOMEW CO 51202050602 INW0502_11001 COWN TOWNSHIP WHITE RIVER PROPERTY FORK BARTHOLOMEW CO 51202050602 INW0502_11001 COWN TOWNSHIP WHITE RIVER PROPERTY FORK BARTHOLOMEW CO 51202050602 INW0502_11001 COWN TOWNSHIP WHITE RIVER PROPERTY FORK BARTHOLOMEW CO 51202050602 COWN TOWNSHIP WHITE RIVER PROPERTY FORK BARTHOLOMEW CO STANDARD WHITE RIVER PROPERTY FORK BARTHOLOMEW CO STANDARD WHITE RIVER PROPERTY FORK BARTHOLOMEW CO	
WHITE RIVER, EAST FORK BARTHOLOMEW CO 51202050602 INW0562_T1003 ENSLEY DITCH	
WHITE RIVER, EAST FORK BARTHOLOMEW CO 51202050603 INW0563_01 BIG SLOUGH 2 4A 3 4A 4A 4A	
WHITE RIVER, EAST FORK BARTHOLOMEW CO 51202050603 INW0563_T1001 BIG SLOUGH - UNNAMED TRIBUTARY 3 3 3 3	
WHITE RIVER, WEST FORK BARTHOLOMEW CO 51202050603 INW0563_T1002 BIG SLOUGH - UNNAMED TRIBUTARY 3 3 3 3	
WHITE RIVER, EAST FORK BARTHOLOMEW CO 51202050604 INW0564_01 HAW CREEK	
WHITE RIVER, EAST FORK BARTHOLOMEW CO 51202050604 INW0564_T1001 LITTLE HAW CREEK 3 3 3 3	
WHITE RIVER, EAST FORK BARTHOLOMEW CO 51202050604 INW0564_T1002 HORSE CREEK 3 3 3 3 3 S S S S S S S S S S S S S S	
WHITE RIVER, EAST FORK BARTHOLOMEW CO 51202050604 INW0564_T1003 CHICKEN CREEK 3 3 3 3	
WHITE RIVER, EAST FORK BARTHOLOMEW CO \$1202050605 INW0565_01 HAW CREEK 2 4A 3 4A 4A 4A WHITE RIVER, EAST FORK BARTHOLOMEW CO \$1202050605 INW0565_T1001 TOUGH CREEK 2 3 3 3 1	
WHITE RIVER, EAST FORK BARTHOLOMEW CO 51202050605 INW0565_1001 TOUGH CREEK 2 3 3 3 3 3 3 3 3 3	
WHITE RIVER, EAST FORK BARTHOLOMEW CO 51202050605 INW0505_1002 CHAMBERS BITCH	
WHITE RIVER, EAST FORK BARTHOLOMEW CO 51202050606 INW0566 01 FLATROCK RIVER 2 4A 3	
WHITE RIVER, EAST FORK BARTHOLOMEW CO 51202050606 INW0566_02 FLATROCK RIVER 2 4A 3 4 4A	
WHITE RIVER, EAST FORK BARTHOLOMEW CO 51202050606 INW0566_03 WHITE RIVER, EAST FORK 2 2 2 2	

BASIN	COUNTY	HYDROLOGIC UNIT CODE	ASSESSMENT UNIT ID	ASSESSMENT UNIT NAME	/	duricité de la constitución de l	Sty Lot of Sty Con Sty	BLC MARION	Sand Sand			ig of the	te da mot	We keep of the	COMMUNICO CONSTRUCTION OF SCHOOL AND CONTROL AND CONTR			Ze Judice C	82 2 R.F.	THE STATE OF THE S	St. Light St. Co. Co. Co. Co. Co. Co. Co. Co. Co. Co
WHITE RIVER, EAST FORK		51202050606	INW0566_T1001	FLATROCK RIVER - UNNAMED TRIBUTARY	3	4A	3			_	4	A		\perp							
WHITE RIVER, EAST FORK	DECATUR CO	5120205020100	INW05P1019_00	LEMING AND ROBINSON LAKE(S)	_	3	3			_	++.	.			_				+ +		
WHITE RIVER, EAST FORK WHITE RIVER, EAST FORK	DECATUR CO RUSH CO	51202060101 51202060101	INW0611_01 INW0611 T1001	CLIFTY CREEK, NORTH BRANCH CLIFTY CREEK, NORTH FORK - UNNAMED TRIBUTARY	3	4A 3	3				4	A						+ + -	+ -		
WHITE RIVER, EAST FORK	RUSH CO	51202060101	INW0611_T1001	CLIFTY CREEK, NORTH FORK - UNNAMED TRIBUTARY	3	3	3		- - - 			+ +	-	+ +	+			+ +			
WHITE RIVER, EAST FORK	RUSH CO	51202060101	INW0611_T1002	CLIFTY CREEK, NORTH FORK - UNNAMED TRIBUTARY	3	3	3			-	+ +	+ +	-	+ +	+			+ +			
WHITE RIVER, EAST FORK	DECATUR CO	51202060101	INW0611_T1003	CLIFTY CREEK, NORTH FORK - UNNAMED TRIBUTARY	3	3	3			-	+ +	+ +	-	+ +	+			+ +			
WHITE RIVER, EAST FORK	DECATUR CO	51202060102	INW0612_01	CLIFTY CREEK, MIDDLE FORK	2	4A	3				4	A									
WHITE RIVER, EAST FORK	DECATUR CO	51202060101	INW0612_T1001	CLIFTY CREEK, MIDDLE FORK - UNNAMED TRIBUTARY	3	3	3														
WHITE RIVER, EAST FORK	DECATUR CO	51202060101	INW0612_T1002	CLIFTY CREEK, MIDDLE FORK - UNNAMED TRIBUTARY	3	3	3														
WHITE RIVER, EAST FORK	DECATUR CO	51202060101	INW0612_T1003	CLIFTY CREEK, MIDDLE FORK - UNNAMED TRIBUTARY	3	3	3														
WHITE RIVER, EAST FORK	DECATUR CO	51202060101	INW0612_T1004	CLIFTY CREEK, MIDDLE FORK - UNNAMED TRIBUTARY	3	3	3														
WHITE RIVER, EAST FORK	DECATUR CO	51202060102	INW0612_T1005	CLIFTY CREEK, SOUTH BRANCH	2	4A	3		\perp		4	A									
WHITE RIVER, EAST FORK	DECATUR CO	51202060101	INW0612_T1006	CLIFTY CREEK, MIDDLE BRANCH - UNNAMED TRIBUTARY	3	3	3								-						
WHITE RIVER, EAST FORK	DECATUR CO	51202060103	INW0613_02	CLIFTY CREEK	3		2	\vdash		-+	+	+	-+	++	+		-+	+	1	 	
WHITE RIVER, EAST FORK WHITE RIVER, EAST FORK	DECATUR CO DECATUR CO	51202060103 5120206010030	INW0613_03 INW0613_T1001	CLIFTY CREEK CLIFTY CREEK, NORTH FORK-UNNAMED TRIBUTARY	2	2 4A	2	-			++,	A		+	+	 		+	+	- 	
WHITE RIVER, EAST FORK	DECATUR CO	5120206010030	INW0613_11001 INW0613_11002	CLIFTY CREEK, NORTH FORK-UNNAMED TRIBUTARY	3		2		- - - 	-	1 4	A	-	+ +	+			+ +			
WHITE RIVER, EAST FORK	DECATUR CO	51202060103	INW0613_11002	CLIFTY CREEK - UNNAMED TRIBUTARY		3			 			+ +	-	+ +	+			+ +			
WHITE RIVER, EAST FORK	DECATUR CO	51202060103	INW0613_T1004	BUCK RUN	_	3	-		1 1 1												
WHITE RIVER, EAST FORK	DECATUR CO	51202060103	INW0613_T1005	POND BRANCH	3		3														
WHITE RIVER, EAST FORK	BARTHOLOMEW CO	51202060104	INW0614 01	CLIFTY CREEK	2	4A	3				4	А									
WHITE RIVER, EAST FORK	BARTHOLOMEW CO	51202060104	INW0614_01A	CLIFTY CREEK - UNNAMED TRIBUTARY	3	3	3														
WHITE RIVER, EAST FORK	DECATUR CO	51202060104	INW0614_T1001	CLIFTY CREEK - UNNAMED TRIBUTARY	3	3	3														
WHITE RIVER, EAST FORK	BARTHOLOMEW CO	51202060104	INW0614_T1002	CLIFTY CREEK - UNNAMED TRIBUTARY	3	3	3														
WHITE RIVER, EAST FORK	BARTHOLOMEW CO	51202060104	INW0614_T1003	CLIFTY CREEK - UNNAMED TRIBUTARY	_	3	3		\perp												
WHITE RIVER, EAST FORK	BARTHOLOMEW CO	51202060104	INW0614_T1004	CLIFTY CREEK - UNNAMED TRIBUTARY	3	3	3				\perp	\perp									
WHITE RIVER, EAST FORK	BARTHOLOMEW CO	51202060105	INW0615_02	CLIFTY CREEK, FALL FORK	2	4A	3		\rightarrow			A	2								
WHITE RIVER, EAST FORK	BARTHOLOMEW CO	51202060105	INW0615_03	CLIFTY CREEK, FALL FORK	3	4A 4A	3				4	-	-	+ +	+			+ +			
WHITE RIVER, EAST FORK WHITE RIVER, EAST FORK	DECATUR CO DECATUR CO	51202060105 51202060105	INW0615_T1002 INW0615_T1003	FALL FORK CLIFTY CREEK-HEADWATERS CLIFTY CREEK, FALL FORK - UNNAMED TRIBUTARY	3	4A 4A	3		- - 	_	4		-	+ +	+						
WHITE RIVER, EAST FORK	DECATUR CO	51202060105	INW0615_T1003	CLIFTY CREEK, FALL FORK - UNNAMED TRIBUTARY	3	4A	3				4										
WHITE RIVER, EAST FORK	DECATUR CO	51202060105	INW0615 T1005	CLIFTY CREEK, MIDDLE FORK	2	4A	3					A									
WHITE RIVER, EAST FORK	BARTHOLOMEW CO	51202060105	INW0615_T1006	CLIFTY CREEK, MIDDLE FORK	3	4A	3				4	A									
WHITE RIVER, EAST FORK	DECATUR CO	51202060105	INW0615_T1006A	CLIFTY CREEK, MIDDLE FORK - UNNAMED TRIBUTARY	3	4A	3				4	A									
WHITE RIVER, EAST FORK	BARTHOLOMEW CO	51202060106	INW0616_02	DUCK CREEK	2	3	3														
WHITE RIVER, EAST FORK	BARTHOLOMEW CO	51202060106	INW0616_T1001	POND BRANCH	_	3	3				\perp	\perp		\perp							
WHITE RIVER, EAST FORK	BARTHOLOMEW CO	51202060106	INW0616_T1002	DUCK CREEK - UNNAMED TRIBUTARY	3	3	3		-												
WHITE RIVER, EAST FORK	BARTHOLOMEW CO BARTHOLOMEW CO	51202060107 51202060107	INW0617_01 INW0617_02	CLIFTY CREEK CLIFTY CREEK	3	4A 3	3			_	4	A	-	+ +	-						
WHITE RIVER, EAST FORK WHITE RIVER, EAST FORK			INW0617_02 INW0617_03	CLIFTY CREEK	_	3	-			-	+	+	-	+ +	+		-	++-			
		51202060107	_	OTTER CREEK	_	3				_	+++	\dashv	-					+++			
		51202060107	_	SLOAN BRANCH		3			1 1 1									1 1			
WHITE RIVER, EAST FORK		5120206010130	INW061D_01	DUCK CREEK (DOWNSTREAM OF SHAEFER LAKE)	2	4A	3				4	Α									
WHITE RIVER, EAST FORK	BARTHOLOMEW CO	5120206010140	INW061E_T1001	OTTER CREEK	2	2	3														
WHITE RIVER, EAST FORK	BARTHOLOMEW CO	51202060201	INW0621_01	LITTLE SAND CREEK	2	3	3														
WHITE RIVER, EAST FORK	BARTHOLOMEW CO	51202060201	_	LITTLE SAND CREEK - UNNAMED TRIBUTARY	_	3															
WHITE RIVER, EAST FORK	BARTHOLOMEW CO	51202060201		LITTLE SAND CREEK - UNNAMED TRIBUTARY		3		\vdash	-		+	\dashv		+	4			+	1		
WHITE RIVER, EAST FORK	BARTHOLOMEW CO	51202060201		LITTLE SAND CREEK - UNNAMED TRIBUTARY		3				-+	+	+	-+	++	+			+	+	 	
WHITE RIVER, EAST FORK WHITE RIVER, EAST FORK	BARTHOLOMEW CO BARTHOLOMEW CO	51202060201 51202060201		LITTLE SAND CREEK - UNNAMED TRIBUTARY LITTLE SAND CREEK - UNNAMED TRIBUTARY		3		-			++	+		+	+	 		+	+	- 	
WHITE RIVER, EAST FORK	BARTHOLOMEW CO	51202060201	INW0621_11003	BRUSH CREEK		3			- - - 	-	+ +	+	-	+ +	+			+ +			
WHITE RIVER, EAST FORK	BARTHOLOMEW CO	51202060202	INW0622_01	BRUSH CREEK		3		\vdash	- - -		+	+		++-	+	 		++-	+ +	- 	
WHITE RIVER, EAST FORK	BARTHOLOMEW CO	51202060202		FISHERS FORK		3															
WHITE RIVER, EAST FORK	BARTHOLOMEW CO	51202060203	INW0623_01	DENIOS CREEK	_	3	_				 							1 1		- 	
WHITE RIVER, EAST FORK	BARTHOLOMEW CO	51202060203	INW0623_T1001	DENIOS CREEK	2	3	3														
WHITE RIVER, EAST FORK	BARTHOLOMEW CO	51202060203	INW0623_T1002	DENOIS CREEK - UNNAMED TRIBUTARY		3						\perp							$oxed{\Box}$		
WHITE RIVER, EAST FORK	BARTHOLOMEW CO	51202060203	INW0623_T1003	DENOIS CREEK - UNNAMED TRIBUTARY		3			\bot	$-\!\!\!+\!\!\!\!-$	\bot	\bot		\bot	\perp			\bot	1		
WHITE RIVER, EAST FORK	BARTHOLOMEW CO	51202060203		DENOIS CREEK - UNNAMED TRIBUTARY		3		\vdash	+		+	+		+	+			+	1		
WHITE RIVER, EAST FORK	BARTHOLOMEW CO	51202060204		SAND CREEK		3		\vdash		-+	+	+	-+	++	+		-+	+	+		
	BARTHOLOMEW CO BARTHOLOMEW CO	51202060204 51202060204	INW0624_02 INW0624 T1001	SAND CREEK COOKS CREEK	_	3		\vdash	+++	-+	+	+	-+	+	+	 	-+	+ +	+ +	 	
	BARTHOLOMEW CO	51202060204	INW0624_11001	WHITE RIVER	_	4A !		\vdash	+++		1	A		+	+	5B		+	+	- 	
WHITE RIVER, EAST FORK		51202060205		OPPOSSUM CREEK		3		 	- - -		+ + -	``		++-	+		_	+ + -	+ +	- 	
			_	OPPOSSUM CREEK - UNNAMED TRIBUTARY		3			 	- -	+ +	+ +	- 	++		 		+ +	1	 	
WHITE RIVER, EAST FORK			_	ARMUTH DITCH		3			- - -		\top	\neg		\top				1 1		- 	
,				· · · · · · · · · · · · · · · · · · ·																	1

BASIN	COUNTY	HYDROLOGIC UNIT CODE	ASSESSMENT UNIT ID	ASSESSMENT UNIT NAME	/8	and section	1 1 1 1 1 1 1 1 1 1 1 1 1 1 1 1 1 1 1	ION SURVEY	grid garine di			ST RELEA		ace st		Market St.	See 1 See	di ant	A PORT STATE OF THE PORT OF TH	S. Legister Constitution of the Constitution o
WHITE RIVER, EAST FORK	BARTHOLOMEW CO	51202060205	INW0625_T1003	WHITE RIVER - UNNAMED TRIBUTARY	3	3 3														
WHITE RIVER, EAST FORK	DECATUR CO		INW0631_01	SAND CREEK	_	4A 2					4A									
WHITE RIVER, EAST FORK	DECATUR CO DECATUR CO	51202060301		SAND CREEK - UNNAMED TRIBUTARY SAND CREEK - UNNAMED TRIBUTARY	_	3 3			+	+				+						
WHITE RIVER, EAST FORK WHITE RIVER, EAST FORK	DECATUR CO		_	SAND CREEK - UNNAMED TRIBUTARY	_	3 3		+	 	+			+ +	+++	+++					
WHITE RIVER, EAST FORK	DECATUR CO			SAND CREEK - UNNAMED TRIBUTARY	_	3 3		+							1 1 1					
WHITE RIVER, EAST FORK	DECATUR CO		_	SAND CREEK - UNNAMED TRIBUTARY	3	3 3														
WHITE RIVER, EAST FORK	DECATUR CO	51202060301	INW0631_T1008	SAND CREEK - UNNAMED TRIBUTARY	_	3 3														
WHITE RIVER, EAST FORK	DECATUR CO		INW0631_T1009	SAND CREEK - UNNAMED TRIBUTARY	_	3 3				\perp			\perp	\perp						
WHITE RIVER, EAST FORK	DECATUR CO DECATUR CO		_	SAND CREEK - UNNAMED TRIBUTARY	_	2 2 4A 3				+	4A	-		+						
WHITE RIVER, EAST FORK WHITE RIVER, EAST FORK	DECATOR CO		INW0632_01 INW0632_02	MUDDY FORK SAND CREEK MUDDY FORK SAND CREEK	_	4A 3			 	+	4A 4A		+ +	+ +			+ +			
WHITE RIVER, EAST FORK	DECATUR CO		_	MUDDY FORK SAND CREEK - UNNAMED TRIBUTARY	_	4A 3				1 1	4A									
WHITE RIVER, EAST FORK	DECATUR CO		_	COBBS FORK	2	2 3														
WHITE RIVER, EAST FORK	DECATUR CO		INW0633_02	COBBS FORK	_	2 3														
WHITE RIVER, EAST FORK	DECATUR CO	51202060303	_	MUDDY FOR (UPSTREAM OF SAND CREEK)		3 3			\perp	\perp										
WHITE RIVER, EAST FORK	DECATUR CO	51202060303	INW0633_T1005	GREENSBURG RESERVOIR OUTLET TO BREENSBURG CITY PARK LAKE	_	3 3 4A 2			+++	+	4A		+ +	+						
WHITE RIVER, EAST FORK WHITE RIVER, EAST FORK	DECATUR CO DECATUR CO	51202060303 51202060303	INW0633_T1006 INW0633_T1007	MUDDY FORK (DOWNSTREAM OF GREENSBURG CITY PARK LAKE) COBBS FORK - UNNAMED TRIBUTARY		3 3			 	+	4A		+ +	+ +			+ +			
WHITE RIVER, EAST FORK	DECATUR CO	51202060303	INW0633 T1008	COBBS FORK - UNNAMED TRIBUTARY	_	3 3														
WHITE RIVER, EAST FORK	DECATUR CO	51202060303	INW0633_T1009	JORDAN CREEK	2	2 3														
WHITE RIVER, EAST FORK	DECATUR CO	51202060303	INW0633_T1010	FALL BRANCH	_	3 3														
WHITE RIVER, EAST FORK	DECATUR CO	51202060303	INW0633_T1011	COBBS FORK - UNNAMED TRIBUTARY	_	3 3			\perp	\perp										
WHITE RIVER, EAST FORK WHITE RIVER, EAST FORK	DECATUR CO DECATUR CO	51202060304 51202060304	INW0634_01 INW0634_02	SAND CREEK SAND CREEK	_	4A 2 3 3		_	+++	+	4A		+ +	+			+ +			
WHITE RIVER, EAST FORK	DECATUR CO	51202060304	_	SAND CREEK-GAYNORSVILLE	_	4A 2		+	+ + +		4A		+ +	+++						
WHITE RIVER, EAST FORK	BARTHOLOMEW CO			SAND BRANCH		3 3														
WHITE RIVER, EAST FORK	DECATUR CO	51202060304	INW0634_T1006	SAND CREEK - UNNAMED TRIBUTARY	2	4A 2					4A									
WHITE RIVER, EAST FORK	DECATUR CO		_	LOST FORK	_	4A 3					4A									
WHITE RIVER, EAST FORK	DECATUR CO		INW0635_01	SAND CREEK	_	4A 2			+++	\perp	4A			+	+					
WHITE RIVER, EAST FORK WHITE RIVER, EAST FORK	DECATUR CO DECATUR CO		INW0635_T1001 INW0635_T1002	RODNEY BRANCH PANTHER CREEK		3 3		+	 	+		-	+ +	+			+ + -			
WHITE RIVER, EAST FORK	DECATUR CO		INW0636 02	SAND CREEK		3 3			 	+ +			+ +	+ +			1			
WHITE RIVER, EAST FORK	JENNINGS CO		_	ROCK CREEK	2	3 3														
WHITE RIVER, EAST FORK	JENNINGS CO		INW0636_T1004	ICE CREEK	_	3 3														
WHITE RIVER, EAST FORK	BARTHOLOMEW CO		_	MILLSTONE CREEK	_	3 3		_	+++	\perp				+	+					
WHITE RIVER, EAST FORK WHITE RIVER, EAST FORK	DECATUR CO DECATUR CO		_	BEAR CREEK BEAR CREEK		3 3			 	_		-	+	+						
WHITE RIVER, EAST FORK	DECATUR CO	51202060307		BEAR CREEK - UNNAMED TRIBUTARY		3 3								+ +						
WHITE RIVER, EAST FORK	DECATUR CO		_	BEAR CREEK - UNNAMED TRIUBTARY	3	3 3														
WHITE RIVER, EAST FORK	DECATUR CO	51202060308	INW0638_01	WYALOOSING CREEK	_	3 3							5A							
WHITE RIVER, EAST FORK	JENNINGS CO	51202060308	INW0638_02	WYALOOSING CREEK		3 3														
WHITE RIVER, EAST FORK	DECATUR CO	51202060308	_	WYALOOSING CREEK - UNNAMED TRIBUTARY TURNOVER CREEK		3 3				+		_		+						
WHITE RIVER, EAST FORK WHITE RIVER, EAST FORK	DECATUR CO DECATUR CO	51202060308 51202060308	INW0638_T1002 INW0638_T1003	WYALOOSING CREEK - UNNAMED TRIBUTARY	_	3 3		+	 	+		_	++-	++	+++	 	++-	+ +	- 	
WHITE RIVER, EAST FORK	DECATUR CO	51202060308		RAT TAIL CREEK	_	3 3				\dashv			+ +	+ +	 		 	1 1		
WHITE RIVER, EAST FORK	JENNINGS CO	51202060308	INW0638_T1005	BENNETTS BRANCH	3	3 3														
WHITE RIVER, EAST FORK	JENNINGS CO			SAND CREEK	_	3 2				+	-		\perp	\bot	\perp	$\perp \perp $	\perp	igspace	\bot	
WHITE RIVER, EAST FORK WHITE RIVER, EAST FORK	JENNINGS CO JENNINGS CO		_	BEAR CREEK FISH CREEK	_	3 3		_	++	+	-		+	++	 	\vdash	+	+		
	JENNINGS CO			SAND CREEK - UNNAMED TRIBUTARY	_	3 3			 	+ +			+ +	+ +	- 		+ + -			
WHITE RIVER, EAST FORK	JENNINGS CO			SAND CREEK	_	3 2				+			+ +	+	 	 	+ + -	1 1		
WHITE RIVER, EAST FORK	JACKSON CO			SAND CREEK	_	4A 2				╧	2 4A									
WHITE RIVER, EAST FORK	JENNINGS CO	51202060310	INW063A_T1001	NETTLE CREEK	2	3 3														
WHITE RIVER, EAST FORK	BARTHOLOMEW CO			ROCK CREEK	_	3 3				+	-		\perp	+	\perp	$oxed{\Box}$	\perp	$oldsymbol{\perp}$	-	
WHITE RIVER, EAST FORK WHITE RIVER, EAST FORK	BARTHOLOMEW CO BARTHOLOMEW CO		_	SAND CREEK - UNNAMED TRIBUTARY WHITE CREEK, EAST FORK		3 3		+		+			5A	+	+++	 	+ + -	1 1	- 	
WHITE RIVER, EAST FORK	BARTHOLOMEW CO			WHITE CREEK, EAST FORK	_	2 3				+			5A 5A	+ +	 	+ +	+ + -	+		
WHITE RIVER, EAST FORK	BARTHOLOMEW CO			WHITE CREEK, EAST FORK - UNNAMED TRIBUTARY	_	3 3		1					+	+ +	 		+ +	1 1	 	
WHITE RIVER, EAST FORK	BARTHOLOMEW CO		INW0641_T1002	WHITE CREEK, EAST FORK - UNNAMED TRIBUTARY		2 3							5A							
WHITE RIVER, EAST FORK	BARTHOLOMEW CO		_	WHITE CREEK, EAST FORK - UNNAMED TRIBUTARY		3 3				\bot	\Box		\perp	$+$ \top	\bot			$oxed{\Box}$		
WHITE RIVER, EAST FORK	BARTHOLOMEW CO BARTHOLOMEW CO		_	WHITE CREEK, EAST FORK - UNNAMED TRIBUTARY		3 3		_	++	+	-	_	+	++	 	\vdash	+	1		
WHITE RIVER, EAST FORK WHITE RIVER, EAST FORK	BARTHOLOMEW CO			WHITE CREEK, EAST FORK - UNNAMED TRIBUTARY WHITE CREEK, SOUTH FORK		3 3			 	+			+ +	+ +	 	+ +	+ + -	+ +		
WHITE RIVER, EAST FORK	BARTHOLOMEW CO			WHITE CREEK, SOUTH FORK - UNNAMED TRIBUTARY	_	3 3							+ +	+ +	 			1 1	 	
WHITE RIVER, EAST FORK	BROWN CO	51202060402	INW0642_T1001	WHITE CREEK, SOUTH FORK - UNNAMED TRIBUTARY	3	3 3														

BASIN	COUNTY	HYDROLOGIC UNIT CODE	ASSESSMENT UNIT ID	ASSESSMENT UNIT NAME	, and	Juli Seco	St. Jest Conf.	Sun ton	Let Supply	gar dig	SOLICO SO		01/8E/	Armit Haliti	REPLECED TO SERVICE STATE OF SERVICE STA	dred autel	AL MELEGIAL		g de direct	COE PART	the state of the state of	St. July Ville of Street
WHITE RIVER, EAST FORK	JACKSON CO	51202060402	INW0642_T1002	WHITE CREEK, SOUTH FORK - UNNAMED TRIBUTARY		3	3			\perp				\perp								
WHITE RIVER, EAST FORK	BARTHOLOMEW CO	51202060402	INW0642_T1003	WHITE CREEK, SOUTH FORK - UNNAMED TRIBUTARY		-	3	\vdash		+	_		-	+		_		+ +				
WHITE RIVER, EAST FORK	BARTHOLOMEW CO	51202060402	INW0642_T1004	BUCK CREEK		3	3	-		+	-			+		_						
WHITE RIVER, EAST FORK WHITE RIVER, EAST FORK	JACKSON CO BARTHOLOMEW CO	51202060402 51202060402	INW0642_T1004A INW0642_T1005	BUCK CREEK - UNNAMED TRIBUTARY WHITE CREEK - UNNAMED TRIBUTARY		3	3	 	-	+	-					-	+ + -					
WHITE RIVER, EAST FORK	BARTHOLOMEW CO	51202060402	INW0642_T1005	WHITE CREEK SOUTH FORK - UNNAMED TRIBUTARY		3	3	 		++	+		1	++		-		+ +		+		
WHITE RIVER, EAST FORK	BROWN CO	51202060402	INW0642_T1006A	WHITE CREEK, SOUTH FORK - UNNAMED TRIBUTARY	3	3	3	 		++	+		1	++		-		+ +		+		
WHITE RIVER, EAST FORK	BROWN CO	51202060402	INW0642 T1006B	WHITE CREEK, SOUTH FORK - UNNAMED TRIBUTARY	3	3	3													+		
WHITE RIVER, EAST FORK	BARTHOLOMEW CO	51202060402	INW0642 T1006C	WHITE CREEK, SOUTH FORK - UNNAMED TRIBUTARY	3	3	3															
WHITE RIVER, EAST FORK	BARTHOLOMEW CO	51202060402	INW0642_T1007	WHITE CREEK, SOUTH FORK - UNNAMED TRIBUTARY	3	3	3															
WHITE RIVER, EAST FORK	BARTHOLOMEW CO	51202060403	INW0643_01	WHITE CREEK, EAST FORK	2	3	3															
WHITE RIVER, EAST FORK	BARTHOLOMEW CO	51202060403	INW0643_T1001	WHITE CREEK, SOUTH FORK - UNNAMED TRIBUTARY	2	3	3															
WHITE RIVER, EAST FORK	BARTHOLOMEW CO	51202060403	INW0643_T1002	WHITE CREEK, SOUTH FORK - UNNAMED TRIBUTARY		-	3															
WHITE RIVER, EAST FORK	BARTHOLOMEW CO	51202060403	INW0643_T1003	WHITE CREEK, SOUTH FORK - UNNAMED TRIBUTARY	3	3	3	$\vdash \vdash$		\perp		$oxed{oxed}$	$\perp \perp$	\bot	\perp		\bot	\vdash	\bot			
WHITE RIVER, EAST FORK	JACKSON CO	51202060403	INW0643_T1004	WHITE CREEK, SOUTH FORK - UNNAMED TRIBUTARY			3	\vdash		+	-		\vdash	+				\vdash	+	-		
WHITE RIVER, EAST FORK	BARTHOLOMEW CO	51202060404	INW0644_01	WHITE CREEK			3	\vdash	_	++	+	\vdash	\vdash	+	\dashv		+	+	++	+		
WHITE RIVER, EAST FORK	BARTHOLOMEW CO	51202060404	INW0644_01A	WHITE CREEK - UNNAMED TRIBUTARY	2	3 4A		-	-+	++	_	4A	\vdash	+	-		+	\vdash	+	+-		
WHITE RIVER, EAST FORK WHITE RIVER, EAST FORK	JACKSON CO BARTHOLOMEW CO	51202060404 51202060404	INW0644_02 INW0644_T1001	WHITE CREEK WHITE CREEK - UNNAMED TRIBUTARY	_	4A 3		 	-	+	-	4A	+	+	\dashv		+	+	++	+		
WHITE RIVER, EAST FORK	BARTHOLOMEW CO	51202060404	INW0644_T1001A	WHITE CREEK - UNNAMED TRIBUTARY		3					_			+++								
WHITE RIVER, EAST FORK	BARTHOLOMEW CO	51202060404	INW0644_T1002	WHITE CREEK - UNNAMED TRIBUTARY	3	3																
WHITE RIVER, EAST FORK	BARTHOLOMEW CO	51202060404	INW0644 T1003	WHITE CREEK - UNNAMED TRIBUTARY			3															
WHITE RIVER, EAST FORK	BARTHOLOMEW CO	51202060404	INW0644_T1004	WHITE CREEK - UNNAMED TRIBUTARY	3	3	3															
WHITE RIVER, EAST FORK	JACKSON CO	51202060405	INW0645_01	WHITE CREEK	3	3	3															
WHITE RIVER, EAST FORK	BARTHOLOMEW CO	51202060405	INW0645_T1001	WHITE CREEK - UNNAMED TRIBUTARY	3	3	3															
WHITE RIVER, EAST FORK	JACKSON CO	51202060405	INW0645_T1002	WHITE CREEK - UNNAMED TRIBUTARY	3	3	3															
WHITE RIVER, EAST FORK	JACKSON CO	51202060405	INW0645_T1003	SPRAY CREEK		4A	3					4A										
WHITE RIVER, EAST FORK	JACKSON CO	51202060405	INW0645_T1004	WHITE CREEK, WEST BRANCH			3	\vdash		\perp				\perp				\perp				
WHITE RIVER, EAST FORK	JACKSON CO	51202060501	INW0651_01	WHITE RIVER, EAST FORK		4A	5B	\vdash		\perp		4A					5B					
WHITE RIVER, EAST FORK	JACKSON CO	51202060501	INW0651_T1001	WHITE RIVER, EAST FORK - UNNAMED TRIBUTARY	3	3	3	-			_											
WHITE RIVER, EAST FORK WHITE RIVER, EAST FORK	JACKSON CO JACKSON CO	51202060501 51202060502	INW0651_T1002 INW0652 01	THOMPSON SLOUGH	3	3 4A	3	+			-	4A		+++			+	+ +				
WHITE RIVER, EAST FORK	JACKSON CO	51202060502	INW0652_01	WHITE RIVER, EAST FORK WHITE RIVER, EAST FORK - UNNAMED TRIBUTARY	2	3	2			++	-	4A		+++			+ +	+ +				
WHITE RIVER, EAST FORK	JACKSON CO	51202060502	INW0652 T1001A	WHITE RIVER, EAST FORK - UNNAMED TRIBUTARY	3	3	3											1				
WHITE RIVER, EAST FORK	JACKSON CO	51202060502	INW0652_T1002	HEDDY RUN	2	3	3															
WHITE RIVER, EAST FORK	JACKSON CO	51202060503	INW0653 01	WHITE RIVER, EAST FORK	2	4A	5B					4A					5B					
WHITE RIVER, EAST FORK	JACKSON CO	51202060503	INW0653_T1001	INDIAN CREEK	2	3	3															
WHITE RIVER, EAST FORK	JACKSON CO	51202060503	INW0653_T1001A	INDIAN CREEK		3	3															
WHITE RIVER, EAST FORK	JACKSON CO	51202060503	INW0653_T1002	WALKER DITCH	3	3	3															
WHITE RIVER, EAST FORK	JACKSON CO	5120206050070	INW0657_01	WHITE CREEK, WEST BRANCH	_	-	3															
	JACKSON CO	5120206050070	_	WHITE CREEK-UNNAMED TRIBUTARY		4A		\vdash		5A	_	5A 4A		5A								
WHITE RIVER, EAST FORK	JACKSON CO	51202060601		WHITE RIVER, EAST FORK		4A		-				4A		+			5B					
	JACKSON CO	51202060601		WHITE RIVER, EAST FORK - UNNAMED TRIBUTARY		3		-		++	_			+++		-		+ +		-		
WHITE RIVER, EAST FORK WHITE RIVER, EAST FORK	JACKSON CO JACKSON CO	51202060601 51202060601	INW0661_01B INW0661_T1001	WHITE RIVER, EAST FORK - UNNAMED TRIBUTARY RICHARD DITCH		3		 	+	+	+	 	 	+	-	_	+	+ +	+	-		
WHITE RIVER, EAST FORK	JACKSON CO	51202060601	INW0661_T1001	HOUGH CREEK	_	2		 	-	+	_		 	+	++	_	+	\vdash	++	+		
WHITE RIVER, EAST FORK	JACKSON CO	51202060602	INW0662 01	WHITE RIVER, EAST FORK		4A			_		+	4A		++	++	$\neg \vdash$	5B	+ +	+ +	+		
WHITE RIVER, EAST FORK	JACKSON CO	51202060602	INW0662_T1001	WHITE RIVER, EAST FORK - UNNAMED TRIBUTARY		2								1 1	1 1		+ +					
WHITE RIVER, EAST FORK	JACKSON CO	51202060602	INW0662_T1002	WAYMAN DITCH		2	_													1		
WHITE RIVER, EAST FORK	JACKSON CO	51202060602	INW0662_T1003	MCHARGUE DITCH	2	2	3															
WHITE RIVER, EAST FORK	JACKSON CO	51202060602	INW0662_T1004	MCMILLAN DITCH	3	3	3															
WHITE RIVER, EAST FORK	JACKSON CO	51202060603	INW0663_01	WHITE RIVER, EAST FORK		2	_	$\vdash \vdash$		\perp		$oxed{oxed}$	$\perp \perp$	\bot	\perp	_	5B	$\vdash \vdash$	\bot			
WHITE RIVER, EAST FORK	JACKSON CO	51202060603	INW0663_T1001	SINGER DITCH		2	_	\vdash		\perp				\perp								
WHITE RIVER, EAST FORK	JACKSON CO	51202060603	INW0663_T1002	WHITE RIVER, EAST FORK - UNNAMED TRIBUTARY		2	_	\vdash		+		\vdash	\vdash	+	-		+	\vdash	++	-		
WHITE RIVER, EAST FORK WHITE RIVER, EAST FORK	JACKSON CO JACKSON CO	51202060603 51202060603		STUCKWISCH DITCH ZOLLMAN DITCH		2		\vdash		+	+	\vdash	\vdash	+				++	++	-		
WHITE RIVER, EAST FORK	JACKSON CO	51202060603	INW0663_11004 INW06P1025_00	ZOLLMAN DITCH CHARLES COLLINS LAKE DAM		3		 	+	+	+	 	 	+	-	_	+	+ +	+	-		
WHITE RIVER, EAST FORK	BARTHOLOMEW CO	5120206020010	INW06P1025_00	CRYSTAL LAKE		3		 	+	+	_			++	++	\dashv	+	+ +		+		
	BARTHOLOMEW CO	5120206050010	INW06P1027 00	ECHO LAKE		3	_		_		+			++	++	$\neg \vdash$	+ +	+ +	+ +	+		
WHITE RIVER, EAST FORK	BARTHOLOMEW CO	5120206050020	INW06P1028_00	FRATERNAL ORDER COLUMBUS POLICE LAKE		3								1 1	1 1							
	BARTHOLOMEW CO	5120206050040	INW06P1029_00	GRANDVIEW LAKE		3	_							1 1								
	DECATUR CO	5120206030030	INW06P1030_00	GREENSBURG RESERVOIR		3											5B					
	DECATUR CO	5120206030030	INW06P1031_00	GREENSBURG CITY PARK LAKE	3	3	3															
		5120206050050		BARBARA, LAKE		3	_							\bot	\bot			$oxed{oxed}$				
	DECATUR CO	5120206030050		McCOY, LAKE		3	_	\vdash				igwdown	\vdash	\dashv		_		\vdash	\bot			
WHITE RIVER, EAST FORK	RAK I HOLOWEM CO	5120206020020	INW06P1035_00	LAWSONS LAKE	3	3	3				l											

WHITE RIVER, EAST FORK BARTHOLOMEW CO 5120206020010 INW06P1036, 00 LUNG LAKE 3 3 3 3	
WHITE RIVER, EAST FORK DECATUR CO 5120206030060 INW06P1038, 00 MIDDLE FORK LAKE 3 3 3 3 3 3 3 3 3	
WHITE RIVER, EAST FORK DECATUR CO \$1,20266030060 NW06P1039_00 MORRISON POND NW1FE RIVER, EAST FORK DECATUR CO \$1,20266030050 NW06P1040_00 NOBLITT LAKE 3 3 3 3 N	
WHITE RIVER, EAST FORK WHITE RIVER, EAST FORK WHITE RIVER, EAST FORK WHITE RIVER, EAST FORK WHITE RIVER, EAST FORK BARTHOLOMEW CO 120206030050 INW06P1041_00 REED RESERVOIR SCHAEFER LAKE 3 3 3 3 WHITE RIVER, EAST FORK BARTHOLOMEW CO 120206030130 INW06P1042_00 SCHAEFER LAKE 3 3 3 3 3 WHITE RIVER, EAST FORK BARTHOLOMEW CO 120206020020 INW06P1043_00 SOUTH HARRISON LAKE 3 3 3 3 3 WHITE RIVER, EAST FORK BARTHOLOMEW CO 120206020020 INW06P1043_00 SOUTH HARRISON LAKE 3 3 3 3 3 WHITE RIVER, EAST FORK BARTHOLOMEW CO 120206020020 INW06P1045_00 SUHRE LAKE 3 3 3 3 3 WHITE RIVER, EAST FORK BARTHOLOMEW CO 120206020020 INW06P1045_00 SUHRE LAKE 3 3 3 3 3 WHITE RIVER, EAST FORK BARTHOLOMEW CO 120206020020 INW06P1046_00 TAMERIX LAKE 3 3 3 3 3 WHITE RIVER, EAST FORK BARTHOLOMEW CO 120206020020 INW06P1048_00 TIMBER LAKE 3 3 3 3 WHITE RIVER, EAST FORK BARTHOLOMEW CO 120206020020 INW06P1048_00 TIMBER LAKE 3 3 3 3 WHITE RIVER, EAST FORK BARTHOLOMEW CO 120206020020 INW06P1048_00 TIMBER LAKE 3 3 3 3 WHITE RIVER, EAST FORK BARTHOLOMEW CO 120206020020 INW06P1048_00 TIMBER LAKE 3 3 3 3 WHITE RIVER, EAST FORK BARTHOLOMEW CO 120206020020 INW06P1048_00 TIMBER LAKE 3 3 3 3 WHITE RIVER, EAST FORK BARTHOLOMEW CO 120206020020 INW06P1048_00 TIMBER LAKE 3 3 3 3 WHITE RIVER, EAST FORK BARTHOLOMEW CO 120206020020 INW06P1050_00 TO NORTH HARRISON LAKE 3 3 3 3 WHITE RIVER, EAST FORK BARTHOLOMEW CO 120206020001 INW06P1050_00 GENTH LAKE 3 3 3 3 WHITE RIVER, EAST FORK BARTHOLOMEW CO 1202060500010 INW06P1050_00 GENTH LAKE 3 3 3 3 WHITE RIVER, EAST FORK BARTHOLOMEW CO 1202060500010 INW06P1050_00 GENTH LAKE 3 3 3 3 WHITE RIVER, EAST FORK BARTHOLOMEW CO 1202060500010 INW06P1050_00 TON LAKE NORTH WHITE RIVER, EAST FORK BARTHOLOMEW CO 1202060500010 INW06P1050_00 TON LAKE NORTH WHITE RIVER, EAST FORK BARTHOLOMEW CO 120206020020 INW06P1050_00 TIPTON LAKE NORTH WHITE RIVER, EAST FORK BARTHOLOMEW CO 120206020020 INW06P1055_00 TIPTON LAKE NORTH WHITE RIVER, EAST FORK BARTHOLOMEW CO 120206020020 INW06P1050_00 TIPTON LAKE NORTH WH	
WHITE RIVER, EAST FORK DECATUR CO 5120206030050 INW06P1041_00 REED RESERVOIR 3 3 3 3 3 4 4 4 4 4 4 4 4 4 4 4 4 4 4	
WHITE RIVER, EAST FORK WHITE RIVER, EAST FORK	
WHITE RIVER, EAST FORK BARTHOLOMEW CO 5120206020020 INW06P1044_00 STALLER LAKE 3 3 3 3 3	
WHITE RIVER, EAST FORK BARTHOLOMEW CO 5120206020020 INW06P1045_00 SUHRE LAKE 3 3 3 3 3	
WHITE RIVER, EAST FORK BARTHOLOMEW CO 5120206020020 INW06P104F_00 TAMERIX LAKE 3 3 3 3 3	
WHITE RIVER, EAST FORK BARTHOLOMEW CO 5120206020030 INW06P1047_00 THOMPSONS LAKE 3	
WHITE RIVER, EAST FORK JACKSON CO \$120206060020 INW06P1048_00 TIMBER LAKE 3<	
WHITE RIVER, EAST FORK BARTHOLOMEW CO 5120206020020 INW06P1050_00 NORTH HARRISON LAKE 3	
WHITE RIVER, EAST FORK BARTHOLOMEW CO 5120206050040 INW06P1051_00 GENTH LAKE 3 <th< td=""><td></td></th<>	
WHITE RIVER, EAST FORK BARTHOLOMEW CO 5120206050010 INW06P1052_00 EVEROAD LAKE 3 <	
WHITE RIVER, EAST FORK BARTHOLOMEW CO 5120206050010 INW06P1053_00 GROUSE RIDGE LAKE 3	
WHITE RIVER, EAST FORK BARTHOLOMEW CO 5120206020020 INW06P1054_00 TIPTON LAKE WEST 3 3 3 3 3 4 5 6 6 7	
WHITE RIVER, EAST FORK BARTHOLOMEW CO 5120206020010 INW06P1055_00 TIPTON LAKE EAST WHITE RIVER, EAST FORK BARTHOLOMEW CO 5120206020020 INW06P1056_00 TIPTON LAKE NORTH 3	
WHITE RIVER, EAST FORK BARTHOLOMEW CO 5120206020020 INW06P1057_00 CHAMBERS LAKE 3 3 3 3 3 9 9 9 9 9 9 9 9 9 9 9 9 9 9	
WHITE RIVER, EAST FORK BARTHOLOMEW CO 5120206020060 INW06P1058_00 MALLOTT LAKE 3 3 3 3 S S S S S S S S S S S S S S S	
WHITE RIVER, EAST FORK JACKSON CO 5120206060010 INW06P1059_00 LAKE AND FOREST CLUB LAKE 3 4 3	
WHITE RIVER, EAST FORK DECATUR CO 5120206030120 INW06P1061_00 PINE LAKE WHITE RIVER, EAST FORK DECATUR CO 5120206030120 INW06P1061_00 PINE LAKE	
WHITE RIVER, EAST FORK	
WHITE RIVER, EAST FORK	
WHITE RIVER, EAST FORK JACKSON CO 5120206050060 INW06P1064_00 DOCS LAKE	
WHITE RIVER, EAST FORK RIPLEY CO 51202070101 INW0711_01 BIG CREEK 5A 3 3 5 5 5 5 6 6 7 7 8 7 8 7 8 7 8 7 8 7 8 7 8 7 8 7	
WHITE RIVER, EAST FORK RIPLEY CO 51202070101 INW0711_02 BIG CREEK 5A 3 3 3 3 5A	
WHITE RIVER, EAST FORK RIPLEY CO 51202070101 INW0711_T1002 BIG CREEK - UNNAMED TRIBUTARY 5A 3 3 3 SA SA SA SA SA SA SA SA SA SA SA SA SA	
WHITE RIVER, EAST FORK RIPLEY CO 51202070101 INW0711_T1003 BIG CREEK - UNNAMED TRIBUTARY 3 3 3 3	
WHITE RIVER, EAST FORK JEFFERSON CO 51202070102 INW0712_01 BIG CREEK	
WHITE RIVER, EAST FORK JEFFERSON CO 51202070102 INW0712_T1001 BIG CREEK - UNNAMED TRIBUTARY 5A 3 3 S S S S S S S S S S S S S S S S S	
WHITE RIVER, EAST FORK JEFFERSON CO 51202070102 INW0712_T1002 BIG CREEK - UNNAMED TRIBUTARY 5A 3 3 3 5A	
WHITE RIVER, EAST FORK JEFFERSON CO 51202070102 INW0712_11003 INW0713_01 MIDDLE FORK CREEK 5A 4A 3	
WHITE RIVER, EAST FORK JEFFERSON CO 51202070103 INW0713_T1002 MIDDLE FORK CREEK - UNNAMED TRIBUTARY 5A 4A 3 4A 5A	
WHITE RIVER, EAST FORK JEFFERSON CO 51202070103 INW0713_T1003 TURKEY BRANCH 5A 4A 3 4A 5A 4A 5A	
WHITE RIVER, EAST FORK JEFFERSON CO 51202070104 INW0714_01 BIG CREEK	
WHITE RIVER, EAST FORK	
WHITE RIVER, EAST FORK JEFFERSON CO 51202070105 INW0715_01 BIG CREEK 2 3 2 1 2 4 2 4	
WHITE RIVER, EAST FORK JEFFERSON CO 51202070105 INW0715_T1001 HENSLEY CREEK 2 3 2	
WHITE RIVER, EAST FORK JEFFERSON CO 51202070105 INW0715_T1002 HARBERTS CREEK 5A 3 3 SA SA	
WHITE RIVER, EAST FORK JEFFERSON CO 5120207010100 INW071A_T1001 WALTON CREEK	
WHITE RIVER, EAST FORK RIPLEY CO 51202070201 INW0721_01 GRAHAM CREEK 5A 2 3 5 5 5 5 5 5 5 5 5 5 5 5 5 5 5 5 5 5	
WHITE RIVER, EAST FORK RIPLEY CO 51202070201 INW0721_T1001 GRAHAM CREEK, NORTH FORK 5A 2 3 5A	5A
WHITE RIVER, EAST FORK JENNINGS CO 51202070202 INW0722_01 LITTLE GRAHAM CREEK 5A 4A 3 5A 5A 5A 5A 5A 5A 5A	5A 5A
WHITE RIVER, EAST FORK JENNINGS CO 51202070203 INW0723_01 GRAHAM CREEK 5A 2 3 5 5 5 5 5 6 5 7 7 8 7 8 7 8 7 8 7 8 7 8 7 8 7 8 7 8	
WHITE RIVER, EAST FORK RIPLEY CO 51202070203 INW0723_T1001 HUNGRY HOLLOW 5A 2 3 5A 5A 5A 5A 5A 5A 5A 5A 5A 5A 5A 5A 5A	
WHITE RIVER, EAST FORK JENNINGS CO 51202070203 INW0723_T1002 RUSH BRANCH 5A 2 3 SA 5A SA	
WHITE RIVER, EAST FORK JENNINGS CO 51202070204 INW0724_01 GRAHAM CREEK 2 2 3 1 4 4 WHITE RIVER, EAST FORK JENNINGS CO 51202070204 INW0724_02 GRAHAM CREEK 2 4A 3 4A 4A	
WHITE RIVER, EAST FORK JENNINGS CO 51202070204 INW0724_02 GRAHAM CREEK 2 4A 3 4A 4A 4A WHITE RIVER, EAST FORK JENNINGS CO 51202070204 INW0724_T1001 TURKEY RUN 2 2 3 1	
WHITE RIVER, EAST FORK JENNINGS CO 51202070204 INW0724_T1001 IORKET KON 2 2 3 3	
WHITE RIVER, EAST FORK JENNINGS CO 51202070204 INW0724_T1003 GRAHAM CREEK - UNNAMED TRIBUTARY 3 3 3 3	
WHITE RIVER, EAST FORK JENNINGS CO 51202070204 INW0724_T1004 GRAHAM CREEK - UNNAMED TRIBUTARY 2 2 3	
WHITE RIVER, EAST FORK JENNINGS CO 51202070204 INW0724_T1005 LITTLE BEAR CREEK 2 2 3	
WHITE RIVER, EAST FORK RIPLEY CO 51202070301 INW0731_01 OTTER CREEK 5A 2 3 5A 5A 5A 5A 5A WHITE RIVER, EAST FORK RIPLEY CO 51202070301 INW0731_T1001 LONG BRANCH 5A 2 3 5A 5A 5A 5A 5A	5A 5A
WHITE RIVER, EAST FORK RIPLEY CO 51202070301 INW0731_T1001 LONG BRANCH 5A 5A 5A 5A 5A 5A 5A 5A 5A 5A 5A 5A 5A	5A 5A 5A 5A 5A 5A 5A 5A 5A 5A 5A 5A 5A 5
WHITE RIVER, EAST FORK RIPLEY CO 51202070301 INW0731_T1003 LITTLE OTTER CREEK - UNNAMED TRIBUTARY 3 3 3 3 3 1	

BASIN	COUNTY	HYDROLOGIC UNIT CODE	ASSESSMENT UNIT ID	ASSESSMENT UNIT NAME	/,	duric ut	A STATE OF THE STA	St. Politicals	A SIGN	Sala Grand	Sept Se			oditi seriti	adri das			LANGE LEGICAL SECTION OF THE PROPERTY OF THE P	di Parto	the state of the s	ST LEWISCHER LEWISCHER
WHITE RIVER, EAST FORK	RIPLEY CO	51202070301	_	BEAR BRANCH	3	3	3				\perp						_	1 1			
WHITE RIVER, EAST FORK	JENNINGS CO	51202070302	INW0732_01	OTTER CREEK	5A 5A	2	3				+	5A 5A		5A 5A		+	_	+ + -			
WHITE RIVER, EAST FORK WHITE RIVER, EAST FORK	JENNINGS CO RIPLEY CO	51202070302 51202070302	INW0732_02 INW0732_T1001	OTTER CREEK FALLING TIMBER BRANCH			3					5A 5A		5A 5A		- 					
WHITE RIVER, EAST FORK	JENNINGS CO	51202070302	INW0732_T1002	LITTLE OTTER FORK	2	2	3					571									
WHITE RIVER, EAST FORK	JENNINGS CO	51202070303	INW0733_01	OTTER CREEK	5A	2	3							5A							
WHITE RIVER, EAST FORK	JENNINGS CO	51202070303	INW0733_T1001	OTTER CREEK - UNNAMED TRIBUTARY	2	2	3														
WHITE RIVER, EAST FORK	JENNINGS CO	51202070303	INW0733_T1002	OTTER CREEK - UNNAMED TRIBUTARY	3	3	3							+							
WHITE RIVER, EAST FORK WHITE RIVER, EAST FORK	JENNINGS CO JENNINGS CO	51202070303 51202070303	INW0733_T1003 INW0733_T1004	OTTER CREEK - UNNAMED TRIBUTARY HUCKLEBERRY BRANCH	3	3	3		\vdash		-			+ +		- - - 	_				
WHITE RIVER, EAST FORK	JENNINGS CO	51202070303	INW0733_T1004	CROOKED CREEK	5A		3							5A		- - - 		+ + -			
WHITE RIVER, EAST FORK	JENNINGS CO	51202070303	INW0733 T1006	CROOKED CREEK - UNNAMED TRIBUTARY	5A		3							5A							
WHITE RIVER, EAST FORK	JENNINGS CO	51202070303	INW0733_T1007	GOOSE RUN	5A	2	3							5A							
WHITE RIVER, EAST FORK	DECATUR CO	51202070401	INW0741_01	VERNON FORK MUSCATATUCK RIVER	_	2	3					5A		5A	-	5A		5A			
WHITE RIVER, EAST FORK	RIPLEY CO	51202070401	INW0741_02	VERNON FORK MUSCATATUCK RIVER		2	3		\vdash	+	+		\vdash	+	\vdash	5A	\perp	5A	-		
WHITE RIVER, EAST FORK WHITE RIVER, EAST FORK	DECATUR CO JENNINGS CO	51202070401 51202070401	INW0741_03 INW0741 T1001	VERNON FORK MUSCATATUCK RIVER VERNON FORK MUSCATATUCK RIVER - UNNAMED TRIBUTARY	3	3	3		+	+	+		 	+ + -	 	 	$\overline{}$	+ + -			
WHITE RIVER, EAST FORK	RIPLEY CO	51202070401	INW0741_11001	HONEY CREEK	_	2			+	++	+		 	+ + -		- - - 	\vdash	1			
WHITE RIVER, EAST FORK	DECATUR CO	51202070401	INW0741_T1003	SQUARE RUN	_	2															
WHITE RIVER, EAST FORK	JENNINGS CO	51202070402	INW0742_01	VERNON FORK MUSCATATUCK RIVER		2															
WHITE RIVER, EAST FORK	RIPLEY CO	51202070402	INW0742_T1001	FLATROCK CREEK	_	3															
WHITE RIVER, EAST FORK WHITE RIVER, EAST FORK	JENNINGS CO JENNINGS CO	51202070402	INW0742_T1002	WOLF CREEK SUGAR CREEK		-	3		\vdash		-			+ +		- - - 	_				
WHITE RIVER, EAST FORK	RIPLEY CO	51202070402 51202070402	INW0742_T1003 INW0742_T1004	LEATHERWOOD CREEK	2		3									- 					
WHITE RIVER, EAST FORK	JENNINGS CO	51202070403	INW0743_01	VERNON FORK MUSCATATUCK RIVER			2 3									 					
WHITE RIVER, EAST FORK	JENNINGS CO	51202070303	INW0743_01A	BRUSH CREEK	3	3	3														
WHITE RIVER, EAST FORK	JENNINGS CO	51202070303	INW0743_01B	BRUSH CREEK		3	3														
WHITE RIVER, EAST FORK	JENNINGS CO	51202070403	INW0743_T1001	FINCH BRANCH			3				_					- - - -					
WHITE RIVER, EAST FORK WHITE RIVER, EAST FORK	JENNINGS CO JENNINGS CO	51202070403 51202070404	INW0743_T1002 INW0744 01	BRUSH CREEK VERNON FORK MUSCATATUCK RIVER		2	2				-			5A		5A	-	+ +			
WHITE RIVER, EAST FORK	JENNINGS CO	51202070404	INW0744_01	VERNON FORK MUSCATATUCK RIVER	2		2 3							3/1		SA					
WHITE RIVER, EAST FORK	JENNINGS CO	51202070404	INW0744_T1001	PLEASANT RUN	3	3	3														
WHITE RIVER, EAST FORK	JENNINGS CO	51202070404	INW0744_T1002	LONG BRANCH	_	2	2							5A		5A					
WHITE RIVER, EAST FORK	JENNINGS CO	51202070404	INW0744_T1003	VERNON FORK MUSCATATUCK RIVER - UNNAMED TRIBUTARY	2	3	3				+					+	_	+ + -			
WHITE RIVER, EAST FORK WHITE RIVER, EAST FORK	JEFFERSON CO SCOTT CO	51202070501 51202070501	INW0751_01 INW0751_02	HOG CREEK HOG CREEK	2	2	3									- - - 		+ +			
WHITE RIVER, EAST FORK	JEFFERSON CO	51202070501	INW0751_T1001	HOG CREEK - UNNAMED TRIBUTARY		2	3														
WHITE RIVER, EAST FORK	SCOTT CO	51202070501	INW0751_T1002	HOG CREEK	2	2	3														
WHITE RIVER, EAST FORK	JEFFERSON CO	51202070501	INW0751_T1003	HOG CREEK - UNNAMED TRIBUTARY	3	3	3									\bot					
WHITE RIVER, EAST FORK	JEFFERSON CO	51202070501 51202070501	INW0751_T1004	HOG CREEK - UNNAMED TRIBUTARY HOG CREEK - UNNAMED TRIBUTARY	3		3				+					+	_	+ +			
WHITE RIVER, EAST FORK WHITE RIVER. EAST FORK	SCOTT CO	51202070501		WHITE EYE BRANCH		3 2										- 					
	SCOTT CO	51202070501		HOG CREEK - UNNAMED TRIBUTARY		3										 					
WHITE RIVER, EAST FORK	JEFFERSON CO	51202070502	INW0752_01	WOODS FORK	2	2	3														
WHITE RIVER, EAST FORK	SCOTT CO	51202070502	INW0752_02	WOODS FORK		2			oxdot	$+\Gamma$	$\perp \perp \Box$				$\Box \Box$						
WHITE RIVER, EAST FORK WHITE RIVER, EAST FORK	SCOTT CO JEFFERSON CO	51202070502 51202070502	INW0752_03 INW0752_T1001	WOODS FORK LITTLE CANEY FORK	_	2			\vdash	+	+		 	+	\vdash	+	+	+ + -	-		
WHITE RIVER, EAST FORK	SCOTT CO	51202070502	INW0752_T1001	TOWN CREEK	_	2										- 					
	SCOTT CO	51202070502		STUCKER FORK		2				+						 	\dashv	1			
WHITE RIVER, EAST FORK	CLARK CO	51202070503	INW0753_01	KIMBERLIN CREEK		2															
	SCOTT CO	51202070503	INW0753_02	KIMBERLIN CREEK		2										\bot					
WHITE RIVER, EAST FORK	SCOTT CO	51202070503	INW0753_02A	KIMBERLIN CREEK - UNNAMED TRIBUTARY		3					_					- - - -					
WHITE RIVER, EAST FORK WHITE RIVER, EAST FORK	SCOTT CO SCOTT CO	51202070503 51202070503	INW0753_02B INW0753_T1001	KIMBERLIN CREEK - UNNAMED TRIBUTARY KIMBERLIN CREEK - UNNAMED TRIBUTARY		2			+	++	+		 	+ + -	 	 	$\overline{}$	+ + -	+		
WHITE RIVER, EAST FORK	SCOTT CO	51202070503	INW0753_T1001	KIMBERLIN CREEK - UNNAMED TRIBUTARY	_	3				++	\dashv			+ + -		 	1	1 1	1		
WHITE RIVER, EAST FORK	CLARK CO	51202070503	INW0753_T1003	NEWLAND CREEK	2	2	3														
WHITE RIVER, EAST FORK	SCOTT CO	51202070503	INW0753_T1004	NEWLAND CREEK		2															
WHITE RIVER, EAST FORK	SCOTT CO	51202070503	INW0753_T1004A	NEWLAND CREEK - UNNAMED TRIBUTARY	_	3			\vdash	++	+		$\vdash \vdash$	+	\vdash	 	\dashv	++	-		
WHITE RIVER, EAST FORK WHITE RIVER, EAST FORK	SCOTT CO SCOTT CO	51202070503 51202070503	INW0753_T1004B INW0753_T1005	NEWLAND CREEK - UNNAMED TRIBUTARY KIMBERLIN CREEK - UNNAMED TRIBUTARY	_	2			\vdash	++	+		\vdash	+	\vdash	- - - 	+	++	+		
	CLARK CO	51202070504	INW0754 01	PIGEON ROOST CREEK		2				+	+		 	+ + -	 	- - - 	+	+ + -			
	SCOTT CO	51202070504	INW0754_02	PIGEON ROOST CREEK		2															
	SCOTT CO	51202070504		TREE CREEK		2															
WHITE RIVER, EAST FORK		51202070504	INW0754_T1002	HOPEWELL DRAIN		2			\vdash	+	+			+	\vdash	+	\perp	1	-		
	SCOTT CO	51202070504		HOPE BRANCH	_	2			\vdash		+			+		- - - 	+	+			
WHITE RIVER, EAST FORK	SCOTT CO	51202070504	INW0754_T1004	SCOTTSBURG DRAIN	3	3	3														

BASIN	N	COUNTY	HYDROLOGIC UNIT CODE	ASSESSMENT UNIT ID	ASSESSMENT UNIT NAME	\ \ \	duric ut	St St S	Strate Condi	Led Line	South City	Seld See	aldisold			kraite krait	1 1 1 1 1 1 1 1 1 1 1 1 1 1 1 1 1 1 1	Solding Solding	CA LIGHT TO THE CONTRACT OF TH	RELIGIES SELECTION SELECTI		SE MATERIAL SE SECTION	\$2 AK'5	A September 1 Sept	ST CHILD SHEET	Salikal
WHITE RIVER, EA		SCOTT CO	51202070505	INW0755_01	STUCKER FORK	2	2	3					<u> </u>													
WHITE RIVER, EA		SCOTT CO SCOTT CO	51202070505 51202070504	INW0755_02 INW0755_T1001	STUCKER FORK IOLA RUN	5A 3	3	3	-	5A		_	5A	<u> </u>	_	5A			-	_	+	_				
WHITE RIVER, EA		SCOTT CO	51202070505	INW0755_T1001	FLAT CREEK	_		3					+	+ +	+	+++				-						+
WHITE RIVER, EA		SCOTT CO	51202070505	INW0755_T1003	HUTTO CREEK	2	2	3																		
WHITE RIVER, EA		SCOTT CO	51202070505	INW0755_T1004	HUTTO CREEK	3	3	3																		
WHITE RIVER, EA		JEFFERSON CO	51202070601	INW0761_01	LITTLE CREEK	2	4A	3						4A												
WHITE RIVER, EA		JEFFERSON CO	51202070601	INW0761_01A	LITTLE CREEK - UNNAMED TRIBUTARY	3	3	3					_													
WHITE RIVER, EA		JEFFERSON CO	51202070601	_	RAMSEY CREEK	2	3	3	\vdash		-		_	+	_				+	_	+					
WHITE RIVER, EA		JEFFERSON CO JEFFERSON CO	51202070601 51202070601	INW0761_T1001A INW0761_T1002	RAMSEY CREEK - UNNAMED TRIBUTARY BIG SPRING CREEK	2	3	3	\vdash			-	-	+ +	+	+ +			+							
WHITE RIVER, EA		JEFFERSON CO	51202070601	INW0761_T1002	CHICKEN RUN	2	3	3																		
WHITE RIVER, EA		JEFFERSON CO	51202070602	INW0762_01	LEWIS CREEK	_	3	3																		
WHITE RIVER, EA	ST FORK	JEFFERSON CO	51202070602	INW0762_02	LEWIS CREEK	2	3	3																		
WHITE RIVER, EA		JEFFERSON CO	51202070602	INW0762_T1001	DRY BRANCH	_	3	3	Щ	\Box \Box				$\perp \perp$		$\perp \perp$	\perp		\bot		$oxed{\Box}$		Ш			
WHITE RIVER, EA		JEFFERSON CO	51202070602	INW0762_T1002	LEWIS CREEK-UNNAMED TRIBUTARY	_		3	\vdash	\vdash	\dashv		-	++	-	++	_		+	_	+		\vdash	-+		
WHITE RIVER, EA		JEFFERSON CO JEFFERSON CO	51202070603	INW0763_01	BIG CREEK	2	4A 4A		\vdash	-	\dashv		+	4A 4A	+	++	+	\vdash	++	_	+		\vdash			
WHITE RIVER, EA		JEFFERSON CO JEFFERSON CO	51202070603 51202070603	INW0763_T1001 INW0763_T1002	WALTON CREEK BIG CREEK - UNNAMED TRIBUTARY	_	3 3		1	- 	++	_	+	4A	-	++			+	_	+	-	\vdash	- 		+
WHITE RIVER, EA		JEFFERSON CO	51202070603	INW0763 T1003	NEILS CREEK		2																			+
WHITE RIVER, EA	ST FORK	JEFFERSON CO	51202070603	INW0763_T1004	DAVIS BRANCH	2	2	3																		
WHITE RIVER, EA	ST FORK J	JENNINGS CO	51202070603	INW0763_T1006	UNNAMED TRIBUTARY OF LITTLE OTTER CREEK	2	2	3																		
WHITE RIVER, EA		SCOTT CO	51202070604	INW0764_01	QUICK CREEK	_	-	3	\vdash																	
WHITE RIVER, EA		SCOTT CO	51202070604	_	QUICK CREEK - UNNAMED TRIBUTARY	_		3	\vdash		-		_	+	_				+	_	+					
WHITE RIVER, EA		JENNINGS CO	51202070604 51202070604	INW0764_01B INW0764_01C	QUICK CREEK - UNNAMED TRIBUTARY QUICK CREEK - UNNAMED TRIBUTARY	_	3	3	\vdash				+	+	+	+ +	_		+++	_	+					
WHITE RIVER, EA		SCOTT CO	51202070604	INW0764_01C	QUICK CREEK - UNNAMED TRIBUTARY	3	3	3				_	+	+ +	+		+		+++	_	+					
WHITE RIVER, EA		SCOTT CO	51202070604	INW0764_01E	QUICK CREEK - UNNAMED TRIBUTARY	_		3					+													+
WHITE RIVER, EA		JEFFERSON CO	51202070604	INW0764_01F	QUICK CREEK - UNNAMED TRIBUTARY	3	3	3																		
WHITE RIVER, EA	ST FORK J	JEFFERSON CO	51202070604	INW0764_01G	QUICK CREEK - UNNAMED TRIBUTARY	3	3	3																		
WHITE RIVER, EA		JEFFERSON CO	51202070604	INW0764_01H	QUICK CREEK - UNNAMED TRIBUTARY	_	3	3	\vdash																	
WHITE RIVER, EA		JEFFERSON CO	51202070604	INW0764_01I	QUICK CREEK - UNNAMED TRIBUTARY	3	3	3	\vdash			_	_	+	_				+	_	+ +		-			
WHITE RIVER, EA		SCOTT CO SCOTT CO	51202070604 51202070604	INW0764_01J INW0764_T1001	QUICK CREEK - UNNAMED TRIBUTARY WHITE OAK BRANCH	2	3	3	\vdash		-	-	-	+	+	+ +	+		+		+		-			
WHITE RIVER, EA		JEFFERSON CO	51202070605	INW0765_01	MUSCATATUCK RIVER	2	4A	3						4A												
WHITE RIVER, EA		JACKSON CO	51202070605	INW0765_02	MUSCATATUCK RIVER	2	4A	3						4A												
WHITE RIVER, EA	ST FORK	JENNINGS CO	51202070605	INW0765_02A	MUSCATATUCK RIVER - UNNAMED TRIBUTARY	3	3	3																		
WHITE RIVER, EA		SCOTT CO	51202070605	INW0765_02B	MUSCATATUCK RIVER - UNNAMED TRIBUTARY	3	3	3																		
WHITE RIVER, EA		JENNINGS CO	51202070605	INW0765_T1001	COFFEE CREEK	2	3	3					_		_											
WHITE RIVER, EA		JACKSON CO JACKSON CO	51202070605 51202070605	INW0765_T1002 INW0765_T1003	FOWLER BRANCH MUSCATATUCK RIVER - UNNAMED TRIBUTARY	_		3						+ +			_									
WHITE RIVER, EA		JACKSON CO	51202070605	_	MUSCATATUCK RIVER - UNNAMED TRIBUTARY	_	2						+	+ +	+	+ +										
WHITE RIVER, EA		JACKSON CO	51202070605	_	SLATE CREEK	_	2						+													+
WHITE RIVER, EA	ST FORK	JACKSON CO	51202070605	INW0765_T1006	CROOKED CREEK	2	2	3																		
WHITE RIVER, EA	ST FORK J	JENNINGS CO	51202070605	INW0765_T1007	CANA CREEK	2	2	3																		
WHITE RIVER, EA		JACKSON CO	51202070605	INW0765_T1008A	MUSCATATUCK RIVER - UNNAMED TRIBUTARY	_	3		\vdash	\vdash	-			+	\bot	+	_		+		$\downarrow \downarrow \downarrow$		\sqcup			\perp
WHITE RIVER, EA		JACKSON CO	51202070606	INW0766_01	MUSCATATUCK RIVER MUSCATATUCK RIVER - UNNAMED TRIBUTARY	_		3 5	1	-	\dashv	-+	+	+	+	++	+		+	-	+	-	\vdash	- -		+
WHITE RIVER, EA		JENNINGS CO SCOTT CO	51202070606 51202070606	INW0766_T1001 INW0766_T1002	MUSCATATUCK RIVER - UNNAMED TRIBUTARY MUSCATATUCK RIVER - UNNAMED TRIBUTARY	_	3		1	- 	++	_	+	+ +	-	++			+	_	+	-	\vdash	- 		+
WHITE RIVER, EA		SCOTT CO	51202070606	INW0766_T1002	MUSCATATUCK RIVER - UNNAMED TRIBUTARY	_	4A			- 	++	_	\dashv	4A		+ +			+	\dashv	+ +	+		- -		+
WHITE RIVER, EA		SCOTT CO	51202070606	INW0766_T1004	DENS FORD DITCH	_	4A				\dashv		\top	4A		+ +			11					- - - - - - - - - 		
WHITE RIVER, EA		SCOTT CO	51202070606	INW0766_T1005	STINK DITCH	_	3																			
WHITE RIVER, EA		JACKSON CO	51202070606		FIVE BRANCH	_	3		$oxed{\Box}$	\Box	\Box			$+$ \top		$+ \mathbb{T}$		\Box	\bot \bot		\perp		Щ			
WHITE RIVER, EA		JENNINGS CO	51202070701	INW0771_01	VERNON FORK MUSCATATUCK RIVER	_	4A		1		\dashv		2	4A	_	2	5B	5A	++	_	+	2	\vdash	- -		+
WHITE RIVER, EA		JENNINGS CO JENNINGS CO	51202070701 51202070701	INW0771_02 INW0771_T1001	VERNON FORK MUSCATATUCK RIVER VERNON FORK MUSCATATUCK RIVER - UNNAMED TRIBUTARY	_	3			\vdash	+	_	+	++	_	++	+	\vdash	++	_	+	-	\vdash	- -		
WHITE RIVER, EA		JENNINGS CO	51202070701	INW0771_T1001	VERNON FORK MUSCATATUCK RIVER - UNNAMED TRIBUTARY	_	3		1	\vdash	++	\dashv	+	+ +	+	++	+	\vdash	+	\dashv	+ +		 	- -		+
WHITE RIVER, EA		JENNINGS CO	51202070701	INW0771_T1001R	VERNON FORK MUSCATATUCK RIVER	_	3			\vdash	++	\dashv	\dashv	+ +	\dashv	++			\dashv	\dashv	+ +			 		
WHITE RIVER, EA		JENNINGS CO	51202070701	INW0771_T1002	VERNON FORK MUSCATATUCK RIVER - UNNAMED TRIBUTARY	2	2	3																		
WHITE RIVER, EA		JENNINGS CO	51202070701	INW0771_T1003	DUCK BRANCH	_	2		Ш		\Box			\bot \bot		\bot \bot					$oldsymbol{oldsymbol{oldsymbol{\square}}}$					
WHITE RIVER, EA		JENNINGS CO	51202070701	_	POWDER CREEK	_	2		\vdash	\vdash	-			+	\bot	+	_		+		$\downarrow \downarrow \downarrow$		\sqcup			\perp
WHITE RIVER, EA		JENNINGS CO	51202070701	_	INDIAN CREEK	_	2			-	+	_	FA	++	-	E A	-		++	_	+	+		- - - 		+
WHITE RIVER, EA		JENNINGS CO	51202070702 51202070702	INW0772_01 INW0772_01A	SIXMILE CREEK SIXMILE CREEK	_	2		+	\vdash	+	+	5A 5A		+	5A 5A	+	\vdash	++	\dashv	+	-	\vdash	+ + +		+
WHITE RIVER, EA		JENNINGS CO	51202070702	INW0772_01A	SIXMILE CREEK	_	2			 	++	_	JA	++	\dashv	- JA			+	_	+			- -		+
WHITE RIVER, EA			51202070702	_	TWOMILE CREEK	_	3							+ +					1 1		1 1			 		

BASIN	COUNTY	HYDROLOGIC UNIT CODE	ASSESSMENT UNIT ID	ASSESSMENT UNIT NAME	/5	Quaric life	\$\$ \ \$\$ \$\$ \$\$ \$\$ \$\$ \$\$ \$\$	ALC MAN	Selected Schild	A GALLAND	SON S		et land	S. S. R. R. R. L.	County Court			Sep de la la la la la la la la la la la la la	\$2 A. R. P.	A STATE OF S	REAL PROPERTY OF THE PARTY OF T
WHITE RIVER, EAST FOR		51202070702	_	SIXMILE CREEK - UNNAMED TRIBUTARY	3	2	3						\perp								
WHITE RIVER, EAST FOR		51202070703 51202070703	INW0773_01 INW0773_02	STORM CREEK STORM CREEK-LOWER	_	2	3				5A 5A			5A 5A	-						
WHITE RIVER, EAST FOR WHITE RIVER, EAST FOR		51202070703	INW0773_02 INW0773 T1001	STORM CREEK - UNNAMED TRIBUTARY			3				JA.		+ +	5A				+ +			
WHITE RIVER, EAST FOR		51202070703	INW0773_T1002	STORM CREEK-LOWER	3	2	3						1 1								
WHITE RIVER, EAST FOR	JENNINGS CO	51202070703	INW0773_T1003	STORM CREEK - UNNAMED TRIBUTARY	3	3	3														
WHITE RIVER, EAST FOR		51202070703	INW0773_T1004	STORM CREEK - UNNAMED TRIBUTARY	3	2	3						\perp								
WHITE RIVER, EAST FOR		51202070703	INW0773_T1004A	STORM CREEK - UNNAMED TRIBUTARY	3	2	3						+								
WHITE RIVER, EAST FOR		51202070703	INW0773_T1004B	STORM CREEK - UNNAMED TRIBUTARY	3	3	3			+ +	_		+			+ + + + -		+ +			
WHITE RIVER, EAST FOR WHITE RIVER, EAST FOR		51202070704 51202070703	INW0773_T1004C INW0773_T1005	STORM CREEK - UNNAMED TRIBUTARY STORM CREEK - UNNAMED TRIBUTARY	3	3	3						+ +			+ + + +			+ +		
WHITE RIVER, EAST FOR		51202070704	INW0774 01	MUTTON CREEK	3	4A	3					4A	1 1			1 1 1					
WHITE RIVER, EAST FOR		51202070704	INW0774_02	MUTTON CREEK	5A	2	3				5A			5A							
WHITE RIVER, EAST FOR		51202070704	INW0774_03	MUTTON CREEK	5A	4A	3					4A		5A							
WHITE RIVER, EAST FOR		51202070704	INW0774_T1001	LITTLE MUTTON CREEK	2	2	3	$\vdash \vdash$		\perp			+	\dashv	\perp	+		+	$\downarrow \downarrow \downarrow$		
WHITE RIVER, EAST FOR WHITE RIVER, EAST FOR		51202070704 51202070704	INW0774_T1002 INW0774_T1003	MUTTON CREEK - UNNAMED TRIBUTARY MUTTON CREEK - UNNAMED TRIBUTARY	_	3 2	3	\vdash	+	+	5A	 	+	5A	+	+ + + -		+	+ -	- 	
WHITE RIVER, EAST FOR		51202070704	INW0774_T1003	MUTTON CREEK - UNNAMED TRIBUTARY	3A		3	\vdash	++-	+ +	JA.	 	+ +	JA	+	 		++-	+ +	- 	
WHITE RIVER, EAST FOR		51202070704	INW0774_T1005	SANDY BRANCH	_	2	-						1 1	5A							
WHITE RIVER, EAST FOR	C JACKSON CO	51202070704	INW0774_T1006	LUTHER MCDONALD DITCH	5A	2	3							5A							
WHITE RIVER, EAST FOR		51202070705	INW0775_01	VERNON FORK MUSCATATUCK RIVER	_	2					5A		\perp		5B						
WHITE RIVER, EAST FOR		51202070705	INW0775_01A	VERNON FORK MUSCATATUCK RIVER	3	-	3						-					+			
WHITE RIVER, EAST FOR WHITE RIVER, EAST FOR		51202070705 51202070705	INW0775_01B INW0775_02	VERNON FORK MUSCATATUCK RIVER VERNON FORK MUSCATATUCK RIVER	3	-	3	-		+	-		+		-	+ + + +		+ +	+ +		
WHITE RIVER, EAST FOR		51202070705	INW0775_03	VERNON FORK MUSCATATUCK RIVER		2	•						+ +								
WHITE RIVER, EAST FOR		51202070705	INW0775_T1001	POLLY BRANCH	_		5B				5A				5B						
WHITE RIVER, EAST FOR	JENNINGS CO	51202070705	INW0775_T1002	VERNON FORK MUSCATATUCK RIVER	3	3	3														
WHITE RIVER, EAST FOR		51202070705	INW0775_T1003	TEA CREEK	_	4A	3				5A	4A		5A							
WHITE RIVER, EAST FOR		51202070705	INW0775_T1004	GUM LICK CREEK	2	2	3			+			+		_			+	-		
WHITE RIVER, EAST FOR WHITE RIVER, EAST FOR		51202070706 51202070706	INW0775_T1005 INW0775_T1006	WEST ARM EAST ARM - BEDEL DITCH	3	3	3	-		+	-		+		-	+ + + +		+ +	+ +		
WHITE RIVER, EAST FOR		51202070706	INW0775_T1007	GRASSY CREEK	3	3	3						+ +			1 1 1					
WHITE RIVER, EAST FOR		51202070706	INW0775_T1008	BLAU DITCH	3	3	3														
WHITE RIVER, EAST FOR		51202070706	INW0776_01	VERNON FORK MUSCATATUCK RIVER	_	2	2				5A			5A							
WHITE RIVER, EAST FOR		51202070706	INW0776_02	RIDER DITCH	5A		2				5A		+	5A							
WHITE RIVER, EAST FOR WHITE RIVER, EAST FOR		51202070706 51202070706	INW0776_T1001 INW0776 T1002	VERNON FORK MUSCATATUCK RIVER - UNNAMED TRIBUTARY VERNON FORK MUSCATATUCK RIVER - UNNAMED TRIBUTARY	3	3	3				_		+		-						
WHITE RIVER, EAST FOR		51202070706	INW0776_T1002	MCDONALD DITCH	2		2						+		_			++-			
WHITE RIVER, EAST FOR		51202070706	INW0776 T1004	LEWIS BRANCH	2	3	2						1 1								
WHITE RIVER, EAST FOR	SCOTT CO	51202070801	INW0781_02	BIG OX CREEK	3	3	3														
WHITE RIVER, EAST FOR		51202070801	INW0781_02A	BIG OX CREEK - UNNAMED TRIBUTARY	_	3															
WHITE RIVER, EAST FOR		51202070801	INW0781_03	BIG OX CREEK	_	3 2				+	_		+		_	+			-		
WHITE RIVER, EAST FOR WHITE RIVER. EAST FOR		51202070801 51202070801	-	MUTTON CREEK-UNNAMED TRIBUTARY LITTLE OX CREEK	_	3				+ +			+ +		-	+ + + +		+ + -			
WHITE RIVER, EAST FOR		51202070801	INW0781_T1004	CALF CREEK	_	3		\vdash			_		+ +	++	\dashv	 		++-	1 1	 	
WHITE RIVER, EAST FOR	SCOTT CO	51202070801	INW0781_T1004A	BIG OX CREEK - UNNAMED TRIBUTARY	3	3	3														
WHITE RIVER, EAST FOR		51202070801	INW0781_T1005	COONIE CREEK	_	3			\perp	$+$ \top			\perp	\bot \bot		+ $+$ $+$ $-$		\perp	$oxed{\Box}$		
WHITE RIVER, EAST FOR		51202070802	INW0782_01	ELK CREEK	_	4A		\vdash	+	+		4A	+	++	+	 		+	+		
WHITE RIVER, EAST FOR WHITE RIVER, EAST FOR		51202070802 51202070802	INW0782_T1001 INW0782_T1002	ELK CREEK - UNNAMED TRIBUTARY RUTHERFORD HOLLOW	_	3		\vdash	++-	+ +	+	 	+	++	+	+ + + -		+ + -	+	- 	
WHITE RIVER, EAST FOR		51202070802	INW0782_T1002	BANE HOLLOW	_	3				 	1	 	+	\dashv	\vdash	+ + -		+ + -	+ +	- 	
WHITE RIVER, EAST FOR		51202070802	INW0782_T1004	HERRON HOLLOW	_	3							1 1								
WHITE RIVER, EAST FOR		51202070802	-	ARNOLD CREEK	_	3															
WHITE RIVER, EAST FOR		51202070802	_	ELK CREEK - UNNAMED TRIBUTARY		3				\perp			+								
WHITE RIVER, EAST FOR		51202070803	INW0783_01	HONEY RUN OX DITCH	_	4A 3		\vdash	+	+		4A	+	+	+	+ + + +		+	1		
WHITE RIVER, EAST FOR WHITE RIVER, EAST FOR		51202070803 51202070803	INW0783_02 INW0783_03	OX DITCH	_	3		\vdash		+ +	-	 	+	++	+	+ + + +	 	+ +	+ +	- 	
WHITE RIVER, EAST FOR		51202070803	INW0783_04	THOMAS DITCH	_	4A				1 1		4A	+	++	+	 		+ + -	+		
WHITE RIVER, EAST FOR		51202070803	INW0783_T1001A	HONEY RUN	3	3	3								工						
WHITE RIVER, EAST FOR		51202070803	INW0783_T1002	TOAST BROOK	_	3															
WHITE RIVER, EAST FOR		51202070803	INW0783_T1002A	TOAST BROOK	_	3		$\vdash \vdash$	-	+		\vdash	+	+	+	+		+	1 1	-	
WHITE RIVER, EAST FOR WHITE RIVER, EAST FOR		51202070803 51202070803	INW0783_T1002B INW0783_T1003	TOAST BROOK RUNNING DRAIN	_	3		\vdash	+	+	-	 	+	+	+	+ + + -		+	+ -	- 	
WHITE RIVER, EAST FOR		51202070803		PLAIN DRAIN	_	3		\vdash	++-	+ +	+	 	+	++	+	+ + + +		+	+	- 	
WHITE RIVER, EAST FOR		51202070803	-	WEDDELL CREEK	_	3					_		1 1	++		 		+ +			
WHITE RIVER, EAST FOR	SCOTT CO	51202070803	INW0783_T1006	LITTLE JOE CREEK	3	3	3														

BASIN	COUNTY	HYDROLOGIC UNIT CODE	ASSESSMENT UNIT ID	ASSESSMENT UNIT NAME	/4	Sugaria Section	JS JOHAL OF THE PROPERTY OF TH	St. Joseph Market Marke	Sign Sign Sign Sign Sign Sign Sign Sign	SOUTH CHICK	Sel S			canuda ,	grende de de	Control of the state of the sta			Justill Co	96. 20 A. A. A. A. A. A. A. A. A. A. A. A. A.	A THE STATE OF THE	ST LEAST STATE OF STA
WHITE RIVER, EAST FORK	SCOTT CO	51202070803	_	OX DITCH - UNNAMED TRIBUTARY	3	-	3				_					_						
WHITE RIVER, EAST FORK WHITE RIVER, EAST FORK	WASHINGTON CO WASHINGTON CO	51202070803 51202070803	INW0783_T1008 INW0783_T1009	HENRY CREEK THOMAS DITCH - UNNAMED TRIBUTARY	3	3	2				+		+	-	+ +	+	+ + + +		+ + -	-		
WHITE RIVER, EAST FORK	SCOTT CO	51202070803	INW0783_T1009	NOBUSINESS CREEK	_		3		-		+		+	-	+ +	+			+ + -			
WHITE RIVER, EAST FORK	JACKSON CO	51202070901	INW0791_02	GRASSY FORK	3		3															
WHITE RIVER, EAST FORK	JACKSON CO	51202070901	INW0791_03	GRASSY FORK	3	3	3															
WHITE RIVER, EAST FORK	JACKSON CO	51202070901	INW0791_T1004	HORSE LICK	3	3	3															
WHITE RIVER, EAST FORK	JACKSON CO	51202070901	INW0791_T1005	HORSE LICK - UNNAMED TRIBUTARY	3	3	3				_	1 1	+	_	+ +		 			-		
WHITE RIVER, EAST FORK WHITE RIVER, EAST FORK	JACKSON CO JACKSON CO	51202070902 51202070706	INW0792_01 INW0792_02	MUSCATATUCK RIVER SMART DITCH	2 5A	4A 3	2				+	2 4A 5A	+	5A	+ +	+	+ + + +		+ + -	-		
WHITE RIVER, EAST FORK	WASHINGTON CO	51202070700	INW0792_03	MUSCATATUCK RIVER	5A		5B					5A 4A		- JA		БВ						
WHITE RIVER, EAST FORK	JACKSON CO	51202070706	INW0792_T1001	MUSCATATUCK RIVER - UNNAMED TRIBUTARY	3	3	3															
WHITE RIVER, EAST FORK	JACKSON CO	51202070902	INW0792_T1002A	SMART DITCH - UNNAMED TRIBUTARY	3	3	3															
WHITE RIVER, EAST FORK	JACKSON CO	51202070903	INW0793_01	POND CREEK	2		3			\perp			\perp		+ $+$		+		\perp	$oxed{\Box}$	-	
WHITE RIVER, EAST FORK	JACKSON CO JACKSON CO	51202070903	INW0793_01A	POND CREEK	3		3			+	+	\vdash	+		+	-	+ + + +		+	+		
WHITE RIVER, EAST FORK WHITE RIVER, EAST FORK	JACKSON CO JACKSON CO	51202070903 51202070903	INW0793_01B INW0793_02	POND CREEK POND CREEK-LOWER			-			- - 	+	 	+ +		+ +	+	+ + + +	-	+ + -	+ +	- 	
WHITE RIVER, EAST FORK	JACKSON CO	51202070903	_	POND CREEK - UNNAMED TRIBUTARY	_		3				\top		+		+ +	+	 		+ +	1 1	 	
WHITE RIVER, EAST FORK	JACKSON CO	51202070903	INW0793_T1002	KNOB CREEK	2	3	3															
WHITE RIVER, EAST FORK	WASHINGTON CO	51202070904	INW0794_01	DELANEY CREEK	2							4A										
WHITE RIVER, EAST FORK	WASHINGTON CO	51202070904	INW0794_02	DELANEY CREEK	2	4A	3					4A				_						
WHITE RIVER, EAST FORK WHITE RIVER, EAST FORK	WASHINGTON CO WASHINGTON CO	51202070904 51202070904	INW0794_T1001 INW0794_T1002	WINSLOW HOLLOW SPURGEON HOLLOW	2	4A 4A	3				_	4A 4A			+ +	+-				+ -		
WHITE RIVER, EAST FORK	WASHINGTON CO	51202070904	INW0794_T1002	CLAY HILL HOLLOW	2	4A	3				-	4A 4A		-	+ +	+	+ + + +					
WHITE RIVER, EAST FORK	WASHINGTON CO	51202070904	INW0794_T1004	CLAY HILL HOLLOW	2		3				1	4A					1 1 1					
WHITE RIVER, EAST FORK	WASHINGTON CO	51202070904	INW0794_T1005	DELANEY CREEK - UNNAMED TRIBUTARY	3	3	3															
WHITE RIVER, EAST FORK	WASHINGTON CO	51202070904	INW0794_T1006	DELANEY CREEK - UNNAMED TRIBUTARY	3	3	3															
WHITE RIVER, EAST FORK	WASHINGTON CO	51202070904	INW0794_T1007	MANDY HOLLOW	_	-	3				_	—	+		+	_	+ $+$ $+$ $+$					
WHITE RIVER, EAST FORK WHITE RIVER, EAST FORK	WASHINGTON CO WASHINGTON CO	51202070904 51202070904	INW0794_T1008 INW0794_T1009	DUNCAN BRANCH DELANEY CREEK - UNNAMED TRIBUTARY	3	4A 3	3				-	4A	+ +	-	+ +	+	 					
WHITE RIVER, EAST FORK	WASHINGTON CO	51202070904	INW0794_T1009	DELANEY CREEK - UNNAMED TRIBUTARY	_	3	3								1 1		 					
WHITE RIVER, EAST FORK	JACKSON CO	51202070905	INW0795_01	MUCATATUCK RIVER	5A	3	5B					5A		5A	5	БВ						
WHITE RIVER, EAST FORK	JACKSON CO	51202070905	INW0795_02	MUSCATATUCK RIVER	5A		5B					5A		5A		БВ						
WHITE RIVER, EAST FORK	JACKSON CO	51202070905	INW0795_T1001	MILL CREEK	3	3	3			\perp	-		+			_	+			-		
WHITE RIVER, EAST FORK WHITE RIVER, EAST FORK	JACKSON CO JACKSON CO	51202070905 51202070905	INW0795_T1001A INW0795_T1001B	MILL CREEK MILL CREEK	3	3	3				-		+++	-	+ +	+	+ + + +					
WHITE RIVER, EAST FORK	JACKSON CO	51202070905	INW0795_T1001C	MILL CREEK	3		3				1						1 1 1					
WHITE RIVER, EAST FORK	JACKSON CO	51202070905	INW0795_T1001D	MILL CREEK	3	3	3															
WHITE RIVER, EAST FORK	JACKSON CO	51202070905	INW0795_T1002	MILL CREEK - UNNAMED TRIBUTARY	3	3	3															
WHITE RIVER, EAST FORK WHITE RIVER, EAST FORK	JACKSON CO JACKSON CO	51202070905		MUSCATATUCK RIVER - UNNAMED TRIBUTARY	3		3			\perp	-		+			_	+			-		
	WASHINGTON CO	51202070905 5120207100050	_	MUSCATATUCK RIVER - UNNAMED TRIBUTARY CAMMIE THOMAS DITCH		3				++	-		+ +		+ +	+						
	JACKSON CO	512020710060	_	MILL CREEK (DOWNSTREAM OF STARVE HOLLOW LAKE)		2										+	1 1 1					
WHITE RIVER, EAST FORK	SCOTT CO	5120207040020	INW07P1014_00	ARTHUR S KINGMAN LAKE	3	3	3															
WHITE RIVER, EAST FORK	JENNINGS CO	5120207050070	INW07P1015_00	BRUSH CREEK RESERVOIR		3	_															
WHITE RIVER, EAST FORK	JENNINGS CO	5120207070050	INW07P1016_00	COUNTRY SQUIRE LAKE	_	3			\dashv	+	+	 	++	_	+	+	+ + + -		+ +	+		
WHITE RIVER, EAST FORK WHITE RIVER, EAST FORK	SCOTT CO SCOTT CO	5120207100020 5120207100030	INW07P1017_00 INW07P1018 00	DAVID GARRIOT LAKE FORREST HELTON LAKE	_	3				++	+	++-	++	+	+	+	+ + + +		+ +	+	- 	
WHITE RIVER, EAST FORK	JENNINGS CO	5120207020070	INW07P1019_00	HICKORY LAKE	_	3				+	\top		+ +		+ +	\dashv	 		+ +		 	
WHITE RIVER, EAST FORK	JACKSON CO	5120207110060	INW07P1020_00	HILLVIEW LAKE	_	3																
	JEFFERSON CO	5120207040010		IV WEST LAKE		3																
WHITE RIVER, EAST FORK	SCOTT CO	5120207040130	INW07P1022_00	IOLA LAKE MARYSVILLE LAKE	_	3				++	+	\vdash	++		++		+ + -		+	1-1		
WHITE RIVER, EAST FORK WHITE RIVER, EAST FORK	SCOTT CO RIPLEY CO	5120207040060 5120207060040	INW07P1023_00 INW07P1024_00	OLD TIMBER LAKE	_	3					-		+	-	+ +	+	+ + + +					
WHITE RIVER, EAST FORK	JEFFERSON CO	5120207000040	INW07P1025_00	HEREFORD LAKE		3							+ +		+ +		 		+ + -	\dagger	 	
WHITE RIVER, EAST FORK	SCOTT CO	5120207100030	INW07P1026_00	SCOTTSBURG RESERVOIR	3	3	3 3															
WHITE RIVER, EAST FORK	JACKSON CO	5120207110060	INW07P1027_00	STARVE HOLLOW LAKE	_	3																
WHITE RIVER, EAST FORK	SCOTT CO	5120207040080	INW07P1028_00	THOMAS J MILLER LAKE	_	3	_			+		+-	++		++		 		+	-	-+	
WHITE RIVER, EAST FORK WHITE RIVER, EAST FORK	SCOTT CO SCOTT CO	5120207040100 5120207100040	INW07P1029_00 INW07P1030 00	STUCKER FORK LAKE NO. 10 DON REID LAKE	_	3	_			++	+	 	++	-	++	+	+ + + -		+	+	- 	
	SCOTT CO	5120207100040	INW07P1030_00	HAMILTON AND RIDLEN LAKE	_	3			+	++	+		++		+ +	+	+ + +		+ + -	\dagger	- 	
· · · · · · · · · · · · · · · · · · ·	SCOTT CO	5120207100030		MARSHALL KING LAKE	_	3	_								<u> </u>							
	WASHINGTON CO	5120207110040		DELANEY CREEK LAKE NO. 15 (PLATTSBURG POND)	_	3																
WHITE RIVER, EAST FORK		5120207110040		DELANEY CREEK LAKE NO. 4 (SPURGEON HOLLOW)	_	3				+	+	\vdash	++		+	-	+		+	+	-+	
	WASHINGTON CO	5120207110040		DELANEY CREEK LAKE NO. 5 DELANEY CREEK LAKE NO. 13 (SAVIER LAKE)	_	3					+		++		+	_	+ + + + +		++-	+	- 	
WHITE RIVER, EAST FORK	WASHINGTON CO	5120207110040	INW07P1036_00	DELANEY CREEK LAKE NO. 13 (SAYLER LAKE)	3	3	3															

BASIN	COUNTY	HYDROLOGIC UNIT CODE	ASSESSMENT UNIT ID	ASSESSMENT UNIT NAME	ko	Jaric Life)	St ALL ST	STANTON STANTON	a sign	A SOUTH OF THE STATE OF THE STA	ACE CO	al side		A SEE O	ARBITATION ARBITATION	and active	Outrust Outrust Office	REPLACE TO SERVICE TO	Sitil Link Sitil Gets Sitil Sitil	LEST IS OF		of Spirit	*	te defendation of the control of the
WHITE RIVER, EAST FORK	WASHINGTON CO	5120207110040	INW07P1037_00	DELANEY CREEK LAKE NO. 10 (POTTER LAKE)		3	3						+						\perp					
WHITE RIVER, EAST FORK	WASHINGTON CO	5120207100060	INW07P1038_00	APPLE LAKE ELK CREEK LAKE NO. 9		3	3				\vdash	_		_	-		+		+	_	+++			
WHITE RIVER, EAST FORK WHITE RIVER, EAST FORK	WASHINGTON CO SCOTT CO	5120207100060 5120207030050	INW07P1039_00 INW07P1040_00	HARDY LAKE	-	3 !	5B						+ +	-	-		+ +		5B					
WHITE RIVER, EAST FORK	JENNINGS CO	5120207070010	INW07P1041 00	CROSLEY LAKE		3	3							_			1 1		36					
WHITE RIVER, EAST FORK	JENNINGS CO	5120207070010	INW07P1042_00	WHIPPOORWILL LAKE	3	3	3																	
WHITE RIVER, EAST FORK	JENNINGS CO	5120207060060	INW07P1043_00	GAYLORD STARK LAKE	3	3	3																	
WHITE RIVER, EAST FORK	JENNINGS CO	5120207020060	INW07P1044_00	BROOMSAGE LAKE	3	3	3																	
WHITE RIVER, EAST FORK	JEFFERSON CO	5120207010110	INW07P1045_00	PARADISE ACRE LAKE	3	3	3				\perp				_		\perp		\perp					
WHITE RIVER, EAST FORK	JEFFERSON CO	5120207040010	INW07P1046_00	PERKINSON LAKE SMITH LAKE	3	3	3				-				-		+		+					
WHITE RIVER, EAST FORK WHITE RIVER, EAST FORK	SCOTT CO SCOTT CO	5120207040010 5120207040040	INW07P1047_00 INW07P1048 00	PINE LAKE	3	3	3				 		+++	-	-		+ +		+ +					
WHITE RIVER, EAST FORK	SCOTT CO	5120207040040	INW07P1049 00	MCCULLOCH, LAKE		3	3							_			1 1		1 1					
WHITE RIVER, EAST FORK	SCOTT CO	5120207040110	INW07P1050_00	HOWARD LAKE	3	3	3																	
WHITE RIVER, EAST FORK	SCOTT CO	5120207040090	INW07P1051_00	BOWEN LAKE	3	3	3																	
WHITE RIVER, EAST FORK	SCOTT CO	5120207040010	INW07P1052_00	DOW WHITE LAKE			3																	
WHITE RIVER, EAST FORK	JENNINGS CO	5120207030020	INW07P1053_00	KIMBERLY LAKE		3			\sqcup		\vdash		+	$-\!\!\!\!+$			+	_	+		+	_		
WHITE RIVER, EAST FORK	SCOTT CO	5120207040070	INW07P1054_00	KINDERHOOK LAKE			3								_		+		+++		+			
WHITE RIVER, EAST FORK WHITE RIVER, EAST FORK	JACKSON CO JACKSON CO	5120207110030 5120207080040	INW07P1055_00 INW07P1056_00	KNOB LAKE STANFIELD LAKE		3	_				+		+	_	-		+		+	_	+ +			
WHITE RIVER, EAST FORK	JEFFERSON CO	5120207040040	INW07F1050_00	STUCKER FORK LAKE NO. 3			3				 		+ +	_	+		+ +		+	-	+ +			
WHITE RIVER, EAST FORK	SCOTT CO	5120207040010	INW07P1058 00	STUCKER FORK LAKE NO. 5			3										1							
WHITE RIVER, EAST FORK	SCOTT CO	5120207040040	INW07P1059_00	STUCKER FORK LAKE NO. 5	3	3	3																	
WHITE RIVER, EAST FORK	SCOTT CO	5120207040040	INW07P1060_00	STUCKER FORK LAKE NO. 16-A	3	3	3																	
WHITE RIVER, EAST FORK	SCOTT CO	5120207040010	INW07P1061_00	STUCKER FORK LAKE NO. 56			3																	
WHITE RIVER, EAST FORK	SCOTT CO	5120207040020	INW07P1062_00	STUCKER FORK LAKE NO. 6		3	3												+ +					
WHITE RIVER, EAST FORK	SCOTT CO	5120207040030	INW07P1063_00	STUCKER FORK LAKE NO. 7		3	3				-				-		+		+					
WHITE RIVER, EAST FORK WHITE RIVER, EAST FORK	SCOTT CO SCOTT CO	5120207040060 5120207040070	INW07P1064_00 INW07P1065_00	STUCKER FORK LAKE NO. 8 STUCKER FORK LAKE NO. 9	_	3	3				 	-		-	+		+		+	-				
WHITE RIVER, EAST FORK	SCOTT CO	5120207100010	INW07P1066 00	STUCKER FORK LAKE NO. 12		3	3										+ +		+ +					
WHITE RIVER, EAST FORK	SCOTT CO	5120207100020	INW07P1067 00	STUCKER FORK LAKE NO. 13	3		3										1 1							
WHITE RIVER, EAST FORK	SCOTT CO	5120207100040	INW07P1068_00	STUCKER FORK LAKE NO. 15	3	3	3																	
WHITE RIVER, EAST FORK	SCOTT CO	5120207100020	INW07P1069_00	STUCKER FORK LAKE NO. 16	3	3	3																	
WHITE RIVER, EAST FORK	SCOTT CO	5120207040050	INW07P1070_00	CHRISTIE LAKE	3	3	3												+ +					
WHITE RIVER, EAST FORK	JENNINGS CO	5120207070060	INW07P1071_00	DONALD BOWMAN LAKE	3	3	3				\vdash		+++	_	+		+		+	_		_		
WHITE RIVER, EAST FORK WHITE RIVER, EAST FORK	JENNINGS CO JENNINGS CO	5120207070010 5120207070050	INW07P1072_00 INW07P1073 00	NIGHTHAWK LAKE COUNTRY SQUIRE LAKE NO. 2	3	3	3				 		+ +	-	-		+ +		+ +					
WHITE RIVER, EAST FORK	WASHINGTON CO	5120207100060	INW07P1074 00	ELK CREEK LAKE NO. 2		3	3							_			1 1		1 1					
WHITE RIVER, EAST FORK	WASHINGTON CO	5120207100060	INW07P1075_00	ELK CREEK LAKE NO. 3	3	3	3										1 1							
WHITE RIVER, EAST FORK	WASHINGTON CO	5120207100060	INW07P1076_00	ELK CREEK LAKE NO. 7	3	3	3																	
WHITE RIVER, EAST FORK		5120207110040	_	DELANEY CREEK LAKE NO. 16		3	_										\bot							
	JACKSON CO	5120207080040		RICHART LAKE	_	3					\perp				_		\perp		\perp					
	WASHINGTON CO	5120207110040		DELANEY CREEK LAKE NO. 3		3					-				-		+		+					
WHITE RIVER, EAST FORK	WASHINGTON CO WASHINGTON CO	5120207110040 5120207110040		DELANEY CREEK LAKE NO. 1 DELANEY CREEK LAKE NO. 2		3			\vdash	+	+	_	+	-+	+		+	-	+ +		+ +			+ -
WHITE RIVER, EAST FORK	WASHINGTON CO	5120207110040	INW07F1081_00	DELANEY CREEK LAKE NO. 14		3			\vdash	_	+ +		+ +	-	+		+		+ +		+ +			+
WHITE RIVER, EAST FORK	WASHINGTON CO	5120207110040		DELANEY CREEK LAKE NO. 12	_	3																		
WHITE RIVER, EAST FORK	WASHINGTON CO	5120207110040		DELANEY CREEK LAKE NO. 11	_	3												Ţ						
WHITE RIVER, EAST FORK	WASHINGTON CO	51202080101	_	RUSH CREEK	_	3					$\sqcup \bot$		1				\perp	_	+		\perp			
WHITE RIVER, EAST FORK	WASHINGTON CO	51202080101	INW0811_02	RUSH CREEK		4A			$\vdash \vdash$	-	\vdash	_	4A	$-\!\!\!+\!\!\!\!-$	+		+		+		+	-		
	WASHINGTON CO WASHINGTON CO	51202080101 51202080101	INW0811_T1001 INW0811_T1001A	RINKERS CREEK RINKERS CREEK	_	3	_		\vdash		\vdash	+	++		_		+		+		++	_		+ -
WHITE RIVER, EAST FORK	WASHINGTON CO	51202080101	INW0811_11001A	RINKERS CREEK - UNNAMED TRIBUTARY	_	3			\vdash		+	+	++	\dashv	+		+		+	_	+	+		+
WHITE RIVER, EAST FORK	WASHINGTON CO	51202080101	INW0811_T1001C	RINKERS CREEK - UNNAMED TRIBUTARY		3							+				+		+ +					
WHITE RIVER, EAST FORK	WASHINGTON CO	51202080101	INW0811_T1001D	RINKERS CREEK - UNNAMED TRIBUTARY	3	3	3																	
WHITE RIVER, EAST FORK	WASHINGTON CO	51202080101	INW0811_T1001E	LICK CREEK		3	_						\bot \bot						\bot \bot \bot					
WHITE RIVER, EAST FORK	WASHINGTON CO	51202080101	INW0811_T1002	RINKERS CREEK - UNNAMED TRIBUTARY	_	3			$\sqcup \sqcup$		$\sqcup \bot$		$\bot \bot$			$oxed{oxed}$	\perp	_	+		\perp			
WHITE RIVER, EAST FORK	WASHINGTON CO	51202080101	INW0811_T1003	RUSH CREEK - UNNAMED TRIBUTARY		3	_			-	\vdash		++		+	\vdash	+	-+	++	-	+	_		
WHITE RIVER, EAST FORK WHITE RIVER, EAST FORK	WASHINGTON CO WASHINGTON CO	51202080101 51202080101	INW0811_T1004 INW0811_T1005	RUSH CREEK - UNNAMED TRIBUTARY RUSH CREEK - UNNAMED TRIBUTARY		3			$\vdash\vdash$	_	+	+	+	+	+	 	+		++	-+	+	+	 	+ -
	WASHINGTON CO	51202080101	INW0811_11003	BUFFALO CREEK	_	4A			$\vdash \vdash$		+	+	4A	\dashv	+		+		++	-+	+	+	 	+
	WASHINGTON CO	51202080102	_	BUFFALO CREEK		4A					\vdash		4A				1 1		+ +					
	WASHINGTON CO	51202080102	_	BUFFALO CREEK - UNNAMED TRIBUTARY	2	3	3																	
WHITE RIVER, EAST FORK		51202080102	_	BUFFALO CREEK - UNNAMED TRIBUTARY	_	3							\bot $\overline{\bot}$						\bot \Box					
	WASHINGTON CO	51202080103		TWIN CREEK		3			\sqcup		\vdash		1	$-\!\!\!\!+$	\bot		+		+		+	4		
WHITE RIVER, EAST FORK	WASHINGTON CO	51202080103	INW0813_02	TWIN CREEK	2	4A	3						4A											

BASIN	COUNTY	HYDROLOGIC UNIT CODE	ASSESSMENT UNIT ID	ASSESSMENT UNIT NAME	/ k	Juric of	St. Officer	Suprior	tel supplicate supplication	day the	Salate Salate	old the state of t		get dai	de la la la la la la la la la la la la la	SOLI COM	ALLE TO	A CHAPTER A			Lide Part	Price difference	COLINIA OF	Light Spirite
WHITE RIVER, EAST FORK	WASHINGTON CO	51202080103	INW0813_T1001	TWIN CREEK - UNNAMED TRIBUTARY		3	3																	
WHITE RIVER, EAST FORK	WASHINGTON CO	51202080103	INW0813_T1001A	TWIN CREEK - UNNAMED TRIBUTARY	_	-	3			\perp														
WHITE RIVER, EAST FORK	WASHINGTON CO	51202080103	INW0813_T1002B	TWIN CREEK - UNNAMED TRIBUTARY		3	3	\perp		\perp			\vdash				\perp		\perp					
WHITE RIVER, EAST FORK	JACKSON CO	51202080104	INW0814_01	EAST FORK WHITE RIVER		2	5B	-										5B			_			
WHITE RIVER, EAST FORK	JACKSON CO	51202080104	INW0814_T1001	HINDERLIDER DITCH		3	3	-	-		-	-		-		 	+		+ +	+ +	-			
WHITE RIVER, EAST FORK	JACKSON CO	51202080104	INW0814_T1002	GREASY CREEK	3	3	3	+ +	_	+++		-		-			+	_	+ +		-			
WHITE RIVER, EAST FORK WHITE RIVER, EAST FORK	JACKSON CO WASHINGTON CO	51202080104 51202080104	INW0814_T1002A INW0814_T1003	GREASY CREEK EAST FORK WHITE RIVER - UNNAMED TRIBUTARY	3	3	3		-			-		-		 	-		+ +					
WHITE RIVER, EAST FORK	WASHINGTON CO	51202080104	INW0814_T1003	EAST FORK WHITE RIVER - UNNAMED TRIBUTARY (DAULTON HOLLOW)	2	3	2			+++	-	+		-			+	-	+ +					
WHITE RIVER, EAST FORK	LAWRENCE CO	51202080201		BACK CREEK	2	3	3	1		++	-	+		+		 	+ +	_	+ +		+			
WHITE RIVER, EAST FORK	JACKSON CO	51202080201	INW0821_01	BACK CREEK	3	3	3				_						+							
WHITE RIVER, EAST FORK	LAWRENCE CO	51202080201	INW0821 T1002	DRY CREEK	2	3	3																	
WHITE RIVER, EAST FORK	LAWRENCE CO	51202080201	INW0821_T1003	BACK CREEK - UNNAMED TRIBUTARY	3	3	3																	
WHITE RIVER, EAST FORK	LAWRENCE CO	51202080203	INW0821_T1004	CRAWFORD CREEK	5A	2	3					5A												
WHITE RIVER, EAST FORK	LAWRENCE CO	51202080203	INW0821_T1005	DEWITT CREEK	3	3	3																	
WHITE RIVER, EAST FORK	LAWRENCE CO	51202080202	INW0822_01	GUTHRIE CREEK	_		3								5A									
WHITE RIVER, EAST FORK	LAWRENCE CO	51202080202	INW0822_T1001	CLEAR SPRING CREEK	5A					$\perp \perp \perp$	_	_	\vdash		5A	\vdash		\perp	\vdash	\bot		\Box		
WHITE RIVER, EAST FORK	LAWRENCE CO	51202080202	INW0822_T1002	DRY CREEK		-	3	\perp		\perp			\vdash		5A		\perp		\perp					
WHITE RIVER, EAST FORK	LAWRENCE CO	51202080203	INW0823_01	GUTHRIE CREEK	3	4A		-					4A								_			
WHITE RIVER, EAST FORK	LAWRENCE CO	51202080203	INW0823_02	GUTHRIE CREEK	_	4A		+ +	_	+++		-	4A	-			+	_	+ +		-			
WHITE RIVER, EAST FORK WHITE RIVER, EAST FORK	LAWRENCE CO LAWRENCE CO	51202080203	INW0823_T1001 INW0823_T1002	GUTHRIE CREEK - UNNAMED TRIBUTARY GUTHRIE CREEK - UNNAMED TRIBUTARY	3	3	3	-	_		-	-		-		-	+		-	-	-			
WHITE RIVER, EAST FORK	LAWRENCE CO	51202080203 51202080203	INW0823_T1002	CRAWFORD CREEK	3	_	3			+++	-	+		-			+	-	+ +		-			
WHITE RIVER, EAST FORK	LAWRENCE CO	51202080203	INW0823_T1003A	CRAWFORD CREEK		_	3					-		+			+++		+ +	+++				
WHITE RIVER, EAST FORK	LAWRENCE CO	51202080203	INW0823_T1003C	CRAWFORD CREEK		3	-	1		++	-	+		+		 	+ +	_	+ +		+			
WHITE RIVER, EAST FORK	LAWRENCE CO	51202080301	INW0831 01	SUGAR CREEK	_	3	3																	
WHITE RIVER, EAST FORK	LAWRENCE CO	51202080301	INW0831 T1001	SUGAR CREEK - UNNAMED TRIBUTARY	3	3	3																	
WHITE RIVER, EAST FORK	ORANGE CO	51202080301	INW0831_T1002	SUGAR CREEK - UNNAMED TRIBUTARY	3	3	3																	
WHITE RIVER, EAST FORK	LAWRENCE CO	51202080302	INW0832_01	EAST FORK WHITE RIVER	3	3	5B											5B						
WHITE RIVER, EAST FORK	LAWRENCE CO	51202080302	INW0832_02	EAST FORK WHITE RIVER			5B											5B						
WHITE RIVER, EAST FORK	LAWRENCE CO	51202080302	INW0832_T1001	EAST FORK WHITE RIVER - UNNAMED TRIBUTARY	_	3	3																	
WHITE RIVER, EAST FORK	WASHINGTON CO	51202080302		CLIFTY CREEK	3	4A	5B	-	_			_	4A				\perp	5B						
WHITE RIVER, EAST FORK	WASHINGTON CO	51202080302	INW0832_T1003A	CLIFTY CREEK - UNNAMED TRIBUTARY	3	3	3	-	_	-		_	-	-							_			
WHITE RIVER, EAST FORK	WASHINGTON CO	51202080302	INW0832_T1004B	CLIFTY CREEK - UNNAMED TRIBUTARY	2	3	3	-	_		-	-		-		-	+		-	-	-			
WHITE RIVER, EAST FORK WHITE RIVER, EAST FORK	LAWRENCE CO LAWRENCE CO	51202080303 51202080303	INW0833_01 INW0833_T1001A	MILL CREEK MILL CREEK - UNNAMED TRIBUTARY	2	3	2	1	-	+	-	-		-			+ +							
WHITE RIVER, EAST FORK	LAWRENCE CO	51202080304	INW0835_11001A	EAST FORK WHITE RIVER			5B 3	+ +	-		-	+-		-			+	5B	+ +	++	+			
WHITE RIVER, EAST FORK	LAWRENCE CO	51202080304	INW0834_02	EAST FORK WHITE RIVER	_	_	5B 5				_						+	5B						
WHITE RIVER, EAST FORK	LAWRENCE CO	51202080304	INW0834 T1001	FISHING CREEK	2	3	3																	
WHITE RIVER, EAST FORK	LAWRENCE CO	51202080304	INW0834 T1002	ROCK LICK BRANCH	2	_	3																	
WHITE RIVER, EAST FORK	JACKSON CO	51202080401	INW0841_01	LITTLE SALT CREEK	2	3	3 3																	
WHITE RIVER, EAST FORK	JACKSON CO	51202080401	INW0841_02	LITTLE SALT CREEK	2	3	3 3																	
WHITE RIVER, EAST FORK	JACKSON CO	51202080401		RUNT RUN			3 3										\perp							
WHITE RIVER, EAST FORK	JACKSON CO	51202080401	_	KIPER CREEK			3 3		_			_	l				\perp							
WHITE RIVER, EAST FORK	BROWN CO	51202080402	INW0842_01	LITTLE SALT CREEK	_		3 3						4A				\perp				_			
WHITE RIVER, EAST FORK	JACKSON CO	51202080402	INW0842_02	LITTLE SALT CREEK PRUITT BRANCH	_	_	3 3		_		-	-	4A	-		-	+		-	-	-			
WHITE RIVER, EAST FORK WHITE RIVER, EAST FORK	JACKSON CO JACKSON CO	51202080402 51202080403	INW0842_T1001 INW0843 01	SOUTH FORK SALT CREEK	_		3 3		-+	++	-	+	 	-		 	+ +	-	+ +	+ +	-	 		
WHITE RIVER, EAST FORK	JACKSON CO	51202080403		SOUTH FORK SALT CREEK			3 3		-+	+	-	+	 	+			+		\vdash	+			++	+
WHITE RIVER, EAST FORK	JACKSON CO	51202080403	_	LITTLE SALT CREEK			3 3			++	\dashv	\top	 	+		 	1		 	++		 		
WHITE RIVER, EAST FORK	JACKSON CO	51202080403	_	BEE CREEK	_		3 3																	
WHITE RIVER, EAST FORK	JACKSON CO	51202080304	INW0843_T1002A	BEE CREEK	3	3	3																	
WHITE RIVER, EAST FORK	JACKSON CO	51202080403	INW0843_T1003	SOUTH FORK SALT CREEK - UNNAMED TRIBUTARY	2	3	3 3																	
WHITE RIVER, EAST FORK	JACKSON CO	51202080403	INW0843_T1004	SOUTH FORK SALT CREEK - UNNAMED TRIBUTARY	_		3 3																	
WHITE RIVER, EAST FORK	JACKSON CO	51202080403	INW0843_T1005	SOUTH FORK SALT CREEK - UNNAMED TRIBUTARY	_		3 3						\Box			$oxed{oxed}$	\perp		$oxed{oxed}$			$oxedsymbol{oxed}$		
WHITE RIVER, EAST FORK	BROWN CO	51202080404	INW0844_01	SOUTH FORK SALT CREEK	_		3 3			\rightarrow		+	\vdash	_		\vdash	+	-	\vdash	+	-	\vdash		
WHITE RIVER, EAST FORK	BROWN CO	51202080404	INW0844_T1001	NEGRO CREEK	_		3 3			+		_	\vdash	_		\vdash	+	$-\!\!\!\!+\!\!\!\!\!-$	\vdash	+	_	$\vdash \vdash \vdash$	-+	
WHITE RIVER, EAST FORK	BROWN CO	51202080404	INW0844_T1002	COMBS CREEK LINCOLN BACK BRANCH	_	3				+		+	 	-		\vdash	+	-+	+	+				_
WHITE RIVER, EAST FORK WHITE RIVER, EAST FORK	JACKSON CO JACKSON CO	51202080304 51202080304	INW0844_T1003 INW0844_T1004	COMBS BRANCH	_	3		+	+	+	-+	+	 	+	- -	 	+	-+	+ +	+	+	\vdash	++	
WHITE RIVER, EAST FORK	BROWN CO	51202080304	INW0844_T1004	SYCAMORE BRANCH	_	3			-+	+	\dashv	+	 	+		 	+		\vdash	+	+	\vdash	++	+
WHITE RIVER, EAST FORK	BARTHOLOMEW CO	51202080504	INW0851 01	SOUTH BRANCH SALT CREEK		3				++	\dashv	\top	 	+		 	1		 	++		 		
WHITE RIVER, EAST FORK	BARTHOLOMEW CO			SOUTH BRANCH SALT CREEK - UNNAMED TRIBUTARY	_	3				\dashv	\neg	1					\dashv			+			-+	
WHITE RIVER, EAST FORK		51202080501	_	SOUTH BRANCH SALT CREEK - UNNAMED TRIBUTARY (HAPPY HOLLOW)	_	3				\neg										1 1				
WHITE RIVER, EAST FORK	BROWN CO	51202080501	INW0851_T1003	SOUTH BRANCH SALT CREEK - UNNAMED TRIBUTARY	3	3	3																	
WHITE RIVER, EAST FORK	BROWN CO	51202080501	INW0851_T1004A	SOUTH BRANCH SALT CREEK - UNNAMED TRIBUTARY	3	3	3																	

WHITE RIVER, EAST FORK BROWN CO 51202080501 WHITE RIVER, EAST FORK BROWN CO 51202080501 WHITE RIVER, EAST FORK BROWN CO 51202080501 WHITE RIVER, EAST FORK BROWN CO 51202080501 WHITE RIVER, EAST FORK BROWN CO 51202080501 WHITE RIVER, EAST FORK BROWN CO 51202080502 WHITE RIVER, EAST FORK BROWN CO 51202080502 WHITE RIVER, EAST FORK BROWN CO 51202080502	INW0851_T1005 INW0851_T1005B INW0851_T1006 INW0851_T1006 INW0851_T1007A INW0851_T1008 INW0852_01 INW0852_T1001	MIDDLE FORK SALT CREEK SOUTH BRANCH SALT CREEK - UNNAMED TRIBUTARY HURRICANE CREEK SOUTH BRANCH SALT CREEK - UNNAMED TRIBUTARY	3 3	3	SABIL N	A COR AN	W. Golding	31 / St. / S	20 45 E	<u> </u>	THE TELL	ALCEL TO	ALIPITATE OF	10 25 25 25 25 25 25 25 25 25 25 25 25 25			//	<u> </u>		
WHITE RIVER, EAST FORK BROWN CO 51202080501 WHITE RIVER, EAST FORK BROWN CO 51202080501 WHITE RIVER, EAST FORK BROWN CO 51202080501 WHITE RIVER, EAST FORK BROWN CO 51202080502 WHITE RIVER, EAST FORK BROWN CO 51202080502	INW0851_T1006 INW0851_T1007A INW0851_T1008 INW0852_01	HURRICANE CREEK				\perp				\perp	\perp	\perp								
WHITE RIVER, EAST FORK BROWN CO 51202080501 WHITE RIVER, EAST FORK BROWN CO 51202080501 WHITE RIVER, EAST FORK BROWN CO 51202080502 WHITE RIVER, EAST FORK BROWN CO 51202080502	INW0851_T1007A INW0851_T1008 INW0852_01					+		_		+		++	++						_	
WHITE RIVER, EAST FORK BROWN CO 51202080501 WHITE RIVER, EAST FORK BROWN CO 51202080502 WHITE RIVER, EAST FORK BROWN CO 51202080502	INW0851_T1008 INW0852_01		3 3			+ +		-		+ +		-	-							
WHITE RIVER, EAST FORK BROWN CO 51202080502 WHITE RIVER, EAST FORK BROWN CO 51202080502	INW0852_01	SOUTH BRANCH SALT CREEK - UNNAMED TRIBUTARY (BRAND HOLLOW)	3 3			1 1														
	INIM/0852 T1001	MIDDLE FORK SALT CREEK	2 3	3																
WHITE RIVER, EAST FORK BROWN CO 51202080502	114440632_11001	PLEASANT VALLEY CREEK	2 3	3																
3120200002	INW0852_T1002	STRAHL CREEK	2 3	3																
WHITE RIVER, EAST FORK BROWN CO 51202080502	INW0852_T1003	HAMILTON CREEK	2 3			\perp		_		\perp	\perp	\perp								
WHITE RIVER, EAST FORK BROWN CO 51202080503	INW0853_01	MIDDLE FORK SALT CREEK	2 3			+ +		_		+ +	-	-								
WHITE RIVER, EAST FORK BROWN CO 51202080503 WHITE RIVER, EAST FORK BROWN CO 51202080503	INW0853_T1001 INW0853_T1002	GRAVEL CREEK MIDDLE FORK SALT CREEK - UNNAMED TRIBUTARY (FOREMAN HOLLOW)	3 3			+ +					+++				-		-			
WHITE RIVER, EAST FORK BROWN CO 51202080503	INW0853_T1002	LITTLE BLUE CREEK	3 3			1 1														
WHITE RIVER, EAST FORK BROWN CO 51202080503	INW0853_T1004	MIDDLE FORK SALT CREEK - UNNAMED TRIBUTARY	3 3			1														
WHITE RIVER, EAST FORK BROWN CO 51202080503	INW0853_T1005	MIDDLE FORK SALT CREEK - UNNAMED TRIBUTARY	3 3	3																
WHITE RIVER, EAST FORK BROWN CO 51202080503	INW0853_T1006	MIDDLE FORK SALT CREEK - UNNAMED TRIBUTARY	3 3			$\perp \Box$					\bot	\Box	\Box				\Box			
WHITE RIVER, EAST FORK BROWN CO 51202080503	INW0853_T1007	MIDDLE FORK SALT CREEK - UNNAMED TRIBUTARY		3		+			\vdash	+	+	\rightarrow	\rightarrow	+				+		
WHITE RIVER, EAST FORK BROWN CO 51202080503	INW0853_T1008	SPANKER BRANCH	3 3			+ +		_		+ +	-	-								
WHITE RIVER, EAST FORK BROWN CO 51202080503 WHITE RIVER, EAST FORK BROWN CO 51202080503	INW0853_T1009 INW0853_T1010	MIDDLE FORK SALT CREEK - UNNAMED TRIBUTARY MIDDLE FORK SALT CREEK - UNNAMED TRIBUTARY	3 3			+ +				+ +	++	++	++				-			
WHITE RIVER, EAST FORK BROWN CO 51202080601	INW0861 01	NORTH FORK SALT CREEK	2 3			+ +														
WHITE RIVER, EAST FORK BROWN CO 51202080601	INW0861_T1001	NORTH FORK SALT CREEK - UNNAMED TRIBUTARY (PENCE HOLLOW)	3 3																	
WHITE RIVER, EAST FORK BROWN CO 51202080601	INW0861_T1002	NORTH FORK SALT CREEK - UNNAMED TRIBUTARY	2 3	3																
WHITE RIVER, EAST FORK BROWN CO 51202080601	INW0861_T1002A	NORTH FORK SALT CREEK - UNNAMED TRIBUTARY UPSTREAM OF GREEN LAKE	2 3																	
WHITE RIVER, EAST FORK BROWN CO 51202080601	INW0861_T1002B	GREEN LAKE INLET	3 3			+ +														
WHITE RIVER, EAST FORK BROWN CO 51202080601	INW0861_T1003	NORTH FORK SALT CREEK - UNNAMED TRIBUTARY	3 3			+		_		+		++	++						_	
WHITE RIVER, EAST FORK BROWN CO 51202080601 WHITE RIVER, EAST FORK BROWN CO 51202080601	INW0861_T1004 INW0861_T1005	NORTH FORK SALT CREEK - UNNAMED TRIBUTARY NORTH FORK SALT CREEK - UNNAMED TRIBUTARY	3 3			+ +		-		+ +		-	-							
WHITE RIVER, EAST FORK BROWN CO 51202080601	INW0861_T1006	NORTH FORK SALT CREEK - UNNAMED TRIBUTARY	3 3			1 1														-
WHITE RIVER, EAST FORK BROWN CO 51202080601	INW0861_T1007	NORTH FORK SALT CREEK - UNNAMED TRIBUTARY (PANTHER LICK HOLL	3 3	3																
WHITE RIVER, EAST FORK BROWN CO 51202080601	INW0861_T1008	EAST BRANCH SWEETWATER CREEK	2 3	3																
WHITE RIVER, EAST FORK BROWN CO 51202080601	INW0861_T1008A	EAST BRANCH SWEETWATER CREEK	3 3			1														
WHITE RIVER, EAST FORK BROWN CO 51202080601	INW0861_T1009	SWEETWATER CREEK	2 3			+														
WHITE RIVER, EAST FORK BROWN CO 51202080601 WHITE RIVER, EAST FORK BROWN CO 51202080602	INW0861_T1010 INW0862_01	SWEETWATER CREEK - UNNAMED TRIBUTARY (WOLFPEN HOLLOW) NORTH FORK SALT CREEK	2 3			+			+ + -	+	+	+								
WHITE RIVER, EAST FORK BROWN CO 51202080602	INW0862_01	EAST FORK SALT CREEK	2 2			+ +		_	+ + -	+ +	++	++	++		+					
WHITE RIVER, EAST FORK BARTHOLOMEW CO 51202080602	INW0862 T1001	EAST FORK SALT CREEK - UNNAMED TRIBUTARY	3 3			1 1														-
WHITE RIVER, EAST FORK BROWN CO 51202080602	INW0862_T1002	EAST FORK SALT CREEK - UNNAMED TRIBUTARY	3 3	3																
WHITE RIVER, EAST FORK BROWN CO 51202080602	INW0862_T1003	EAST FORK SALT CREEK - UNNAMED TRIBUTARY	3 3	3																
WHITE RIVER, EAST FORK BROWN CO 51202080602	INW0862_T1003A	EAST FORK SALT CREEK - UNNAMED TRIBUTARY	3 3			\perp		_		\perp	\perp	\perp								
WHITE RIVER, EAST FORK BROWN CO 51202080602	INW0862_T1004	NORTH FORK SALT CREEK - UNNAMED TRIBUTARY	3 3			+ +		_		+ +	-				-					
WHITE RIVER, EAST FORK BROWN CO 51202080602 WHITE RIVER, EAST FORK BROWN CO 51202080602	INW0862_T1005 INW0862_T1006	NORTH FORK SALT CREEK - UNNAMED TRIBUTARY NORTH FORK SALT CREEK - UNNAMED TRIBUTARY	3 3			+ +		_	+ + -	+ +					-					
WHITE RIVER, EAST FORK BROWN CO 51202080602	INW0862_T1000	NORTH FORK SALT CREEK - UNNAMED TRIBUTARY	3 3			1 1														-
WHITE RIVER, EAST FORK BROWN CO 51202080602	INW0862_T1008	NORTH FORK SALT CREEK - UNNAMED TRIBUTARY	3 3	3																
WHITE RIVER, EAST FORK BROWN CO 51202080602	INW0862_T1009	NORTH FORK SALT CREEK - UNNAMED TRIBUTARY	3 3																	
WHITE RIVER, EAST FORK BROWN CO 51202080602	INW0862_T1009A	NORTH FORK SALT CREEK - UNNAMED TRIBUTARY	3 3			+			+	+	\dashv	-		\perp						
WHITE RIVER, EAST FORK BROWN CO 51202080602	INW0862_T1009B	NORTH FORK SALT CREEK - UNNAMED TRIBUTARY	3 3			++	-+	-	+	+ +	+	\dashv	\dashv	+			_			
WHITE RIVER, EAST FORK BROWN CO 51202080602 WHITE RIVER, EAST FORK BROWN CO 51202080603	INW0862_T1009C	NORTH FORK SALT CREEK - UNNAMED TRIBUTARY GNAW BONE CREEK	3 3			+	++	+	+ + -	+ +	++	++	++	++	-		+	 		
WHITE RIVER, EAST FORK BROWN CO 51202080603 WHITE RIVER, EAST FORK BROWN CO 51202080603	INW0863_01	MOUNT LIBERTY CREEK	2 3			+ +	++	+	+ + -	+ +	+	++	++	++			+			-
WHITE RIVER, EAST FORK BROWN CO 51202080603	INW0863_03	GNAW BONE CREEK	2 3			1 1					\dashv						+			
WHITE RIVER, EAST FORK BROWN CO 51202080602	INW0863_T1001	GNAW BONE CREEK - UNNAMED TRIBUTARY (GREEN VALLEY)	3 3																	
WHITE RIVER, EAST FORK BROWN CO 51202080602	INW0863_T1002	HENDERSON CREEK	3 3							$\perp \perp$	\Box	\Box	\Box							
WHITE RIVER, EAST FORK BROWN CO 51202080602	INW0863_T1003	GNAW BONE CREEK - UNNAMED TRIBUTARY	3 3			+			\vdash	+	+	\rightarrow	\rightarrow	+				+		
WHITE RIVER, EAST FORK BROWN CO 51202080603 WHITE RIVER, EAST FORK BROWN CO 51202080604	INW0863_T1004 INW0864_01	DAVID BRANCH NORTH FORK SALT CREEK	2 3			+	-+	_	+	+	++	\dashv	\dashv	++	_	+++		- - - 		
WHITE RIVER, EAST FORK BROWN CO 51202080604 WHITE RIVER, EAST FORK BROWN CO 51202080604	INW0864_01 INW0864_02	NORTH FORK SALT CREEK NORTH FORK SALT CREEK	2 3			+	-+	-	+ + -	+ +	++	++	++	++			+	 		+
WHITE RIVER, EAST FORK BROWN CO 51202080604	INW0864_02	NORTH FORK SALT CREEK	5A 3			+		_	 	1	1 1	++	5A	++				 		
WHITE RIVER, EAST FORK BROWN CO 51202080604	INW0864_T1001	CLAY LICK CREEK	2 3			1 1				1							-			\neg
WHITE RIVER, EAST FORK BROWN CO 51202080604	INW0864_T1002	GREASY CREEK	2 3																	
WHITE RIVER, EAST FORK BROWN CO 51202080604	INW0864_T1003	JACKSON BRANCH	3 3			\perp	\perp		\perp	\perp		\bot	\bot	$\perp \perp \perp$		\Box		\bot		
WHITE RIVER, EAST FORK BROWN CO 51202080604	INW0864_T1004	GREEN VALLEY CREEK	2 3			+	-+		+-	+	+	\rightarrow	\rightarrow	\rightarrow				++++		
WHITE RIVER, EAST FORK BROWN CO 51202080604 WHITE RIVER, EAST FORK BROWN CO 51202080604	INW0864_T1005 INW0864_T1006	OWL CREEK LICK CREEK	2 3			+		-	+	+	+	\dashv	\dashv	++	_			- - - 		
WHITE RIVER, EAST FORK BROWN CO 51202080604 WHITE RIVER, EAST FORK BROWN CO 51202080604	INW0864_T1006	NORTH FORK SALT CREEK - UNNAMED TRIBUTARY	3 3			+ +		+	+ +	+ +	+	++	++	- - 				- 		

WHITE RAVER, EAST FORM. BROWN CO \$12000000004 NW0564_T1009 ACKSON CREEK (INSTREAM OF YELLOWOOD LAKE) WHITE RAVER, EAST FORM. BROWN CO \$1200000004 NW0564_T1009 ACKSON CREEK (INSTREAM OF YELLOWOOD LAKE) ACKSON CREEK (INSTREAM OF STATE	
WHITE RIVER, LAST FORK ROWN CO \$1202080604 NNV086F T1009A JACCSON CREEK UNSTREAM OF YELLOWWOOD LAKE) SA WHITE RIVER, LAST FORK ROWN CO \$1202080604 NNV086F, T1009C JACCSON CREEK 3 3 3 3 3 NNV16F, T1004 NNV16F, T10	
WHITE RIVER, EAST FORK BOWN CO \$120208604 NW0884 T10098 JACKSON CREEK \$ 3 3 3 3 \$ \$ \$ \$ \$ \$ \$ \$ \$ \$ \$ \$ \$ \$	
WHITE RIVER, EAST FORK	
WHITE RIVER, EAST FORK	
WHITE REVER, EAST FORK MONNOE CC 151202680605 NW0865 02 NOTH FORK SALT CREEK NOTH REVER, EAST FORK MONNOE CC 151202680605 NW0865 7120 NW0866 7120 NW08	
WHITE REVER, EAST FORK	
WHITE RIVER, EAST FORK MONROE CO S1202080605 NOV0865, T1002 SCHOODER CREEK - UNNAMED TRIBUTARY (CALDWELL HOLLOW) SA 3 3 3 4	
WHITE RIVER, EAST FORK MONROE CO 51202080605 INW0865, \$1002 SCHOONER CREEK - UNNAMED TRIBUTARY (WISE HOLLOW)	
WHITE RIVER, EAST FORK MONROE CO 51202080605 INV0865, T1003 SCHOONER CREEK - UNAMED TRIBUTARY (WISE HOLLOW) 5.4 3 3 3	
WHITE RIVER, EAST FORK WHITE RIVER, EAST FORK ROWN CO S1202080605 INV0865, T1005 CROOKED BRANCH WHITE RIVER, EAST FORK ROWN CO S1202080605 INV0865, T1005 SCHOONER CREEK - UNNAMED TRIBUTARY 3 3 3 3 3	
WHITE RIVER, EAST FORK ROWN CO 51202080605 INW0865, T1005 SCHOONER CREEK - UNNAMED TRIBUTARY 3 3 3 3 3	
WHITE RIVER, EAST FORK WHONGO SI202080605 INW0865, T1012 WHITE RIVER, EAST FORK WHONGO SI202080605 INW0865, T1013 WHITE RIVER, EAST FORK WHONGO CO SI202080605 INW0865, T1013 WHITE RIVER, EAST FORK WHONGO CO SI202080606 INW0866, T1003 WHITE RIVER, EAST FORK WHONGO CO SI202080606 INW0866, T1002 WHITE RIVER, EAST FORK WHONGO CO SI202080606 INW0866, T1003 WHITE RIVER, EAST FORK WHONGO CO SI202080606 INW0866, T1003 WHITE RIVER, EAST FORK WHONGO CO SI202080606 INW0866, T1003 WHITE RIVER, EAST FORK WHONGO CO SI202080606 INW0866, T1005 WHITE RIVER, EAST FORK WHITE RIVER, EAST FORK WHONGO CO SI202080606 INW0866, T1005 WHITE RIVER, EAST FORK WHITE RIVER, EAST FORK WHONGO CO SI202080606 INW0866, T1005 WHITE RIVER, EAST FORK WHITE RIVER, EAST FORK WHONGO CO SI202080606 INW0866, T1005 WHITE RIVER, EAST FORK WHONGO CO SI202080606 INW0866, T1005 WHITE R	
WHITE RIVER, EAST FORK WHONGO S1202080605 INW0865, T1013 BRUMMET CREEK 3 3 3 3 WHITE RIVER, EAST FORK WHITE RIVER, EAST FORK WONGO S1202080606 INW0866, T1001 STEPHENS CREEK 3 3 3 3 WHITE RIVER, EAST FORK WONGO CO S1202080606 INW0866, T1001 STEPHENS CREEK 3 3 3 3 WHITE RIVER, EAST FORK WONGO CO S1202080606 INW0866, T1004 STEPHENS CREEK 3 3 3 3 WHITE RIVER, EAST FORK WONGO CO S1202080606 INW0866, T1004 STEPHENS CREEK 3 3 3 3 WHITE RIVER, EAST FORK WONGO CO S1202080606 INW0866, T1004 STEPHENS CREEK 3 3 3 3 WHITE RIVER, EAST FORK WONGO CO S1202080606 INW0866, T1005 STEPHENS CREEK - UNNAMED TRIBUTARY 3 3 3 3 WHITE RIVER, EAST FORK WONGO CO S1202080606 INW0866, T1005 STEPHENS CREEK - UNNAMED TRIBUTARY 3 3 3 3 WHITE RIVER, EAST FORK WONGO CO S1202080606 INW0866, T1005 STEPHENS CREEK - UNNAMED TRIBUTARY 3 3 3 3 WHITE RIVER, EAST FORK WONGO CO S1202080606 INW0866, T1005 NORTH FORK SALT CREEK - UNNAMED TRIBUTARY 3 3 3 3 WHITE RIVER, EAST FORK WONGO CO S1202080606 INW0866, T1005 NORTH FORK SALT CREEK - UNNAMED TRIBUTARY 3 3 3 3 WHITE RIVER, EAST FORK WONGO CO S1202080606 INW0866, T1007 NORTH FORK SALT CREEK - UNNAMED TRIBUTARY 3 3 3 3 WHITE	
WHITE RIVER, EAST FORK WHONDOOG S1202080606 INW0866, 1000 STEPHENS CREEK S1 S1 S3 S1 S1 S1 S1 S1 S1 S1 S1 S1 S1 S1 S1 S1	
WHITE RIVER, EAST FORK WHONROE CO 51202080606 INW0866_T1001 STEPHENS CREEK 3 3 3 3 WHITE RIVER, EAST FORK WHITE RIVER, EAST FORK WONROE CO 51202080606 INW0866_T1002 STEPHENS CREEK 3 3 3 3 WHITE RIVER, EAST FORK WONROE CO 51202080606 INW0866_T1004 STEPHENS CREEK - UNNAMED TRIBUTARY 3 3 3 3 WHITE RIVER, EAST FORK WONROE CO 51202080606 INW0866_T1004 STEPHENS CREEK - UNNAMED TRIBUTARY 3 3 3 3 WHITE RIVER, EAST FORK WONROE CO 51202080606 INW0866_T1004 STEPHENS CREEK - UNNAMED TRIBUTARY 3 3 3 3 WHITE RIVER, EAST FORK WONROE CO 51202080606 INW0866_T1004 STEPHENS CREEK - UNNAMED TRIBUTARY 3 3 3 3 WHITE RIVER, EAST FORK WONROE CO 51202080606 INW0866_T1004 STEPHENS CREEK - UNNAMED TRIBUTARY 3 3 3 3 WHITE RIVER, EAST FORK WONROE CO 51202080606 INW0866_T1005 NORTH FORK SALT CREEK - UNNAMED TRIBUTARY 3 3 3 3 WHITE RIVER, EAST FORK WONROE CO 51202080606 INW0866_T1007 NORTH FORK SALT CREEK - UNNAMED TRIBUTARY 3 3 3 3 WHITE RIVER, EAST FORK WONROE CO 51202080606 INW0866_T1007 NORTH FORK SALT CREEK - UNNAMED TRIBUTARY 3 3 3 3 WHITE RIVER, EAST FORK WONROE CO 51202080606 INW0866_T1007 NORTH FORK SALT CREEK - UNNAMED TRIBUTARY 3 3 3 3 WHITE RIVER, EAST FORK WONROE CO 51202080606 INW0866_T1007 NORTH FORK SALT CREEK - UNNAMED TRIBUTARY 3 3 3	
WHITE RIVER, EAST FORK BROWN CO 51202080605 INW0865_T1009 NORTH FORK SALT CREEK - UNNAMED TRIBUTARY 3 3 3 3 3	
WHITE RIVER, EAST FORK BROWN CO 51202080605 INW0865_T1011 NORTH FORK SALT CREEK - UNNAMED TRIBUTARY	
WHITE RIVER, EAST FORK BROWN CO 51202080605 INW0865_T1011 NORTH FORK SALT CREEK - UNNAMED TRIBUTARY (BARTLETT HOLLOW) 3 3 3 3 3	
WHITE RIVER, EAST FORK BROWN CO 51202080605 INW0865_T1012 NORTH FORK SALT CREEK - UNNAMED TRIBUTARY 3 3 3 3 3	
WHITE RIVER, EAST FORK BROWN CO 51202080605 INW0865_T1013 BRUMMET CREEK 3 <td></td>	
WHITE RIVER, EAST FORK MONROE CO 51202080606 INW0866_T1001 STEPHENS CREEK 3<	
WHITE RIVER, EAST FORK MONROE CO 51202080606 INW0866_T1002 STEPHENS CREEK 3<	
WHITE RIVER, EAST FORK MONROE CO 51202080606 INW0866_T1003 KERR CREEK WHITE RIVER, EAST FORK MONROE CO 51202080606 INW0866_T1004 STEPHENS CREEK - UNNAMED TRIBUTARY 3 <t< td=""><td></td></t<>	
WHITE RIVER, EAST FORK MONROE CO 51202080606 INW0866_T1004 STEPHENS CREEK - UNNAMED TRIBUTARY 3	
WHITE RIVER, EAST FORK MONROE CO 51202080606 INW0866_T1005 STEPHENS CREEK - UNNAMED TRIBUTARY 3	
WHITE RIVER, EAST FORK MONROE CO 51202080606 INW0866_T1006 NORTH FORK SALT CREEK - UNNAMED TRIBUTARY 3 3 3 3 WHITE RIVER, EAST FORK MONROE CO 51202080606 INW0866_T1007 NORTH FORK SALT CREEK - UNNAMED TRIBUTARY 3 <t< td=""><td></td></t<>	
WHITE RIVER, EAST FORK MONROE CO 51202080606 INW0866_T1007 NORTH FORK SALT CREEK - UNNAMED TRIBUTARY 3 3 3 3	
WHITE RIVER, EAST FORK BROWN CO 51202080701 INW0871_01 MIDDLE FORK SALT CREEK 3 3 3 3	
WHITE RIVER, EAST FORK BROWN CO 51202080701 INW0871_T1001 MIDDLE FORK SALT CREEK - UNNAMED TRIBUTARY (PORTER HOLLOW) 3 3 3 3	
WHITE RIVER, EAST FORK BROWN CO 51202080701 INW0871_T1002 MIDDLE FORK SALT CREEK - UNNAMED TRIBUTARY 3 3 3 3	
WHITE RIVER, EAST FORK BROWN CO 51202080701 INW0871_T1003 HAY BRANCH 3 3 3 3 3 4	
WHITE RIVER, EAST FORK BROWN CO 51202080701 INW0871_T1004A CROOKED CREEK 2 4A 3 4A 4A WHITE RIVER, EAST FORK BROWN CO 51202080701 INW0871_T1004B PANTHER CREEK 3	
WHITE RIVER, EAST FORK BROWN CO 51202080701 INW0871 T1004C MONROE LAKE - UNNAMED TRIBUTARY 3 3 3 3	
WHITE RIVER, EAST FORK BROWN CO 51202080701 INW0871_T1004D MONROE LAKE - ARTIFICIAL PATH	
WHITE RIVER, EAST FORK BROWN CO 51202080701 INW0871_T1004E PANTHER CREEK - UNNAMED TRIBUTARY 3 3 3 3	
WHITE RIVER, EAST FORK BROWN CO 51202080701 INW0871_T1005A AXSOME BRANCH 3 3 3 3	
WHITE RIVER, EAST FORK BROWN CO 51202080701 INW0871_T1005B AXSOME BRANCH 3 3 3 3	
WHITE RIVER, EAST FORK BROWN CO 51202080701 INW0871_T1005C AXSOME BRANCH 3 3 3 3 3 3 3 3 3	
WHITE RIVER, EAST FORK BROWN CO 51202080701 INW0871_T1005D AXSOME BRANCH 3 </td <td></td>	
WHITE RIVER, EAST FORK BROWN CO 51202080701 INW0871_T1000A INFORMED TRIBUTARY WHITE RIVER, EAST FORK BROWN CO 51202080701 INW0871_T1007A EEL RIVER 3 3 3 3	
WHITE RIVER, EAST FORK BROWN CO	
WHITE RIVER, EAST FORK MONROE CO 51202080701 INW0871_T1008A MONROE LAKE - UNNAMED INLET 3 3 3 3	
WHITE RIVER, EAST FORK MONROE CO 51202080701 INW0871_T1008B MONROE LAKE - UNNAMED INLET 3 3 3 3	
WHITE RIVER, EAST FORK MONROE CO 51202080701 INW0871_T1008C MONROE LAKE - UNNAMED INLET 3 3 3 3	
WHITE RIVER, EAST FORK MONROE CO 51202080701 INW0871_T1008D MONROE LAKE - UNNAMED INLET 3 3 3 3 S S S S S S S S S S S S S S S	
WHITE RIVER, EAST FORK MONROE CO 51202080701 INW0871_T1008E MONROE LAKE - UNNAMED INLET 3 3 3 3 3 WHITE RIVER, EAST FORK MONROE CO 51202080701 INW0871_T1008F MONROE LAKE - ARTIFICIAL PATH 3 </td <td></td>	
WHITE RIVER, EAST FORK MONROE CO 51202080701 INW0871 T1009A SADDLE CREEK	
WHITE RIVER, EAST FORK MONROE CO 51202080701 INW0871_T1009B SADDLE CREEK 3 3 3 3 3 3 3 5 5 5	
WHITE RIVER, EAST FORK MONROE CO 51202080701 INW0871_T1009C SADDLE CREEK 3 3 3	
WHITE RIVER, EAST FORK MONROE CO 51202080701 INW0871_T1009D SADDLE CREEK 3 3 3 3	
WHITE RIVER, EAST FORK MONROE CO 51202080701 INW0871_T1009E SADDLE CREEK 3 3 3 3 1	
WHITE RIVER, EAST FORK MONROE CO 51202080702 INW0872_T1001 MONROE LAKE - UNNAMED INLET 3 3 3 3	
WHITE RIVER, EAST FORK MONROE CO 51202080702 INW0872_T1002A MOORE CREEK 3 3 3 3	
WHITE RIVER, EAST FORK MONROE CO 51202080702 INW0872_T1002B BAXTER BRANCH 3<	
WHITE RIVER, EAST FORK MONROE CO	
WHITE RIVER, EAST FORK MONROE CO	

BASIN	COUNTY	HYDROLOGIC UNIT CODE	ASSESSMENT UNIT ID	ASSESSMENT UNIT NAME	/4	ALUMIC IN RES	i Selding	onsund on	or side of	A STATE OF THE PARTY OF THE PAR	LOE OF	30 30 44 30 40 40 40 40 40 40 40 40 40 40 40 40 40		SEE CON	and and	ANGEL OF THE PARTY	ONNUMED ON THE SECURITY	SE LESTES	SECRETAL SEC			SE SE	and state of the s		Nic described
WHITE RIVER, EAST FORK	MONROE CO	51202080702	INW0872_T1002F	MONROE LAKE - UNNAMED INLET		1 -	3					_	\perp	_	+				++		\perp				
WHITE RIVER, EAST FORK	MONROE CO	51202080702	INW0872_T1003A	SISCOE BRANCH		3	3		-		\vdash	_	+	_	+	_	+		+			+			
WHITE RIVER, EAST FORK WHITE RIVER, EAST FORK	MONROE CO MONROE CO	51202080702 51202080702	INW0872_T1005 INW0872_T1006A	MONROE LAKE - UNNAMED INLET (EADS HOLLOW) RAMP CREEK		3	3					_	+	_	+	_	+		+		+ +	-			
WHITE RIVER, EAST FORK	MONROE CO	51202080702	INW0872_T1006A	MONROE LAKE - UNNAMED INLET (JACOBS HOLLOW)	3	3	3		+				+ +		+		\vdash		+ +						
WHITE RIVER, EAST FORK	MONROE CO	51202080702	INW0872_T1006C	MONROE LAKE - UNNAMED INLET (SUGARCANE HOLLOW)	3	3	3								1 1		1 1								
WHITE RIVER, EAST FORK	MONROE CO	51202080702	INW0872_T1006D	MONROE LAKE - UNNAMED INLET (PHILLIPS HOLLOW)	3	3	3																		
WHITE RIVER, EAST FORK	MONROE CO	51202080702	INW0872_T1006E	MONROE LAKE - UNNAMED INLET	3	3	3																		
WHITE RIVER, EAST FORK	MONROE CO	51202080703	INW0873_T1001A	ALLENS CREEK	3	3	3								\perp				$\perp \perp$						
WHITE RIVER, EAST FORK	MONROE CO	51202080703	INW0873_T1001B	ALLENS CREEK	3	3	3								+		\vdash		-						
WHITE RIVER, EAST FORK	MONROE CO	51202080703	INW0873_T1001C	ALLENS CREEK	3	3	3				\vdash	_	+++	-	+	_	+	_	+						
WHITE RIVER, EAST FORK WHITE RIVER, EAST FORK	MONROE CO MONROE CO	51202080703 51202080703	INW0873_T1002A INW0873_T1002B	MONROE LAKE - UNNAMED INLET (MILLER HOLLOW) MONROE LAKE - UNNAMED INLET (MILLER HOLLOW)		3	3					_	+ +	-	+	_	+		+		+ +				
WHITE RIVER, EAST FORK	MONROE CO	51202080703	INW0873_T1002B	MONROE LAKE - UNNAMED INLET (MARTIN HOLLOW)	3		3								1 1		1 1		+ +			1			
WHITE RIVER, EAST FORK	MONROE CO	51202080703	INW0873_T1003A	MONROE LAKE - UNNAMED INLET			3								1 1		1 1								
WHITE RIVER, EAST FORK	MONROE CO	51202080703	INW0873_T1004A	MONROE LAKE - UNNAMED INLET	3	3	3																		
WHITE RIVER, EAST FORK	BROWN CO	51202080701	INW0873_T1005A	SUGAR CREEK	3	3	3																		
WHITE RIVER, EAST FORK	MONROE CO	51202080801	INW0881_01	CLEAR CREEK	3	3	3																		
WHITE RIVER, EAST FORK	MONROE CO	51202080801	INW0881_01A	CLEAR CREEK		3						_	\perp	_	+				++		\perp				
WHITE RIVER, EAST FORK	MONROE CO	51202080801	INW0881_02	CLEAR CREEK		3									+		+					-			
WHITE RIVER, EAST FORK	MONROE CO	51202080801	INW0881_03	CLEAR CREEK		3	2					-	+ +	-	+	-	+ +		+ +			-			
WHITE RIVER, EAST FORK WHITE RIVER, EAST FORK	MONROE CO MONROE CO	51202080801 51202080801	INW0881_04 INW0881_05	CLEAR CREEK JACKSON CREEK	3	_					 	-	+ +	-	+	-	+ +		+			+			
WHITE RIVER, EAST FORK	MONROE CO	51202080801	INW0881_06	JACKSON CREEK		3									1 1		1 1		+ +			1			
WHITE RIVER, EAST FORK	MONROE CO	51202080801	INW0881 T1001	CLEAR CREEK - UNNAMED TRIBUTARY		3									1 1		1 1		1 1						
WHITE RIVER, EAST FORK	MONROE CO	51202080801	INW0881_T1002	CLEAR CREEK - UNNAMED TRIBUTARY	3	3	3																		
WHITE RIVER, EAST FORK	MONROE CO	51202080801	INW0881_T1003	CLEAR CREEK - UNNAMED TRUBITARY	3	3	3																		
WHITE RIVER, EAST FORK	MONROE CO	51202080801	INW0881_T1004	CLEAR CREEK - UNNAMED TRIBUTARY		3																			
WHITE RIVER, EAST FORK	MONROE CO	51202080801	INW0881_T1005	JACKSON CREEK - UNNAMED TRIBUTARY		3	3				\vdash	_		_	+		\perp		+			1			
WHITE RIVER, EAST FORK	MONROE CO	51202080801	INW0881_T1006	JACKSON CREEK - UNNAMED TRIBUTARY			3								+		+					-			
WHITE RIVER, EAST FORK WHITE RIVER, EAST FORK	MONROE CO MONROE CO	51202080801 51202080802	INW0881_T1007 INW0882 01	JACKSON CREEK - UNNAMED TRIBUTARY CLEAR CREEK	3	3	5B				\vdash	-	+	-	+	_	+	_	5B	-	+ +	+			
WHITE RIVER, EAST FORK	MONROE CO	51202080802	INW0882_T1001	CLEAR CREEK - UNNAMED TRIBUTARY	3	3	3							1	1 1		+		1 35		1				
WHITE RIVER, EAST FORK	MONROE CO	51202080802	INW0882 T1002A	CLEAR CREEK - UNNAMED TRIBUTARY	3	_	3								1 1		1 1								
WHITE RIVER, EAST FORK	MONROE CO	51202080802	INW0882_T1003	CLEAR CREEK - UNNAMED TRIBUTARY	2	2	2																		
WHITE RIVER, EAST FORK	MONROE CO	51202080802	INW0882_T1004	CLEAR CREEK - UNNAMED TRIBUTARY	3	3	3																		
WHITE RIVER, EAST FORK	MONROE CO	51202080802	INW0882_T1005	CLEAR CREEK - UNNAMED TRIBUTARY		3	3								\perp				$\perp \perp$						
WHITE RIVER, EAST FORK	MONROE CO	51202080802	INW0882_T1006	MAY CREEK		_	2								+		+					-			
WHITE RIVER, EAST FORK WHITE RIVER, EAST FORK	MONROE CO MONROE CO	51202080803 51202080803	INW0883_01 INW0883_02	CLEAR CREEK CLEAR CREEK	2	4A 4A						-	4A 4A	-	+	-	+ +		5B 5B			-			
WHITE RIVER, EAST FORK		51202080803	INW0883_02 INW0883_T1001	CLEAR CREEK - UNNAMED TRIBUTARY		3 3					 	-	4A	-	+	_	+ +		ЭВ			+			
WHITE RIVER, EAST FORK	MONROE CO	51202080803	INW0883_T1001	CLEAR CREEK - UNNAMED TRIBUTARY		3									1 1		1 1		+ +			1			
WHITE RIVER, EAST FORK	MONROE CO	51202080803	INW0883 T1003	CLEAR CREEK - UNNAMED TRIBUTARY		3																			
WHITE RIVER, EAST FORK	MONROE CO	51202080803	INW0883_T1004	LITTLE CLEAR CREEK	2	2	2																		
WHITE RIVER, EAST FORK	MONROE CO	51202080803	INW0883_T1005	JUDAH BRANCH	2	2	2																		
WHITE RIVER, EAST FORK	MONROE CO	51202080803	INW0883_T1006	CLIFTY BRANCH		3				\Box	\Box		$\perp \perp$		\bot	\perp	\perp	$-\!$			+				
WHITE RIVER, EAST FORK	LAWRENCE CO	51202080804	INW0884_01	LITTLE SALT CREEK		2			1	-	\vdash		++	+	+	-	\vdash	-	\vdash	-	++	_		+	
WHITE RIVER, EAST FORK WHITE RIVER, EAST FORK	LAWRENCE CO LAWRENCE CO	51202080804 51202080804	INW0884_T1001 INW0884_T1002	HUNTER CREEK HENDERSON CREEK		2			+	-	\vdash		++	+	5A	-	+		++	-	++	-	 	+	
WHITE RIVER, EAST FORK	LAWRENCE CO	51202080804	INW0884_11002	LITTLE SALT CREEK-BREWER BRANCH		2			+		\vdash	40	+ +	+	JA	+	+	+	++	+	+ +	+	 	+	
WHITE RIVER, EAST FORK	LAWRENCE CO	51202080805	INW0885_01	LITTLE SALT CREEK		2						+			1 1		1 1		+ +			1			
WHITE RIVER, EAST FORK	LAWRENCE CO	51202080805	INW0885 T1001	LITTLE SALT CREEK - UNNAMED TRIBUTARY	_	2						40	:		+ +		1 1		† †						
WHITE RIVER, EAST FORK	LAWRENCE CO	51202080805	INW0885_T1002	KNOB CREEK		2																			
WHITE RIVER, EAST FORK	MONROE CO	51202080806	INW0886_01	SALT CREEK	3	2	5B									5B									
WHITE RIVER, EAST FORK	LAWRENCE CO	51202080806	INW0886_02	SALT CREEK		3					oxdot T		$\bot \bot$		\bot \bot	5B			5B		\bot				
WHITE RIVER, EAST FORK	LAWRENCE CO	51202080806	INW0886_03	SALT CREEK		3			1		\vdash	-	+	\perp	+	5B			++		+				
WHITE RIVER, EAST FORK	LAWRENCE CO	51202080806	INW0886_04	SALT CREEK		3			1		\vdash		+	_	+	5B	\vdash	-	+	_	+				
WHITE RIVER, EAST FORK WHITE RIVER, EAST FORK	LAWRENCE CO LAWRENCE CO	51202080806 51202080806	INW0886_T1001 INW0886_T1002	SALT CREEK - UNNAMED TRIBUTARY SALT CREEK - UNNAMED TRIBUTARY		3			+	-	\vdash	+	++	+	+	+	+	-+	++	-+	+ +	+	 	+	
WHITE RIVER, EAST FORK	LAWRENCE CO	51202080806	INW0886_T1002	SALT CREEK - UNNAMED TRIBUTARY		3			+		\vdash	\dashv	++	+	+	-	+ +	-	++	-+	++-	+	 	+	
WHITE RIVER, EAST FORK	LAWRENCE CO	51202080806	INW0886 T1004	WOLF CREEK		3					\vdash	_	+ +	+	5A	+	+ +	+	++	-	1	1	 		
WHITE RIVER, EAST FORK	LAWRENCE CO	51202080806	INW0886_T1005	SALT CREEK		3							<u> </u>												
WHITE RIVER, EAST FORK	LAWRENCE CO	51202080806	INW0886_T1006	BAILEY BRANCH	3	3	3									_1									
WHITE RIVER, EAST FORK	_	51202080806	INW0886_T1007	PLEASANT RUN		3									5A				5B						
WHITE RIVER, EAST FORK	LAWRENCE CO	51202080806		PLEASANT RUN - UNNAMED TRIBUTARY		3				\perp	$\sqcup \bot$		\bot		\bot	\bot	\sqcup		+		+			\perp	
WHITE RIVER, EAST FORK	LAWRENCE CO	51202080806	INW0886_T1009	GULLETTS CREEK	2	2	3																		

BASIN	COUNTY	HYDROLOGIC UNIT CODE	ASSESSMENT UNIT ID	ASSESSMENT UNIT NAME			\$ \$1	(0h/	gi	OTHO	1 1 1 1 1 1 1 1 1 1 1 1 1 1 1 1 1 1 1 1				COMMI		Juniter	ie) ur		\$\\ \ \ \ \ \ \ \ \ \ \ \ \ \ \ \ \ \ \	15 to 100 00 00	8	SOLIED
					/	Quaricular S	EST SUB	MATER	SHINGHIT CHUM	ordi de la constanti de la con	ADATA BOOKIA		SEL LIBET	ENPARED SIL			*/ 44 / 12 & 45 / 12 / 12 / 12 / 12 / 12 / 12 / 12 / 1			SHO2		St. Fate Time de	
WHITE RIVER, EAST FORK	LAWRENCE CO	51202080806	INW0886_T1010	GULLETTS CREEK - UNNAMED TRIBUTARY	_	2 3	В																
WHITE RIVER, EAST FORK WHITE RIVER, EAST FORK	LAWRENCE CO	51202080806 51202080806	INW0886_T1010A INW0886_T1011	GULLETTS CREEK - UNNAMED TRIBUTARY GULLETTS CREEK - UNNAMED TRIBUTARY	_	3 3		_	+ + +		+++			+		+	+++						-
WHITE RIVER, EAST FORK	LAWRENCE CO	51202080807	INW0887_01	SALT CREEK	_	3 5			1 1 1					+ +	5B		5B						
WHITE RIVER, EAST FORK	LAWRENCE CO	51202080807	INW0887_T1001	GOOSE CREEK	_	2 3																	
WHITE RIVER, EAST FORK	LAWRENCE CO	51202080807	INW0887_T1002A	GOOSE CREEK - UNNAMED TRIBUTARY		3 3		_	+	_				+	_	+	\rightarrow						+
WHITE RIVER, EAST FORK WHITE RIVER, EAST FORK	LAWRENCE CO LAWRENCE CO	51202080807 51202080807	INW0887_T1003B INW0887_T1004	SALT CREEK - UNNAMED TRIBUTARY ADAMSON BRANCH	_	2 3		-	+++		+++		\vdash	+		+ + +	+			+ +			+
WHITE RIVER, EAST FORK	LAWRENCE CO	51202080807	INW0887_T1005C	ADAMSON BRANCH - UNNAMED TRIBUTARY	_	3 3								1 1									
WHITE RIVER, EAST FORK	MONROE CO	51202080901	INW0891_01	INDIAN CREEK	_	2 3																	
WHITE RIVER, EAST FORK	MONROE CO	5120208090010	_	EAST FORK JACKSON CREEK	_	3 3		_	+		+	44		+	_	+	+			+			
WHITE RIVER, EAST FORK WHITE RIVER, EAST FORK	LAWRENCE CO LAWRENCE CO	51202080902 51202080902	INW0892_01 INW0892_T1001	INDIAN CREEK LITTLE INDIAN CREEK	_	4A 3		-	+ + +		+	4A		+++		+ + +				+ +			+
WHITE RIVER, EAST FORK	LAWRENCE CO	51202080902	INW0892_T1002	MITCHELL BRANCH	_	4A 3	3					4A											+
WHITE RIVER, EAST FORK	LAWRENCE CO	51202080902	INW0892_T1003	POPCORN CREEK	_	2 3	3																
WHITE RIVER, EAST FORK	LAWRENCE CO	51202080902	INW0892_T1004	POPCORN CREEK - UNNAMED TRIBUTARY	_	3 3	3	\perp	+	\perp	+			+		+	+			+	-		
WHITE RIVER, EAST FORK WHITE RIVER, EAST FORK	GREENE CO GREENE CO	51202080903 51202080903	INW0893_01 INW0893_T1001	INDIAN CREEK LITTLE INDIAN CREEK	_	2 3		+	+++	+	+	_	\vdash	++	+	+++	+			+			+
WHITE RIVER, EAST FORK	GREENE CO	51202080903	INW0893_T1001	COLE BRANCH	_	2 3	1		+ + +	-				+++		+ + +	+++			+ +			
WHITE RIVER, EAST FORK	GREENE CO	51202080903	INW0893_T1003	TOWN BRANCH	_	3 3	3																
WHITE RIVER, EAST FORK	LAWRENCE CO	51202080903	INW0893_T1004	SPRING CREEK	_	4A 3	3					4A											
WHITE RIVER, EAST FORK	LAWRENCE CO	51202080904	INW0894_01	INDIAN CREEK	_	2 3	3	_	+		+			+		+	\perp						-
WHITE RIVER, EAST FORK WHITE RIVER, EAST FORK	LAWRENCE CO LAWRENCE CO	51202080904 51202080904	INW0894_T1001 INW0894_T1002C	INDIAN CREEK - UNNAMED TRIBUTARY (HERT HOLLOW) INDIAN CREEK - UNNAMED TRIBUTARY	_	3 3	2	-	+ + +		+	-		+		+ + +				+ +			
WHITE RIVER, EAST FORK	LAWRENCE CO	51202080904	INW0894 T1003B	INDAN CREEK - UNNAMED TRIBUTARY	_	3 3			1 1 1							1 1 1							
WHITE RIVER, EAST FORK	LAWRENCE CO	51202080904	INW0894_T1004A	INDIAN CREEK - UNNAMED TRIBUTARY	3	3 3	3																
WHITE RIVER, EAST FORK	LAWRENCE CO	51202080904	INW0894_T1006	INDIAN CREEK - UNNAMED TRIBUTARY (BOONE HOLLOW)	_	2 3			\perp														
WHITE RIVER, EAST FORK WHITE RIVER, EAST FORK	LAWRENCE CO LAWRENCE CO	51202080904 51202080904	INW0894_T1007 INW0894_T1008	INDIAN CREEK - UNNAMED TRIBUTARY SILVERVILLE BRANCH	_	2 3		_			+			+		+	\perp			+			
WHITE RIVER, EAST FORK	MARTIN CO	51202080905	INW0895_01	SULPHUR CREEK	_	2 3		-	+ + +		+++	-		+ +		+ + +	+++			+ +			+
WHITE RIVER, EAST FORK	MARTIN CO	51202080905	INW0895_02	SULPHUR CREEK	_	2 3																	
WHITE RIVER, EAST FORK	MARTIN CO	51202080905	INW0895_03	SULPHUR CREEK	_	2 3																	
WHITE RIVER, EAST FORK	MARTIN CO	51202080905	INW0895_T1001	SULPHUR CREEK - UNNAMED TRIBUTARY SULPHUR CREEK - UNNAMED TRIBUTARY	_	2 3		_	+		+	_		+	_	+	+			+			
WHITE RIVER, EAST FORK WHITE RIVER, EAST FORK	LAWRENCE CO MARTIN CO	51202080905 51202080905	INW0895_T1002 INW0895_T1003	LITTLE SULPHUR CREEK	_	2 3		-	+ + +					+			++			+ +			+
WHITE RIVER, EAST FORK	LAWRENCE CO	51202080905	INW0895_T1004	SULPHUR CREEK - UNNAMED TRIBUTARY	_	3 3																	_
WHITE RIVER, EAST FORK	LAWRENCE CO	51202080905	INW0895_T1005	SULPHUR CREEK - UNNAMED TRIBUTARY		3 3																	
WHITE RIVER, EAST FORK	LAWRENCE CO	51202080906	INW0896_01	INDIAN CREEK-MT. OLIVE	_	2 5		_	+						5B	+				+			
WHITE RIVER, EAST FORK WHITE RIVER, EAST FORK	MARTIN CO LAWRENCE CO	51202080906 51202080906	INW0896_02 INW0896_T1001	INDIAN CREEK INDIAN CREEK - UNNAMED TRIBUTARY		3 3		_	+ + +	_	+++			+	5B	+ + +	+++			+ +			
	LAWRENCE CO	51202080906	INW0896 T1002	INDIAN CREEK - UNNAMED TRIBUTARY		3 3			1 1 1							1 1 1							+
WHITE RIVER, EAST FORK	LAWRENCE CO	51202080906	INW0896_T1003	INDIAN CREEK - UNNAMED TRIBUTARY	3	3 3	3																
WHITE RIVER, EAST FORK	LAWRENCE CO	51202080906	INW0896_T1004	INDIAN CREEK - UNNAMED TRIBUTARY	_	3 3																	
WHITE RIVER, EAST FORK WHITE RIVER, EAST FORK	LAWRENCE CO MARTIN CO	51202080906 51202080906	INW0896_T1005 INW0896_T1006	INDIAN CREEK - UNNAMED TRIBUTARY OPOSSUM CREEK	_	2 5		+	+++	+	+	_	\vdash	++	5B	+++	+			+			+
WHITE RIVER, EAST FORK	MARTIN CO	51202080906	INW0896_T1007	POSS CREEK	_	2 3		\dashv	+ + +	\dashv	+ +	-	\vdash	+	35	+ + +	++			+ +			+
WHITE RIVER, EAST FORK	LAWRENCE CO	51202080906	INW0896_T1008	DOVER RUN	_	3 3																	
WHITE RIVER, EAST FORK	LAWRENCE CO	51202081001	INW08A1_01	LEATHERWOOD CREEK-HEADWATERS	_	4A 3					-	4A								$\perp \Box$			$\perp \perp \perp$
WHITE RIVER, EAST FORK WHITE RIVER, EAST FORK	LAWRENCE CO	51202081001 51202081001	INW08A1_02 INW08A1_T1001	SOUTH FORK LEATHERWOOD CREEK LEATHERWOOD CREEK - UNNAMED TRIBUTARY	_	4A 3		+	+	-+	+	4A	\vdash	++	+	+ + +	+			+			+
WHITE RIVER, EAST FORK	LAWRENCE CO	51202081001	INW08A1_11001 INW08A1_T1002	LEATHERWOOD CREEK - UNNAMED TRIBUTARY	_	3 3		+	+++	+	+	_	\vdash	++	+	+++	+			+	- - - 		+
WHITE RIVER, EAST FORK	LAWRENCE CO	51202081002	INW08A2_01	EAST FORK WHITE RIVER	_	3 5											5B						
WHITE RIVER, EAST FORK	LAWRENCE CO	51202081002		EAST FORK WHITE RIVER - UNNAMED TRIBUTARY		3 3								\Box									
WHITE RIVER, EAST FORK	LAWRENCE CO	51202081002		EAST FORK WHITE RIVER - UNNAMED TRIBUTARY	_	3 3		_	+++		+	_		++	-	+	\dashv			+			+
WHITE RIVER, EAST FORK WHITE RIVER, EAST FORK	LAWRENCE CO	51202081002 51202081003	INW08A2_T1003A INW08A3 01	EAST FORK WHITE RIVER - UNNAMED TRIBUTARY EAST FORK WHITE RIVER	_	3 3		+	+++	+	++	+		++	_	+ + +	5B			+	 		+
WHITE RIVER, EAST FORK	LAWRENCE CO	51202081003	INW08A3_T1001	LEATHERWOOD CREEK		4A 3		\dashv	+++	\dashv	5A	4A		+	\dashv					1 1			
WHITE RIVER, EAST FORK	LAWRENCE CO	51202081003	INW08A3_T1002	LEATHERWOOD CREEK	_	3 3								$\perp \perp$									
WHITE RIVER, EAST FORK	LAWRENCE CO	51202081003	INW08A3_T1003	SPIDER CREEK	_	4A 3		\perp	+++		5A	4A		++	-	+	\dashv			+			\perp
WHITE RIVER, EAST FORK WHITE RIVER, EAST FORK	LAWRENCE CO	51202081004 51202081004	INW08A4_T1001A INW08A4_T1002A	BRYANTSVILLE KARST AREA UNNAMED STREAM BRYANTSVILLE KARST AREA UNNAMED STREAM	_	3 3		+	+++	-+	+	_	\vdash	++	+	+++	+		\vdash	+		_	+
WHITE RIVER, EAST FORK	LAWRENCE CO	51202081004	INW08A4_T1002A	BRYANTSVILLE KARST AREA UNNAMED STREAM	_	3 3		\dashv	+ + +	+	++	-		++	\dashv	+ + +	++			+ +	 		+
WHITE RIVER, EAST FORK	LAWRENCE CO	51202081004	INW08A4_T1003B	BRYANTSVILLE KARST AREA UNNAMED STREAM		3 3																	
WHITE RIVER, EAST FORK	LAWRENCE CO	51202081004	INW08A4_T1004A	BRYANTSVILLE KARST AREA UNNAMED STREAM	_	3 3		\perp	+		$+$ \Box			$+$ \top		+	$+$ $\overline{1}$			$+\Box$	\Box		$\perp \perp \downarrow \downarrow$
WHITE RIVER, EAST FORK	LAWRENCE CO	51202081004	INW08A4_T1005A INW08A4_T1005B	BRYANTSVILLE KARST AREA UNNAMED STREAM BRYANTSVILLE KARST AREA UNNAMED STREAM	_	3 3		-	+ + +	_	+		\vdash	+	+	+ + +	+			+		_	+
WHITE RIVER, EAST FORK	LAWKENCE CO	51202081004	11VVV06A4_11005B	DUTAINTO VILLE VAKOT AKEA UININAMED STREAM	3	5 3										1 1 1							لــــــــــــــــــــــــــــــــــــــ

BASIN	COUNTY	HYDROLOGIC UNIT CODE	ASSESSMENT UNIT ID	ASSESSMENT UNIT NAME	/5	durie ju	St REL	St POOL OF STREET	* 38 S	grid Sorius	A LOS SOLIA	ad disp	Sed S	di si	CYAMOT HABITA	printer acti	COMMUNICATION OF THE PROPERTY	Silve Sign	Sili Sili Sili Sili Sili Sili Sili Sili		S AND SE	Redict of	and and		ST CONTROLLED	s. definitely
WHITE RIVER, EAST FORK	LAWRENCE CO	51202081004	INW08A4_T1005C	BRYANTSVILLE KARST AREA UNNAMED STREAM		3	3						—													
WHITE RIVER, EAST FORK	LAWRENCE CO	51202081005	INW08A5_01	EAST FORK WHITE RIVER	2	4A	5B				+ +		4A			+ +			5B		+++		+ +			
WHITE RIVER, EAST FORK WHITE RIVER, EAST FORK	LAWRENCE CO LAWRENCE CO	51202081005 51202081006	INW08A5_T1001 INW08A6_01	CROOKED CREEK EAST FORK WHITE RIVER		2	5R				+ +				-	+ +		 	5B				+ +			
WHITE RIVER, EAST FORK	LAWRENCE CO	51202081004	INW08A6_T1001A	EAST FORK WHITE RIVER - UNNAMED TRIBUTARY	3	3	3												155							_
WHITE RIVER, EAST FORK	MARTIN CO	51202081006	INW08A6_T1002	CHAPMAN CREEK	2	3	3																			
WHITE RIVER, EAST FORK	LAWRENCE CO	51202081004	INW08A6_T1003	HOOPER CREEK	3	3	3																			
WHITE RIVER, EAST FORK	LAWRENCE CO	51202081004	INW08A6_T1004	EAST FORK WHITE RIVER - UNNAMED TRIBUTARY	3	3	3																			
WHITE RIVER, EAST FORK	LAWRENCE CO	51202081004	INW08A6_T1005	EAST FORK WHITE RIVER - UNNAMED TRIBUTARY	3	3	3				+		\perp		_	+ +	-		+	_	+		+ +			
WHITE RIVER, EAST FORK WHITE RIVER, EAST FORK	MARTIN CO LAWRENCE CO	51202081101 51202081101	INW08B1_01 INW08B1_01A	TURKEY CREEK TURKEY CREEK	3	3	3									+ +	-	 	1				1 1	- - 		+
WHITE RIVER, EAST FORK	MARTIN CO	51202081101	INW08B1_01A	TURKEY CREEK - UNNAMED TRIBUTARY	3	3	3				1 1												1 1			
WHITE RIVER, EAST FORK	LAWRENCE CO	51202081101	INW08B1_T1002	TURKEY CREEK - UNNAMED TRIBUTARY	3	3	3																			
WHITE RIVER, EAST FORK	LAWRENCE CO	51202081101	INW08B1_T1003	TURKEY CREEK - UNNAMED TRIBUTARY	3	3	3																			
WHITE RIVER, EAST FORK	MARTIN CO	51202081101	INW08B1_T1004	TURKEY CREEK - UNNAMED TRIBUTARY	3		3																			
WHITE RIVER, EAST FORK	LAWRENCE CO	51202081101	INW08B1_T1005	TURKEY CREEK - UNNAMED TRIBUTARY	_		3				-				_			-		_		_	+			
WHITE RIVER, EAST FORK WHITE RIVER, EAST FORK	MARTIN CO LAWRENCE CO	51202081101 51202081101	INW08B1_T1006 INW08B1_T1007	BOGGS CREEK BOGGS CREEK	3	3			-	 	+ +	-	+		_	++	+	\vdash	+	+	++	-	++	- - -		
WHITE RIVER, EAST FORK	MARTIN CO	51202081101	INW08B1_11007	WEST BOGGS CREEK		2					1									-	+++		+ +			
WHITE RIVER, EAST FORK	DAVIESS CO	51202081102	INW08B2 T1001A	WEST BOGGS CREEK	_	3																	1 1			$\overline{}$
WHITE RIVER, EAST FORK	DAVIESS CO	51202081102	INW08B2_T1001B	WEST BOGGS CREEK	3	3	3																			
WHITE RIVER, EAST FORK	DAVIESS CO	51202081102	INW08B2_T1002C	WEST BOGGS LAKE - UNNAMED INLET	3	3	3																			
WHITE RIVER, EAST FORK	DAVIESS CO	51202081102	INW08B2_T1003D	WEST BOGGS LAKE - UNNAMED INLET	3	-	3				+				_		_				\perp					
WHITE RIVER, EAST FORK	DAVIESS CO	51202081102	INW08B2_T1004E	WEST BOGGS LAKE - UNNAMED INLET	3	3	3				+		\perp		_	+ +	-		+	_	+		+ +			
WHITE RIVER, EAST FORK WHITE RIVER, EAST FORK	MARTIN CO DAVIESS CO	51202081102 51202081102	INW08B2_T1005F INW08B2_T1006G	WEST BOGGS LAKE - UNNAMED INLET WEST BOGGS LAKE - UNNAMED INLET	_	3	3				+ +				-	+ +	-			-	+++		+ +			
WHITE RIVER, EAST FORK	DAVIESS CO	51202081102	INW08B2_T1000G	WEST BOGGS LAKE - UNNAMED INLET	_	3	3				1 1												1 1			
WHITE RIVER, EAST FORK	DAVIESS CO	51202081102	INW08B2_T1008I	WEST BOGGS LAKE - UNNAMED INLET	_		3				1 1															
WHITE RIVER, EAST FORK	DAVIESS CO	51202081102	INW08B2_T1009J	WEST BOGGS LAKE - UNNAMED INLET	3	3	3																			
WHITE RIVER, EAST FORK	DAVIESS CO	51202081102	INW08B2_T1010K	WEST BOGGS LAKE - UNNAMED INLET	3	3	3																			
WHITE RIVER, EAST FORK	MARTIN CO	51202081102	INW08B2_T1011	WEST BOGGS CREEK - UNNAMED TRIBUTARY	_	2	3				+												 			
WHITE RIVER, EAST FORK WHITE RIVER, EAST FORK	MARTIN CO MARTIN CO	51202081102 51202081102	INW08B2_T1012 INW08B2_T1013	WEST BOGGS CREEK - UNNAMED TRIBUTARY WEST BOGGS CREEK - UNNAMED TRIBUTARY	3	3	3				+		+		-	+ +	-	\vdash	+	-	+		+ +			
WHITE RIVER, EAST FORK	MARTIN CO	51202081102	INW08B3_11013	BOGGS CREEK	3	4A	3						4A													
WHITE RIVER, EAST FORK	MARTIN CO	51202081103	INW08B3_02	BOGGS CREEK	3	4A	2						4A													
WHITE RIVER, EAST FORK	MARTIN CO	51202081103	INW08B3_03	BOGGS CREEK	3	4A	2						4A													
WHITE RIVER, EAST FORK	MARTIN CO	51202081103	INW08B3_T1001	BOGGS CREEK - UNNAMED TRIBUTARY	3	3	3																			
WHITE RIVER, EAST FORK	MARTIN CO	51202081103	INW08B3_T1002	BOGGS CREEK - UNNAMED TRIBUTARY	_	3	3				+		\perp		_	+ +	-		+	_	+		+ +			+
WHITE RIVER, EAST FORK WHITE RIVER, EAST FORK	MARTIN CO MARTIN CO	51202081103 51202081103	INW08B3_T1003 INW08B3_T1004	BOGGS CREEK - UNNAMED TRIBUTARY BOGGS CREEK - UNNAMED TRIBUTARY	3	3	3				+ +				-	+ +	-			-	+		+ +			+
	MARTIN CO	51202081103	INW08B3_T1004	BOGGS CREEK - UNNAMED TRIBUTARY	_	3					1 1												1 1			
WHITE RIVER, EAST FORK	MARTIN CO	51202081103	_	BUCK KNOB CREEK	_	3																				
WHITE RIVER, EAST FORK	MARTIN CO	51202081103	INW08B3_T1007	UNION CREEK		3																				
WHITE RIVER, EAST FORK	MARTIN CO	51202081103		SEED TICK CREEK		3					+						_				\perp					
WHITE RIVER, EAST FORK WHITE RIVER, EAST FORK	MARTIN CO	51202081103	INW08B3_T1008A INW08B3_T1009	SEED TICK CREEK - UNNAMED TRIBUTARY BUZZARD RUN		2	_		-	 	+		IC I	-	_	+	+	 	+	-+	+		+ +	-+		
WHITE RIVER, EAST FORK	MARTIN CO ORANGE CO	51202081103 51202081201	INW08B3_11009	STAMPERS CREEK	_	2				 	+ +	4			_	+	+	++	++	-	++	-	+	- - - 		
WHITE RIVER, EAST FORK	ORANGE CO	51202081201	INW08C1_02	WOLF CREEK	_	3					1 1					+ +				-	+ +			1 1 1		
WHITE RIVER, EAST FORK	ORANGE CO	51202081201	INW08C1_02A	WOLF CREEK	_	3																				
WHITE RIVER, EAST FORK	ORANGE CO	51202081201	INW08C1_T1001	STAMPERS CREEK - UNNAMED TRIBUTARY	_	2					\perp		\Box			$\perp \perp$		$\perp \perp \Gamma$	\bot		$+$ \top		$oxed{\Box}$			
WHITE RIVER, EAST FORK	ORANGE CO	51202081202	INW08C2_01	LOST RIVER - UNNAMED TRIBUTARY		3	_				1												 			
WHITE RIVER, EAST FORK WHITE RIVER, EAST FORK	ORANGE CO ORANGE CO	51202081202 51202081203	INW08C2_T1001A INW08C3 01	LOST RIVER - UNNAMED TRIBUTARY SOUTH FORK LOST RIVER	_	2			-	\vdash	+		+		_	++	+	\vdash	+	-+	++	-	+	-+-+		
WHITE RIVER, EAST FORK	ORANGE CO	51202081203	INW08C3_01	SOUTH FORK LOST RIVER - UNNAMED TRIBUTARY	_	2					1									-	+++		+			
WHITE RIVER, EAST FORK	ORANGE CO	51202081204	INW08C4_01	LOST RIVER	_	2					1 1	+		\vdash	\dashv		1				+ +		1 +	 		
WHITE RIVER, EAST FORK	ORANGE CO	51202081204	INW08C4_T1001	NORTH FORK LOST RIVER	2	2	3																			
WHITE RIVER, EAST FORK	ORANGE CO	51202081204	INW08C4_T1002	LOST RIVER - UNNAMED TRIBUTARY	_	2					$oxed{\Box}$			$\Box \Box$		$\perp \perp$		$\perp \perp \Gamma$	\bot		$+$ \top		$\perp \perp \Gamma$			
WHITE RIVER, EAST FORK	ORANGE CO	51202081204	INW08C4_T1003	LOST RIVER - UNNAMED TRIBUTARY	_	3			_	\vdash	+		+			+	+	\vdash	+		+	_	+	-		
WHITE RIVER, EAST FORK WHITE RIVER, EAST FORK	ORANGE CO ORANGE CO	51202081204 51202081205	INW08C4_T1005 INW08C5 01	CARTERS CREEK LOST RIVER	_	2 4A			-	 	+ +	-	4A		_	++	+	\vdash	+	+	++	-	++	- - -		
WHITE RIVER, EAST FORK	ORANGE CO	51202081205	INW08C5_01	LOST RIVER - UNNAMED TRIBUTARY	_	3			 	 	+	+	7/1	+	+	++	+	 	+	_	+	_	+ +	- - - 		
WHITE RIVER, EAST FORK	ORANGE CO	51202081205	INW08C5_T1002A	LOST RIVER - UNNAMED TRIBUTARY	_	3															+ +					
WHITE RIVER, EAST FORK	ORANGE CO	51202081205		LOST RIVER - UNNAMED TRIBUTARY	_	3																				
	ORANGE CO	51202081206	INW08C6_01	LOST RIVER	_	2			_	\vdash	\Box		$\perp \perp \perp$			\bot		\vdash	\perp		+					\perp
	ORANGE CO	51202081206	INW08C6_01A	LOST RIVER	_	3			-	 	+	_	+	\vdash	+	+	+	 	+		+	-	+ +	-		
WHITE RIVER, EAST FORK	ORANGE CO	51202081206	INW08C6_T1001	MOUNT HOREB DRAIN	3	3	5		<u> </u>		1															

	BASIN	COUNTY	HYDROLOGIC UNIT CODE	ASSESSMENT UNIT ID	ASSESSMENT UNIT NAME	
	-	LAWRENCE CO	51202081206	_	MOUNT HOREB DRAIN	2 2 3
	ER, EAST FORK	ORANGE CO ORANGE CO	51202081206	INW08C6_T1002	LOST RIVER - UNNAMED TRIBUTARY	3 3 3 3 3 3 3 3 3 3 3 3 3 3 3 3 3 3 3 3
	ER, EAST FORK ER, EAST FORK	ORANGE CO	51202081206 51202081206	INW08C6_T1003A INW08C6_T1004	LOST RIVER - UNNAMED TRIBUTARY DRY BRANCH	2 2 3
		ORANGE CO	51202081206		DRY BRANCH	3 3 3
WHITE RIVE	ER, EAST FORK	ORANGE CO	51202081206	INW08C6_T1004B	DRY BRANCH	3 3 3
	ER, EAST FORK	ORANGE CO	51202081206	_	DRY BRANCH	3 3 3
	ER, EAST FORK	ORANGE CO	51202081206	_	DRY BRANCH	3 3 3
	ER, EAST FORK	ORANGE CO ORANGE CO	51202081206		DRY BRANCH DRY BRANCH	3 3 3 3 3 3 3 3 3 3 3 3 3 3 3 3 3 3 3 3
	ER, EAST FORK ER, EAST FORK	ORANGE CO	51202081206 51202081206	_	DRY BRANCH	3 3 3 3 4 4 4 4 4 4 4 4 4 4 4 4 4 4 4 4
	-	ORANGE CO	51202081206	_	DRY BRANCH	3 3 3
	-	ORANGE CO	51202081206		LOST RIVER - UNNAMED TRIBUTARY	2 2 3
	-	ORANGE CO	51202081206	_	LOST RIVER - UNNAMED TRIBUTARY	3 3 3
		LAWRENCE CO	51202081206	INW08C6_T1005C	LOST RIVER - UNNAMED TRIBUTARY	3 3 3
		LAWRENCE CO LAWRENCE CO	51202081206 51202081206	_	LOST RIVER - UNNAMED TRIBUTARY LOST RIVER - UNNAMED TRIBUTARY	3 3 3 3 3 3 3 3 3 3 3 3 3 3 3 3 3 3 3 3
		ORANGE CO	51202081206	_	LICK CREEK	2 3 3
		ORANGE CO	51202081301	INW08D1 02	LICK CREEK	2 3 3
		ORANGE CO	51202081301	INW08D1_T1001	LICK CREEK - UNNAMED TRIBUTARY	2 3 3
		ORANGE CO	51202081301	INW08D1_T1002	LICK CREEK - UNNAMED TRIBUTARY	3 3 3
	-	ORANGE CO	51202081301	INW08D1_T1003	LICK CREEK - UNNAMED TRIBUTARY	2 3 3
	-	ORANGE CO ORANGE CO	51202081301 51202081302	INW08D1_T1004 INW08D2 01	LICK CREEK - UNNAMED TRIBUTARY LICK CREEK	2 3 3 2 2 3 3 3 3
		ORANGE CO	51202081302		LICK CREEK	2 3 3 3
		ORANGE CO	51202081302		LICK CREEK	2 3 3
WHITE RIVE	ER, EAST FORK	ORANGE CO	51202081302	INW08D2_04	LICK CREEK	2 3 3
		ORANGE CO	51202081302	INW08D2_05	LICK CREEK	2 3 3
	R, EAST FORK	ORANGE CO	51202081301	INW08D2_T1001	LICK CREEK - UNNAMED TRIBUTARY	3 3 3
	ER, EAST FORK ER, EAST FORK	ORANGE CO ORANGE CO	51202081302 51202081302	INW08D2_T1002 INW08D2_T1003	LICK CREEK - UNNAMED TRIBUTARY WILLOW CREEK	2 3 3 2 2 3 3 3 2 2 3 3 3 3 3 3 3 3 3 3
	ER, EAST FORK	ORANGE CO	51202081301	INW08D2_T1003	WILLOW CREEK	3 3 3 3
	ER, EAST FORK	ORANGE CO	51202081302	INW08D2 T1004	LICK CREEK - UNNAMED TRIBUTARY	2 3 3
WHITE RIVE	ER, EAST FORK	ORANGE CO	51202081302	INW08D2_T1005	LOG CREEK	2 3 3
	ER, EAST FORK	ORANGE CO	51202081301		GRAVEL RUN	3 3 3
	R, EAST FORK	ORANGE CO	51202081303	INW08D3_01	LICK CREEK	2 44 3
	ER, EAST FORK ER, EAST FORK	ORANGE CO ORANGE CO	51202081303 51202081302	INW08D3_02 INW08D3_04	LICK CREEK LICK CREEK	2 4A 3
	ER, EAST FORK	ORANGE CO	51202081303	INW08D3_04	LICK CREEK - UNNAMED TRIBUTARY (SCOTT HOLLOW)	2 3 3
		ORANGE CO	51202081303	INW08D3_T1002	LICK CREEK - UNNAMED TRIBUTARY (PIPHER HOLLOW)	2 3 3
	,	ORANGE CO	51202081303	_	UPPER SULPHUR CREEK	2 3 3
		ORANGE CO	51202081304		FRENCH LICK CREEK	2 4A 3 3 4 4A 4A
		ORANGE CO ORANGE CO	51202081304 51202081304		FRENCH LICK CREEK TUCKER LAKE - UNNAMED INLET	2 3 3 3 3 3 3 3 3 3 3 3 3 3 3 3 3 3 3 3
		ORANGE CO	51202081304	INW08D4_T1002A	TUCKER LAKE - UNNAMED INLET	2 3 3
	R, EAST FORK	ORANGE CO	51202081304	_	FRENCH LICK CREEK - UNNAMED TRIBUTARY	3 3 3
		ORANGE CO	51202081304	INW08D4_T1003A	TUCKER LAKE - UNNAMED INLET	3 3 3
		ORANGE CO	51202081304		FRENCH LICK CREEK - UNNAMED TRIBUTARY	3 3 3
		ORANGE CO ORANGE CO	51202081304 51202081304		FRENCH LICK CREEK - UNNAMED TRIBUTARY FRENCH LICK CREEK - UNNAMED TRIBUTARY	2 3 3 2 2 3 3 3 4 4 4 4 4 4 4 4 4 4 4 4
		ORANGE CO	51202081304	_	FRENCH LICK CREEK - UNNAMED TRIBUTARY FRENCH LICK CREEK - UNNAMED TRIBUTARY (BUZZARD HOLLOW)	2 3 3 3 3 3 3 3 3 3 3 3 3 3 3 3 3 3 3 3
		ORANGE CO	51202081304		FRENCH LICK CREEK - UNNAMED TRIBUTARY	3 3 3 3
WHITE RIVE	ER, EAST FORK	ORANGE CO	51202081304	INW08D4_T1009	FRENCH LICK CREEK - UNNAMED TRIBUTARY	3 3 3
	ER, EAST FORK	ORANGE CO	51202081304	-	FRENCH LICK CREEK - UNNAMED TRIBUTARY	5A 4A 3 4A 5A
-	R, EAST FORK	ORANGE CO	51202081304	INW08D4_T1011	FRENCH LICK CREEK - UNNAMED TRIBUTARY	3 3 3
-	ER, EAST FORK ER, EAST FORK	ORANGE CO ORANGE CO	51202081304 51202081304	_	SAND CREEK FRENCH LICK CREEK - UNNAMED TRIBUTARY	2 3 3 3 3 3 3 3 3 3 3 3 3 3 3 3 3 3 3 3
-	ER, EAST FORK	ORANGE CO	51202081305	INW08D4_11013A	LOST RIVER	2 4A 3
		ORANGE CO	51202081305		LOST RIVER	3 3 3
WHITE RIVE	ER, EAST FORK	ORANGE CO	51202081305	INW08D5_02	LOST RIVER	2 4A 3 3 4 4A 4A 4A 4A 4A 4A 4A 4A 4A 4A 4A 4A 4
		ORANGE CO	51202081305	_	LOST RIVER	2 4A 3 4A 4A
		ORANGE CO	51202081305		LOST RIVER - UNNAMED TRIBUTARY	2 3 3
		ORANGE CO ORANGE CO	51202081305 51202081305		SHIRLEY CREEK LOST RIVER - UNNAMED TRIBUTARY	2 3 3 3 3 3 3 3 3 3 3 3 3 3 3 3 3 3 3 3
		ORANGE CO	51202081305		LOST RIVER - UNNAMED TRIBUTARY	3 3 3 3
	ER, EAST FORK		51202081305		SULPHUR CREEK	2 3 3

BASIN	COUNTY	HYDROLOGIC UNIT CODE	ASSESSMENT UNIT ID	ASSESSMENT UNIT NAME	/ N	July Lee	St. St. St. St. St. St. St. St. St. St.	Sunding to	ER SUPPLY STATE	SALINE SE			ig de la la la la la la la la la la la la la	Le Capada La	Marked Life	COMMUNICATION OF THE PROPERTY		LANGE SEL				*	tent in the state of the state
WHITE RIVER, EAST FORK	ORANGE CO	51202081305	_	SULPHUR CREEK	_	3	3	\vdash					_								_		
WHITE RIVER, EAST FORK	ORANGE CO	51202081306	INW08D6_01	LOST RIVER LOST RIVER	_	2	3	-	_				+		++	-		_	\vdash			++++	
WHITE RIVER, EAST FORK WHITE RIVER, EAST FORK	ORANGE CO MARTIN CO	51202081306 51202081306	INW08D6_T1001A INW08D6_T1002	SAMS CREEK		3	3		-				+	-	+ +	-	 		+ +			 	
WHITE RIVER, EAST FORK	ORANGE CO	51202081306	INW08D6 T1003	CANE CREEK	_	3	3															 	
WHITE RIVER, EAST FORK	MARTIN CO	51202081307	INW08D7_01	LOST RIVER	3	4A	3					4/	A										
WHITE RIVER, EAST FORK	MARTIN CO	51202081307	INW08D7_02	BIG CREEK	3	3	3																
WHITE RIVER, EAST FORK	ORANGE CO	51202081306	INW08D7_T1001	LOST RIVER - UNNAMED TRIBUTARY	3	3	3																
WHITE RIVER, EAST FORK	MARTIN CO	51202081307	INW08D7_T1002	LOST RIVER - UNNAMED TRIBUTARY	2	3	3	\vdash					+		\perp	_			\vdash			+	
WHITE RIVER, EAST FORK	MARTIN CO	51202081307	INW08D7_T1003	BUCK CREEK LOST RIVER	2	3 4A	3					4/			+	-			\vdash	+++	-	+ + + + +	
WHITE RIVER, EAST FORK WHITE RIVER, EAST FORK	MARTIN CO MARTIN CO	51202081308 51202081308	INW08D8_01 INW08D8 T1001	VIRGINIA RILL	2	3	3					4/				-					-	+ + + +	
WHITE RIVER, EAST FORK	MARTIN CO	51202081308	INW08D8_T1001	VIRGINIA RILL	_		3								1 1							 	
WHITE RIVER, EAST FORK	MARTIN CO	51202081308	INW08D8_T1003	LOST RIVER - UNNAMED TRIBUTARY (HARNER HOLLOW)		3	3																
WHITE RIVER, EAST FORK	MARTIN CO	51202081308	INW08D8_T1004	GRASSY CREEK			3																
WHITE RIVER, EAST FORK	MARTIN CO	51202081308	INW08D8_T1005	BLUE CREEK	_	3																	
WHITE RIVER, EAST FORK	MARTIN CO	51202081308	INW08D8_T1006	BLUE CREEK	_	3				\perp	\perp	\vdash	\bot		+	_			$oxed{\Box}$	\perp		\perp	
WHITE RIVER, EAST FORK	MARTIN CO	51202081308	INW08D8_T1007	SIMMONS CREEK	_	3							_			-						+	
WHITE RIVER, EAST FORK WHITE RIVER, EAST FORK	LAWRENCE CO	51202081401 51202081401	INW08E1_01A INW08E1_01B	GEORGIA KARST AREA - UNNAMED STREAM GEORGIA KARST AREA - UNNAMED STREAM		3		\vdash		++	_	\vdash	+	-+	++	+	++	_	\vdash	++	+	+++	
WHITE RIVER, EAST FORK	LAWRENCE CO	51202081401	INW08E1_01C	GEORGIA KARST AREA - UNNAMED STREAM	3	3			-				+		+ +	+		-	+ +	++		++++	
WHITE RIVER, EAST FORK	LAWRENCE CO	51202081401	INW08E1 01D	GEORGIA KARST AREA - UNNAMED STREAM			3																
WHITE RIVER, EAST FORK	LAWRENCE CO	51202081401	INW08E1_01E	GEORGIA KARST AREA - UNNAMED STREAM	3	3	3																
WHITE RIVER, EAST FORK	LAWRENCE CO	51202081401	INW08E1_T1001A	GEORGIA KARST AREA - UNNAMED STREAM	3	3	3																
WHITE RIVER, EAST FORK	LAWRENCE CO	51202081401	INW08E1_T1001B	GEORGIA KARST AREA - UNNAMED STREAM	_	3	3																
WHITE RIVER, EAST FORK	LAWRENCE CO	51202081401	INW08E1_T1002A	GEORGIA KARST AREA - UNNAMED STREAM	_	3	3			\perp			\perp		\perp	-				\perp		+	
WHITE RIVER, EAST FORK	LAWRENCE CO	51202081401	INW08E1_T1002B	GEORGIA KARST AREA - UNNAMED STREAM		3	3	\vdash			_		+		+	-			\vdash		_	 	
WHITE RIVER, EAST FORK WHITE RIVER, EAST FORK	LAWRENCE CO LAWRENCE CO	51202081401 51202081401	INW08E1_T1003A INW08E1_T1003B	GEORGIA KARST AREA - UNNAMED STREAM GEORGIA KARST AREA - UNNAMED STREAM	_	-	3	-	-	+	_	 	+	-	+	+		-	+	++	-	+ + + +	
WHITE RIVER, EAST FORK	LAWRENCE CO	51202081401	INW08E1_T1003B	GEORGIA KARST AREA - UNNAMED STREAM	3	3	3								1 1							 	
WHITE RIVER, EAST FORK	LAWRENCE CO	51202081401	INW08E1 T1003D	GEORGIA KARST AREA - UNNAMED STREAM	3	3	3																
WHITE RIVER, EAST FORK	LAWRENCE CO	51202081401	INW08E1_T1004A	GEORGIA KARST AREA - UNNAMED STREAM	3	3	3																
WHITE RIVER, EAST FORK	LAWRENCE CO	51202081401	INW08E1_T1005A	GEORGIA KARST AREA - UNNAMED STREAM	3	3	3																
WHITE RIVER, EAST FORK	LAWRENCE CO	51202081401	INW08E1_T1005B	GEORGIA KARST AREA - UNNAMED STREAM	3	3	3	\vdash					+		\perp	_			\vdash			+	
WHITE RIVER, EAST FORK	LAWRENCE CO	51202081401	INW08E1_T1006A	GEORGIA KARST AREA - UNNAMED STREAM	3	3	3						+		+	-			\vdash		-	+ + + + +	
WHITE RIVER, EAST FORK WHITE RIVER, EAST FORK	LAWRENCE CO LAWRENCE CO	51202081401 51202081401	INW08E1_T1006B INW08E1_T1006C	GEORGIA KARST AREA - UNNAMED STREAM GEORGIA KARST AREA - UNNAMED STREAM	3	3	3		-				+		+ +	+				++	-	 	
WHITE RIVER, EAST FORK	LAWRENCE CO	51202081401	INW08E1_T1000C	GEORGIA KARST AREA - UNNAMED STREAM	_	3	3		-				+		+ +	+			+ +	++		++++	
WHITE RIVER, EAST FORK	LAWRENCE CO	51202081401	INW08E1 T1007B	GEORGIA KARST AREA - UNNAMED STREAM	3	3	3																
WHITE RIVER, EAST FORK	LAWRENCE CO	51202081401	INW08E1_T1007C	GEORGIA KARST AREA - UNNAMED STREAM	3	3	3																
	LAWRENCE CO	51202081401		GEORGIA KARST AREA - UNNAMED STREAM	_	3																	
WHITE RIVER, EAST FORK	LAWRENCE CO	51202081401		GEORGIA KARST AREA - UNNAMED STREAM	_	3	_																
WHITE RIVER, EAST FORK	LAWRENCE CO	51202081401		GEORGIA KARST AREA - UNNAMED STREAM GEORGIA KARST AREA - UNNAMED STREAM	_	3		\vdash			_		+		+	-			\vdash		_	 	
WHITE RIVER, EAST FORK WHITE RIVER, EAST FORK	LAWRENCE CO LAWRENCE CO	51202081401 51202081401	INW08E1_T1008B INW08E1 T1009A	GEORGIA KARST AREA - UNNAMED STREAM GEORGIA KARST AREA - UNNAMED STREAM		3			-				+		+ +	+				++	-	 	
WHITE RIVER, EAST FORK	LAWRENCE CO	51202081401	INW08E1_T1003A	GEORGIA KARST AREA - UNNAMED STREAM	_	3				++		 	+ +	- -	+ +	+		+	 	++	_	+ + +	
WHITE RIVER, EAST FORK	LAWRENCE CO	51202081402	INW08E2_01	BEAVER CREEK	_	3								5/	Α								
WHITE RIVER, EAST FORK	LAWRENCE CO	51202081402	INW08E2_T1001	BEAVER CREEK - UNNAMED TRIBUTARY	_	3	_																
WHITE RIVER, EAST FORK	LAWRENCE CO	51202081402	_	BEAVER CREEK - UNNAMED TRIBUTARY	_	3				\perp		\Box	\bot		\bot		\Box	\perp	$oxed{\Box}$	\perp		\bot \bot \bot	
WHITE RIVER, EAST FORK	LAWRENCE CO	51202081402	INW08E2_T1002	BEAVER CREEK - UNNAMED TRIBUTARY	_	3		\vdash		+	_	\vdash	+		+	_	\vdash		$\vdash \vdash$	+	_	+	
WHITE RIVER, EAST FORK	LAWRENCE CO	51202081402	INW08E2_T1002A	BEAVER CREEK - UNNAMED TRIBUTARY	_	3		\vdash		+			+		+	-			+		_		
WHITE RIVER, EAST FORK WHITE RIVER, EAST FORK	LAWRENCE CO LAWRENCE CO	51202081402 51202081402	INW08E2_T1003A INW08E2_T1003B	BEAVER CREEK - UNNAMED TRIBUTARY BEAVER CREEK - UNNAMED TRIBUTARY	_	3		\vdash	+	+	+	 	+	-+	+	+	++	+	+ +	+	+	+ + +	
WHITE RIVER, EAST FORK	LAWRENCE CO	51202081402	INW08E2_T1003B	BEAVER CREEK - UNNAMED TRIBUTARY	_	3									1 1							 	
WHITE RIVER, EAST FORK	LAWRENCE CO	51202081402	INW08E2_T1005	SOUTH FORK BEAVER CREEK		3							\top		+ +					+		 	
WHITE RIVER, EAST FORK	MARTIN CO	51202081402	INW08E2_T1006	SOUTH FORK BEAVER CREEK - UNNAMED TRIBUTARY	2	3	3																
WHITE RIVER, EAST FORK	MARTIN CO	51202081403	INW08E3_01	BEAVER CREEK	_	3		Щ		$\perp \perp \perp$		5A	$\perp \perp 1$		$\perp \perp \perp$				$oxed{\Box}$	\bot			
WHITE RIVER, EAST FORK	MARTIN CO	51202081403	INW08E3_T1001	BEAVER CREEK - UNNAMED TRIBUTARY		3		\vdash	$-\!\!\!\!+$	+		5A	+		+	\perp			+	+	\perp		
WHITE RIVER, EAST FORK	MARTIN CO	51202081403	INW08E3_T1002	BEAVER CREEK - UNNAMED TRIBUTARY		3		\vdash	+		_	\vdash	+	-+	+	+		-	+	+	\dashv	+ + + +	
WHITE RIVER, EAST FORK WHITE RIVER, EAST FORK	MARTIN CO MARTIN CO	51202081403 51202081403	INW08E3_T1003 INW08E3_T1004	BEAVER CREEK - UNNAMED TRIBUTARY BEAVER CREEK - UNNAMED TRIBUTARY	_	3		 	-+	+	+	 	+	-+	+	+	 	-	+ +	++	+	+ + +	
WHITE RIVER, EAST FORK	MARTIN CO	51202081403	INW08E3_T1004	IRON CREEK	_	3		 		++		 	+		+ +	+		_	 	++	\dashv	 	
	MARTIN CO	51202081403	_	GUSHING CREEK	_	3									1 1			1				 	
WHITE RIVER, EAST FORK	MARTIN CO	51202081404	INW08E4_01	EAST FORK WHITE RIVER	_	3 5												5B					
	MARTIN CO	51202081404	INW08E4_02	EAST FORK WHITE RIVER	_	3 5				\perp		\Box	\bot		\bot		\Box	5B	$oxed{\Box}$	\perp		\bot \bot \bot	
WHITE RIVER, EAST FORK	MARTIN CO	51202081404	INW08E4_T1001	INDIAN CREEK	2	2 5	5B								5	В							

BASIN	COUNTY	HYDROLOGIC UNIT CODE	ASSESSMENT UNIT ID	ASSESSMENT UNIT NAME	, N	duricute de la constitución de l	JSE JSE LOS	PARTICIPATE PARTIC	a significant property and the significant pr	Schild Ch	district of the state of the st	a district		EN THE CARM		COUNTY COUNTY COUNTY COUNTY		SO SO			82 2 R.F.	*	Control of the contro	c dedical
WHITE RIVER, EAST FORK	MARTIN CO	51202081404	INW08E4_T1002	BEECH CREEK	_	3	3					_						\perp						
WHITE RIVER, EAST FORK	MARTIN CO MARTIN CO	51202081404	INW08E4_T1003	ROOT BROOK LEAF BRANCH	_	3	3					_		+ +		_		+++		+ + -				
WHITE RIVER, EAST FORK WHITE RIVER, EAST FORK	MARTIN CO	51202081404 51202081404	INW08E4_T1004 INW08E4_T1005	CHURCH BROOK	_		3			-	-			+ +		-	+ +			+ +				
WHITE RIVER, EAST FORK	MARTIN CO	51202081404	INW08E4_T1006	NUT BROOK	_	3	3										1							
WHITE RIVER, EAST FORK	MARTIN CO	51202081404	INW08E4_T1007	PEEK RUN	3	3	3																	
WHITE RIVER, EAST FORK	DAVIESS CO	51202081405	INW08E5_01	HAW CREEK	2	3	3																	
WHITE RIVER, EAST FORK	MARTIN CO	51202081406	INW08E6_01	EAST FORK WHITE RIVER	2		5B		\sqcup								 	5B						
WHITE RIVER, EAST FORK	MARTIN CO	51202081406	INW08E6_T1001	EAST FORK WHITE RIVER - UNNAMED TRIBUTARY	2	3	3		\vdash		_	-		+ +		_	+ +			+ +				_
WHITE RIVER, EAST FORK WHITE RIVER, EAST FORK	DAVIESS CO MARTIN CO	51202081406 51202081406	INW08E6_T1002 INW08E6_T1003	FRIENDS CREEK POPULAR CREEK	2	3	3			-	-			+ +		-	+ +			+ +				_
WHITE RIVER, EAST FORK	MARTIN CO	51202081406	INW08E6 T1004	WILLOW CREEK	2	3	3							1 1										
WHITE RIVER, EAST FORK	MARTIN CO	51202081406	INW08E6_T1005	ELM CREEK	2	3	3																	
WHITE RIVER, EAST FORK	MARTIN CO	51202081407	INW08E7_01	EAST FORK WHITE RIVER	_	3	5B											5B						
WHITE RIVER, EAST FORK	MARTIN CO	51202081407	_	PLASTER CREEK	_	3	3		\sqcup	-			\vdash	+			+	++		+	$\downarrow \downarrow \downarrow$			
WHITE RIVER, EAST FORK WHITE RIVER, EAST FORK	MARTIN CO MARTIN CO	51202081407 51202081407	INW08E7_T1002	BARN RUN JACKMAN BRANCH	_	3	3		\vdash			+	\vdash	+			+	++	_	+	+	- 		
WHITE RIVER, EAST FORK	DUBOIS CO	51202081407	INW08E7_T1003 INW08F1 01	MILL CREEK	_	2			\vdash			+	 	+	++		+ +	++	_	++-	+	- 		
WHITE RIVER, EAST FORK	DUBOIS CO	51202081501	INW08F1 02	MILL CREEK	_	2																		
WHITE RIVER, EAST FORK	MARTIN CO	51202081406	INW08F1_T1001	ACKERMAN BRANCH	3	3	3																	
WHITE RIVER, EAST FORK	DUBOIS CO	51202081501	INW08F1_T1002	EAST FORK MILL CREEK	2	2	3																	
WHITE RIVER, EAST FORK	DUBOIS CO	51202081501	INW08F1_T1003	LITTLE CREEK	_		3							\perp										
WHITE RIVER, EAST FORK	DUBOIS CO	51202081501	INW08F1_T1004	MUDHOLE BRANCH	_		3	-		-		_	.	+	-	_	+ +		_	+	-			
WHITE RIVER, EAST FORK WHITE RIVER, EAST FORK	DUBOIS CO DUBOIS CO	51202081502 51202081502	INW08F2_01 INW08F2_T1001	LOWER EAST FORK WHITE RIVER HOFFMAN RUN	_		5B 3	+ +	\vdash	-	-	-	4A	+	5A	_	+ +	5B		+ +	+ +			
WHITE RIVER, EAST FORK	DUBOIS CO	51202081502	INW08F2_T1001	CROOKED CREEK	_	2	3				-	+		+ +		_	+ +	+ +		+ + -				
WHITE RIVER, EAST FORK	DUBOIS CO	51202081502	INW08F2_T1003	WOLFE CREEK	_	2	3																	
WHITE RIVER, EAST FORK	MARTIN CO	51202081502	INW08F2_T1003A	WOLFE CREEK	3	3	3																	
WHITE RIVER, EAST FORK	DUBOIS CO	51202081502	INW08F2_T1004	EAST FORK WHITE RIVER - UNNAMED TRIBUTARY	_		3																	
WHITE RIVER, EAST FORK	DUBOIS CO	51202081502	INW08F2_T1005	TURKEY BRANCH	_	2	3		\sqcup								 							
WHITE RIVER, EAST FORK WHITE RIVER, EAST FORK	DUBOIS CO DAVIESS CO	51202081502 51202081503	INW08F2_T1006 INW08F3 01	LOWER EAST FORK WHITE - UNNAMED TRIBUTARY (WHITE HOLLOW) SLATE CREEK	2	2	3		\vdash	_		-		+		_	+ +	+		+ + -	+ +			
WHITE RIVER, EAST FORK	MARTIN CO	51202081503	INW08F3_01	SLATE CREEK	2	2	3							1 1										
WHITE RIVER, EAST FORK	DAVIESS CO	51202081503	INW08F3_03	SLATE CREEK	_	2	3										1							
WHITE RIVER, EAST FORK	DAVIESS CO	51202081503	INW08F3_T1002	SLATE CREEK - UNNAMED TRIBUTARY	2	2	3																	
WHITE RIVER, EAST FORK	DAVIESS CO	51202081503	INW08F3_T1003	SLATE CREEK - UNNAMED TRIBUTARY		2	3																	
WHITE RIVER, EAST FORK	MARTIN CO	51202081503	INW08F3_T1004	SLATE CREEK - UNNAMED TRIBUTARY	_	3	3					_		+			+ +	+			-			
WHITE RIVER, EAST FORK WHITE RIVER, EAST FORK	MARTIN CO DUBOIS CO	51202081503 51202081504	INW08F3_T1005 INW08F4 01	SLATE CREEK - UNNAMED TRIBUTARY EAST FORK WHITE RIVER	2	2	5B	+ +	\vdash		-	-		+ +		-	+ +	5B		+ +				
WHITE RIVER, EAST FORK	DUBOIS CO	51202081504	INW08F4_02	EAST FORK WHITE RIVER			5B							1 1				5B						
· · · · · · · · · · · · · · · · · · ·	DAVIESS CO	51202081504	_	SUGAR CREEK	5A	4A	3					5A	4A											
WHITE RIVER, EAST FORK	DAVIESS CO	51202081504	INW08F4_T1002	EAST FORK WHITE RIVER - UNNAMED TRIBUTARY	_	4A						5A	4A											
WHITE RIVER, EAST FORK	DAVIESS CO	51202081505	_	MUD CREEK	_	2								\perp			\perp	\perp						
WHITE RIVER, EAST FORK WHITE RIVER, EAST FORK	DAVIESS CO DAVIESS CO	51202081505 51202081505	INW08F5_02 INW08F5_T1001A	MUD CREEK DOGWOOD LAKE - UNNAMED INLET	_	3			\vdash			+	\vdash	+			+	++	_	+	+	- 		
WHITE RIVER, EAST FORK	DAVIESS CO	51202081505	INW08F5_T1001A	DOGWOOD LAKE - UNNAMED INLET		3			\vdash	++			 	+	++	+	+ +	+	_	+ +	+			
WHITE RIVER, EAST FORK	DAVIESS CO	51202081505	INW08F5_T1002B	DOGWOOD LAKE - UNNAMED INLET	_	3			\vdash	-	\dashv	+	 	\dagger			+ +	+ +	\dashv	+ +	1 1	 		
WHITE RIVER, EAST FORK	DAVIESS CO	51202081505	INW08F5_T1004D	DOGWOOD LAKE - UNNAMED INLET	_	3																		
WHITE RIVER, EAST FORK	DAVIESS CO	51202081505	INW08F5_T1004E	DOGWOOD LAKE - UNNAMED INLET	_	3												\bot \Box						
WHITE RIVER, EAST FORK	DAVIESS CO	51202081505	INW08F5_T1004F	DOGWOOD LAKE - UNNAMED INLET	_	3			\sqcup	-			\vdash	+			+	++	_	+	+			\perp
WHITE RIVER, EAST FORK	DAVIESS CO	51202081505	INW08F5_T1005G	DOGWOOD LAKE - UNNAMED INLET	_	3		-	\vdash			-		+	+	_	+ +	+			-			
WHITE RIVER, EAST FORK WHITE RIVER, EAST FORK	DAVIESS CO DAVIESS CO	51202081505 51202081506	INW08F5_T1005H INW08F6 01	DOGWOOD LAKE - UNNAMED INLET EAST FORK WHITE RIVER	_	2			\vdash		_	+	 	+	++	+	+ +	5B	_	+ +	+ +	- 		+
WHITE RIVER, EAST FORK	DUBOIS CO	51202081506	INW08F6 T1001	BIRCH CREEK	_	2								1 1			1 1	35		1				
WHITE RIVER, EAST FORK	DUBOIS CO	51202081506	INW08F6_T1002	BIRCH CREEK		2											<u> </u>							
WHITE RIVER, EAST FORK	DUBOIS CO	51202081506	INW08F6_T1003	BIRCH CREEK		2																		
WHITE RIVER, EAST FORK	DUBOIS CO	51202081506	INW08F6_T1004	BIRCH CREEK AND OTHER TRIBUTARYS	_	2			\sqcup	-		_	\vdash	\perp	\perp		\bot	+		+	\perp			\perp
WHITE RIVER, EAST FORK	DUBOIS CO	51202081506	INW08F6_T1005	PORTERSVILLE DRAIN	_	2			$\vdash \vdash$	-	-+	-	\vdash	+	-	-	+ +	+		+	+			+
WHITE RIVER, EAST FORK WHITE RIVER, EAST FORK	DAVIESS CO DAVIESS CO	51202081507 51202081507	INW08F7_01 INW08F7_T1001	AIKMAN CREEK AIKMAN CREEK		3			\vdash		_	-	 	+		-	+ +	+		+ + -	+ -	 		+
WHITE RIVER, EAST FORK	DAVIESS CO	51202081507	INW08F7_T1001	AIKMAN CREEK	_	3			\vdash				 	+		+	+ +	+ +		+ +	+ +			
WHITE RIVER, EAST FORK	DAVIESS CO	51202081507	INW08F7_T1003	AIKMAN CREEK	_	3																		
WHITE RIVER, EAST FORK	DAVIESS CO	51202081507	INW08F7_T1004	AIKMAN CREEK	_	3								$oxed{\Box}$			$\perp \perp$	\bot \bot						
· · · · · · · · · · · · · · · · · · ·	DAVIESS CO	51202081507	INW08F7_T1005	AIKMAN CREEK	_	3			$\vdash \vdash$	-		_	\vdash	+			+		_	+	+			
WHITE RIVER, EAST FORK	DAVIESS CO	51202081508 51202081508	INW08F8_01 INW08F8_T1001	EAST FORK WHITE RIVER FAST FORK WHITE RIVER - LINNAMED TRIBLITARY	_	2			\vdash	\dashv	+	+	\vdash	+	+	-+	+ +	5B	-+	+ +	+ +	 		
WHITE RIVER, EAST FORK	DUBOIS CO	51202081508	INW08F8_T1001	EAST FORK WHITE RIVER - UNNAMED TRIBUTARY	2	2	3																	

BASIN	COUNTY	HYDROLOGIC UNIT CODE	ASSESSMENT UNIT ID	ASSESSMENT UNIT NAME		la di	\$ 34.55	Marion Lichard	Sugar		S Lied	Sorti	3) St.			John Con	anunités circles	Straight of a	antie	SE) SUL	ER OF	\$ 04	Men of the Control of	\$	gural
					/ 100	SUPTICE SECRE	tigh of	BIL MU	AT ATMINIC	STA CHI	ORIOT ORPI	SIONIA S		the Chi	STAT MEAN	28 105 NGC 105	A MERCE A	Third of				SHC		tel vine	
	PIKE CO	51202081508	INW08F8_T1002	BEAR CREEK		2 :	3																		
WHITE RIVER, EAST FORK	DAVIESS CO	51202081508	INW08F8_T1003	CAMP CREEK		2 3	3		_	++		_				+	_					-	 		\vdash
WHITE RIVER, EAST FORK WHITE RIVER, EAST FORK	DAVIESS CO PIKE CO	51202081508 51202081508	INW08F8_T1004 INW08F8_T1005	EAST FORK WHITE RIVER - UNNAMED TRIBUTARY BEECH/BEAR CREEKS AND OTHER TRIBUTARYS		3 3			-			-		+		+							+ + + +		
	PIKE CO	51202081508	INW08F8_T1006	POND CREEK		2 :										1 1							1 1 1		
WHITE RIVER, EAST FORK	PIKE CO	51202081508	INW08F8_T1007A	POND CREEK	2	2 :	3																		
WHITE RIVER, EAST FORK	ORANGE CO	51202081508	INW08F8_T1039	LOST RIVER-UNDERGROUND		2 :																			
WHITE RIVER, EAST FORK	PIKE CO	51202081509	INW08F9_01	EAST FORK WHITE RIVER		2 5			_	_						+ +		5B					+ + + +		\vdash
WHITE RIVER, EAST FORK WHITE RIVER, EAST FORK	PIKE CO PIKE CO	51202081509 51202081509	INW08F9_T1001 INW08F9_T1002	MUD CREEK MUD CREEK		2 3			_	-		-				+ +							 		
WHITE RIVER, EAST FORK	PIKE CO	51202081509	INW08F9 T1003	MUD CREEK		3 3										1 1							 		
WHITE RIVER, EAST FORK	PIKE CO	51202081509	INW08F9_T1004	MUD CREEK	3	3 3	3																		
WHITE RIVER, EAST FORK	PIKE CO	51202081509	INW08F9_T1005	MUD CREEK - UNNAMED TRIBUTARY		3 3																			
WHITE RIVER, EAST FORK	PIKE CO	51202081509	INW08F9_T1006	MUD CREEK - UNNAMED TRIBUTARY	_	3 3			_			_				+							+		
WHITE RIVER, EAST FORK WHITE RIVER, EAST FORK	PIKE CO ORANGE CO	51202081509 5120208160060	INW08F9_T1007 INW08G6 02	MUD CREEK - UNNAMED TRIBUTARY LICK CREEK		2 :	3				_		4A	-		+	_					-			\vdash
WHITE RIVER, EAST FORK	ORANGE CO	5120208160070	INW08G0_02	TEWSLEY LAKE OUTLET		3 3	3						44			+ +									
WHITE RIVER, EAST FORK	ORANGE CO	5120208160070	INW08G7_T1062	FRENCH LICK CREEK (UPSTREAM OF FRENCH LICK, IN)		3 :	3																		
WHITE RIVER, EAST FORK	DUBOIS CO	5120208170020	INW08H2_T1049	ACKERMAN BRANCH		2 3	3																		
WHITE RIVER, EAST FORK	DAVIESS CO	5120208170060	INW08P1016_00	DOGWOOD LAKE		3 2						_													\vdash
WHITE RIVER, EAST FORK WHITE RIVER, EAST FORK	BROWN CO MONROE CO	5120208050060 5120208170060	INW08P1017_00 INW08P1024 00	YELLOWWOOD LAKE MONROE RESERVOIR (LOWER)		3 3	B 5A	ΕΛ	_	_		-				5B							5A		\vdash
WHITE RIVER, EAST FORK	WASHINGTON CO	5120208170060	INW08P1024_00	JOHN HAYS LAKE			3 5A					-				36							5A 5A		\vdash
WHITE RIVER, EAST FORK	MARTIN CO	5120208170030	INW08P1071 00	BAVER LAKE		3 3		571								1 1									
WHITE RIVER, EAST FORK	BROWN CO	5120208050050	INW08P1072_00	BERRY FARM LAKE	3	3 3	3																		
WHITE RIVER, EAST FORK	PIKE CO	5120208170070	INW08P1073_00	CHEW POND		3 :				\perp		_				\perp									
WHITE RIVER, EAST FORK	BROWN CO	5120208050010	INW08P1074_00	CRAIN LAKE		3 3						_		_		+	_					-	 		
WHITE RIVER, EAST FORK WHITE RIVER, EAST FORK	BROWN CO MARTIN CO	5120208080010 5120208120040	INW08P1075_00 INW08P1076_00	CROOKED CREEK LAKE DEEP CUT LAKE		3 3			_	-		-				+ +							 		
WHITE RIVER, EAST FORK	BROWN CO	5120208070030	INW08P1077 00	DIXON POND		3 :										+ +							1 1 		
WHITE RIVER, EAST FORK	BROWN CO	5120208060040	INW08P1078_00	GOODWIN LAKE	3	3 3	3																		
WHITE RIVER, EAST FORK	BROWN CO	5120208050010	INW08P1079_00	GREEN LAKE		3 3																			
WHITE RIVER, EAST FORK	BROWN CO	5120208050040	INW08P1080_00	GREENBRIAR LAKE		3 3			_			_				+							+		
WHITE RIVER, EAST FORK WHITE RIVER, EAST FORK	LAWRENCE CO BROWN CO	5120208120020 5120208070010	INW08P1081_00 INW08P1082 00	HALF MOON LAKE HAPPY HOLLOW LAKE		3 3			-	+	_	-		+		+	-	-				-	+ + + +		
WHITE RIVER, EAST FORK	BROWN CO	5120208050020	INW08P1083 00	HIDDEN VALLEY LAKE		3 3	_		_			1				1 1							 		
WHITE RIVER, EAST FORK	DUBOIS CO	5120208170050	INW08P1084_00	IRELAND LAKE		3 :	3																		
WHITE RIVER, EAST FORK	DUBOIS CO	5120208170020	INW08P1085_00	IZAAK WALTON LAKE		3 3	3																		
WHITE RIVER, EAST FORK	BARTHOLOMEW CO	5120208050020	INW08P1086_00	JEAN WILLIAMSON LAKE		3 3	3					_													
WHITE RIVER, EAST FORK WHITE RIVER, EAST FORK	LAWRENCE CO BROWN CO	5120208030030 5120208050040	INW08P1087_00 INW08P1088 00	KEN-RAY LAKE KIMMENS LAKE		3 3								-		+	_					-			\vdash
WHITE RIVER, EAST FORK	BROWN CO	5120208050040	INW08P1088_00	KREUGER LAKE	_	3 3																			
WHITE RIVER, EAST FORK	JACKSON CO	5120208060050	INW08P1090_00	LAKE TARZIAN	3	3	3																		
WHITE RIVER, EAST FORK	BROWN CO	5120208050040	INW08P1091_00	LONG LAKE	_	3 3																			
WHITE RIVER, EAST FORK	BARTHOLOMEW CO	5120208050020	INW08P1092_00	LOST LAKE		3 :				\perp		_				\perp									\vdash
WHITE RIVER, EAST FORK	BROWN CO	5120208050040 5120208050070	INW08P1093_00	MACABO LAKE OGLE LAKE		3 3			_	_						+ +							+ + + +		\vdash
WHITE RIVER, EAST FORK WHITE RIVER, EAST FORK	BROWN CO ORANGE CO	5120208050070	INW08P1094_00 INW08P1095_00	ORLEANS WATER WORKS RESERVOIR		3 3			-	++	_	+				+	_					-	+ + +		
	BROWN CO	5120208050040	INW08P1096_00	PARKVIEW LAKE		3 3		-	\dashv	++	\dashv	+				+ +				+		1	1 1 1		
WHITE RIVER, EAST FORK	BROWN CO	5120208050050	INW08P1097_00	REVERAND FRAME LAKE	3	3 3	3																		
	MARTIN CO	5120208130040	INW08P1098_00	SEED TICK LAKE (S.W.C. LAKE NO. 2)	_	3 3				$+$ \Box			$\perp \Gamma$			\bot \bot	\Box		$\perp \perp \Gamma$						\Box
	LAWRENCE CO	5120208040010	INW08P1099_00	SHEEKS LAKE		3 3			_	++		+	\vdash	_		+	-	\vdash	\vdash			-	 		
	BROWN CO ORANGE CO	5120208070020 5120208160020	INW08P1100_00 INW08P1101 00	SILVER HOOK LAKE SLEEPY HOLLOW LAKE	_	3 3		-+	+	++	+	+	 			+	-	 	 				+ + +		\vdash
WHITE RIVER, EAST FORK	BROWN CO	5120208050070	INW08P1101_00	SOMERSET LAKE		3 3		-+	\dashv	+	\dashv	+				+ +	-					1	 		
WHITE RIVER, EAST FORK	BROWN CO	5120208050030	INW08P1103_00	STEWART LAKE		3 3						丁													
WHITE RIVER, EAST FORK	BROWN CO	5120208070020	INW08P1104_00	STRAHL LAKE		3 3					工														
WHITE RIVER, EAST FORK	BROWN CO	5120208050010	INW08P1105_00	SWEETWATER LAKE		3 3			-	++	\perp	\perp	\vdash	_		+			+			-	+		
WHITE RIVER, EAST FORK WHITE RIVER, EAST FORK	GREENE CO LAWRENCE CO	5120208110040 5120208120030	INW08P1106_00 INW08P1107 00	THOMAS LAKE TINCHER LAKE		3 3			-	++	_	+	-	+	- -	+	_			+		+	+ + +		\vdash
WHITE RIVER, EAST FORK	BARTHOLOMEW CO	5120208120030	INW08P1107_00	TEWSLEY LAKE		3 3			-	++	-+	+				+	_					+	+ + + +		
WHITE RIVER, EAST FORK	ORANGE CO	5120208160070	INW08P1109_00	SPRINGS VALLEY NO. F-7 (TUCKER)		3 2			\neg	+						1 1							1 1 1		
WHITE RIVER, EAST FORK	MONROE CO	5120208090010	INW08P1110_00	TWIN LAKES		3 3																			
WHITE RIVER, EAST FORK	MONROE CO	5120208090010	INW08P1111_00	WEIMER LAKE		3 5				\bot			\perp			5B						_	+		\vdash
WHITE RIVER, EAST FORK	MARTIN CO	5120208130050	INW08P1112_00	WEST BOGGS LAKE		3 3			-	++		+	\vdash	+		+	_	+	\vdash	+		-	 		\vdash
WHITE RIVER, EAST FORK	LAWRENCE CO	5120208020050	INW08P1113_00	SPRING MILL LAKE	3	3 3	•																		

BASIN	COUNTY	HYDROLOGIC UNIT CODE	ASSESSMENT UNIT ID	ASSESSMENT UNIT NAME	40	Jari Sec	St Ist Ist	all stell	ALCA MALE	L Lund	Sair Capping	a losso	SPE OF	\$0.10) \$0.10) \$6.00)	LE LA MARÍ	INPARED N	AGIL ON	AUNITES AUNITES LAUSTERS	Chi Met	Series Constitution of the series of the ser	A SHIESTE	es duries	ILIGE OF THE	s or or or	Andria Sir	ARSTE OF	a de la competit de l	git Light College
WHITE RIVER, EAST FORK	BROWN CO	5120208050020	INW08P1114_00	TEWSLEY LAKE NO. 2	3	3	3																					
WHITE RIVER, EAST FORK	BROWN CO	5120208050020	INW08P1115_00	DEER LAKE NO. 1	3	3	3																					
WHITE RIVER, EAST FORK	BROWN CO	5120208050030	INW08P1116_00	FORDER LAKE NO. 2	3	3	3																					
WHITE RIVER, EAST FORK	BROWN CO	5120208050030	INW08P1117_00	FORDER LAKE NO. 1	3	3	3																					
WHITE RIVER, EAST FORK	BROWN CO	5120208050030	INW08P1118_00	LOGTERMAN LAKE	3	3	3																					
WHITE RIVER, EAST FORK	BROWN CO	5120208050030	INW08P1119_00	KING LAKE	3	3	3																					
WHITE RIVER, EAST FORK	BROWN CO	5120208050040	INW08P1120_00	KAHN LAKE	3	3	3																					
WHITE RIVER, EAST FORK	BROWN CO	5120208050020	INW08P1121_00	WHITE LAKE	3	3	3																					
WHITE RIVER, EAST FORK	BROWN CO	5120208050020	INW08P1122_00	PEAU LAKE	3	3	3																					
WHITE RIVER, EAST FORK	BROWN CO	5120208050050	INW08P1123_00	ROGERS LAKE	3	3	3																					
WHITE RIVER, EAST FORK	BROWN CO	5120208050050	INW08P1124_00	FRANK A. ROGERS LAKE	3	3	3																					
WHITE RIVER, EAST FORK	BROWN CO	5120208050060	INW08P1125_00	DEER LAKE NO. 2	3	3	3																					
WHITE RIVER, EAST FORK	BROWN CO	5120208050070	INW08P1126_00	JEANSON LAKE	3	3	3																					
WHITE RIVER, EAST FORK	JACKSON CO	5120208060010	INW08P1127_00	RUST LAKE	3	3	3																					
WHITE RIVER, EAST FORK	JACKSON CO	5120208060010	INW08P1128_00	RALPH ANDERSON LAKE	3	3	3																					
WHITE RIVER, EAST FORK	JACKSON CO	5120208030010	INW08P1129_00	FLEETWOOD FARM POND	3	3	3																					
WHITE RIVER, EAST FORK	WASHINGTON CO	5120208010040	INW08P1130_00	TWIN RUSH LAKE NO. 1	3	3	3																					
WHITE RIVER, EAST FORK	WASHINGTON CO	5120208010060	INW08P1131_00	TWIN RUSH LAKE NO. 3	3	3	3																					
WHITE RIVER, EAST FORK	ORANGE CO	5120208160070	INW08P1132_00	SPRINGS VALLEY LAKE NO. F-3 (GALLOWAY)	3	3	3																					
WHITE RIVER, EAST FORK	ORANGE CO	5120208160070	INW08P1133_00	SPRINGS VALLEY LAKE NO. F-2 (LIGHTNER)	3	3	3																					
WHITE RIVER, EAST FORK	MARTIN CO	5120208130030	INW08P1134_00	GALLIMORE LAKE	3	3	3																					
WHITE RIVER, EAST FORK	MARTIN CO	5120208120040	INW08P1135_00	U.S. GYPSUM COMPANY LAKE	3	3	3																					
WHITE RIVER, EAST FORK	MARTIN CO	5120208120040	INW08P1136_00	HARDWOOD LAKE	3	3	3																					
WHITE RIVER, EAST FORK	BROWN CO	5120208070010	INW08P1137_00	NEWPORT LAKE	3	3	3																					
WHITE RIVER, EAST FORK	BROWN CO	5120208070030	INW08P1138_00	BROWN PARK LAKE	3	3	3																					
WHITE RIVER, EAST FORK	DAVIESS CO	5120208170060	INW08P1139_00	GLENDALE MARSH		-	3																					
WHITE RIVER, EAST FORK	MONROE CO	5120208080040	INW08P1140_00	MONROE RESERVOIR (UPPER)	3	3	5B	5A 5	iΑ								5B								5A			
WHITE RIVER, WEST FORK	MARION CO	51202010904	INW094_T1002	BLUE CREEK	3	3	3																					

APPENDIX J: TREND AND TROPHIC STAUS OF INDIANA'S LAKES

Table J-1: Definitions for acronyms used to describe trends and trophic state.

Acronym	Description
	Trend
I	Improving
S	Stable
D	Degrading
F	Fluctuating
U	Unknown
	Trophic State
0	Oligotrophic
M	Mesotrophic
Е	Eutrophic
Н	Hypereutrophic
U	Unknown

Table J-2: Trophic Status and Trends of Indiana Lakes.

ASSESSMENT UNIT ID	ASSESSMENT UNIT NAME	HYDROLOGIC UNIT CODE	COUNTY	SIZE (ACRES)	TROPHIC TREND	TROPHIC STATUS
INA03P1002_00	CLEAR LAKE	04100003020010	STEUBEN CO	800	S	0
INA03P1003_00	ROUND LAKE	04100003020020	STEUBEN CO	30	I	0
INA03P1006_00	LONG LAKE	04100003030020	STEUBEN CO	154	F	Е
INA03P1011_00	HAMILTON LAKE	04100003050040	STEUBEN CO	802	F	Е
INA03P1013_00	BALL LAKE	04100003050050	STEUBEN CO	87	F	М
INA03P1024_00	CEDARVILLE RESERVOIR	04100003070050	ALLEN CO	408	S	М
INA03P1044_00	ST. JOSEPH RESERVOIR	04100003100040	ALLEN CO	30	S	М
INB01P1008_00	HUNTINGTON LAKE	05120101090010	HUNTINGTON CO	900	F	М
INB01P1032_00	CLAIR LAKE	05120101120050	HUNTINGTON CO	43	D	М
INB01P1038_00	KUNKEL LAKE	05120101060040	WELLS CO	45	F	M
INB01P1039_00	MOSER LAKE	05120101110020	WELLS CO	46	F	М
INB02P1007_00	SALAMONIE RESERVOIR	05120102040080	WABASH CO	2855	F	М
INB02P1009_00	HOMINY RIDGE LAKE	05120102040080	WABASH CO	11	I	0
INB03P1022_00	MISSISSINEWA RESERVOIR	05120103060090	MIAMI CO	3180	F	0
INB03P1031_00	PLACID, LAKE	05120103040030	BLACKFORD CO	19	S	М
INB04P1029_00	ARNOLDS PIT	05120104030020	WHITLEY CO	25	U	Н
INB04P1030_00	EVERETT LAKE	05120104010020	ALLEN CO	43	F	Е
INB04P1031_00	BIG CEDAR LAKE	05120104020030	WHITLEY CO	131	F	0
INB04P1032_00	BLUE LAKE	05120104020020	WHITLEY CO	239	F	М
INB04P1033_00	LITTLE CEDAR LAKE	05120104020030	WHITLEY CO	45	S	Е
INB04P1034_00	ROUND LAKE	05120104020030	WHITLEY CO	131	F	М
INB04P1035_00	SHRINER LAKE	05120104020030	WHITLEY CO	93	F	М
INB04P1036_00	BLACK LAKE	05120104030030	WHITLEY CO	24	S	Н

ASSESSMENT UNIT ID	ASSESSMENT UNIT NAME	HYDROLOGIC UNIT CODE	COUNTY	SIZE (ACRES)	TROPHIC TREND	TROPHIC STATUS
INB04P1037_00	LARWILL LAKE	05120104030040	WHITLEY CO	9	S	E
INB04P1038_00	LONG LAKE	05120104050010	WABASH CO	48	S	Е
INB04P1039_00	LUKENS LAKE	05120104050050	WABASH CO	46	S	Е
INB04P1040_00	NORTH LITTLE LAKE	05120104050020	KOSCIUSKO CO	12	I	М
INB04P1050_00	SILVER LAKE	05120104050020	KOSCIUSKO CO	102	S	E
INB04P1053_00	ROUND LAKE	05120104050010	WABASH CO	48	S	Е
INB05P1018_00	LAKE CICOTT	05120104010040	CASS CO	65	F	М
INB06P1001_00	CROOKED LAKE	05120106010010	WHITLEY CO	206	S	М
INB06P1002_00	TIPPECANOE LAKE	05120106010080	KOSCIUSKO CO	768	F	М
INB06P1005_00	PIKE LAKE	05120106020040	KOSCIUSKO CO	203	F	М
INB06P1007_00	WINONA LAKE	05120106020060	KOSCIUSKO CO	562	S	М
INB06P1008_00	CENTER LAKE	05120106020080	KOSCIUSKO CO	120	F	0
INB06P1016_00	MANITOU, LAKE	05120106050020	FULTON CO	1156	S	Е
INB06P1019_00	MAXINKUCKEE, LAKE	05120106060010	MARSHALL CO	1854	S	0
INB06P1033_00	SHAFER, LAKE	05120106120110	WHITE CO	1281	S	М
INB06P1034_00	WEBSTER LAKE	05120106010040	KOSCIUSKO CO	774	F	М
INB06P1035_00	LITTLE BARBEE LAKE	05120106010070	KOSCIUSKO CO	74	S	E
INB06P1045_00	SELLERS LAKE	05120106020050	KOSCIUSKO CO	32	U	E
INB06P1046_00	BACKWATER	05120106010040	KOSCIUSKO CO	140	S	М
INB06P1047_00	BANNING LAKE	05120106010070	KOSCIUSKO CO	16	F	М
INB06P1048_00	BAUGHER LAKE	05120106010030	NOBLE CO	32	I	Е
INB06P1049_00	BIG LAKE	05120106010010	NOBLE CO	228	F	E
INB06P1050_00	BIG BARBEE LAKE	05120106010070	KOSCIUSKO CO	304	F	М
INB06P1052_00	GILBERT LAKE	05120106010030	NOBLE CO	28	I	0
INB06P1053_00	GOOSE LAKE	05120106010020	WHITLEY CO	84	S	Е
INB06P1054_00	HORSESHOE LAKE	05120106010030	NOBLE CO	18	F	М
INB06P1055_00	IRISH LAKE	05120106010070	KOSCIUSKO CO	182	F	Н
INB06P1056_00	JAMES LAKE	05120106010080	KOSCIUSKO CO	282	S	E
INB06P1057_00	KISER LAKE	05120106010040	NOBLE CO	5	F	0
INB06P1058_00	KUHN LAKE	05120106010070	KOSCIUSKO CO	137	F	М
INB06P1059_00	LITTLE CROOKED LAKE	05120106010010	WHITLEY CO	13	F	М
INB06P1060_00	LOON LAKE	05120106010020	WHITLEY CO	222	F	М
INB06P1062_00	OLD LAKE	05120106010020	WHITLEY CO	32	F	Н
INB06P1063_00	OSWEGO LAKE	05120106010080	KOSCIUSKO CO	83	S	М
INB06P1064_00	RIDINGER LAKE	05120106010060	KOSCIUSKO CO	136	S	Н
INB06P1065_00	ROBINSON LAKE	05120106010060	WHITLEY CO	59	D	Е
INB06P1066_00	SAWMILL LAKE	05120106010070	KOSCIUSKO CO	74	F	М
INB06P1067_00	SECHRIST LAKE	05120106010070	KOSCIUSKO CO	105	S	М
INB06P1068_00	SMALLEY LAKE	05120106010030	NOBLE CO	69	D	Н
INB06P1069_00	TROY CEDAR LAKE	05120106010050	WHITLEY CO	93	S	Е

ASSESSMENT UNIT ID	ASSESSMENT UNIT NAME	HYDROLOGIC UNIT CODE	COUNTY	SIZE (ACRES)	TROPHIC TREND	TROPHIC STATUS
INB06P1070_00	BIG CHAPMAN LAKE	05120106020030	KOSCIUSKO CO	512	1	0
INB06P1071_00	LITTLE CHAPMAN LAKE	05120106020030	KOSCIUSKO CO	177	D	E
INB06P1072_00	LITTLE PIKE LAKE	05120106020040	KOSCIUSKO CO	25	S	М
INB06P1073_00	CALDWELL LAKE	05120106030030	KOSCIUSKO CO	45	F	Н
INB06P1074_00	CRYSTAL LAKE	05120106030050	KOSCIUSKO CO	76	F	0
INB06P1075_00	GOOSE LAKE	05120106020080	KOSCIUSKO CO	27	S	E
INB06P1076_00	HOFFMAN LAKE	05120106030060	KOSCIUSKO CO	180	F	Е
INB06P1077_00	PALESTINE LAKE	05120106030040	KOSCIUSKO CO	290	F	Е
INB06P1078_00	BEAVER DAM LAKE	05120106040050	KOSCIUSKO CO	146	F	Н
INB06P1079_00	DIAMOND LAKE	05120106040050	KOSCIUSKO CO	79	I	Е
INB06P1080_00	HILL LAKE	05120106040050	KOSCIUSKO CO	67	S	E
INB06P1081_00	LOON LAKE	05120106040050	KOSCIUSKO CO	40	F	E
INB06P1082_00	ROCK LAKE	05120106040100	KOSCIUSKO CO	56	F	E
INB06P1083_00	YELLOW CREEK LAKE	05120106040050	KOSCIUSKO CO	151	1	Е
INB06P1085_00	NYONA LAKE	05120106050050	FULTON CO	104	S	E
INB06P1086_00	SOUTH MUD LAKE	05120106050050	FULTON CO	94	S	E
INB06P1087_00	HARTZ LAKE	05120106060030	STARKE CO	28	I	0
INB06P1088_00	KING LAKE	05120106060020	FULTON CO	18	F	E
INB06P1089_00	LANGENBAUM LAKE	05120106060030	PULASKI CO	48	F	М
INB06P1090_00	BRUCE LAKE	05120106060080	FULTON CO	245	F	Н
INB06P1091_00	FLETCHER LAKE	05120106090020	FULTON CO	45	1	М
INB06P1092_00	FREEMAN, LAKE	05120106140020	CARROLL CO	1547	F	М
INB06P1154_00	LOST LAKE	05120106060010	MARSHALL CO	43	U	U
INB07P1003_00	KOKOMO RESERVOIR 2	05120107010090	HOWARD CO	484	1	М
INB08P1067_00	CECIL M. HARDEN RESERVOIR	05120108160110	PARKE CO	2060	F	E
INB08P1069_00	WAVELAND LAKE	05120108180010	MONTGOMERY CO	358	1	М
INB08P1079_00	ROCKVILLE LAKE	05120108180060	PARKE CO	100	F	Н
INB10P1019_00	HOLIDAY, LAKE	05120110050070	MONTGOMERY CO	327	D	E
INB11P1028_00	TURTLE CREEK RESERVOIR	05120111150020	SULLIVAN CO	1556	F	М
INB11P1042_00	GREEN VALLEY MINE POND	05120111050050	VIGO CO	40	F	Е
INB11P1050_00	BRAZIL WATER WORKS LAKE	05120111030030	CLAY CO	15	U	U
INB11P1060_00	NORTH LAKE	05120111040050	VIGO CO	20	S	М
INB11P1061_00	IZAAK WALTON LAKE	05120111040050	VIGO CO	83	S	М
INB11P1064_00	SOUTH LAKE	05120111070030	VIGO CO	45	S	М
INB11P1075_00	FOWLER PARK LAKE	05120111060040	VIGO CO	47	F	М
INB11P1086_00	SHAKAMAK LAKE	05120111060050	SULLIVAN CO	56	F	Н
INB11P1087_00	LENAPE LAKE	05120111060050	GREENE CO	60	S	Е
INB11P1088_00	KICKAPOO LAKE	05120111060050	SULLIVAN CO	30	S	М

ASSESSMENT UNIT ID	ASSESSMENT UNIT NAME	HYDROLOGIC UNIT CODE	COUNTY	SIZE (ACRES)	TROPHIC TREND	TROPHIC STATUS
INB11P1091_00	MOHAWK LAKE	05120111060070	SULLIVAN CO	112	S	М
INB11P1092_00	SULLIVAN, LAKE	05120111060080	SULLIVAN CO	460	F	М
INB11P1094_00	GOOSE LAKE	05120111160070	SULLIVAN CO	33	S	0
INB11P1095_00	LOON LAKE	05120111160070	SULLIVAN CO	51	U	0
INB11P1096_00	PINTAIL LAKE	05120111160070	SULLIVAN CO	4	S	0
INB11P1097_00	TWIN PITS	05120111160070	SULLIVAN CO	14	S	0
INB11P1107_00	CANVASBACK LAKE	05120111160080	SULLIVAN CO	34	S	0
INB11P1108_00	TEAL LAKE	05120111160080	SULLIVAN CO	6	U	М
INB11P1109_00	ISLAND LAKE	05120111160080	SULLIVAN CO	48	S	М
INB11P1152_00	CRYSTAL LAKE	05120111160050	GREENE CO	8	U	М
INB11P1153_00	BASS LAKE	05120111160090	SULLIVAN CO	211	I	М
INB11P1154_00	GOOSE LAKE	05120111160090	SULLIVAN CO	72	S	E
INB11P1155_00	PUMP LAKE	05120111160090	SULLIVAN CO	22	S	0
INB11P1156_00	TURTLE LAKE	05120111160090	SULLIVAN CO	22	S	0
INB11P1157_00	LONG LAKE	05120111160090	SULLIVAN CO	38	S	0
INB11P1158_00	DUCK LAKE	05120111160090	SULLIVAN CO	59	S	0
INB11P1159_00	WHITE OAK LAKE 1	05120111200010	KNOX CO	20	I	E
INB11P1160_00	WHITE OAK LAKE 2	05120111200010	KNOX CO	11	S	E
INB11P1162_00	J - (PIT) LAKE	05120111160060	SULLIVAN CO	10	U	0
INB11P1163_00	STICK-UP LAKE	05120111160070	SULLIVAN CO	6	U	М
INB13P1040_00	GIBSON GENERATING PLANT LAKE	05120113050020	GIBSON CO	3200	S	М
INC01P1007_00	GEORGE, LAKE	04040001030060	LAKE CO	270	F	М
INC01P1016_00	LOOMIS LAKE	04040001050040	PORTER CO	62	I	М
INC01P1019_00	WOLF LAKE	04040001020010	LAKE CO	385	F	М
INC01P1022_00	SILVER LAKE	04040001050010	PORTER CO	37	U	U
INC01P1039_00	SPECTACLE LAKE	04040001050040	PORTER CO	10	I	М
INE01P1012_00	CHRISNEY LAKE	05140201140090	SPENCER CO	26	S	М
INE01P1015_00	DALE RESERVOIR	05140201140010	SPENCER CO	33	S	Е
INE01P1017_00	FERDINAND STATE FOREST LAKE	05140201070050	DUBOIS CO	42	S	E
INE01P1018_00	FERDINAND WATER SUPPLY LAKE	05140201070060	DUBOIS CO	13	S	E
INE01P1021_00	HOLLAND LAKE 1	05140201140040	DUBOIS CO	17	D	Н
INE01P1022_00	CELINA LAKE	05140201060040	PERRY CO	155	F	0
INE01P1027_00	SADDLE LAKE	05140201060100	PERRY CO	41	S	0
INE01P1028_00	TIPSAW LAKE	05140201060070	PERRY CO	142	S	М
INE01P1029_00	INDIAN LAKE	05140201060030	PERRY CO	140	S	0
INE01P1034_00	LINCOLN, LAKE	05140201140030	SPENCER CO	58	F	М
INE01P1040_00	SCALES LAKE	05140201150020	WARRICK CO	66	S	0
INE01P1054_00	HOLLAND LAKE 2	05140201140040	DUBOIS CO	20	D	Е

ASSESSMENT UNIT ID	ASSESSMENT UNIT NAME	HYDROLOGIC UNIT CODE	COUNTY	SIZE (ACRES)	TROPHIC TREND	TROPHIC STATUS
INE01P1055_00	DEER CREEK LAKE	05140201040020	PERRY CO	39	U	Е
INE02P1017_00	HOVEY LAKE	05140202070080	POSEY CO	242	F	М
ING03P1012_00	MIDDLE FORK RESERVOIR	05080003070040	WAYNE CO	161	F	М
ING03P1019_00	BROOKVILLE RESERVOIR	05080003070180	UNION CO	5260	F	М
ING03P1028_00	WHITEWATER LAKE	05080003070130	UNION CO	199	F	E
ING03P1037_00	MANLOVE LAKE	05080003040020	FAYETTE CO	15	I	М
INJ01P1022_00	SHIPSHEWANA LAKE	04050001120070	LAGRANGE CO	202	F	Н
INJ01P1023_00	WAWASEE, LAKE	04050001200020	KOSCIUSKO CO	3410	S	М
INJ01P1024_00	WAUBEE LAKE	04050001200040	KOSCIUSKO CO	127	I	М
INJ01P1025_00	OLIVER LAKE	04050001170030	LAGRANGE CO	394	F	М
INJ01P1026_00	OLIN LAKE	04050001170030	LAGRANGE CO	103	S	М
INJ01P1036_00	SNOW LAKE	04050001090020	STEUBEN CO	421	S	М
INJ01P1037_00	MARSH LAKE	04050001090020	STEUBEN CO	56	I	0
INJ01P1038_00	JAMES, LAKE	04050001090030	STEUBEN CO	1034	F	0
INJ01P1039_00	JIMMERSON LAKE	04050001090030	STEUBEN CO	434	F	0
INJ01P1041_00	FISH LAKE	04050001090010	STEUBEN CO	59	F	Н
INJ01P1042_00	PIGEON LAKE	04050001110020	STEUBEN CO	61	F	М
INJ01P1044_00	GEORGE, LAKE	04050001090010	STEUBEN CO	488	F	М
INJ01P1048_00	GREEN LAKE	04050001090020	STEUBEN CO	24	U	U
INJ01P1050_00	BIG OTTER LAKE	04050001090020	STEUBEN CO	69	F	М
INJ01P1051_00	LITTLE OTTER LAKE	04050001090020	STEUBEN CO	34	S	М
INJ01P1052_00	FAILING LAKE	04050001090020	STEUBEN CO	23	S	М
INJ01P1058_00	WARNER LAKE	04050001090040	STEUBEN CO	17	D	Е
INJ01P1062_00	LIME LAKE	04050001090040	STEUBEN CO	30	D	М
INJ01P1063_00	SALLY OWEN LAKE	04050001090040	STEUBEN CO	12	I	0
INJ01P1064_00	SYL-VAN, LAKE	04050001090040	STEUBEN CO	14	U	0
INJ01P1065_00	GAGE, LAKE	04050001090040	STEUBEN CO	332	F	0
INJ01P1066_00	CROOKED LAKE	04050001090040	STEUBEN CO	828	F	М
INJ01P1068_00	LOON LAKE	04050001090040	STEUBEN CO	138	S	0
INJ01P1072_00	BUCK LAKE	04050001090040	STEUBEN CO	20	S	М
INJ01P1074_00	BOOTH LAKE	04050001110040	STEUBEN CO	10	S	М
INJ01P1075_00	FOX LAKE	04050001110040	STEUBEN CO	142	F	М
INJ01P1078_00	LITTLE BOWER LAKE	04050001110040	STEUBEN CO	12	S	E
INJ01P1080_00	LONG LAKE	04050001110040	STEUBEN CO	92	S	Н
INJ01P1081_00	MUD LAKE	04050001110050	STEUBEN CO	16	I	М
INJ01P1082_00	PLEASANT LAKE	04050001110040	STEUBEN CO	53	F	М
INJ01P1086_00	LITTLE TURKEY LAKE	04050001110090	STEUBEN CO	58	F	Е
INJ01P1087_00	LOWER STORY LAKE	04050001110090	DEKALB CO	26	S	Е
INJ01P1088_00	UPPER STORY LAKE	04050001110090	DEKALB CO	36	F	E
INJ01P1091_00	MCCLISH LAKE	04050001110110	STEUBEN CO	35	F	М

ASSESSMENT UNIT ID	ASSESSMENT UNIT NAME	HYDROLOGIC UNIT CODE	COUNTY	SIZE (ACRES)	TROPHIC TREND	TROPHIC STATUS
INJ01P1093_00	LAKE OF THE WOODS	04050001110110	LAGRANGE CO	136	F	М
INJ01P1097_00	BIG LONG LAKE	04050001110110	LAGRANGE CO	365	F	М
INJ01P1098_00	PRETTY LAKE	04050001110110	LAGRANGE CO	184	F	М
INJ01P1101_00	LITTLE TURKEY LAKE	04050001110110	LAGRANGE CO	135	I	М
INJ01P1102_00	BIG TURKEY LAKE	04050001110100	STEUBEN CO	450	I	М
INJ01P1103_00	HENRY LAKE	04050001110100	STEUBEN CO	20	F	Н
INJ01P1104_00	APPLEMAN LAKE	04050001110080	LAGRANGE CO	52	F	Е
INJ01P1105_00	GREEN LAKE	04050001110080	STEUBEN CO	62	S	0
INJ01P1106_00	WEST OTTER LAKE	04050001110070	STEUBEN CO	118	F	М
INJ01P1107_00	STAYNER LAKE	04050001110080	STEUBEN CO	5	S	0
INJ01P1112_00	BASS LAKE	04050001110060	STEUBEN CO	61	I	0
INJ01P1114_00	HOGBACK LAKE	04050001110060	STEUBEN CO	146	F	Н
INJ01P1115_00	SILVER LAKE	04050001110060	STEUBEN CO	238	F	0
INJ01P1118_00	GOLDEN LAKE	04050001110060	STEUBEN CO	119	F	Н
INJ01P1121_00	BIG BOWER LAKE	04050001110060	STEUBEN CO	25	F	Е
INJ01P1122_00	SHOCKAPEE LAKE	04050001170010	NOBLE CO	21	S	E
INJ01P1123_00	CREE LAKE	04050001170010	NOBLE CO	58	I	0
INJ01P1124_00	WIBLE LAKE	04050001170060	NOBLE CO	49	D	Н
INJ01P1126_00	MUD LAKE	04050001170020	NOBLE CO	8	D	Н
INJ01P1127_00	NAUVOO LAKE	04050001170020	LAGRANGE CO	38	F	Н
INJ01P1128_00	ADAMS LAKE	04050001170020	LAGRANGE CO	308	F	М
INJ01P1129_00	EVE LAKE	04050001170020	LAGRANGE CO	31	U	0
INJ01P1130_00	BLACKMAN LAKE	04050001170020	LAGRANGE CO	52	S	М
INJ01P1132_00	ROYER LAKE	04050001120030	LAGRANGE CO	69	D	Е
INJ01P1133_00	FISH LAKE	04050001120030	LAGRANGE CO	100	F	E
INJ01P1136_00	MONGO RESERVOIR	04050001110120	LAGRANGE CO	125	S	M
INJ01P1139_00	BEAVER DAM LAKE	04050001110080	STEUBEN CO	11	S	0
INJ01P1140_00	WALL LAKE	04050001090060	LAGRANGE CO	141	S	М
INJ01P1145_00	PLEASANT, LAKE	04050001080010	STEUBEN CO	424	S	М
INJ01P1146_00	BARTON LAKE	04050001080010	STEUBEN CO	94	S	0
INJ01P1147_00	HOG LAKE	04050001080010	STEUBEN CO	48	F	0
INJ01P1148_00	CEDAR LAKE	04050001090100	LAGRANGE CO	120	F	0
INJ01P1150_00	METEER LAKE	04050001090100	LAGRANGE CO	18	F	0
INJ01P1152_00	ONTARIO MILLPOND	04050001120010	LAGRANGE CO	42	S	М
INJ01P1155_00	NASBY RESERVOIR	04050001120010	LAGRANGE CO	31	S	М
INJ01P1157_00	NORTH TWIN LAKE	04050001120050	LAGRANGE CO	135	F	0
INJ01P1158_00	SOUTH TWIN LAKE	04050001120050	LAGRANGE CO	116	F	М
INJ01P1159_00	PIGEON LAKE	04050001120050	LAGRANGE CO	61	S	Е
INJ01P1160_00	BUCK LAKE	04050001120040	LAGRANGE CO	18	D	Е
INJ01P1164_00	CASS LAKE	04050001140060	LAGRANGE CO	89	F	М

ASSESSMENT UNIT ID	ASSESSMENT UNIT NAME	HYDROLOGIC UNIT CODE	COUNTY	SIZE (ACRES)	TROPHIC TREND	TROPHIC STATUS
INJ01P1165_00	HUNTER LAKE	04050001140060	ELKHART CO	99	S	М
INJ01P1168_00	BROKESHA LAKE	04050001120080	LAGRANGE CO	36	I	0
INJ01P1169_00	STONE LAKE	04050001120080	LAGRANGE CO	116	F	М
INJ01P1171_00	INDIANA LAKE	04050001130020	ELKHART CO	122	S	М
INJ01P1173_00	HEATON LAKE	04050001150040	ELKHART CO	87	F	М
INJ01P1174_00	SIMONTON LAKE	04050001150050	ELKHART CO	303	F	М
INJ01P1180_00	DEWART LAKE	04050001200040	KOSCIUSKO CO	551	S	М
INJ01P1182_00	SYRACUSE LAKE	04050001200020	KOSCIUSKO CO	414	S	М
INJ01P1184_00	HAMMOND LAKE	04050001200020	KOSCIUSKO CO	12	S	E
INJ01P1185_00	ALLEN LAKE	04050001200020	KOSCIUSKO CO	6	S	E
INJ01P1186_00	ROTHENBERGER LAKE	04050001200020	KOSCIUSKO CO	6	F	Е
INJ01P1187_00	BARREL AND A HALF LAKE	04050001200020	KOSCIUSKO CO	12	F	Н
INJ01P1188_00	SPEAR LAKE	04050001200020	KOSCIUSKO CO	40	S	Е
INJ01P1189_00	SHOCK LAKE	04050001200020	KOSCIUSKO CO	37	S	E
INJ01P1191_00	WYLAND LAKE	04050001200020	KOSCIUSKO CO	5	U	М
INJ01P1192_00	HARPER LAKE	04050001200010	NOBLE CO	11	S	Е
INJ01P1193_00	KNAPP LAKE	04050001200010	NOBLE CO	88	D	Н
INJ01P1194_00	MOSS LAKE	04050001200010	NOBLE CO	10	S	E
INJ01P1195_00	HINDMAN LAKE	04050001200010	NOBLE CO	13	F	Н
INJ01P1196_00	GORDY LAKE	04050001200010	NOBLE CO	31	I	М
INJ01P1197_00	DUELY LAKE	04050001200010	NOBLE CO	21	I	0
INJ01P1198_00	VILLAGE LAKE	04050001200010	NOBLE CO	11	I	Е
INJ01P1199_00	HIGH LAKE	04050001180020	NOBLE CO	123	F	Н
INJ01P1200_00	BEAR LAKE	04050001180020	NOBLE CO	136	S	Е
INJ01P1208_00	LOWER LONG LAKE	04050001180050	NOBLE CO	66	S	E
INJ01P1210_00	UPPER LONG LAKE	04050001180050	NOBLE CO	86	S	М
INJ01P1211_00	PORT MITCHELL LAKE	04050001180030	NOBLE CO	15	F	Е
INJ01P1220_00	NORMAN LAKE	04050001180030	NOBLE CO	14	S	E
INJ01P1222_00	MILLER LAKE	04050001180030	NOBLE CO	11	D	Н
INJ01P1223_00	RIVIR LAKE	04050001180010	NOBLE CO	24	D	Н
INJ01P1226_00	SAND LAKE	04050001180010	NOBLE CO	47	D	Н
INJ01P1227_00	BOWEN LAKE	04050001180010	NOBLE CO	30	D	Н
INJ01P1228_00	DOCK LAKE	04050001180010	NOBLE CO	16	D	Н
INJ01P1232_00	LONG LAKE	04050001180010	NOBLE CO	40	S	Е
INJ01P1236_00	SKINNER LAKE	04050001180040	NOBLE CO	125	F	М
INJ01P1238_00	SACARIDER LAKE	04050001170070	NOBLE CO	33	F	Е
INJ01P1239_00	BIXLER LAKE	04050001170050	NOBLE CO	120	F	Е
INJ01P1240_00	HENDERSON LAKE	04050001170050	NOBLE CO	22	F	М
INJ01P1248_00	SYLVAN LAKE	04050001170060	NOBLE CO	630	1	М
INJ01P1251_00	LATTA LAKE	04050001170060	NOBLE CO	42	S	М

ASSESSMENT UNIT ID	ASSESSMENT UNIT NAME	HYDROLOGIC UNIT CODE	COUNTY	SIZE (ACRES)	TROPHIC TREND	TROPHIC STATUS
INJ01P1257_00	JONES LAKE	04050001170040	NOBLE CO	114	S	Н
INJ01P1258_00	WALDRON LAKE	04050001170070	NOBLE CO	216	F	М
INJ01P1259_00	STEINBARGER LAKE	04050001170070	NOBLE CO	73	D	Н
INJ01P1261_00	MESSICK LAKE	04050001170030	LAGRANGE CO	68	F	E
INJ01P1262_00	HACKENBURG LAKE	04050001170030	LAGRANGE CO	42	S	E
INJ01P1263_00	DALLAS LAKE	04050001170020	LAGRANGE CO	283	F	М
INJ01P1264_00	WESTLER LAKE	04050001170020	LAGRANGE CO	88	F	E
INJ01P1266_00	ATWOOD LAKE	04050001170020	LAGRANGE CO	170	S	М
INJ01P1267_00	WITMER LAKE	04050001170020	LAGRANGE CO	204	D	Н
INJ01P1270_00	MARTIN LAKE	04050001170030	LAGRANGE CO	26	S	М
INJ01P1273_00	ENGLE LAKE	04050001190010	NOBLE CO	48	S	М
INJ01P1274_00	DIAMOND LAKE	04050001180060	NOBLE CO	105	F	М
INJ01P1275_00	EAGLE LAKE	04050001180060	NOBLE CO	81	S	М
INJ01P1276_00	SPARTA LAKE	04050001190010	NOBLE CO	31	F	М
INJ01P1277_00	YELLOW CREEK LAKE	04050001210050	ELKHART CO	16	F	М
INJ01P1278_00	GOSHEN POND	04050001210010	ELKHART CO	142	I	М
INJ01P1284_00	EMMA LAKE	04050001140010	LAGRANGE CO	42	F	E
INJ01P1285_00	FISH LAKE	04050001190030	ELKHART CO	34	S	E
INJ01P1294_00	LITTLE BAUSE LAKE	04050001200010	NOBLE CO	7	S	М
INJ01P1295_00	TAMARACK LAKE	04050001170070	NOBLE CO	50	F	Е
INJ01P1296_00	RIDER LAKE	04050001200010	NOBLE CO	5	F	М
INK01P1022_00	CEDAR LAKE	07120001130060	LAKE CO	781	F	E
INK01P1031_00	STONE LAKE	07120001030050	LA PORTE CO	125	F	0
INK01P1033_00	LILY LAKE	07120001030050	LA PORTE CO	16	S	0
INK01P1035_00	PINE LAKE	07120001030050	LA PORTE CO	564	1	0
INK01P1036_00	KOONTZ LAKE	07120001040010	STARKE CO	346	F	М
INK01P1037_00	LAWRENCE LAKE	07120001060080	MARSHALL CO	69	F	М
INK01P1038_00	MYERS LAKE	07120001060080	MARSHALL CO	96	F	М
INK01P1039_00	HOLEM LAKE	07120001060080	MARSHALL CO	40	S	М
INK01P1040_00	COOK LAKE	07120001060080	MARSHALL CO	93	F	М
INK01P1041_00	KREIGHBAUM LAKE	07120001060080	MARSHALL CO	20	S	М
INK01P1045_00	THOMAS LAKE	07120001060080	MARSHALL CO	16	I	0
INK01P1050_00	SAUGANY LAKE	07120001010040	LA PORTE CO	74	U	U
INK01P1051_00	HUDSON LAKE	07120001010040	LA PORTE CO	432	S	0
INK01P1055_00	NORTH CHAIN LAKE	07120001010050	ST JOSEPH CO	88	I	0
INK01P1059_00	UPPER FISH LAKE	07120001010130	LA PORTE CO	139	F	0
INK01P1060_00	LOWER FISH LAKE	07120001010130	LA PORTE CO	134	S	0
INK01P1066_00	WORSTER LAKE	07120001020040	ST JOSEPH CO	247	F	Е
INK01P1068_00	PLEASANT LAKE	07120001050060	ST JOSEPH CO	29	F	Е
INK01P1069_00	RIDDLES LAKE	07120001050060	ST JOSEPH CO	77	F	Е

ASSESSMENT UNIT ID	ASSESSMENT UNIT NAME	HYDROLOGIC UNIT CODE	COUNTY	SIZE (ACRES)	TROPHIC TREND	TROPHIC STATUS
INK01P1070_00	DIPPER LAKE	07120001050060	ST JOSEPH CO	9	I	М
INK01P1073_00	LAKE OF THE WOODS	07120001050090	MARSHALL CO	416	S	М
INK01P1074_00	GILBERT LAKE	07120001060070	MARSHALL CO	37	S	E
INK01P1075_00	FLAT LAKE	07120001060070	MARSHALL CO	26	S	М
INK01P1076_00	DIXON LAKE	07120001060010	MARSHALL CO	33	S	М
INK01P1077_00	PRETTY LAKE	07120001060010	MARSHALL CO	97	I	0
INK01P1078_00	BASS LAKE	07120001070010	STARKE CO	1440	F	М
INK01P1088_00	ELIZA, LAKE	07120001090110	PORTER CO	45	S	М
INK01P1089_00	FLINT LAKE	07120001090060	PORTER CO	89	F	0
INK01P1090_00	DEEP LAKE	07120001090060	PORTER CO	5	U	М
INK01P1091_00	LONG LAKE	07120001090060	PORTER CO	65	F	0
INK01P1092_00	CANADA LAKE	07120001090060	PORTER CO	10	S	М
INK01P1094_00	MINK LAKE	07120001090060	PORTER CO	35	I	М
INK01P1100_00	CLEAR LAKE	07120001030050	LA PORTE CO	106	F	М
INK01P1109_00	MOSS LAKE	07120001090060	PORTER CO	10	U	М
INK01P1115_00	MILL POND	07120001060080	MARSHALL CO	136	F	М
INK02P1022_00	J.C. MURPHY LAKE	07120002150060	NEWTON CO	1515	F	E
INN01P1001_00	DEAM LAKE	05140101130050	CLARK CO	195	F	0
INN01P1010_00	SCHLAMM LAKE	05140101140040	CLARK CO	19	S	М
INN01P1038_00	OAK LAKE	05140101140040	CLARK CO	10	S	М
INN04P1013_00	GEORGETOWN LAKE	05140104080090	FLOYD CO	11	U	М
INN04P1029_00	SALINDA, LAKE	05140104120040	WASHINGTON CO	85	F	Е
INP09P1001_00	PATOKA RESERVOIR	05120209020110	DUBOIS CO	8880	D	М
INP09P1029_00	BEAVER CREEK LAKE	05120209020070	DUBOIS CO	173	D	E
INP09P1040_00	FERDINAND OLD LAKE	05120209040020	DUBOIS CO	15	S	М
INP09P1041_00	HUNTINGBURG LAKE	05120209040070	DUBOIS CO	181	S	М
INP09P1054_00	TWIN PITS WEST	05120209060080	PIKE CO	15	I	0
INP09P1055_00	TWIN PITS EAST	05120209060080	PIKE CO	31	D	М
INP09P1059_00	FRANK LAKE	05120209060020	PIKE CO	7	U	М
INV03P1001_00	VERSAILLES LAKE	05090203060160	RIPLEY CO	230	F	Е
INV03P1003_00	BISCHOFF RESERVOIR	05090203060060	RIPLEY CO	200	I	Е
INV03P1009_00	MOLLENKRAMER RESERVOIR	05090203060060	RIPLEY CO	93	F	М
INV03P1041_00	TURTLE CREEK EMBAYMENT	05090203150090	SWITZERLAND CO	12	U	М
INV03P1042_00	BRYANTS CREEK EMBAYMENT	05090203150080	SWITZERLAND CO	120	U	Е
INV03P1044_00	GOOSE CREEK EMBAYMENT	05090203150010	SWITZERLAND CO	47	U	Н
INV03P1045_00	ARNOLD'S CREEK EMBAYMENT	05090203110030	оню со	20	U	Е

ASSESSMENT UNIT ID	ASSESSMENT UNIT NAME	HYDROLOGIC UNIT CODE	COUNTY	SIZE (ACRES)	TROPHIC TREND	TROPHIC STATUS
INW01P1036_00	MORSE RESERVOIR	05120201080110	HAMILTON CO	1800	F	Е
INW01P1048_00	GEIST RESERVOIR	05120201100150	MARION CO	1478	F	М
INW01P1069_00	EAGLE CREEK RESERVOIR	05120201120100	MARION CO	1350	F	М
INW01P1131_00	BRYANT CREEK LAKE	05120201180040	MONROE CO	9	F	0
INW01P1173_00	PRAIRIE CREEK RESERVOIR	05120201010110	DELAWARE CO	1275	F	М
INW01P1219_00	BOONES POND	05120201120090	BOONE CO	8	D	М
INW01P1220_00	CHERRY LAKE	05120201180010	MONROE CO	1	S	0
INW02P1003_00	LEMON, LAKE	05120202010040	MONROE CO	1650	F	E
INW02P1062_00	GREENWOOD LAKE	05120202050050	MARTIN CO	810	U	0
INW02P1067_00	BEAR CREEK LAKE	05120202010030	BROWN CO	9	D	М
INW02P1079_00	GRIFFY RESERVOIR	05120202010070	MONROE CO	130	F	М
INW02P1089_00	LONG POND (HILLENBRAND)	05120202050010	GREENE CO	8	U	Е
INW02P1094_00	NARROW LAKE	05120202060010	SULLIVAN CO	9	I	E
INW02P1096_00	PRIDES CREEK LAKE	05120202100020	PIKE CO	90	S	М
INW02P1097_00	RESERVOIR NUMBER 29	05120202060020	GREENE CO	85	S	0
INW02P1098_00	RESERVOIR NUMBER 26	05120202060010	GREENE CO	47	S	М
INW02P1102_00	T LAKE	05120202060010	SULLIVAN CO	6	U	М
INW02P1110_00	GAMBILL LAKE	05120202060010	SULLIVAN CO	12	S	0
INW02P1112_00	DOWNING LAKE	05120202060010	SULLIVAN CO	32	D	М
INW02P1114_00	EDDS LAKE	05120202060010	SULLIVAN CO	8	U	М
INW02P1115_00	AIRLINE LAKE	05120202060010	GREENE CO	25	S	М
INW02P1116_00	CHAPEL LAKE	05120202060010	GREENE CO	3	U	0
INW02P1118_00	WAMPLER LAKE	05120202060010	GREENE CO	70	D	М
INW02P1119_00	SCOTT LAKE	05120202060010	GREENE CO	12	J	М
INW02P1120_00	GOODMAN LAKE	05120202060010	GREENE CO	3	U	М
INW02P1121_00	STAR LAKE	05120202060010	GREENE CO	5	U	0
INW02P1123_00	CORKY LAKE	05120202060020	GREENE CO	12	S	0
INW02P1128_00	BENEFIEL LAKE	05120202060020	SULLIVAN CO	60	S	М
INW02P1129_00	JACKSON LAKE	05120202040050	GREENE CO	15	U	0
INW02P1148_00	BEAVER DAM LAKE	05120202030020	GREENE CO	18	U	М
INW02P1151_00	CLEAR LAKE	05120202060010	GREENE CO	3	D	М
INW02P1152_00	SHAKE 1	05120202060020	GREENE CO	6	S	0
INW02P1153_00	SHAKE 2	05120202060020	GREENE CO	5	S	0
INW02P1154_00	TODD LAKE	05120202060020	GREENE CO	8	S	0
INW02P1155_00	REDBUD LAKE	05120202060020	SULLIVAN CO	4	S	0
INW02P1156_00	FRANK LAKE	05120202060060	GREENE CO	8	S	М
INW02P1157_00	LONNIE LAKE	05120202060010	SULLIVAN CO	4	D	Н
INW02P1159_00	SOUTH LAKE	05120202060020	SULLIVAN CO	10	S	М
INW02P1160_00	GRAVEYARD LAKE	05120202060020	GREENE CO	48	S	Е
INW02P1161_00	HALE LAKE	05120202060020	SULLIVAN CO	15	S	М

ASSESSMENT UNIT ID	ASSESSMENT UNIT NAME	HYDROLOGIC UNIT CODE	COUNTY	SIZE (ACRES)	TROPHIC TREND	TROPHIC STATUS
INW02P1162_00	MAYFIELD LAKE	05120202060020	GREENE CO	15	S	0
INW02P1163_00	WILLOW LAKE	05120202060010	SULLIVAN CO	5	U	М
INW03P1013_00	CAGLES MILL LAKE	05120203060170	PUTNAM CO	1400	F	М
INW03P1038_00	GLENN FLINT LAKE	05120203030010	PUTNAM CO	379	D	Е
INW04P1051_00	SUMMIT LAKE	05120204010010	HENRY CO	835	F	М
INW04P1074_00	BIG BLUE RESERVOIR NO. 13	05120204010050	HENRY CO	173	D	M
INW04P1089_00	BIG BLUE RESERVOIR NO. 7-A	05120204010090	HENRY CO	40	S	М
INW04P1094_00	BIG BLUE NO. 3	05120204010120	RUSH CO	44	S	Е
INW06P1030_00	GREENSBURG RESERVOIR	05120206030030	DECATUR CO	23	S	Н
INW06P1039_00	MORRISON POND	05120206030060	DECATUR CO	18	U	Е
INW06P1053_00	GROUSE RIDGE LAKE	05120206050010	BARTHOLOMEW CO	30	S	М
INW07P1015_00	BRUSH CREEK RESERVOIR	05120207050070	JENNINGS CO	149	S	Е
INW07P1027_00	STARVE HOLLOW LAKE	05120207110060	JACKSON CO	145	I	0
INW07P1039_00	ELK CREEK LAKE NO. 9	05120207100060	WASHINGTON CO	48	F	М
INW07P1041_00	CROSLEY LAKE	05120207070010	JENNINGS CO	14	S	0
INW07P1055_00	KNOB LAKE	05120207110030	JACKSON CO	7	U	0
INW08P1016_00	DOGWOOD LAKE	05120208170060	DAVIESS CO	1313	F	M
INW08P1017_00	YELLOWWOOD LAKE	05120208050060	BROWN CO	133	D	М
INW08P1024_00	MONROE RESERVOIR (LOWER)	05120208170060	MONROE CO	6863	F	М
INW08P1051_00	JOHN HAYS LAKE	05120208010050	WASHINGTON CO	210	D	E
INW08P1075_00	CROOKED CREEK LAKE	05120208080010	BROWN CO	34	F	М
INW08P1094_00	OGLE LAKE	05120208050070	BROWN CO	20	F	М
INW08P1104_00	STRAHL LAKE	05120208070020	BROWN CO	20	S	М
INW08P1109_00	SPRINGS VALLEY NO. F-7 (TUCKER)	05120208160070	ORANGE CO	141	S	М
INW08P1112_00	WEST BOGGS LAKE	05120208130050	MARTIN CO	621	D	Н
INW08P1113_00	SPRING MILL LAKE	05120208020050	LAWRENCE CO	23	S	М
INW08P1140_00	MONROE RESERVOIR (UPPER)	05120208080040	MONROE CO	3887	F	М

Source: IDEM OWQ Assessment Database

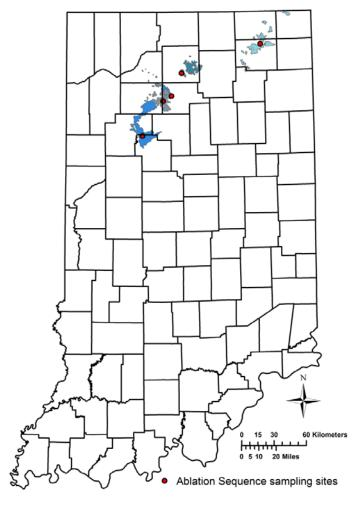
APPENDIX K: HYDROGEOLOGIC SETTINGS AND GROUND WATER QUALITY SUMMARIES

HYDROGEOLOGIC SETTINGS AND GROUND WATER QUALITY SUMMARIES

The Indiana Geological Survey (IGS) divided the state into hydrogeologic settings to "provide a conceptual model to help interpret the occurrence, movement, and sensitivity to contamination of ground water in relation to ... the surface and subsurface environment" (Fleming, 1995). The IGS stratified the state hydrogeologically to over 240 individual hydrogeologic settings across the state, and the settings are largely based on glacial activity. The over 240 individual hydrogeologic settings were grouped by IGS and IDEM scientists into 20 generalized settings that are common throughout the state. The 20 generalized settings were developed as part of the Office of Indiana State Chemist's Pesticide Management Plan.

Using the 20 generalized hydrogeologic settings, it was determined that 398 samples are needed to accurately represent ambient ground water quality across the State for each sampling round. The 398 sampling sites were proportionally distributed throughout the 20 lumped hydrogeologic settings via a weighting procedure (also known as stratified sampling) based on the percentage of located wells in that setting. The weighted number of samples in the generalized settings ranged from 1 to 154 samples. The following narratives are descriptions and ground water quality summary results of the Round 6 sampling for each of the 20 generalized hydrogeologic settings.

Ablation Sequence Setting



Ablation Sequences are composed of various series consisting primarily of ablation till (sometimes referred to as melt-out till). The Ablation Sequences can range from being massive, densely compacted and poorly sorted to thin sequences of sandy to loamy ablation sediments that locally contain significant outwash deposits. These sediments are highly sensitive due to a shallow water table and permeable surface sediments.

For Sampling Round 6 of the Ground Water Monitoring Network, 5 samples were collected in the Ablation Sequences setting. The water type in this setting is dominated by **calcium** and **bicarbonate-types**. Major anions and cations detected in this setting include: Mg (22.6 mg/L average concentration), Ca (70.0 mg/L), Na (46.9 mg/L), K (1.3 mg/L), SO₄ (48.0 mg/L), and Cl⁻ (16.8 mg/L).

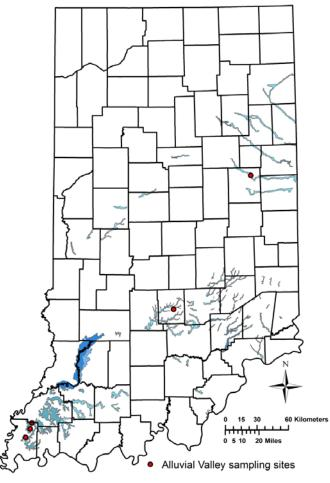
Arsenic was detected in 3 (60%) of the Round 6 samples from the Ablation Sequences setting, including 1 sample (20%) that exceeded the U.S. U.S. EPA's

Maximum Contaminant Level ($10 \,\mu g/L$). In the Ablation Sequences setting, the highest arsenic concentration was found in the sample from a bedrock well ($16 \,\mu g/L$ vs. $2.65 \,\mu g/L$ average for unconsolidated wells). The highest average concentrations were found in wells screened from 100 to 150 ft below the ground surface ($9.25 \,\mu g/L$).

Nitrate was not detected in any of the samples collected from the Ablation Sequences setting.

Iron was also found above the U.S. U.S. EPA's Secondary MCL (0.3 mg/L) in all 5 of the samples from the Ablation Sequences setting. **Pesticide Degradates** for Acetochlor, Alachlor, or Metolachlor were not detected in these samples.

Alluvial Valley Setting



than 150 ft below the ground surface.

The **Alluvial Valley** setting is made up of modern stream valleys and floodplains that consist of fine to coarse grained alluvial sediments. Aquifers can be narrow in width and deeply incised in bedrock. The water table is quite shallow (less than 5 ft), and often act as local discharge areas for ground water flow.

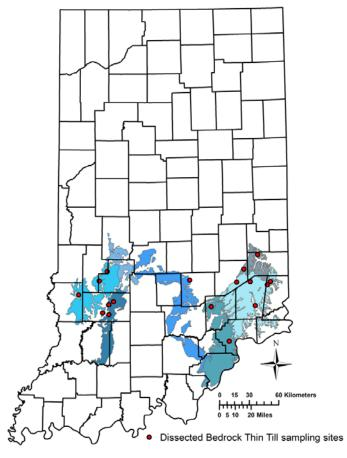
For Sampling Round 6 of the Ground Water Monitoring Network, 5 samples were collected in the Alluvial Valley setting. The water type in this setting is dominated by **calcium** and **sodium/potassium** and **bicarbonate-types**. Major anions and cations detected in this setting include: Mg (24.1 mg/L average concentration), Ca (58.0 mg/L), Na (58.7 mg/L), K (2.1 mg/L), SO₄ (16.8 mg/L), and Cl (16.2 mg/L).

Arsenic was detected in one of the Round 6 samples from the Alluvial Valley setting (20%), which exceeded the U.S. U.S. EPA's Maximum Contaminant Level (10 μ g/L). The arsenic detection occurred in a bedrock well that had a depth of greater

Nitrate was detected in two of the Round 6 samples from the Alluvial Valley setting; none exceeded the U.S. U.S. EPA's MCL ($10 \mu g/L$). In the Alluvial Valley setting, the samples that contained detectable levels of nitrate were found in oxidizing aquifers, with no nitrate detected in aquifers showing reducing conditions.

Iron was also found above the U.S. U.S. EPA's Secondary Maximum Contaminant Level (0.3 mg/L) in three of the five samples (60%). **Pesticide Degradates** for Acetochlor, Alachlor, and Metolachlor were not detected in these samples.

Dissected Bedrock Thin Till Setting



Unconsolidated deposits in the **Dissected Bedrock Thin Till** setting are generally less than 50 ft in thickness over large areas; and laterally extensive sand and gravel units are not common. The unconsolidated deposits overlie moderately to strongly dissected bedrock units, which include interbedded sandstone and mudstone; shale; and karstforming limestone. Ground water availability in the setting is generally poor, except along bedrock fractures and zones of major solution features.

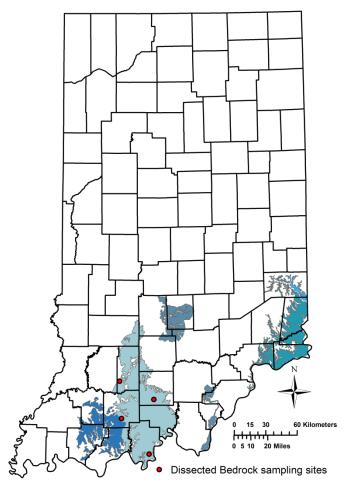
For Sampling Round 6 of the Ground Water Monitoring Network, 17 samples were collected in the Dissected Bedrock Thin Till setting. The water type in this setting is dominated by **calcium** and **bicarbonate-types**, with some sodium/potassium types. Major anions and cations detected in this setting include: Mg (20.5 mg/L average concentration), Ca (66.3 mg/L), Na (61.8

mg/L), K (1.1 mg/L), SO₄ (47.9 mg/L), and Cl⁻ (19.4 mg/L).

Arsenic was detected in three (around 18%) of the Round 6 samples from the Dissected Bedrock Thin Till setting; none of the samples exceeded the U.S. U.S. EPA's Maximum Contaminant Level (10 μ g/L). In the Dissected Bedrock Thin Till setting, the highest average arsenic concentrations were found in samples from unconsolidated wells (1.5 μ g/L average vs. 1.1 μ g/L average for bedrock wells). The highest average concentrations were found in wells screened from 50 to 100 ft below the ground surface (1.78 μ g/L). Aquifers that were under reducing conditions had a higher average arsenic concentration (1.14 μ g/L) than aquifers under oxidizing conditions (1.12 μ g/L).

Nitrate was detected in 11 (around 65%) of the Round 6 samples from the Dissected Bedrock Thin Till setting, and one of those samples exceeded the U.S. U.S. EPA's MCL ($10 \mu g/L$). In the Dissected Bedrock Thin Till setting, the highest average nitrate concentrations were found in samples from unconsolidated wells (3.58 mg/L average vs. 0.45 mg/L average for bedrock wells), and in well screened less than 50 ft below the ground surface (4.97 mg/L average). Aquifers that were under oxidizing conditions had a higher average nitrate concentration (3.13 mg/L) than aquifers under reducing conditions (0.17 mg/L).

Dissected Bedrock Setting



The **Dissected Bedrock** setting is predominantly a broad upland defined by outcrops of several relatively-resistant rock units. Individual hydrogeologic settings within this general setting generally correspond to the major bedrock units in the area, including the siltstone, shale, and interbedded shale and sandstone. Ground water availability tends to be poor in this setting, and occurs in fractures and along bedding plains.

For Sampling Round 6 of the Ground Water Monitoring Network, four samples were collected in the Dissected Bedrock setting. The water type in this setting is dominated by **sodium/potassium** and **bicarbonate-types**. Major anions and cations detected in this setting include: Mg (27.0 mg/L average concentration), Ca (65.3 mg/L), Na (154.6 mg/L), K (2.7 mg/L), SO₄ (194.6 mg/L), and Cl (90.1 mg/L).

Arsenic was detected in one (25%) of the Round 6 samples from the Dissected Bedrock setting; none of the samples exceeded the U.S. U.S. EPA's Maximum Contaminant

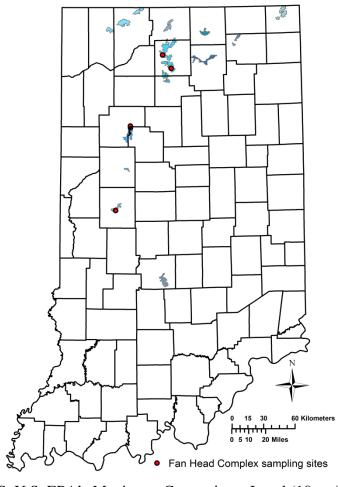
Level (10 μ g/L). In the Dissected Bedrock setting, the highest average arsenic concentrations were found in samples from bedrock wells (2.0 μ g/L average vs. 1 μ g/L average for bedrock wells). The highest average concentrations were found in wells screened greater than 150 ft below the ground surface (2.0 μ g/L).

Nitrate was detected in two (50%) of the Round 6 Samples from the Dissected Bedrock setting; none exceeded the U.S. U.S. EPA's MCL ($10 \mu g/L$).

Iron was also found above the U.S. U.S. EPA's Secondary MCL (0.3 mg/L) in two of the samples from the Dissected Bedrock setting (50%).

Pesticide Degradates of Acetochlor, Alachlor, and Metolachlor were not detected in these samples.

Fan Head Complex Setting



Fan Head Complexes are the near-ice ends of outwash fans, and typically contain a variety of coarse grained sand and gravel deposits. Fan Heads consists of massive high relief terrain composed of both till capped and exposed sand and gravel deposits. Although ground water is present at considerable depth, the setting has variable sensitivity depending on the thickness of surficial till deposits.

For Sampling Round 6 of the Ground Water Monitoring Network, five samples were collected in the Fan Head Complex setting. The water type in this setting is dominated by **calcium** and **bicarbonate-types**, with some sodium/potassium types. Major anions and cations detected in this setting include: Mg (26.2 mg/L average concentration), Ca (75.8 mg/L), Na (53.6 mg/L), K (1.1 mg/L), SO₄ (47.9 mg/L), and Cl⁻ (39.8 mg/L).

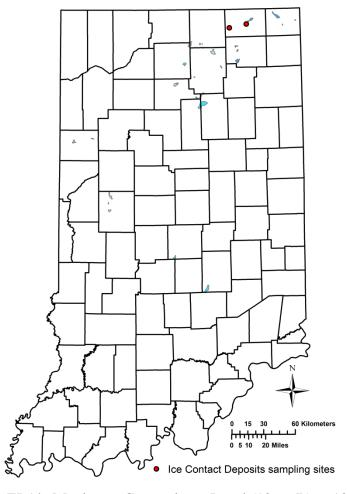
Arsenic was detected in one of the Round 6 samples from the Fan Head Complex setting at $3.2 \mu g/L$, and did not exceed the

U.S. U.S. EPA's Maximum Contaminant Level (10 µg/L).

Nitrate was also detected in one of the Round 6 samples from the Fan Head Complex setting at 0.38 mg/L, and did not exceed the U.S. U.S. EPA's MCL (10 μ g/L).

Iron was found above the U.S. U.S. EPA's Secondary MCL (0.3 mg/L) in three of the samples from the Fan Head Complex setting (60%). The **Pesticide Degradate Alachlor ESA** were found in one sample at a concentration of $1.4 \,\mu\text{g/L}$.

Ice Contact Deposits Setting



Ice Contact Deposits are those deposits which were deposited on top, beneath, or on the side of glacial ice. Linear ridges chiefly composed of sand and gravel also known as eskers were deposited along melt water channels on top or within of glacial ice. Irregular, isolated mounds and hummocky elongated ridges that may or may not be isolated features and can be composed entirely of sand and gravel or a chaotic complex of granular and till like units have traditionally been known as kames.

For Sampling Round 6 of the Ground Water Monitoring Network, two samples were collected in the Ice Contact Deposits setting. The water type in this setting is dominated by **calcium** and **bicarbonate-types**. Major anions and cations detected in this setting include: Mg (26.0 mg/L average concentration), Ca (87.0 mg/L), Na (6.7 mg/L), K (3.4 mg/L), SO₄ (16.8 mg/L), and Cl⁻ (10.8 mg/L).

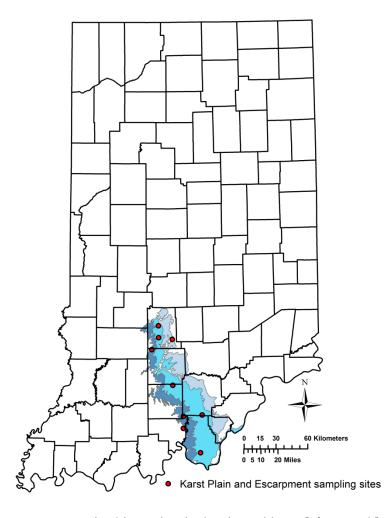
Arsenic was detected in one of the Round 6 samples from the Ice Contact Deposits setting (50%), which exceeded the U.S. U.S.

EPA's Maximum Contaminant Level (10 μg/L) at 12 μg/L.

Nitrate was detected in one of the Round 6 samples from the Ice Contact Deposits setting, which exceeded the U.S. U.S. EPA's MCL ($10 \mu g/L$) at 14 mg/L.

Iron was also found above the U.S. EPA's Secondary MCL (0.3 mg/L) in one of the samples from the Ice Contact Deposits setting (50%). **Pesticide Degradates** for Acetochlor, Alachlor, and Metolachlor were not detected in this sample.

Karst Plain and Escarpment Setting



The primary **Karst Plain** in Indiana is also known as the Mitchell Plain. This is a classic karst region of southcentral Indiana that corresponds to the outcrop of middle Mississippian limestone. Secondary permeability is spectacularly developed at many places in the form of caverns, caves and enlarged joints. The Mitchell Plain has a well-developed cap of residual soil known as the "terra rosa" which typically measures between 15 and 30 feet thick. Recharge can be quite rapid in areas with numerous sink holes. Ground water and surface water are intimately interrelated, with many sink holes and sinking streams that contribute to subterranean drainages. Ground water beneath large parts of the Mitchell Plain should be regarded as highly sensitive to contamination from agricultural chemicals.

For Sampling Round 6 of the Ground Water Monitoring Network, nine samples were collected in the Karst Plain and Escarpment setting. The

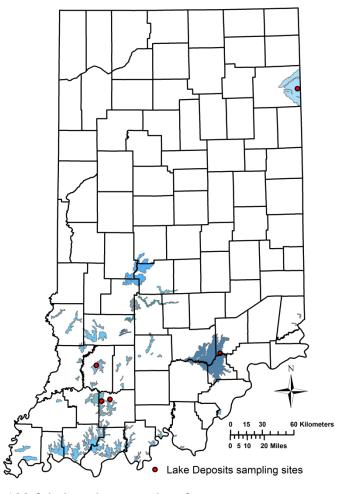
water type in this setting is dominated by **calcium** and **bicarbonate-types**, with some sulfate and sodium/potassium types. Major anions and cations detected in this setting include: Mg (40.7 mg/L average concentration), Ca (109.1 mg/L), Na (31.8 mg/L), K (1.9 mg/L), SO₄ (195.4 mg/L), and Cl⁻ (25.1 mg/L).

Arsenic was not detected in any of the Round 6 samples from the Karst Plain and Escarpment setting.

Nitrate was detected in seven (around 78%) of the Round 6 samples from the Karst Plain and Escarpment setting; none exceeded the U.S. EPA's Maximum Contaminant Level (10 µg/L). In the Karst Plain and Escarpment setting, the highest average nitrate concentrations were found in samples from areas with a cultivated crops landuse (7.9 mg/L average), and in well screened less than 50 ft below the ground surface (6.0 mg/L average).

Iron was also found above the U.S. EPA's Secondary MCL (0.3 mg/L) in two of the samples from the Karst Plain and Escarpment setting (22%). The **Pesticide Degradate Metolachlor ESA** was found in one sample at a concentration of 0.9 μ g/L.

Lake Deposits Setting



100 ft below the ground surface.

Lake Deposits are formed from sedimentladen meltwater along the margins of glacial ice sheets. Silts and fine sands are the predominant sediment type in this setting. Although the water table is rarely more than a few feet below the ground surface, the fine grain sediments generally have a lowpermeability.

For Sampling Round 6 of the Ground Water Monitoring Network, five samples were collected in the Lake Deposits setting. The water type in this setting is dominated by **calcium** and **bicarbonate-types**, with some sulfate types. Major anions and cations detected in this setting include: Mg (26.3 mg/L average concentration), Ca (70.8 mg/L), Na (42.6 mg/L), K (1.2 mg/L), SO₄ (61.1 mg/L), and Cl⁻ (18.4 mg/L).

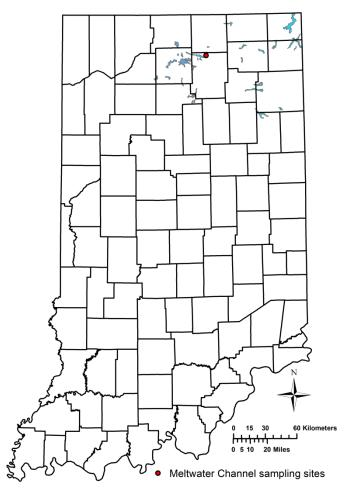
Arsenic was detected in two (40%) of the Round 6 samples from the Lake Deposits setting, including one sample that exceeded the U.S. EPA's Maximum Contaminant Level (10 μ g/L) at 21 μ g/L. In the Lake Deposits setting, the arsenic detections were found in bedrock wells screened more than

Nitrate was detected in three (60%) of the Round 6 samples from the Lake Deposits setting; none exceeded the U.S. EPA's MCL (10 μ g/L). In the Lake Deposits setting, the highest average nitrate concentrations were found in samples from unconsolidated wells (2.0 mg/L average vs. 0.005 mg/L average for bedrock wells). Aquifers that were under reducing conditions had a higher average nitrate concentration (3.85 mg/L) than aquifers under oxidizing conditions (0.12 mg/L).

Iron was also found above the U.S. EPA's Secondary MCL (0.3 mg/L) in one of the samples from the Lake Deposits setting at 1.5 mg/L.

The **Pesticide Degradate** Metolachlor ESA was found in one sample at a concentration of 0.7 μ g/L.

Meltwater Channel Setting



Meltwater Channels are tributary channels that are typically underlain by a mix of granular and till units of widely ranging thicknesses. These channels are sharply entrenched and linear. The channels tend to be poorly drained, and frequently contain wetlands.

For Sampling Round 6 of the Ground Water Monitoring Network, one sample were collected in the Meltwater Channel setting. The water type in this sample consists of **calcium** and **bicarbonate-types**. Major anions and cations detected in this setting include: Mg (44 mg/L), Ca (100 mg/L), Na (8.3 mg/L), K (1.6 mg/L), SO₄ (75 mg/L), and Cl (28 mg/L).

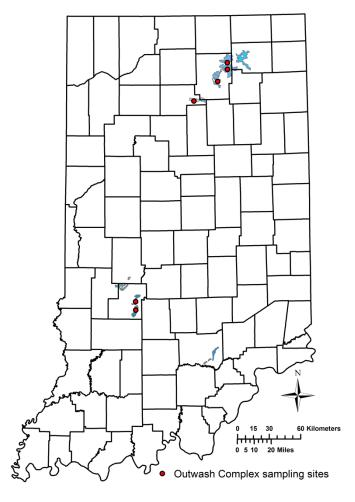
Arsenic was detected the Round 6 sample from the Meltwater Channel setting at a concentration of 6. μ g/L, which does not exceed the U.S. EPA's Maximum Contaminant Level (10 μ g/L).

Nitrate was not detected in the Round 6 sample from the Meltwater Channel setting.

Iron was also found above the U.S. EPA's Secondary MCL (0.3 mg/L) in the sample from the Meltwater Channel setting at 1.7 mg/L.

Several **Pesticide Degradates** were found in the sample, including: Acetochlor ESA $(0.3 \mu g/L)$, Alachlor ESA $(0.3 \mu g/L)$, and Metolachlor ESA $(0.3 \mu g/L)$.

Outwash Complex Setting



The **Outwash Complex** setting is comprised of rolling to hummocky landscape and thin units of disconnected sand and gravel. There are discontinuous tills within the sequence. Unconsolidated sediments can be up to 150 ft, but generally range in thickness from 20 to 40 ft. The surface is highly permeable and leads to considerable recharge. The ground water flow is likely to be shallow and has an elevated sensitivity.

For Sampling Round 6 of the Ground Water Monitoring Network, six samples were collected in the Outwash Complex setting. The water type in this setting is dominated by **calcium** and **bicarbonate-types**. Major anions and cations detected in this setting include: Mg (29.3 mg/L average concentration), Ca (100.5 mg/L), Na (7.6 mg/L), K (1.0 mg/L), SO₄ (56.2 mg/L), and Cl (14.5 mg/L).

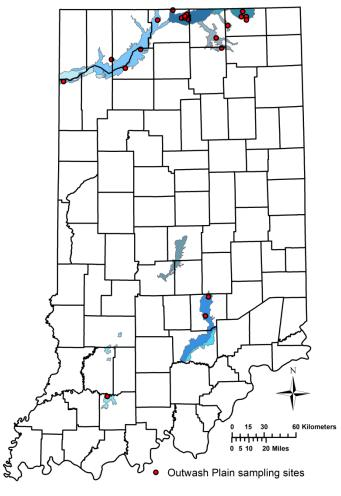
Arsenic was detected in two (around 33%) of the Round 6 samples from the Outwash Complex setting; none of them exceeded the U.S. EPA's Maximum Contaminant

Level (10 μ g/L). In the Outwash Complex setting, the highest average arsenic concentrations were found in samples from unconsolidated wells (3.15 μ g/L average vs. non-detect for bedrock wells). The highest average concentrations were found in wells screened from 100 to 150 ft below the ground surface (3.87 μ g/L). Aquifers that were under reducing conditions had a higher average arsenic concentration (3.15 μ g/L) than aquifers under oxidizing conditions (non-detect).

Nitrate was detected in two (around 33%) of the Round 6 samples from the Outwash Complex setting; none exceeded the U.S. EPA's MCL (10 μ g/L). In the Outwash Complex setting, the highest average nitrate concentrations were found in samples from bedrock wells (0.37 mg/L average vs. non-detect for unconsolidated wells), and in well screened more than 100 ft below the ground surface. Aquifers that were under oxidizing conditions had a higher average nitrate concentration (0.29 mg/L) than aquifers under reducing conditions (non-detect).

Iron was also found above the U.S. EPA's Secondary MCL (0.3 mg/L) in four of the samples from the Outwash Complex setting (67%). None of the samples contained **Pesticide Degradates** for Acetochlor, Alachlor, or Metolachlor.

Outwash Plain Setting



Outwash Plains are typically broad flat expanses and comprised of thick units of highly permeable outwash sand and gravel. Clay lenses and sheets of till may locally divide the outwash into discrete aquifers. A combination of thick outwash sequences and shallow water table make this setting highly vulnerable to surficial contamination.

For Sampling Round 6 of the Ground Water Monitoring Network, 22 samples were collected in the Outwash Plain setting. The water type in this setting is dominated by **calcium** and **bicarbonate-types**. Major anions and cations detected in this setting include: Mg (22.4 mg/L average concentration), Ca (73.5 mg/L), Na (13.6 mg/L), K (1.5 mg/L), SO₄ (42.4 mg/L), and Cl (23.5 mg/L).

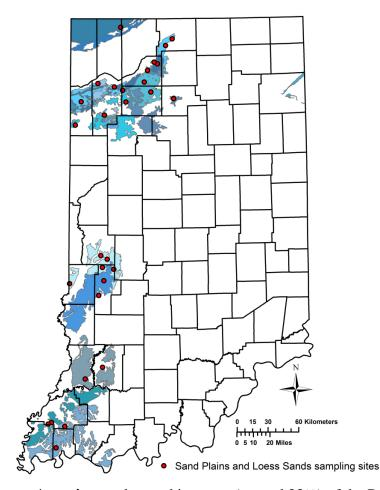
Arsenic was detected in seven (around 32%) of the Round 6 samples from the Outwash Plain setting, including two samples (9%) that

exceeded the U.S. EPA's Maximum Contaminant Level ($10 \,\mu g/L$). In the Outwash Plain setting, the highest average arsenic concentrations were found in samples from unconsolidated wells (3.22 $\mu g/L$ average vs. non-detect for bedrock wells). The highest average concentrations were found in wells screened from 50 to 150 ft below the ground surface. Aquifers that were under reducing conditions had a higher average arsenic concentration (3.75 $\mu g/L$) than aquifers under oxidizing conditions (non-detect).

Nitrate was detected in eight (around 36%) of the Round 6 samples from the Outwash Plain setting, including two samples (9%) that exceeded the MCL (10 µg/L). In the Outwash Plain setting, the highest average nitrate concentrations were found in samples from the Cultivated Crops landuse (4.0 mg/L), and in wells screened less than 50 ft below the ground surface (4.04 mg/L average). Aquifers that were under oxidizing conditions had a higher average nitrate concentration (9.14 mg/L) than aquifers under reducing conditions (0.71 mg/L).

Iron was also found above the U.S. EPA's Secondary MCL (0.3 mg/L) in 13 of the samples from the Outwash Plain setting (59%). **Pesticide Degradates** were found in several samples, including: Acetochlor ESA (5 samples, 2.1 μ g/L max), Acetochlor OA (1 sample, 0.3 μ g/L max), Alachlor ESA (8 samples, 2.2 μ g/L max), Alachlor OA (1 sample, 0.2 μ g/L max), Metolachlor ESA (10 samples, 7.8 μ g/L max), and Metolachlor OA (6 samples, 2.9 μ g/L max).

Sand Plains and Loess Sands Setting



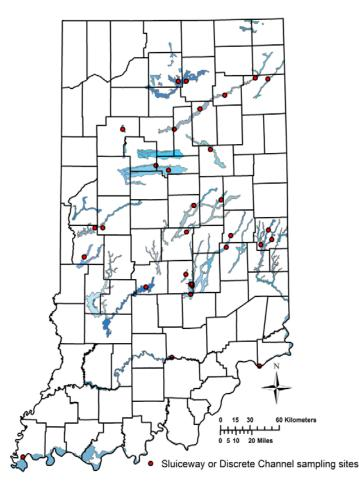
The Sand Plains and Loess Sands setting are typified by wind-blown and lake deposited sand and loess (silt) deposits overlying sand and gravel deposits or bedrock. Both sand and loess deposits may reach thicknesses ranging from 10 - 50ft. and possess surficial topographies ranging from flat to rolling dune topographies. Sand and Loess Plains are highly permeable and vulnerable to ground water contamination.

For Sampling Round 6 of the Ground Water Monitoring Network, 30 samples were collected in the Sand Plains and Loess Sands setting. The water type in this setting is dominated by **calcium** and **bicarbonate-types**, with some sodium/potassium types. Major anions and cations detected in this setting include: Mg (21.8 mg/L average concentration), Ca (59.3 mg/L), Na (36.3 mg/L), K (1.6 mg/L), SO₄ (25.2 mg/L), and Cl⁻ (18.5 mg/L).

Arsenic was detected in seven (around 23%) of the Round 6 samples from the Sand Plains and Loess Sands setting, including three samples (10%) that exceeded the U.S. EPA's Maximum Contaminant Level (10 μ g/L). In the Sand Plains and Loess Sands setting, the highest average arsenic concentrations were found in samples from unconsolidated wells (6.28 μ g/L average vs. non-detect for bedrock wells). The highest average concentrations were found in wells screened from 100 to 150 ft below the ground surface (11.33 μ g/L). Areas of high aquifer sensitivity contained a higher average arsenic concentration (6.28 μ g/) than low and moderate sensitivity areas. The Cultivated Crops landuse area contained a higher average arsenic concentration (6.28 μ g/L) than Deciduous Forest or Developed, Low Intensity categories. Aquifers that were under reducing conditions had a higher average arsenic concentration (5.86 μ g/L) than aquifers under oxidizing conditions (1.73 μ g/L).

Nitrate was detected in 17 (around 57%) of the Round 6 samples from the Sand Plains and Loess Sands setting; one exceeded the U.S. EPA's MCL (10 μ g/L) at 16.0 mg/L. In the Sand Plains and Loess Sands setting, the highest average nitrate concentrations were found in samples from bedrock wells (3.04 mg/L average vs. 0.83 mg/L average for unconsolidated wells. The Cultivated Crops landuse area contained a higher average nitrate concentration (2.30 μ g/L) than Deciduous Forest or Developed, Low Intensity categories.

Sluiceway or Discrete Channel Setting



The Sluiceway and Discrete
Channel settings are very similar to
Outwash Plains, but differ by being
more channelized, narrower and are
essentially
well developed troughs that are
significantly entrenched into
surrounding terrains. Like outwash
plains, sluiceways contain abundant
sand and gravel deposits reaching
significant depths. A combination of
thick outwash sequences and
shallow water table make this
setting highly vulnerable to surficial
contamination.

For Sampling Round 6 of the Ground Water Monitoring Network, 34 samples were collected in the Sluiceway and Discrete Channel setting. The water type in this setting is dominated by **calcium** and **bicarbonate-type**. Major anions and cations detected in this setting include: Mg (26.1 mg/L average concentration), Ca (77.0 mg/L), Na

(29.0 mg/L), K (1.3 mg/L), SO₄ (28.4 mg/L), and Cl⁻ (14.7 mg/L).

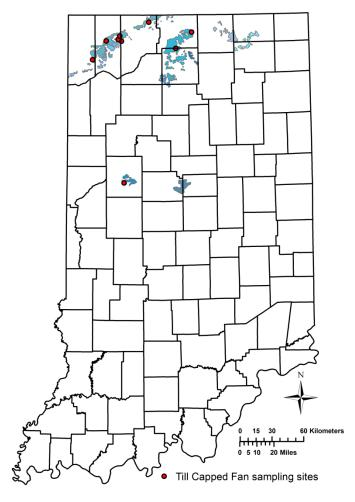
Arsenic was detected in 13 (around 38%) of the Round 6 samples from the Sluiceway and Discrete Channel setting, including three samples (9%) that exceeded the U.S. EPA's Maximum Contaminant Level (10 μ g/L). In the Sluiceway and Discrete Channel setting, the highest average arsenic concentrations were found in samples from unconsolidated wells (6.67 μ g/L average vs. 2.1 μ g/L average for bedrock wells). The highest average concentrations were found in wells screened from 50 to 100 ft below the ground surface (9.67 μ g/L). Aquifers that were under reducing conditions had a higher average arsenic concentration (8.87 μ g/L) than aquifers under oxidizing conditions (non-detect).

Nitrate was detected in 15 (around 44%) of the Round 6 samples from the Sluiceway and Discrete Channel setting, including two of the samples that exceeded the U.S. EPA's MCL (10 μg/L). In the Sluiceway and Discrete Channel setting, the highest average nitrate concentrations were found in samples from unconsolidated wells (2.18 mg/L average vs. 0.02 mg/L average for bedrock wells), and in well screened less than 50 ft below the ground surface (3.87 mg/L average). Aquifers that were under oxidizing conditions had a higher average nitrate concentration (4.70 mg/L) than aquifers under reducing conditions (0.008 mg/L).

Iron was also found above the U.S. EPA's Secondary MCL (0.3 mg/L) in 20 of the samples from the Sluiceway and Discrete Channel setting (59%).

Pesticide Degradates were found in several samples, including: Alachlor ESA (1 sample, 0.6 μ g/L), Metolachlor ESA (1 samples, 0.4 μ g/L), and Metolachlor OA (1 sample, 0.2 μ g/L).

Till Capped Fan Setting



The **Till Capped Fan** setting consists of a thin to thick cap of silt loam till atop thin to very thick sequences of sand and gravel. The principal aquifers in this setting are the various sand and gravel units below the till cap. The depth to water is shallow due to perching on the fine-grained capping units.

For Sampling Round 6 of the Ground Water Monitoring Network, 9 samples were collected in the Till Capped Fan setting. The water type in this setting is dominated by **calcium** and **bicarbonate-types**. Major anions and cations detected in this setting include: Mg (33.1 mg/L average concentration), Ca (89.3 mg/L), Na (46.8 mg/L), K (3.5 mg/L), SO₄ (61.9 mg/L), and Cl⁻ (46.5 mg/L).

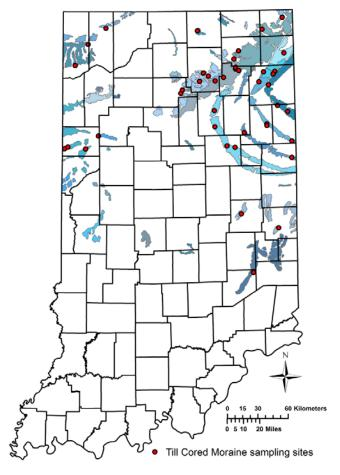
Arsenic was detected in three (around 33%) of the Round 6 samples from the Till Capped Fan setting, including one sample that exceeded the U.S. EPA's Maximum Contaminant Level (10 µg/L). In the Till Capped Fan setting, the highest average arsenic concentrations were

found in samples from low sensitivity areas (15.15 μ g/L average). The highest average concentrations were also found in wells screened from 100 to 150 ft below the ground surface (8.15 μ g/L). Aquifers that were under reducing conditions had a higher average arsenic concentration (6.4 μ g/L) than aquifers under oxidizing conditions (1.4 μ g/L).

Nitrate was detected in four (around 44%) of the Round 6 samples from the Till Capped Fan setting; none exceeded the U.S. EPA's MCL ($10 \,\mu\text{g/L}$). In the Till Capped Fan setting, the highest average nitrate concentrations were found in samples from the Cultivated Crops land-use (0.81 mg/L average) and in well screened between 100 to 150 ft below the ground surface (1.04 mg/L average). Aquifers that were under oxidizing conditions had a higher average nitrate concentration (1.4 mg/L) than aquifers under reducing conditions (0.008 mg/L).

Iron was also found above the U.S. EPA's Secondary MCL (0.3 mg/L) in six of the samples from the Till Capped Fan setting (67%). **Pesticide Degradates** of Acetochlor, Alachlor, and Metolachlor were not detected in these samples.

Till Cored Moraine Setting



The **Till Cored Moraine** setting consists of morainal ridges typical cored by loam till and till-like sediments. The morainal sediments range between 25 and 75 ft thick and commonly overlie a zone of fairly thick outwash. Aquifers are generally limited to confined sand and gravel units below the till, as well as the limestone or sandstone bedrock.

For Sampling Round 6 of the Ground Water Monitoring Network, 42 samples were collected in the Till Cored Moraine setting. The water type in this setting is dominated by **calcium** and **bicarbonate-types**, with some sulfate and sodium/potassium types. Major anions and cations detected in this setting include: Mg (50.5 mg/L average concentration), Ca (103.6 mg/L), Na (32.1 mg/L), K (2.3 mg/L), SO₄ (180.2 mg/L), and Cl (15.4 mg/L).

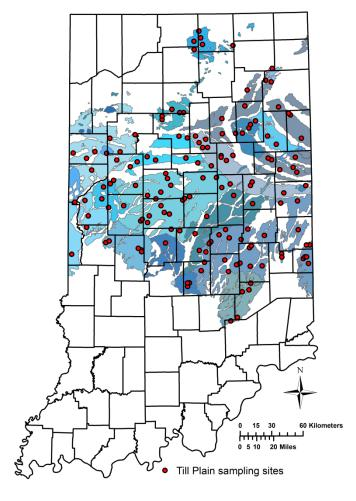
Arsenic was detected in 20 (around 45%) of the Round 6 samples from the Till Cored Moraine setting, including two samples

(5%) that exceeded the U.S. EPA's Maximum Contaminant Level (10 μ g/L). In the Till Cored Moraine setting, the highest average arsenic concentrations were found in samples from unconsolidated wells (3.5 μ g/L average vs. 2.0 μ g/L average for bedrock wells). The highest average concentrations were found in wells screened more than 150 ft below the ground surface (4.1 μ g/L). Aquifers that were under reducing conditions had a higher average arsenic concentration (3.43 μ g/L) than aquifers under oxidizing conditions (1.58 μ g/L).

Nitrate was detected in nine (around 20%) of the Round 6 samples from the Till Cored Moraine setting; none exceeded the U.S. EPA's MCL ($10 \mu g/L$). In the Till Cored Moraine setting, the highest average nitrate concentrations were found in samples from wells screened less than 50 ft below the ground surface (1.4 mg/L average).

Iron was also found above the U.S. EPA's Secondary MCL (0.3 mg/L) in 37 of the samples from the Till Cored Moraine setting (84%). **Pesticide Degradates** were found in several samples, including Alachlor ESA (3 samples, 0.3 μ g/L max) and Metolachlor ESA (3 samples, 1.6 μ g/L max).

Till Plain Setting



The **Till Plain** general hydrogeologic setting is a vast region of predominantly low relief that covers virtually all of central Indiana. Sediments are typified by several till-dominated sequences deposited during numerous glacial events. Ground water is present in unconsolidated or bedrock aquifers at depths ranging from less than 30 ft to hundreds of feet. Most aquifers in the central Till Plain are confined or semi-confined.

For Sampling Round 6 of the Ground Water Monitoring Network, 151 samples were collected in the Till Plain setting. The water type in this setting is dominated by **calcium** and **bicarbonate-types**, with some sulfate and sodium/potassium types. Major anions and cations detected in this setting include: Mg (32.9 mg/L average concentration), Ca (82.2 mg/L), Na (32.7 mg/L), K (1.5 mg/L), SO₄ (56.1 mg/L), and Cl⁻ (16.1 mg/L).

Arsenic was detected in 67 (around 44%) of the Round 6 samples from the Till Plain setting, including 25 samples (17%) that exceeded the U.S. EPA's Maximum Contaminant Level (10 µg/L). In the Till

Plain setting, the highest average arsenic concentrations were found in samples from unconsolidated wells (5.8 μ g/L average vs. 3.9 μ g/L average for bedrock wells). The highest average concentrations were found in wells screened from 100 to 150 ft below the ground surface (8.5 μ g/L). Areas of low and variable aquifer sensitivity contained a higher average arsenic concentration (5.6 and 6.6 μ g/) than high sensitivity areas (3.7 μ g/L average). Aquifers that were under reducing conditions had a higher average arsenic concentration (5.88 μ g/L) than aquifers under oxidizing conditions (1.24 μ g/L).

Nitrate was detected in 40 (around 26%) of the Round 6 Samples from the Till Plain setting; none exceeded the U.S. EPA's MCL ($10 \mu g/L$). In the Till Plain setting, the highest average nitrate concentrations were found in samples from unconsolidated wells (0.20 mg/L average vs. 0.14 mg/L average for bedrock wells), and in wells screened less than 50 ft below the ground surface (0.59 mg/L average). Aquifers that were under oxidizing conditions had a higher average nitrate concentration (0.97 mg/L) than aquifers under reducing conditions (0.04 mg/L).

Iron was also found above the U.S. EPA's Secondary MCL (0.3 mg/L) in 121 of the samples from the Till Plain setting (80%).

Pesticide Degradates were found in several samples, including: Acetochlor OA (1 sample, 0.2 μ g/L max), Alachlor ESA (7 samples, 0.6 μ g/L max), Alachlor OA (1 sample, 1.4 μ g/L max), Metolachlor ESA (3 samples, 0.6 μ g/L max), and Metolachlor OA (4 samples, 0.3 μ g/L max).

Trough System Setting



exceed the U.S. EPA's MCL (10 µg/L).

The **Trough System** setting consists of entrenched troughs of various lake sediments within morainal areas that range in width from 500 ft to 2 miles. The depth to water tends to be shallow in these areas (less than 5 ft).

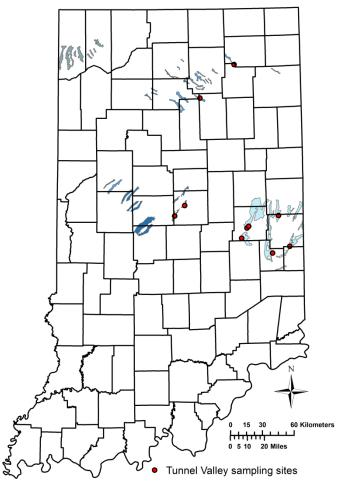
For Sampling Round 6 of the Ground Water Monitoring Network, four samples were collected in the Trough System setting. The water type in this setting is dominated by **calcium** and **bicarbonate-types**, with some sodium/potassium types. Major anions and cations detected in this setting include: Mg (17.3 mg/L average concentration), Ca (56.5 mg/L), Na (46.1 mg/L), K (1.3 mg/L), SO₄ (29.6 mg/L), and Cl⁻ (12.4 mg/L).

Arsenic was detected in one (25%) of the Round 6 samples from the Trough System setting, at a concentration that did not exceed the U.S. EPA's Maximum Contaminant Level (10 µg/L).

Nitrate was detected in one (25%) of the Round 6 samples from the Trough System setting, at a concentration that did not

Iron was found above the U.S. EPA's Secondary MCL (0.3 mg/L) in two of the samples from the Trough System setting (50%). **Pesticide Degradates** for Acetochlor, Alachlor, and Metolachlor were not observed in these samples.

Tunnel Valley Setting



Tunnel Valleys are melt water discharge channels which formed at the base of the ice sheet and carried away melt water and deposits to the front of the glacier. Tunnel valleys may possess a highly variable sequence of deposits ranging from thick sand and gravel at one location and thick till only a short distance away. Vulnerability to ground water contamination can be highly variable within a tunnel valley depending upon the nature of deposits along that length.

For Sampling Round 6 of the Ground Water Monitoring Network, 10 samples were collected in the Tunnel Valley setting. The water type in this setting is dominated by **calcium** and **bicarbonate-types**. Major anions and cations detected in this setting include: Mg (30.2 mg/L average concentration), Ca (88.1 mg/L), Na (16.0 mg/L), K (1.7 mg/L), SO₄ (24.7 mg/L), and Cl⁻ (18.7 mg/L).

Arsenic was detected in four (40%) of the Round 6 samples from the Tunnel Valley

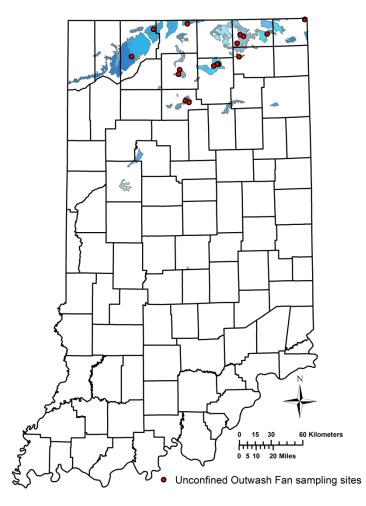
setting, including one sample (10%) that exceeded the U.S. EPA's Maximum Contaminant Level (10 μ g/L). In the Tunnel Valley setting, the highest average arsenic concentrations were found in samples from unconsolidated wells (5.1 μ g/L average vs. 1.67 μ g/L average for bedrock wells). The highest average concentrations were found in wells screened from 50 to 100 ft below the ground surface (5.62 μ g/L). Aquifers that were under reducing conditions had a higher average arsenic concentration (5.4 μ g/L) than aquifers under oxidizing conditions (non-detect).

Nitrate was detected in three (30%) of the Round 6 samples from the Tunnel Valley setting; none exceeded the U.S. EPA's MCL ($10 \mu g/L$). In the Tunnel Valley setting, the highest average nitrate concentrations were found in samples from bedrock wells (1.73 mg/L average vs. 0.016 mg/L average for unconsolidated wells). Aquifers that were under oxidizing conditions had a higher average nitrate concentration (1.73 mg/L) than aquifers under reducing conditions (0.016 mg/L).

Iron was also found above the U.S. EPA's Secondary MCL (0.3 mg/L) in eight of the samples from the Tunnel Valley setting (80%).

Several **Pesticide Degradates** were found, including Acetochlor OA (1 sample, 0.3 μ g/L) and Alachlor ESA (1 sample, 0.2 μ g/L).

Unconfined Outwash Fan Setting



Unconfined Outwash is a generic term referring to surficial sand and gravel outwash deposits which have no limiting clay or till cover restricting infiltration.

These deposits are generally found along valley train sluiceways and outwash plain settings and on unconfined fan and fan head settings. Outwash deposits relatively close to the source of the meltwater is commonly quite coarse grained (sand and abundant gravel), whereas outwash deposited farther from the ice source is often fine grained (sand and lesser gravel). All these deposits are highly permeable and are vulnerable to surficial contamination.

For Sampling Round 6 of the Ground Water Monitoring Network, 16 samples were collected in the Unconfined Outwash Fan setting. The water type in this setting is dominated by **calcium** and **bicarbonate-types**. Major anions and cations detected in this setting include: Mg (22.6 mg/L average concentration), Ca (78.8 mg/L), Na (19.7 mg/L), K (1.2 mg/L), SO₄ (47.6 mg/L), and Cl⁻ (30.0 mg/L).

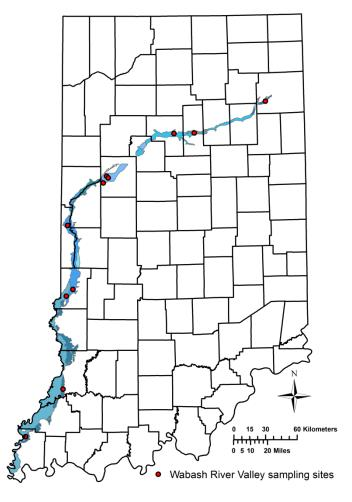
Arsenic was detected in eight (50%) of the Round 6 samples from the Unconfined Outwash Fan setting, including one sample (6%) that exceeded the U.S. EPA's Maximum Contaminant Level (10 μ g/L). In the Unconfined Outwash Fan setting, the highest average arsenic concentrations were found in wells screened from 50 to 100 ft and 100 to 150 ft below the ground surface (5.66 and 5.2 μ g/L, respectively). Aquifers that were under reducing conditions had a higher average arsenic concentration (4.96 μ g/L) than aquifers under oxidizing conditions (non-detect).

Nitrate was detected in six (around 38%) of the Round 6 samples from the Unconfined Outwash Fan setting; none exceeded the U.S. EPA's MCL ($10 \,\mu g/L$). In the Unconfined Outwash Fan setting, the highest average nitrate concentrations were found in were found in wells screened from 50 to 100 ft and 100 to 150 ft below the ground surface (0.35 and 0.62 mg/L, respectively). Aquifers that were under oxidizing conditions had a higher average nitrate concentration (0.85 mg/L) than aquifers under reducing conditions (0.27 mg/L).

Iron was also found above the U.S. EPA's Secondary MCL (0.3 mg/L) in 13 of the samples from the Unconfined Outwash Fan setting (81%).

Several **Pesticide Degradates** were detected, including: Alachlor OA (1 sample, 1.8 μ g/L), and Metolachlor ESA (1 sample, 1.2 μ g/L).

Wabash River Valley Setting



The Wabash River Valley is the largest and longest glacial sluiceway/outwash plain system within Indiana. The Wabash River Valley has thick deposits of sand and gravel along its length with shallow bedrock outcropping at several areas as well. The Wabash River Valley is a major ground water discharge point for vast areas of Indiana and is a very significant ground water resource.

For Sampling Round 6 of the Ground Water Monitoring Network, 11 samples were collected in the Wabash River Valley setting. The water type in this setting is dominated by **calcium** and **bicarbonate-types**. Major anions and cations detected in this setting include: Mg (32.7 mg/L average concentration), Ca (100.8 mg/L), Na (13.7 mg/L), K (5.6 mg/L), SO₄ (53.8 mg/L), and Cl⁻ (15.4 mg/L).

Arsenic was detected in two (around 18%) of the Round 6 samples from the Wabash River Valley setting, including one sample (9%) that exceeded the U.S. EPA's Maximum Contaminant Level (10 µg/L). In the Wabash River Valley setting, the highest average

arsenic concentrations were found in samples from bedrock wells (10.43 μ g/L average vs. non-detect for unconsolidated wells). The highest average concentrations were found in wells screened from greater than 100 ft below the ground surface. Aquifers that were under reducing conditions had a higher average arsenic concentration (6.2 μ g/L) than aquifers under oxidizing conditions (1.38 μ g/L).

Nitrate was detected in seven (around 64%) of the Round 6 samples from the Wabash River Valley setting, including two samples (18%) that exceeded the U.S. EPA's MCL (10 µg/L). In the Wabash River Valley setting, the highest average nitrate concentrations were found in samples from unconsolidated wells (6.9 mg/L average vs. 0.006 mg/L average for bedrock wells), and in well screened less than 50 ft below the ground surface (8.52 mg/L average). Aquifers that were under oxidizing conditions had a higher average nitrate concentration (6.36 mg/L) than aquifers under reducing conditions (3.4 mg/L).

Iron was also found above the U.S. EPA's Secondary MCL (0.3 mg/L) in four of the samples from the Wabash River Valley setting (36%). The **Pesticide Degradate** Metolachlor ESA was found in one sample at a concentration of 0.8 μ g/L.

APPENDIX L:

IDEM'S NOTICE OF PUBLIC COMMENT PERIOD FOR THE 2016 DRAFT 303(D) AND CONSOLIDATED ASSESSMENT AND LISTING METHODOLOGY USED TO DEVELOP IT

NOTICE OF COMMENT PERIOD

Indiana Department of Environmental Management Office of Water Quality

Notice of Public Comment Period for the Draft 2016 List of Impaired Waters and Consolidated Assessment and Listing Methodology under Section 303(d) of the Clean Water Act

LSA DOCUMENT #16-XXX

Indiana Department of Environmental Management
Office of Water Quality
Notice of Public Comment Period for the Draft 2016 List of Impaired Waters
and Consolidated Assessment and Listing Methodology
under Section 303(d) of the Clean Water Act

PURPOSE OF NOTICE

The Indiana Department of Environmental Management (IDEM) is soliciting public comment for the development of its draft 2016 303(d) List of Impaired Waters and the Consolidated Assessment and Listing Methodology (CALM) used to develop it. The 303(d) list will be submitted to the United States Environmental Protection Agency (U.S. EPA) by April 1, 2016. Any person having water quality data to support or refute the listing of a specific waterbody or to add a waterbody to the list will be able to provide that information to IDEM during the public comment period. Comments and suggestions regarding the CALM will also be accepted during this period. IDEM will review and respond to all comments received and will work with U.S. EPA after the comment period ends to finalize the list for U.S. EPA approval.

The draft 303(d) list and the CALM will be also be available [publication date] on IDEM's website at: http://www.in.gov/idem/programs/water/303d/index.html

AUTHORITY: IC 13-18-2-3.

SUBJECT MATTER

Basic Purpose and Background

The IDEM Office of Water Quality (OWQ) is preparing to update its 303(d) List of Impaired Waters, as required by Section 303(d) of the federal Clean Water Act (CWA) and the Water Quality Planning and Management regulation contained in the Code of Federal Regulations (CFR) at 40 CFR Part 130. Under the CWA, each state is required to assemble all existing and readily available water quality-related data and information for use in assessing its waters for compliance with the state's water quality standards (WQS). Water quality criteria are developed to protect uses articulated in Indiana's WQS, including recreational uses, aquatic life use, and the use of some waters as a drinking water resource. The state is then required to prepare and make public a list of those waters not meeting WQS and the methodology used to evaluate the data and determine impairment status. The 303(d) List of Impaired Waters will identify the following:

- The portion of the waterbody that is impaired.
- The pollutant or pollutants not meeting WQS, thereby causing the impairment.
- A schedule for development of a Total Maximum Daily Load (TMDL).

A TMDL evaluation is a process that quantifies the amount of a specific pollutant that a waterbody can assimilate and still meet WQS. What constitutes a pollutant is described in Section 502(6) of the CWA and includes materials such as sewage, chemical wastes, biological materials, and wastes from industrial, municipal, and agricultural operations. The definition also encompasses drinking water contaminants that are regulated under Section 1412 of the Safe Drinking Water Act (SDWA). A TMDL is a written, quantitative assessment that accomplishes the following:

- Identifies how much of the pollutant is coming from point sources and nonpoint sources.
- Specifies the amount of pollutant reduction necessary from each source in order to meet the WQS set for that pollutant.
- Lays the groundwork for developing and implementing a plan to reduce the amount of the pollutant coming from each source.

As part of IDEM's TMDL process, the public is invited to participate in the plan to develop and implement the TMDL.

Status of U.S. EPA Approval of Indiana's 303(d) List of Impaired Waters

On May 8, 2013, U.S. EPA issued a partial approval of Indiana's 2010 303(d) list and proposed the addition of a number of reaches it believes to be impaired for various metals to Indiana's list. IDEM had removed these impairments, which were originally identified in the draft 2010 303(d) list in response to public comments received prior to submittal of its finalized list to U.S. EPA.

On June 14, 2013, U.S. EPA published its partial approval and the proposed additions to Indiana's 303(d) list for a 30-day public comment period and reopened the comment period on September 13, 2013 to allow an additional 30 days for the public to comment.

On May 14, 2014, U.S. EPA issued its final decision to add one hundred thirty-nine (139) metals-related impairments to IDEM's 2010 303(d) list. More detailed information regarding U.S. EPA's final decision and the issues leading up to it can be found online at: http://www.in.gov/idem/nps/3889.htm.

The issues raised by U.S. EPA in response to IDEM's 2010 303(d) list have yet to be resolved. IDEM did not include the impairments U.S. EPA added to Indiana's 2010 303(d) list to the finalized 2012 303(d) list IDEM submitted to U.S. EPA for approval on December 28, 2012. Nor were they added to the finalized 2014 303(d) list IDEM submitted to U.S. EPA on September 25, 2015. Because each 303(d) list builds upon the list from the previous cycle, these impairments are likewise not included in the draft 2016 303(d) list published in this notice.

To date, IDEM has received no communication from U.S. EPA regarding approval of IDEM's finalized 303(d) lists for the 2012 and 2014 cycles. Nonetheless, IDEM continues to make progress in its water quality assessments and remains committed to moving forward in its reporting of results to the public, notwithstanding the unresolved issues associated with earlier 303(d) lists.

Applicable Federal Law

The 303(d) List of Impaired Waters is developed pursuant to Section 303(d) of the federal CWA. This notice serves as a solicitation for any additional water quality-related information that may be used to further develop and refine the 2014 303(d) list and satisfies the

federal Water Quality Planning and Management regulation in 40 CFR Part 130.

REQUEST FOR PUBLIC COMMENTS

Indianapolis, IN 46204-2251

At this time, IDEM solicits the following:

- (1) Water quality data or water quality-related information to support or refute the listing of a specific waterbody or to add a waterbody to the 303(d) list.
- (2) Comments and suggestions regarding the CALM.

Comments may be submitted in one of the following ways:

(3) By mail or common carrier to the following address:

LSA Document #16-XXX 2016 Draft 303(d) List of Impaired Waters Janet Pittman, Administrative Assistant Rules Development Branch Office of Legal Counsel Indiana Department of Environmental Management 100 North Senate Avenue, MC 65-46

- (4) By facsimile to (317) 233-5970. Please confirm the timely receipt of your faxed comments by calling the Rules Development Branch at (317) 232-8922.
- (5) By electronic mail to jpittman@idem.in.gov. To confirm timely delivery of your comments, please request a document receipt when you send the electronic mail. PLEASE NOTE: Electronic mail comments will NOT be considered part of the official written comment period unless they are sent to the address indicated in this notice.
- (6) Hand delivered to the receptionist on duty at the thirteenth floor reception desk, Office of Legal Counsel, Indiana Government Center North, 100 North Senate Avenue, Indianapolis, Indiana.

Regardless of the delivery method used, to properly identify each comment with the action it is intended to address, each comment document must clearly specify the LSA document number of the action on which you are commenting.

COMMENT PERIOD DEADLINE

All comments must be postmarked, faxed, or time stamped not later than [publication date plus 90 days]. Hand-delivered comments must be delivered to the appropriate office by 4:45 p.m. on the above-listed deadline date.

Additional information regarding this notice may be obtained from Jody Arthur, Watershed Assessment and Planning Branch, Office of Water Quality, (317) 308-3179 or (800) 451-6027 (in Indiana).

INDIANA'S 2016 CONSOLIDATED ASSESSMENT AND LISTING METHODOLOGY

For the development of the 2016 Draft 303(d) List of Impaired Waters, IDEM has followed, to the degree possible, the 305(b) and 303(d) reporting methods outlined in U.S. EPA "Guidance for 2004 Assessment, Listing and Reporting Requirements Pursuant to Sections 303(d), 305(b) and 314 of the Clean Water Act" (U.S. EPA, 2003) and the additional guidance

provided in U.S. EPA memorandums containing information concerning CWA Sections 303(d), 305(b), and 314 integrated reporting and listing decisions for the 2006, 2008, 2010, 2012, 2014 and 2016 cycles (U.S. EPA, 2005-2015).

The 303(d) list was developed using IDEM's 305(b) Assessment Database (ADB). Interpretation of the data and listing decisions take into account U.S. EPA's guidance and IDEM's current CALM.

One aspect of U.S. EPA's guidance calls for a comprehensive listing of all monitored or assessed waterbodies in the state based on the state's assessment and listing methodology. Each waterbody assessment unit (AU), which may consist of an entire waterbody or a segment of a larger waterbody, is to be placed in one or more of five categories depending on the degree to which it supports designated uses. U.S. EPA guidance encourages states to place a waterbody AU in additional categories as appropriate in order to more clearly illustrate where progress has been made in TMDL development and other restoration efforts. Therefore, waterbodies are assigned to one category for each of the following designated uses: aquatic life use, recreational use, fish consumption¹, and public water supply².

A detailed explanation of the five categories is provided in IDEM's CALM in Attachment 1. The following is a summary of the five categories:

- Category 1 The available data or information, or both, indicate that all designated uses are supported and no use is threatened.
- Category 2 The available data or information, or both, indicate the individual designated use is supported.
- Category 3 The available data or other information is insufficient to determine if the individual designated use is supported.
- Category 4 The available data or information, or both, indicate that the individual designated use is impaired or threatened but a TMDL is not required.
 - A. A TMDL for one or more pollutants has been completed and approved by U.S. EPA and is expected to result in attainment of all WQS applicable to the designated use.
 - B. Other pollution control requirements are reasonably expected to result in the attainment of all WQS applicable to the designated use in a reasonable period of time.
 - C. The impairment is not caused by a pollutant.
- Category 5 The available data or information, or both, indicate the individual designated use is impaired or threatened, and a TMDL is required.
 - A. The individual designated use is impaired or threatened by one or more pollutants and requires a TMDL.
 - B. The waterbody is impaired due to the presence of mercury or PCBs, or both, in

¹ Fish consumption is not a designated use in Indiana's WQS. IDEM assesses Indiana waters for fish consumption pursuant to current U.S. EPA policy and in keeping with CWA goals, which are reflected in Indiana's WQS (327 IAC 2-1-1.5 and 2-1.5-3.

² Applicable only to waters that serve as a routine or emergency source of water for a public water system.

the edible tissue of fish at concentrations exceeding Indiana's human health criteria for these contaminants.

The 303(d) List of Impaired Waters consists of all impairments listed in Category 5. This category includes waters where the WQS is not attained because the waterbody AU is impaired or threatened by one or more pollutant(s) for each of which a TMDL is required. It should be noted that U.S. EPA's most recent guidance does not change existing rules for listing and delisting waterbody impairments from Category 5. The existing regulations still require states, at the request of the U.S. EPA's Regional Administrator, to demonstrate good cause for not including waterbody impairments on the 303(d) list that were included on previous 303(d) lists (pursuant to 40 C.F.R. 130.7(b)(6)(iv)). In general, IDEM will consider delisting an impairment only if one of the following is true:

- New data indicate that WQS are now being met for the specific cause of impairment to the AU under consideration.
- The assessment or listing methodology, or both, has changed, and the AU would not be considered impaired in accordance with the new methodology.
- An error is discovered in the sampling, testing, or reporting of data that led to an inappropriate listing.
- IDEM determines that another program other than the TMDL program is bettersuited to address the water quality problem.
- IDEM determines that the water quality problem is not caused by a pollutant for which a TMDL can be developed.
- A TMDL has been approved by U.S. EPA for the impairment.

More detailed information on IDEM's rationale for delisting is provided in the CALM (Attachment 1).

Revisions to IDEM's Methodology for Assessments of Public Water Supply Use

IDEM's methods for determining support of the public water supply (previously referred to as the "Drinking Water Use") have changed very little since 2002 when IDEM published its first CALM. In 2015, IDEM convened an internal work group to review the current methodology and explore ways to improve the assessment of the quality of surface waters designated as source waters for public water supplies.

The result of this effort is a draft revised methodology for determining whether source waters are supporting their use as a public water supply (PWS). The draft revised methodology builds on the water quality criteria in Indiana's WQS and other benchmarks intended to protect the quality of source water prior to its withdrawal and treatment by drinking water facilities. These methods are draft and are presented in Attachment 2 of this notice to provide the opportunity for the public to comment on their potential use in future CWA 305(b)/303(d) assessment and listing decisions. The draft methods presented include the following information:

- The type of waterbodies to be assessed and the geographical extent to which the assessment will apply.
- The indicator(s) to be used in the assessment decision and the period of record during which water quality monitoring results and other information are considered

- representative for assessment purposes.³
- Minimum water quality data and other information required for assessment including the minimum number of monitoring results necessary for the decision and any sampling frequency or seasonality requirements, or both.
- The applicable water quality criteria or other benchmarks, or both, and the number of exceedances allowed.

IDEM encourages the public to review the draft methodology presented here and to provide comments during the public comment period stated in this notice.

IDEM currently hopes to incorporate these methods into the CALM and begin implementing them in assessments in the 2018 integrated reporting cycle. However, all public comments received during the public comment period will be reviewed and evaluated prior to any decision to do so. IDEM's 2016 CALM, which provides the current methods of assessment for PWS, is provided in Attachment 1 for the purposes of comparison between the current and draft methodologies for public water supply assessments.

Revisions to IDEM's Methods for Prioritizing TMDL Development

The CWA does not clearly define the timeline for TMDL development. However, IDEM works with U.S. EPA Region 5 every 303(d) listing cycle to determine IDEM's short term TMDL schedule, which identifies the number of TMDLs to be developed for the next cycle. IDEM usually submits this list along with the agency's long term TMDL development schedule to U.S. EPA with the Integrated Report each cycle. However, IDEM's negotiations with U.S. EPA regarding the short term TMDL schedule (the TMDLs to be developed for the 2018 cycle) is complete as of this notice and included in Attachment 3. While it is possible for this list to change somewhat depending on unanticipated factors that can impact IDEM's TMDL monitoring activities and/or development, it accurately reflects IDEM's current plans for TMDL development in the short term.

IDEM's long term schedule for TMDL development was developed in accordance with the methods described in IDEM's TMDL Program Priority Framework. This framework, which was developed in 2015, describes IDEM's process for implementing U.S. EPA's long term vision for assessment, restoration, and protection under the CWA Section 303(d) program.

U.S. EPA announced its long term vision in 2013 to improve implementation of the CWA 303(d) Program. In order to achieve the goals of its vision, U.S. EPA required states to develop a framework for prioritizing impaired waters for TMDL development.

IDEM's 303(d) TMDL Program Priority Framework describes IDEM's methods for prioritizing waters for TMDL planning and watershed restoration and includes the agency's long term TMDL development schedule, which identifies the watersheds in which TMDLs will be developed through the 2022 cycle. IDEM submitted the framework and its long term schedule to U.S. EPA on July 8, 2015, and U.S. EPA approved both on September 16, 2015.

More detailed information on IDEM's 303(d) TMDL Program Priority Framework and the long term schedule for TMDL development can be found in Attachment 3. The specific

Notice of Public Comment Period for Indiana's Draft 2016 303(d) List of Impaired Waters

6

³ IDEM considers any existing and readily available data received for the purposes of determining use support. Most assessments are based on data collected during the period of record, which always includes the most recent data available. Older data collected prior to the period of record is considered supplementary and can often provide additional insights into current water quality conditions.

waterbodies identified on IDEM's long term schedule, like those identified in IDEM's short term schedule, may change based on unanticipated circumstances. Although the specific waterbodies may change, IDEM will follow the methods described in its Program Priority Framework when prioritizing impaired waters for TMDL development to help ensure ongoing consistency with U.S. EPA's long term vision.

How Indiana's 303(d) List of Impaired Waters is Organized

IDEM maintains assessment information for all Indiana waters in its ADB for CWA 305(b) reporting and 303(d) listing purposes and to provide assessment information when requested by the public. Every lake, stream, or reach of stream in the ADB is assigned a unique assessment unit identification (AUID).

Generally, each lake or reservoir is considered one AU and is assigned a single AUID. For flowing waters, the sizes of AUs vary based on a number of factors such that a single AUID may represent an entire stream or only one reach of it. IDEM's methods for defining representative AUs are discussed in detail in the CALM.

On the 303(d) list, impairments are listed individually in order to achieve consistency in how U.S. EPA tracks TMDL development and to facilitate more effective planning by IDEM. Therefore, a single AU may appear on the 303(d) list for one or more impairments.

Revisions to Indiana's Reach Index for Mapping Impairments

IDEM defines the geographical extent and location of each AU within a given 12 or 14 digit hydrologic unit code (HUC) for mapping purposes through a process called reach indexing. Reach indexing uses software tools that work within geographical information systems (GIS) applications to delineate one or more AUs for a given waterbody and to "key" these AUs to the National Hydrography Dataset (NHD)⁴, which allows them to be mapped. This "key" is called the Reach Index. IDEM developed its first statewide Reach Index in 2002 to facilitate mapping of Indiana's 305(b) assessments and 303(d) listings in GIS applications and to incorporate this information into IDEM's ADB and U.S. EPA's national databases.

IDEM's original Reach Index was developed using the NHD at medium resolution (1:100,000 scale). When the NHD became available for Indiana in high resolution (1:24,000 scale), IDEM found that a significantly higher number of first and second order streams and appeared at this scale than were visible in its original Reach Index. These small streams and stream networks are an important component of the hydrology in their watersheds and can have significant effects on water quality in larger streams. Therefore, IDEM began the work to revise its Reach Index in 2008 to incorporate the high resolution NHD allowing still more accurate application of assessment data as well as a more comprehensive picture of water quality conditions throughout Indiana.

In early 2014, IDEM completed its high resolution indexing for the entire state of Indiana, and all of the resulting changes have been entered into the ADB. Indiana's high

Notice of Public Comment Period for Indiana's Draft 2016 303(d) List of Impaired Waters

7

⁴ The NHD is a database created by U.S. EPA and the United States Geological Survey that provides a comprehensive coverage of hydrographic data for the United States. It uniquely identifies and interconnects the stream segments that comprise the nation's surface water drainage system and contains information for other common surface waterbodies such as lakes, reservoirs, estuaries, and coastlines.

⁵ Stream order is a measure of the relative size of streams. Streams sizes range from the smallest "first-order" stream (for example, a small creek) to the largest or "twelfth-order" stream (for example, the Amazon River).

resolution Reach Index is being reviewed to identify and correct any errors and ensure consistency in the application of indexing decision rules that IDEM developed to govern how AUs are defined. An important part of this process is to review any previous assessment and listing information for all reindexed waters to ensure that information is correctly transferred to the new AUIDs resulting from their reindexing. This work is ongoing.

IDEM expects to complete its review of the high resolution Reach Index for the 2018 cycle, at which time IDEM will provide a full record of all segmentation changes to U.S. EPA to facilitate the tracking of information pertaining to the 303(d) list and TMDL development. In the meantime, IDEM will continue to use the 2014 Reach Index to support its CWA 305(b) assessments and 303(d) listing processes.

Once IDEM's review of its high resolution Reach Index is complete, future revisions of IDEM's Reach Index are expected to be limited and conducted only when needed to support National Pollutant Discharge Elimination System permit development or other IDEM OWQ program needs.

HOW IDEM DEVELOPED THE DRAFT 2016 303(D) LIST

Each 303(d) list builds upon the previous list. To develop the draft 2016 303(d) list in this notice, IDEM used as its basis the finalized 2014 303(d) list submitted to U.S. EPA in an addendum to its 2014 Integrated Water Quality Monitoring and Assessment Report (IR) on September 25, 2015. The tables in this notice identify all impairments removed from and added to Category 5 as well as those added to Category 4A based on the approval of TMDLs developed for them. Tables summarizing all changes made to date for the 2016 cycle are also provided in this notice.

IDEM's Use of External Data

Section 303(d) of the CWA requires that states consider all readily available data sources in the preparation of their 303(d) lists. On September 23, 2015, IDEM launched its External Data Framework (EDF) to provide a systematic, transparent, and voluntary means for external organizations to share the water quality data they collect with IDEM for potential use in its CWA assessment and listing processes.

While IDEM was developing its EDF, a number of organizations submitted their data sets in response to solicitations by IDEM. IDEM was able to complete its review of these data and found that the external data sets shown in Table 1 met the necessary data quality requirements for 305(b) and 303(d) assessment and listing processes that were in place at the time they were submitted. As a result of IDEM's continued development of EDF, these requirements have since been revised. It should be noted that the data sets received prior to completion of the EDF are not standardized in any way in terms of their format or the data quality documentation provided.

Rather than investing significant time in re-evaluating data sets that may no longer be representative of current conditions, IDEM will instead contact these early EDF participants and work with them directly to submit any more current data they might have through one of the three data submittal processes built into the EDF.

Table 1: Sources of External data sets determined by IDEM to meet the necessary data quality requirements as outlined in IDEM's Assessment Branch QAPP for 305(b) assessment purposes.

Source	Data Type(s)	
American Water Company	Water Chemistry Data	
City of Elkhart	Fish tissue and Biological Community Data	
City of Muncie	Water Chemistry and Biological Community Data	
City of South Bend	Bacteriological Data	
City of Valparaiso	Water Chemistry and Bacteriological Data	
Marion County Health Department	Water Chemistry and Bacteriological Data	

The time and resources required to review data sets from varied sources in various formats and with various levels of data quality documentation have long been significant barriers to the use of external data in the development of state 303(d) lists. IDEM has been working to remove these barriers through its EDF.

For the 2016 cycle, IDEM focused its limited staff resources on completing development of the EDF to facilitate broader solicitation and more efficient data quality review of external data going forward. As a result, the draft 2016 303(d) list was developed based on data collected almost exclusively by IDEM. While few external data sets were used to develop the list during this cycle, with active promotion of the EDF, along with its streamlined processes for data submittal and the technical assistance IDEM provides to participants, it is anticipated that the amount of water quality data readily available from external sources for CWA programs will increase in future cycles.

The public is invited to explore IDEM's EDF website and its Secondary Data Portal to learn more about the EDF and how to submit water quality data for potential use in the development of IDEM's 303(d) list for future cycles:

- IDEM Office of Water Quality's EDF website: http://in.gov/idem/cleanwater/2485.htm
- IDEM Office of Water Quality's Secondary Data Portal: http://www.hoosierriverwatch.com/portal/

The public is also encouraged to use this comment period as an opportunity to provide feedback to IDEM regarding the EDF. All comments received during the public comment period for the 2016 303(d) list will be reviewed and evaluated to identify potential improvements to the process or to suggest any changes in external data policy.

Waterbody Impairments Removed from Indiana's 303(d) List

Waterbody Impairments Removed from Category 5A as a Result of TMDL Development

Although its methods for prioritizing watersheds for TMDL development have changed, IDEM still employs a watershed approach that considers all the known impairments in a given watershed. Therefore, the resulting TMDL reports commonly include additional impairments identified in subsequent 303(d) lists and impairments newly identified as a result of the additional water quality monitoring conducted for TMDL development.

For the 2016 cycle, IDEM moved a total of twenty-two (22) impairments previously listed in Category 5 to Category 4A based on TMDL approvals. TMDLs were also approved for

an additional sixty-four (64) newly identified impairments. These impairments were found during assessment of data collected for TMDL development and have been added directly to Category 4A. Their addition to Category 4A does not change the number of impairments listed in Category 5. They are included in this notice in order to provide a full accounting of all impairments for which TMDLs have been approved during the 2016 cycle.

To facilitate public review, all impairments moved into Category 4A for the 2016 cycle (Figure 1) are identified in Attachment 4 and are keyed to the TMDL in which they are addressed. To date, IDEM has completed a total of 1,783 TMDLs for impairments to Indiana Waters (Figure 2). The TMDL reports for approved TMDLs, along with information on their development, can be found online at: http://www.in.gov/idem/nps/2347.htm.

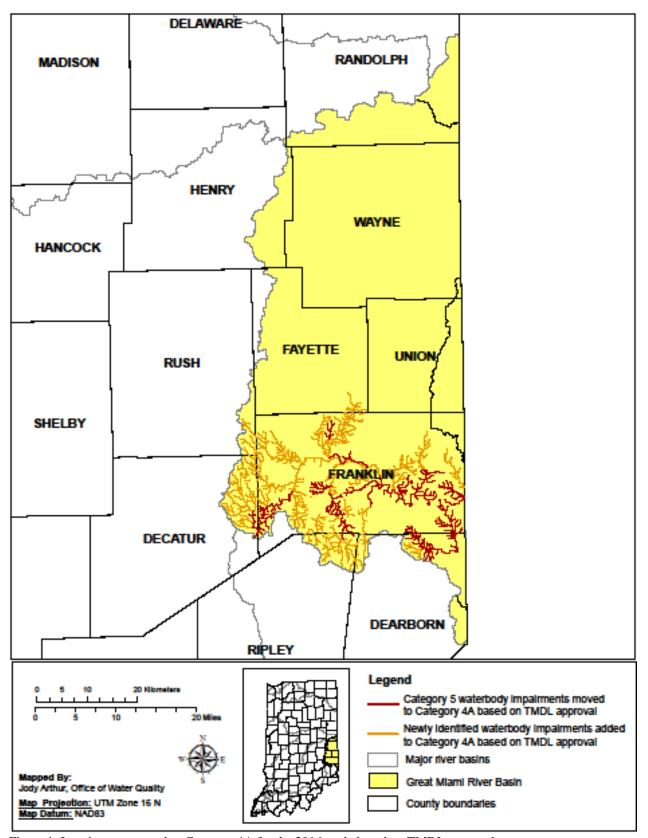


Figure 1: Impairments moved to Category 4A for the 2016 cycle based on TMDL approvals.

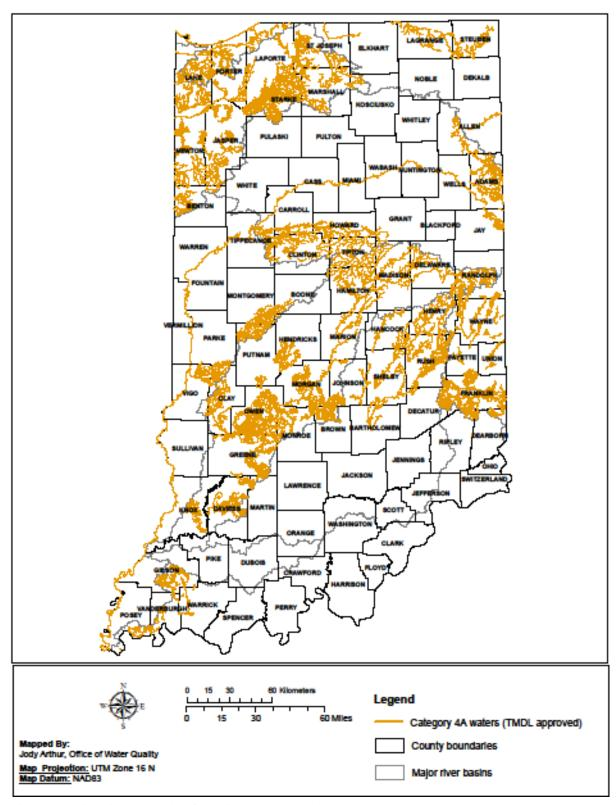


Figure 2: All impairments to date for which a TMDL has been approved (Category 4A waters).

Waterbody Impairments Removed from Category 5 Based on New or Revised Assessments Indicating that Applicable WQS Are Being Met

This section includes waterbody impairments removed from Category 5 based on more recent data or other information that have become available since IDEM's submittal of its finalized 2014 303(d) list on September 25, 2015. The waterbody impairments removed from Indiana's 303(d) list are located in the Patoka River basin, which was sampled by IDEM in 2012, the White River, East Fork basin sampled in 2013, and the Great Miami basin, which was sampled for TMDL development in 2014 (Figure 3).

As a result of these assessments, IDEM has found that WQS are now met for a total of twenty-three (23) previously identified impairments (Attachment 5). These impairments have been removed from Category 5A for the 2016 cycle.

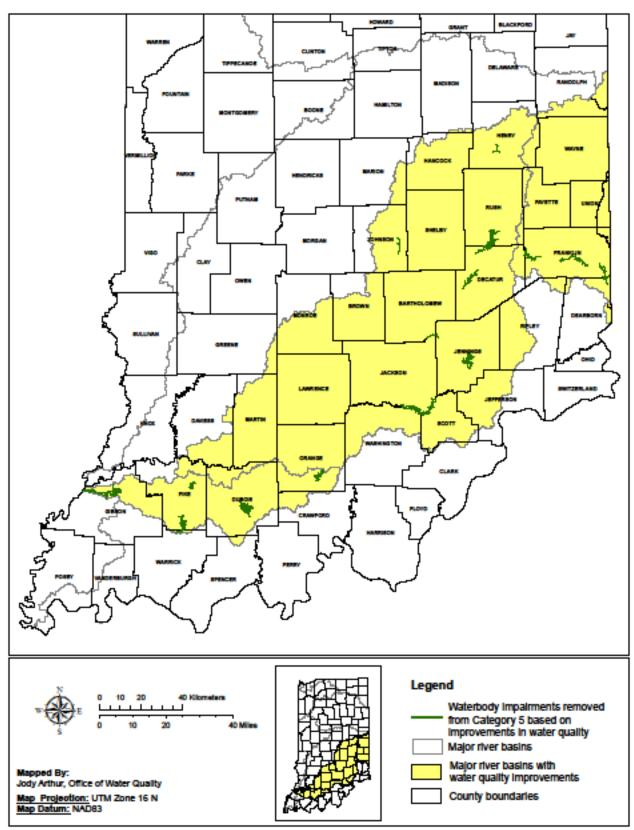


Figure 3: Waterbody impairments removed from Category 5 based on improvements in water quality.

Waterbody Impairments Removed from Category 5 Based on IDEM's Ongoing Review to Identify Errors and Omissions and to Ensure Consistency with Indiana's WQS

IDEM routinely reviews its 303(d) list for errors and omissions, and to ensure consistency with Indiana's WQS and the information IDEM maintains in its ADB. As of this notice, IDEM has not identified any additional impairments that should be removed from Category 5 for the 2016 cycle. However, this work is ongoing and may result in additional delistings prior to IDEM's submittal of its finalized 303(d) list in 2016.

Waterbody Impairments Added to Indiana's 303(d) List

Waterbody Impairments Added to Category 5 Based on New or Revised Assessments

This section includes waterbody impairments added to Category 5 based on more recent data or other information that have become available since IDEM's submittal of its finalized 2014 303(d) list on September 25, 2015.

For a lake or stream to be listed, IDEM must have sampling data representative of that waterbody, and the data collected must support 303(d) listing in accordance with IDEM's CALM.

The waterbody impairments added to the 303(d) list on the basis of new or revised assessments are located mostly in the Patoka River basin, which was sampled by IDEM in 2012, the White River, East Fork basin sampled in 2013, and the Great Miami basin, which was sampled for TMDL development in 2014. However, a few additional impairments were also identified in other areas of the state (Figure 4).

Based on these assessments, IDEM has added a total of one hundred nineteen (119) impairments to Category 5, which are shown in Figure 4 and identified in Attachment 6.

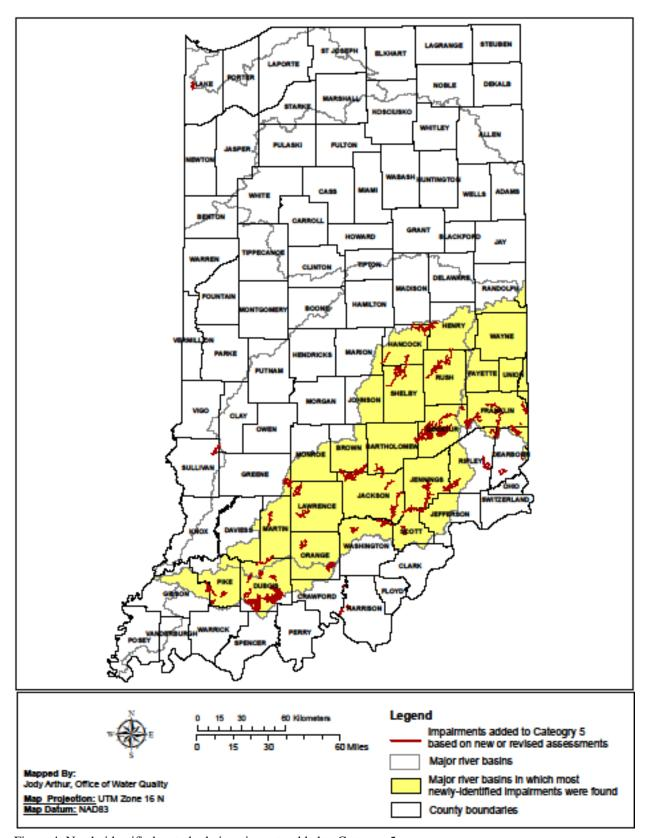


Figure 4: Newly identified waterbody impairments added to Category 5.

Waterbody Impairments Added to Category 5 Based on IDEM's Ongoing Review to Identify Errors and Omissions and to Ensure Consistency with Indiana's WOS

IDEM routinely reviews its 303(d) list for errors and omissions and to ensure consistency with Indiana's WQS and the information IDEM maintains in its ADB. As of this notice, IDEM has not identified any additional impairments that should be added to Category 5.

Summary of Changes to Indiana's 303(d) List for the 2016 Cycle

Table 2 summarizes the proposed removals from and additions to Indiana's 303(d) list and the impact of these changes on the total number of individual AUs listed in terms of waterbody types and their total size.

Table 3 provides a comparison of the 2014 and 2016 303(d) lists in terms of the total number of individual AUs listed, and because an individual AU may be listed for more than one impairment. Table 4 provides the total number of impairments listed.

Table 5 compares the type and number of impairments that appeared on IDEM's finalized 2014 303(d) list submitted on September 25, 2015 with the draft 2016 303(d) list included in this notice.

The combined changes made to date for the 2016 cycle result in a draft 303(d) List of Impaired Waters containing a total of three thousand six hundred fifty-eight (3,658) impairments. Figure 5 shows the location of all waters on Indiana's draft 2016 303(d) list. Figures 6-10 show the location of the following top five types of impairments of Indiana waters:

- E. coli. (Figure 6)
- Impaired Biotic Communities. (Figure 7)
- PCBs in Fish Tissue. (Figure 8)
- Dissolved Oxygen. (Figure 9)
- Nutrients and nutrient-related parameters⁶. (Figure 10)

Attachment 7 consists of all Category 5A and Category 5B impairments that together comprise the draft 2016 303(d) list of impaired waters for Indiana. The 303(d) list is a subset of Indiana's Consolidated List, which will be submitted to U.S. EPA with IDEM's 2016 IR.

Notice of Public Comment Period for Indiana's Draft 2016 303(d) List of Impaired Waters

⁶ For the purposes of providing a fuller picture of nutrient issues in Indiana, Figure 10 includes streams impaired for nutrients and lakes impaired for total phosphorus.

Table 2: Changes to Indiana's 303(d) List of Impaired Waters in terms of total number of AUs listed by waterbody type and their associated stream miles or lake acres.

Nature of Changes to the 2014 303(d) List Submitted to U.S. EPA on September 25, 2015	Number of Stream Assessment Units	Total Stream Miles	Number of Lake Assessment Units	Total Lake Acres
Waterbody Impairments Removed from Category 5				
Waterbody impairments moved from Category 5 to Category 4A based on TMDL development*	22	204	0	0
Waterbody impairments removed from Category 5 based on new or revised assessments indicating the applicable WQS are being met	19	325	0	0
Waterbody Impairments Added to Category 5				
Waterbody impairments added to Category 5 based on new or revised assessments	96	331	0	0

^{*}These numbers do not reflect the 62 unique waterbodies totaling 386 miles with impairments newly identified through the TMDL process and for which the TMDL has been completed. These waters were placed directly in Category 4A.

Table 3: Comparison of the finalized 2014 303(d) List of Impaired Waters Submitted to U.S. EPA on September 25, 2015 and the draft 2016 303(d) List of Impaired Waters in terms of the total number of individual AUs listed in terms of waterbody types and their total sizes.

303(d) List	Total Number of Assessment Units	Number of Stream Assessment Units	Total Stream Miles	Number of Lake Assessment Units	Total Lake Acres
Finalized 2014 303(d) List submitted to U.S. EPA on September 25, 2015	1,819	1,707	12,632	121	43,613*
Draft 2016 303(d) List	2,527	2,395	20,858	132	54,944*

^{*}For the purposes of accurate year-to-year comparisons, these totals do not include Lake Michigan (154,176 acres) which is currently impaired for PCBs and mercury in fish tissue.

Table 4: Changes to Indiana's 303(d) List of Impaired Waters in terms of the total number of impairments added to or removed from the finalized 2014 303(d) list submitted to U.S. EPA on September 25, 2015.

Total Number of Impairments on the 2014 303(d) List Submitted to U.S. EPA on September 25, 2015	3,584
Waterbody impairments moved from Category 5 to Category 4A based on TMDL development*	22
Waterbody impairments removed from Category 5 based on new or revised assessments indicating the applicable WQS are being met	23
DELISTINGS TOTAL	45
Waterbody impairments added to Category 5 based on new or revised assessments	119
ADDITIONS TOTAL	119
Total Number of Impairments on Draft 2016 303(d) List	3,658

^{*}This number does not include the 64 individual impairments identified through the TMDL process and for which the TMDL has been completed. These impairments were placed directly in Category 4A.

Table 5: Comparison of the 303(d) list submitted to U.S. EPA on September 25, 2015 and the draft 2016 303(d) list by the types of impairments list and sorted based on their relative prevalence.

Cause of Impairment	Number of Impairments on the 303(d) List Submitted to U.S. EPA on September 25, 2015	Number of Impairments on the Draft 2016 303(d) List
E. COLI	1,256	1,294
IMPAIRED BIOTIC COMMUNITIES	744	770
PCBs (FISH TISSUE)	651	651
DISSOLVED OXYGEN	298	305
NUTRIENTS	223	223
TOTAL MERCURY (FISH TISSUE)	70	70
DIOXIN (WATER)	69	69
PCBs (WATER)	69	69
TOTAL MERCURY (WATER)	62	62
PHOSPHORUS	50	50
PH	24	22
CHLORIDE	19	19
ALGAE	12	12
TASTE AND ODOR	12	12
AMMONIA	10	10
FREE CYANIDE	6	6
OIL AND GREASE	5	5
PESTICIDES	3	3
SULFATE	1	1
CADMIUM (DISSOLVED)	0	1
COPPER (DISSOLVED)	0	1
NICKEL (DISSOLVED)	0	1
ZINC (DISSOLVED)	0	2
Total	3,584	3,658

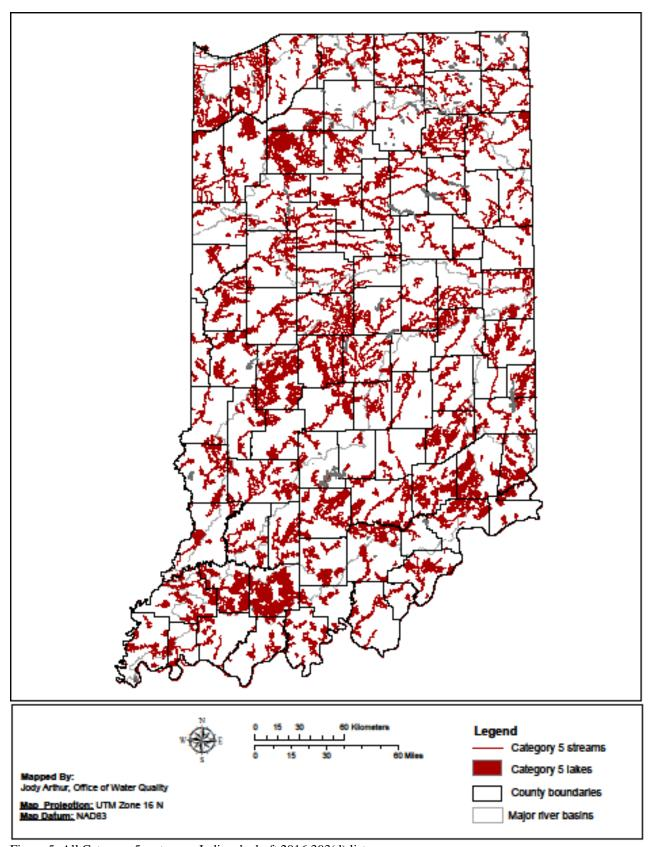


Figure 5: All Category 5 waters on Indiana's draft 2016 303(d) list.

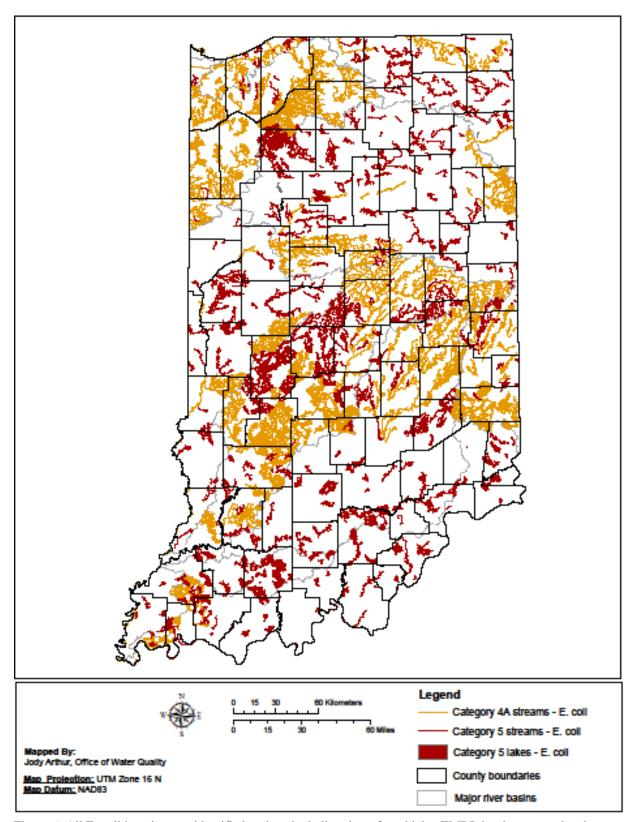


Figure 6: All E. coli impairments identified to date, including those for which a TMDL has been completed (Category 4A) and those on Indiana's draft 2016 303(d) list (Category 5).

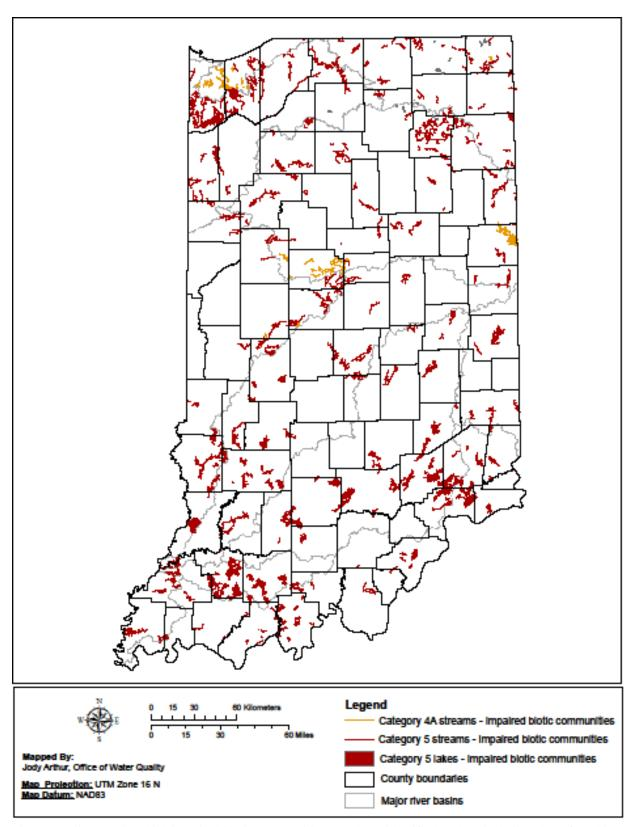


Figure 7: All waters in which impaired biotic communities have been identified to date, including those for which a TMDL has been completed (Category 4A) and those on Indiana's draft 2016 303(d) list (Category 5).

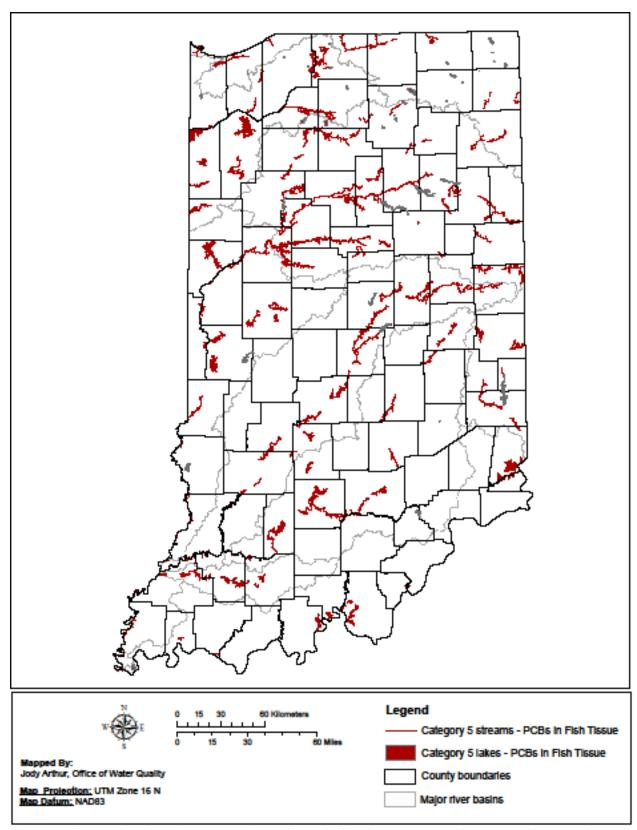


Figure 8: All waters in which high concentrations of PCBs in fish tissue have been found and which appear in Category 5B of Indiana's draft 2016 303(d) list.

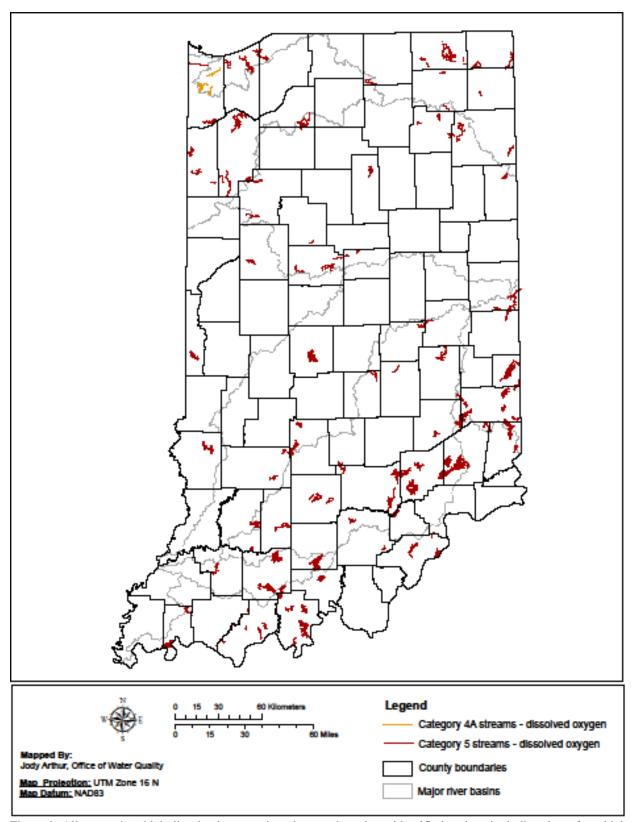


Figure 9: All waters in which dissolved oxygen impairments have been identified to date, including those for which a TMDL has been completed (Category 4A) and those on Indiana's draft 2016 303(d) list (Category 5).

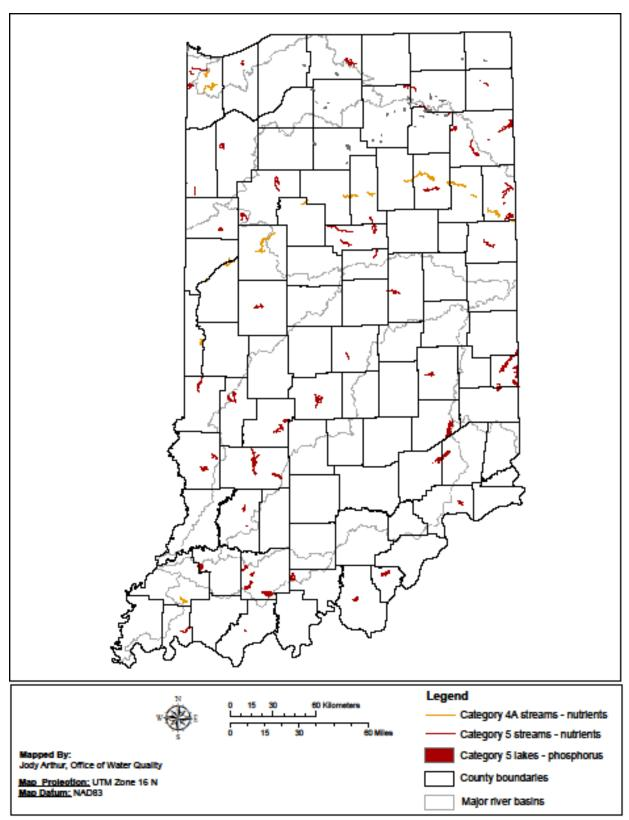


Figure 10: All waters in which stream impairments for nutrients and lake impairments for total phosphorus have been identified to date, including those for which a TMDL has been completed (Category 4A) and those on Indiana's draft 2016 303(d) list (Category 5).

MAP INFORMATION SOURCES

All information used to create the maps in this report was obtained from IDEM databases and Geographical Information Systems Libraries, and the State of Indiana Geographical Information Office.

REFERENCES CITED

Indiana Administrative Code (IAC): http://www.in.gov/legislative/iac/title327.html


- Indiana Department of Environmental Management (IDEM). 2004. Quality Assurance Project Plan for Indiana Surface Water Quality Monitoring and Total Maximum Daily Load (TMDL) Program. Office of Water Management, Assessment Branch, Environmental Toxicology and Chemistry Section. Indianapolis, IN.
- Indiana Department of Environmental Management (IDEM). 2005. *Indiana Water Quality Monitoring Strategy (draft)*. Office of Water Management, Assessment Branch. Indianapolis, IN. B-001-OWQ-A-00-06-0-R3.
- U. S. Environmental Protection Agency. 2003. *Guidance for 2004 Assessment, Listing and Reporting Requirements Pursuant to Sections 303(d) and 305(b) of the Clean Water Act, July 21, 2003*. Washington, D.C.: U.S. Environmental Protection Agency.
- U. S. Environmental Protection Agency. 2005. *Guidance for 2006 Assessment, Listing and Reporting Requirements Pursuant to Sections 303(d), 305(b) and 314 of the Clean Water Act, July 29, 2005.* Washington, D.C.: U.S. Environmental Protection Agency.
- U. S. Environmental Protection Agency. 2006. *Information Concerning 2008 Clean Water Act Sections 303(d), 305(b), and 314 Integrated Reporting and Listing Decisions*. Washington, D.C.: U.S. Environmental Protection Agency.
- U. S. Environmental Protection Agency. 2009. *Information Concerning 2010 Clean Water Act Sections 303(d), 305(b), and 314 Integrated Reporting and Listing Decisions*. Washington, D.C.: U.S. Environmental Protection Agency.
- U. S. Environmental Protection Agency. 2011. Information Concerning 2012 Clean Water Act Sections 303(d), 305(b), and 314 Integrated Reporting and Listing Decisions. March 21, 2011 Memorandum from U.S.EPA Office of Wetlands, Oceans and Watershed to U.S. EPA Regional Water Division Directors and Directors in U.S. EPA's Region 1 Office of Environmental Measurement and Evaluation, Region 2 Division of Environmental Science and Assessment, Region 7 Environmental Sciences Division, and Region 10 Office of Environmental Assessment. Washington, D.C.: U.S. Environmental Protection Agency.
- U. S. Environmental Protection Agency. 2013. *Information Concerning 2014 Clean Water Act Sections 303(d), 305(b), and 314 Integrated Reporting and Listing Decisions*. September 3, 2013 Memorandum from U.S.EPA Office of Wetlands, Oceans and Watershed to U.S. EPA Regional Water Division Directors and U.S. EPA Region 1 Office of Environmental Measurement and Evaluation. Washington, D.C.: U.S. Environmental Protection Agency.

U. S. Environmental Protection Agency. 2015. <i>Information Concerning 2016 Clean Water Act Sections 303(d), 305(b), and 314 Integrated Reporting and Listing Decisions.</i> August 13, 2015 Memorandum from U.S.EPA Office of Wetlands, Oceans and Watershed to U.S. EPA Regional Water Division Directors and U.S. EPA Region 1 Office of Environmental Measurement and Evaluation. Washington, D.C.: U.S. Environmental Protection Agency.

CONTACT INFORMATION

Marylou Poppa Renshaw
Chief – Watershed Assessment and Planning Branch
Indiana Department of Environmental Management
100 North Senate Avenue
MC65-44 SHADELAND
Indianapolis, IN 46204-2251
(317) 308-3235; or toll free (800) 451-6027
E-mail: mrenshaw@idem.IN.gov

Jody Arthur
Technical Environmental Specialist
Watershed Assessment and Planning Branch
Indiana Department of Environmental Management
100 North Senate Avenue
MC65-44 SHADELAND
Indianapolis, IN 46204-2251
(317) 308-3179; or toll free (800) 451-6027
Email: jarthur@idem.IN.gov



ATTACHMENT 1 INDIANA'S 2016 CONSOLIDATED ASSESSMENT AND LISTING METHODOLOGY (CALM)

Regulatory Background

Section 303(d) of the 1972 Federal Clean Water Act (CWA) requires each state to identify those waters that do not meet the state's water quality standards (WQS) for designated uses. For these impaired waters, states are required to establish total maximum daily loads (TMDLs) to meet the state's WQS. In addition, the U.S. EPA has released guidance recommending that states, territories, and authorized tribes submit an Integrated Water Quality Monitoring and Assessment Report (IR) that will satisfy the CWA requirements for both the Section 305(b) water quality report and Section 303(d) list of impaired waters. Indiana Department of Environmental Management (IDEM) has integrated this guidance into its Consolidated Assessment and Listing Methodology (CALM).

IDEM's Surface Water Quality Monitoring Strategy

IDEM has developed a water quality monitoring strategy (WQMS) to guide its surface water quality monitoring activities. The goals of the WQMS include the following:

- Conducting monitoring activities to provide the necessary water quality data to support multiple water quality management needs of the IDEM's CWA programs.
- Using the water quality data collected to more effectively implement CWA programs and evaluate their effectiveness in protecting and restoring Indiana waters.
- Providing water quality data and information to support other water quality management programs in partnership with external customers and stakeholders.

To achieve these goals, IDEM has divided the state into major water management basins and employs a nine-year rotating basin monitoring strategy that allows IDEM to focus its monitoring resources in a different basin each year. IDEM's 305(b) assessment and 303(d) listing processes also follow this rotating basin approach. This approach ensures that all basins in the state are assessed at least once every nine years (Figure 1) (IDEM, 2010).

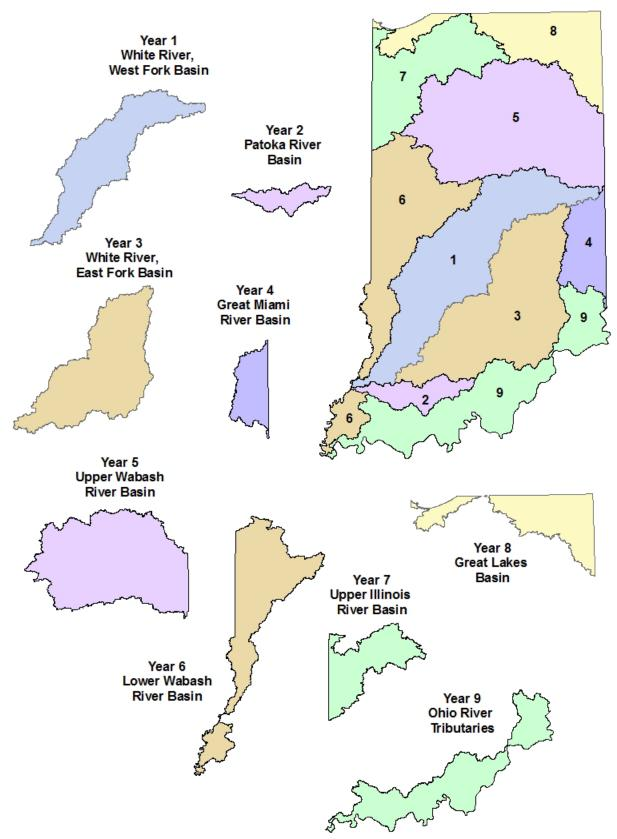


Figure 1: The nine major water management basins in Indiana as defined by IDEM to support the agency's rotating basin monitoring, assessment, reporting, and listing schedule.

Lakes and reservoirs in Indiana are monitored for IDEM by the Indiana Clean Lakes Program (CLP) administered by Indiana University's School of Public and Environmental Affairs. This monitoring does not follow the rotating basin due to the unequal distribution of lakes across the Indiana landscape. Using an approach similar to rotating basins, lakes throughout the state are divided into five regions that are defined in a way that maximizes monitoring resources.

The following monitoring programs provide water quality data in support of IDEM's CWA programs:

- Watershed Monitoring Program.
- Fixed Station Monitoring Program.
- E. coli Monitoring Program.
- Fish Community Monitoring Program.
- Fish Tissue Contaminant Monitoring Program.
- Macroinvertebrate Community Monitoring Program.
- Special Projects.
- Clean Lakes Program.

Designated Uses

The CWA provides the underpinning for Indiana's WQS, which are articulated in Title 327, Article 2 of the Indiana Administrative Code (IAC) and are designed to ensure that all waters of the state, unless specifically exempted, are safe for full body contact recreation and are protective of aquatic life, wildlife, and human health. These beneficial uses are described in the state's WQS as "designated" uses. IDEM monitors and assesses Indiana's surface waters to determine the extent to which they meet WQS and support their designated uses and to identify, where possible, the sources of impairment for those waters that do not support one or more of these uses.

Water Quality Assessment Methodology

Use support status is determined for each waterbody using the assessment guidelines provided in the U.S. EPA's documents regarding the 305(b) and 303(d) reporting methods outlined in the U.S. EPA "Guidance for 2004 Assessment, Listing and Reporting Requirements Pursuant to Sections 303(d), 305(b) and 314 of the Clean Water Act" (U.S. EPA, 2003), and the additional guidance provided in the U.S. EPA's memorandums containing information concerning CWA Sections 303(d), 305(b), and 314 integrated reporting and listing decisions for the 2006, 2008, 2010, 2012, and 2014 cycles (U.S. EPA, 2005-2013). Available results from the following six types of monitoring data listed below are integrated to provide an assessment for each stream waterbody for 305(b) reporting and 303(d) listing purposes:

- Physical or chemical water results.
- Fish community assessment.
- Benthic aquatic macroinvertebrate community assessments.
- Fish tissue and contaminant results.
- Habitat evaluation.
- E. coli monitoring results.

Waterbody Assessment Units

IDEM maintains its CWA Section 305(b) assessment and 303(d) listing information in the Assessment Database (ADB). Each waterbody assessment unit (AU) is assigned a unique identifier in the ADB to which all assessment information for that waterbody is associated. This identifier is referred to as the assessment unit identifier (AUID).

In general, each AUID corresponds to the watershed in which it is located as defined by the United States Geological Survey (USGS) hydrologic unit code (HUC) system, which is a hierarchical system that divides and then subdivides the United States into successively smaller geographic areas based on surface hydrologic features or drainages. Under this system, the average size of an 8-digit hydrologic unit area in Indiana, commonly known as a subbasin, is about 448,000 acres (700 square miles). The 12- and 14-digit hydrologic unit areas, or subwatersheds, within an 8-digit hydrologic unit area are much smaller. The 12- and 14-digit hydrologic unit areas in Indiana range in size from less than five acres (less than one hundredth of a square mile) to about 28,000 acres (almost 44 square miles).

The geographical extent and location of each AU within a given 12- or 14-digit HUC are defined for mapping purposes through a process called reach indexing. Reach indexing uses software tools that work with geographical information systems (GIS) applications to delineate for a waterbody one or more units of assessment and to "key" these AU (as defined by IDEM) to the National Hydrography Dataset (NHD)¹. This "key" is called the Reach Index. IDEM's Reach Index facilitates mapping of Indiana's 305(b) assessments and 303(d) listings in GIS applications, and then incorporates this information into IDEM's ADB and the U.S. EPA's national databases.

In these databases, Indiana lakes and reservoirs, including Lake Michigan, are assigned a single AUID with sizes reported in acres. Each lake in IDEM's ADB is presently associated with the 14-digit HUC in which it resides. As time allows, IDEM will begin associating lakes with their 12-digit HUC to better support IDEM's Nonpoint Source program, which has adopted this scale for watershed management planning and implementation purposes.

Indiana's Lake Michigan shoreline is divided into reaches and assigned an AUID in accordance with the 8-digit HUC in which each shoreline reach is located. The shoreline is measured and reported in miles.

With the exception of the Ohio River whose AUIDs are likewise associated with their 8-digit HUCs, rivers and streams in IDEM's ADB are also divided into reaches with each one assigned a unique AUID in accordance with the 12-digit HUC in which it is located. River and stream reaches are measured in miles. Their sizes vary widely, and a single AU may or may not represent the entire stream to which it is associated.

The size of stream AUs is determined in large part by the hydrology of a system. This is because the mechanisms of large streams and rivers are very different from those of small streams and tributary systems thereby making it logical to separate these into individual AUs. Other factors, such as the following, are also considered when deciding how to define a water

¹ The NHD is a database created by the U.S. EPA and the United States Geological Survey that provides a comprehensive coverage of hydrographic data for the United States. It uniquely identifies and interconnects the stream segments that comprise the nation's surface water drainage system and contains information for other common surface waterbodies such as lakes, reservoirs, estuaries, and coastlines.

quality AU:

- Varying land uses within a watershed are considered because rural development can have different impacts on a stream than urban areas. This, in turn, has different impacts on a stream segment than do forested areas.
- The presence and locations of any permitted wastewater discharge facilities are considered because the volume of their discharges can impact the hydrology of the receiving stream. The chemical makeup of their effluent can also impact water quality depending on the type of facility and whether the facility is operating efficiently.
- IDEM also considers any other known factors that might reasonably be expected to
 impact hydrology or water quality, or both, such as the presence of dams and
 wetlands, and whether the stream has been channelized.
- Aerial photography provides additional information about the presence and thickness
 of riparian buffers, the presence and spatial extent of rural development, and the
 types of land use practices in the watershed.

All of these factors can help determine where differences in water quality might be expected to result. Due to the potential impacts these factors can have on stream water quality, they are all evaluated together when determining whether and where segmentation should occur along the stream reach.

Water Quality Assessment Decisions

The designated uses outlined in Indiana's WQS and the narrative and numeric criteria to protect them provide the underpinning for IDEM's 305(b) assessment process and 303(d) listing decisions. Water quality assessments are made by compiling existing and readily available data from site-specific chemical (water, sediment, and fish tissue), physical (habitat and flow), biological (fish and macroinvertebrate communities), and bacteriological (*E. coli*) monitoring of Indiana's rivers, streams, and lakes and evaluating those data against Indiana's WQS. Waters identified as not meeting one or more of their designated uses are then placed on the Indiana's 303(d) List of Impaired Waters. IDEM's decision-making criteria are a combination of the narrative and numeric criteria stated in Indiana's WQS in IAC 327, Article 2. More detailed information regarding IDEM's WQS-based approach to evaluating fish tissue data and IDEM's use of site-specific water quality criteria in the 305(b) assessment process is also provided in later sections of this document.

Table 6: Minimum data requirements for CWA 305(b) assessments.

Parameter Type	Minimum Information Required for Assessment	Index Period
A	quatic Life Use Support – Rivers and Streams	
Toxicants	Minimum of three measurements	Most recent five consecutive years
Conventional Inorganics	Minimum of three measurements	Most recent five consecutive years
Nutrient Parameters	Minimum of three measurements and two or more of parameters must have been exceeded on same date in order to classify a waterbody as impaired.	Most recent five consecutive years
Benthic aquatic macroinvertebrate Index of Biotic Integrity (mIBI)	Minimum of one measurement, preferably with corresponding qualitative habitat use evaluation (QHEI) score*	Most recent five consecutive years

Parameter Type	Minimum Information Required for Assessment	Index Period
Fish community (IBI)	Minimum of one measurement, preferably with corresponding qualitative habitat use evaluation (QHEI) score*	Most recent five consecutive years
*The Qualitative Habitat Evaluation Index (QHEI) is not required to determine aquatic life use support but is used, when available, in conjunction with macroinvertebrate community scores (mIBI) or fish community scores (IBI), or both, to evaluate the role that habitat plays in waterbodies where impaired biotic communities (IBC) have been		

both, to evaluate the role that habitat plays in waterbodies where impaired biotic communities (IBC) have been identified.

identified.			
Aquatic Life Use Support – Lakes and Reservoirs			
Indiana Dept. of Natural Resources (IDNR) surveys of the status of sport fish communities in lakes	No minimum sample requirement. Assessments are revised with most recent plans published by IDNR.		
IDNR Trout Stocking Plans	No minimum sample requirement. Assessments are revised plans published by IDNR.	with most recent	
IDNR information on pH levels in lakes and reservoirs	No minimum sample requirement. Assessments based on na communication from IDNR staff.	rrative reports and	
Temperature	No minimum sample requirement. Assessments for lake tempregular part of IDEM's assessment process. All data are reviewavailable and adequacy of the data set as a whole is determined basis.	ewed when readily	
F	sh Consumption Use Support (Human Health)		
PCBs in Fish Tissue	One actual concentration value for the site for a single species and size class	Most recent 12 consecutive years	
Mercury in Fish Tissue	One trophic level weighted arithmetic mean concentration value calculated on all samples from the site from a single sampling event	Most recent 12 consecutive years	
Recro	eational Use Support (Human Health) – All Waters		
Bacteria (E. coli)	Minimum of ten grab samples or one geometric mean result calculated from five equally-spaced samples over thirty days.	Most recent five consecutive years	
Recreation	onal Use Support (Aesthetics) – Lakes and Reservoirs		
Natural Lakes and Reservoirs	Natural Lakes and Reservoirs Minimum of three total phosphorus results with corresponding Chlorophyll a results collected over three years (consecutive or nonconsecutive). All readily available data for a given lake that meets IDEM's data quality requirements are evaluated for potential use in assessments.		
Dri	nking Water Use Support – Rivers and Streams		
Toxicants	Minimum of three measurements collected within the same year at least one month apart.	Most recent five consecutive years	
Conventional Inorganics	Minimum of three measurements collected within the same year at least one month apart.	Most recent five consecutive years	
Drinking Water Use Support – Lakes and Reservoirs			
Applications for permits to apply algaecides	One permit application.	Most recent five consecutive years	
No minimum sample requirement. Weight of evidence approach is used. An assessment of impairment typically requires numerous public complaints regarding taste and odor such that water utility must employ additional treatment to remedy the problem.		complaints	

Chemical data for toxicants [dissolved metals, polynuclear aromatic hydrocarbons

(PAHs), pesticides, ammonia, and free cyanide], conventional water chemistry parameters (dissolved oxygen, pH, temperature, and anions), and bacteria (E. coli) were evaluated for compliance with Indiana's WQS found at 327 IAC 2-1-6 and 327 IAC 2-1.5-8. U.S. EPA 305(b) guidelines were applied to chemical and biological data as indicated in Guidelines for Preparation of the State Water Quality Assessments (305(b) Reports) and Electronic Updates: Supplement (U.S. EPA, 1997).

Table 6 shows the minimum data required for 305(b) assessments. For each AU with sufficient data to make one or more designated use assessments, IDEM applies the 305(b) assessment process described in Table 7. Assessment data are integrated for the purposes of making water quality assessments, meaning that all data for a given waterbody are considered together. In accordance with U.S. EPA policy, IDEM generally treats each type of data as independently applicable.

Table 7: Water quality assessment methodology for determining designated use support for all waters except the Ohio River.

	Aquatic Life Use Support - Rivers ar	nd Streams
Toxicants	Dissolved metals, pesticides, polynuclear aromatic hydrocarbons (PAHs), free cyanide, and ammonia were evaluated on a site-by-site basis and judged according to the magnitude of the exceedance(s) of Indiana's WQS and the number of times the exceedance(s) occurred. For any one pollutant (grab or composite samples), the following assessment criteria are applied to data sets consisting of three or more measurements.	
	Fully Supporting	Not Supporting
	No more than one exceedance of the acute or chronic criteria for aquatic life within a three year period ² .	More than one exceedance of the acute or chronic criteria for aquatic life within a three year period.
	Dissolved oxygen, pH, sulfates, and chlorides were evaluated for the exceedanc of Indiana's WQS. For any one pollutant, the following assessment criteria are a to data sets consisting of three or more measurements.	
Conventional inorganics	Fully Supporting	Not Supporting
		Criteria are exceeded in >10% of measurements.

² For Indiana waters within the Great Lakes Basin, acute aquatic criteria refer to the "criterion maximum concentration (CMC) identified in 327 IAC 2-1.5, and the chronic aquatic criteria refers to the criterion continuous concentration (CCC) also described therein. For downstate waters (those located outside of the Great Lakes Basin, the acute aquatic criteria refer to the "AAC" values shown in 327 IAC 2-1 and the chronic aquatic criteria are shown as the "CAC" values.

Nutrient conditions were evaluated on a site-by-site basis using the benchmarks described below. In most cases, two or more of these conditions must be met on the same date in order to classify a waterbody as impaired. This methodology assumes a minimum of three sampling events: Total Phosphorus -- One or more measurements >0.3 mg/L Nitrogen (measured as NO3 + NO2) - One or more measurements >10.0 **Nutrients** Dissolved Oxygen (DO) - One or more measurements below the water quality standard of 4.0 mg/l or measurements that are consistently at/close to the standard, in the range of 4.0-5.0 mg/L or values >12.0 mg/L pH measurements - One or more measurements above the water quality standard of 9.0 or measurements that are consistently at/close to the standard, in the range of 8.7-9.0 Algal Conditions -- Algae are described as "excessive" based on field observations by IDEM scientists. Benthic aquatic **Not Supporting Fully Supporting** macroinvertebrate Index of Biotic Integrity (mIBI) mIBI <36 mIBI ≥36 Scores (Range of possible scores is 12-60) Fish community (IBI) Scores (Range of possible IBI ≥36 IBI <36 scores is 0-60) The Qualitative Habitat Evaluation Index (QHEI) is not used to determine aquatic lifeuse support. Rather, the QHEI is an index designed to evaluate the lotic habitat quality important to aquatic communities and is used in conjunction with mIBI or IBI data, or both, to evaluate the role that habitat plays in waterbodies where impaired biotic communities (IBC) have been identified. QHEI scores are calculated using six metrics: Qualitative habitat use substrate, instream cover, channel morphology, riparian zone, pool/riffle quality, and evaluation (QHEI) (Range gradient. of possible scores is 0-100) A higher QHEI score represents a more diverse habitat for colonization of aquatic organisms. IDEM has determined that a QHEI total score of <51 indicates poor habitat. For streams where the macroinvertebrate community (mIBI or mHab) or fish community (IBI) scores indicate IBC, QHEI scores are evaluated to determine if habitat is the primary stressor on the aquatic communities, or if there may be other stressors/pollutants causing the IBC. Aquatic Life Use Support – Lakes and Reservoirs Indiana Department of **Fully Supporting Not Supporting** Natural Resources surveys Native Cisco population is gone or lake of the status of sport fish Supports cold water fishery, including unable to support stocked trout and lake communities in lakes and native Cisco and stocked trout, or both. attributes, or both, appear to contribute to information on trout warm water fishery condition. stocking. Lakes in which thermal modifications have caused an adverse effect on aquatic life Temperature and pH and lakes that do not meet Indiana's WQS for pH have been assessed as not

Fish Consumption Use Support (Human Health) - All Waters

supporting of aquatic life use.

Available fish tissue data for the most recent 12 years of data collection are evaluated. Only waters for which sufficient fish tissue data were available were assessed for fish consumption. All results from sampling locations considered representative of a given assessment unit (lake or reservoir; stream or stream reach) must be below the benchmarks for mercury and PCBs in order to be assessed as fully-supporting. For mercury, all waters with a trophic level weighted arithmetic mean result (calculated with all the samples collected during the same sampling event) that exceeds the applicable benchmark are classified as impaired. For PCBs, all waters with a single sample result for a given species exceeding the applicable benchmark are classified as impaired.

	Fully Supporting	Not Supporting
Mercury in Fish Tissue	Trophic level weighted arithmetic mean concentration values for all sampling events are <0.3 mg/kg wet weight	Trophic level weighted arithmetic mean concentration values for one or more sampling events are >0.3 mg/kg wet weight
	Fully Supporting	Not Supporting
PCBs in Fish Tissue	Actual concentration values for all samples are <0.02 mg/kg wet weight	Actual concentration values for oneor more samples are >0.02 mg/kg wet weight

Recreational Use Support (Human Health) - All Waters

IDEM has two different methods for determining recreational use support, depending on the type of data set being used in making the assessment. For data sets consisting of five equally-spaced samples over a 30-day period, IDEM applies two tests, both of which are based on the U.S. EPA's Ambient Water Quality Criteria for Bacteria - 1986 (U.S. EPA, 1986), which provides the foundation for Indiana's WQS for recreational use. For data sets with 10 or more grab samples but without the five samples equally-spaced over the 30 days required to calculate a geometric mean, the 10% rule is applied. When both types of data sets are available, the assessment decision is based on the data set consisting of five samples, equally-spaced over a 30-day period.

Bacteria (E. coli): at least	Fully Supporting	Not Supporting
five equally-spaced samples over 30days. (cfu = colony forming units)	Geometric mean does not exceed 125 cfu/100mL	Geometric mean exceeds 125 cfu/100mL.
Bacteria (E. <i>coli</i>): grab samples (cfu = colony forming units)	Not more than 10% of measurements are >576 cfu/100ml (for waters infrequently used for full body contact) or 235 cfu/100mL (for bathing beaches) ³ . And Not more than one sample is >2,400 cfu/100mL.	More than 10% of samples are >576 cfu/100mL or more than one sample is >2,400 cfu/100mL.

Drinking Water Use Support – Rivers and Streams

River and stream segments are designated for drinking water uses if a community water supply has a drinking water intake somewhere along the segment. When IDEM has data for a segment with a drinking water intake, those data are compared to the applicable ambient water quality criteria in Indiana's WQS to determine if the drinking water use is met. The appropriate water quality criteria are applied for specific substances identified in the WQS. Information regarding non-naturally occurring taste and odor-producing substances not specifically identified in the WQS are reviewed within the context of a water treatment facility's ability to meet Indiana's drinking WQS using conventional treatment.

	Dissolved metals, pesticides, PCBs, and free cyanide were evaluated on a site by site basis and judged according to magnitude of the exceedance(s) of Indiana's WQS for point-of-water intake and the number of times exceedance(s) occurred. For any one pollutant (grab or composite samples), the following assessment criteria are applied.	
Toxicants	Fully Supporting	Not Supporting
	acute or chronic criteria for human health	More than one exceedance of the acute or chronic criteria for human health within a three year period.

Notice of Public Comment Period for Indiana's Draft 2016 303(d) List of Impaired Waters: Attachment 1

³ The value of 576 cfu/100mL comes from U.S. EPA's Ambient Water Quality Criteria for Bacteria - 1986 (U.S. EPA, 1986) and represents the single sample maximum applicable to waters infrequently used for full body recreation. For data collected from bathing beaches, the single day maximum value of 235 cfu/100mL is applied.

		W. 11 11 11 11 11 11 11 11 11 11 11 11 11
Conventional inorganics	Total dissolved solids, specific conductance, sulfate, chloride, nitrite-N and nitrogen (measured as NO ₃ + NO ₂) were evaluated for the exceedance(s) of Indiana's WQS for point-of-water intake and the number of times the exceedance(s) occurred. For any single pollutant (grab or composite samples), the following assessment criteria are applied to data sets consisting of three or more measurements.	
Conventional morganico	Fully Supporting	Not Supporting
	Not more than one exceedance of the acute or chronic criteria for human health within a three year period.	More than one exceedance of the acute or chronic criteria for human health within a three year period.
Rec	reational Use Support (Aesthetics) – Lal	kes and Reservoirs
	Fully Supporting	Not Supporting
		Less than 10% of all TP values are >54 ug/L but their associated Chlorophyll a values are >20 ug/L, and the TSI score for the lake indicates eutrophic (32-46) or hypereutrophic (>47) conditions
		Or
Natural Lakes	Not more than 10% of all TP values >54 ug/L and their associated Chlorophyll <i>a</i> values are <20 ug/L	More than 10% of all TP values are >54 ug/L with associated Chlorophyll <i>a</i> values <4 ug/L, but the TSI score for the lake indicates eutrophic (32-46) or hypereutrophic (>47) conditions
		Or
		More than 10% of all TP values are >54 ug/L with associated Chlorophyll a values >4 ug/L
	Fully Supporting	Not Supporting
		Less than 10% of all TP values are >51 ug/L but their associated Chlorophyll <i>a</i> values are >25 ug/L and the TSI score for the lake indicates eutrophic (32-46) or hypereutrophic (>47) conditions
		Or
Reservoirs	Not more than 10% of all TP values >51 ug/L and their associated Chlorophyll a values are <25 ug/L	More than 10% of all TP values are >51 ug/L with associated Chlorophyll <i>a</i> values <2ug/L, but the TSI score for the lake indicates eutrophic (32-46) or hypereutrophic (>47) conditions
		Or
		More than 10% of all TP values are >51 ug/L with associated Chlorophyll <i>a</i> values >2 ug/L
	Drinking Water Use Support – Lakes a	nd Reservoirs
	Fully Supporting	Not Supporting
Taste and odor-producing substances	Taste and odor substances not present in quantities sufficient to interfere with production of drinking water by conventional treatment	Taste and odor substances present in quantities requiring additional treatment by the public water supply to prevent taste and odor problems

Information on the application of pesticides to surface drinking water reservoirs	Reservoirs or lakes that serve as source water for public water supplies that received pesticide (algaecide) application permits for algae were classified as not supporting because additional treatment by the public water supply was required to prevent taste and odor problems.
	Other Assessments – Lakes and Reservoirs
Indiana Trophic State Index (TSI)	Nutrients, ammonia, dissolved oxygen, light transmission and light penetration in the water column turbidity, and algae growth were used to determine TSI scores. Trophic scores were used to classify lakes according to their trophic state. Lake trends were also assessed for lakes with two or more trophic scores if at least one of the scores was less than five years old. Trophic scores and lake trends are not used to determine use support status. These assessments are conducted to fulfill Clean Water Act Section 314 reporting requirements for publicly owned lakes and reservoirs.

IDEM's Use of Site-Specific Criteria

Indiana's WQS contain provisions for the calculation of site-specific criteria (SSC) for the protection of aquatic life and human health in order to provide:

- (1) An additional level of protection; or
- (2) Less stringent criteria in cases where it can be shown that site-specific conditions indicate the criterion contained in Indiana's WQS for the pollutant in question is unnecessarily stringent⁴.

SSC are typically developed for the NPDES program on a case-by-case basis to ensure that the specific pollutant or pollutants contained in a permitted discharge do not impair aquatic life or human health use support.

The SSC expressed in Indiana's WQS apply only to the stream or stream reach and the pollutant for which they were calculated. Until now, IDEM has been generally unable to apply SSC in its assessment processes because of the way assessment units are defined. Few SSC are broadly applicable to the basin in which they are located. Therefore, in order to apply SSC, the AU must match the reach to which the criterion applies both in terms of its location and length.

In most cases, the AU as a whole is larger than the reach to which the SSC applies. Therefore, applying a site-specific criterion to the entire AU would result in the criterion being used to assess the water quality condition for the entire waterbody as opposed to the specific reach to which it applies. In the past, IDEM's policy in these cases has been to give precedence to the ambient water quality criterion expressed in the state's WQS.

IDEM has the necessary internal processes in place to make the changes in segmentation that are needed to more accurately apply SSC. Such changes require close coordination between IDEM's NPDES, WQS, and 305(b) and 303(d) programs. Given the scientific and regulatory complexities involved, changes in segmentation for these reasons are rare and must necessarily be considered on a case-by-case basis.

Ohio River Assessments

IDEM collaborates with the Ohio River Valley Water Sanitation Commission (ORSANCO) to conduct water quality assessments of the Ohio River reaches that border

⁴ The procedures used to calculate SSC are provided in 327 IAC 2-1.5-16 for waters within the Great Lakes Basin and 327 IAC 2-1-8.9 for non-Great Lakes Basin ("downstate") waters.

Indiana. ORSANCO is an interstate water pollution control agency for the Ohio River established through a compact agreement between member states and approved by Congress in 1948. The compact can be found online at: http://www.orsanco.org/orsanco-compact. Under the terms of this agreement, member states cooperate in the control of water pollution in the Ohio River Basin.

ORSANCO monitors the Ohio River on behalf of the compact states under CWA Section 305(b) and produces a water quality assessment report of its water quality condition every two years. Although this report identifies water quality issues on the Ohio River, ORSANCO, unlike its compact states, is not required to develop a 303(d) List of Impaired Waters. Identifying Ohio River impairments on a 303(d) list for the purposes of TMDL development is the responsibility of each compact state.

ORSANCO actively works with compact states to review its 305(b) assessment methodologies and revise them as needed. Every two years, ORSANCO prepares a description of the proposed assessment methodology for review by the 305(b) Work Group, which is made up of the state agency personnel responsible for preparing the Integrated Reports in each state and one or more U.S. EPA representatives responsible for reviewing state reports. At this time, provisional assessments based on proposed methods are also presented to the 305(b) workgroup for discussion. ORSANCO works with the 305(b) Work Group to achieve a consensus regarding its assessment methods and water quality assessments based on them. After ORSANCO's methodology and preliminary assessments are approved by the 305(b) Work Group, ORSANCO then presents them to its Technical Committee for final approval.

It is important to note that ORSANCO's assessment and reporting timeline does not correspond with IDEM's publication of its draft 303(d) list for public review and comment. ORSANCO's assessment methodology and its preliminary assessments for each cycle are always completed prior to or during IDEM's development of its draft 303(d) list for that cycle. However, they are considered provisional until presented to ORSANCO's Technical committee for approval, which usually occurs after IDEM has published its draft 303(d) list for public comment.

In order to provide the public with the most current assessment information available for the Ohio River, IDEM includes ORSANCO's preliminary assessments and the methods upon which they are based in Indiana's draft 303(d) list and the CALM published each cycle. It should be understood, however, that ORSANCO's assessment methods as described in the CALM, along with any new Ohio River impairments added to or previously identified and removed from Indiana's draft 303(d) list, are provisional and may change based on approval of ORSANCO's Technical Committee.

ORSANCO's role in completing Ohio River use attainment assessments and developing a biennial report on Ohio River water quality conditions is primarily to facilitate interstate consistency in CWA 305(b) assessments and how impairments are identified on the compact states' 303(d) lists for the purposes of TMDL development. However, such consistency is not always possible given the differences in the compact states' WQS and their CWA Sections 305(b) and 303(d) assessment and listing methodologies. Given these differences, the compact states are not obligated to incorporate any or all of ORSANCO's water quality assessments into their own reports. Specifically, U.S. EPA guidance states that "data and information in an interstate commission 305(b) report should be considered by the states as one source of readily available data and information when they prepare their Integrated Report and make decisions on

segments to be placed in Category 5; however, data in a 305(b) Interstate Commission Report should not be automatically entered in a state Integrated Report or 303(d) list without consideration by the state about whether such inclusion is appropriate." (U.S. EPA, 2005)

Appendix A contains a comparison of the relative stringencies of applicable criteria in ORSANCO's Pollution Control Standards (PCS) and Indiana's WQS, and the different ways in which these criteria are used to determine the degree to which the Ohio River supports aquatic life use, recreational use, and fish consumption. In order to achieve consistency with other compact states, IDEM generally defers to ORSANCO's methods for evaluating the available data for assessment purposes. And, where there are not significant differences between ORSANCO's criteria and those expressed in Indiana's WQS, IDEM incorporates ORSANCO's assessments directly into its Integrated Report and 303(d) list, applying them to the corresponding reaches defined in IDEM's ADB. However, in cases where the water quality criteria ORSANCO uses are less stringent than the water quality criteria expressed in Indiana's WQS, its methods for applying them are significantly inconsistent with IDEM's assessment methodology, or both situations exist, ORSANCO's data are evaluated against IDEM's assessment methodology. The results are then compared to Indiana's WQS to make the assessment. IDEM's methods for applying ORSANCO's assessments, data, or both for the purposes of Integrated Reporting are described below and summarized in Table 8.

Aquatic Life Use Assessments for the Ohio River

ORSANCO uses both water chemistry results and biological monitoring results to determine the degree to which the Ohio River supports aquatic life. ORSANCO's fish community assessments of the Ohio River use the Ohio River Fish Index (ORFIn), which was developed based on the nationally-used Index of Biotic Integrity (IBI) designed to assess smaller streams. The ORFIn has been customized to assess the Ohio River with expected values developed for the different habitats found in this large river system. The ORFIn combines various attributes of the fish community to give a score to the river based on its biology. The total score is compared to an expected score, which varies depending on the habitat type and location. IDEM defers to ORSANCO's assessments based on biological data. IDEM also defers to ORSANCO's approach to evaluating water chemistry data. However, assessments may differ somewhat depending on the parameter in question and whether ORSANCO's or Indiana's criterion is more stringent (CALM Appendix A).

Recreational Use Assessments for the Ohio River

Indiana's E. *coli* criteria are slightly more stringent than ORSANCO's. However, Indiana's WQS allow the following two exceptions to the criteria:

(1) In cases where there are at least ten (10) samples at a given site, up to 10% of the results may exceed the single sample maximum criterion if the exceedances are incidental and attributable solely to the discharge of treated wastewater from a wastewater treatment and the geometric mean criterion is met⁵.

⁵ Relevant sections of the Indiana's water quality standards include 327 IAC 2-1.5-8(e)(3)(b) for waters within the Great Lakes basin and 327 IAC 2-1-6(d)(3), which applies to downstate waters.

(2) For waters with a combined sewer overflow (CSO) limited use designation, the recreational criteria are suspended for up to four (4) days following the end of an overflow discharge⁶.

Unlike Indiana's WQS, ORSANCO's criteria do not allow exceptions for E. *coli* exceedances. This, combined with the fact that ORSANCO also directly applies its single sample maximum criterion to individual results, makes ORSANCO's recreational use assessments more stringent than Indiana's by virtue of its assessment methodology. Indiana therefore defers to ORSANCO's assessments of recreational use support for the Ohio River.

Fish Consumption Assessments for the Ohio River

In addition to assessments of aquatic life use support and recreational use support, ORSANCO also makes assessments to determine the degree to which the Ohio River supports fish consumption. In applying these assessments to Indiana reaches of the Ohio River, IDEM emphasizes that this information is not intended to be a public health advisory. IDEM recommends that the public refer either to the most current Indiana Fish Consumption Advisory (FCA), contact the Indiana State Department of Health (ISDH), or consult both, with any specific questions or concerns regarding the health risks associated with consuming fish caught from the Ohio River. Important differences between fish consumption use impairments identified as a result of these assessments, and the health advisories provided in the FCA are discussed in more detail in the section describing Indiana's assessment methodology for fish consumption for other Indiana waters and Lake Michigan.

ORSANCO uses both fish tissue data and water sample results to make its fish consumption use assessments, and its methods for evaluating the data differ somewhat from IDEM's methods for similar assessments on other Indiana waters. Unlike ORSANCO's methodology, IDEM's assessment methodology relies on fish tissue data only and requires only one exceedance of the applicable criterion to assess impairment. IDEM's methods are intended to result in a more conservative estimate of conditions in smaller rivers and streams for which there are commonly less available data.

In contrast, the Ohio River is a large and complex river system. The data provided for the assessment of fish consumption use support by ORSANCO monitoring programs result in a far more robust data set than those available for similar assessments of other Indiana waters. IDEM's collaboration with ORSANCO allows IDEM to focus its monitoring resources on other waters. As a result, IDEM's monitoring on the Ohio River is comparatively quite limited.

For most of the Ohio River, IDEM defers to ORSANCO's assessment methodology for fish consumption use support. Results for methylmercury and PCBs in fish tissue are reviewed independently of ORSANCO results using the same methods applied to other waters in the state for those reaches where IDEM has sampled for fish tissue. Where IDEM's assessment for a given reach differs from ORSANCO's assessment, IDEM defers to ORSANCO's assessment because the latter is typically based upon a more recent and robust data set.

⁶ Relevant sections of the Indiana's water quality standards include 327 IAC 2-1.5-5 (c) for waters within the Great Lakes basin and 327 IAC 2-1-3(a)(5)(c), which applies to downstate waters. Both of these sections point to IAC 327 2-1-3.1 which describes the process for assigning a CSO limited use designation and how Indiana's recreational use criteria are to be applied to waters with this designation.

In 2012, ORSANCO's technical committee approved the use of the U.S. EPA guidance issued in 2010 for implementing the national methylmercury water quality criterion in CWA programs, and began using this methodology for its 2014 cycle assessments. The criteria ORSANCO applies in its fish consumption assessments are shown in Table 9. ORSANCO's criterion for methylmercury in fish tissue is equivalent to that used by IDEM in its fish consumption assessments on other waters. ORSANCO's assessment methodology does not include a similar criterion for PCBs in fish tissue. Therefore, in cases where IDEM has results for PCBs in fish tissue from Ohio River fish, IDEM evaluates the results using ORSANCO's methods and the criterion applicable to other Indiana waters.

In addition to fish tissue data, ORSANCO's monitoring programs provide results for PCBs, dioxin, and total mercury in the water column. For PCBs and dioxin, ORSANCO's criteria are more stringent than those expressed in Indiana's WQS.

Table 8: Water quality assessment criteria for determining designated use support for the Ohio River.

Results for dissolved metals, total mercury, total selenium, free cyanide, and ammonia were evaluated on a site-by-visib basis and judged according to the magnitude of the exceedance(s) of the applicable criteria in Indiana's WGS or ORSANCO's Pollution Control Standards (PCS) (Ohior River Valley Sanitation Commission, 2006), whichever is more stringent, and the number of times the exceedance(s) occurred. Not Supporting Not	Aquatic Life Use Support – Ohio River			
Not more than 10% of all samples exceed applicable criterion for a given pollutant. Daily averages from hourly DO measurements and period averages from hourly temperature measurements were evaluated for the exceedance(s) of the applicable criteria in Indiana's WGS or ORSANCO's PCS, whichever is more stringent, and the number of times the exceedance(s) occurred. Where exceedances are sufficient to impair, results are reviewed against any available biological data, Ohio River Fish Index (ORFin) scores, for the site to determine impairment. Fully Supporting For DO, the daily averages for 10% or less of days falls below 5 mg/L. And Biological data for the same reach indicate full support (more than 25% of sites in a pool receive passing ORFin scores. Or No biological data are available for the site, but the daily averages for 10% or less of days fall below 5 mg/L. For temperature, not more than 10% of the periods exceed the period average And Biological data are available for the site, but the daily averages for more than 10% of days fall below 5 mg/L. For temperature, not more than 10% of the periods exceed the period average And Biological data are available for the site, but the daily or averages for more than 10% of days fall below 5 mg/L. For temperature, not more than 10% of the periods exceed the period average And Biological data are available for the site, but 10% or less of the periods exceed the period average applicable criteria in Indiana's WQS or ORSANCO's PCS, whichever is more stringent, and the number of times the exceedance(s) occurred. Conventional Inorganics Ohio River Fish Index (ORFin) scores OCRITORIES (ORFIN) scores OCRITORIES (ORFIN) scores OCRITORIES (ORFIN) scores OCRITORIES (ORFIN) scores OCRITORIES (ORFIN) scores OCRITORIES (ORFIN) scores OCRITORIES (ORFIN) scores OCRITORIES (ORFIN) scores	Toxicants	were evaluated on a site-by-site basis and judged according to the magnitude of the exceedance(s) of the applicable criteria in Indiana's WQS or ORSANCO's Pollution Control Standards (PCS) (Ohio River Valley Sanitation Commission, 2006), whichever		
applicable criterion for a given pollutant. Daily averages from hourly DO measurements and period averages from hourly temperature measurements were evaluated for the exceedance(s) of the applicable criteria in Indiana's WQS or QRSANICO's PCS, whichever is more stringent, and the number of times the exceedance(s) occurred. Where exceedances are sufficient to impair, results are reviewed against any available biological data, Ohio River Fish Index (ORFin) scores, for the site to determine impairment. Fully Supporting For DO, the daily averages for 10% or less of days falls below 5 mg/L. And Biological data for the same reach indicate full support (more than 25% of sites in a pool receive passing ORFin scores. Or No biological data are available for the site, but the daily averages for 10% or less of days fall below 5 mg/L. For temperature, not more than 10% of the periods exceed the period average And Biological data for the same reach indicate full support (Not more than 25% of sites in a pool receive failing ORFin scores) Or No biological data are available for the site, but the daily averages for more than 10% of the periods exceed the period average And Biological data for the same reach indicate full support (Not more than 25% of sites in a pool receive failing ORFin scores) Or No biological data are available for the site, but 10% or less of the periods exceed the period average Results for pH, sulfates, and chlorides were evaluated for the exceedance(s) of the applicable criteria in Indiana's WQS or ORSANCO's PCS, whichever is more stringent, and the number of times the exceedance(s) occurred. Conventional Inorganics Ohio River Fish Index ORFin scores are compared to expected specification.		Fully Supporting	Not Supporting	
temperature measurements were evaluated for the exceedance(s) of the applicable criteria in Indiana's WOS or ORSANCO's PCS, whichever is more stringent, and the number of times the exceedance(s) occurred. Where exceedances are sufficient to impair, results are reviewed against any available biological data, Ohio River Fish Index (ORFin) scores. Fully Supporting Fully Supporting Fully Supporting For DO, the daily averages for 10% or less of days falls below 5 mg/L. And Biological data for the same reach indicate full support (more than 25% of sites in a pool receive passing ORFin scores. Or No biological data are available for the site, but the daily averages for 10% or less of days fall below 5 mg/L. For temperature, not more than 10% of the periods exceed the period average And Biological data for the same reach indicate full support (Not more than 15% of sites in a pool receive failing ORFin scores) Or No biological data for the same reach indicate full support (Not more than 25% of sites in a pool receive failing ORFin scores) Or No biological data for the same reach indicate full support (Not more than 25% of sites in a pool receive failing ORFin scores) Or No biological data are available for the site, but 10% or less of the period average And And Biological data are available for the site, but 10% or less of the period average And No biological data for the same reach indicate full support (Not more than 25% of sites in a pool receive failing ORFin scores) Or Or No biological data are available for the site, but 10% or less of the period average. Results for pH, sulfates, and chlorides were evaluated for the exceedance(s) of the applicable criteria in Indiana's WQS or ORSANCO's PCS, whichever is more stringent, and the number of times the exceedance(s) occurred. Ohio River Fish Index (ORFin) scores ORFin scores are compared to expected scores for the location sampled. Expected scores for the location sampled. Expected scores for the location sampled.				
For DO, the daily averages for 10% or less of days falls below 5 mg/L. And Biological data for the same reach indicate full support (more than 25% of sites in a pool receive passing ORFin scores. Or No biological data are available for the site, but the daily averages for 10% or less of days fall below 5 mg/L. For temperature, not more than 10% of the periods exceed the period average And Biological data for the same reach indicate impairment (25% or more of sites in a pool receive failing ORFin scores. Or No biological data are available for the site, but the daily averages for 10% or less of days fall below 5 mg/L. For temperature, not more than 10% of the periods exceed the period average And Biological data for the same reach indicate full support (Not more than 25% of sites in a pool receive failing ORFin scores) Or No biological data for the same reach indicate full support (Not more than 25% of sites in a pool receive failing ORFin scores) Or No biological data are available for the site, but 10% or less of the periods exceed the period average. Results for pH, sulfates, and chlorides were evaluated for the exceedance(s) of the applicable criteria in Indiana's WQS or ORSANCO's PCS, whichever is more stringent, and the number of times the exceedance(s) occurred. Full Supporting Not more than 10% of all samples exceed applicable criterion for a given pollutant. Ohio River Fish Index (ORFin) scores		temperature measurements were evaluated criteria in Indiana's WQS or ORSANCO's Ponumber of times the exceedance(s) occurre impair, results are reviewed against any available.	for the exceedance(s) of the applicable CS, whichever is more stringent, and the d. Where exceedances are sufficient to illable biological data, Ohio River Fish Index	
of days falls below 5 mg/L. And Biological data for the same reach indicate full support (more than 25% of sites in a pool receive passing ORFin scores. Or No biological data are available for the site, but the daily averages for 10% or less of days fall below 5 mg/L. For temperature, not more than 10% of the periods exceed the period average And Biological data for the same reach indicate impairment (25% or more of sites in a pool receive failing ORFin scores. Or No biological data are available for the site, but the daily averages for 10% or less of days fall below 5 mg/L. For temperature, not more than 10% of the periods exceed the period average And Biological data for the same reach indicate full support (Not more than 25% of sites in a pool receive failing ORFin scores) Or No biological data for the same reach indicate full support (Not more than 25% of sites in a pool receive failing ORFin scores) Or No biological data are available for the site, but 10% or less of the periods exceed the applicable period average. Results for pH, sulfates, and chlorides were evaluated for the exceedance(s) of the applicable criteria in Indiana's WQS or ORSANCO's PCS, whichever is more stringent, and the number of times the exceedance(s) occurred. Full Supporting Not more than 10% of all samples exceed applicable criterion for a given pollutant. Ohio River Fish Index (ORFin) scores		Fully Supporting	Not Supporting	
Biological data for the same reach indicate full support (more than 25% of sites in a pool receive passing ORFin scores. Or No biological data are available for the site, but the daily averages for 10% or less of days fall below 5 mg/L. For temperature, not more than 10% of the periods exceed the period average And Biological data for the same reach indicate full support (Not more than 125% of sites in a pool receive failing ORFin scores) Or No biological data are available for the site, but the daily averages for more than 10% of days fall below 5 mg/L. For temperature, not more than 10% of the periods exceed the period average And Biological data for the same reach indicate full support (Not more than 25% of sites in a pool receive failing ORFin scores) Or No biological data are available for the site, but 10% or less of the periods exceed the applicable period average. Results for pH, sulfates, and chlorides were evaluated for the exceedance(s) of the applicable criteria in Indiana's WOS or ORSANCO's PCS, whichever is more stringent, and the number of times the exceedance(s) occurred. Pully Supporting Not more than 10% of all samples exceed applicable criterion for a given pollutant. Ohio River Fish Index (ORFin) scores Ore Or No biological data are available for the site, but more than 10% of the periods exceed the applicable period average. Not Supporting Not Supporting Not Supporting Not Supporting Not Supporting of all samples exceed applicable criterion for a given pollutant. ORFin scores are compared to expected scores for the location sampled. Expected scores vary depending on the habitat type and location.				
full support (more than 25% of sites in a pool receive passing ORFin scores. Or No biological data are available for the site, but the daily averages for 10% or less of days fall below 5 mg/L. For temperature, not more than 10% of the periods exceed the period average And Biological data for the same reach indicate full support (Not more than 25% of sites in a pool receive failing ORFin scores) Or No biological data are available for the site, but the daily averages for more than 10% of days fall below 5 mg/L. For temperature, not more than 10% of the periods exceed the period average And Biological data for the same reach indicate full support (Not more than 25% of sites in a pool receive failing ORFin scores) Or No biological data are available for the site, but 10% or less of the periods exceed the applicable period average. Results for pH, sulfates, and chlorides were evaluated for the exceedance(s) of the applicable period in Indiana's WQS or ORSANCO's PCS, whichever is more stringent, and the number of times the exceedance(s) occurred. Ohio River Fish Index (ORFin) scores ORFin scores are compared to expected scores for the location sampled. Expected scores vary depending on the habitat type and location.		And	And	
No biological data are available for the site, but the daily averages for 10% or less of days fall below 5 mg/L. For temperature, not more than 10% of the periods exceed the period average And Biological data for the same reach indicate full support (Not more than 25% of sites in a pool receive failing ORFin scores) Or No biological data are available for the site, but the daily averages for more than 10% of the periods exceed the period average And Biological data for the same reach indicate full support (Not more than 25% of sites in a pool receive failing ORFin scores) Or No biological data are available for the site, but 10% or less of the periods exceed the applicable period average. Results for pH, sulfates, and chlorides were evaluated for the exceedance(s) of the applicable criteria in Indiana's WQS or ORSANCO's PCS, whichever is more stringent, and the number of times the exceedance(s) occurred. Conventional Inorganics Pully Supporting Not supporting Not more than 10% of all samples exceed applicable criterion for a given pollutant. ORFin scores are compared to expected scores for the location sampled. Expected scores vary depending on the habitat type and location.		full support (more than 25% of sites in a	impairment (25% or more of sites in a pool	
site, but the daily averages for 10% or less of days fall below 5 mg/L. For temperature, not more than 10% of the periods exceed the period average And Biological data for the same reach indicate full support (Not more than 25% of sites in a pool receive failing ORFin scores) Or No biological data are available for the site, but 10% or less of the periods exceed the applicable period average. Results for pH, sulfates, and chlorides were evaluated for the exceedance(s) of the applicable criteria in Indiana's WQS or ORSANCO's PCS, whichever is more stringent, and the number of times the exceedance(s) occurred. Conventional Inorganics Results for pH, sulfates, and chlorides were evaluated for the expected applicable criterion for a given pollutant. Ohio River Fish Index (ORFin) scores		Or	Or	
And And Biological data for the same reach indicate full support (Not more than 25% of sites in a pool receive failing ORFin scores) Or No biological data are available for the site, but 10% or less of the periods exceed the applicable period average. Results for pH, sulfates, and chlorides were evaluated for the applicable criteria in Indiana's WQS or ORSANCO's PCS, whichever is more stringent, and the number of times the exceedance(s) occurred. Conventional Inorganics Pully Supporting Not more than 10% of all samples exceed applicable criterion for a given pollutant. Ohio River Fish Index (ORFin) scores	and Temperature	site, but the daily averages for 10% or less	site, but the daily averages for more than	
Biological data for the same reach indicate full support (Not more than 25% of sites in a pool receive failing ORFin scores) Or No biological data are available for the site, but 10% or less of the periods exceed the applicable period average. Results for pH, sulfates, and chlorides were evaluated for the exceedance(s) of the applicable criteria in Indiana's WQS or ORSANCO's PCS, whichever is more stringent, and the number of times the exceedance(s) occurred. Pully Supporting Not more than 10% of all samples exceed applicable criterion for a given pollutant. Ohio River Fish Index ORFin) scores Or No biological data are available for the site, but more than 10% of the periods exceed the applicable period average. Results for pH, sulfates, and chlorides were evaluated for the exceedance(s) of the applicable criteria in Indiana's WQS or ORSANCO's PCS, whichever is more stringent, and the number of times the exceedance(s) occurred. More than 10% of all samples exceed applicable criterion for a given pollutant. ORFin scores are compared to expected scores for the location sampled. Expected scores vary depending on the habitat type and location.				
full support (Not more than 25% of sites in a pool receive failing ORFin scores) Or No biological data are available for the site, but 10% or less of the periods exceed the applicable period average. Results for pH, sulfates, and chlorides were evaluated for the applicable criteria in Indiana's WQS or ORSANCO's PCS, whichever is more stringent, and the number of times the exceedance(s) occurred. Conventional Inorganics Fully Supporting Not more than 10% of all samples exceed applicable criterion for a given pollutant. ORFin scores are compared to expected scores for the location sampled. Expected scores vary depending on the habitat type and location.		And	And	
No biological data are available for the site, but 10% or less of the periods exceed the applicable period average. Results for pH, sulfates, and chlorides were evaluated for the exceedance(s) of the applicable criteria in Indiana's WQS or ORSANCO's PCS, whichever is more stringent, and the number of times the exceedance(s) occurred. Fully Supporting Not Supporting Not Supporting Not more than 10% of all samples exceed applicable criterion for a given pollutant. ORFin scores are compared to expected scores for the location sampled. Expected scores vary depending on the habitat type and location.		full support (Not more than 25% of sites in	impairment (More than 25% of sites in a	
site, but 10% or less of the periods exceed the applicable period average. Results for pH, sulfates, and chlorides were evaluated for the exceedance(s) of the applicable criteria in Indiana's WQS or ORSANCO's PCS, whichever is more stringent, and the number of times the exceedance(s) occurred. Fully Supporting Not Supporting Not more than 10% of all samples exceed applicable criterion for a given pollutant. ORFin scores are compared to expected scores for the location sampled. Expected scores vary depending on the habitat type and location.		Or	Or	
Conventional Inorganics applicable criteria in Indiana's WQS or ORSANCO's PCS, whichever is more stringent, and the number of times the exceedance(s) occurred. Fully Supporting Not Supporting Not more than 10% of all samples exceed applicable criterion for a given pollutant. ORFin scores are compared to expected scores for the location sampled. Expected scores vary depending on the habitat type and location.		site, but 10% or less of the periods exceed	site, but more than 10% of the periods	
Not Supporting Not Supporting Not Supporting Not Supporting Not Supporting Not Supporting Not Supporting Not Supporting Not Supporting Not Supporting Not Supporting Not Supporting Not Supporting Not Supporting Not Supporting Not Supporting Not Supporting Not Supporting	Conventional Income	applicable criteria in Indiana's WQS or ORSANCO's PCS, whichever is more stringent		
applicable criterion for a given pollutant. applicable criterion for a given pollutant. ORFin scores are compared to expected scores for the location sampled. Expected scores vary depending on the habitat type and location.	Conventional Inorganics	Fully Supporting	Not Supporting	
Ohio River Fish Index (ORFin) scores vary depending on the habitat type and location.				
(ORFin) scores Fully Supporting Not Supporting				
	(ORFin) scores	Fully Supporting	Not Supporting	

	•	More than 25% of sites in a pool receive failing ORFin scores
--	---	---

Fish Consumption Use Support (Human Health) - Ohio River

ORSANCO monitoring results for total mercury, PCBs, and dioxin in water samples were evaluated for the exceedance(s) of the applicable criteria in Indiana's WQS or ORSANCO's PCS, whichever is more stringent, and the number of times the exceedance(s) occurred.

ORSANCO results for methylmercury in fish tissue samples were evaluated for the exceedance(s) of the applicable criteria in Indiana's WQS or ORSANCO's PCS, whichever is more stringent, and the number of times the exceedance(s) occurred. For sites where ORSANCO's water sample results conflict with its fish tissue results for the same pollutant, the fish tissue results are given more weight in the assessment decision.

ORSANCO does not monitor for PCBs in fish tissue. IDEM results for methylmercury and PCBs in fish tissue are reviewed independently of ORSANCO results using the same methods applied to other waters in the state. Where IDEM's assessment for a given reach differs from ORSANCO's assessment, IDEM defers to ORSANCO's assessment.

Polychlorinated biphenyls	Fully Supporting	Not Supporting
(PCBs) and Dioxin in Water Samples	Not more than 10% of water sample results exceed the applicable water quality criterion	More than 10% of water sample results exceed the applicable water quality criterion
Polychlorinated biphenyls (PCBs) in Fish Tissue Samples	Actual concentration values for all samples are <0.02 mg/kg wet weight	Actual concentration values for one or more samples are >0.02 mg/kg wet weight
Mercury in Fish Tissue and Water Samples	Trophic level weighted arithmetic mean concentration values for all sampling events are <0.3 mg/kg wet weight	Trophic level weighted arithmetic mean concentration values for one or more sampling events are >0.3 mg/kg wet weight

Recreational Use Support (Human Health) - Ohio River

Available data are evaluated in two ways. Both individual results and monthly geometric mean results calculated from five samples, one sample collected each week for five consecutive weeks, are evaluated for exceedances of the applicable criteria in ORSANCO's PCS and the number of times exceedances occurred.

	Fully Supporting	Not Supporting
Bacteria (E. <i>coli</i>)		More than 10% of the monthly geometric mean results exceed the geometric mean criterion of 130 cfu/100mL
Bacteria (E. COII)	And	Or
	Not more than 10% of all single sample results exceed the instantaneous maximum criterion of 240 cfu/100 mL	More than 10% of all single sample results exceed the instantaneous maximum criterion of 240 cfu/100 mL

With regard to mercury in the water column, ORSANCO's chronic aquatic life use criterion for total mercury in ambient waters is equivalent to the criterion used by Indiana downstate (outside of the Great Lakes basin). ORSANCO applies this criterion in its assessments of fish consumption use support as opposed to aquatic life use support because it considers bioaccumulation of mercury in fish tissue more of a human health concern than a threat to aquatic life. IDEM concurs with ORSANCO's use of water column results for mercury in assessments of fish consumption use based on this rationale and defers to ORSANCO on its fish consumption use assessments for the Ohio River. Unlike ORSANCO, IDEM also applies the chronic criterion for total mercury in its assessments of aquatic life use support on the Ohio River.

For sites where the results for total mercury or PCBs, or both, in water conflict with the fish tissue results for that same contaminant, the fish tissue results are given more weight in the assessment decision. This is because fish tissue levels of these contaminants are an indicator of more direct potential mercury exposure to individuals consuming fish from the Ohio River, whereas their concentrations in the water column are more an indicator of potential bioaccumulation than direct impacts from consumption. IDEM concurs with this approach.

Table 9: Assessment criteria used by ORSANCO and IDEM to determine fish consumption use support for the Ohio River.

Mercury (Hg)					
Fully Supporting Not Supporting					
Concentration in Fish Tissue	<0.3 (mg/kg wet weight)	> 0.3 (mg/kg wet weight)			
Concentration in Water <0.012 ug/L		>0.012 ug/L			
Polychlorinated Biphenyls (PCBs)					
Fully Supporting Not Supporting					
Concentration in Fish Tissue	<0.02 (mg/kg wet weight)	> 0.02 (mg/kg wet weight)			
Concentration in Water	<0.000064 ug/L	>0.000064 ug/L			
Dioxin					
Fully Supporting Not Supporting					
Concentration in Water	< 0.000000005 ug/L	> 0.000000005 ug/L			

Lakes Assessments

IDEM's CWA Section 305(b) Assessment Criteria for Recreational Use Support in Lakes

On a national scale, the number one impairment of lakes and reservoirs has long been identified as nutrients. Prior to 2007, IDEM's lakes assessments were largely limited to CWA Section 314 assessments of lake trends and trophic state, due in part to the absence of numeric water quality criteria for nutrients in the state's WQS. Indiana's WQS do contain narrative criteria applicable to all waters of the state. However, developing an assessment methodology that translates narrative criteria in a scientifically defensible way remains a challenge for states. For the 2008 cycle, IDEM developed additional criteria for assessing recreational use support in lakes and reservoirs within the context of aesthetics in order to more fully assess the water quality condition of Indiana's lakes and reservoirs. It should be noted that the assessment criteria described here does not replace any assessment criteria currently in place for lakes and reservoirs. The assessment criteria for recreational use support with respect to human health remains unchanged, as do those used to determine drinking water and aquatic life use support (Table 6).

The benchmarks used to determine recreational use support within the context of aesthetics are based on the results of a study conducted by of Limno-Tech, Inc. (LTI) (Table 10). Table 10: Recommended phosphorus thresholds and their corresponding expected ranges of Chlorophyll *a* concentrations.

Lake Type	Total Phosphorus (ug/L)	Associated Range in Chlorophyll a (ug/L)
Natural Lakes	54	4 to 20
Reservoirs	51	2 to 25

Source: Modified from LTI (2007).

The associated range of Chlorophyll *a* represents the range of concentrations expected when total phosphorus (TP) concentrations are at or below 54 ug/L or 51 ug/L, respectively. In some cases, the Chlorophyll *a* results are not consistent with the expectations shown in Table 10 based on the TP levels measured for a given lake (for example, low Chlorophyll *a* values associated with high TP values or vice versa). For these situations, IDEM's methodology uses the trophic state index (TSI) score as a surrogate response variable (in addition to Chlorophyll *a*) to determine impairment status. The TSI score can be affected by a number of variables in addition to phosphorus (see Table 8). However, the index places additional weight on algal concentration, adding significantly more points where concentrations are high. While the TSI does not provide a direct response variable for TP, it can be a useful indicator in cases where Chlorophyll *a* results are mixed.

In addition to providing a surrogate measure for Chlorophyll a, the TSI score also provides a good measure of the overall trophic condition of a given lake. Recognizing the connection between trophic status and nutrient enrichment, the U.S. EPA generally considers hypereutrophic conditions as measured by the TSI indicative of impairment (U.S. EPA, 2000c). IDEM does not believe that the TSI score alone is sufficient information for making designated use assessments, because it can be affected by a number of variables in addition to nutrient loading. However, in cases where the Chlorophyll a results are mixed, IDEM uses the most recent TSI score to determine impairment. If the TSI score indicates eutrophic or hypereutrophic conditions, the lake is assessed as impaired. It should be noted that TSI scores are not used in the absence of Chlorophyll a results. TSI scores were only reviewed in cases where there are sufficient TP and Chlorophyll a data, but those data showed conflicting results.

Where sufficient data are available, these threshold values are applied as benchmarks for the purposes of determining recreational use support of Indiana's natural lakes and reservoirs, specifically within the context of aesthetics. Recreational use support assessments for human health are based on pathogen data and are made in the same manner as for rivers and streams, when adequate data are available.

IDEM's assessment methodology using the Total Phosphorus (TP) thresholds

Step 1. Determine the available data to be used for assessment

Indiana's Clean Lake Program (CLP) samples between 70 and 80 lakes each year in accordance with a rotating sampling strategy similar to the rotating basin strategy employed by IDEM for monitoring streams. However, the basin rotation IDEM employs for Indiana's rivers and streams does not work well for lakes because of their unequal distribution across the Indiana landscape. While some basins contain very few lakes, others contain more than can feasibly be sampled in a given year. Therefore, the Indiana CLP's monitoring rotation for lakes is designed to analyze all public access lakes once every five years. Through this rotation, a given lake is monitored approximately once every five years in July and August. Approximately 80 lakes are sampled each year. About 400 lakes are monitored in a five-year rotation. In general, only public lakes having an accessible boat launching area were sampled. The July through August period is used because this is the time of year when worst-case scenarios and stable conditions (warm temperatures, thermal stratification, hypolimnetic anoxia, and algal blooms) are expected.

All available data for a given lake were used for assessment purposes. U.S. EPA guidance suggests that, while all readily available data should be reviewed, 305(b) assessment decisions should be based on data five years old or less. The use of historical data is necessary because the sampling conducted by IDEM's CLP program is designed specifically to support

CWA Section 314 assessments of trophic state and lake trends, not to make designated use assessments. As a result, while Indiana's CLP sampling strategy ensures sufficient samples for determining trophic state and trends, a given CLP sampling rotation does not guarantee sufficient data for making designated use assessments (see Table 6 for minimum data requirements). IDEM's benchmark criteria were developed using data from 1989 to the present. The U.S. EPA recommends that, in general, the method of data-gathering for determining compliance (in this case, with the designated use support) for lakes and reservoirs should be similar to that used to establish the criteria (U.S. EPA, 2000c). The CLP data used for designated use assessments includes results from the following:

- One-time samples collected from public access lakes by students at Indiana University's School of Public and Environmental Affairs and analyzed in the CLP's laboratory.
- Monthly TP and Chlorophyll *a* samples collected from public and private lakes by trained volunteers and sent to the CLP's laboratory for analysis.

Step 2. Determine adequate data for assessment

For purposes of determining recreational use support within the context of aesthetics, the following general rules were applied:

- Only TP and Chlorophyll *a* data, including volunteer-collected data, analyzed in the CLP's laboratory in accordance with the CLP QAPP were used for assessment purposes.
- A minimum of three years' worth of data was considered sufficient for assessment purposes as long as each TP value had a corresponding Chlorophyll *a* value.
- Multiple results within a given year for TP and Chlorophyll *a* were averaged to provide a single value for each parameter for that year.
- For consistency in assessments, all samples used in attainment decisions must have been collected during the summer season.

Step 3: Apply benchmark criteria to determine use support

The thresholds shown in Table 10 were applied to all natural lakes and reservoirs for which sufficient data were available. IDEM's methods for applying these criteria are summarized in Table 12 and are illustrated in Figure 2. All waters found to be not supporting of recreational use (aesthetics) were categorized as impaired and placed in Category 5A of Indiana's 303(d) List of Impaired Waters.

Table 12: Summary of IDEM's assessment methodology for recreational use support within the context of aesthetics.

Recreational Use Support (Aesthetics) – Lakes and Reservoirs				
	Fully Supporting	Not Supporting		
Natural Lakes		10% or fewer of all TP values are >54 ug/L, but their associated Chlorophyll a values are >20 ug/L, and the TSI score for the lake indicates eutrophic (32-46) or hypereutrophic (>47) conditions		
		Or		
	No more than10% of all TP values >54 ug/L and their associated Chlorophyll a values are <20 ug/L	More than 10% of all TP values are >54 ug/L with associated Chlorophyll a values <4ug/L, but the TSI score for the lake indicates eutrophic (32-46) or hypereutrophic (>47) conditions		
		Or		
		More than 10% of all TP values are >54 ug/L with associated Chlorophyll a values >4ug/L		
	Fully Supporting	Not Supporting		
		10% or fewer of all TP values are >51 ug/L, but their associated Chlorophyll a values are >25 ug/L, and the TSI score for the lake indicates eutrophic (32-46) or hypereutrophic (>47) conditions		
		Or		
Reservoirs	No more than 10% of all TP values >51 ug/L and their associated Chlorophyll a values are <25ug/L	More than 10% of all TP values are >51 ug/L with associated Chlorophyll a values <2ug/L, but the TSI score for the lake indicates eutrophic (32-46) or hypereutrophic (>47) conditions		
		Or		
		More than 10% of all TP values are >51 ug/L with associated Chlorophyll a values >2ug/L		

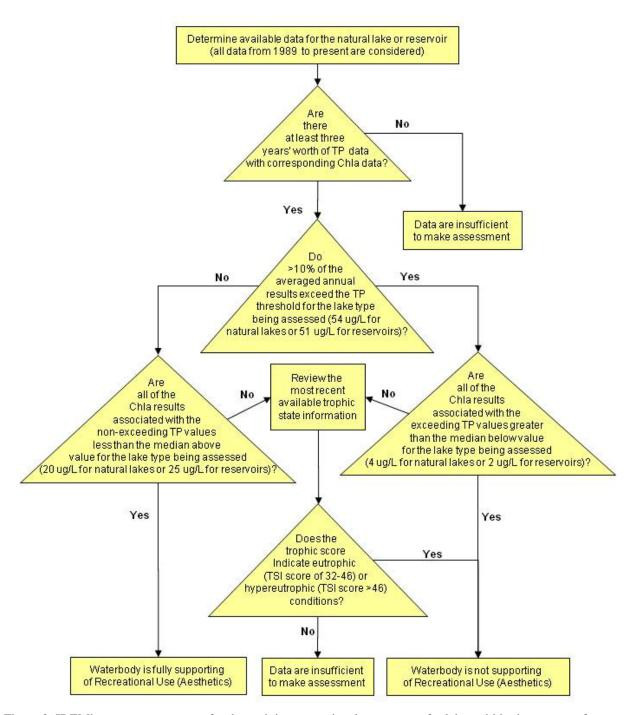


Figure 2: IDEM's assessment process for determining recreational use support for lakes within the context of aesthetics (Chla is an abbreviation for Chlorophyll *a*).

Given the robust, Indiana-specific dataset upon which the thresholds recommended in the Limno-Tech, Inc. (LTI) study were developed, IDEM believes them to be appropriate for making designated use assessments.

IDEM's CWA Section 314 Lakes Assessments

CWA Section 314 lakes assessments were based on the Indiana Trophic State (or eutrophication) Index, a modified version of the BonHomme Index developed for Indiana lakes in 1972. This multi-metric index combines chemical, physical, and biological data into one overall trophic score for each public lake and reservoir sampled (Table 13). Scores range from zero to 75. Lower values reflect lower concentrations of nutrients (Table 14). This information is useful in evaluating watershed impacts on lakes. Declining or extirpated Cisco populations and the presence of exotic and potentially toxic blue-green algae species were also considered when evaluating lake water quality for aquatic life use. For drinking water reservoirs, taste and odor were also considered as potential indicators of other water quality problems within the waterbody.

Table 13: The Indiana Trophic State Index

Parameter	Range	Eutrophy Points	
	<0.03	0	
	0.03-0.039	1	
Total Phaenharus (mg/l.)	0.04-0.059	2	
Total Phosphorus (mg/L)	0.06-0.199	3	
	0.20-0.99	4	
	>1.0	5	
	<0.03	0	
	0.03-0.039	1	
Soluble Reactive Phosphorus (mg/L)	0.04-0.059	2	
Soluble Reactive Phosphorus (mg/L)	0.06-0.199	3	
	0.2-0.99	4	
	>1.0	5	
	<0.5	0	
	0.5-0.59	1	
Organic Nitrogen (mg/L)	0.6-0.89	2	
	0.9-1.9	3	
	>2.0	4	
	<0.3	0	
	0.3-0.39	1	
Nitrate (mg/L)	0.4-0.89	2	
	0.9-1.9	3	
	>2.0	4	

	<0.3	0
	0.3-0.39	1
Ammonia (mg/L)	0.4-0.59	2
	0.6-0.99	3
	>1.0	4
	<114	0
	115 to 119	1
Dissolved Oxygen (% saturation at a depth of five feet)	120 to 129	2
depth of live leet)	130 to 149	3
	>150	4
	<28	4
Dissolved Oxygen (% of measured water	29-49	3
column with at least 0.1 ppm dissolved	50-65	2
oxygen)	66-75	1
	76-100	0
Light Penetration (depth in feet measured	<5	6
with a Secchi disk)	>5	0
	0-30	4
Light Transmission (% at a depth of three	31-50	3
feet as measured with a photocell)	51-70	2
	>71	0
	<3,000	0
	3,000-6,000	1
	6,001-16,000	2
	16,001-26,000	3
Total Plankton (organisms/L as measured	26,001-36,000	4
in a sample collected from a single vertical	36,001-60,000	5
tow between the surface and the 1% light level)	60,001-95,000	10
ievei <i>j</i>	95,001-150,000	15
	150,001-500,000	20
	>500,000	25
	Dominance of blue-green algae (> 50%)	10 additional points

Table 14: Indiana's lake classification in terms of trophic condition.

Trophic State		Indiana TSI Score
	Oligotrophic	<15 TSI points
	Mesotrophic	16-31 TSI points
Increasing TSI scores indicate increasing eutrophication	Eutrophic	32-46 TSI points
	Hypereutrophic	>47 TSI points
	Dystrophic	Lakes with little plant growth despite the presence of nutrients; usually due to high humic conditions

Indiana's Assessment Methodology for Fish Consumption for Waters Other than the Ohio River

The U.S. EPA "generally believes that fish and shellfish consumption advisories...based on reach specific information demonstrate impairment of CWA section 101(s) 'fishable' uses" and continues to require that IDEM make water quality assessments for fish consumption and place waters with fish consumption advisories on its 303(d) list of impaired waters (U.S. EPA, 2000a). However, Indiana's WQS do not contain numeric criteria for the concentration of mercury or polychlorinated biphenyls (PCBs) in fish tissue. IDEM's past and present fish consumption use assessments are a translation of the narrative portion of Indiana's WQS, which states that surface waters "...shall be free from substances in concentrations that on the basis of available scientific data are believed to be sufficient to injure, be chronically toxic to, or be carcinogenic, mutagenic, or teratogenic to humans, animals, aquatic life, or plants." (327 IAC 2-1-6 (a)(2) and 327 IAC 2-1.5-8(b)(2)).

IDEM's Assessment Criteria for Mercury and PCB Concentrations in Fish Tissue Mercury

In 2001, the U.S. EPA issued a revised human health-based water quality criterion for methylmercury (U.S. EPA 2001). This criterion is unique among all U.S. EPA (Clean Water Act 304(a)) water quality criteria in that it identifies an acceptable mercury concentration in fish tissue rather than water. A fish tissue criterion is logical because fish are the main source of methylmercury exposure to both humans and wildlife. Also, a tissue-based criterion eliminates the need for a bioaccumulation factor in the criterion calculation, which can be a significant source of uncertainty. The derivation of the methylmercury water quality criterion is based on the reference dose of 0.1 ug/kg body weight/day, exposure data (for example, the amount of methylmercury ingested, inhaled, or absorbed per day), and data about the target population to be protected. The U.S. EPA criterion (U.S. EPA 2001) is 0.3 mg/kg wet weight methylmercury in fish muscle tissue. Since nearly 100 percent of the mercury in fish muscle is methylmercury, the criterion can reasonably be considered a total mercury criterion.

Polychlorinated Biphenyls (PCBs)

The U.S. EPA has not issued a human health-based criterion for PCBs in fish tissue, and Indiana's WQS do not contain a numeric concentration criterion for PCBs in the edible portion of fish tissue. However, Indiana has adopted human health WQS to protect the public from adverse impacts due to:

- (1) exposure through public drinking water supplies withdrawn from surface waters; and
- (2) nondrinking water exposures, such as consumption of fish caught in Indiana lakes, rivers, and streams.

Although human consumption of sport fish is not explicitly described in Indiana's WQS, fish consumption values are included as part of the calculation of the human health criteria intended to ensure that the levels of a carcinogenic chemical in fish are not at levels harmful to people who consume them.

Without a U.S. EPA criterion derived specifically for fish tissue concentration of PCBs, using the U.S. EPA's methodology for deriving ambient water quality criteria for the protection of human health (U.S. EPA 2000b) to calculate a concentration value for PCBs is a reasonable alternative, that results in a criterion that is more readily applicable to Sections 305(b) and 303(d) water quality assessments than using FCA grouping levels. IDEM's benchmark criteria for mercury and PCBs in fish tissue are shown in Table 15.

Table 15: WQS-based assessment thresholds for mercury and PCBs.

Mercury (Hg)				
Concentration in Fish Tissue	Fully Supporting	Not Supporting		
Concentration in Fish Tissue	< 0.3 (mg/kg wet weight) > 0.3 (mg/kg wet weight)			
Polychlorinated Biphenyls (PCBs)				
Concentration in Fish Tissue	Fully Supporting	Not Supporting		
	< 0.02 (mg/kg wet weight)	> 0.02 (mg/kg wet weight)		

Relationship of IDEM's WQS-Based Criteria to the FCA

A fish consumption advisory is determined based on the quantity of a chemical in fish, such as milligrams of chemical per kilogram of the edible portion of fish tissue (mg/kg). WQS, on the other hand, are expressed as the quantity of the chemical in water, such as micrograms of a chemical per liter of water (ug/L). The exposure assumptions upon which the human health criteria are based can be used to calculate a maximum safe fish concentration. That fish concentration value can then be directly compared to the values used to issue fish consumption advisories, to determine whether the advisory is less or more protective than the WQS.

The levels of fish tissue contaminants that trigger a FCA and the levels of fish tissue contaminants on which the WQS criteria are based are derived using the same contaminant result, reference dose, and body weight assumptions. Although EPA derived its recommended screening value for a fish advisory limit for mercury and human health methylmercury criterion from virtually identical methodologies, it is important to clarify the distinctions between the two values. They are consistently derived, but, because the two values differ in purpose and scope, they diverge at the risk management level. Fish advisories are intended to inform the public about how much consumers should limit their intake of individual fish species from certain waterbodies. Alternatively, the human health criterion is used as the basis for non-regulatory and regulatory decisions. The criterion serves as guidance for use in establishing WQS, which, in turn, serve as a benchmark for attainment, compliance, and enforcement purposes.

FCAs are intended to provide for the protection of human health over a lifetime of exposure, maximizing the benefits of eating fish while minimizing the risk. The calculations used to determine if a FCA should be issued are based on the contaminant concentration found in fish, which is treated as a constant while consumption rates are allowed to vary (how much fish a

person can safely consume without exceeding a particular dose rate). Allowing for different consumption rates makes it possible to safely consume fish that have different levels of contamination. The recommended consumption rate is reduced as fish tissue contaminant concentrations increase. In contrast, WQS criteria calculations start with an assumed level of fish consumption, and derive a criterion for a safe level of exposure to the contaminant in the fish for those who consume them. Because the consumption rate is held constant, the resulting criterion can be applied consistently to all waters. FCAs are expressed for a given waterbody in terms of certain species within certain size ranges. Very few FCAs apply to all fish in a given waterbody, which limits their utility for water quality assessment purposes.

IDEM's assessment methodology for evaluating fish tissue data is directly applicable to all waters and uses the revised human health-based water quality criterion for methylmercury (U.S. EPA 2001) and a criterion for PCBs derived from the U.S. EPA's (2000b) human health methodology.

While mindful of the differences in purpose and function of the FCA and the 303(d) list, IDEM's methodology maintains as much consistency as possible between the protocols that ISDH, IDEM, and IDNR use to assess data for the FCA and the protocols that IDEM uses to assess data for the determination of impairment. For PCBs, the WQS-based threshold is lower than the FCA threshold for a Group 2 advisory. Therefore, there is a concentration range where there could be a WQS exceedance but still unlimited consumption. However, the threshold for mercury is higher than that which would trigger a Group 2 advisory (Table 16). For mercury, given the existing exposure assumptions upon which the water quality criteria are based, issuance of a FCA does not necessarily indicate an exceedance of WQS.

Table 16: Fish tissue concentrations for levels of consumption advice protective of sensitive populations established by ISDH for mercury and total PCBs and its correspondence to an impairment condition as determine by the WQS criteria.

Mercury	Fish Tissue Concentration (mg/kg)				
Wercury	<0.05		0.2 – 1.0	1.0 – 1.9	>1.9
FCA Groups	Group 1	Group 2	Group 3	Group 4	Group 5
Consumption Advice (FCA)	unlimited	1meal per week	1 meal per month	1meal every 2 months	No consumption
DCBo	Fish Tissue Concentration (mg/kg)				
PCBs <0.05		<0.05 – 0.2	0.2 – 1.0	1.0 – 1.9	>1.9
FCA Groups	Group 1	Group 2	Group 3	Group 4	Group 5
Consumption Advice (FCA)	unlimited	1 meal per week	1 meal per month	1 meal every 2 months	No consumption

^{*}Shaded cells indicate consumption advice that corresponds to nonsupport and an impaired condition using the WQS-based criteria.

The consumption rates expressed in Indiana's WQS for human health are 15.0 g/day for waters in the Great Lakes basin (327 IAC 2-1.5-14) and 6.5 g/day for downstate waters (327 IAC 2-1-8.6). For mercury, IDEM defaulted to the U.S. EPA water quality criterion 0.3 mg/kg methylmercury wet weight determined at a consumption rate of 17.5 g/day) for mercury in fish tissue, and a reference dose of 0.1 ug/kg body weight/day (U.S. EPA, 2001).

For calculating the criterion for PCB in fish tissue, IDEM used the same consumption rate the U.S. EPA used to calculate its criterion for mercury in fish tissue for the general population, which is 17.5 g/day national consumption rate. The use of a higher consumption rate in the PCB calculation is consistent with that used by the U.S. EPA and results in a more

protective criterion than applying the consumption rate expressed for either the Great Lakes basin or downstate waters. The same holds true for mercury. IDEM's decision to use the U.S. EPA's criterion value for mercury in fish tissue was a policy decision based on the fact that the U.S. EPA's criterion is more protective. Calculations for both criteria are provided at the end of this appendix.

Assessment method using the WQS-based criteria

IDEM's assessment methodology for evaluating fish tissue data is summarized in Table 17, and reflects a conservative approach intended to both identify waters in which the data indicate impairment for mercury or PCBs, or both, and to provide for the protection of human health.

For PCBs, all samples from a given sampling reach must have results below the benchmark for PCBs in order to be assessed as fully supporting, and all waters with a sample result exceeding the benchmark are classified as impaired. This is a highly conservative approach that considers only the highest sample PCB concentration, which may be one of a number of samples collected at the site.

For mercury, IDEM calculates a single, trophic level, consumption rate—weighted, arithmetic mean result for the site based on all the samples collected during a given sampling event. This result is then compared to the criteria to determine use support. All waters with a trophic level, consumption rate—weighted, arithmetic mean result exceeding the benchmark are classified as impaired. The calculation IDEM uses, provided at the end of this appendix, apportions the national default consumption rate of 17.5 g/day across three trophic levels based on the amount and type of fish (by trophic level) that people might be consuming and, as such, more accurately characterizes human exposure and, therefore, fishable use support.

Table 17: Methods for determining fish consumption use support in Indiana waters.

Determining Use Support			
	Fully Supporting	Not Supporting	
Mercury in Fish Tissue	Trophic level weighted arithmetic mean concentration values for all sampling events are <0.3 mg/kg wet weight	Trophic level weighted arithmetic mean concentration values for one (1) or more sampling events are >0.3 mg/kg wet weight	
PCBs in Fish Tissue	Actual concentration values for all samples are <0.02 mg/kg wet weight	Actual concentration values for one/more samples are >0.02 mg/kg wet weight	

Sport fish are of particular importance to the question of consumption because they comprise the majority of fish taken by anglers. Most sport fish are predator species but also include omnivores such as carp. Therefore, to properly determine the degree to which a waterbody supports fish consumption, an appropriate methodology takes into consideration both the types of fish being caught and how differences in species affect the concentrations of the contaminant in question.

The differences in IDEM's assessment methods for PCBs and mercury are a function of how these contaminants accumulate in the tissues of fish once ingested by them. PCB concentrations in fish are primarily a function of their fat content while mercury concentrations are more a function of their trophic level. Because PCBs accumulate in the fatty tissues of fish, concentrations tend to be higher in more fatty species such as carp and catfish as opposed to species such as bass and sunfish, which are leaner by comparison. In contrast, mercury tends to be higher in predator species because it biomagnifies up the food chain as larger fish consume smaller fish containing mercury.

The method of calculating a trophic level—weighted, arithmetic mean for mercury is not appropriate for PCBs, because trophic levels are less predictive than individual species of PCB concentrations in fish caught at a given site. As a result, trophic levels are less representative of the amount of PCBs a person might consume.

Based on the way that PCBs bioaccumulate in fish tissue (by accumulating in their fatty tissue), IDEM continues to use the results of individual samples for the purposes of assessment, and the type of fish species continues to be a factor in assessment. Based on the U.S. EPA's 2010 guidance, the particular species is no longer as relevant for evaluating total mercury concentration (most of which is methylmercury) in fish tissue, which is more a function of trophic level for determining fish consumption use support. For evaluating mercury in fish tissue, IDEM uses a trophic level, geometric mean to calculate a consumption-weighted, arithmetic mean for the site, which considers consumption levels across all trophic levels and includes all species types.

IDEM's Decision-Making Process for Determining the Degree to Which Indiana Waters Support Fish Consumption Based on Mercury and PCB Concentrations in Fish Tissue

The following describes the steps in IDEM's assessment process for assessing the "fishable use" of Indiana waters.

Step 1. Determine adequate data for assessment

The adequacy of a data set for the purposes of making a 305(b) assessment is determined by the analytical quality of the data set as well as the amount and age of the data. All of these factors can affect the degree to which the data accurately represent waterbody conditions.

One sampling event is considered sufficient for assessment purposes. At a given sampling event, composite samples are made for each species within a given size class collected at the site, which provides one or more species-specific results for assessment. For PCBs, results for each individual sample are compared to the 0.02 mg/kg criterion to make the assessment. For mercury, a consumption-weighted, arithmetic mean is calculated for each sampling event using the results from all the samples collected. The arithmetic mean result for each sampling event is treated as an individual result and compared to the 0.3 mg/kg criterion. Multiple sampling events within a single year or multiple years for a site are not pooled together for either mercury or PCB assessments.

U.S. EPA guidance suggests that, while all readily available data should be reviewed, 305(b) assessment decisions should be based on data five or fewer years old. However, IDEM has established 12 years as the appropriate index period for the purposes of evaluating fish tissue data. Given the persistent nature of fish tissue contaminants in the environment, aggregating data over several years minimizes the effects of temporal, spatial, and species-level variability on the assessment process. Based on IDEM's sampling strategy, an index period of 12 years ensures two full cycles of fish tissue data for use in evaluating fish consumption use support.

Each contaminant is assessed independently. Therefore, the use is considered impaired, and the waterbody is listed based on an assessment of either mercury or PCBs in fish tissue even if results for the other indicate full support.

Independent applicability is also applied to all results obtained within the index period for assessment. By definition, the index period is the period of time over which the data may reasonably be considered representative of conditions in a given waterbody. A single, older result collected within the index period may well be representative of the variability within the waterbody, and is considered equally valid as any other sample collected in the same index period.

Therefore, where there are conflicting results from samples collected within the index period, the waterbody is assessed as impaired regardless of when in the index period the exceeding results were collected, and even if the more recent results indicate full support.

Step 2: Apply WQS-based concentration thresholds to determine use support

The WQS-based assessment thresholds shown in Table 15 were applied to all lakes and streams for which sufficient fish tissue data were available. IDEM's methods for applying these criteria are summarized in Table 17. All waters found to be not supporting due to either mercury or PCBs, or both, are categorized as impaired and placed in Category 5B of Indiana 303(d) List of Impaired Waters.

Step 3: Determine the appropriate geographical extent to which the assessment applies

In some cases, fish can be very mobile and difficult to attribute to a discrete portion of a lake or river reach. In determining the appropriate geographical extent to which results can be confidently applied, IDEM follows the general rules described below. Unless otherwise stated, the same general rules are applied to assessments of both PCBs and mercury in fish tissue.

Stream Order Considerations

For flowing waters, stream order is the primary factor considered in determining the appropriate distance over which the results should be applied. Stream order is a good indicator of relative stream size, and, to the extent that size affects flow, the size of a given stream has a significant effect on species and sizes of fish that might be caught there.

Generally, in cases where significant differences in stream order exist in a given watershed, results are applied only to the stream on which they were obtained. This is because the fish community found in a third or fourth order stream might reasonably be expected to be very different from the fish communities found in its first and second order tributaries. Likewise, the expectations for the type and sizes of fish found in a fifth order stream would be different from those for a third or fourth order stream. Given this, results obtained from fifth order and greater streams are limited only to the mainstem and are not considered representative of their tributaries. Because of the significant effects that stream order has on the structure of the fish

community in a given stream, basing extrapolations primarily on stream order allows us to more reliably apply fish tissue results on a stream-specific basis.

Most of Indiana's larger streams and rivers (third, fourth, and fifth order streams) have been monitored for many years, resulting in very robust data sets. On these streams, results are applied to greater lengths where bounding samples upstream and downstream were available.

Results for many of Indiana's smaller streams (first and second order streams) are generally more limited. On these waters, results are applied only to the 12-digit watershed boundary except in cases where additional results from sites in an upstream or downstream watershed support assessment over a greater distance. In these cases, assessments are limited to mainstem reaches between the sites and are not applied to their tributaries. Results from a mainstem site are also applied to its headwaters if obtained in the same watershed or the watershed immediately downstream.

Background Conditions

For PCBs, relative concentrations are used as an indicator of background conditions. Values greater than 1,000 ppb for PCBs are considered suggestive of point sources, most of which are known legacy sources of this contaminant. Values lower than this can be reasonably attributed to atmospheric and biological redistribution of contaminants or low level nonpoint sources, and are considered representative of background conditions. Therefore, for PCBs, monitoring results in a smaller watershed are also extrapolated into other streams of similar stream order in that watershed when values are consistently low such as to suggest background conditions. In cases where the sampling site is located in a particularly large or hydrologically-complex watershed or far upstream from most or all streams in the watershed, extrapolations are more limited. Extrapolations around sites with very high PCB concentrations suggesting point sources are also limited.

Unlike PCBs, there is no concentration value for mercury that is considered particularly suggestive of point sources. High mercury values in fish tissue are more indicative of localized methylation processes affecting the amount of mercury available for uptake than any sources of contamination. Background conditions for mercury in fish tissue are very difficult to determine because they are highly dependent on the structure of the fish community, which differs significantly depending on the size of the stream in question. While it may be possible to predict background conditions for a given stream order to guide extrapolations of results for mercury in fish tissue, stream order itself remains a more reliable indicator of the extent to which those results may be representative for the purpose of determining use support.

Results from Lake Samples

All fish tissue data are aggregated for a given lake or reservoir unless there is evidence that fish caught from certain parts of the lake were isolated and may have been exposed to a different level of contamination.

Fish community structure within a lake can clearly influence the fish community structure for some distance in streams flowing from lakes. Given this, results from lakes and reservoirs are applied downstream into adjacent watersheds in cases where there are downstream data to support the assessment. In cases where there are no data available for out-flowing streams, results for lake samples are applied only to the lake from which they are collected.

Aquatic Life Use Assessments

Use Support Criteria for Biological Data

Biological assessments for streams are based on the sampling and evaluation of either the fish communities, or benthic aquatic macroinvertebrate communities, or both. Indices of Biotic Integrity (IBI) for fish and macroinvertebrate IBI (mIBI) assessment scores, or both, were calculated and compared to regionally-calibrated models. In evaluating fish communities, streams rating as "fair" or worse are classified as non-supporting for aquatic life uses. For benthic aquatic macroinvertebrate communities, individual sites are compared to a statewide calibration at the lowest practical level of identification for Indiana. All sites at or above background for the calibration are considered to be supporting aquatic life uses. Those sites rated as moderately or severely impaired in the calibration are considered to be non-supporting. Waters with identified impairments to one or more biological communities are considered not supporting aquatic life use. The biological thresholds Indiana uses to make use attainment decisions are shown in Table 18 to provide greater context for understanding the range of biological conditions that is considered either fully supporting or impaired.

IDEM's aquatic life use assessments are never based solely on habitat evaluations. However, habitat evaluations are used as supporting information in conjunction with biological data to determine aquatic life use support. Such evaluations, which take into consideration a variety of habitat characteristics as well as stream size, help IDEM to determine the extent to which habitat conditions may be influencing the ability of biological communities to thrive. If habitat is determined to be driving a biological community impairment (IBC) and no other pollutants that might be contributing to the impairment have been identified, the IBC is not considered for inclusion on IDEM's 303(d) List of Impaired Waters (Category 5). In such cases, the waterbody is instead placed in Category 4C for the biological impairment.

Table 18: Biological thresholds used to determine aquatic life use support.

Biotic Index Score and Associated Assessment Decision	Integrity Class	Corresponding Integrity Class Score	Attributes
Мас		ommunity Data Col n assessments pri	lected With Artificial Samplers or to 2010 cycle)
mIDI > 1.9 (artificial	Excellent	6.0-8.0	NA
mIBI >1.8 (artificial substrate sampler)	Good	4.0-5.9	NA
indicates full support	Fair	1.8-3.9	NA
mIBI <1.8 (artificial	Poor	1.0-1.7	NA
substrate sampler) indicates impairment	Very Poor	0-0.9	NA
М		Community Data Con assessments price	ollected Using Kick Methods or to 2010 cycle)
mIDI > 2.2 (kiek	Excellent	6.0-8.0	NA
mIBI >2.2 (kick methods) indicates full	Good	4.0-5.9	NA
support	Fair	2.2-3.9	NA
mIBI <2.2 (kick	Poor	1.0-2.1	NA
methods) indicates impairment	Very Poor	0-0.9	NA
Macroinv			using multihabitat (mHAB) methods 2010 cycle to present)
	Excellent	53-60	Comparable to "least impacted" conditions, exceptional assemblage of species.
mIBI ≥36 indicates full support	Good	45-52	Decreased species richness (intolerant species in particular), sensitive species present.
	Fair	36-44	Intolerant and sensitive species absent, skewed trophic structure.
IDI 00 is disease	Poor	23-35	Many expected species absent or rare, tolerant species dominant.
mIBI <36 indicates impairment	Very Poor	13-22	Few species and individuals present, tolerant species dominant
	No Organisms	12	No macroinvertebrates captured during sampling.
		Fish Communit	y Data
	Excellent	53-60	Comparable to "least impacted" conditions, exceptional assemblage of species.
IBI ≥36 indicates full support	Good	45-52	Decreased species richness (intolerant species in particular), sensitive species present.
	Fair	36-44	Intolerant and sensitive species absent, skewed trophic structure.
IDL 601 II	Poor	23-35	Top carnivores and many expected species absent or rare, omnivores and tolerant species dominant.
IBI <36 indicates impairment	Very Poor	1-22	Few species and individuals present, tolerant species dominant, diseased fish frequent.
	No Organisms	0	No fish captured during sampling.

Revisions to IDEM's Use Support Criteria for Biological Data

IDEM's use support criteria for fish community and macroinvertebrate community data have undergone significant changes since they were first adopted in 1996. Table 19 summarizes the evolution of IDEM's criteria for making assessments with biological data.

The biological criteria that were developed for both fish and macroinvertebrate communities for the 2004 305(b) and 303(d) assessment and listing cycle were calibrated to reference conditions throughout Indiana and applicable to all waters. However, with all of these changes, the resulting criteria were applied only to the basins being assessed at the time. For the 2006 cycle, IDEM began reviewing all aquatic life use support assessments made prior to 2002 to ensure their consistency with the statewide criteria developed in 2004. This review was completed for the 2008 cycle.

Although the fish community criteria developed in 2004 remains in effect today, IDEM revised its assessment methods for evaluating macroinvertebrate data for the 2010 cycle.

The statewide mIBI developed for the 2004 cycle was based on riffle/run samples collected throughout the state from 1990 through 1994. Office of Water Quality (OWQ) used the riffle/run method from 1996 through 2003, collecting samples at some of the same sites sampled for the original calibration of the index that were randomly selected for follow-up sampling. Beginning in 1998, the (OWQ) also collected samples at probabilistic sites chosen for the Watershed Monitoring Program where a suitable riffle/run habitat was present. Unfortunately, less than half of the probabilistic sites sampled during this time had riffle/run type habitats within the allowed distance, which reduced the effectiveness of the riffle/run method as a monitoring tool. This necessitated the development of a macroinvertebrate sampling method which could be used at all probabilistic sites, regardless of habitat.

The new multi-habitat method (mHAB) differs primarily from the riffle/run method in that it samples all habitats available at a stream site using a D-frame net instead of the kick screen used in the riffle/run method. In 2004, 62 sites (a subset selected from all sites previously sampled with the riffle/run method between 1990 and 2003), were re-sampled with the new MHAB method. The idea was to develop an index calibrated not on the best possible reference conditions, but on a normal distribution of stream conditions based on mIBI scores obtained at previously sampled sites. It was later determined that this was too few samples to develop an efficient statewide index; therefore, these samples were combined with probabilistic samples collected in 2005, 2006, and 2007 (a total of 247 samples) to develop the index currently in use.

Twelve metrics were chosen from a pool of more than 100 possible metrics in the development of the new mIBI. These 12 metrics provided the best correlation to the data and describe a diversity of features that characterize the quality of a stream or river. The scores for each individual metric are totaled and can range from 12 to 60. As with the fish community IBI, mIBI scores less than 36 are considered non-supporting of aquatic life use while those greater than or equal to 36 are supporting of aquatic life use.

Table 19; Evolution of the criteria used in making aquatic life use assessments with biological data.

Cycle	Criteria Development and Changes
1998	IDEM used Karr's 1986 Index of Biotic Integrity (IBI) Classification and Attributes Table to establish criteria to apply to fish community (IBI) data for use support assessments: • IBI > 44 = Fully supporting (Excellent/Good) • IBI < 44 and > 22 = Partially supporting (Fair/Poor) • IBI < 22 = Not supporting (Very Poor/No Fish)
	 IDEM's criteria for macroinvertebrate community (mIBI) data collected using kick methods: mIBI > 4 = Fully supporting mIBI < 4 and > 2 = Partially supporting mIBI < 2 = Not supporting
2000	IDEM reviewed fish community data from 1990-1995 (a total of 831 samples) to determine new, more accurate limits reflective of Indiana fish communities by subtracting ½ standard deviation from the statewide mean to calculate the following criteria: • IBI > 34 = Fully supporting • IBI < 34 and > 32 = Partially supporting • IBI < 32 = Not supporting Criteria for macroinvertebrate community data were unchanged.
2002	Based on IDEM's adoption of the U.S. EPA's integrated reporting format, the category for partially supporting was eliminated for both fish community data and macroinvertebrate community data: • IBI > 32 = Fully supporting • IBI < 32 = Not supporting Criteria for macroinvertebrate community data were unchanged.
2004 to 2008	IDEM completes its first five-year basin monitoring rotation. After reviewing the narrative aquatic life use criteria and definitions of a well-balanced aquatic community in Indiana's water quality standards (327 IAC 2-1 and 327 IAC 2-1.5) IDEM determined that IBI values previously considered partially supporting are reflective of poorer conditions and should be classified as not supporting. The resulting criteria were applied to all basins in Indiana: • IBI > 36 = Fully supporting • IBI < 36 = Not supporting With a more robust set of macroinvertebrate community data, IDEM was also able to calibrate its criteria for this type of data, developing specific criteria applicable to all basins in the state. For samples collected with an artificial substrate sampler: • mIBI > 1.8 = Fully supporting • mIBI < 1.8 = Not supporting
	For samples collected using kick methods: • mIBI > 2.2 = Fully supporting • mIBI < 2.2 = Not supporting Criteria for fish community data remain unchanged.
2010 to present	IDEM developed a new mIBI using mHAB sampling methods that accounts for all habitat types available at a given site and which is applicable in all basins in the state. All samples are collected using a D-frame net, and mIBI scores range from 12-60: ■ mIBI ≥ 36 = Fully supporting ■ mIBI < 36 = Not supporting

Consolidated Listing Methodology

For the development of its 303(d) List of Impaired Waters, IDEM has followed, to the degree possible, the 305(b) and 303(d) reporting methods outlined in the U.S. EPA's Guidance for 2006 Assessment, Listing and Reporting Requirements Pursuant to Sections 303(d), 305(b) and 314 of the CWA (U.S. EPA, 2005), as well as the additional guidance provided in the U.S. EPA memorandums containing information concerning CWA Sections 303(d), 305(b), and 314 integrated reporting and listing decisions for the 2008, 2010, 2012, 2014, and 2016 cycle (U.S. EPA, 2006-2013). The 303(d) list was developed using IDEM's 305(b) ADB. Interpretation of the data and listing decisions take into account IDEM's assessment methodologies and the U.S. EPA's guidance.

Data from a given monitoring site are considered representative of the waterbody for that distance upstream and downstream in which there are no significant influences to the waterbody that might cause a change in water quality. Using this same rationale, data may also be extrapolated to some distance into tributaries upstream of a given sampling location. Waterbody AUs with one or more monitoring sites upstream and downstream and those for which reliable assessments can be made based on extrapolation of representative data are classified as monitored. Only monitored waterbodies are considered for 303(d) listing purposes. Any waters identified as "Not Supporting" of one or more designated uses in accordance with the criteria described in previous sections of this methodology are placed on Indiana's 303(d) List of Impaired Waters.

Interpretation of the data through the 305(b) assessment process and the subsequent 303(d) listing decisions are based in large part on U.S. EPA guidance. U.S. EPA guidance calls for a comprehensive listing of all monitored or assessed waterbodies in the state. Prior to 2006, U.S. EPA required that states place each waterbody into only one category. The U.S. EPA now encourages states to place a waterbody AU into additional categories as appropriate in order to more clearly illustrate where progress has been made in TMDL development and other restoration efforts. Therefore, waterbodies are assigned to one category for each of the following designated uses: aquatic life use, recreational use, fish consumption⁷, and public water supply⁸. The following describes IDEM's categorization of Indiana waters in more detail:

- Category 1 The available data, or information, or both, indicate that all designated uses are supported and no use is threatened. Waters are listed in this category if there are data and/or other information that meet the requirements of Indiana's Consolidated Assessment and Listing Methodology (CALM) to support a determination that all designated uses are supported and no designated use is threatened.
- Category 2 The available data or information, or both, indicate the individual designated use is supported. Waters are listed in this category if there are data or other information, or both, available that meet the requirements of Indiana's CALM to support a determination that the individual designated use is supported.
- Category 3 The available data or other information, or both, are insufficient data to determine if the individual designated use is supported. Waters are listed in this category if there are no data or other information, or both, to determine whether the individual designated use is supported, or if the available data or information, or both, are not consistent with the requirements of Indiana's CALM.
- Category 4 The available data or information, or both, indicate that the individual designated use is impaired or threatened but a TMDL is not required because:
 - A. A TMDL for one or more pollutants has been completed and approved by U.S. EPA and is expected to result in attainment of all WQS applicable to the

⁷ Fish consumption is not a designated use in Indiana's WQS. IDEM assesses Indiana waters for fish consumption pursuant to current U.S. EPA policy and in keeping with CWA goals, which are reflected in Indiana's WQS (327 IAC 2-1-1.5 and 2-1.5-3.

⁸ Applicable only to waters that serve as a source of water for a public water system.

designated use.

- B. Other pollution control requirements are reasonably expected to result in the attainment of all WQS applicable to the designated use in a reasonable period of time. Consistent with the regulation under 40 CFR Part 130.7(b)(i),(ii), and (iii), waters are listed in this subcategory where other pollution control requirements required by local, state, or federal authority are stringent enough to achieve any WQS applicable to the designated use.
- C. Impairment is not caused by a pollutant. Waters are listed in this subcategory if the designated use impairment is not caused by a pollutant but is instead attributed to other types of pollution for which a TMDL cannot be calculated.
- Category 5 The available data or information, or both, indicate the individual designated use is impaired or threatened, and a TMDL is required.
 - A. This subcategory constitutes the Section 303(d) list of waters impaired or threatened by one or more pollutants for which a TMDL is required. Waters are listed in this category if it is determined in accordance with Indiana's CALM that a pollutant has caused, is suspected of causing, or is projected to cause impairment. Where more than one pollutant is associated with the impairment of a single AU, the AU will remain in Category 5 for each pollutant until the TMDL for that pollutant has been completed and approved by the U.S. EPA.
 - B. This subcategory constitutes the Section 303(d) list of waters that are impaired due to the presence of mercury or PCBs, or both, in the edible tissue of fish collected from the AUs at levels exceeding Indiana's human health criteria for these contaminants.

Because each situation is unique, and resources and data sets are sometimes limited, the 303(d) listing process may, at times, require IDEM staff to apply best professional judgement. To help stakeholders understand how designated use support was determined for individual waterbodies of interest, IDEM will make available upon request its water quality assessment notes for any waterbody AU, including any assessed in a different manner than indicated in its Consolidated Assessment and Listing Methodology

The current 303(d) List of Impaired Waters includes impairments identified on previous 303(d) lists, which still require TMDL development. For an AU to be listed, it must have been assessed using representative data, and the data must support its listing. Any data collected internally by IDEM used for listing decisions must meet the agency's quality assurance and quality control requirements as outlined in IDEM's surface water quality monitoring Quality Assurance Project Plan (QAPP). Data collected from external sources must meet the requirements articulated in the technical guidance for IDEM's External Data Framework (IDEM, 2015), which mirror those in IDEM's surface water quality monitoring QAPP for data considered usable for the purposes of CWA Sections 305(b) water quality assessments and 303(d) listing decisions.

Delisting of Impairments

U.S. EPA's guidance does not change existing rules for listing and delisting. The existing regulations require states, at the request of the U.S. EPA's Regional Administrator, to demonstrate good cause for not including impairments on the 303(d) list that were included on previous 303(d) lists (pursuant to 40 CFR Part 130.7(b)(6)(iv)). In general, IDEM will only consider delisting an AU if one of the following is true:

- New data indicate that WQS are now being met for the AU under consideration. This would typically occur during IDEM's scheduled assessments when reviewing data collected through IDEM's monitoring programs.
- The assessment or listing methodology, or both, has changed, and the AU under consideration would not be considered impaired under the new methodology.
- An error is discovered in the sampling, testing, or reporting of data that led to an inappropriate listing. IDEM will review previous assessments and 303(d) listings when there is reason to believe that the original assessment was not valid. Reassessment (review of previous assessment or 303(d) listing decisions) typically occurs as a result of ongoing quality assurance and quality control (QA/QC) of IDEM's ADB, or through inquiry by IDEM staff or external parties. Under these circumstances, the 305(b)/303(d) coordinator works with the IDEM staff initiating the question or receiving it from the external party to gather the necessary information and consult with other staff as needed to resolve the question. During reassessment, several types of information are considered, including data quality issues, past assessment methodologies, land use data, historical information from the public, or other relevant information. Regardless of the situation, no assessment is dismissed as invalid based solely on the age of the data.
- If it is determined that another program, besides the TMDL program, is better-suited to address the water quality problem, or the problem is determined not to be caused by a pollutant (see Categories 4B⁹ and 4C above).
- A TMDL has been completed, and the waterbody AU is expected to meet WQS after implementation of the TMDL (see Category 4A above).

TMDL Development and Prioritization for Ohio River Impairments

control requirements will achieve WQS within a reasonable period of time.

Because the Ohio River is a boundary between states and U.S. EPA Regions, the development of a TMDL for the river will involve more than one state. To date, no TMDLs have been completed for the reaches of the Ohio River that border Indiana. However, ORSANCO is working with Ohio, West Virginia, Kentucky, Illinois, and Indiana (IDEM) to assist U.S. EPA Region 5 in completing a bacteria TMDL for the entire river.

⁹ A decision to list a water in Category 4B using 40 CFR Part130.7(b)(1)(i) must be supported by the issuance of technology-based effluent limitations required by Sections 301(b), 306, 307 or other sections of the CWA. A decision to list in Category 4B using Part 130.7(b)(1)(ii) must be supported by the issuance of more stringent effluent limitations required by federal, state or local authority. The U.S. EPA expects that the state will provide a rationale for why it believes that these effluent limits will achieve WQS within a reasonable period of time. Placement of waters in Category 4B based on Part 130.7(b)(iii) must be supported by the existence of "other pollution control requirements (for example, best management practices) required by local, state, or federal authority" that are stringent enough to implement WQS. EPA expects that the state will demonstrate that these

TMDL Development and Prioritization for All Other Indiana Waters

The CWA does not clearly define the timeline for TMDL development. However, states are required by 40 CFR Part 130.7 to include with their 303(d) lists a priority ranking of impaired waters that will be targeted for TMDL development in the next two years. For each 303(d) listing cycle, IDEM works with U.S. EPA Region 5 to determine IDEM's short-term TMDL schedule.

In addition to developing a short term list of TMDL priorities every two years, IDEM has also developed a long term schedule to guide TMDL development through 2022. This schedule is included in the Agency's TMDL Program Priority Framework, which describes IDEM's process for implementing U.S. EPA's long term vision for assessment, restoration, and protection under the CWA Section 303(d) program.

U.S. EPA announced its long term vision in 2013 to improve implementation of the CWA 303(d) Program. In order to achieve the goals of its vision, U.S. EPA required states to develop a framework for prioritizing impaired waters for TMDL development.

IDEM's 303(d) TMDL Program Priority Framework specifically describes IDEM's methods for prioritizing waters for TMDL planning and watershed restoration. IDEM submitted the framework and its long term schedule to U.S. EPA on July 8, 2015, and U.S. EPA approved both on September 16, 2015.

In the future, IDEM may need to revise its schedule for TMDL development in the short or long term depending on unanticipated factors that can impact IDEM's TMDL monitoring activities and/or development. In such cases, IDEM will follow the methods described in its Program Priority Framework to determine any necessary changes in order to help ensure ongoing consistency with U.S. EPA's long term vision.

References Cited

- Indiana Administrative Code (IAC): http://www.in.gov/legislative/iac/title327.html
- Indiana Department of Environmental Management. 2004. Quality Assurance Project Plan for Indiana Surface Water Quality Monitoring and Total Maximum Daily Load (TMDL) Program. Indianapolis, IN: Indiana Department of Environmental Management.
- Indiana Department of Environmental Management. 2005. Surface Water Quality Monitoring Strategy 2006-2010. Indianapolis, IN: Indiana Department of Environmental Management.
- Indiana Department of Environmental Management. 2010. Surface Water Quality Monitoring Strategy 2011-2019. Indianapolis, IN: Indiana Department of Environmental Management.
- Indiana Department of Environmental Management. 2015. *Technical Guidance for the Office of Water Quality External Data Framework*. Indianapolis, IN: Indiana Department of Environmental Management.
- Karr, J.R.; K.D. Fausch; P.L. Angermeier; P.R. Yant; and I.J. Schlosser 1986. *Assessing Biological Integrity in Running Waters: A method and its rationale. Special publication 5*. Champaign, IL: Illinois Natural History Survey.
- LTI. 2007. Spatial Data Analysis for Developing Lake Nutrient Standards: Draft Report to Indiana Department of Environmental Management. Ann Arbor, Michigan: LTI Incorporated.
- Omernik, J.M. and A.L. Gallant. 1988. *Ecoregions of the Upper Midwest States*. Corvallis, OR: U.S. Environmental Protection Agency, Environmental Research Laboratory. EPA-600-3-88-037.
- Ohio River Valley Sanitation Commission. 2006. *Ohio River Valley Sanitation Commission Pollution Control Standards for discharges to the Ohio River*, 2006 Revision. Cincinnati, OH: Ohio River Valley Sanitation Commission.
- Soranno, P. A. and K. Spence Chervuli, et al. Michigan State University, Department of Fisheries and Wildlife. Personal communication to LTI Inc.
- U. S. Environmental Protection Agency. 1986. *Ambient Water Quality Criteria for Bacteria*. Washington, D.C.: U. S. Environmental Protection Agency. EPA440/5-84-002.
- U. S. Environmental Protection Agency. 1997. *Guidelines for Preparation of the State Water Quality Assessments (305[b] Reports) and Electronic Updates: Supplement*. Washington, D.C.: U. S. Environmental Protection Agency. EPA-841-B-97-002B.

- U.S. Environmental Protection Agency. 2000a. Office of Water Memorandum: Guidance to Promote Consistency in the Use of Fish and Shellfish Tissue Data by States, Territories, Authorized Tribes and EPA Regional Offices in Clean Water Act Section 303(d) Decision-making. Washington, D.C.: U.S. Environmental Protection Agency, Office of Water. WQSP-00-03.
- U.S. Environmental Protection Agency. 2000b. *Methodology for Deriving Ambient Water Quality Criteria for the Protection of Human Health*. Office of Water. EPA-822-B-00-004.
- U.S. Environmental Protection Agency. 2000c. *Nutrient Criteria Technical Guidance Manual: Lakes and Reservoirs, First Edition*. Washington, D.C.: U.S. Environmental Protection Agency, Office of Water. EPA-822-B00-001.
- U.S. Environmental Protection Agency. 2001. Water Quality Criterion for the Protection of Human Health: Methylmercury. Washington, D.C.: U.S. Environmental Protection Agency, Office of Water.. EPA-823-R-01-001
- U. S. Environmental Protection Agency. 2003. *Guidance for 2004 Assessment, Listing and Reporting Requirements Pursuant to Sections 303(d) and 305(b) of the Clean Water Act, July 21, 2003*. Washington, D.C.: U.S. Environmental Protection Agency.
- U. S. Environmental Protection Agency. 2005. *Guidance for 2006 Assessment, Listing and Reporting Requirements Pursuant to Sections 303(d), 305(b) and 314 of the Clean Water Act, July 29, 2005.* Washington, D.C.: U.S. Environmental Protection Agency.
- U. S. Environmental Protection Agency. 2006. *Information Concerning 2008 Clean Water Act Sections 303(d), 305(b), and 314 Integrated Reporting and Listing Decisions*. Washington, D.C.: U.S. Environmental Protection Agency.
- U. S. Environmental Protection Agency. 2009. *Information Concerning 2010 Clean Water Act Sections 303(d), 305(b), and 314 Integrated Reporting and Listing Decisions*. Washington, D.C.: U.S. Environmental Protection Agency.
- U. S. Environmental Protection Agency. 2010. *Guidance for Implementing the January 2001 Methylmercury Water Quality Criterion*. Washington, D.C.: U.S. Environmental Protection Agency. EPA 823-R-10-001.
- U. S. Environmental Protection Agency. 2011. *Information Concerning 2012 Clean Water Act Sections 303(d), 305(b), and 314 Integrated Reporting and Listing Decisions*. March 21, 2011 Memorandum from U.S.EPA Office of Wetlands, Oceans and Watershed to U.S. EPA Regional Water Division Directors and Directors in U.S. EPA's Region 1 Office of Environmental Measurement and Evaluation, Region 2 Division of Environmental Science and Assessment, Region 7 Environmental Sciences Division, and Region 10 Office of Environmental Assessment. Washington, D.C.: U.S. Environmental Protection Agency.

- U. S. Environmental Protection Agency. 2013. *Information Concerning 2014 Clean Water Act Sections 303(d), 305(b), and 314 Integrated Reporting and Listing Decisions.* September 3, 2013 Memorandum from U.S.EPA Office of Wetlands, Oceans and Watershed to U.S. EPA Regional Water Division Directors and the U.S. EPA Region 1 Office of Environmental Measurement and Evaluation. Washington, D.C.: U.S. Environmental Protection Agency.
- U. S. Environmental Protection Agency. 2015. Information Concerning 2016 Clean Water Act Sections 303(d), 305(b), and 314 Integrated Reporting and Listing Decisions. August 13, 2015 Memorandum from U.S.EPA Office of Wetlands, Oceans and Watershed to U.S. EPA Water Division Directors, Regions 1-10 and the U.S. EPA Region 1 Office of Environmental Measurement and Evaluation. Washington, D.C.: U.S. Environmental Protection Agency.

CALM APPENDIX A

Comparisons of Indiana's Water Quality Criteria to ORSANCO'S Pollution Control Standards and Other Criteria for Making Designated Use Support Assessments for the Ohio River

Table A-1: Comparison of criteria used to determine recreational use support.

Indicator	Type of Criteria	ORSANCO's Recreational Use Criteria	Indiana's Recreational Use Criteria	Most Stringent Criteria [1]
E. coli	Geometric Mean	Applicable April-October (Recreational Season) May not exceed 130 cfu/100 mL as a 90-day geometric mean based on no less than five samples per month	Applicable April-October (Recreational Season) May not exceed 125 cfu/100 mL based on no less than five equally spaced samples over a 30-day period. If five equally spaced samples are not available for the calculation of a geometric mean, single sample maximum applies	Indiana
E. coli	Single Sample Maximum	Applicable April-October (Recreational Season) May not exceed 240 cfu/100 mL in more than 25% of samples	Applicable April-October (Recreational Season) May not exceed 235 cfu/100 mL in any one sample in a thirty day period Except In cases where there are at least ten samples at a given site, up to 10% may exceed the single sample maximum If The exceedances are incidental and attributable solely to the discharge of treated wastewater from a wastewater treatment plant as defined in Indiana Code And The geometric mean criterion is met	Indiana

^[17]Although Indiana's E. coli numeric criteria are slightly more stringent than ORSANCO's, unlike Indiana's WQS, ORSANCO's criteria do not allow exceptions. ORSANCO's assessment methodology also incorporates analysis of single sample results, which provides a more robust assessment than Indiana's combined criteria and assessment methodology can. Indiana therefore defers to ORSANCO's assessments of recreational use support for the Ohio River.

Table A-2: Comparison of criteria used to determine fish consumption use support.

Indicator	Type/Source of Criteria	ORSANCO Criteria	Indiana Criteria	Most Stringent Criteria
Methylmercury in Fish Tissue (ug/L)	Human Health Criterion for Methylmercury (U.S. EPA, 2001)	0.3	0.3	Equally Stringent
Total Mercury in Water (ug/L)	Aquatic Life CAC (4-day average) Outside the Mixing Zone (Indiana) Not to exceed (ORSANCO)	0.012	0.012	Equally Stringent
Dioxin (2, 3, 7, 8- TCDD) in Water (ug/L)	CCC Human Health (30-day average) Outside the Mixing Zone (Indiana) CWA Section 304(a) Human Health Criterion for Priority Pollutants (ORSANCO)	0.000000005	0.0000001	ORSANCO
CCC for Human Health (30-day average) Outside the Mixing Zone (Indiana) Polychlorinated Biphenyls (PCBs) in Water (ug/L) ^[1] CWA Section 304(a) Human Health Criterion for Priority Pollutants (ORSANCO)		0.000064 ^[2]	0.00079	ORSANCO

Indiana has two criteria for PCBs which could be used to make fish consumption use assessments, both of which address different ways of preventing exposure through consumption of fish, one by preventing bioaccumulation of the contaminant in the fish and the other to protect against exposure through the consumption of contaminated fish. The criterion shown in the table is the CCC Human Health criterion for waters outside the mixing zone. Human health criteria are calculated for and intended to protect from exposure through public drinking water supplies withdrawn from surface waters, and nondrinking water exposures such as consumption of fish. Therefore, the human health criteria (both ORSANCO's and Indiana's) are appropriate for use in fish consumption assessments. The Aquatic Life CAC of 0.014 ug/L for PCBs could be used in a similar manner as the Aquatic Life CAC for total mercury to prevent bioaccumulation of PCBs in fish. However, the Human Health CCC for PCBs is far more protective and is used instead to make fishable use assessments for the Ohio River. The opposite is true for total mercury, which is why the Aquatic Life CAC of 0.012 ug/L is used instead of the Human Health CCC of 0.15 ug/L.

[2] This criterion applies to total PCBs (e.g. the sum of all congener or all isomer or homolog or Arochlor analyses).

Table A-3: Comparison of metals criteria used to determine aquatic life use support. Hardness is expressed as mg/L of CaCO₃.

Metal	Fraction	Acute or Chronic	ORSANCO's Criterion Concentration (ug/L)	ORSANCO's Dissolved Criterion Conversion Factors	Indiana's Criterion Concentration (ug/L)	Indiana's Dissolved Criterion Conversion Factors	Most Stringent Criteria
Mercury ^[1]	Dissolved (ORSANCO) Total (Indiana)	Chronic	0.91	0.85 (dissolved)	0.012 (total)	NA	Indiana
Arsenic ^[1]	Dissolved ^[2]	Chronic	150	1.0	190	1	ORSANCO
Cadmium	Dissolved ^[2]	Chronic	e ^{(0.7409(In hardness)-4.719)}	1.101672 - [In(hardness) * 0.041838]	e ^{(0.7852[ln (hardness)]-3.490)}	1.101672 - [(In(hardness) (0.041838)]	ORSANCO
Chromium III	Dissolved ^[2]	Chronic	e ^{(0.819[ln (hardness)]+0.6848)}	0.86	e ^{(0.8190[ln (hardness)]+1.561)}	0.860	ORSANCO
Chromium VI	Dissolved ^[2]	Chronic	11	0.962	11	0.962	Equally stringent
Copper	Dissolved ^[2]	Chronic	e ^{(0.8545(In hardness)-1.702)}	0.960	e ^{(0.8545[In (hardness)]-1.465)}	0.960	ORSANCO
Lead	Dissolved ^[2]	Chronic	e ^{(1.273(In hardness)-4.705)}	1.46203 - [In(hardness) * 0.145712]	e ^{(1.273[In (hardness)]-4.705)}	1.46203 – [(In hardness) (0.145712)]	Equally stringent
Nickel	Dissolved ^[2]	Chronic	e ^{(0.846(In hardness)+0.0584)}	0.997	e ^{(0.846[In (hardness)]+1.1645)}	0.997	ORSANCO
Selenium	Total	Chronic	5				ORSANCO
Silver	Dissolved ^[2]	Acute	e ^{(1.72(In hardness)-6.59)}		e ^{(1.72[ln (hardness)]-6.52)} /2	0.85	Indiana
Zinc	Dissolved ^[2]	Chronic	e ^{(0.8473(In hardness)+0.884)}	0.986	e ^{(0.8473[ln (hardness)]+0.7614)}	0.986	Indiana

This criterion is expressed in ORSANCO's Pollution Control Standards as "Not to Exceed" and in Indiana's WQS as a 4-day average.

[2] Unless otherwise shown, dissolved metals criteria are calculated as the total recoverable criterion multiplied by the dissolved criterion conversion factor. Assessments are made by comparing dissolved results against the established or calculated criterion.

Table A-4(a): Comparison of sulfate and cyanide criteria used to determine aquatic life use support. Hardness is

expressed as mg/L of CaCO₃.

Indicator	Type of Criteria	ORSANCO's ALUS Criteria	Indiana's ALUS Criteria	Most Stringent Criteria
Free Cyanide ^[1] (ug/L)	Chronic	5.2	5.2	Equally stringent
Chloride ^[2] mg/L)	Chronic	No criterion	230	Indiana
Sulfate ^[3] (mg/L): Hardness greater than or equal to 100 mg/L but less than or equal to 500 mg/L And	Not to Exceed	No criterion	[-7.478+(5.79*hardness) + (54.163*chloride)] * 0.65	Indiana
Chloride (mg/L) greater than or equal to 5 mg/L but less than 25 mg/L				
Sulfate ^[3] (mg/L): Hardness greater than or equal to 100 mg/L but less than or equal to 500 mg/L And	Not to Exceed	No criterion	[1.276+(5.508*hardness) - (1.457*chloride)] * 0.65	Indiana
Chloride (mg/L) greater than or equal to 25 mg/L but less than or equal to 500 mg/L				
Sulfate ^[3] (mg/L): Hardness less than 100 mg/L				
And	Not to Exceed	No criterion	500	Indiana
Chloride (mg/L) less than or equal to 500 mg/L				
Sulfate ^[3] (mg/L): Hardness greater than 500 mg/L				
And	Not to Exceed	No criterion	[57.478+(5.79*500) + (54.163*chloride)] * 0.65	Indiana
Chloride (mg/L) greater tha or equal to 5 mg/L but less than 25 mg/L				
Sulfate ^[3] (mg/L): Hardness greater than 500 mg/L				
And	Not to Exceed	No criterion	[1.276+(5.508*500) - (1.457*chloride)] * 0.65	Indiana
Chloride (mg/L) greater than or equal to 25 mg/L but less than or equal to 500 mg/L				

This criterion is expressed in ORSANCO's Pollution Control Standards the criterion is expressed as "Not to Exceed" and in Indiana's WQS as a 4-day average.

^[2] ORSANCO's Pollution Control Standards do not contain a chloride criterion for the protection of aquatic life. Therefore, IDEM uses the data collected by ORSANCO for the purposes of making its aquatic life use assessments for the Ohio River.

^[3] Indiana's criterion for sulfate is a calculated criterion which requires both pH and hardness values and is rounded to nearest whole number for the purposes of assessment. ORSANCO's Pollution Control Standards do not contain a sulfate criterion for the protection of aquatic life. Therefore, IDEM uses the data collected by ORSANCO to calculate the applicable criteria for the purposes of making its aquatic life use assessments for the Ohio River.

Table A-5: Comparison of ammonia, dissolved oxygen, pH and temperature criteria used to determine aquatic life

use support.

use support. Indicator	Type of Criteria	ORSANCO's ALUS Criteria	Indiana's ALUS Criteria	Most Stringent	
	Cilleria			Criteria	
		[((0.0577/(1+10(7.688-pH)))) + (2.487/(1-10(pH-7.688)))] * Minimum of (2.85 or (1.45*100.028*(25-T)))	[((0.0577/(1+10(7.688-pH)))) + (2.487/(1-10(pH-7.688)))] * (1.45*100.028*(25 - (Maximum [T OR 7])))		
Ammonia (mg/L)	Not to	Where: T = Temperature in °C	Where: T = Temperature in °C	Equally	
applicable March 1 to October 31		Note: For the above equation, multiply the parenthetical equation by 2.85 when T is less than or equal to 14.51°C. When T is greater than 14.51°C, multiply the parenthetical equation by (1.45 * 10(0.028*(25-T)).	Note: For the above equation, the last term should be 10(0.028*(25-T)) for all T greater than 7°C. When T is equal to or less than 7°C or less, the last term in the equation should be 10(0.028*(25-7)) or 10(0.504)	Equally stringent	
Ammonia (mg/L) applicable November 1 to last day of February Not to Exceed		[((0.0577/(1+10(7.688-pH)))) + (2.487/(1-10(pH-7.688)))] * (1.45*100.028 * (25-(Maximum [T OR 7]))) Where: T = Temperature in °C Note: For the above equation, the last term should be 10(0.028*(25-T)) for all T is greater than 7°C. When T is equal or less than 7°C, the last term in the equation should be 10(0.028*(25-7)) or 10(0.504)	Same criteria year round	Equally stringent	
Dissolved Oxygen (mg/L) applicable April 15 to June 15	Not to Exceed	Minimum concentration 5.0 at all times	Average concentration at least 5.0 per calendar day and a minimum concentration of 4 at all times	ORSANCO	
Dissolved Oxygen (mg/L) applicable June 16 to April 14	Not to Exceed	Average concentration at least 5.0 per calendar day and a minimum concentration of 4at all times	Average concentration at least 5.0 per calendar day and a minimum concentration of4 at all times	Equally stringent	
pH (standard units)	Not to Exceed	No value less than 6.0 nor greater than 9.0	No value less than 6.0 nor greater than 9.0	Equally stringent	
Temperature (expressed in °C and °F)	Not to exceed	Allowable values expressed as Period Averages and Maximum Temperatures	Allowable values expressed as Maximum Temperatures	ORSANCO ^[4]	

^[4] Both ORSANCO's Pollution Control Standards and Indiana's WQS articulate maximum allowable temperatures. ORSANCO's standards also include allowable period average temperatures, which are more stringent than the maximum allowable temperatures in either set of standards.

CALM APPENDIX B

Derivation of Criteria Values for Concentrations of Mercury and PCBs in Fish Tissue

U.S. EPA stipulates that the risk assessment parameters used to categorize fish tissue contaminant data must be at least as protective as those used in the WQS-based fish concentrations. The equation for calculating a fish tissue criterion for PCBs utilizes the guidance provided by U.S. EPA for calculating screening values for target analytes (http://www.epa.gov/waterscience/fishadvice/volume1/v1ch5.pdf). U.S. EPA's Office of Water recommends the use of this calculation method because it is the basis for developing current water quality criteria for the protection of human health. The general equation used for calculating Screening Values (SVs) for carcinogens in fish tissue is derived from this guidance and is as follows:

SVc = [(RL/CSF)*BW]/CR

Equation 1

where:

SVc = Screening value for a carcinogen (mg/kg; ppm)

RL = Maximum acceptable risk level (dimensionless)

CSF = Oral cancer slope factor (mg/kg-d)-1

BW = Mean body weight of the general population (kg)

CR = Mean daily consumption rate of species of interest (kg/d)

In determining a screening value or fish tissue criterion for PCBs, the same assumptions and parameters used for calculating human health water quality criteria were applied. These parameters include a BW of 70 kg, CSF (of 2.0 (mg/kg-d)-1, RL of 10-5, and CR of 17.5 (g/d).

The general equation for calculating a fish tissue screening value for PCBs is:

Fish Tissue Screening Value
$$(mg/kg) = \frac{\left[\frac{Cancer\ Risk\ Level}{q1*\left((mg/kg/d)^{-1}\right)}\right] \times Body\ Weight\left(kg\right)}{Fish\ Consumption\left(kg/d\right)}$$
Equation 2

Therefore,

Cancer risk level (the RL value from equation 1) = 10-5

q1 (the CSF from equation 1) = of 2.0 (mg/kg-d)-1

BW (same in both equations) = 70 kg

Fish Consumption (CR in equation 1) = 17.5 (g/d) or 0.0175 (kg/d)

PCB Fish Tissue Screening Value
$$(mg/kg) = \frac{\left[\frac{1E-05}{2.0 \left(mg/kg/d\right)^{-1}}\right] \times 70 \left(kg\right)}{0.0175 \left(kg/d\right)} = 0.02 \left(mg/kg\right)$$

A tissue-based criterion eliminates the need for a bioaccumulation factor in the criterion calculation while PCB exposure from drinking water is negligible (http://www.great-lakes.net/humanhealth/lake/superior.html).

ATTACHMENT 2

Draft Assessment Methodology for the Assessment of Waters Designated for Public Water-Supply

Unlike most other designated uses, which apply to all waters of the state, the public water- supply use is very narrowly defined in Indiana's water quality standards (WQS). The water quality criteria specific to public water supply (PWS) were established to protect the surface water quality at the intake – the point at which the water is withdrawn for treatment.

IDEM's previous and current methodology designates any waterbody with an active¹ surface water intake as a source water for the purposes of making CWA 305(b) assessments and 303(d) listing decisions. However, the revision to the methodology expands the definition of a source water to include surface waters with intakes for emergency water supplies and those waters that have been determined to have a direct influence on a PWS well. Although intakes for emergency water supplies are not regularly used for source water, they may be placed into service if needed and thus should carry the same designation as other source waters.

IDEM has also identified five PWS systems that are under the direct influence of surface waters. Although some mitigation may occur through infiltration of the surface water through the soil layer, IDEM has chosen to designate these waters as source waters based on their potential ability to carry any contaminants into the PWS. If and when IDEM identifies additional surface waters with the potential to directly influence a PWS well, they will be designated for the PWS use and assessed in the manner described in this methodology.

Changes to Indiana's Reach Index to Support Water Quality Assessments of Waters Designated for PWS

Many of the waters currently designated as source waters for PWS and those to be newly designated as such will need to be reindexed to support the new water quality assessment methods described in this document. This is because Indiana's Reach Index, which allows mapping of Indiana's streams as linear features and its lakes as polygons, does not allow for the mapping of individual points. As presently indexed, any waterbody with a surface water intake is designated as a source water for PWS regardless of its size, leading to over-extrapolation of data during the assessment process.

In order to determine source water quality at the intake, IDEM must define new, smaller assessment units. Any stream on which an intake is located will be reindexed. IDEM will not reindex inland lakes or Lake Michigan but will reindex the Lake Michigan shoreline in order to apply its revised assessment methodology.

Inland Lakes and Streams

For inland lakes and streams, IDEM's methods for defining assessment units for PWS are based on the approach described in Indiana's Source Water Assessment Plan (SWAP) for developing source water assessments (SWAs), required under the federal Safe Drinking Water Act (SDWA), for PWSs that rely on surface water as part or all of their supply. This approach includes an evaluation of susceptibility, which is the potential for a PWS intake to draw in

¹ "Active" intakes are those that are currently in use. "Inactive" intakes are those that were previously in service but taken offline by the treatment facility and which are unlikely to ever be re-activated.

surface water with contaminant concentrations that would cause concern for water-utility operators or the consumer (IDEM, 2000).

According to the SWAP, susceptibility may be represented as a series of "zones" for the purposes of developing contingency plans and to prepare for emergency response. The zones in which contamination has the potential to create a water-supply emergency or have otherwise adverse effects within a matter of hours or days are those in close proximity to the intake.

While these zones are not intended to support water quality assessments for the purposes of CWA 305(b) assessments, their use for assessments is in keeping with the water quality criteria in Indiana's WQS, which were "established to protect the surface water quality at the point at which water is withdrawn for treatment for public supply."

Inland lakes and reservoirs are treated as individual assessment units for the purposes of PWS assessments, regardless of where in the waterbody the intake is located. This is consistent with Indiana's SWAP, in which susceptibility zones are defined around the entire perimeter of the lake. This approach assumes that contaminants introduced anywhere in the lake have the potential to impact the quality of the water withdrawn at the intake, and therefore provides a representative unit of assessment for the purposes of determining designated use support.

For all streams, including the Ohio River, IDEM has defined assessment units (AUs) for each intake based on the "Emergency Management Zone", which begins at the point of surface water withdrawal at the intake to 1,000 feet upstream. The AUs in the Indiana Reach Index on which surface water intakes are located are currently much larger than 1,000 feet and will need to be reindexed to accommodate these more narrowly- applied assessments.

Lake Michigan

IDEM's PWS use assessments for Lake Michigan will apply only to the areas in which source waters are withdrawn within Indiana's state boundary. For the purposes of determining support of PWS use in Lake Michigan, IDEM has defined its AUs based on the "Immediate Nearshore Area" (INA) as defined in Indiana's SWAP. The INA is all the land within 1,000 feet of the shoreline, extending 0.5 mile on either side of where the intake pipe intersects the shoreline area. This is the area that has the greatest potential for contaminants coming from the shoreline to have adverse effects on the PWS within a matter of hours or days.

The lateral distance of each AU will be limited to the INA. The distance out into the lake will extend to the Indiana border, which lies entirely within the nearshore waters of Lake Michigan².

Surface Waters with a Direct Influence on a PWS Well

To date, IDEM has identified five PWS systems using ground water as their primary source of drinking water with one or more wells that have been determined to be under the direct influence of surface water. All of these systems are community PWS systems, which are public water systems that provide water for human consumption to at least 15 service connections used

² In its Great Lakes Monitoring and Research Strategy, U.S. EPA defines the boundary between offshore and nearshore areas as the depth contour equal to the mean depth of the lake. The nearshore area consists of water adjacent to the shoreline and no more than 85 meters in depth. Based on the delineation provided in the strategy, the entire Indiana portion of Lake Michigan lies within the nearshore area (U.S. EPA, 1992).

by year-round residents, or which regularly serve at least 25 year-round residents (e.g. municipalities, subdivisions, and mobile home parks). IDEM expects to identify additional public water systems in the future that are under the direct influence of surface water which, in addition to community water systems, could include other systems such as non-transient non-community water systems. Non-transient, non-community water systems are public water systems that serve at least 25 of the same people more than six months per year (e.g., schools, factories, industrial parks, office buildings).

For any public water system well under the direct influence of surface waters, it is possible that pollutants in surface waters located within the well field can reach the well through infiltration, through absorption into the soil, or through conduits such as field tiles or water distribution piping that intercepts sandy soils. Specific sources of contaminants vary based on location but can include agricultural chemicals and nonpoint source runoff from roads and highways.

The geographic extent of surface water influence has been modeled in the Wellhead Protection Plans for those community PWS systems with areas known to be susceptible to surface water. For the purposes of use support assessments, any surface water within the modeled area of influence will be designated as a PWS.

Non-transient, non-community public water systems are not required to complete a Wellhead Protection Plan. IDEM has provided each non-transient, non-community public water system well found to be under the direct influence of surface water Source Water Assessment specific to their drinking water well location(s) and which define a 3,000-foot radius of concern around the well. For the purposes of use support assessments, any surface water within the 3,000-foot radius of concern will be designated as a PWS.

Water Quality Indicators for Determining Support of PWS Use

Indicators used in the assessment of drinking water use support include the following:

- Any substances for which numeric criteria for human health apply at the point of water intake that have been identified in Tables 6-1 and 8-3 of Indiana's Water Ouality Standards.³
- Any substances for which numeric criteria are defined specifically for the PWS
 use⁴ with the exception of total coliform bacteria for which Level 1 and Level 2
 Assessments under the federal SDWA Revised Total Coliform Rule (RTCR) are
 used.
- The cyanobacterial toxins Cylindrospermopsin and Microcystin-LR for which U.S. EPA has issued drinking water health advisory values.

Notice of Public Comment Period for Indiana's Draft 2016 303(d) of Impaired Waters: Attachment 7

80

³ The criteria identified in Table 6-1 are applicable to waters outside the Great Lakes basin and can be found in 327 IAC 2-1-6. The criteria identified in Table 8-3 apply to waters located within the Great Lakes basin and can be found in 327 IAC 2-1.5-8.

⁴ For all waters in the Great lakes basin, these substances and criteria are defined in 327 IAC 2-1.5-8(f). For all other Indiana waters, these substances and criteria are defined in 327 IAC 2-1-6(e).

Water Quality Criteria and Other Benchmarks for Determining Support of PWS Use

Human Health Criteria Applicable at the Point of Intake and Other Water Quality Criteria Specific to the PWS Use

Indiana's WQS contain human health criteria for several substances applicable at the point of intake in order to protect the public from negative health effects that could occur if they are found in high concentrations in source waters.

For waters in the Great Lakes basin, IDEM will apply the most stringent of the Human Non-cancer Criterion (HNC), or the Human Cancer Criterion (HCC) defined for drinking water in Table 8-3 of Indiana's WOS.

For waters outside the Great Lakes basin, IDEM will apply the continuous criterion concentration (CCC) values shown in Table 6-1 of Indiana's WQS at the point of water intake, which represents the most stringent human health criterion for a given substance and is thus the most protective of the PWS use.

Indiana's WQS contain numeric criteria specifically for waters designated as source waters for PWS, which, like human health criteria, are applicable at the point of intake⁵. The WQS also include the following criteria to prevent taste and odor issues and to protect human health:

- Chloride. (250 mg/l)
- Sulfate. (250 mg/l)
- Dissolved solids.(750 mg/l) (or 1,200 micromhos specific conductance as a surrogate)
- Nitrite. (1 mg/l)
- Nitrogen, measured as the sum of nitrate and nitrite. (10 mg/l)

The criteria for chloride, sulfate, and dissolved solids are intended to prevent taste and odor issues. The criteria for nitrite and nitrogen are intended to protect human health.

IDEM will apply these criteria to data sets meeting the minimum data requirements identified in Table 2 and which were collected from waters designated for PWS in accordance with this methodology.

Indiana's WQS also contain numeric criteria for total coliform bacteria for waters designated as source waters for PWS and which are also applicable at the point of intake⁶. However, because exceedances of these criteria in source waters do not prohibit or otherwise limit the use of those waters for PWS, IDEM instead bases its assessment methodology for bacteria in source waters on the federal SDWA RTCR. The RTCR went into effect in Indiana on April 1, 2016, replacing the Total Coliform Rule which had been in effect since 1989. Under the previous rule, there was no systematic way to determine when MCL violations for bacteria were attributable to source water issues, whereas the RTCR does. Because the RTCR provides a means of identifying PWSs adversely impacted by bacterial contamination in source waters, it provides greater opportunities for their protection through IDEM's CWA programs.

The RTCR is intended primarily to protect the integrity of the drinking water distribution

Notice of Public Comment Period for Indiana's Draft 2016 303(d) of Impaired Waters: Attachment 7

⁶ See footnote 1.

⁵ For waters in the Great lakes basin, these substances and criteria are defined in 327 IAC 2-1.5-8(f). For all other Indiana waters, these substances and criteria are defined in 327 IAC 2-1-6(e). ⁶ See footnote 1.

system. However, the Level 1 and Level 2 Assessments, which are required in cases where bacteria are detected in treated water, requires an examination of source waters in addition to the investigation of other factors⁷. Therefore, the results of Level 1 and 2 assessments conducted under the RTCR will reveal those situations in which MCL violations for bacteria are attributable to source water contamination, as opposed to issues within the plant and/or its distribution system.

Although all PWS are required to sample for bacteria, bacterial contamination in source water is primarily a concern for facilities that draw their supplies from surface water, which is vulnerable to far more sources of fecal contamination than ground water. PWS wells under the direct influence of surface water are also somewhat vulnerable to bacterial contamination. However, bacteria can be effectively removed with conventional PWS treatment; specifically, the disinfection portion of the treatment process, which is required for all surface water systems. Therefore, it is rarely the case that MCL violations for bacteria in treated water are the result of excessive bacterial concentrations in source water.

By using RTCR assessment results instead of applying a numeric criterion, IDEM's PWS methodology balances the possibility that bacterial contamination in a source water might impair its designated use (i.e. prohibit or otherwise limit its use for PWS) with the greater likelihood that MCL violations for bacteria (indicators of potential impairment) are attributable solely to issues within the plant or its distribution system, or both. Using the RTCR ensures that IDEM's assessments will achieve the following:

- Identify those rare cases in which bacterial contamination in source water is limiting or prohibiting the use of an otherwise treatable supply or driving a need for additional types of treatment above and beyond conventional methods.
- Do not assess as impaired source waters based on MCL violations attributable to problems within the facility or its distribution system, or both issues for which other regulatory means already exist to remedy under the SDWA.

Benchmarks Used to Assess for Cyanobacterial Toxins

Algae are a common component of aquatic ecosystems, and are commonly found in Indiana lakes and streams. However, the concentrated presence of blue-green algae (cyanobacteria) can be linked to some adverse health effects and as a result, cyanobacterial toxins are a growing concern for drinking water facilities. It should be noted here that not all blue-green algal blooms produce toxins, and the specific conditions that lead to cyanobacterial toxin production are not well understood in the scientific community.

The SDWA requires water treatment facilities to notify the public when they detect a health risk in treated drinking water supplies. IDEM considers any consumption and use notification issued by a water treatment facility based on cyanobacterial toxin concentrations in treated drinking water to be indicative of source water impairment.

Currently, there are no U.S. Federal water quality numeric criteria or regulations for cyanobacteria or cyanobacterial toxins in drinking water under the SDWA, or for ambient waters

⁷ See http://in.gov/idem/cleanwater/2494.htm for more detailed information regarding Level 1 and Level 2 Assessments under the RTCR.

⁸ Personal communication with Stacy Jones, Technical Environmental Specialist for IDEM OWQ's Drinking Water Branch (January 15, 2016).

under the CWA. Indiana's WQS likewise contain no numeric criteria for these substances. However, they do contain narrative criteria intended to protect surface water quality, including those waters designated as a PWS. These criteria state that all Indiana surface waters shall be "free from substances in concentrations that on the basis of available scientific data are believed to be sufficient to injure, be chronically toxic to, or be carcinogenic, mutagenic or teratogenic to humans..."

In the absence of state or federal numeric criteria for cyanobacteria or cyanobacterial toxins, IDEM considers the following benchmarks provided in U.S. EPA's drinking water10-day health advisories defensible for use in assessments based on Indiana's narrative water quality criteria:

- Cylindrospermopsin concentrations greater than 3.0 micrograms per liter.
- Total microcystin concentrations greater than 1.6 micrograms per liter (using mycrocystin-LR, one of the most potent forms of the toxin, as a surrogate).

Cyanobacterial blooms are seasonal in nature with most occurring in late summer. However, high concentrations of cyanobacterial toxins have been found to occur even in colder months. Therefore, IDEM applies these benchmarks to data collected any time of the year. The occurrence of cyanobacterial toxins in treated drinking water depends on their levels in the raw source water, and the effectiveness of treatment methods for removing cyanobacteria and cyanobacterial toxins during the treatment process.

U.S. EPA's Health Advisory values were developed to protect the public from exposure to cyanobacterial toxins in treated drinking water, not source waters. Given this, using these values as benchmarks for the assessment of untreated source waters is conservative in nature, and based on the idea that if source waters meet these benchmarks, drinking water treatment plants can be reasonably confident that their treatment processes will result in concentrations that are below those that might result in adverse health effects.

However, IDEM's CWA 305(b) and 303(d) assessment and listing processes should not be construed as a public health advisory because they do not reflect conditions in real time. U.S. EPA's health advisories for cyanobacterial toxins are intended to guide treatment decisions when the risk of cyanobacterial toxin contamination is high.

It is important to emphasize that the public cannot assume that because a particular waterbody appears on the 303(d) list for a cyanobacterial toxin impairment, the treated water they draw from the tap is in any way unsafe to drink. The 303(d) list identifies waterbodies that are not fully supporting their designated uses, but is not intended to provide the public with information regarding the quality of the treated drinking water they get from PWSs.

-

⁹ 327 IAC 2-1-6 (a)(2) and 327 IAC 2-1.5-8(b)(2).

While mindful of the differences in purpose and function of U.S. EPA's health advisories and CWA requirements to determine the degree to which our surface water resources are supporting their use as a PWS, IDEM believes that applying U.S. EPA's Health Advisory numbers as benchmarks provides for greater protection of source waters. Many of the same practices that can help to control taste and odor issues, which are often driven by nutrient enrichment, can also help to reduce the occurrence of algal blooms in surface waters. Where sufficient data are available, applying these benchmarks will help to identify those source waters that are more susceptible to cyanobacterial toxins and prioritize them for further evaluation for CWA Sections 303(d) and 305(b) purposes.

Minimum Data Requirements for Assessment

The PWS use is unlike other designated uses in that it is very narrowly defined in Indiana's WQS. Given the limited size of the AUs defined and designated for PWS, it is unlikely that IDEM will find a significant amount of existing data in its own database to use for assessments with this methodology.

It is anticipated that in the short-term, assessments in accordance with this methodology will rely almost entirely on water quality data collected by PWS facilities. Most of the data that facilities collect are compliance data, which come from the analysis of "finished" or treated water, not untreated source water. There is no requirement under the SDWA for facilities to monitor their intake water, and currently few PWS facilities collect raw water quality data at their intakes. However, through the implementation of its External Data Framework, IDEM hopes to build collaborative partnerships with drinking water facilities and other interested parties to collect the high quality data needed to support assessments going forward. IDEM will also explore the feasibility of expanding its own monitoring program to provide water quality data for assessment and continues to seek additional sources of existing data at or near surface water intakes.

All available water quality data meeting IDEM's data quality requirements, whether collected by IDEM or external parties, will be used for assessment. U.S. EPA guidance suggests that, while all readily available data should be reviewed, 305(b) assessment decisions should be based on data five years old or less. For bacteria, all Level 1 and Level 2 Assessments performed in accordance with the RTCR within the most recent five consecutive years will be considered valid for the purposes of designated use assessments of PWS.

Table 1 provides minimum data requirements for assessments of PWS use support, along with any corresponding requirements regarding timing and frequency of data collection activities.

Table 1: Minimum data requirements for the CWA 305(b) assessments of PWS use support.

Parameter Type	Minimum Information Required for Assessment	Index Period
	Drinking Water Use Support – All Waters	
Chemical Toxicants	Minimum of three measurements collected within the same year at least one month apart	Most recent five consecutive years
	Minimum of one measurement	
Cyanobacterial Toxins	Or One consumption and use notification issued by a water treatment facility based on cyanobacterial toxin concentrations in treated drinking water	Most recent five consecutive years
Conventional Inorganics	Minimum of three measurements collected within the same year at least one month apart	Most recent five consecutive years
Bacteria	All Level 1 and/or Level 2 assessments performed in accordance with the RTCR	Most recent five consecutive years

For each AU with sufficient data to make one or more designated use assessments, IDEM applies the 305(b) assessment process described in Table 2. The specific criteria or benchmarks to be applied to the data will depend, in some cases, on the location of the waterbody from which they were collected. Assessment data are integrated for the purposes of making water quality assessments, meaning that all data for a given waterbody are considered together, and each type of data are treated as independently applicable.

Table 2: Water quality assessment methodology for determining PWS use support.

Drinking Water Use Support - All Waters The following waters are designated for PWS: Streams with active PWS intakes (including the Ohio River) Streams with emergency water-supply intakes that draw from reservoirs Inland Lakes with active PWS intakes or intakes for emergency water-supplies Certain sections of the Lake Michigan shoreline Surface waters with a direct influence on a PWS well When IDEM has data for a waterbody designated for PWS, those data will be compared to the applicable water quality criteria in Indiana's WQS and other benchmarks identified in this methodology to determine if the drinking water use is supported. Total metals, total cyanide, pesticides, polychlorinated biphenyls (PCBs), polycyclic aromatic hydrocarbons (PAHs), and other organic contaminants were evaluated on a site by site basis and judged according to magnitude of the exceedance(s) of Indiana's WQS for point of water intake and the number of times exceedance(s) occurred. For **Chemical Toxicants** any one pollutant (grab or composite samples), the following assessment criteria are applied. "Raw" water is untreated surface water collected from the waterbody of interest. **Fully Supporting Not Supporting**

	Drinking Water Use Support – All	Waters
	For waters in the Great Lakes basin: Not more than one exceedance in raw water of the human noncancer criterion (HNC) or the human cancer criterion (HCC), whichever is more stringent, within a three-year period	For waters in the Great Lakes basin: More than one exceedance in raw water of the human noncancer criterion (HNC) or the human cancer criterion (HCC), whichever is more stringent, within a three -year period
	For downstate waters: Not more than one exceedance in raw water of the continuous criterion concentration (CCC) at the point of water intake within a three year period	For downstate waters: More than one exceedance in raw water of the continuous criterion concentration (CCC) at the point of water intake within a three -year period
	Fully Supporting	Not Supporting
Cyanobacterial Toxins	Not more than one exceedance in raw water of 3.0 micrograms per liter for Cylindrospermopsin or 1.6 micrograms per liter of total microcystin (using mycrocystin-LR as a surrogate) at the point of water intake within a three -year period	More than one exceedance in raw water of 3.0 micrograms per liter for Cylindrospermopsin or 1.6 micrograms per liter of total microcystin (using mycrocystin-LR as a surrogate) at the point of water intake within a three-year period
	And	Or
	No more than one consumption and use notification issued by a water treatment facility during the five -year index period for the assessment based on cyanobacterial toxin concentrations	More than one consumption and use notification issued by a water treatment facility during the five-year index period for the assessment based on cyanobacterial toxin concentrations
Conventional Inorganics	Dissolved solids (or specific conductance as and nitrogen (measured as NO3 + NO2) we Indiana's WQS for point of water intake and occurred. For any single pollutant (grab or assessment criteria are applied to data sets measurements. "Raw" water is untreated su of interest.	ere evaluated for the exceedance(s) of the number of times the exceedance(s) composite samples), the following consisting of three or more
	Fully Supporting	Not Supporting
	Not more than 10% of sample results exceed the applicable criteria or benchmark in raw water	More than 10% of sample results exceed the applicable criteria or benchmark in raw water
	Fully Supporting	Not Supporting
Bacteria	No Level 1 or Level 2 assessment conducted in accordance with the RTCR indicating bacteria violations wholly or partly attributable to source water	One or more Level 1 or Level 2 assessments conducted in accordance with the RTCR indicating bacteria violations wholly or partly attributable to source water

References

- Indiana Department of Environmental Management. 2000. *Indiana's Source Water Assessment Plan*. Indianapolis, Indiana: Indiana Department of Environmental Management. 159 pp. http://in.gov/idem/cleanwater/2368.htm
- U.S. Environmental Protection Agency. 2013. *National Primary Drinking Water Regulations: Revisions to the Total Coliform Rule; Final Rule*. 40 CFR Parts 141 and 142: https://www.gpo.gov/fdsys/pkg/FR-2013-02-13/pdf/2012-31205.pdf
- U.S. Environmental Protection Agency. 2015a. *Drinking Water Health Advisory for the Cyanobacterial Microcystin Toxins*. U.S. Environmental Protection Agency, Office of Water, Health and Ecological Criteria Division: Washington, D. C. 67 pp. EPA-820R15100.
- U.S. Environmental Protection Agency. 2015b. *Drinking Water Health Advisory for the Cyanobacterial Toxin Cylindrospermopsin*. U.S. Environmental Protection Agency, Office of Water, Health and Ecological Criteria Division: Washington, D. C. 44 pp. EPA-820R15101.
- U.S. Environmental Protection Agency. 1992. *Great Lakes Monitoring and Research Strategy*. U.S. Environmental Protection Agency, Office of Research and Development: Washington, D. C. 218 pp. EPA/620/R-92/001. http://nepis.epa.gov/

ATTACHMENT 4

Waterbody Impairments Added to Category 4A based on Total Maximum Daily Load Development

Table 4a: Approved TMDLs resulting in changes to Category 5 for the 2016 cycle.

TMDL KEY	APPROVAL DATE	TMDL DOCUMENT TITLE
48	9/30/2015	TOTAL MAXIMUM DAILY LOAD FOR THE SOUTHERN WHITEWATER RIVER WATERSHED

Table 4b: Waterbody impairments moved from Category 5 to Category 4A on Indiana's Consolidated List based on the approval of the required TMDL.

TMDL KEY	BASIN	HYDROLOGIC UNIT CODE	COUNTY	ASSESSMENT UNIT ID	ASSESSMENT UNIT NAME	CAUSE OF IMPAIRMENT
48	GREAT MIAMI RIVER	50800030502	FRANKLIN	ING0352_01	SALT CREEK	E. COLI
48	GREAT MIAMI RIVER	50800030603	FRANKLIN	ING0363_T1008	JIM RUN	E. COLI
48	GREAT MIAMI RIVER	50800030604	FRANKLIN	ING0364_01	PIPE CREEK	E. COLI
48	GREAT MIAMI RIVER	50800030604	FRANKLIN	ING0364_T1003	WALNUT FORK	E. COLI
48	GREAT MIAMI RIVER	50800030605	FRANKLIN	ING0365_02	WHITEWATER CANAL	E. COLI
48	GREAT MIAMI RIVER	50800030802	FRANKLIN	ING0382_01	BLUE CREEK	E. COLI
48	GREAT MIAMI RIVER	50800030802	FRANKLIN	ING0382_02	WOLF CREEK	E. COLI
48	GREAT MIAMI RIVER	50800030803	FRANKLIN	ING0383_02	BIG CEDAR CREEK	E. COLI
48	GREAT MIAMI RIVER	50800030803	FRANKLIN	ING0383_T1003	SLEEPY HOLLOW	E. COLI
48	GREAT MIAMI RIVER	50800030803	FRANKLIN	ING0383_T1004	BIG CEDAR CREEK- UNNAMED TRIBUTARY	E. COLI
48	GREAT MIAMI RIVER	50800030803	FRANKLIN	ING0383_T1005	POSSUM HOLLOW	E. COLI
48	GREAT MIAMI RIVER	50800030804	FRANKLIN	ING0384_01	WHITEWATER RIVER	E. COLI
48	GREAT MIAMI RIVER	50800030804	FRANKLIN	ING0384_T1003	RICHLAND CREEK	E. COLI
48	GREAT MIAMI RIVER	50800030806	DEARBORN	ING0386_01	WHITEWATER RIVER	E. COLI
48	GREAT MIAMI RIVER	50800030806	FRANKLIN	ING0386_02	JOHNSON FORK	E. COLI
48	GREAT MIAMI RIVER	50800030806	DEARBORN	ING0386_T1001	LOGAN CREEK	E. COLI
48	GREAT MIAMI RIVER	50800030806	FRANKLIN	ING0386_T1006	CRANES RUN	E. COLI
48	GREAT MIAMI RIVER	50800030806	FRANKLIN	ING0386_T1007	JOHNSON FORK - UNNAMED TRIBUTARY	E. COLI
48	GREAT MIAMI RIVER	50800030806	DEARBORN	ING0386_T1008	JOHNSON FORK - UNNAMED TRIBUTARY	E. COLI
48	GREAT MIAMI RIVER	50800030808	FRANKLIN	ING0388_01	SOURS RUN	E. COLI
48	GREAT MIAMI RIVER	50800030808	FRANKLIN	ING0388_T1005	SOURS RUN - UNNAMED TRIBUTARY	E. COLI
48	GREAT MIAMI RIVER	50800030808	FRANKLIN	ING0388_T1007	SATER RUN	E. COLI

Table 4c: Waterbody impairments moved from Categories 2 or 3 to Category 4A on Indiana's Consolidated List based on the approval of the required TMDL. These are waters that were not previously listed in Category 5 but were determined to be impaired through reassessments completed as part of the TMDL process. The placement of these impairments into Category 4A does not change the number of impairments listed in Category 5. They are included in this notice in order to provide a full accounting of all impairments

for which TMDLs have been approved during the 2016 cycle.

TMDL KEY	BASIN	HYDROLOGIC UNIT CODE	COUNTY	ASSESSMENT UNIT ID	ASSESSMENT UNIT NAME	CAUSE OF IMPAIRMENT
48	GREAT MIAMI RIVER	50800030501	DECATUR	ING0351_01	SALT CREEK	E. COLI
48	GREAT MIAMI RIVER	50800030501	DECATUR	ING0351_T1001	SALT CREEK - UNNAMED TRIBUTARY	E. COLI
48	GREAT MIAMI RIVER	50800030501	DECATUR	ING0351_T1002	SALT CREEK - UNNAMED TRIBUTARY	E. COLI
48	GREAT MIAMI RIVER	50800030501	DECATUR	ING0351_T1003	SALT CREEK - UNNAMED TRIBUTARY	E. COLI
48	GREAT MIAMI RIVER	50800030502	DECATUR	ING0352_T1001	SALT CREEK - UNNAMED TRIBUTARY	E. COLI
48	GREAT MIAMI RIVER	50800030502	DECATUR	ING0352_T1002	SALT CREEK - UNNAMED TRIBUTARY	E. COLI
48	GREAT MIAMI RIVER	50800030502	DECATUR	ING0352_T1003	RIGHTHAND FORK SALT CREEK	E. COLI
48	GREAT MIAMI RIVER	50800030502	DECATUR	ING0352_T1004	RIGHTHAND FORK SALT CREEK - UNNAMED TRIBUTARY	E. COLI
48	GREAT MIAMI RIVER	50800030502	DECATUR	ING0352_T1005	RIGHTAND FORK SALT CREEK - UNNAMED TRIBUTARY	E. COLI
48	GREAT MIAMI RIVER	50800030502	FRANKLIN	ING0352_T1006	RIGHTHAND FORK SALT CREEK	E. COLI
48	GREAT MIAMI RIVER	50800030502	FRANKLIN	ING0352_T1006	RIGHTHAND FORK SALT CREEK	IMPAIRED BIOTIC COMMUNITIES
48	GREAT MIAMI RIVER	50800030502	FRANKLIN	ING0352_T1006	RIGHTHAND FORK SALT CREEK	NUTRIENTS
48	GREAT MIAMI RIVER	50800030503	RUSH	ING0353_01	BULL FORK	E. COLI
48	GREAT MIAMI RIVER	50800030503	FRANKLIN	ING0353_02	BULL FORK	E. COLI
48	GREAT MIAMI RIVER	50800030503	FRANKLIN	ING0353_T1001	BULL FORK - UNNAMED TRIBUTARY	E. COLI
48	GREAT MIAMI RIVER	50800030503	RUSH	ING0353_T1002	BULL FORK - UNNAMED TRIBUTARY	E. COLI
48	GREAT MIAMI RIVER	50800030503	DECATUR	ING0353_T1003	BULL FORK - UNNAMED TRIBUTARY	E. COLI
48	GREAT MIAMI RIVER	50800030503	DECATUR	ING0353_T1004	BULL FORK - UNNAMED RIBUTARY	E. COLI
48	GREAT MIAMI RIVER	50800030503	FRANKLIN	ING0353_T1005	BULL FORK - UNNAMED RIBUTARY	E. COLI
48	GREAT MIAMI RIVER	50800030503	FRANKLIN	ING0353_T1007	BULL FORK - UNNAMED TRIBUTARY	E. COLI
48	GREAT MIAMI RIVER	50800030504	FRANKLIN	ING0354_02	LITTLE SALT CREEK	E. COLI
48	GREAT MIAMI RIVER	50800030504	FRANKLIN	ING0354_T1002	LITTLE SALT CREEK, SOUTH FORK	E. COLI
48	GREAT MIAMI RIVER	50800030504	FRANKLIN	ING0354_T1003	LITTLE SALT CREEK, SOUTH FORK	E. COLI
48	GREAT MIAMI RIVER	50800030504	FRANKLIN	ING0354_T1004	LITTLE SALT CREEK, SOUTH FORK - UNNAMED TRIBUTARY	E. COLI
48	GREAT MIAMI RIVER	50800030505	FRANKLIN	ING0355_01	SALT CREEK	E. COLI
48	GREAT MIAMI RIVER	50800030505	FRANKLIN	ING0355_T1001	HARVEY BRANCH	E. COLI

TMDL KEY	BASIN	HYDROLOGIC UNIT CODE	COUNTY	ASSESSMENT UNIT ID	ASSESSMENT UNIT NAME	CAUSE OF IMPAIRMENT
48	GREAT MIAMI RIVER	50800030505	FRANKLIN	ING0355_T1002	HARVEY BRANCH	E. COLI
48	GREAT MIAMI RIVER	50800030505	FRANKLIN	ING0355_T1003	HARVEY BRANCH - UNNAMED TRIBUTARY	E. COLI
48	GREAT MIAMI RIVER	50800030505	FRANKLIN	ING0355_T1004	BACHELORS RUN	E. COLI
48	GREAT MIAMI RIVER	50800030601	DEARBORN	ING0361_02	PIPE CREEK	E. COLI
48	GREAT MIAMI RIVER	50800030601	RIPLEY	ING0361_T1003	PIPE CREEK - UNNAMED TRIBUTARY	E. COLI
48	GREAT MIAMI RIVER	50800030601	RIPLEY	ING0361_T1004	PIPE CREEK - UNNAMED TRIBUTARY	E. COLI
48	GREAT MIAMI RIVER	50800030601	RIPLEY	ING0361_T1005	PIPE CREEK - UNNAMED TRIBUTARY	E. COLI
48	GREAT MIAMI RIVER	50800030601	RIPLEY	ING0361_T1006	PIPE CREEK - UNNAMED TRIBUTARY	E. COLI
48	GREAT MIAMI RIVER	50800030601	RIPLEY	ING0361_T1006A	PIPE CREEK - UNNAMED TRIBUTARY	E. COLI
48	GREAT MIAMI RIVER	50800030601	RIPLEY	ING0361_T1007	PIPE CREEK - UNNAMED TRIBUTARY	E. COLI
48	GREAT MIAMI RIVER	50800030601	RIPLEY	ING0361_T1008	PIPE CREEK - UNNAMED TRIBUTARY	E. COLI
48	GREAT MIAMI RIVER	50800030601	FRANKLIN	ING0361_T1009	PIPE CREEK - UNNAMED TRIBUTARY	E. COLI
48	GREAT MIAMI RIVER	50800030602	FRANKLIN	ING0362_02A	CLEAR CREEK - UNNAMED TRIBUTARY	E. COLI
48	GREAT MIAMI RIVER	50800030602	FRANKLIN	ING0362_T1002	CLEAR CREEK - UNNAMED TRIBUTARY	E. COLI
48	GREAT MIAMI RIVER	50800030602	RIPLEY	ING0362_T1003	CLEAR CREEK - UNNAMED TRIBUTARY	E. COLI
48	GREAT MIAMI RIVER	50800030602	FRANKLIN	ING0362_T1004	CLEAR CREEK - UNNAMED TRIBUTARY	E. COLI
48	GREAT MIAMI RIVER	50800030603	FAYETTE	ING0363_01	DUCK CREEK	E. COLI
48	GREAT MIAMI RIVER	50800030603	FRANKLIN	ING0363_02	DUCK CREEK	E. COLI
48	GREAT MIAMI RIVER	50800030603	FAYETTE	ING0363_T1001	DUCK CREEK - UNNAMED TRIBUTARY	E. COLI
48	GREAT MIAMI RIVER	50800030603	FRANKLIN	ING0363_T1002	DUCK CREEK - UNNAMED TRIBUTARY	E. COLI
48	GREAT MIAMI RIVER	50800030603	FRANKLIN	ING0363_T1003	DUCK CREEK - UNNAMED TRIBUTARY	E. COLI
48	GREAT MIAMI RIVER	50800030603	FRANKLIN	ING0363_T1004	DUCK CREEK - UNNAMED TRIBUTARY	E. COLI
48	GREAT MIAMI RIVER	50800030603	FRANKLIN	ING0363_T1005	DUCK CREEK - UNNAMED TRIBUTARY	E. COLI
48	GREAT MIAMI RIVER	50800030603	FRANKLIN	ING0363_T1006	DUCK CREEK - UNNAMED TRIBUTARY	E. COLI
48	GREAT MIAMI RIVER	50800030603	FRANKLIN	ING0363_T1007	DUCK CREEK - UNNAMED TRIBUTARY	E. COLI
48	GREAT MIAMI RIVER	50800030603	FRANKLIN	ING0363_T1009	DUCK CREEK - UNNAMED TRIBUTARY	E. COLI
48	GREAT MIAMI RIVER	50800030603	FRANKLIN	ING0363_T1010	LITTLE DUCK CREEK	E. COLI
48	GREAT MIAMI RIVER	50800030604	FRANKLIN	ING0364_02	PIPE CREEK	E. COLI
48	GREAT MIAMI RIVER	50800030604	FRANKLIN	ING0364_T1001	PIPE CREEK - UNNAMED TRIBUTARY	E. COLI
48	GREAT MIAMI RIVER	50800030604	FRANKLIN	ING0364_T1002	RUSSELL BRANCH	E. COLI

TMDL KEY	BASIN	HYDROLOGIC UNIT CODE	COUNTY	ASSESSMENT UNIT ID	ASSESSMENT UNIT NAME	CAUSE OF IMPAIRMENT
48	GREAT MIAMI RIVER	50800030605	FRANKLIN	ING0365_01	WHITEWATER RIVER	E. COLI
48	GREAT MIAMI RIVER	50800030605	FRANKLIN	ING0365_T1003	MCCARTY'S RUN	E. COLI
48	GREAT MIAMI RIVER	50800030801	DEARBORN	ING0381_01	BLUE CREEK	E. COLI
48	GREAT MIAMI RIVER	50800030803	FRANKLIN	ING0383_01	BIG CEDAR CREEK	E. COLI
48	GREAT MIAMI RIVER	50800030204	FRANKLIN	ING0384_T1001	LITTLE CEDAR CREEK	E. COLI
48	GREAT MIAMI RIVER	50800030806	DEARBORN	ING0386_T1002	LOGAN CREEK - UNNAMED TRIBUTARY	E. COLI
48	GREAT MIAMI RIVER	50800030806	FRANKLIN	ING0386_T1006A	CRANES RUN - UNNAMED TRIBUTARY	E. COLI
48	GREAT MIAMI RIVER	50800030807	FRANKLIN	ING0387_02	DRY FORK, WHITEWATER RIVER	E. COLI

ATTACHMENT 5 Waterbody Impairments Removed from Category 5 Based on Water Quality Improvements

BASIN	HYDROLOGIC UNIT CODE	COUNTY	ASSESSMENT UNIT ID	ASSESSMENT UNIT NAME	CAUSE OF IMPAIRMENT
UPPER WABASH RIVER	51201030404	DELAWARE	INB0344_02	MISSISSINEWA RIVER	PCBS (FISH TISSUE)
GREAT MIAMI RIVER	50800030503	FRANKLIN	ING0353_02	BULL FORK	DISSOLVED OXYGEN
GREAT MIAMI RIVER	50800030802	FRANKLIN	ING0382_02	WOLF CREEK	DISSOLVED OXYGEN
GREAT MIAMI RIVER	50800030804	FRANKLIN	ING0384_01	WHITEWATER RIVER	DISSOLVED OXYGEN
GREAT MIAMI RIVER	50800030806	FRANKLIN	ING0386_02	JOHNSON FORK	DISSOLVED OXYGEN
PATOKA RIVER	51202090102	ORANGE	INP0912_T1001	HOGS DEFEAT CREEK	E. COLI
PATOKA RIVER	51202090202	DUBOIS	INP0922_T1003	FLAT CREEK	E. COLI
PATOKA RIVER	51202090502	PIKE	INP0952_T1005	FLAT CREEK - UNNAMED TRIBUTARY	E. COLI
PATOKA RIVER	51202090701	PIKE	INP0971_01	PATOKA RIVER, SOUTH FORK	PH
PATOKA RIVER	51202090701	PIKE	INP0971_01	PATOKA RIVER, SOUTH FORK	DISSOLVED OXYGEN
PATOKA RIVER	51202090806	GIBSON	INP0986_03	PATOKA RIVER	E. COLI
PATOKA RIVER	51202090807	GIBSON	INP0987_01	PATOKA RIVER	E. COLI
PATOKA RIVER	51202090807	GIBSON	INP0987_02	PATOKA RIVER	E. COLI
WHITE RIVER, EAST FORK	51202040106	HENRY	INW0416_01	BIG BLUE RIVER	NUTRIENTS
WHITE RIVER, EAST FORK	51202040604	JOHNSON	INW0464_T1008	AMITY DITCH	E. COLI
WHITE RIVER, EAST FORK	51202050202	RUSH	INW0522_01	LITTLE FLATROCK RIVER	E. COLI
WHITE RIVER, EAST FORK	51202060105	DECATUR	INW0615_02	CLIFTY CREEK, FALL FORK	IMPAIRED BIOTIC COMMUNITIES
WHITE RIVER, EAST FORK	51202060310	BARTHOLOMEW	INW063A_02	SAND CREEK	DISSOLVED OXYGEN
WHITE RIVER, EAST FORK	51202070606	SCOTT	INW0766_01	MUSCATATUCK RIVER	E. COLI
WHITE RIVER, EAST FORK	51202070701	JENNINGS	INW0771_01	VERNON FORK MUSCATATUCK RIVER	PH
WHITE RIVER, EAST FORK	51202070701	JENNINGS	INW0771_01	VERNON FORK MUSCATATUCK RIVER	DISSOLVED OXYGEN
WHITE RIVER, EAST FORK	51202070701	JENNINGS	INW0771_01	VERNON FORK MUSCATATUCK RIVER	NUTRIENTS
WHITE RIVER, EAST FORK	51202070701	JENNINGS	INW0771_01	VERNON FORK MUSCATATUCK RIVER	IMPAIRED BIOTIC COMMUNITIES
WHITE RIVER, EAST FORK	51202070902	WASHINGTON	INW0792_01	MUSCATATUCK RIVER	DISSOLVED OXYGEN

ATTACHMENT 6 Waterbody Impairments Added to Category 5 (Indiana's 303(d) List)

BASIN	HYDROLOGIC UNIT CODE	COUNTY	ASSESSMENT UNIT ID	ASSESSMENT UNIT NAME	CAUSE OF IMPAIRMENT
LOWER WABASH RIVER	51201111505	SULLIVAN	INB11F5_T1003	SULPHUR CREEK	NICKEL (DISSOLVED)
LOWER WABASH RIVER	51201111505	SULLIVAN	INB11F5_T1003	SULPHUR CREEK	COPPER (DISSOLVED)
LOWER WABASH RIVER	51201111505	SULLIVAN	INB11F5_T1003	SULPHUR CREEK	ZINC (DISSOLVED)
LOWER WABASH RIVER	51201111505	SULLIVAN	INB11F5_T1005	SULPHUR CREEK	CADMIUM (DISSOLVED)
LOWER WABASH RIVER	51201111505	SULLIVAN	INB11F5_T1005	SULPHUR CREEK	ZINC (DISSOLVED)
GREAT MIAMI RIVER	50800030502	FRANKLIN	ING0352_01	SALT CREEK	IMPAIRED BIOTIC COMMUNITIES
GREAT MIAMI RIVER	50800030502	FRANKLIN	ING0352_01	SALT CREEK	NUTRIENTS
GREAT MIAMI RIVER	50800030502	DECATUR	ING0352_T1003	RIGHTHAND FORK SALT CREEK	IMPAIRED BIOTIC COMMUNITIES
GREAT MIAMI RIVER	50800030505	FRANKLIN	ING0355_T1002	HARVEY BRANCH	IMPAIRED BIOTIC COMMUNITIES
GREAT MIAMI RIVER	50800030601	RIPLEY	ING0361_02	PIPE CREEK	DISSOLVED OXYGEN
GREAT MIAMI RIVER	50800030601	RIPLEY	ING0361_T1005	PIPE CREEK - UNNAMED TRIBUTARY	DISSOLVED OXYGEN
GREAT MIAMI RIVER	50800030602	FRANKLIN	ING0362_01	WHITEWATER CANAL	E. COLI
GREAT MIAMI RIVER	50800030602	FRANKLIN	ING0362_01	WHITEWATER CANAL	IMPAIRED BIOTIC COMMUNITIES
GREAT MIAMI RIVER	50800030605	FRANKLIN	ING0365_02	WHITEWATER CANAL	IMPAIRED BIOTIC COMMUNITIES
GREAT MIAMI RIVER	50800030605	FRANKLIN	ING0365_T1003	MCCARTY'S RUN	IMPAIRED BIOTIC COMMUNITIES
GREAT MIAMI RIVER	50800030801	DEARBORN	ING0381_01	BLUE CREEK	IMPAIRED BIOTIC COMMUNITIES
GREAT MIAMI RIVER	50800030801	DEARBORN	ING0381_01	BLUE CREEK	DISSOLVED OXYGEN
GREAT MIAMI RIVER	50800030802	FRANKLIN	ING0382_01	BLUE CREEK	IMPAIRED BIOTIC COMMUNITIES
GREAT MIAMI RIVER	50800030806	DEARBORN	ING0386_T1001	LOGAN CREEK	DISSOLVED OXYGEN
GREAT MIAMI RIVER	50800030806	FRANKLIN	ING0386_T1006A	CRANES RUN - UNNAMED TRIBUTARY	DISSOLVED OXYGEN
GREAT MIAMI RIVER	50800030807	FRANKLIN	ING0387_02	DRY FORK, WHITEWATER RIVER	IMPAIRED BIOTIC COMMUNITIES
UPPER ILLINOIS RIVER	71200011308	LAKE	INK01D8_T1008	WEST CREEK - UNNAMED TRIBUTARY	IMPAIRED BIOTIC COMMUNITIES
GREAT LAKES	71200030406	LAKE	INK0346_01	GRAND CALUMET RIVER	DISSOLVED OXYGEN
OHIO RIVER TRIBUTARIES	51401040805	CRAWFORD	INN0485_10	BLUE RIVER	IMPAIRED BIOTIC COMMUNITIES
OHIO RIVER TRIBUTARIES	51401040905	HARRISON	INN0495_01	BLUE RIVER	IMPAIRED BIOTIC COMMUNITIES

BASIN	HYDROLOGIC UNIT CODE	COUNTY	ASSESSMENT UNIT ID	ASSESSMENT UNIT NAME	CAUSE OF IMPAIRMENT
OHIO RIVER TRIBUTARIES	51401040905	HARRISON	INN0495_03	BLUE RIVER	IMPAIRED BIOTIC COMMUNITIES
PATOKA RIVER	51202090101	ORANGE	INP0911_01	PATOKA RIVER	E. COLI
PATOKA RIVER	51202090201	DUBOIS	INP0921_T1004	GRASSY FORK	E. COLI
PATOKA RIVER	51202090201	DUBOIS	INP0921_T1004	GRASSY FORK	NUTRIENTS
PATOKA RIVER	51202090201	DUBOIS	INP0921_T1004	GRASSY FORK	DISSOLVED OXYGEN
PATOKA RIVER	51202090202	DUBOIS	INP0922_T1001	FLAT CREEK	E. COLI
PATOKA RIVER	51202090302	DUBOIS	INP0932_01	BRUNER CREEK	E. COLI
PATOKA RIVER	51202090302	DUBOIS	INP0932_02	BRUNER CREEK	E. COLI
PATOKA RIVER	51202090302	DUBOIS	INP0932_T1001	SHORT CREEK	E. COLI
PATOKA RIVER	51202090303	DUBOIS	INP0933_T1001	INDIAN CREEK	E. COLI
PATOKA RIVER	51202090403	DUBOIS	INP0943_T1006	TEDER CREEK	E. COLI
PATOKA RIVER	51202090404	DUBOIS	INP0944_T1004	BUFFALO STREAM	E. COLI
PATOKA RIVER	51202090405	DUBOIS	INP0945_01	ELL CREEK	E. COLI
PATOKA RIVER	51202090404	DUBOIS	INP0945_01A	ELL CREEK - UNNAMED TRIBUTARY	E. COLI
PATOKA RIVER	51202090404	DUBOIS	INP0945_01B	ELL CREEK - UNNAMED TRIBUTARY	E. COLI
PATOKA RIVER	51202090406	DUBOIS	INP0946_T1003	ALTAR CREEK	E. COLI
PATOKA RIVER	51202090702	PIKE	INP0972_T1004	HONEY CREEK	IMPAIRED BIOTIC COMMUNITIES
PATOKA RIVER	51202090703	GIBSON	INP0973_01	PATOKA RIVER, SOUTH FORK	E. COLI
PATOKA RIVER	51202090703	PIKE	INP0973_T1005	TURKEY CREEK	IMPAIRED BIOTIC COMMUNITIES
OHIO RIVER TRIBUTARIES	50902030304	DEARBORN	INV0334_03	TANNERS CREEK	IMPAIRED BIOTIC COMMUNITIES
OHIO RIVER TRIBUTARIES	50902030402	DEARBORN	INV0342_01	SOUTH HOGAN CREEK	IMPAIRED BIOTIC COMMUNITIES
OHIO RIVER TRIBUTARIES	50902030403	DEARBORN	INV0343_01	SOUTH HOGAN CREEK	IMPAIRED BIOTIC COMMUNITIES
WHITE RIVER, WEST FORK	51202040201	RUSH	INW0421_01	LITTLE BLUE RIVER	DISSOLVED OXYGEN
WHITE RIVER, WEST FORK	51202040203	RUSH	INW0423_01	LITTLE BLUE RIVER	IMPAIRED BIOTIC COMMUNITIES
WHITE RIVER, WEST FORK	51202040203	RUSH	INW0423_01	LITTLE BLUE RIVER	DISSOLVED OXYGEN
WHITE RIVER, WEST FORK	51202040303	SHELBY	INW0433_01	BRANDYWINE CREEK	E. COLI
WHITE RIVER, WEST FORK	51202040401	HENRY	INW0441_01	SUGAR CREEK	E. COLI
WHITE RIVER, WEST FORK	51202040401	HENRY	INW0441_T1001	HENDRICKS BROOK	E. COLI
WHITE RIVER, WEST FORK	51202040401	HENRY	INW0441_T1002	GRAIN CREEK	E. COLI

BASIN	HYDROLOGIC UNIT CODE	COUNTY	ASSESSMENT UNIT ID	ASSESSMENT UNIT NAME	CAUSE OF IMPAIRMENT
WHITE RIVER, WEST FORK	51202040401	HENRY	INW0441_T1003	PEE DEE DITCH	E. COLI
WHITE RIVER, WEST FORK	51202040402	HANCOCK	INW0442_01	SUGAR CREEK	IMPAIRED BIOTIC COMMUNITIES
WHITE RIVER, WEST FORK	51202040504	MARION	INW0454_T1002	DOE CREEK	E. COLI
WHITE RIVER, WEST FORK	51202040701	SHELBY	INW0471_01	SNAIL CREEK	E. COLI
WHITE RIVER, WEST FORK	51202040701	JOHNSON	INW0471_T1001	SNODGRASS DITCH	E. COLI
WHITE RIVER, WEST FORK	51202040701	SHELBY	INW0471_T1002	SEXTON DITCH	DISSOLVED OXYGEN
WHITE RIVER, WEST FORK	51202040701	SHELBY	INW0471_T1002	SEXTON DITCH	E. COLI
WHITE RIVER, WEST FORK	51202060105	BARTHOLOMEW	INW0615_02	CLIFTY CREEK, FALL FORK	E. COLI
WHITE RIVER, WEST FORK	51202060105	BARTHOLOMEW	INW0615_03	CLIFTY CREEK, FALL FORK	E. COLI
WHITE RIVER, WEST FORK	51202060105	DECATUR	INW0615_T1002	CLIFTY CREEK, FALL FORK - UNNAMED TRIBUTARY	E. COLI
WHITE RIVER, WEST FORK	51202060105	DECATUR	INW0615_T1003	CLIFTY CREEK, FALL FORK - UNNAMED TRIBUTARY	E. COLI
WHITE RIVER, WEST FORK	51202060105	DECATUR	INW0615_T1004	CLIFTY CREEK, FALL FORK - UNNAMED TRIBUTARY	E. COLI
WHITE RIVER, WEST FORK	51202060105	DECATUR	INW0615_T1005	CLIFTY CREEK, MIDDLE FORK	E. COLI
WHITE RIVER, WEST FORK	51202060105	BARTHOLOMEW	INW0615_T1006	CLIFTY CREEK, MIDDLE FORK	E. COLI
WHITE RIVER, WEST FORK	51202060105	DECATUR	INW0615_T1006A	CLIFTY CREEK, MIDDLE FORK - UNNAMED TRIBUTARY	E. COLI
WHITE RIVER, WEST FORK	51202060302	DECATUR	INW0632_01	MUDDY FORK SAND CREEK	E. COLI
WHITE RIVER, WEST FORK	51202060302	DECATUR	INW0632_02	MUDDY FORK SAND CREEK	IMPAIRED BIOTIC COMMUNITIES
WHITE RIVER, WEST FORK	51202060302	DECATUR	INW0632_02	MUDDY FORK SAND CREEK	E. COLI
WHITE RIVER, WEST FORK	51202060302	DECATUR	INW0632_T1004	MUDDY FORK SAND CREEK - UNNAMED TRIBUTARY	E. COLI
WHITE RIVER, WEST FORK	51202060304	DECATUR	INW0634_01	SAND CREEK	IMPAIRED BIOTIC COMMUNITIES
WHITE RIVER, WEST FORK	51202060304	DECATUR	INW0634_01	SAND CREEK	E. COLI
WHITE RIVER, WEST FORK	51202060304	DECATUR	INW0634_T1006	SAND CREEK - UNNAMED TRIBUTARY	E. COLI
WHITE RIVER, WEST FORK	51202060304	DECATUR	INW0634_T1007	LOST FORK	E. COLI
WHITE RIVER, WEST FORK	51202060404	JACKSON	INW0644_02	WHITE CREEK	IMPAIRED BIOTIC COMMUNITIES
WHITE RIVER, WEST FORK	51202060404	JACKSON	INW0644_02	WHITE CREEK	E. COLI
WHITE RIVER, WEST FORK	51202060502	JACKSON	INW0652_01	WHITE RIVER, EAST FORK	E. COLI

BASIN	HYDROLOGIC UNIT CODE	COUNTY	ASSESSMENT UNIT ID	ASSESSMENT UNIT NAME	CAUSE OF IMPAIRMENT
WHITE RIVER, WEST FORK	51202070202	JENNINGS	INW0722_02	LITTLE GRAHAM CREEK	E. COLI
WHITE RIVER, WEST FORK	51202070204	JENNINGS	INW0724_02	GRAHAM CREEK	E. COLI
WHITE RIVER, WEST FORK	51202070605	JEFFERSON	INW0765_01	MUSCATATUCK RIVER	E. COLI
WHITE RIVER, WEST FORK	51202070605	SCOTT	INW0765_02	MUSCATATUCK RIVER	E. COLI
WHITE RIVER, WEST FORK	51202070701	JENNINGS	INW0771_01	VERNON FORK MUSCATATUCK RIVER	E. COLI
WHITE RIVER, WEST FORK	51202070704	JACKSON	INW0774_03	MUTTON CREEK	E. COLI
WHITE RIVER, WEST FORK	51202070706	JACKSON	INW0776_01	VERNON FORK MUSCATATUCK RIVER	DISSOLVED OXYGEN
WHITE RIVER, WEST FORK	51202070803	SCOTT	INW0783_01	HONEY RUN	E. COLI
WHITE RIVER, WEST FORK	51202070803	SCOTT	INW0783_01	HONEY RUN	DISSOLVED OXYGEN
WHITE RIVER, WEST FORK	51202070803	SCOTT	INW0783_01	HONEY RUN	IMPAIRED BIOTIC COMMUNITIES
WHITE RIVER, WEST FORK	51202070803	WASHINGTON	INW0783_04	THOMAS DITCH	E. COLI
WHITE RIVER, WEST FORK	51202070803	WASHINGTON	INW0783_04	THOMAS DITCH	IMPAIRED BIOTIC COMMUNITIES
WHITE RIVER, WEST FORK	51202070803	WASHINGTON	INW0783_04	THOMAS DITCH	DISSOLVED OXYGEN
WHITE RIVER, WEST FORK	51202080101	WASHINGTON	INW0811_02	RUSH CREEK	DISSOLVED OXYGEN
WHITE RIVER, WEST FORK	51202080101	WASHINGTON	INW0811_02	RUSH CREEK	E. COLI
WHITE RIVER, WEST FORK	51202080402	JACKSON	INW0842_01	LITTLE SALT CREEK	E. COLI
WHITE RIVER, WEST FORK	51202080402	JACKSON	INW0842_02	LITTLE SALT CREEK	E. COLI
WHITE RIVER, WEST FORK	51202080404	BROWN	INW0844_01	SOUTH FORK SALT CREEK	DISSOLVED OXYGEN
WHITE RIVER, WEST FORK	51202080404	BROWN	INW0844_01	SOUTH FORK SALT CREEK	IMPAIRED BIOTIC COMMUNITIES
WHITE RIVER, WEST FORK	51202080902	LAWRENCE	INW0892_01	INDIAN CREEK	E. COLI
WHITE RIVER, WEST FORK	51202080902	LAWRENCE	INW0892_T1002	MITCHELL BRANCH	E. COLI
WHITE RIVER, WEST FORK	51202080903	LAWRENCE	INW0893_T1004	SPRING CREEK	E. COLI
WHITE RIVER, WEST FORK	51202081005	LAWRENCE	INW08A5_01	EAST FORK WHITE RIVER	E. COLI
WHITE RIVER, WEST FORK	51202081103	MARTIN	INW08B3_01	BOGGS CREEK	E. COLI
WHITE RIVER, WEST FORK	51202081305	ORANGE	INW08D5_01	LOST RIVER	IMPAIRED BIOTIC COMMUNITIES
WHITE RIVER, WEST FORK	51202081305	ORANGE	INW08D5_01	LOST RIVER	E. COLI

BASIN	HYDROLOGIC UNIT CODE	COUNTY	ASSESSMENT UNIT ID	ASSESSMENT UNIT NAME	CAUSE OF IMPAIRMENT
WHITE RIVER, WEST FORK	51202081502	DUBOIS	INW08F2_01	LOWER EAST FORK WHITE RIVER	E. COLI

ATTACHMENT 7 Category 5 Waters: Indiana's Draft 2016 303(d) List of Impaired Waters

BASIN	HYDROLOGIC UNIT CODE	COUNTY	ASSESSMENT UNIT ID	ASSESSMENT UNIT NAME	CAUSE OF IMPAIRMENT
GREAT LAKES	41000030401	STEUBEN	INA0341_01	WEST BRANCH FISH CREEK	E. COLI
GREAT LAKES	41000030401	STEUBEN	INA0341_01	WEST BRANCH FISH CREEK	IMPAIRED BIOTIC COMMUNITIES
GREAT LAKES	41000030401	STEUBEN	INA0341_02	WEST BRANCH FISH CREEK	IMPAIRED BIOTIC COMMUNITIES
GREAT LAKES	41000030401	STEUBEN	INA0341_02	WEST BRANCH FISH CREEK	E. COLI
GREAT LAKES	41000030402	STEUBEN	INA0342_01	FISH CREEK	E. COLI
GREAT LAKES	41000030402	STEUBEN	INA0342_T1003	FISH CREEK - UNNAMED TRIBUTARY	E. COLI
GREAT LAKES	41000030402	STEUBEN	INA0342_T1004	FISH CREEK - UNNAMED TRIBUTARY	E. COLI
GREAT LAKES	41000030404	DEKALB	INA0344_03	HIRAM SWEET DITCH	E. COLI
GREAT LAKES	41000030405	STEUBEN	INA0345_01	FISH CREEK	DISSOLVED OXYGEN
GREAT LAKES	41000030405	STEUBEN	INA0345_01	FISH CREEK	IMPAIRED BIOTIC COMMUNITIES
GREAT LAKES	41000030405	STEUBEN	INA0345_01	FISH CREEK	E. COLI
GREAT LAKES	41000030406	DEKALB	INA0346_01	FISH CREEK	E. COLI
GREAT LAKES	41000030406	DEKALB	INA0346_01	FISH CREEK	IMPAIRED BIOTIC COMMUNITIES
GREAT LAKES	41000030406	DEKALB	INA0346_02	FISH CREEK	E. COLI
GREAT LAKES	41000030406	DEKALB	INA0346_T1003	FISH CREEK - UNNAMED TRIBUTARY	IMPAIRED BIOTIC COMMUNITIES
GREAT LAKES	41000030502	DEKALB	INA0352_03	BIG RUN	E. COLI
GREAT LAKES	41000030502	DEKALB	INA0352_04	BIG RUN	E. COLI
GREAT LAKES	41000030502	DEKALB	INA0352_04	BIG RUN	IMPAIRED BIOTIC COMMUNITIES
GREAT LAKES	41000030502	DEKALB	INA0352_05	BIG RUN	IMPAIRED BIOTIC COMMUNITIES
GREAT LAKES	41000030505	DEKALB	INA0355_01	ST. JOSEPH RIVER	PCBS (FISH TISSUE)
GREAT LAKES	41000030506	DEKALB	INA0356_03	ST. JOSEPH RIVER	PCBS (FISH TISSUE)
GREAT LAKES	41000030601	DEKALB	INA0361_01	MCCULLOUGH DITCH	E. COLI
GREAT LAKES	41000030601	DEKALB	INA0361_01A	MCCULLOUGH DITCH - UPSTREAM INDIAN LAKE	E. COLI
GREAT LAKES	41000030601	DEKALB	INA0361_02	LEINS DITCH	E. COLI
GREAT LAKES	41000030601	DEKALB	INA0361_03	CEDAR CREEK	NUTRIENTS
GREAT LAKES	41000030601	DEKALB	INA0361_03	CEDAR CREEK	E. COLI
GREAT LAKES	41000030601	DEKALB	INA0361_04	CEDAR CREEK	E. COLI

BASIN	HYDROLOGIC UNIT CODE	COUNTY	ASSESSMENT UNIT ID	ASSESSMENT UNIT NAME	CAUSE OF IMPAIRMENT
GREAT LAKES	41000030601	DEKALB	INA0361_04	CEDAR CREEK	NUTRIENTS
GREAT LAKES	41000030601	DEKALB	INA0361_T1001	MCCULOUGH DITCH - UNNAMED TRIBUTARY	E. COLI
GREAT LAKES	41000030601	DEKALB	INA0361_T1002	MCCULOUGH DITCH - UNNAMED TRIBUTARY	E. COLI
GREAT LAKES	41000030602	DEKALB	INA0362_02	CEDAR CREEK	NUTRIENTS
GREAT LAKES	41000030602	DEKALB	INA0362_02	CEDAR CREEK	E. COLI
GREAT LAKES	41000030602	DEKALB	INA0362_03	CEDAR CREEK	NUTRIENTS
GREAT LAKES	41000030602	DEKALB	INA0362_03	CEDAR CREEK	E. COLI
GREAT LAKES	41000030602	DEKALB	INA0362_04	CEDAR CREEK	E. COLI
GREAT LAKES	41000030602	DEKALB	INA0362_04	CEDAR CREEK	NUTRIENTS
GREAT LAKES	41000030602	DEKALB	INA0362_T1004	SWARTZ DITCH	E. COLI
GREAT LAKES	41000030602	DEKALB	INA0363_03	CEDAR CREEK	NUTRIENTS
GREAT LAKES	41000030602	DEKALB	INA0363_03	CEDAR CREEK	E. COLI
GREAT LAKES	41000030603	DEKALB	INA0363_T1001	MATSON DITCH - UNNAMED TRIBUTARY	E. COLI
GREAT LAKES	41000030603	DEKALB	INA0363_T1001	MATSON DITCH - UNNAMED TRIBUTARY	IMPAIRED BIOTIC COMMUNITIES
GREAT LAKES	41000030604	DEKALB	INA0364_01	CEDAR CREEK	E. COLI
GREAT LAKES	41000030604	DEKALB	INA0364_01	CEDAR CREEK	PCBS (FISH TISSUE)
GREAT LAKES	41000030604	DEKALB	INA0364_02	CEDAR CREEK	PCBS (FISH TISSUE)
GREAT LAKES	41000030604	DEKALB	INA0364_02	CEDAR CREEK	E. COLI
GREAT LAKES	41000030604	DEKALB	INA0364_03	CEDAR CREEK	E. COLI
GREAT LAKES	41000030604	DEKALB	INA0364_03	CEDAR CREEK	PCBS (FISH TISSUE)
GREAT LAKES	41000030604	DEKALB	INA0364_04	CEDAR CREEK	PCBS (FISH TISSUE)
GREAT LAKES	41000030604	DEKALB	INA0364_04	CEDAR CREEK	E. COLI
GREAT LAKES	41000030604	DEKALB	INA0364_05	CEDAR CREEK	E. COLI
GREAT LAKES	41000030604	DEKALB	INA0364_05	CEDAR CREEK	PCBS (FISH TISSUE)
GREAT LAKES	41000030604	DEKALB	INA0364_06	CEDAR CREEK	E. COLI
GREAT LAKES	41000030604	DEKALB	INA0364_06	CEDAR CREEK	PCBS (FISH TISSUE)
GREAT LAKES	41000030604	DEKALB	INA0364_T1001	SMITH DITCH	E. COLI
GREAT LAKES	41000030604	DEKALB	INA0364_T1001	SMITH DITCH	IMPAIRED BIOTIC COMMUNITIES
GREAT LAKES	41000030604	DEKALB	INA0364_T1002	SMITH DITCH	E. COLI

BASIN	HYDROLOGIC UNIT CODE	COUNTY	ASSESSMENT UNIT ID	ASSESSMENT UNIT NAME	CAUSE OF IMPAIRMENT
GREAT LAKES	41000030702	DEKALB	INA0372_01	PECKHART DITCH	DISSOLVED OXYGEN
GREAT LAKES	41000030702	DEKALB	INA0372_01	PECKHART DITCH	E. COLI
GREAT LAKES	41000030702	DEKALB	INA0372_01	PECKHART DITCH	IMPAIRED BIOTIC COMMUNITIES
GREAT LAKES	41000030702	DEKALB	INA0372_02	DIEHL DITCH	E. COLI
GREAT LAKES	41000030702	DEKALB	INA0372_T1002	OBER DITCH	E. COLI
GREAT LAKES	41000030702	DEKALB	INA0372_T1002A	OBER DITCH	E. COLI
GREAT LAKES	41000030702	DEKALB	INA0372_T1003	OBER DITCH - UNNAMED TRIBUTARY	E. COLI
GREAT LAKES	41000030704	NOBLE	INA0374_03	BLACK CREEK	E. COLI
GREAT LAKES	41000030704	NOBLE	INA0374_04	BLACK CREEK	E. COLI
GREAT LAKES	41000030704	DEKALB	INA0374_05	BLACK CREEK	E. COLI
GREAT LAKES	41000030704	DEKALB	INA0374_05	BLACK CREEK	IMPAIRED BIOTIC COMMUNITIES
GREAT LAKES	41000030704	NOBLE	INA0374_T1008	BILGER DITCH	E. COLI
GREAT LAKES	41000030704	NOBLE	INA0374_T1009	WAHN DITCH	E. COLI
GREAT LAKES	41000030704	NOBLE	INA0374_T1010	BLACK CREEK - UNNAMED TRIBUTARY	E. COLI
GREAT LAKES	41000030705	DEKALB	INA0375_01	LITTLE CEDAR CREEK	E. COLI
GREAT LAKES	41000030705	DEKALB	INA0375_02	LITTLE CEDAR CREEK	E. COLI
GREAT LAKES	41000030705	DEKALB	INA0375_03	LITTLE CEDAR CREEK	E. COLI
GREAT LAKES	41000030705	DEKALB	INA0375_04	LITTLE CEDAR CREEK	E. COLI
GREAT LAKES	41000030705	DEKALB	INA0375_05	LITTLE CEDAR CREEK	E. COLI
GREAT LAKES	41000030705	DEKALB	INA0375_05	LITTLE CEDAR CREEK	IMPAIRED BIOTIC COMMUNITIES
GREAT LAKES	41000030705	ALLEN	INA0375_06	LITTLE CEDAR CREEK	E. COLI
GREAT LAKES	41000030705	ALLEN	INA0375_06	LITTLE CEDAR CREEK	IMPAIRED BIOTIC COMMUNITIES
GREAT LAKES	41000030705	DEKALB	INA0375_T1007	LITTLE CEDAR CREEK - UNNAMED TRIBUTARY	IMPAIRED BIOTIC COMMUNITIES
GREAT LAKES	41000030706	ALLEN	INA0376_02	WILLOW CREEK	E. COLI
GREAT LAKES	41000030706	ALLEN	INA0376_03	WILLOW CREEK	E. COLI
GREAT LAKES	41000030706	ALLEN	INA0376_T1004	KRUMLAUF BRANCH	E. COLI
GREAT LAKES	41000030707	DEKALB	INA0377_01	CEDAR CREEK	PCBS (FISH TISSUE)
GREAT LAKES	41000030707	DEKALB	INA0377_01	CEDAR CREEK	E. COLI
GREAT LAKES	41000030707	DEKALB	INA0377_02	CEDAR CREEK	E. COLI
GREAT LAKES	41000030707	DEKALB	INA0377_02	CEDAR CREEK	PCBS (FISH TISSUE)

BASIN	HYDROLOGIC UNIT CODE	COUNTY	ASSESSMENT UNIT ID	ASSESSMENT UNIT NAME	CAUSE OF IMPAIRMENT
GREAT LAKES	41000030707	DEKALB	INA0377_03	CEDAR CREEK	E. COLI
GREAT LAKES	41000030707	DEKALB	INA0377_03	CEDAR CREEK	IMPAIRED BIOTIC COMMUNITIES
GREAT LAKES	41000030707	DEKALB	INA0377_03	CEDAR CREEK	PCBS (FISH TISSUE)
GREAT LAKES	41000030707	ALLEN	INA0377_04	CEDAR CREEK	E. COLI
GREAT LAKES	41000030707	ALLEN	INA0377_04	CEDAR CREEK	IMPAIRED BIOTIC COMMUNITIES
GREAT LAKES	41000030707	ALLEN	INA0377_04	CEDAR CREEK	PCBS (FISH TISSUE)
GREAT LAKES	41000030707	DEKALB	INA0377_T1001	GARRETT CITY DITCH	E. COLI
GREAT LAKES	41000030707	DEKALB	INA0377_T1002	DOSCH DITCH	IMPAIRED BIOTIC COMMUNITIES
GREAT LAKES	41000030707	DEKALB	INA0377_T1002	DOSCH DITCH	NUTRIENTS
GREAT LAKES	41000030802	DEKALB	INA0382_01	ST. JOSEPH RIVER	E. COLI
GREAT LAKES	41000030802	DEKALB	INA0382_01	ST. JOSEPH RIVER	PCBS (FISH TISSUE)
GREAT LAKES	41000030802	DEKALB	INA0382_T1001	DAVIS DITCH	PCBS (FISH TISSUE)
GREAT LAKES	41000030803	ALLEN	INA0383_01	ST. JOSEPH RIVER	E. COLI
GREAT LAKES	41000030803	ALLEN	INA0383_T1003	BOGER DITCH	E. COLI
GREAT LAKES	41000030806	ALLEN	INA0386_01	ST. JOSEPH RIVER	IMPAIRED BIOTIC COMMUNITIES
GREAT LAKES	41000030806	ALLEN	INA0386_01	ST. JOSEPH RIVER	PCBS (FISH TISSUE)
GREAT LAKES	41000030806	ALLEN	INA0386_02	ST. JOSEPH RIVER	PCBS (FISH TISSUE)
GREAT LAKES	41000030806	ALLEN	INA0386_03	ST. JOSEPH RIVER	PCBS (FISH TISSUE)
GREAT LAKES	4100003090020	DEKALB	INA0392_01	PECKHART DITCH (HEADWATERS)	DISSOLVED OXYGEN
GREAT LAKES	4100003090020	DEKALB	INA0392_01	PECKHART DITCH (HEADWATERS)	IMPAIRED BIOTIC COMMUNITIES
GREAT LAKES	4100003020010	STEUBEN	INA03P1002_00	CLEAR LAKE	TOTAL MERCURY (FISH TISSUE)
GREAT LAKES	4100003020010	STEUBEN	INA03P1002_00	CLEAR LAKE	PCBS (FISH TISSUE)
GREAT LAKES	4100003050040	STEUBEN	INA03P1011_00	HAMILTON LAKE	PCBS (FISH TISSUE)
GREAT LAKES	4100003050040	STEUBEN	INA03P1011_00	HAMILTON LAKE	PHOSPHORUS
GREAT LAKES	4100003070050	ALLEN	INA03P1024_00	CEDARVILLE RESERVOIR	E. COLI
GREAT LAKES	4100003070050	ALLEN	INA03P1024_00	CEDARVILLE RESERVOIR	ALGAE
GREAT LAKES	4100003070050	ALLEN	INA03P1024_00	CEDARVILLE RESERVOIR	TASTE AND ODOR
GREAT LAKES	4100003070050	ALLEN	INA03P1024_00	CEDARVILLE RESERVOIR	PCBS (FISH TISSUE)

BASIN	HYDROLOGIC UNIT CODE	COUNTY	ASSESSMENT UNIT ID	ASSESSMENT UNIT NAME	CAUSE OF IMPAIRMENT
GREAT LAKES	4100003100040	ALLEN	INA03P1044_00	ST. JOSEPH RESERVOIR	E. COLI
GREAT LAKES	4100003100040	ALLEN	INA03P1044_00	ST. JOSEPH RESERVOIR	PCBS (FISH TISSUE)
GREAT LAKES	41000040305	ADAMS	INA0435_01	ST. MARY'S RIVER	IMPAIRED BIOTIC COMMUNITIES
GREAT LAKES	41000040305	ADAMS	INA0435_T1001	ST. MARY'S RIVER - UNNAMED TRIBUTARY	IMPAIRED BIOTIC COMMUNITIES
GREAT LAKES	41000040402	ADAMS	INA0442_01	GATES DITCH	NUTRIENTS
GREAT LAKES	41000040403	ADAMS	INA0443_T1001	FUCH DITCH	IMPAIRED BIOTIC COMMUNITIES
GREAT LAKES	41000040403	ADAMS	INA0443_T1001	FUCH DITCH	NUTRIENTS
GREAT LAKES	41000040406	ADAMS	INA0446_T1004	MARTZ CREEK	NUTRIENTS
GREAT LAKES	41000040406	ADAMS	INA0446_T1005	RUPPERT DITCH	NUTRIENTS
GREAT LAKES	41000040407	ADAMS	INA0447_01	BORUM RUN	IMPAIRED BIOTIC COMMUNITIES
GREAT LAKES	41000040407	ADAMS	INA0447_T1004	BLUHM DITCH	IMPAIRED BIOTIC COMMUNITIES
GREAT LAKES	41000040407	ADAMS	INA0447_T1005	HAHNERT DITCH	IMPAIRED BIOTIC COMMUNITIES
GREAT LAKES	41000040407	ADAMS	INA0447_T1006	HESSLER DITCH	IMPAIRED BIOTIC COMMUNITIES
GREAT LAKES	41000040407	ADAMS	INA0447_T1007	MILLER DITCH	IMPAIRED BIOTIC COMMUNITIES
GREAT LAKES	41000040408	ADAMS	INA0448_01	ST. MARYS RIVER	NUTRIENTS
GREAT LAKES	41000040408	ADAMS	INA0448_02	ST. MARYS RIVER	NUTRIENTS
GREAT LAKES	41000040408	ADAMS	INA0448_T1006	AYERS DITCH	IMPAIRED BIOTIC COMMUNITIES
GREAT LAKES	41000040408	ADAMS	INA0448_T1007	BROWN DITCH	IMPAIRED BIOTIC COMMUNITIES
GREAT LAKES	41000040408	ADAMS	INA0448_T1008	KOOS DITCH	DISSOLVED OXYGEN
GREAT LAKES	41000040504	ADAMS	INA0454_01	ST. MARYS RIVER	IMPAIRED BIOTIC COMMUNITIES
GREAT LAKES	41000040504	ADAMS	INA0454_01	ST. MARYS RIVER	NUTRIENTS
GREAT LAKES	41000040604	ALLEN	INA0464_01	ST. MARYS RIVER	NUTRIENTS
GREAT LAKES	41000040604	ALLEN	INA0464_02	ST. MARYS RIVER	NUTRIENTS
GREAT LAKES	41000040604	ALLEN	INA0464_03	ST. MARYS RIVER	NUTRIENTS
GREAT LAKES	41000040605	ALLEN	INA0465_03	SPY RUN CREEK	IMPAIRED BIOTIC COMMUNITIES
GREAT LAKES	41000040605	ALLEN	INA0465_T1003	LOWTHER NEUHAUS DITCH	IMPAIRED BIOTIC COMMUNITIES
GREAT LAKES	41000040606	ALLEN	INA0466_01	ST. MARYS RIVER	NUTRIENTS
GREAT LAKES	41000040606	ALLEN	INA0466_02	ST. MARYS RIVER	NUTRIENTS

BASIN	HYDROLOGIC UNIT CODE	COUNTY	ASSESSMENT UNIT ID	ASSESSMENT UNIT NAME	CAUSE OF IMPAIRMENT
GREAT LAKES	41000040606	ALLEN	INA0466_02	ST. MARYS RIVER	PCBS (FISH TISSUE)
GREAT LAKES	41000040606	ALLEN	INA0466_03	ST. MARYS RIVER	NUTRIENTS
GREAT LAKES	41000040606	ALLEN	INA0466_03	ST. MARYS RIVER	PCBS (FISH TISSUE)
GREAT LAKES	41000040606	ALLEN	INA0466_04	ST. MARYS RIVER	NUTRIENTS
GREAT LAKES	41000040606	ALLEN	INA0466_04	ST. MARYS RIVER	PCBS (FISH TISSUE)
GREAT LAKES	41000040606	ALLEN	INA0466_05	ST. MARYS RIVER	NUTRIENTS
GREAT LAKES	41000040606	ALLEN	INA0466_05	ST. MARYS RIVER	PCBS (FISH TISSUE)
GREAT LAKES	41000040606	ALLEN	INA0466_06	ST. MARYS RIVER	NUTRIENTS
GREAT LAKES	41000040606	ALLEN	INA0466_06	ST. MARYS RIVER	PCBS (FISH TISSUE)
GREAT LAKES	41000040606	ALLEN	INA0466_07	ST. MARYS RIVER	PCBS (FISH TISSUE)
GREAT LAKES	41000040606	ALLEN	INA0466_07	ST. MARYS RIVER	NUTRIENTS
GREAT LAKES	41000040606	ALLEN	INA0466_08	ST. MARYS RIVER	PCBS (FISH TISSUE)
GREAT LAKES	41000040606	ALLEN	INA0466_08	ST. MARYS RIVER	NUTRIENTS
GREAT LAKES	41000040606	RIPLEY	INA0466_T1001	JUNK DITCH	PCBS (FISH TISSUE)
GREAT LAKES	41000040606	RIPLEY	INA0466_T1003	JUNK DITCH	PCBS (FISH TISSUE)
GREAT LAKES	41000050102	JEFFERSON	INA0512_01	MAUMEE RIVER	PCBS (FISH TISSUE)
GREAT LAKES	41000050102	RIPLEY	INA0512_01	MAUMEE RIVER	NUTRIENTS
GREAT LAKES	41000050102	RIPLEY	INA0512_01	MAUMEE RIVER	IMPAIRED BIOTIC COMMUNITIES
GREAT LAKES	41000050102	JEFFERSON	INA0512_02	MAUMEE RIVER	IMPAIRED BIOTIC COMMUNITIES
GREAT LAKES	41000050102	RIPLEY	INA0512_02	MAUMEE RIVER	NUTRIENTS
GREAT LAKES	41000050102	RIPLEY	INA0512_02	MAUMEE RIVER	PCBS (FISH TISSUE)
GREAT LAKES	41000050102	JEFFERSON	INA0512_03	MAUMEE RIVER	PCBS (FISH TISSUE)
GREAT LAKES	41000050102	JEFFERSON	INA0512_03	MAUMEE RIVER	NUTRIENTS
GREAT LAKES	41000050102	JEFFERSON	INA0512_04	MAUMEE RIVER	NUTRIENTS
GREAT LAKES	41000050102	JEFFERSON	INA0512_04	MAUMEE RIVER	PCBS (FISH TISSUE)
GREAT LAKES	41000050102	CLARK	INA0512_05	MAUMEE RIVER	PCBS (FISH TISSUE)
GREAT LAKES	41000050102	CLARK	INA0512_05	MAUMEE RIVER	NUTRIENTS
GREAT LAKES	41000050103	CLARK	INA0513_01	MAUMEE RIVER	PCBS (FISH TISSUE)

BASIN	HYDROLOGIC UNIT CODE	COUNTY	ASSESSMENT UNIT ID	ASSESSMENT UNIT NAME	CAUSE OF IMPAIRMENT
GREAT LAKES	41000050103	CLARK	INA0513_01	MAUMEE RIVER	IMPAIRED BIOTIC COMMUNITIES
GREAT LAKES	41000050104	CLARK	INA0514_01	BLACK CREEK	E. COLI
GREAT LAKES	41000050104	CLARK	INA0514_01	BLACK CREEK	IMPAIRED BIOTIC COMMUNITIES
GREAT LAKES	41000050104	CLARK	INA0514_01	BLACK CREEK	NUTRIENTS
GREAT LAKES	41000050104	CLARK	INA0514_T1001	BLACK CREEK	E. COLI
GREAT LAKES	41000050104	CLARK	INA0514_T1002	BLACK CREEK - UNNAMED TRIBUTARY	E. COLI
GREAT LAKES	41000050105	CLARK	INA0515_01	MAUMEE RIVER	PCBS (FISH TISSUE)
GREAT LAKES	41000050105	CLARK	INA0515_02	MAUMEE RIVER	NUTRIENTS
GREAT LAKES	41000050105	CLARK	INA0515_02	MAUMEE RIVER	PCBS (FISH TISSUE)
GREAT LAKES	41000050106	CLARK	INA0516_01	MAUMEE RIVER	NUTRIENTS
GREAT LAKES	41000050106	CLARK	INA0516_01	MAUMEE RIVER	PCBS (FISH TISSUE)
GREAT LAKES	41000050202	WASHINGTON	INA0522_01	MAUMEE RIVER	NUTRIENTS
GREAT LAKES	41000050202	WASHINGTON	INA0522_01	MAUMEE RIVER	PCBS (FISH TISSUE)
GREAT LAKES	41000050202	WASHINGTON	INA0522_T1002	HAMM INTERCEPTOR DITCH	NUTRIENTS
GREAT LAKES	41000050202	WASHINGTON	INA0522_T1002	HAMM INTERCEPTOR DITCH	IMPAIRED BIOTIC COMMUNITIES
GREAT LAKES	41000050203	CRAWFORD	INA0523_01	HAMM INTERCEPTOR DITCH	IMPAIRED BIOTIC COMMUNITIES
GREAT LAKES	41000050203	CRAWFORD	INA0523_01	HAMM INTERCEPTOR DITCH	NUTRIENTS
GREAT LAKES	41000050203	PIKE	INA0523_T1001	SOWERS DITCH	IMPAIRED BIOTIC COMMUNITIES
GREAT LAKES	41000050203	CRAWFORD	INA0523_T1001	SOWERS DITCH	NUTRIENTS
GREAT LAKES	41000050203	PIKE	INA0523_T1002	JACKSON NUMBER TWO DITCH	IMPAIRED BIOTIC COMMUNITIES
GREAT LAKES	41000050203	DEARBORN	INA0523_T1002	JACKSON NUMBER TWO DITCH	NUTRIENTS
GREAT LAKES	41000050203	DEARBORN	INA0523_T1003	JACKSON DITCH	IMPAIRED BIOTIC COMMUNITIES
GREAT LAKES	41000050203	DEARBORN	INA0523_T1003	JACKSON DITCH	NUTRIENTS
GREAT LAKES	41000050203	DEARBORN	INA0523_T1004	HAMM DITCH	E. COLI
GREAT LAKES	41000050203	DEARBORN	INA0523_T1005	KNAPP DITCH	NUTRIENTS
GREAT LAKES	41000050203	DEARBORN	INA0523_T1005	KNAPP DITCH	IMPAIRED BIOTIC COMMUNITIES
GREAT LAKES	41000071203	ALLEN	INA07C3_T1006	GROMEAUX DITCH	IMPAIRED BIOTIC COMMUNITIES
GREAT LAKES	41000071204	ALLEN	INA07C4_01	FLATROCK CREEK	IMPAIRED BIOTIC COMMUNITIES

BASIN	HYDROLOGIC UNIT CODE	COUNTY	ASSESSMENT UNIT ID	ASSESSMENT UNIT NAME	CAUSE OF IMPAIRMENT
GREAT LAKES	41000071204	ALLEN	INA07C4_03	FLATROCK CREEK	DISSOLVED OXYGEN
GREAT LAKES	41000071204	ALLEN	INA07C4_03	FLATROCK CREEK	IMPAIRED BIOTIC COMMUNITIES
GREAT LAKES	41000071204	ALLEN	INA07C4_T1003	BROWN DITCH	IMPAIRED BIOTIC COMMUNITIES
GREAT LAKES	41000071204	BROWN	INA07C4_T1004	BROWN DITCH	IMPAIRED BIOTIC COMMUNITIES
UPPER WABASH RIVER	51201010403	OWEN	INB0143_01	BEAR CREEK	E. COLI
UPPER WABASH RIVER	51201010501	HENDRICKS	INB0151_02	WABASH RIVER	IMPAIRED BIOTIC COMMUNITIES
UPPER WABASH RIVER	51201010502	HENDRICKS	INB0152_03	WABASH RIVER	PCBS (FISH TISSUE)
UPPER WABASH RIVER	51201010502	HENDRICKS	INB0152_03	WABASH RIVER	NUTRIENTS
UPPER WABASH RIVER	51201010502	HENDRICKS	INB0152_03	WABASH RIVER	E. COLI
UPPER WABASH RIVER	51201010502	HENDRICKS	INB0152_T1004	WABASH RIVER - UNNAMED TRIBUTARY	E. COLI
UPPER WABASH RIVER	51201010502	PUTNAM	INB0152_T1004	WABASH RIVER - UNNAMED TRIBUTARY	NUTRIENTS
UPPER WABASH RIVER	51201010502	CLAY	INB0152_T1005	SWITZER DITCH	E. COLI
UPPER WABASH RIVER	51201010502	CLAY	INB0152_T1005	SWITZER DITCH	NUTRIENTS
UPPER WABASH RIVER	51201010502	CLAY	INB0152_T1006	BREWSTER DITCH	NUTRIENTS
UPPER WABASH RIVER	51201010502	CLAY	INB0152_T1006	BREWSTER DITCH	E. COLI
UPPER WABASH RIVER	51201010601	RUSH	INB0161_02	WABASH RIVER	PCBS (FISH TISSUE)
UPPER WABASH RIVER	51201010602	RUSH	INB0162_01	WABASH RIVER	PCBS (FISH TISSUE)
UPPER WABASH RIVER	51201010602	SHELBY	INB0162_T1008	THREEMILE CREEK	PCBS (FISH TISSUE)
UPPER WABASH RIVER	51201010603	RUSH	INB0163_01	SIXMILE CREEK	E. COLI
UPPER WABASH RIVER	51201010604	HANCOCK	INB0164_01	WABASH RIVER	PCBS (FISH TISSUE)
UPPER WABASH RIVER	51201010604	HANCOCK	INB0164_T1006	MEYER LAKE OUTLET	PCBS (FISH TISSUE)
UPPER WABASH RIVER	51201010701	SHELBY	INB0171_01	ROCK CREEK	E. COLI
UPPER WABASH RIVER	51201010701	HANCOCK	INB0171_01	ROCK CREEK	IMPAIRED BIOTIC COMMUNITIES
UPPER WABASH RIVER	51201010704	SHELBY	INB0174_01	ROCK CREEK	E. COLI
UPPER WABASH RIVER	51201010704	SHELBY	INB0174_01	ROCK CREEK	PCBS (FISH TISSUE)
UPPER WABASH RIVER	51201010704	SHELBY	INB0174_02	ROCK CREEK	PCBS (FISH TISSUE)

BASIN	HYDROLOGIC UNIT CODE	COUNTY	ASSESSMENT UNIT ID	ASSESSMENT UNIT NAME	CAUSE OF IMPAIRMENT
UPPER WABASH RIVER	51201010704	SHELBY	INB0174_T1006	WHITELOCK DITCH	PCBS (FISH TISSUE)
UPPER WABASH RIVER	51201010704	WELLS	INB0174_T1007	REDDING DITCH	PCBS (FISH TISSUE)
UPPER WABASH RIVER	51201010704	HUNTINGTON	INB0174_T1008	ROCK CREEK - UNNAMED TRIBUTARY	PCBS (FISH TISSUE)
UPPER WABASH RIVER	51201010704	HUNTINGTON	INB0174_T1009	ELKENBERRY DITCH	PCBS (FISH TISSUE)
UPPER WABASH RIVER	51201010801	WELLS	INB0181_01	WABASH RIVER	PCBS (FISH TISSUE)
UPPER WABASH RIVER	51201010902	WELLS	INB0192_01	EIGHTMILE CREEK	E. COLI
UPPER WABASH RIVER	51201010902	WELLS	INB0192_01	EIGHTMILE CREEK	IMPAIRED BIOTIC COMMUNITIES
UPPER WABASH RIVER	51201010904	HUNTINGTON	INB0194_01	EIGHTMILE CREEK	IMPAIRED BIOTIC COMMUNITIES
UPPER WABASH RIVER	51201011001	ALLEN	INB01A1_01	SEEGAR DITCH	DISSOLVED OXYGEN
UPPER WABASH RIVER	51201011001	ALLEN	INB01A1_01	SEEGAR DITCH	E. COLI
UPPER WABASH RIVER	51201011001	ALLEN	INB01A1_T1001	SEEGAR DITCH - UNNAMED TRIBUTARY	E. COLI
UPPER WABASH RIVER	51201011001	ALLEN	INB01A1_T1002	SEEGAR DITCH - UNNAMED TRIBUTARY	E. COLI
UPPER WABASH RIVER	51201011005	ALLEN	INB01A5_03	ABOITE CREEK	E. COLI
UPPER WABASH RIVER	51201011005	WHITLEY	INB01A5_T1007	BIG INDIAN CREEK	E. COLI
UPPER WABASH RIVER	51201011005	WHITLEY	INB01A5_T1007	BIG INDIAN CREEK	IMPAIRED BIOTIC COMMUNITIES
UPPER WABASH RIVER	51201011006	HUNTINGTON	INB01A6_T1002	CALF CREEK	IMPAIRED BIOTIC COMMUNITIES
UPPER WABASH RIVER	51201011006	HUNTINGTON	INB01A6_T1002	CALF CREEK	E. COLI
UPPER WABASH RIVER	51201011006	HUNTINGTON	INB01A6_T1005	ABOITE CREEK - UNNAMED TRIBUTARY	E. COLI
UPPER WABASH RIVER	51201011103	HUNTINGTON	INB01B3_01	LITTLE RIVER	E. COLI
UPPER WABASH RIVER	51201011103	HUNTINGTON	INB01B3_01	LITTLE RIVER	NUTRIENTS
UPPER WABASH RIVER	51201011103	HUNTINGTON	INB01B3_T1001	MUD CREEK	E. COLI
UPPER WABASH RIVER	51201011103	HUNTINGTON	INB01B3_T1001	MUD CREEK	IMPAIRED BIOTIC COMMUNITIES
UPPER WABASH RIVER	51201011201	HUNTINGTON	INB01C1_01	WEST BRANCH CLEAR CREEK	E. COLI
UPPER WABASH RIVER	51201011201	HUNTINGTON	INB01C1_01	WEST BRANCH CLEAR CREEK	NUTRIENTS
UPPER WABASH RIVER	51201011302	WABASH	INB01D2_02	SILVER CREEK	E. COLI
UPPER WABASH RIVER	51201011302	HUNTINGTON	INB01D2_T1008	NIEMAN CREEK	E. COLI

BASIN	HYDROLOGIC UNIT CODE	COUNTY	ASSESSMENT UNIT ID	ASSESSMENT UNIT NAME	CAUSE OF IMPAIRMENT
UPPER WABASH RIVER	51201011303	HUNTINGTON	INB01D3_01	WABASH RIVER	IMPAIRED BIOTIC COMMUNITIES
UPPER WABASH RIVER	51201011303	HUNTINGTON	INB01D3_01	WABASH RIVER	PCBS (FISH TISSUE)
UPPER WABASH RIVER	51201011303	HUNTINGTON	INB01D3_02	WABASH RIVER	PCBS (FISH TISSUE)
UPPER WABASH RIVER	51201011303	HUNTINGTON	INB01D3_03	WABASH RIVER	PCBS (FISH TISSUE)
UPPER WABASH RIVER	51201011305	WABASH	INB01D5_01	WABASH RIVER	PCBS (FISH TISSUE)
UPPER WABASH RIVER	51201011401	WABASH	INB01E1_01	WABASH RIVER	PCBS (FISH TISSUE)
UPPER WABASH RIVER	51201011403	WABASH	INB01E3_01	WABASH RIVER	PCBS (FISH TISSUE)
UPPER WABASH RIVER	51201011405	WABASH	INB01E5_01	WABASH RIVER	PCBS (FISH TISSUE)
UPPER WABASH RIVER	51201011406	MIAMI	INB01E6_01	WABASH RIVER	PCBS (FISH TISSUE)
UPPER WABASH RIVER	51201011407	MIAMI	INB01E7_01	WABASH RIVER	PCBS (FISH TISSUE)
UPPER WABASH RIVER	51201011502	GRANT	INB01F2_01	PIPE CREEK	IMPAIRED BIOTIC COMMUNITIES
UPPER WABASH RIVER	51201011504	MIAMI	INB01F4_01	HONEY CREEK	IMPAIRED BIOTIC COMMUNITIES
UPPER WABASH RIVER	51201011504	MIAMI	INB01F4_01	HONEY CREEK	E. COLI
UPPER WABASH RIVER	51201011505	MIAMI	INB01F5_02	PIPE CREEK	E. COLI
UPPER WABASH RIVER	51201011506	MIAMI	INB01F6_01	PIPE CREEK	E. COLI
UPPER WABASH RIVER	51201011506	MIAMI	INB01F6_T1001	GRAFF DITCH	E. COLI
UPPER WABASH RIVER	51201011506	MIAMI	INB01F6_T1002	LESHER DITCH	E. COLI
UPPER WABASH RIVER	51201011506	MIAMI	INB01F6_T1003	PIPE CREEK - UNNAMED TRIBUTARY	E. COLI
UPPER WABASH RIVER	51201011507	MIAMI	INB01F7_01	PIPE CREEK	PCBS (FISH TISSUE)
UPPER WABASH RIVER	51201011507	MIAMI	INB01F7_01	PIPE CREEK	E. COLI
UPPER WABASH RIVER	51201011507	CASS	INB01F7_02	PIPE CREEK	PCBS (FISH TISSUE)
UPPER WABASH RIVER	51201011507	CASS	INB01F7_T1005	BEAR CREEK	PCBS (FISH TISSUE)
UPPER WABASH RIVER	51201011601	MIAMI	INB01G1_01	LITTLE PIPE CREEK	IMPAIRED BIOTIC COMMUNITIES
UPPER WABASH RIVER	51201011602	MIAMI	INB01G2_02	WABASH RIVER	PCBS (FISH TISSUE)
UPPER WABASH RIVER	51201011602	MIAMI	INB01G2_03	WABASH RIVER	PCBS (FISH TISSUE)
UPPER WABASH RIVER	51201011603	CASS	INB01G3_01	WABASH RIVER	PCBS (FISH TISSUE)

BASIN	HYDROLOGIC UNIT CODE	COUNTY	ASSESSMENT UNIT ID	ASSESSMENT UNIT NAME	CAUSE OF IMPAIRMENT
UPPER WABASH RIVER	51201011603	CASS	INB01G3_02	WABASH RIVER	PCBS (FISH TISSUE)
UPPER WABASH RIVER	51201011603	CASS	INB01G3_03	WABASH RIVER	PCBS (FISH TISSUE)
UPPER WABASH RIVER	5120101090010	HUNTINGTON	INB01P1008_00	HUNTINGTON LAKE	PCBS (FISH TISSUE)
UPPER WABASH RIVER	51201020102	JAY	INB0212_02	LITTLE SALAMONIE RIVER	IMPAIRED BIOTIC COMMUNITIES
UPPER WABASH RIVER	51201020105	JAY	INB0215_02	SALAMONIE RIVER	NUTRIENTS
UPPER WABASH RIVER	51201020105	JAY	INB0215_02	SALAMONIE RIVER	E. COLI
UPPER WABASH RIVER	51201020105	JAY	INB0215_02	SALAMONIE RIVER	CHLORIDE
UPPER WABASH RIVER	51201020105	JAY	INB0215_02	SALAMONIE RIVER	PCBS (FISH TISSUE)
UPPER WABASH RIVER	51201020108	JAY	INB0218_02	SALAMONIE RIVER	PCBS (FISH TISSUE)
UPPER WABASH RIVER	51201020201	JAY	INB0221_04	SALAMONIE RIVER	PCBS (FISH TISSUE)
UPPER WABASH RIVER	51201020202	JAY	INB0222_03	SALAMONIE RIVER	PCBS (FISH TISSUE)
UPPER WABASH RIVER	51201020203	BLACKFORD	INB0223_01	SALAMONIE RIVER	E. COLI
UPPER WABASH RIVER	51201020203	BLACKFORD	INB0223_01	SALAMONIE RIVER	PCBS (FISH TISSUE)
UPPER WABASH RIVER	51201020301	WELLS	INB0231_01	SALAMONIE RIVER	E. COLI
UPPER WABASH RIVER	51201020301	WELLS	INB0231_01	SALAMONIE RIVER	PCBS (FISH TISSUE)
UPPER WABASH RIVER	51201020303	WELLS	INB0233_01	SALAMONIE RIVER	E. COLI
UPPER WABASH RIVER	51201020303	WELLS	INB0233_01	SALAMONIE RIVER	PCBS (FISH TISSUE)
UPPER WABASH RIVER	51201020306	WELLS	INB0236_01	SALAMONIE RIVER	PCBS (FISH TISSUE)
UPPER WABASH RIVER	51201020401	HUNTINGTON	INB0241_03	SALAMONIE RIVER	PCBS (FISH TISSUE)
UPPER WABASH RIVER	51201020401	HUNTINGTON	INB0241_T1014	SALAMONIE RIVER - UNNAMED TRIBUTARY	IMPAIRED BIOTIC COMMUNITIES
UPPER WABASH RIVER	51201020403	HUNTINGTON	INB0243_02	MAJENCIA CREEK	NUTRIENTS
UPPER WABASH RIVER	51201020403	HUNTINGTON	INB0243_02	MAJENCIA CREEK	IMPAIRED BIOTIC COMMUNITIES
UPPER WABASH RIVER	51201020405	HUNTINGTON	INB0245_04	SALAMONIE RIVER	E. COLI
UPPER WABASH RIVER	51201020405	HUNTINGTON	INB0245_04	SALAMONIE RIVER	PCBS (FISH TISSUE)
UPPER WABASH RIVER	51201020406	WABASH	INB0246_01	SALAMONIE RIVER (BELOW DAM)	PCBS (FISH TISSUE)
UPPER WABASH RIVER	5120102040080	HUNTINGTON	INB02P1007_00	SALAMONIE RESERVOIR	PCBS (FISH TISSUE)

BASIN	HYDROLOGIC UNIT CODE	COUNTY	ASSESSMENT UNIT ID	ASSESSMENT UNIT NAME	CAUSE OF IMPAIRMENT
UPPER WABASH RIVER	5120102040080	WABASH	INB02P1009_00	HOMINY RIDGE LAKE	TOTAL MERCURY (FISH TISSUE)
UPPER WABASH RIVER	51201030101	RANDOLPH	INB0311_02	LITTLE MISSISSINEWA RIVER	PCBS (FISH TISSUE)
UPPER WABASH RIVER	51201030101	RANDOLPH	INB0311_02	LITTLE MISSISSINEWA RIVER	E. COLI
UPPER WABASH RIVER	51201030101	RANDOLPH	INB0311_T1002	SHELLEY DITCH	E. COLI
UPPER WABASH RIVER	51201030101	RANDOLPH	INB0311_T1002	SHELLEY DITCH	PCBS (FISH TISSUE)
UPPER WABASH RIVER	51201030101	RANDOLPH	INB0311_T1003	GETTINGER DITCH	PCBS (FISH TISSUE)
UPPER WABASH RIVER	51201030102	RANDOLPH	INB0312_01	MISSISSINEWA RIVER	PCBS (FISH TISSUE)
UPPER WABASH RIVER	51201030102	RANDOLPH	INB0312_T1003	MISSISSINEWA RIVER - UNNAMED TRIBUTARY	E. COLI
UPPER WABASH RIVER	51201030102	RANDOLPH	INB0312_T1004	MITCHELL DITCH	E. COLI
UPPER WABASH RIVER	51201030102	RANDOLPH	INB0312_T1005	MISSISSINEWA RIVER - UNNAMED TRIBUTARY	E. COLI
UPPER WABASH RIVER	51201030102	RANDOLPH	INB0312_T1006	MISSISSINEWA RIVER - UNNAMED TRIBUTARY	E. COLI
UPPER WABASH RIVER	51201030102	RANDOLPH	INB0312_T1007	MISSISSINEWA RIVER - UNNAMED TRIBUTARY	E. COLI
UPPER WABASH RIVER	51201030103	RANDOLPH	INB0313_01	MISSISSINEWA RIVER	PCBS (FISH TISSUE)
UPPER WABASH RIVER	51201030103	RANDOLPH	INB0313_T1005	HARSHMAN CREEK	IMPAIRED BIOTIC COMMUNITIES
UPPER WABASH RIVER	51201030103	RANDOLPH	INB0313_T1005	HARSHMAN CREEK	E. COLI
UPPER WABASH RIVER	51201030103	RANDOLPH	INB0313_T1006	LOWS BRANCH	E. COLI
UPPER WABASH RIVER	51201030104	RANDOLPH	INB0314_02	MISSISSINEWA RIVER	PCBS (FISH TISSUE)
UPPER WABASH RIVER	51201030105	RANDOLPH	INB0315_01	MISSISSINEWA RIVER	PCBS (FISH TISSUE)
UPPER WABASH RIVER	51201030105	RANDOLPH	INB0315_T1005	MISSISSINEWA RIVER - UNNAMED TRIBUTARY	E. COLI
UPPER WABASH RIVER	51201030203	RANDOLPH	INB0323_01	MISSISSINEWA RIVER	E. COLI
UPPER WABASH RIVER	51201030203	RANDOLPH	INB0323_01	MISSISSINEWA RIVER	PCBS (FISH TISSUE)
UPPER WABASH RIVER	51201030203	RANDOLPH	INB0323_02	MISSISSINEWA RIVER	PCBS (FISH TISSUE)
UPPER WABASH RIVER	51201030204	RANDOLPH	INB0324_T1002	ELKHORN CREEK	IMPAIRED BIOTIC COMMUNITIES
UPPER WABASH RIVER	51201030204	RANDOLPH	INB0324_T1002	ELKHORN CREEK	E. COLI
UPPER WABASH RIVER	51201030206	RANDOLPH	INB0326_01	MISSISSINEWA RIVER	PCBS (FISH TISSUE)
UPPER WABASH RIVER	51201030301	BLACKFORD	INB0331_T1001	LITTLE LICK CREEK	E. COLI

BASIN	HYDROLOGIC UNIT CODE	COUNTY	ASSESSMENT UNIT ID	ASSESSMENT UNIT NAME	CAUSE OF IMPAIRMENT
UPPER WABASH RIVER	51201030302	BLACKFORD	INB0332_01	BIG LICK CREEK	E. COLI
UPPER WABASH RIVER	51201030302	BLACKFORD	INB0332_02	BIG LICK CREEK	E. COLI
UPPER WABASH RIVER	51201030302	BLACKFORD	INB0332_T1003	TOWNSAND LUCAS DITCH	E. COLI
UPPER WABASH RIVER	51201030402	DELAWARE	INB0342_01	MISSISSINEWA RIVER	E. COLI
UPPER WABASH RIVER	51201030402	DELAWARE	INB0342_01	MISSISSINEWA RIVER	PCBS (FISH TISSUE)
UPPER WABASH RIVER	51201030404	DELAWARE	INB0344_01	MISSISSINEWA RIVER	E. COLI
UPPER WABASH RIVER	51201030404	DELAWARE	INB0344_01	MISSISSINEWA RIVER	PCBS (FISH TISSUE)
UPPER WABASH RIVER	51201030501	DELAWARE	INB0351_01	MISSISSINEWA RIVER	PCBS (FISH TISSUE)
UPPER WABASH RIVER	51201030501	DELAWARE	INB0351_01	MISSISSINEWA RIVER	IMPAIRED BIOTIC COMMUNITIES
UPPER WABASH RIVER	51201030501	DELAWARE	INB0351_01	MISSISSINEWA RIVER	E. COLI
UPPER WABASH RIVER	51201030502	GRANT	INB0352_01	MISSISSINEWA RIVER	E. COLI
UPPER WABASH RIVER	51201030502	GRANT	INB0352_01	MISSISSINEWA RIVER	PCBS (FISH TISSUE)
UPPER WABASH RIVER	51201030508	GRANT	INB0358_01	DEER CREEK	E. COLI
UPPER WABASH RIVER	51201030508	GRANT	INB0358_02	DEER CREEK	E. COLI
UPPER WABASH RIVER	51201030510	GRANT	INB035A_02	MISSISSINEWA RIVER	E. COLI
UPPER WABASH RIVER	51201030510	GRANT	INB035A_02	MISSISSINEWA RIVER	PCBS (FISH TISSUE)
UPPER WABASH RIVER	51201030510	GRANT	INB035A_03	MISSISSINEWA RIVER	E. COLI
UPPER WABASH RIVER	51201030510	GRANT	INB035A_03	MISSISSINEWA RIVER	PCBS (FISH TISSUE)
UPPER WABASH RIVER	51201030511	GRANT	INB035B_01	MISSISSINEWA RIVER	E. COLI
UPPER WABASH RIVER	51201030511	GRANT	INB035B_01	MISSISSINEWA RIVER	PCBS (FISH TISSUE)
UPPER WABASH RIVER	51201030511	GRANT	INB035B_T1003	BOOTS CREEK	IMPAIRED BIOTIC COMMUNITIES
UPPER WABASH RIVER	51201030511	GRANT	INB035B_T1004	MASSEY CREEK	IMPAIRED BIOTIC COMMUNITIES
UPPER WABASH RIVER	51201030601	GRANT	INB0361_01	MISSISSINEWA RIVER	PCBS (FISH TISSUE)
UPPER WABASH RIVER	51201030601	GRANT	INB0361_01	MISSISSINEWA RIVER	E. COLI
UPPER WABASH RIVER	51201030601	GRANT	INB0361_02	MISSISSINEWA RIVER	E. COLI
UPPER WABASH RIVER	51201030601	GRANT	INB0361_02	MISSISSINEWA RIVER	PCBS (FISH TISSUE)

BASIN	HYDROLOGIC UNIT CODE	COUNTY	ASSESSMENT UNIT ID	ASSESSMENT UNIT NAME	CAUSE OF IMPAIRMENT
UPPER WABASH RIVER	51201030602	GRANT	INB0362_01	METOCINAH CREEK	E. COLI
UPPER WABASH RIVER	51201030606	MIAMI	INB0366_01	MISSISSINEWA RIVER	PCBS (FISH TISSUE)
UPPER WABASH RIVER	51201030606	MIAMI	INB0366_01	MISSISSINEWA RIVER	IMPAIRED BIOTIC COMMUNITIES
UPPER WABASH RIVER	5120103060090	WABASH	INB03P1022_00	MISSISSINEWA RESERVOIR	PCBS (FISH TISSUE)
UPPER WABASH RIVER	51201040101	NOBLE	INB0411_03	BLUE RIVER	IMPAIRED BIOTIC COMMUNITIES
UPPER WABASH RIVER	51201040101	NOBLE	INB0411_T1003	HOSLER DITCH	DISSOLVED OXYGEN
UPPER WABASH RIVER	51201040101	NOBLE	INB0411_T1003	HOSLER DITCH	IMPAIRED BIOTIC COMMUNITIES
UPPER WABASH RIVER	51201040101	WHITLEY	INB0411_T1004	GROWCOCK BRANCH	IMPAIRED BIOTIC COMMUNITIES
UPPER WABASH RIVER	51201040101	WHITLEY	INB0411_T1004	GROWCOCK BRANCH	DISSOLVED OXYGEN
UPPER WABASH RIVER	51201040101	NOBLE	INB0411_T1005	BLUE RIVER - UNNAMED TRIBUTARY	IMPAIRED BIOTIC COMMUNITIES
UPPER WABASH RIVER	51201040101	WHITLEY	INB0411_T1006	BLUE RIVER - UNNAMED TRIBUTARY	IMPAIRED BIOTIC COMMUNITIES
UPPER WABASH RIVER	51201040102	WHITLEY	INB0412_04	BLUE RIVER	IMPAIRED BIOTIC COMMUNITIES
UPPER WABASH RIVER	51201040102	WHITLEY	INB0412_T1006	MALONEY DITCH	NUTRIENTS
UPPER WABASH RIVER	51201040102	WHITLEY	INB0412_T1006	MALONEY DITCH	DISSOLVED OXYGEN
UPPER WABASH RIVER	51201040102	WHITLEY	INB0412_T1006	MALONEY DITCH	IMPAIRED BIOTIC COMMUNITIES
UPPER WABASH RIVER	51201040102	WHITLEY	INB0412_T1008	EMERICK DITCH	IMPAIRED BIOTIC COMMUNITIES
UPPER WABASH RIVER	51201040103	WHITLEY	INB0413_T1008	THORN CREEK	DISSOLVED OXYGEN
UPPER WABASH RIVER	51201040103	WHITLEY	INB0413_T1008	THORN CREEK	IMPAIRED BIOTIC COMMUNITIES
UPPER WABASH RIVER	51201040103	WHITLEY	INB0413_T1009	COLE DITCH	IMPAIRED BIOTIC COMMUNITIES
UPPER WABASH RIVER	51201040104	WHITLEY	INB0414_04	BLUE RIVER	IMPAIRED BIOTIC COMMUNITIES
UPPER WABASH RIVER	51201040104	WHITLEY	INB0414_04	BLUE RIVER	E. COLI
UPPER WABASH RIVER	51201040104	WHITLEY	INB0414_05	BLUE RIVER	E. COLI
UPPER WABASH RIVER	51201040104	WHITLEY	INB0414_T1003	BLUE BABE BRANCH	IMPAIRED BIOTIC COMMUNITIES
UPPER WABASH RIVER	51201040104	WHITLEY	INB0414_T1004	PHILLIPS DITCH	IMPAIRED BIOTIC COMMUNITIES
UPPER WABASH RIVER	51201040201	ALLEN	INB0421_01	EEL RIVER	IMPAIRED BIOTIC COMMUNITIES
UPPER WABASH RIVER	51201040201	ALLEN	INB0421_T1001	BENWARD DITCH	AMMONIA

BASIN	HYDROLOGIC UNIT CODE	COUNTY	ASSESSMENT UNIT ID	ASSESSMENT UNIT NAME	CAUSE OF IMPAIRMENT
UPPER WABASH RIVER	51201040201	ALLEN	INB0421_T1001	BENWARD DITCH	DISSOLVED OXYGEN
UPPER WABASH RIVER	51201040201	ALLEN	INB0421_T1001	BENWARD DITCH	IMPAIRED BIOTIC COMMUNITIES
UPPER WABASH RIVER	51201040201	ALLEN	INB0421_T1001	BENWARD DITCH	NUTRIENTS
UPPER WABASH RIVER	51201040201	ALLEN	INB0421_T1002	SHOAFF DAWSON DITCH	IMPAIRED BIOTIC COMMUNITIES
UPPER WABASH RIVER	51201040202	ALLEN	INB0422_02	EEL RIVER	IMPAIRED BIOTIC COMMUNITIES
UPPER WABASH RIVER	51201040202	ALLEN	INB0422_02	EEL RIVER	PCBS (FISH TISSUE)
UPPER WABASH RIVER	51201040202	ALLEN	INB0422_T1002	JOHNSON DITCH	DISSOLVED OXYGEN
UPPER WABASH RIVER	51201040202	ALLEN	INB0422_T1002	JOHNSON DITCH	IMPAIRED BIOTIC COMMUNITIES
UPPER WABASH RIVER	51201040202	ALLEN	INB0422_T1003	JOHNSON DITCH	NUTRIENTS
UPPER WABASH RIVER	51201040202	ALLEN	INB0422_T1003	JOHNSON DITCH	DISSOLVED OXYGEN
UPPER WABASH RIVER	51201040202	ALLEN	INB0422_T1003	JOHNSON DITCH	IMPAIRED BIOTIC COMMUNITIES
UPPER WABASH RIVER	51201040202	ALLEN	INB0422_T1004	JOHNSON DITCH - UNNAMED TRIBUTARY	DISSOLVED OXYGEN
UPPER WABASH RIVER	51201040202	ALLEN	INB0422_T1005	JOHNSON DRAIN	IMPAIRED BIOTIC COMMUNITIES
UPPER WABASH RIVER	51201040202	ALLEN	INB0422_T1005	JOHNSON DRAIN	NUTRIENTS
UPPER WABASH RIVER	51201040202	ALLEN	INB0422_T1005	JOHNSON DRAIN	DISSOLVED OXYGEN
UPPER WABASH RIVER	51201040203	WHITLEY	INB0423_01	EEL RIVER	E. COLI
UPPER WABASH RIVER	51201040203	WHITLEY	INB0423_01	EEL RIVER	PCBS (FISH TISSUE)
UPPER WABASH RIVER	51201040203	WHITLEY	INB0423_T1010	SMITH DITCH	IMPAIRED BIOTIC COMMUNITIES
UPPER WABASH RIVER	51201040203	WHITLEY	INB0423_T1012	KRIDER DITCH	IMPAIRED BIOTIC COMMUNITIES
UPPER WABASH RIVER	51201040203	WHITLEY	INB0423_T1013	EEL RIVER - UNNAMED TRIBUTARY	IMPAIRED BIOTIC COMMUNITIES
UPPER WABASH RIVER	51201040204	WHITLEY	INB0424_04	EEL RIVER	E. COLI
UPPER WABASH RIVER	51201040204	WHITLEY	INB0424_04	EEL RIVER	IMPAIRED BIOTIC COMMUNITIES
UPPER WABASH RIVER	51201040204	WHITLEY	INB0424_04	EEL RIVER	PCBS (FISH TISSUE)
UPPER WABASH RIVER	51201040204	WHITLEY	INB0424_T1001	SOLON DITCH	IMPAIRED BIOTIC COMMUNITIES
UPPER WABASH RIVER	51201040205	WHITLEY	INB0425_01	GANGWER DITCH	DISSOLVED OXYGEN
UPPER WABASH RIVER	51201040205	WHITLEY	INB0425_01	GANGWER DITCH	IMPAIRED BIOTIC COMMUNITIES

BASIN	HYDROLOGIC UNIT CODE	COUNTY	ASSESSMENT UNIT ID	ASSESSMENT UNIT NAME	CAUSE OF IMPAIRMENT
UPPER WABASH RIVER	51201040205	WHITLEY	INB0425_01	GANGWER DITCH	NUTRIENTS
UPPER WABASH RIVER	51201040205	WHITLEY	INB0425_02	GANGWER DITCH	IMPAIRED BIOTIC COMMUNITIES
UPPER WABASH RIVER	51201040205	ALLEN	INB0425_T1001	REHLING DITCH	DISSOLVED OXYGEN
UPPER WABASH RIVER	51201040205	WHITLEY	INB0425_T1002	KERCH DITCH	IMPAIRED BIOTIC COMMUNITIES
UPPER WABASH RIVER	51201040301	WHITLEY	INB0431_03	SPRING CREEK	IMPAIRED BIOTIC COMMUNITIES
UPPER WABASH RIVER	51201040301	WHITLEY	INB0431_T1004	JONES BRANCH	IMPAIRED BIOTIC COMMUNITIES
UPPER WABASH RIVER	51201040301	WHITLEY	INB0431_T1005	SPRING CREEK - UNNAMED TRIBUTARY	IMPAIRED BIOTIC COMMUNITIES
UPPER WABASH RIVER	51201040301	WHITLEY	INB0431_T1007	SCHUMAN DITCH	IMPAIRED BIOTIC COMMUNITIES
UPPER WABASH RIVER	51201040301	WHITLEY	INB0431_T1009	ELON MAYNARD DITCH	DISSOLVED OXYGEN
UPPER WABASH RIVER	51201040302	WHITLEY	INB0432_06	SPRING CREEK	E. COLI
UPPER WABASH RIVER	51201040302	WHITLEY	INB0432_06	SPRING CREEK	IMPAIRED BIOTIC COMMUNITIES
UPPER WABASH RIVER	51201040302	WHITLEY	INB0432_07	SPRING CREEK	E. COLI
UPPER WABASH RIVER	51201040302	WHITLEY	INB0432_07	SPRING CREEK	IMPAIRED BIOTIC COMMUNITIES
UPPER WABASH RIVER	51201040302	WHITLEY	INB0432_T1007	KALER BRANCH	IMPAIRED BIOTIC COMMUNITIES
UPPER WABASH RIVER	51201040302	WHITLEY	INB0432_T1010	KING BRANCH	IMPAIRED BIOTIC COMMUNITIES
UPPER WABASH RIVER	51201040302	WHITLEY	INB0432_T1011	COMPTON DITCH	IMPAIRED BIOTIC COMMUNITIES
UPPER WABASH RIVER	51201040302	WHITLEY	INB0432_T1012	SCHOENAUER DITCH	IMPAIRED BIOTIC COMMUNITIES
UPPER WABASH RIVER	51201040302	WHITLEY	INB0432_T1013	CLEAR CREEK	E. COLI
UPPER WABASH RIVER	51201040302	WHITLEY	INB0432_T1013	CLEAR CREEK	IMPAIRED BIOTIC COMMUNITIES
UPPER WABASH RIVER	51201040303	WHITLEY	INB0433_03	SUGAR CREEK	IMPAIRED BIOTIC COMMUNITIES
UPPER WABASH RIVER	51201040303	WHITLEY	INB0433_04	SUGAR CREEK	E. COLI
UPPER WABASH RIVER	51201040303	WHITLEY	INB0433_T1011	HUFFMAN BRANCH	E. COLI
UPPER WABASH RIVER	51201040303	WHITLEY	INB0433_T1011	HUFFMAN BRANCH	IMPAIRED BIOTIC COMMUNITIES
UPPER WABASH RIVER	51201040303	WHITLEY	INB0433_T1012	GABLE DITCH	E. COLI
UPPER WABASH RIVER	51201040303	WHITLEY	INB0433_T1013	SUGAR CREEK - UNNAMED TRIBUTARY	E. COLI
UPPER WABASH RIVER	51201040303	WHITLEY	INB0433_T1014	SUGAR CREEK - UNNAMED TRIBUTARY	IMPAIRED BIOTIC COMMUNITIES

BASIN	HYDROLOGIC UNIT CODE	COUNTY	ASSESSMENT UNIT ID	ASSESSMENT UNIT NAME	CAUSE OF IMPAIRMENT
UPPER WABASH RIVER	51201040303	WHITLEY	INB0433_T1014	SUGAR CREEK - UNNAMED TRIBUTARY	E. COLI
UPPER WABASH RIVER	51201040304	WHITLEY	INB0434_04	EEL RIVER	IMPAIRED BIOTIC COMMUNITIES
UPPER WABASH RIVER	51201040304	WHITLEY	INB0434_04	EEL RIVER	PCBS (FISH TISSUE)
UPPER WABASH RIVER	51201040304	WHITLEY	INB0434_05	EEL RIVER	PCBS (FISH TISSUE)
UPPER WABASH RIVER	51201040304	WHITLEY	INB0434_06	EEL RIVER	PCBS (FISH TISSUE)
UPPER WABASH RIVER	51201040304	WHITLEY	INB0434_T1008	COUNTY FARM DITCH	IMPAIRED BIOTIC COMMUNITIES
UPPER WABASH RIVER	51201040304	WHITLEY	INB0434_T1009	EEL RIVER - UNNAMED TRIBUTARY	IMPAIRED BIOTIC COMMUNITIES
UPPER WABASH RIVER	51201040304	WHITLEY	INB0434_T1011	STONY CREEK	E. COLI
UPPER WABASH RIVER	51201040304	WHITLEY	INB0434_T1011	STONY CREEK	IMPAIRED BIOTIC COMMUNITIES
UPPER WABASH RIVER	51201040304	WHITLEY	INB0434_T1012	EEL RIVER-UNNAMED TRIBUTARY	E. COLI
UPPER WABASH RIVER	51201040401	WHITLEY	INB0441_01	EEL RIVER	E. COLI
UPPER WABASH RIVER	51201040401	WHITLEY	INB0441_01	EEL RIVER	PCBS (FISH TISSUE)
UPPER WABASH RIVER	51201040402	KOSCIUSKO	INB0442_01	EEL RIVER	PCBS (FISH TISSUE)
UPPER WABASH RIVER	51201040403	KOSCIUSKO	INB0443_01	EEL RIVER	PCBS (FISH TISSUE)
UPPER WABASH RIVER	51201040403	WHITLEY	INB0443_T1011	WHEELER CREEK	E. COLI
UPPER WABASH RIVER	51201040403	WHITLEY	INB0443_T1011	WHEELER CREEK	IMPAIRED BIOTIC COMMUNITIES
UPPER WABASH RIVER	51201040404	WABASH	INB0444_01	EEL RIVER	PCBS (FISH TISSUE)
UPPER WABASH RIVER	51201040407	WABASH	INB0447_01	EEL RIVER	E. COLI
UPPER WABASH RIVER	51201040407	WABASH	INB0447_01	EEL RIVER	PCBS (FISH TISSUE)
UPPER WABASH RIVER	51201040407	WABASH	INB0447_02	EEL RIVER	E. COLI
UPPER WABASH RIVER	51201040407	WABASH	INB0447_02	EEL RIVER	IMPAIRED BIOTIC COMMUNITIES
UPPER WABASH RIVER	51201040407	WABASH	INB0447_02	EEL RIVER	PCBS (FISH TISSUE)
UPPER WABASH RIVER	51201040407	KOSCIUSKO	INB0447_T1001	SWANK CREEK	E. COLI
UPPER WABASH RIVER	51201040407	KOSCIUSKO	INB0447_T1002	SWANK CREEK - UNNAMED TRIBUTARY	E. COLI
UPPER WABASH RIVER	51201040501	WABASH	INB0451_02	SILVER CREEK	E. COLI
UPPER WABASH RIVER	51201040501	WABASH	INB0451_T1003	SILVER CREEK - UNNAMED TRIBUTARY	E. COLI

BASIN	HYDROLOGIC UNIT CODE	COUNTY	ASSESSMENT UNIT ID	ASSESSMENT UNIT NAME	CAUSE OF IMPAIRMENT
UPPER WABASH RIVER	51201040501	WABASH	INB0451_T1004	SILVER CREEK - UNNAMED TRIBUTARY	E. COLI
UPPER WABASH RIVER	51201040501	MIAMI	INB0451_T1005	SILVER CREEK - UNNAMED TRIBUTARY	E. COLI
UPPER WABASH RIVER	51201040501	WABASH	INB0451_T1006	NORDMAN DITCH	E. COLI
UPPER WABASH RIVER	51201040502	WABASH	INB0452_01	EEL RIVER	E. COLI
UPPER WABASH RIVER	51201040502	WABASH	INB0452_01	EEL RIVER	PCBS (FISH TISSUE)
UPPER WABASH RIVER	51201040503	WABASH	INB0453_01	BEARGRASS CREEK	E. COLI
UPPER WABASH RIVER	51201040503	WABASH	INB0453_02	BEARGRASS CREEK	E. COLI
UPPER WABASH RIVER	51201040505	WABASH	INB0455_02	SQUIRREL CREEK	E. COLI
UPPER WABASH RIVER	51201040505	MIAMI	INB0455_T1002	SQUIRREL CREEK - UNNAMED TRIBUTARY	E. COLI
UPPER WABASH RIVER	51201040505	MIAMI	INB0455_T1003	SQUIRREL CREEK - UNNAMED TRIBUTARY	E. COLI
UPPER WABASH RIVER	51201040506	MIAMI	INB0458_01	PAW PAW CREEK	E. COLI
UPPER WABASH RIVER	51201040506	MIAMI	INB0458_02	PAW PAW CREEK	E. COLI
UPPER WABASH RIVER	51201040509	WABASH	INB0459_01	EEL RIVER	E. COLI
UPPER WABASH RIVER	51201040509	WABASH	INB0459_01	EEL RIVER	PCBS (FISH TISSUE)
UPPER WABASH RIVER	51201040509	WABASH	INB0459_02	EEL RIVER	E. COLI
UPPER WABASH RIVER	51201040509	WABASH	INB0459_02	EEL RIVER	PCBS (FISH TISSUE)
UPPER WABASH RIVER	51201040509	MIAMI	INB0459_03	EEL RIVER	PCBS (FISH TISSUE)
UPPER WABASH RIVER	51201040509	MIAMI	INB0459_03	EEL RIVER	E. COLI
UPPER WABASH RIVER	51201040601	MIAMI	INB0461_01	EEL RIVER	PCBS (FISH TISSUE)
UPPER WABASH RIVER	51201040601	MIAMI	INB0461_T1005	FLOWERS CREEK	DISSOLVED OXYGEN
UPPER WABASH RIVER	51201040601	MIAMI	INB0461_T1005	FLOWERS CREEK	IMPAIRED BIOTIC COMMUNITIES
UPPER WABASH RIVER	51201040601	MIAMI	INB0461_T1005	FLOWERS CREEK	NUTRIENTS
UPPER WABASH RIVER	51201040603	MIAMI	INB0463_01	EEL RIVER	PCBS (FISH TISSUE)
UPPER WABASH RIVER	51201040603	MIAMI	INB0463_01	EEL RIVER	E. COLI
UPPER WABASH RIVER	51201040603	MIAMI	INB0463_02	EEL RIVER	E. COLI
UPPER WABASH RIVER	51201040603	MIAMI	INB0463_02	EEL RIVER	PCBS (FISH TISSUE)

BASIN	HYDROLOGIC UNIT CODE	COUNTY	ASSESSMENT UNIT ID	ASSESSMENT UNIT NAME	CAUSE OF IMPAIRMENT
UPPER WABASH RIVER	51201040603	MIAMI	INB0463_T1001	WASHONIS CREEK	E. COLI
UPPER WABASH RIVER	51201040603	MIAMI	INB0463_T1002	EEL RIVER - UNNAMED TRIBUTARY	E. COLI
UPPER WABASH RIVER	51201040603	MIAMI	INB0463_T1003	EEL RIVER - UNNAMED TRIBUTARY	E. COLI
UPPER WABASH RIVER	51201040701	CASS	INB0471_01	TWELVE MILE CREEK, EAST BRANCH	E. COLI
UPPER WABASH RIVER	51201040704	CASS	INB0474_02	EEL RIVER	PCBS (FISH TISSUE)
UPPER WABASH RIVER	51201040704	MIAMI	INB0474_T1008	EEL RIVER - UNNAMED TRIBUTARY	IMPAIRED BIOTIC COMMUNITIES
UPPER WABASH RIVER	51201040705	CASS	INB0475_01	EEL RIVER	PCBS (FISH TISSUE)
UPPER WABASH RIVER	51201040705	CASS	INB0475_01	EEL RIVER	FREE CYANIDE
UPPER WABASH RIVER	51201040705	CASS	INB0475_01	EEL RIVER	E. COLI
UPPER WABASH RIVER	51201040705	CASS	INB0475_02	EEL RIVER	PCBS (FISH TISSUE)
UPPER WABASH RIVER	51201040705	CASS	INB0475_T1001	MUD BRANCH	E. COLI
UPPER WABASH RIVER	51201040705	CASS	INB0475_T1002	EEL RIVER - UNNAMED TRIBUTARY	E. COLI
UPPER WABASH RIVER	51201040705	CASS	INB0475_T1003	SPRING CREEK	E. COLI
UPPER WABASH RIVER	5120104020020	WHITLEY	INB04P1032_00	BLUE LAKE	PHOSPHORUS
UPPER WABASH RIVER	5120104020030	WHITLEY	INB04P1033_00	LITTLE CEDAR LAKE	PHOSPHORUS
UPPER WABASH RIVER	5120104020030	WHITLEY	INB04P1035_00	SHRINER LAKE	IMPAIRED BIOTIC COMMUNITIES
UPPER WABASH RIVER	5120104030040	WHITLEY	INB04P1037_00	LARWILL LAKE	PHOSPHORUS
UPPER WABASH RIVER	5120104050020	KOSCIUSKO	INB04P1040_00	NORTH LITTLE LAKE	PHOSPHORUS
UPPER WABASH RIVER	5120104050020	KOSCIUSKO	INB04P1050_00	SILVER LAKE	PHOSPHORUS
UPPER WABASH RIVER	51201050103	CASS	INB0513_T1002	GALBREATH DITCH	IMPAIRED BIOTIC COMMUNITIES
UPPER WABASH RIVER	51201050104	CASS	INB0514_02	WABASH RIVER	PCBS (FISH TISSUE)
UPPER WABASH RIVER	51201050104	CASS	INB0514_T1007	GOOSE CREEK	E. COLI
UPPER WABASH RIVER	51201050104	CASS	INB0514_T1008	WABASH RIVER - UNNAMED TRIBUTARY	E. COLI
UPPER WABASH RIVER	51201050104	CASS	INB0514_T1009	WABASH RIVER - UNNAMED TRIBUTARY	E. COLI
UPPER WABASH RIVER	51201050104	CASS	INB0514_T1010	WABASH RIVER - UNNAMED TRIBUTARY	E. COLI
UPPER WABASH RIVER	51201050104	CASS	INB0514_T1011	WABASH RIVER - UNNAMED TRIBUTARY	E. COLI

BASIN	HYDROLOGIC UNIT CODE	COUNTY	ASSESSMENT UNIT ID	ASSESSMENT UNIT NAME	CAUSE OF IMPAIRMENT
UPPER WABASH RIVER	51201050104	CASS	INB0514_T1012	WABASH RIVER - UNNAMED TRIBUTARY	E. COLI
UPPER WABASH RIVER	51201050104	CASS	INB0514_T1013	WABASH RIVER - UNNAMED TRIBUTARY	E. COLI
UPPER WABASH RIVER	51201050104	CASS	INB0514_T1014	WABASH RIVER - UNNAMED TRIBUTARY	E. COLI
UPPER WABASH RIVER	51201050104	CASS	INB0514_T1015	GRANTS RUN	E. COLI
UPPER WABASH RIVER	51201050205	CARROLL	INB0525_01	ROCK CREEK	E. COLI
UPPER WABASH RIVER	51201050205	CARROLL	INB0525_T1004	ROCK CREEK - UNNAMED TRIBUTARY	E. COLI
UPPER WABASH RIVER	51201050206	CARROLL	INB0526_01	WABASH RIVER	PCBS (FISH TISSUE)
UPPER WABASH RIVER	51201050303	CARROLL	INB0533_01	WABASH RIVER	PCBS (FISH TISSUE)
UPPER WABASH RIVER	51201050303	CARROLL	INB0533_T1002	PLEASANT RUN	E. COLI
UPPER WABASH RIVER	51201050303	CARROLL	INB0533_T1003	TANNERY BRANCH	E. COLI
UPPER WABASH RIVER	51201050401	HOWARD	INB0541_01	DEER CREEK	NUTRIENTS
UPPER WABASH RIVER	51201050401	HOWARD	INB0541_01	DEER CREEK	E. COLI
UPPER WABASH RIVER	51201050401	HOWARD	INB0541_01	DEER CREEK	IMPAIRED BIOTIC COMMUNITIES
UPPER WABASH RIVER	51201050501	HOWARD	INB0551_01	LITTLE DEER CREEK	NUTRIENTS
UPPER WABASH RIVER	51201050501	HOWARD	INB0551_01	LITTLE DEER CREEK	E. COLI
UPPER WABASH RIVER	51201050501	HOWARD	INB0551_01	LITTLE DEER CREEK	IMPAIRED BIOTIC COMMUNITIES
UPPER WABASH RIVER	51201050503	CARROLL	INB0553_01	LITTLE DEER CREEK	E. COLI
UPPER WABASH RIVER	51201050504	CARROLL	INB0554_01	PAINT CREEK	E. COLI
UPPER WABASH RIVER	51201050504	CARROLL	INB0554_T1001	PRICE PLANK DITCH	E. COLI
UPPER WABASH RIVER	51201050504	CARROLL	INB0554_T1002	COHEE DITCH	E. COLI
UPPER WABASH RIVER	51201050506	CARROLL	INB0556_01	BACHELOR RUN	E. COLI
UPPER WABASH RIVER	51201050506	CARROLL	INB0556_T1001	KUNS DITCH	E. COLI
UPPER WABASH RIVER	51201050506	CARROLL	INB0556_T1002	SHIRAR DITCH	E. COLI
UPPER WABASH RIVER	51201050506	CARROLL	INB0556_T1003	BACHELOR RUN - UNNAMED TRIBUTARY	E. COLI
UPPER WABASH RIVER	51201050507	CASS	INB0557_01	DEER CREEK	E. COLI
UPPER WABASH RIVER	51201050507	CARROLL	INB0557_03	DEER CREEK	E. COLI

BASIN	HYDROLOGIC UNIT CODE	COUNTY	ASSESSMENT UNIT ID	ASSESSMENT UNIT NAME	CAUSE OF IMPAIRMENT
UPPER WABASH RIVER	51201050507	CARROLL	INB0557_03	DEER CREEK	PCBS (FISH TISSUE)
UPPER WABASH RIVER	51201050507	CARROLL	INB0557_T1005	DEER CREEK - UNNAMED TRIBUTARY	E. COLI
UPPER WABASH RIVER	51201050508	CARROLL	INB0558_01	DEER CREEK	E. COLI
UPPER WABASH RIVER	51201050508	CARROLL	INB0558_01	DEER CREEK	PCBS (FISH TISSUE)
UPPER WABASH RIVER	51201050508	CARROLL	INB0558_02	DEER CREEK	PCBS (FISH TISSUE)
UPPER WABASH RIVER	5120105050080	CARROLL	INB0558_T1008	DEER CREEK (AT CAMDEN)	E. COLI
UPPER WABASH RIVER	51201050601	CARROLL	INB0561_01	SUGAR CREEK	E. COLI
UPPER WABASH RIVER	51201050601	TIPPECANOE	INB0561_02	SUGAR CREEK	E. COLI
UPPER WABASH RIVER	51201050601	CARROLL	INB0561_T1001	SUGAR CREEK, BRANCH ONE	E. COLI
UPPER WABASH RIVER	51201050601	CARROLL	INB0561_T1002	HUGHES DITCH	E. COLI
UPPER WABASH RIVER	51201050601	CARROLL	INB0561_T1003	LITTLE SUGAR CREEK	E. COLI
UPPER WABASH RIVER	51201050601	TIPPECANOE	INB0561_T1004	SUGAR CREEK - UNNAMED TRIBUTARY	E. COLI
UPPER WABASH RIVER	51201050602	TIPPECANOE	INB0562_01	WABASH RIVER	PCBS (FISH TISSUE)
UPPER WABASH RIVER	51201050603	TIPPECANOE	INB0563_01	WABASH RIVER	IMPAIRED BIOTIC COMMUNITIES
UPPER WABASH RIVER	51201050603	TIPPECANOE	INB0563_01	WABASH RIVER	PCBS (FISH TISSUE)
UPPER WABASH RIVER	51201050603	CARROLL	INB0563_T1001	BUCK CREEK DITCH	IMPAIRED BIOTIC COMMUNITIES
UPPER WABASH RIVER	51201050603	CARROLL	INB0563_T1001	BUCK CREEK DITCH	E. COLI
UPPER WABASH RIVER	51201050603	TIPPECANOE	INB0563_T1002	BUCK CREEK	IMPAIRED BIOTIC COMMUNITIES
UPPER WABASH RIVER	51201050603	TIPPECANOE	INB0563_T1002	BUCK CREEK	E. COLI
UPPER WABASH RIVER	51201050603	TIPPECANOE	INB0563_T1003	BUCK CREEK - UNNAMED TRIBUTARY	E. COLI
UPPER WABASH RIVER	51201050603	TIPPECANOE	INB0563_T1003	BUCK CREEK - UNNAMED TRIBUTARY	IMPAIRED BIOTIC COMMUNITIES
UPPER WABASH RIVER	51201060103	NOBLE	INB0613_03	TIPPECANOE RIVER	NUTRIENTS
UPPER WABASH RIVER	51201060103	NOBLE	INB0613_03	TIPPECANOE RIVER	E. COLI
UPPER WABASH RIVER	51201060103	NOBLE	INB0613_03	TIPPECANOE RIVER	DISSOLVED OXYGEN
UPPER WABASH RIVER	51201060104	KOSCIUSKO	INB0614_01	GRASSY CREEK	IMPAIRED BIOTIC COMMUNITIES
UPPER WABASH RIVER	51201060105	WHITLEY	INB0615_T1001	GAFF DITCH	E. COLI

BASIN	HYDROLOGIC UNIT CODE	COUNTY	ASSESSMENT UNIT ID	ASSESSMENT UNIT NAME	CAUSE OF IMPAIRMENT
UPPER WABASH RIVER	51201060105	WHITLEY	INB0615_T1001	GAFF DITCH	IMPAIRED BIOTIC COMMUNITIES
UPPER WABASH RIVER	51201060202	KOSCIUSKO	INB0622_01	DEEDS CREEK	E. COLI
UPPER WABASH RIVER	51201060205	KOSCIUSKO	INB0625_01	TIPPECANOE RIVER	PCBS (FISH TISSUE)
UPPER WABASH RIVER	51201060205	KOSCIUSKO	INB0625_02	TIPPECANOE RIVER	PCBS (FISH TISSUE)
UPPER WABASH RIVER	51201060301	KOSCIUSKO	INB0631_T1001	SLOAN DITCH	E. COLI
UPPER WABASH RIVER	51201060302	KOSCIUSKO	INB0632_01	TIPPECANOE RIVER	E. COLI
UPPER WABASH RIVER	51201060302	KOSCIUSKO	INB0632_01	TIPPECANOE RIVER	PCBS (FISH TISSUE)
UPPER WABASH RIVER	51201060305	MARSHALL	INB0635_01	TIPPECANOE RIVER	E. COLI
UPPER WABASH RIVER	51201060305	MARSHALL	INB0635_01	TIPPECANOE RIVER	PCBS (FISH TISSUE)
UPPER WABASH RIVER	51201060305	MARSHALL	INB0635_02	TIPPECANOE RIVER	PCBS (FISH TISSUE)
UPPER WABASH RIVER	51201060305	KOSCIUSKO	INB0635_T1003	EASTERDAY DITCH	E. COLI
UPPER WABASH RIVER	51201060401	MARSHALL	INB0641_01	TIPPECANOE RIVER	PCBS (FISH TISSUE)
UPPER WABASH RIVER	51201060402	MARSHALL	INB0642_01	OUTLET CREEK	E. COLI
UPPER WABASH RIVER	51201060402	MARSHALL	INB0642_T1004	DEER CREEK	E. COLI
UPPER WABASH RIVER	5120106040030	MARSHALL	INB0643_T1006	OUTLET CREEK-UNNAMED TRIBUTARY	E. COLI
UPPER WABASH RIVER	51201060405	MARSHALL	INB0645_01	TIPPECANOE RIVER	E. COLI
UPPER WABASH RIVER	51201060405	MARSHALL	INB0645_01	TIPPECANOE RIVER	PCBS (FISH TISSUE)
UPPER WABASH RIVER	51201060405	MARSHALL	INB0645_T1002	CRAUDER DITCH	PCBS (FISH TISSUE)
UPPER WABASH RIVER	51201060405	MARSHALL	INB0645_T1002	CRAUDER DITCH	E. COLI
UPPER WABASH RIVER	51201060406	FULTON	INB0646_01	TIPPECANOE RIVER	PCBS (FISH TISSUE)
UPPER WABASH RIVER	51201060409	FULTON	INB0649_01	TIPPECANOE RIVER	PCBS (FISH TISSUE)
UPPER WABASH RIVER	51201060409	FULTON	INB0649_01	TIPPECANOE RIVER	E. COLI
UPPER WABASH RIVER	51201060501	FULTON	INB0651_T1001	ROBBINS DITCH	E. COLI
UPPER WABASH RIVER	51201060501	FULTON	INB0651_T1001	ROBBINS DITCH	IMPAIRED BIOTIC COMMUNITIES
UPPER WABASH RIVER	51201060502	FULTON	INB0652_02	MILL CREEK	IMPAIRED BIOTIC COMMUNITIES
UPPER WABASH RIVER	51201060503	FULTON	INB0653_T1004	SMITH DITCH	IMPAIRED BIOTIC COMMUNITIES

BASIN	HYDROLOGIC UNIT CODE	COUNTY	ASSESSMENT UNIT ID	ASSESSMENT UNIT NAME	CAUSE OF IMPAIRMENT
UPPER WABASH RIVER	51201060504	FULTON	INB0654_01	MUD CREEK	IMPAIRED BIOTIC COMMUNITIES
UPPER WABASH RIVER	51201060504	FULTON	INB0654_T1001	NEFF DITCH	IMPAIRED BIOTIC COMMUNITIES
UPPER WABASH RIVER	51201060504	FULTON	INB0654_T1001A	NEFF DITCH- UNNAMED TRIBUTARY	IMPAIRED BIOTIC COMMUNITIES
UPPER WABASH RIVER	51201060504	FULTON	INB0654_T1002	BAKER DITCH	IMPAIRED BIOTIC COMMUNITIES
UPPER WABASH RIVER	51201060504	FULTON	INB0654_T1003	WALTERS DITCH	IMPAIRED BIOTIC COMMUNITIES
UPPER WABASH RIVER	51201060505	FULTON	INB0655_01	GRUBE DITCH	E. COLI
UPPER WABASH RIVER	51201060505	FULTON	INB0655_02	WILSON DITCH	E. COLI
UPPER WABASH RIVER	51201060505	FULTON	INB0655_T1001	STEINKE DITCH	E. COLI
UPPER WABASH RIVER	51201060505	FULTON	INB0655_T1002	ARM NO 2	E. COLI
UPPER WABASH RIVER	51201060505	FULTON	INB0655_T1004	KERSEY DITCH	E. COLI
UPPER WABASH RIVER	51201060506	FULTON	INB0656_01	COLLINS DITCH	E. COLI
UPPER WABASH RIVER	51201060507	FULTON	INB0657_02	MUD CREEK - CESSNA DITCH	E. COLI
UPPER WABASH RIVER	51201060507	FULTON	INB0657_T1013	TILDEN DITCH	IMPAIRED BIOTIC COMMUNITIES
UPPER WABASH RIVER	51201060509	FULTON	INB0659_01	TIPPECANOE RIVER	E. COLI
UPPER WABASH RIVER	51201060509	FULTON	INB0659_02	TIPPECANOE RIVER	PCBS (FISH TISSUE)
UPPER WABASH RIVER	51201060509	FULTON	INB0659_02	TIPPECANOE RIVER	E. COLI
UPPER WABASH RIVER	51201060509	FULTON	INB0659_T1001	MCMAHAN DITCH	E. COLI
UPPER WABASH RIVER	51201060509	FULTON	INB0659_T1002	BLAIR DITCH	E. COLI
UPPER WABASH RIVER	51201060601	FULTON	INB0661_01	WILSON DITCH	E. COLI
UPPER WABASH RIVER	51201060601	FULTON	INB0661_T1004	COLLINS DITCH	E. COLI
UPPER WABASH RIVER	51201060602	STARKE	INB0662_01	HOUSE DITCH	DISSOLVED OXYGEN
UPPER WABASH RIVER	51201060602	STARKE	INB0662_01	HOUSE DITCH	E. COLI
UPPER WABASH RIVER	51201060602	STARKE	INB0662_01	HOUSE DITCH	IMPAIRED BIOTIC COMMUNITIES
UPPER WABASH RIVER	51201060602	STARKE	INB0662_T1001	MCGAFFEY BRANCH	IMPAIRED BIOTIC COMMUNITIES
UPPER WABASH RIVER	51201060602	STARKE	INB0662_T1002	CHAPMAN ARM	IMPAIRED BIOTIC COMMUNITIES
UPPER WABASH RIVER	51201060602	STARKE	INB0662_T1004	JAMES DITCH	IMPAIRED BIOTIC COMMUNITIES

BASIN	HYDROLOGIC UNIT CODE	COUNTY	ASSESSMENT UNIT ID	ASSESSMENT UNIT NAME	CAUSE OF IMPAIRMENT
UPPER WABASH RIVER	51201060603	FULTON	INB0663_01	TIPPECANOE RIVER	PCBS (FISH TISSUE)
UPPER WABASH RIVER	51201060603	FULTON	INB0663_01	TIPPECANOE RIVER	E. COLI
UPPER WABASH RIVER	51201060603	PULASKI	INB0663_02	TIPPECANOE RIVER	PCBS (FISH TISSUE)
UPPER WABASH RIVER	51201060604	PULASKI	INB0664_01	TIPPECANOE RIVER	PCBS (FISH TISSUE)
UPPER WABASH RIVER	51201060604	PULASKI	INB0664_01	TIPPECANOE RIVER	E. COLI
UPPER WABASH RIVER	51201060604	PULASKI	INB0664_T1001	SCHEUER DITCH	E. COLI
UPPER WABASH RIVER	51201060604	STARKE	INB0664_T1002	BARTEE DITCH	DISSOLVED OXYGEN
UPPER WABASH RIVER	51201060604	STARKE	INB0664_T1002	BARTEE DITCH	E. COLI
UPPER WABASH RIVER	51201060604	STARKE	INB0664_T1002	BARTEE DITCH	IMPAIRED BIOTIC COMMUNITIES
UPPER WABASH RIVER	51201060604	STARKE	INB0664_T1003	TAYLOR DITCH	E. COLI
UPPER WABASH RIVER	51201060606	PULASKI	INB0666_01	TIPPECANOE RIVER	PCBS (FISH TISSUE)
UPPER WABASH RIVER	51201060607	PULASKI	INB0667_01	MARSH DITCH	E. COLI
UPPER WABASH RIVER	51201060608	PULASKI	INB0668_01	TIPPECANOE RIVER	PCBS (FISH TISSUE)
UPPER WABASH RIVER	51201060608	PULASKI	INB0668_01	TIPPECANOE RIVER	E. COLI
UPPER WABASH RIVER	51201060608	PULASKI	INB0668_02	TIPPECANOE RIVER	E. COLI
UPPER WABASH RIVER	51201060608	PULASKI	INB0668_02	TIPPECANOE RIVER	PCBS (FISH TISSUE)
UPPER WABASH RIVER	51201060702	FULTON	INB0672_01	MILL CREEK	E. COLI
UPPER WABASH RIVER	51201060702	FULTON	INB0672_T1007	OLMSTEAD DITCH	E. COLI
UPPER WABASH RIVER	51201060702	FULTON	INB0672_T1009	CALLAHAN DITCH	E. COLI
UPPER WABASH RIVER	51201060704	PULASKI	INB0675_01	MILL CREEK	E. COLI
UPPER WABASH RIVER	51201060705	PULASKI	INB0675_T1005	MILL CREEK - UNNAMED TRIBUTARY	E. COLI
UPPER WABASH RIVER	51201060705	PULASKI	INB0675_T1006	GRAFFIS DITCH	E. COLI
UPPER WABASH RIVER	51201060705	PULASKI	INB0675_T1007	PRATHER DITCH	E. COLI
UPPER WABASH RIVER	51201060801	FULTON	INB0681_T1002	TRAVERS DITCH	E. COLI
UPPER WABASH RIVER	51201060801	FULTON	INB0681_T1002	TRAVERS DITCH	IMPAIRED BIOTIC COMMUNITIES
UPPER WABASH RIVER	51201060803	CASS	INB0683_01	LITTLE INDIAN CREEK	E. COLI

BASIN	HYDROLOGIC UNIT CODE	COUNTY	ASSESSMENT UNIT ID	ASSESSMENT UNIT NAME	CAUSE OF IMPAIRMENT
UPPER WABASH RIVER	51201060803	CASS	INB0683_01	LITTLE INDIAN CREEK	IMPAIRED BIOTIC COMMUNITIES
UPPER WABASH RIVER	51201060901	PULASKI	INB0691_01	AGNEW DITCH	E. COLI
UPPER WABASH RIVER	51201060901	PULASKI	INB0691_T1003	MOSS DITCH	E. COLI
UPPER WABASH RIVER	51201060901	PULASKI	INB0691_T1004	SMITH DITCH	E. COLI
UPPER WABASH RIVER	51201060902	PULASKI	INB0692_01	MUD CREEK	IMPAIRED BIOTIC COMMUNITIES
UPPER WABASH RIVER	51201060902	PULASKI	INB0692_T1004	HOFFMAN DITCH	IMPAIRED BIOTIC COMMUNITIES
UPPER WABASH RIVER	51201060903	PULASKI	INB0693_01	TIPPECANOE RIVER	PCBS (FISH TISSUE)
UPPER WABASH RIVER	51201060903	PULASKI	INB0693_02	TIPPECANOE RIVER	IMPAIRED BIOTIC COMMUNITIES
UPPER WABASH RIVER	51201060903	PULASKI	INB0693_02	TIPPECANOE RIVER	PCBS (FISH TISSUE)
UPPER WABASH RIVER	51201060903	PULASKI	INB0693_T1001	GISE DITCH	E. COLI
UPPER WABASH RIVER	51201060904	PULASKI	INB0694_01	TIPPECANOE RIVER	PCBS (FISH TISSUE)
UPPER WABASH RIVER	51201061001	STARKE	INB06A1_01	SCHOLTZ DITCH	E. COLI
UPPER WABASH RIVER	51201061001	STARKE	INB06A1_T1001	WEST ARM	E. COLI
UPPER WABASH RIVER	51201061001	PULASKI	INB06A1_T1002	SCHOLTZ DITCH - UNNAMED TRIBUTARY	E. COLI
UPPER WABASH RIVER	51201061001	PULASKI	INB06A1_T1003	ECKERT DITCH	E. COLI
UPPER WABASH RIVER	51201061001	PULASKI	INB06A1_T1004	SELMER DITCH	E. COLI
UPPER WABASH RIVER	51201061001	PULASKI	INB06A1_T1006	STROMBERG-TETZLOFF DITCH	E. COLI
UPPER WABASH RIVER	51201061001	PULASKI	INB06A1_T1007	MCCAULIFF DITCH	E. COLI
UPPER WABASH RIVER	51201061001	PULASKI	INB06A1_T1008	STEFFEL DITCH	IMPAIRED BIOTIC COMMUNITIES
UPPER WABASH RIVER	51201061001	PULASKI	INB06A1_T1008	STEFFEL DITCH	E. COLI
UPPER WABASH RIVER	51201061002	PULASKI	INB06A2_03	BIG MONON DITCH	E. COLI
UPPER WABASH RIVER	51201061002	STARKE	INB06A2_T1005	SHARP DITCH	E. COLI
UPPER WABASH RIVER	51201061002	PULASKI	INB06A2_T1006	BIG MONON DITCH - UNNAMED TRIBUTARY	E. COLI
UPPER WABASH RIVER	51201061002	PULASKI	INB06A2_T1007	BIG MONON DITCH - UNNAMED TRIBUTARY	E. COLI
UPPER WABASH RIVER	51201061002	PULASKI	INB06A2_T1009	EMMETT DITCH	E. COLI
UPPER WABASH RIVER	51201061002	PULASKI	INB06A2_T1010	DRESSLER DITCH	E. COLI

BASIN	HYDROLOGIC UNIT CODE	COUNTY	ASSESSMENT UNIT ID	ASSESSMENT UNIT NAME	CAUSE OF IMPAIRMENT
UPPER WABASH RIVER	51201061002	PULASKI	INB06A2_T1011	BIG MONON DITCH - UNNAMED TRIBUTARY	E. COLI
UPPER WABASH RIVER	51201061003	PULASKI	INB06A3_01	BIG MONON DITCH	E. COLI
UPPER WABASH RIVER	51201061003	PULASKI	INB06A3_T1001	THOMPSON DITCH	E. COLI
UPPER WABASH RIVER	51201061003	PULASKI	INB06A3_T1002	THOMPSON DITCH - UNNAMED TRIBUTARY	E. COLI
UPPER WABASH RIVER	51201061003	PULASKI	INB06A3_T1003	HUNTER BRANCH	E. COLI
UPPER WABASH RIVER	51201061003	PULASKI	INB06A3_T1004	THOMPSON DITCH - UNNAMED TRIBUTARY	E. COLI
UPPER WABASH RIVER	51201061003	STARKE	INB06A3_T1005	THOMPSON BRANCH	E. COLI
UPPER WABASH RIVER	51201061003	PULASKI	INB06A3_T1006	STELTER DITCH	E. COLI
UPPER WABASH RIVER	51201061003	PULASKI	INB06A3_T1007	KOEPKE DITCH	E. COLI
UPPER WABASH RIVER	51201061004	PULASKI	INB06A4_01	BIG MONON DITCH	E. COLI
UPPER WABASH RIVER	51201061004	PULASKI	INB06A4_T1001	LIZENRY DITCH	E. COLI
UPPER WABASH RIVER	51201061005	PULASKI	INB06A5_01	ANTRIM DITCH	E. COLI
UPPER WABASH RIVER	51201061005	PULASKI	INB06A5_T1001	ANTRIM DITCH - UNNAMED TRIBUTARY	E. COLI
UPPER WABASH RIVER	51201061005	JASPER	INB06A5_T1002	ANTRIM DITCH - UNNAMED TRIBUTARY	E. COLI
UPPER WABASH RIVER	51201061005	PULASKI	INB06A5_T1003	ANTRIM DITCH - UNNAMED TRIBUTARY	E. COLI
UPPER WABASH RIVER	51201061005	PULASKI	INB06A5_T1004	ANTHONY DITCH	E. COLI
UPPER WABASH RIVER	51201061005	PULASKI	INB06A5_T1005	MADAUS DITCH	E. COLI
UPPER WABASH RIVER	51201061005	PULASKI	INB06A5_T1006	COX DITCH	E. COLI
UPPER WABASH RIVER	51201061005	PULASKI	INB06A5_T1007	DUNKER DITCH	E. COLI
UPPER WABASH RIVER	51201061006	PULASKI	INB06A6_01	MOSLEY DITCH	E. COLI
UPPER WABASH RIVER	51201061006	PULASKI	INB06A6_T1001	HANSELL DITCH	E. COLI
UPPER WABASH RIVER	51201061006	PULASKI	INB06A6_T1002	MOSLEY BRANCH	E. COLI
UPPER WABASH RIVER	51201061007	PULASKI	INB06A7_01	BIG MONON DITCH	E. COLI
UPPER WABASH RIVER	51201061007	PULASKI	INB06A7_T1001	TIEDE DITCH	E. COLI
UPPER WABASH RIVER	51201061007	PULASKI	INB06A7_T1002	BIG MONON DITCH - UNNAMED TRIBUTARY	E. COLI
UPPER WABASH RIVER	51201061007	PULASKI	INB06A7_T1003	STEIN DITCH	E. COLI

BASIN	HYDROLOGIC UNIT CODE	COUNTY	ASSESSMENT UNIT ID	ASSESSMENT UNIT NAME	CAUSE OF IMPAIRMENT
UPPER WABASH RIVER	51201061007	PULASKI	INB06A7_T1004	MALCHOW DITCH	E. COLI
UPPER WABASH RIVER	51201061007	PULASKI	INB06A7_T1005	HUBBELL DITCH	E. COLI
UPPER WABASH RIVER	51201061007	PULASKI	INB06A7_T1007	BIG MONON DITCH - UNNAMED TRIBUTARY	E. COLI
UPPER WABASH RIVER	51201061008	WHITE	INB06A9_01	BIG MONON DITCH	E. COLI
UPPER WABASH RIVER	51201061008	WHITE	INB06A9_01	BIG MONON DITCH	IMPAIRED BIOTIC COMMUNITIES
UPPER WABASH RIVER	51201061008	PULASKI	INB06A9_T1001	BIG MONON DITCH - UNNAMED TRIBUTARY	E. COLI
UPPER WABASH RIVER	51201061008	PULASKI	INB06A9_T1001	BIG MONON DITCH - UNNAMED TRIBUTARY	IMPAIRED BIOTIC COMMUNITIES
UPPER WABASH RIVER	51201061008	PULASKI	INB06A9_T1002	BIG MONON DITCH - UNNAMED TRIBUTARY	IMPAIRED BIOTIC COMMUNITIES
UPPER WABASH RIVER	51201061008	PULASKI	INB06A9_T1002	BIG MONON DITCH - UNNAMED TRIBUTARY	E. COLI
UPPER WABASH RIVER	51201061008	PULASKI	INB06A9_T1003	BIG MONON DITCH - UNNAMED TRIBUTARY	E. COLI
UPPER WABASH RIVER	51201061008	PULASKI	INB06A9_T1003	BIG MONON DITCH - UNNAMED TRIBUTARY	IMPAIRED BIOTIC COMMUNITIES
UPPER WABASH RIVER	51201061101	WHITE	INB06B1_01	MCKILLIP DITCH	DISSOLVED OXYGEN
UPPER WABASH RIVER	51201061101	WHITE	INB06B1_01	MCKILLIP DITCH	E. COLI
UPPER WABASH RIVER	51201061101	WHITE	INB06B1_01	MCKILLIP DITCH	IMPAIRED BIOTIC COMMUNITIES
UPPER WABASH RIVER	51201061101	WHITE	INB06B1_01	MCKILLIP DITCH	NUTRIENTS
UPPER WABASH RIVER	51201061201	PULASKI	INB06C1_01	TIPPECANOE RIVER	PCBS (FISH TISSUE)
UPPER WABASH RIVER	51201061201	PULASKI	INB06C1_T1001	SWINGLE DITCH	E. COLI
UPPER WABASH RIVER	51201061201	WHITE	INB06C1_T1002	WELTZIN DITCH	IMPAIRED BIOTIC COMMUNITIES
UPPER WABASH RIVER	51201061201	WHITE	INB06C1_T1003	ACKERMAN-HEADLEE DITCH	IMPAIRED BIOTIC COMMUNITIES
UPPER WABASH RIVER	51201061202	WHITE	INB06C2_01	TIPPECANOE RIVER	PCBS (FISH TISSUE)
UPPER WABASH RIVER	51201061202	WHITE	INB06C2_T1001	HARP DITCH	E. COLI
UPPER WABASH RIVER	51201061202	PULASKI	INB06C2_T1002	HARP DITCH - UNNAMED TRIBUTARY	E. COLI
UPPER WABASH RIVER	51201061202	WHITE	INB06C2_T1003	TIPPECANOE RIVER - UNNAMED TRIBUARY	E. COLI
UPPER WABASH RIVER	51201061202	WHITE	INB06C2_T1004	TIPPECANOE RIVER - UNNAMED TRIBUARY	E. COLI
UPPER WABASH RIVER	51201061207	WHITE	INB06C7_01	HONEY CREEK	IMPAIRED BIOTIC COMMUNITIES
UPPER WABASH RIVER	51201061207	WHITE	INB06C7_01	HONEY CREEK	TOTAL MERCURY (FISH TISSUE)

BASIN	HYDROLOGIC UNIT CODE	COUNTY	ASSESSMENT UNIT ID	ASSESSMENT UNIT NAME	CAUSE OF IMPAIRMENT
UPPER WABASH RIVER	51201061208	WHITE	INB06C8_01	TIPPECANOE RIVER	NUTRIENTS
UPPER WABASH RIVER	51201061208	WHITE	INB06C8_01	TIPPECANOE RIVER	PCBS (FISH TISSUE)
UPPER WABASH RIVER	51201061301	WHITE	INB06D1_02	PIKE CREEK	PCBS (FISH TISSUE)
UPPER WABASH RIVER	51201061301	WHITE	INB06D1_T1009	HOUSTON DITCH	PCBS (FISH TISSUE)
UPPER WABASH RIVER	51201061301	WHITE	INB06D1_T1010	PIKE CREEK - UNNAMED TRIBUTARY	PCBS (FISH TISSUE)
UPPER WABASH RIVER	51201061301	WHITE	INB06D1_T1011	SUITS DITCH	PCBS (FISH TISSUE)
UPPER WABASH RIVER	51201061304	WHITE	INB06D4_01	TIPPECANOE RIVER	PCBS (FISH TISSUE)
UPPER WABASH RIVER	51201061305	WHITE	INB06D5_01	BIG CREEK	E. COLI
UPPER WABASH RIVER	51201061305	WHITE	INB06D6_01	SPRING CREEK	E. COLI
UPPER WABASH RIVER	51201061306	WHITE	INB06D6_T1001	EMERGE DITCH	E. COLI
UPPER WABASH RIVER	51201061306	WHITE	INB06D6_T1001A	EMERGE DITCH - UNNAMED TRIBUTARY	E. COLI
UPPER WABASH RIVER	51201061307	WHITE	INB06D7_T1001	MYERS DITCH	DISSOLVED OXYGEN
UPPER WABASH RIVER	51201061307	WHITE	INB06D7_T1001	MYERS DITCH	IMPAIRED BIOTIC COMMUNITIES
UPPER WABASH RIVER	51201061309	TIPPECANOE	INB06D9_01	TIPPECANOE RIVER	PCBS (FISH TISSUE)
UPPER WABASH RIVER	5120106010010	WHITLEY	INB06P1001_00	CROOKED LAKE	IMPAIRED BIOTIC COMMUNITIES
UPPER WABASH RIVER	5120106010080	KOSCIUSKO	INB06P1002_00	TIPPECANOE LAKE	PCBS (FISH TISSUE)
UPPER WABASH RIVER	5120106010080	KOSCIUSKO	INB06P1002_00	TIPPECANOE LAKE	IMPAIRED BIOTIC COMMUNITIES
UPPER WABASH RIVER	5120106020040	KOSCIUSKO	INB06P1005_00	PIKE LAKE	PCBS (FISH TISSUE)
UPPER WABASH RIVER	5120106020040	KOSCIUSKO	INB06P1005_00	PIKE LAKE	PHOSPHORUS
UPPER WABASH RIVER	5120106020060	KOSCIUSKO	INB06P1007_00	WINONA LAKE	PCBS (FISH TISSUE)
UPPER WABASH RIVER	5120106020080	KOSCIUSKO	INB06P1008_00	CENTER LAKE	PHOSPHORUS
UPPER WABASH RIVER	5120106050020	FULTON	INB06P1016_00	LAKE MANITOU	PHOSPHORUS
UPPER WABASH RIVER	5120106060010	MARSHALL	INB06P1019_00	MAXINKUCKEE, LAKE	PCBS (FISH TISSUE)
UPPER WABASH RIVER	5120106060010	MARSHALL	INB06P1019_00	MAXINKUCKEE, LAKE	TOTAL MERCURY (FISH TISSUE)
UPPER WABASH RIVER	5120106120110	WHITE	INB06P1033_00	LAKE SHAFER	E. COLI
UPPER WABASH RIVER	5120106010070	KOSCIUSKO	INB06P1035_00	LITTLE BARBEE LAKE	TOTAL MERCURY (FISH TISSUE)

BASIN	HYDROLOGIC UNIT CODE	COUNTY	ASSESSMENT UNIT ID	ASSESSMENT UNIT NAME	CAUSE OF IMPAIRMENT
UPPER WABASH RIVER	5120106010040	KOSCIUSKO	INB06P1046_00	THE BACKWATERS	PHOSPHORUS
UPPER WABASH RIVER	5120106010030	NOBLE	INB06P1048_00	BAUGHER LAKE	PHOSPHORUS
UPPER WABASH RIVER	5120106010010	NOBLE	INB06P1049_00	BIG LAKE	PHOSPHORUS
UPPER WABASH RIVER	5120106010070	KOSCIUSKO	INB06P1050_00	BIG BARBEE LAKE	PHOSPHORUS
UPPER WABASH RIVER	5120106010020	WHITLEY	INB06P1053_00	GOOSE LAKE	PHOSPHORUS
UPPER WABASH RIVER	5120106010080	KOSCIUSKO	INB06P1056_00	JAMES LAKE	IMPAIRED BIOTIC COMMUNITIES
UPPER WABASH RIVER	5120106010010	WHITLEY	INB06P1059_00	LITTLE CROOKED LAKE	PHOSPHORUS
UPPER WABASH RIVER	5120106010020	WHITLEY	INB06P1060_00	LOON LAKE	PHOSPHORUS
UPPER WABASH RIVER	5120106010080	KOSCIUSKO	INB06P1063_00	OSWEGO LAKE	IMPAIRED BIOTIC COMMUNITIES
UPPER WABASH RIVER	5120106010070	KOSCIUSKO	INB06P1067_00	SECHRIST LAKE	IMPAIRED BIOTIC COMMUNITIES
UPPER WABASH RIVER	5120106010050	WHITLEY	INB06P1069_00	TROY CEDAR LAKE	PHOSPHORUS
UPPER WABASH RIVER	5120106020030	KOSCIUSKO	INB06P1071_00	LITTLE CHAPMAN LAKE	PHOSPHORUS
UPPER WABASH RIVER	5120106020040	KOSCIUSKO	INB06P1072_00	LITTLE PIKE LAKE	PHOSPHORUS
UPPER WABASH RIVER	5120106030030	KOSCIUSKO	INB06P1073_00	CALDWELL LAKE	PHOSPHORUS
UPPER WABASH RIVER	5120106030040	KOSCIUSKO	INB06P1077_00	PALESTINE LAKE	PCBS (FISH TISSUE)
UPPER WABASH RIVER	5120106030040	KOSCIUSKO	INB06P1077_00	PALESTINE LAKE	PHOSPHORUS
UPPER WABASH RIVER	5120106040050	KOSCIUSKO	INB06P1078_00	BEAVER DAM LAKE	PHOSPHORUS
UPPER WABASH RIVER	5120106050050	FULTON	INB06P1086_00	SOUTH MUD LAKE	PHOSPHORUS
UPPER WABASH RIVER	5120106060080	FULTON	INB06P1090_00	BRUCE LAKE	PHOSPHORUS
UPPER WABASH RIVER	5120106140020	CARROLL	INB06P1092_00	FREEMAN, LAKE	PCBS (FISH TISSUE)
UPPER WABASH RIVER	5120106010010	NOBLE	INB06P1100_00	CRANE LAKE	PHOSPHORUS
UPPER WABASH RIVER	51201070103	TIPTON	INB0713_01	TURKEY CREEK	NUTRIENTS
UPPER WABASH RIVER	51201070103	TIPTON	INB0713_01	TURKEY CREEK	DISSOLVED OXYGEN
UPPER WABASH RIVER	51201070103	TIPTON	INB0713_T1001	TURKEY CREEK - UNNAMED TRIBUTARY	E. COLI
UPPER WABASH RIVER	51201070103	TIPTON	INB0713_T1002	TURKEY CREEK - UNNAMED TRIBUTARY	E. COLI
UPPER WABASH RIVER	51201070103	TIPTON	INB0713_T1003	TURKEY CREEK - UNNAMED TRIBUTARY	E. COLI

BASIN	HYDROLOGIC UNIT CODE	COUNTY	ASSESSMENT UNIT ID	ASSESSMENT UNIT NAME	CAUSE OF IMPAIRMENT
UPPER WABASH RIVER	51201070104	GRANT	INB0714_T1005	WILDCAT CREEK - UNNAMED TRIBUTARY	E. COLI
UPPER WABASH RIVER	51201070104	TIPTON	INB0714_T1007	WILDCAT CREEK - UNNAMED TRIBUTARY	E. COLI
UPPER WABASH RIVER	51201070106	HOWARD	INB0716_T1002	WILDCAT CREEK - UNNAMED TRIBUTARY	E. COLI
UPPER WABASH RIVER	51201070106	HOWARD	INB0716_T1003	WILDCAT CREEK - UNNAMED TRIBUTARY	E. COLI
UPPER WABASH RIVER	51201070106	TIPTON	INB0716_T1004	WILDCAT CREEK - UNNAMED TRIBUTARY	E. COLI
UPPER WABASH RIVER	51201070107	HOWARD	INB0717_01	WILDCAT CREEK	PCBS (FISH TISSUE)
UPPER WABASH RIVER	51201070107	HOWARD	INB0717_T1009	WILDCAT CREEK - UNNAMED TRIBUTARY	E. COLI
UPPER WABASH RIVER	51201070107	HOWARD	INB0717_T1010	WILDCAT CREEK - UNNAMED TRIBUTARY	E. COLI
UPPER WABASH RIVER	51201070107	HOWARD	INB0717_T1011	WILDCAT CREEK - UNNAMED TRIBUTARY	E. COLI
UPPER WABASH RIVER	51201070108	HOWARD	INB0718_02	KOKOMO CREEK	PCBS (FISH TISSUE)
UPPER WABASH RIVER	51201070108	HOWARD	INB0718_T1006	KOKOMO CREEK - UNNAMED TRIBUTARY	E. COLI
UPPER WABASH RIVER	51201070109	HOWARD	INB0719_01	WILDCAT CREEK	PCBS (FISH TISSUE)
UPPER WABASH RIVER	51201070202	CARROLL	INB0722_T1013	MIDDLE FORK BRANCH - SCOFIELD DITCH	DISSOLVED OXYGEN
UPPER WABASH RIVER	51201070204	CARROLL	INB0724_T1001	WILDCAT CREEK, MIDDLE FORK - UNNAMED TRIBUTARY	E. COLI
UPPER WABASH RIVER	51201070205	TIPPECANOE	INB0725_02	WILDCAT CREEK, MIDDLE FORK	PCBS (FISH TISSUE)
UPPER WABASH RIVER	51201070205	TIPPECANOE	INB0725_02A	WILDCAT CREEK, MIDDLE FORK - UNNAMED TRIBUTARY	PCBS (FISH TISSUE)
UPPER WABASH RIVER	51201070103	TIPTON	INB0731_01	TURKEY CREEK	AMMONIA
UPPER WABASH RIVER	51201070103	TIPTON	INB0731_01	TURKEY CREEK	CHLORIDE
UPPER WABASH RIVER	51201070103	TIPTON	INB0731_01	TURKEY CREEK	DISSOLVED OXYGEN
UPPER WABASH RIVER	51201070302	CLINTON	INB0732_01	KILMORE CREEK	DISSOLVED OXYGEN
UPPER WABASH RIVER	51201070302	CLINTON	INB0732_01	KILMORE CREEK	NUTRIENTS
UPPER WABASH RIVER	51201070302	TIPTON	INB0732_T1001	SHANTY CREEK	IMPAIRED BIOTIC COMMUNITIES
UPPER WABASH RIVER	51201070304	CLINTON	INB0734_03	WILDCAT CREEK, SOUTH FORK	DISSOLVED OXYGEN
UPPER WABASH RIVER	51201070304	CLINTON	INB0734_03	WILDCAT CREEK, SOUTH FORK	PCBS (FISH TISSUE)
UPPER WABASH RIVER	51201070304	CLINTON	INB0734_04	TALBERT DITCH	DISSOLVED OXYGEN
UPPER WABASH RIVER	51201070307	CLINTON	INB0737_T1004	LICK RUN	DISSOLVED OXYGEN

BASIN	HYDROLOGIC UNIT CODE	COUNTY	ASSESSMENT UNIT ID	ASSESSMENT UNIT NAME	CAUSE OF IMPAIRMENT
UPPER WABASH RIVER	51201070307	CLINTON	INB0737_T1004	LICK RUN	IMPAIRED BIOTIC COMMUNITIES
UPPER WABASH RIVER	51201070308	CLINTON	INB0738_01	WILDCAT CREEK, SOUTH FORK	E. COLI
UPPER WABASH RIVER	51201070308	CLINTON	INB0738_01	WILDCAT CREEK, SOUTH FORK	PCBS (FISH TISSUE)
UPPER WABASH RIVER	51201070308	CLINTON	INB0738_02	WILDCAT CREEK, SOUTH FORK	PCBS (FISH TISSUE)
UPPER WABASH RIVER	51201070308	CLINTON	INB0738_03	WILDCAT CREEK, SOUTH FORK - UNNAMED TRIBUTARY	PCBS (FISH TISSUE)
UPPER WABASH RIVER	51201070310	TIPPECANOE	INB073A_01	WILDCAT CREEK, SOUTH FORK	PCBS (FISH TISSUE)
UPPER WABASH RIVER	51201070311	TIPPECANOE	INB073B_01	WILDCAT CREEK, SOUTH FORK	PCBS (FISH TISSUE)
UPPER WABASH RIVER	51201070311	TIPPECANOE	INB073B_02	WILDCAT CREEK, SOUTH FORK	PCBS (FISH TISSUE)
UPPER WABASH RIVER	51201070401	HOWARD	INB0741_03	WILDCAT CREEK, LITTLE, EAST FORK	PCBS (FISH TISSUE)
UPPER WABASH RIVER	51201070401	HOWARD	INB0741_04	WILDCAT CREEK, LITTLE, WEST FORK	PCBS (FISH TISSUE)
UPPER WABASH RIVER	51201070401	TIPTON	INB0741_T1006	KELLY DITCH	DISSOLVED OXYGEN
UPPER WABASH RIVER	51201070401	TIPTON	INB0741_T1006	KELLY DITCH	NUTRIENTS
UPPER WABASH RIVER	51201070401	TIPTON	INB0741_T1006	KELLY DITCH	PCBS (FISH TISSUE)
UPPER WABASH RIVER	51201070402	HOWARD	INB0742_04	LITTLE WILDCAT CREEK	NUTRIENTS
UPPER WABASH RIVER	51201070403	HOWARD	INB0743_04	WILDCAT CREEK	PCBS (FISH TISSUE)
UPPER WABASH RIVER	51201070405	HOWARD	INB0745_04	WILDCAT CREEK	PCBS (FISH TISSUE)
UPPER WABASH RIVER	51201070405	HOWARD	INB0745_04	WILDCAT CREEK	IMPAIRED BIOTIC COMMUNITIES
UPPER WABASH RIVER	51201070405	HOWARD	INB0745_T1008	WILDCAT CREEK - UNNAMED TRIBUTARY	IMPAIRED BIOTIC COMMUNITIES
UPPER WABASH RIVER	51201070406	HOWARD	INB0746_03	WILDCAT CREEK	PCBS (FISH TISSUE)
UPPER WABASH RIVER	51201070406	CARROLL	INB0746_03A	WILDCAT CREEK - UNNAMED TRIBUTARY	E. COLI
UPPER WABASH RIVER	51201070406	CARROLL	INB0746_03B	WILDCAT CREEK - UNNAMED TRIBUTARY	E. COLI
UPPER WABASH RIVER	51201070406	CARROLL	INB0746_03C	WILDCAT CREEK - UNNAMED TRIBUTARY	E. COLI
UPPER WABASH RIVER	51201070407	CARROLL	INB0747_01	WILDCAT CREEK	PCBS (FISH TISSUE)
UPPER WABASH RIVER	51201070407	CARROLL	INB0747_T1005	WILDCAT CREEK - UNNAMED TRIBUTARY	PCBS (FISH TISSUE)
UPPER WABASH RIVER	51201070408	CARROLL	INB0748_01	WILDCAT CREEK	PCBS (FISH TISSUE)
UPPER WABASH RIVER	51201070409	TIPPECANOE	INB0749_01	WILDCAT CREEK	PCBS (FISH TISSUE)

BASIN	HYDROLOGIC UNIT CODE	COUNTY	ASSESSMENT UNIT ID	ASSESSMENT UNIT NAME	CAUSE OF IMPAIRMENT
UPPER WABASH RIVER	51201070409	TIPPECANOE	INB0749_02	WILDCAT CREEK	PCBS (FISH TISSUE)
UPPER WABASH RIVER	51201070409	TIPPECANOE	INB0749_03	WILDCAT CREEK	PCBS (FISH TISSUE)
UPPER WABASH RIVER	5120107010090	HOWARD	INB07P1003_00	KOKOMO RESERVOIR 2	ALGAE
UPPER WABASH RIVER	5120107010090	HOWARD	INB07P1003_00	KOKOMO RESERVOIR 2	E. COLI
UPPER WABASH RIVER	5120107010090	HOWARD	INB07P1003_00	KOKOMO RESERVOIR 2	TASTE AND ODOR
LOWER WABASH RIVER	51201080104	TIPPECANOE	INB0814_01	ELLIOT DITCH	IMPAIRED BIOTIC COMMUNITIES
LOWER WABASH RIVER	51201080104	TIPPECANOE	INB0814_01	ELLIOT DITCH	PCBS (FISH TISSUE)
LOWER WABASH RIVER	51201080106	TIPPECANOE	INB0816_01	WEA CREEK	E. COLI
LOWER WABASH RIVER	51201080106	TIPPECANOE	INB0816_01	WEA CREEK	PCBS (FISH TISSUE)
LOWER WABASH RIVER	51201080106	TIPPECANOE	INB0816_02	WEA CREEK	E. COLI
LOWER WABASH RIVER	51201080106	TIPPECANOE	INB0816_02	WEA CREEK	PCBS (FISH TISSUE)
LOWER WABASH RIVER	51201080106	TIPPECANOE	INB0816_06A	WEA CREEK - UNNAMED TRIBUTARY	E. COLI
LOWER WABASH RIVER	51201080106	TIPPECANOE	INB0816_06A	WEA CREEK - UNNAMED TRIBUTARY	PCBS (FISH TISSUE)
LOWER WABASH RIVER	51201080202	TIPPECANOE	INB0822_01	BURNETTE CREEK	E. COLI
LOWER WABASH RIVER	51201080202	TIPPECANOE	INB0822_02	BURNETTE CREEK (DOWNSTREAM OF BATTLE GROUND, IN)	IMPAIRED BIOTIC COMMUNITIES
LOWER WABASH RIVER	51201080202	TIPPECANOE	INB0822_02	BURNETTE CREEK (DOWNSTREAM OF BATTLE GROUND, IN)	E. COLI
LOWER WABASH RIVER	51201080203	TIPPECANOE	INB0823_01	WABASH RIVER	PCBS (FISH TISSUE)
LOWER WABASH RIVER	51201080304	WARREN	INB0834_02	MUD PINE CREEK	PCBS (FISH TISSUE)
LOWER WABASH RIVER	51201080304	WARREN	INB0834_03	MUD PINE CREEK	PCBS (FISH TISSUE)
LOWER WABASH RIVER	51201080304	WARREN	INB0834_04	MUD PINE CREEK	PCBS (FISH TISSUE)
LOWER WABASH RIVER	51201080304	WARREN	INB0834_T1006	MUD PINE CREEK - UNNAMED TRIBUTARY	PCBS (FISH TISSUE)
LOWER WABASH RIVER	51201080304	WARREN	INB0834_T1007	MUD PINE CREEK - UNNAMED TRIBUTARY	PCBS (FISH TISSUE)
LOWER WABASH RIVER	51201080304	WARREN	INB0834_T1008	MUD PINE CREEK - UNNAMED TRIBUTARY	PCBS (FISH TISSUE)
LOWER WABASH RIVER	51201080304	WARREN	INB0834_T1009	MUD PINE CREEK - UNNAMED TRIBUTARY	PCBS (FISH TISSUE)
LOWER WABASH RIVER	51201080304	WARREN	INB0834_T1010	MUD PINE CREEK - UNNAMED TRIBUTARY	PCBS (FISH TISSUE)
LOWER WABASH RIVER	51201080304	WARREN	INB0834_T1011	MUD PINE CREEK - UNNAMED TRIBUTARY	PCBS (FISH TISSUE)

BASIN	HYDROLOGIC UNIT CODE	COUNTY	ASSESSMENT UNIT ID	ASSESSMENT UNIT NAME	CAUSE OF IMPAIRMENT
LOWER WABASH RIVER	51201080304	WARREN	INB0834_T1012	MUD PINE CREEK - UNNAMED TRIBUTARY	PCBS (FISH TISSUE)
LOWER WABASH RIVER	51201080304	WARREN	INB0834_T1013	SPRING BRANCH	PCBS (FISH TISSUE)
LOWER WABASH RIVER	51201080401	WHITE	INB0841_02	BIG PINE CREEK (HEADWATER)	NUTRIENTS
LOWER WABASH RIVER	51201080401	WHITE	INB0841_02	BIG PINE CREEK (HEADWATER)	DISSOLVED OXYGEN
LOWER WABASH RIVER	51201080401	WHITE	INB0841_02	BIG PINE CREEK (HEADWATER)	IMPAIRED BIOTIC COMMUNITIES
LOWER WABASH RIVER	51201080401	WHITE	INB0841_T1004	BIG PINE CREEK - UNNAMED TRIBUTARY	DISSOLVED OXYGEN
LOWER WABASH RIVER	51201080401	WHITE	INB0841_T1004	BIG PINE CREEK - UNNAMED TRIBUTARY	NUTRIENTS
LOWER WABASH RIVER	51201080401	WHITE	INB0841_T1005	VANATTA-O'CONNER DITCH	IMPAIRED BIOTIC COMMUNITIES
LOWER WABASH RIVER	51201080401	WHITE	INB0841_T1005	VANATTA-O'CONNER DITCH	NUTRIENTS
LOWER WABASH RIVER	51201080401	WHITE	INB0841_T1005	VANATTA-O'CONNER DITCH	DISSOLVED OXYGEN
LOWER WABASH RIVER	51201080401	WHITE	INB0841_T1006	ROUDEBUSH DITCH	NUTRIENTS
LOWER WABASH RIVER	51201080401	WHITE	INB0841_T1006	ROUDEBUSH DITCH	DISSOLVED OXYGEN
LOWER WABASH RIVER	51201080402	BENTON	INB0842_02	BIG PINE CREEK	IMPAIRED BIOTIC COMMUNITIES
LOWER WABASH RIVER	51201080402	BENTON	INB0842_T1003	MILLER DITCH	IMPAIRED BIOTIC COMMUNITIES
LOWER WABASH RIVER	51201080403	BENTON	INB0843_01	LITTLE PINE CREEK	E. COLI
LOWER WABASH RIVER	51201080403	BENTON	INB0843_02	LITTLE PINE CREEK	E. COLI
LOWER WABASH RIVER	51201080403	BENTON	INB0843_T1001	LITTLE PINE CREEK - UNNAMED TRIBUTARY	E. COLI
LOWER WABASH RIVER	51201080404	BENTON	INB0844_T1004	OWENS DITCH	IMPAIRED BIOTIC COMMUNITIES
LOWER WABASH RIVER	51201080405	BENTON	INB0845_T1003	BRUMM DITCH	IMPAIRED BIOTIC COMMUNITIES
LOWER WABASH RIVER	51201080406	BENTON	INB0846_T1002	DARBY DITCH	IMPAIRED BIOTIC COMMUNITIES
LOWER WABASH RIVER	51201080407	BENTON	INB0847_T1005	BIG PINE CREEK - UNNAMED TRIBUTARY	NUTRIENTS
LOWER WABASH RIVER	51201080409	WARREN	INB0849_01	BIG PINE CREEK	E. COLI
LOWER WABASH RIVER	51201080409	WARREN	INB0849_T1007	BIG PINE CREEK - UNNAMED TRIBUTARY	E. COLI
LOWER WABASH RIVER	51201080410	WARREN	INB084A_01	BIG PINE CREEK	PCBS (FISH TISSUE)
LOWER WABASH RIVER	51201080410	WARREN	INB084A_01	BIG PINE CREEK	E. COLI
LOWER WABASH RIVER	51201080410	WARREN	INB084A_02	BIG PINE CREEK	PCBS (FISH TISSUE)

BASIN	HYDROLOGIC UNIT CODE	COUNTY	ASSESSMENT UNIT ID	ASSESSMENT UNIT NAME	CAUSE OF IMPAIRMENT
LOWER WABASH RIVER	51201080410	WARREN	INB084A_02	BIG PINE CREEK	E. COLI
LOWER WABASH RIVER	51201080410	WARREN	INB084A_03	BIG PINE CREEK	PCBS (FISH TISSUE)
LOWER WABASH RIVER	51201080410	WARREN	INB084A_04	BIG PINE CREEK	PCBS (FISH TISSUE)
LOWER WABASH RIVER	51201080410	WARREN	INB084A_05	BIG PINE CREEK	PCBS (FISH TISSUE)
LOWER WABASH RIVER	51201080502	TIPPECANOE	INB0852_01	WABASH RIVER	PCBS (FISH TISSUE)
LOWER WABASH RIVER	51201080503	TIPPECANOE	INB0853_01	WABASH RIVER	PCBS (FISH TISSUE)
LOWER WABASH RIVER	51201080504	TIPPECANOE	INB0854_01	FLINT CREEK	DISSOLVED OXYGEN
LOWER WABASH RIVER	51201080504	TIPPECANOE	INB0854_01	FLINT CREEK	NUTRIENTS
LOWER WABASH RIVER	51201080507	FOUNTAIN	INB0857_01	WABASH RIVER	PCBS (FISH TISSUE)
LOWER WABASH RIVER	51201080507	FOUNTAIN	INB0857_T1004	WABASH RIVER - UNNAMED TRIBUTARY	E. COLI
LOWER WABASH RIVER	51201080507	FOUNTAIN	INB0857_T1004	WABASH RIVER - UNNAMED TRIBUTARY	IMPAIRED BIOTIC COMMUNITIES
LOWER WABASH RIVER	51201080510	FOUNTAIN	INB085A_01	WABASH RIVER	PCBS (FISH TISSUE)
LOWER WABASH RIVER	51201080601	TIPPECANOE	INB0861_01	BIG SHAWNEE CREEK	E. COLI
LOWER WABASH RIVER	51201080601	FOUNTAIN	INB0861_02	BIG SHAWNEE CREEK	E. COLI
LOWER WABASH RIVER	51201080601	FOUNTAIN	INB0861_T1001	SLUSH RUN	E. COLI
LOWER WABASH RIVER	51201080602	FOUNTAIN	INB0862_01	BIG SHAWNEE CREEK	E. COLI
LOWER WABASH RIVER	51201080602	FOUNTAIN	INB0862_T1001	KELL DITCH	E. COLI
LOWER WABASH RIVER	51201080602	FOUNTAIN	INB0862_T1002	LITTLE SHAWNEE CREEK	E. COLI
LOWER WABASH RIVER	51201080602	FOUNTAIN	INB0862_T1003	BODLEY BRANCH	E. COLI
LOWER WABASH RIVER	51201080603	WARREN	INB0863_01	WABASH RIVER	PCBS (FISH TISSUE)
LOWER WABASH RIVER	51201080604	WARREN	INB0864_01	WABASH RIVER	PCBS (FISH TISSUE)
LOWER WABASH RIVER	51201080606	WARREN	INB0866_02	OPOSSUM RUN	E. COLI
LOWER WABASH RIVER	51201080607	FOUNTAIN	INB0867_01	WABASH RIVER	PCBS (FISH TISSUE)
LOWER WABASH RIVER	51201080607	FOUNTAIN	INB0867_T1001	BEAR CREEK	E. COLI
LOWER WABASH RIVER	51201080608	FOUNTAIN	INB0868_01	WABASH RIVER	PCBS (FISH TISSUE)
LOWER WABASH RIVER	51201080703	MONTGOMERY	INB0873_01	COAL CREEK, NORTH FORK	E. COLI

BASIN	HYDROLOGIC UNIT CODE	COUNTY	ASSESSMENT UNIT ID	ASSESSMENT UNIT NAME	CAUSE OF IMPAIRMENT
LOWER WABASH RIVER	51201080703	MONTGOMERY	INB0873_01	COAL CREEK, NORTH FORK	IMPAIRED BIOTIC COMMUNITIES
LOWER WABASH RIVER	51201080703	MONTGOMERY	INB0873_01	COAL CREEK, NORTH FORK	NUTRIENTS
LOWER WABASH RIVER	51201080704	FOUNTAIN	INB0874_01	COAL CREEK	E. COLI
LOWER WABASH RIVER	51201080704	FOUNTAIN	INB0874_T1001	COAL CREEK - UNNAMED TRIBUTARY	E. COLI
LOWER WABASH RIVER	51201080704	FOUNTAIN	INB0874_T1002	COAL CREEK - UNNAMED TRIBUTARY	E. COLI
LOWER WABASH RIVER	51201080708	FOUNTAIN	INB0878_01	DRY RUN	E. COLI
LOWER WABASH RIVER	51201080708	FOUNTAIN	INB0878_02	DRY RUN	E. COLI
LOWER WABASH RIVER	51201080708	FOUNTAIN	INB0878_03	COAL CREEK	E. COLI
LOWER WABASH RIVER	51201080708	FOUNTAIN	INB0878_T1001	DRY RUN - UNNAMED TRIBUTARY	E. COLI
LOWER WABASH RIVER	51201080708	FOUNTAIN	INB0878_T1002	DRY RUN - UNNAMED TRIBUTARY	E. COLI
LOWER WABASH RIVER	51201080708	FOUNTAIN	INB0878_T1003	DRY RUN - UNNAMED TRIBUTARY	E. COLI
LOWER WABASH RIVER	51201080708	FOUNTAIN	INB0878_T1004	DRY RUN - UNNAMED TRIBUTARY	E. COLI
LOWER WABASH RIVER	51201080708	FOUNTAIN	INB0878_T1005	DRY RUN - UNNAMED TRIBUTARY	E. COLI
LOWER WABASH RIVER	51201080708	FOUNTAIN	INB0878_T1006	COAL CREEK - UNNAMED TRIBUTARY	E. COLI
LOWER WABASH RIVER	51201080803	FOUNTAIN	INB0883_01	WABASH RIVER	PCBS (FISH TISSUE)
LOWER WABASH RIVER	51201080902	FOUNTAIN	INB0892_01	PRAIRIE CREEK	E. COLI
LOWER WABASH RIVER	51201080903	FOUNTAIN	INB0893_02	COAL CREEK	E. COLI
LOWER WABASH RIVER	51201080903	FOUNTAIN	INB0893_T1001	COAL CREEK - UNNAMED TRIBUTARY	E. COLI
LOWER WABASH RIVER	51201080903	FOUNTAIN	INB0893_T1002	COAL CREEK - UNNAMED TRIBUTARY	E. COLI
LOWER WABASH RIVER	51201080903	FOUNTAIN	INB0893_T1003	COAL CREEK - UNNAMED TRIBUTARY	E. COLI
LOWER WABASH RIVER	51201080903	FOUNTAIN	INB0893_T1004	COAL CREEK - UNNAMED TRIBUTARY	E. COLI
LOWER WABASH RIVER	51201080903	FOUNTAIN	INB0893_T1005	COAL CREEK - UNNAMED TRIBUTARY	E. COLI
LOWER WABASH RIVER	51201081103	VERMILLION	INB08B3_03	LITTLE VERMILLION RIVER	E. COLI
LOWER WABASH RIVER	51201081103	VERMILLION	INB08B3_03	LITTLE VERMILLION RIVER	IMPAIRED BIOTIC COMMUNITIES
LOWER WABASH RIVER	51201081104	VERMILLION	INB08B4_01	LITTLE VERMILLION RIVER	E. COLI
LOWER WABASH RIVER	51201081201	BOONE	INB08C1_01	BIG RACCOON CREEK	IMPAIRED BIOTIC COMMUNITIES

BASIN	HYDROLOGIC UNIT CODE	COUNTY	ASSESSMENT UNIT ID	ASSESSMENT UNIT NAME	CAUSE OF IMPAIRMENT
LOWER WABASH RIVER	51201081204	MONTGOMERY	INB08C4_01	CORNSTALK CREEK	IMPAIRED BIOTIC COMMUNITIES
LOWER WABASH RIVER	51201081205	PUTNAM	INB08C5_01	RAMP CREEK, NORTH	IMPAIRED BIOTIC COMMUNITIES
LOWER WABASH RIVER	51201081205	PUTNAM	INB08C5_T1008	RAMP CREEK	IMPAIRED BIOTIC COMMUNITIES
LOWER WABASH RIVER	51201081206	PUTNAM	INB08C6_03	BIG RACCOON CREEK	IMPAIRED BIOTIC COMMUNITIES
LOWER WABASH RIVER	51201081301	PARKE	INB08D1_02	RACCOON CREEK, SOUTH FORK	IMPAIRED BIOTIC COMMUNITIES
LOWER WABASH RIVER	51201081301	PARKE	INB08D1_02	RACCOON CREEK, SOUTH FORK	E. COLI
LOWER WABASH RIVER	51201081301	PARKE	INB08D1_T1005	RACCOON CREEK, SOUTH FORK - UNNAMED TRIBUTARY	E. COLI
LOWER WABASH RIVER	51201081301	PARKE	INB08D1_T1006	RACCOON CREEK, SOUTH FORK - UNNAMED TRIBUTARY	E. COLI
LOWER WABASH RIVER	51201081302	PARKE	INB08D2_02	LITTLE RACCOON CREEK	PH
LOWER WABASH RIVER	51201081302	PARKE	INB08D2_T1011	LITTLE RACCOON CREEK - UNNAMED TRIBUTARY	PH
LOWER WABASH RIVER	51201081302	PARKE	INB08D2_T1012	LITTLE RACCOON CREEK - UNNAMED TRIBUTARY	PH
LOWER WABASH RIVER	51201081305	PARKE	INB08D5_01	LITTLE RACCOON CREEK	E. COLI
LOWER WABASH RIVER	51201081403	PARKE	INB08E3_01	BIG RACCOON CREEK	E. COLI
LOWER WABASH RIVER	51201081403	PARKE	INB08E3_02	BIG RACCOON CREEK	E. COLI
LOWER WABASH RIVER	51201081503	PARKE	INB08F3_T1001	ROCK RUN	E. COLI
LOWER WABASH RIVER	51201081503	PARKE	INB08F3_T1001	ROCK RUN	IMPAIRED BIOTIC COMMUNITIES
LOWER WABASH RIVER	51201081504	PARKE	INB08F4_01	BIG RACCOON CREEK	PCBS (FISH TISSUE)
LOWER WABASH RIVER	51201081504	PARKE	INB08F4_T1001	BIG RACCOON CREEK - UNNAMED TRIBUTARY	PCBS (FISH TISSUE)
LOWER WABASH RIVER	51201081504	PARKE	INB08F4_T1002	BIG RACCOON CREEK - UNNAMED TRIBUTARY	PCBS (FISH TISSUE)
LOWER WABASH RIVER	51201081504	PARKE	INB08F4_T1003	BIG RACCOON CREEK - UNNAMED TRIBUTARY	PCBS (FISH TISSUE)
LOWER WABASH RIVER	51201081504	PARKE	INB08F4_T1004	BIG RACCOON CREEK - UNNAMED TRIBUTARY	PCBS (FISH TISSUE)
LOWER WABASH RIVER	51201081504	PARKE	INB08F4_T1005	BIG RACCOON CREEK - UNNAMED TRIBUTARY	PCBS (FISH TISSUE)
LOWER WABASH RIVER	51201081504	PARKE	INB08F4_T1006	BIG RACCOON CREEK - UNNAMED TRIBUTARY	PCBS (FISH TISSUE)
LOWER WABASH RIVER	51201081504	PARKE	INB08F4_T1007	BIG RACCOON CREEK - UNNAMED TRIBUTARY	PCBS (FISH TISSUE)
LOWER WABASH RIVER	51201081504	PARKE	INB08F4_T1008	BIG RACCOON CREEK - UNNAMED TRIBUTARY	PCBS (FISH TISSUE)
LOWER WABASH RIVER	51201081504	PARKE	INB08F4_T1009	BIG RACCOON CREEK - UNNAMED TRIBUTARY	PCBS (FISH TISSUE)

BASIN	HYDROLOGIC UNIT CODE	COUNTY	ASSESSMENT UNIT ID	ASSESSMENT UNIT NAME	CAUSE OF IMPAIRMENT
LOWER WABASH RIVER	51201081601	PARKE	INB08G1_T1006	JIM BRANCH	E. COLI
LOWER WABASH RIVER	51201081601	PARKE	INB08G1_T1006	JIM BRANCH	DISSOLVED OXYGEN
LOWER WABASH RIVER	51201081602	VERMILLION	INB08G2_01	WABASH RIVER	PCBS (FISH TISSUE)
LOWER WABASH RIVER	51201081603	VERMILLION	INB08G3_01	WABASH RIVER	PCBS (FISH TISSUE)
LOWER WABASH RIVER	51201081605	VERMILLION	INB08G5_03	WABASH RIVER	PCBS (FISH TISSUE)
LOWER WABASH RIVER	51201081606	VERMILLION	INB08G6_02	NORTON CREEK	E. COLI
LOWER WABASH RIVER	51201081606	VERMILLION	INB08G6_T1006	NORTON CREEK - UNNAMED TRIBUTARY	DISSOLVED OXYGEN
LOWER WABASH RIVER	51201081606	VERMILLION	INB08G6_T1006	NORTON CREEK - UNNAMED TRIBUTARY	E. COLI
LOWER WABASH RIVER	51201081606	VERMILLION	INB08G6_T1006	NORTON CREEK - UNNAMED TRIBUTARY	IMPAIRED BIOTIC COMMUNITIES
LOWER WABASH RIVER	51201081607	VERMILLION	INB08G7_01	WABASH RIVER	PCBS (FISH TISSUE)
LOWER WABASH RIVER	5120108160110	PARKE	INB08P1067_00	CECIL M. HARDEN RESERVOIR	PCBS (FISH TISSUE)
LOWER WABASH RIVER	51201100101	CLINTON	INB1011_02	SUGAR CREEK	IMPAIRED BIOTIC COMMUNITIES
LOWER WABASH RIVER	51201100101	CLINTON	INB1011_05	MALLOT DITCH	IMPAIRED BIOTIC COMMUNITIES
LOWER WABASH RIVER	51201100102	CLINTON	INB1012_T1005	STOWERS DITCH	IMPAIRED BIOTIC COMMUNITIES
LOWER WABASH RIVER	51201100102	CLINTON	INB1012_T1007	SCOTT WINCOOP DITCH	IMPAIRED BIOTIC COMMUNITIES
LOWER WABASH RIVER	51201100103	BOONE	INB1013_T1004	MUD CREEK	IMPAIRED BIOTIC COMMUNITIES
LOWER WABASH RIVER	51201100103	BOONE	INB1013_T1007	MUD CREEK - UNNAMED TRIBUTARY	IMPAIRED BIOTIC COMMUNITIES
LOWER WABASH RIVER	51201100104	BOONE	INB1014_03	BROWNS WONDER CREEK	IMPAIRED BIOTIC COMMUNITIES
LOWER WABASH RIVER	51201100104	BOONE	INB1014_T1003	HOSKINS DITCH	IMPAIRED BIOTIC COMMUNITIES
LOWER WABASH RIVER	51201100104	BOONE	INB1014_T1004	ROSS DITCH	IMPAIRED BIOTIC COMMUNITIES
LOWER WABASH RIVER	51201100105	BOONE	INB1015_03	SUGAR CREEK	E. COLI
LOWER WABASH RIVER	51201100105	BOONE	INB1015_03	SUGAR CREEK	IMPAIRED BIOTIC COMMUNITIES
LOWER WABASH RIVER	51201100105	CLINTON	INB1015_T1005	DAVIS DITCH	E. COLI
LOWER WABASH RIVER	51201100105	CLINTON	INB1015_T1005	DAVIS DITCH	IMPAIRED BIOTIC COMMUNITIES
LOWER WABASH RIVER	51201100105	BOONE	INB1015_T1006	BARNES DITCH	E. COLI
LOWER WABASH RIVER	51201100105	BOONE	INB1015_T1006	BARNES DITCH	IMPAIRED BIOTIC COMMUNITIES

BASIN	HYDROLOGIC UNIT CODE	COUNTY	ASSESSMENT UNIT ID	ASSESSMENT UNIT NAME	CAUSE OF IMPAIRMENT
LOWER WABASH RIVER	51201100106	CLINTON	INB1016_03	REAGAN RUN	E. COLI
LOWER WABASH RIVER	51201100107	BOONE	INB1017_T1004	SPRING CREEK	E. COLI
LOWER WABASH RIVER	51201100201	CLINTON	INB1021_01	LITTLE POTATO CREEK	E. COLI
LOWER WABASH RIVER	51201100201	CLINTON	INB1021_01	LITTLE POTATO CREEK	IMPAIRED BIOTIC COMMUNITIES
LOWER WABASH RIVER	51201100201	CLINTON	INB1021_01	LITTLE POTATO CREEK	NUTRIENTS
LOWER WABASH RIVER	51201100201	CLINTON	INB1021_01	LITTLE POTATO CREEK	PH
LOWER WABASH RIVER	51201100204	MONTGOMERY	INB1024_01	LYE CREEK	E. COLI
LOWER WABASH RIVER	51201100302	MONTGOMERY	INB1032_01	LITTLE SUGAR CREEK	PCBS (FISH TISSUE)
LOWER WABASH RIVER	51201100303	MONTGOMERY	INB1033_01	SUGAR CREEK, WALNUT FORK	E. COLI
LOWER WABASH RIVER	51201100303	MONTGOMERY	INB1033_01	SUGAR CREEK, WALNUT FORK	PCBS (FISH TISSUE)
LOWER WABASH RIVER	51201100303	MONTGOMERY	INB1033_01A	SUGAR CREEK, WALNUT FORK - UNNAMED TRIBUTARY	PCBS (FISH TISSUE)
LOWER WABASH RIVER	51201100303	MONTGOMERY	INB1033_T1002	SUGAR CREEK, WALNUT FORK - UNNAMED TRIBUTARY	PCBS (FISH TISSUE)
LOWER WABASH RIVER	51201100404	BOONE	INB1044_01	GOLDSBERRY CREEK	E. COLI
LOWER WABASH RIVER	51201100405	MONTGOMERY	INB1045_01	SUGAR CREEK	E. COLI
LOWER WABASH RIVER	51201100405	MONTGOMERY	INB1045_01	SUGAR CREEK	NUTRIENTS
LOWER WABASH RIVER	51201100406	MONTGOMERY	INB1046_01	SUGAR CREEK	E. COLI
LOWER WABASH RIVER	51201100407	MONTGOMERY	INB1047_01	SUGAR CREEK	E. COLI
LOWER WABASH RIVER	51201100407	MONTGOMERY	INB1047_01	SUGAR CREEK	PCBS (FISH TISSUE)
LOWER WABASH RIVER	51201100407	MONTGOMERY	INB1047_T1003	SUGAR CREEK - UNNAMED TRIBUTARY	PCBS (FISH TISSUE)
LOWER WABASH RIVER	51201100407	MONTGOMERY	INB1047_T1004	SUGAR CREEK - UNNAMED TRIBUTARY	PCBS (FISH TISSUE)
LOWER WABASH RIVER	51201100501	FOUNTAIN	INB1051_T1011	SUGAR MILL CREEK - UNNAMED TRIBUTARY	E. COLI
LOWER WABASH RIVER	51201100502	FOUNTAIN	INB1052_01	SUGAR MILL CREEK	E. COLI
LOWER WABASH RIVER	51201100503	FOUNTAIN	INB1053_01	SUGAR MILL CREEK	E. COLI
LOWER WABASH RIVER	51201100503	PARKE	INB1053_T1002	GREEN CREEK	E. COLI
LOWER WABASH RIVER	51201100503	PARKE	INB1053_T1002	GREEN CREEK	IMPAIRED BIOTIC COMMUNITIES
LOWER WABASH RIVER	51201100604	MONTGOMERY	INB1064_01	SUGAR CREEK	NUTRIENTS

BASIN	HYDROLOGIC UNIT CODE	COUNTY	ASSESSMENT UNIT ID	ASSESSMENT UNIT NAME	CAUSE OF IMPAIRMENT
LOWER WABASH RIVER	51201100604	MONTGOMERY	INB1064_01	SUGAR CREEK	PCBS (FISH TISSUE)
LOWER WABASH RIVER	51201100604	MONTGOMERY	INB1064_01	SUGAR CREEK	E. COLI
LOWER WABASH RIVER	51201100604	MONTGOMERY	INB1064_02	SUGAR CREEK	PCBS (FISH TISSUE)
LOWER WABASH RIVER	51201100604	MONTGOMERY	INB1064_02	SUGAR CREEK	NUTRIENTS
LOWER WABASH RIVER	51201100604	MONTGOMERY	INB1064_T1003	SUGAR CREEK - UNNAMED TRIBUTARY	E. COLI
LOWER WABASH RIVER	51201100606	MONTGOMERY	INB1066_05	SUGAR CREEK	PCBS (FISH TISSUE)
LOWER WABASH RIVER	51201100607	PARKE	INB1067_01	SUGAR CREEK	E. COLI
LOWER WABASH RIVER	51201100607	PARKE	INB1067_01	SUGAR CREEK	PCBS (FISH TISSUE)
LOWER WABASH RIVER	51201100607	PARKE	INB1067_01	SUGAR CREEK	NUTRIENTS
LOWER WABASH RIVER	51201100607	PARKE	INB1067_02	SUGAR CREEK	E. COLI
LOWER WABASH RIVER	51201100607	PARKE	INB1067_02	SUGAR CREEK	PCBS (FISH TISSUE)
LOWER WABASH RIVER	51201100609	PARKE	INB1069_01	SUGAR CREEK	PCBS (FISH TISSUE)
LOWER WABASH RIVER	51201100609	PARKE	INB1069_01	SUGAR CREEK	NUTRIENTS
LOWER WABASH RIVER	51201110302	VERMILLION	INB1132_01	BROUILLETS CREEK	E. COLI
LOWER WABASH RIVER	51201110406	VIGO	INB1146_03	OTTER CREEK	PH
LOWER WABASH RIVER	51201110503	VIGO	INB1153_01	SUGAR CREEK	IMPAIRED BIOTIC COMMUNITIES
LOWER WABASH RIVER	51201110504	VIGO	INB1154_03	SUGAR CREEK	IMPAIRED BIOTIC COMMUNITIES
LOWER WABASH RIVER	51201110604	VIGO	INB1164_01	WABASH RIVER	NUTRIENTS
LOWER WABASH RIVER	51201110604	VIGO	INB1164_01	WABASH RIVER	PCBS (FISH TISSUE)
LOWER WABASH RIVER	51201110604	VIGO	INB1164_02	WABASH RIVER	NUTRIENTS
LOWER WABASH RIVER	51201110604	VIGO	INB1164_02	WABASH RIVER	PCBS (FISH TISSUE)
LOWER WABASH RIVER	51201110605	VIGO	INB1165_03	WABASH RIVER	PCBS (FISH TISSUE)
LOWER WABASH RIVER	51201110605	VIGO	INB1165_03	WABASH RIVER	NUTRIENTS
LOWER WABASH RIVER	51201110704	VIGO	INB1174_02	HONEY CREEK	E. COLI
LOWER WABASH RIVER	51201110904	VIGO	INB1194_01	WABASH RIVER	PCBS (FISH TISSUE)
LOWER WABASH RIVER	51201111103	VIGO	INB11B3_01	WABASH RIVER	PCBS (FISH TISSUE)

BASIN	HYDROLOGIC UNIT CODE	COUNTY	ASSESSMENT UNIT ID	ASSESSMENT UNIT NAME	CAUSE OF IMPAIRMENT
LOWER WABASH RIVER	51201111106	SULLIVAN	INB11B6_01	WABASH RIVER	PCBS (FISH TISSUE)
LOWER WABASH RIVER	51201111201	SULLIVAN	INB11C1_02	TURMAN CREEK	E. COLI
LOWER WABASH RIVER	51201111201	SULLIVAN	INB11C1_02	TURMAN CREEK	IMPAIRED BIOTIC COMMUNITIES
LOWER WABASH RIVER	51201111201	SULLIVAN	INB11C1_T1001	TURMAN CREEK - UNNAMED TRIBUTARY	E. COLI
LOWER WABASH RIVER	51201111201	SULLIVAN	INB11C1_T1002	TURMAN CREEK - UNNAMED TRIBUTARY	E. COLI
LOWER WABASH RIVER	51201111201	SULLIVAN	INB11C1_T1003	TURMAN CREEK - UNNAMED TRIBUTARY	E. COLI
LOWER WABASH RIVER	51201111203	SULLIVAN	INB11C3_01	TURMAN CREEK	E. COLI
LOWER WABASH RIVER	51201111203	SULLIVAN	INB11C3_01	TURMAN CREEK	IMPAIRED BIOTIC COMMUNITIES
LOWER WABASH RIVER	51201111303	SULLIVAN	INB11D3_01	WABASH RIVER	PCBS (FISH TISSUE)
LOWER WABASH RIVER	51201111501	SULLIVAN	INB11F1_01	BUSSERON CREEK	IMPAIRED BIOTIC COMMUNITIES
LOWER WABASH RIVER	51201111502	SULLIVAN	INB11F2_02	BUSSERON, WEST FORK	E. COLI
LOWER WABASH RIVER	51201111503	SULLIVAN	INB11F3_01	BIG BRANCH	IMPAIRED BIOTIC COMMUNITIES
LOWER WABASH RIVER	51201111503	GREENE	INB11F3_T1003	POSSOM HOLLOW	IMPAIRED BIOTIC COMMUNITIES
LOWER WABASH RIVER	51201111504	SULLIVAN	INB11F4_01	BIG BRANCH	IMPAIRED BIOTIC COMMUNITIES
LOWER WABASH RIVER	51201111504	GREENE	INB11F4_T1001	MUD CREEK	IMPAIRED BIOTIC COMMUNITIES
LOWER WABASH RIVER	51201111504	GREENE	INB11F4_T1001	MUD CREEK	NUTRIENTS
LOWER WABASH RIVER	51201111504	SULLIVAN	INB11F4_T1003	MUD CREEK	NUTRIENTS
LOWER WABASH RIVER	51201111504	SULLIVAN	INB11F4_T1003	MUD CREEK	IMPAIRED BIOTIC COMMUNITIES
LOWER WABASH RIVER	51201111504	SULLIVAN	INB11F4_T1003A	MUD CREEK - UNNAMED TRIBUTARY	IMPAIRED BIOTIC COMMUNITIES
LOWER WABASH RIVER	51201111504	SULLIVAN	INB11F4_T1003A	MUD CREEK - UNNAMED TRIBUTARY	NUTRIENTS
LOWER WABASH RIVER	51201111504	SULLIVAN	INB11F4_T1003B	MUD CREEK - UNNAMED TRIBUTARY	IMPAIRED BIOTIC COMMUNITIES
LOWER WABASH RIVER	51201111504	SULLIVAN	INB11F4_T1003B	MUD CREEK - UNNAMED TRIBUTARY	NUTRIENTS
LOWER WABASH RIVER	51201111505	SULLIVAN	INB11F5_01	BUSSERON CREEK	DISSOLVED OXYGEN
LOWER WABASH RIVER	51201111505	SULLIVAN	INB11F5_01	BUSSERON CREEK	IMPAIRED BIOTIC COMMUNITIES
LOWER WABASH RIVER	51201111505	SULLIVAN	INB11F5_01	BUSSERON CREEK	TOTAL MERCURY (FISH TISSUE)
LOWER WABASH RIVER	51201111505	SULLIVAN	INB11F5_T1002	KETTLE CREEK	DISSOLVED OXYGEN

BASIN	HYDROLOGIC UNIT CODE	COUNTY	ASSESSMENT UNIT ID	ASSESSMENT UNIT NAME	CAUSE OF IMPAIRMENT
LOWER WABASH RIVER	51201111505	SULLIVAN	INB11F5_T1003	SULPHUR CREEK	IMPAIRED BIOTIC COMMUNITIES
LOWER WABASH RIVER	51201111505	SULLIVAN	INB11F5_T1003	SULPHUR CREEK	NUTRIENTS
LOWER WABASH RIVER	51201111505	SULLIVAN	INB11F5_T1003	SULPHUR CREEK	РН
LOWER WABASH RIVER	51201111505	SULLIVAN	INB11F5_T1003	SULPHUR CREEK	NICKEL (DISSOLVED)
LOWER WABASH RIVER	51201111505	SULLIVAN	INB11F5_T1003	SULPHUR CREEK	COPPER (DISSOLVED)
LOWER WABASH RIVER	51201111505	SULLIVAN	INB11F5_T1003	SULPHUR CREEK	ZINC (DISSOLVED)
LOWER WABASH RIVER	51201111505	SULLIVAN	INB11F5_T1005	SULPHUR CREEK	PH
LOWER WABASH RIVER	51201111505	SULLIVAN	INB11F5_T1005	SULPHUR CREEK	NUTRIENTS
LOWER WABASH RIVER	51201111505	SULLIVAN	INB11F5_T1005	SULPHUR CREEK	IMPAIRED BIOTIC COMMUNITIES
LOWER WABASH RIVER	51201111505	SULLIVAN	INB11F5_T1005	SULPHUR CREEK	CADMIUM (DISSOLVED)
LOWER WABASH RIVER	51201111505	SULLIVAN	INB11F5_T1005	SULPHUR CREEK	ZINC (DISSOLVED)
LOWER WABASH RIVER	51201111506	SULLIVAN	INB11F6_01	BUSSERON CREEK	IMPAIRED BIOTIC COMMUNITIES
LOWER WABASH RIVER	51201111506	SULLIVAN	INB11F6_02	KETTLE CREEK	DISSOLVED OXYGEN
LOWER WABASH RIVER	51201111506	SULLIVAN	INB11F6_T1001	KETTLE CREEK	IMPAIRED BIOTIC COMMUNITIES
LOWER WABASH RIVER	51201111506	SULLIVAN	INB11F6_T1001	KETTLE CREEK	NUTRIENTS
LOWER WABASH RIVER	51201111507	SULLIVAN	INB11F7_01	BUTTERMILK CREEK	IMPAIRED BIOTIC COMMUNITIES
LOWER WABASH RIVER	51201111508	SULLIVAN	INB11F8_01	BUSSERON CREEK	IMPAIRED BIOTIC COMMUNITIES
LOWER WABASH RIVER	51201111509	SULLIVAN	INB11F9_01	BUSSERON CREEK	IMPAIRED BIOTIC COMMUNITIES
LOWER WABASH RIVER	51201111509	SULLIVAN	INB11F9_T1001	ROBBINS BRANCH	NUTRIENTS
LOWER WABASH RIVER	51201111509	SULLIVAN	INB11F9_T1001	ROBBINS BRANCH	IMPAIRED BIOTIC COMMUNITIES
LOWER WABASH RIVER	51201111509	SULLIVAN	INB11F9_T1003	BUCK CREEK	IMPAIRED BIOTIC COMMUNITIES
LOWER WABASH RIVER	51201111509	SULLIVAN	INB11F9_T1003	BUCK CREEK	NUTRIENTS
LOWER WABASH RIVER	51201111509	SULLIVAN	INB11F9_T1004	BUCK CREEK - UNNAMED TRIBUTARY	IMPAIRED BIOTIC COMMUNITIES
LOWER WABASH RIVER	51201111509	SULLIVAN	INB11F9_T1004	BUCK CREEK - UNNAMED TRIBUTARY	NUTRIENTS
LOWER WABASH RIVER	51201111512	SULLIVAN	INB11FC_01	BUSSERON CREEK	IMPAIRED BIOTIC COMMUNITIES
LOWER WABASH RIVER	51201111602	SULLIVAN	INB11G2_05	WABASH RIVER	PCBS (FISH TISSUE)

BASIN	HYDROLOGIC UNIT CODE	COUNTY	ASSESSMENT UNIT ID	ASSESSMENT UNIT NAME	CAUSE OF IMPAIRMENT
LOWER WABASH RIVER	51201111502	SULLIVAN	INB11G3_05	BUSSERON CREEK, WEST FORK	E. COLI
LOWER WABASH RIVER	51201111502	SULLIVAN	INB11G3_06	BUSSERON CREEK, WEST FORK	E. COLI
LOWER WABASH RIVER	51201111603	SULLIVAN	INB11G3_07	WABASH RIVER	NUTRIENTS
LOWER WABASH RIVER	51201111603	SULLIVAN	INB11G3_07	WABASH RIVER	PCBS (FISH TISSUE)
LOWER WABASH RIVER	51201111701	KNOX	INB11H1_01	WABASH RIVER	PCBS (FISH TISSUE)
LOWER WABASH RIVER	51201111703	KNOX	INB11H3_01	WABASH RIVER	PCBS (FISH TISSUE)
LOWER WABASH RIVER	51201111801	SULLIVAN	INB11J1_01	MARIA CREEK	IMPAIRED BIOTIC COMMUNITIES
LOWER WABASH RIVER	51201111801	KNOX	INB11J1_01	MARIA CREEK	E. COLI
LOWER WABASH RIVER	51201111801	KNOX	INB11J1_01A	MARIA CREEK	E. COLI
LOWER WABASH RIVER	51201111801	SULLIVAN	INB11J1_T1001	MARIA CREEK	IMPAIRED BIOTIC COMMUNITIES
LOWER WABASH RIVER	51201111801	SULLIVAN	INB11J1_T1001	MARIA CREEK	E. COLI
LOWER WABASH RIVER	51201111801	SULLIVAN	INB11J1_T1001	MARIA CREEK	DISSOLVED OXYGEN
LOWER WABASH RIVER	51201111801	SULLIVAN	INB11J1_T1002	MARIA CREEK - UNNAMED TRIBUTARY	E. COLI
LOWER WABASH RIVER	51201111801	SULLIVAN	INB11J1_T1003	MARIA CREEK - UNNAMED TRIBUTARY	E. COLI
LOWER WABASH RIVER	51201111801	KNOX	INB11J1_T1004	MARIA CREEK - UNNAMED TRIBUTARY	E. COLI
LOWER WABASH RIVER	51201111801	KNOX	INB11J1_T1005	MARIA CREEK - UNNAMED TRIBUTARY	E. COLI
LOWER WABASH RIVER	51201111802	KNOX	INB11J2_01	MARIA CREEK	E. COLI
LOWER WABASH RIVER	51201111901	KNOX	INB11K1_03	WABASH RIVER	PCBS (FISH TISSUE)
LOWER WABASH RIVER	51201111902	KNOX	INB11K2_01	SNAPP CREEK	IMPAIRED BIOTIC COMMUNITIES
LOWER WABASH RIVER	51201111902	KNOX	INB11K2_T1001	SNAPP CREEK	IMPAIRED BIOTIC COMMUNITIES
LOWER WABASH RIVER	51201111902	KNOX	INB11K2_T1001	SNAPP CREEK	E. COLI
LOWER WABASH RIVER	51201111902	KNOX	INB11K2_T1001	SNAPP CREEK	DISSOLVED OXYGEN
LOWER WABASH RIVER	51201111902	KNOX	INB11K2_T1002	KELSO CREEK	IMPAIRED BIOTIC COMMUNITIES
LOWER WABASH RIVER	51201111903	KNOX	INB11K3_01	WABASH RIVER	PCBS (FISH TISSUE)
LOWER WABASH RIVER	51201111903	KNOX	INB11K3_01	WABASH RIVER	IMPAIRED BIOTIC COMMUNITIES
LOWER WABASH RIVER	51201111903	KNOX	INB11K3_01	WABASH RIVER	NUTRIENTS

BASIN	HYDROLOGIC UNIT CODE	COUNTY	ASSESSMENT UNIT ID	ASSESSMENT UNIT NAME	CAUSE OF IMPAIRMENT
LOWER WABASH RIVER	5120111150020	SULLIVAN	INB11P1028_00	TURTLE CREEK RESERVOIR	PCBS (FISH TISSUE)
LOWER WABASH RIVER	51201130201	KNOX	INB1321_01	WABASH RIVER	PCBS (FISH TISSUE)
LOWER WABASH RIVER	51201130202	KNOX	INB1322_03	SWAN POND DITCH	E. COLI
LOWER WABASH RIVER	51201130202	KNOX	INB1322_03	SWAN POND DITCH	IMPAIRED BIOTIC COMMUNITIES
LOWER WABASH RIVER	51201130204	KNOX	INB1324_01	WABASH RIVER	PCBS (FISH TISSUE)
LOWER WABASH RIVER	51201130206	KNOX	INB1326_01	WABASH RIVER	PCBS (FISH TISSUE)
LOWER WABASH RIVER	51201130301	GIBSON	INB1331_01	BROWN DITCH	IMPAIRED BIOTIC COMMUNITIES
LOWER WABASH RIVER	51201130301	GIBSON	INB1331_01	BROWN DITCH	E. COLI
LOWER WABASH RIVER	51201130301	GIBSON	INB1331_T1003	BROWN DITCH - UNNAMED TRIBUTARY	E. COLI
LOWER WABASH RIVER	51201130301	GIBSON	INB1331_T1003	BROWN DITCH - UNNAMED TRIBUTARY	IMPAIRED BIOTIC COMMUNITIES
LOWER WABASH RIVER	51201130304	GIBSON	INB1334_01	WABASH RIVER	PCBS (FISH TISSUE)
LOWER WABASH RIVER	51201130305	GIBSON	INB1335_03	WABASH RIVER	PCBS (FISH TISSUE)
LOWER WABASH RIVER	51201130501	GIBSON	INB1351_01	HIGGINBOTHAM DITCH	IMPAIRED BIOTIC COMMUNITIES
LOWER WABASH RIVER	51201130501	GIBSON	INB1351_01	HIGGINBOTHAM DITCH	E. COLI
LOWER WABASH RIVER	51201130501	GIBSON	INB1351_T1001	SKELTON BRANCH	IMPAIRED BIOTIC COMMUNITIES
LOWER WABASH RIVER	51201130501	GIBSON	INB1351_T1001	SKELTON BRANCH	E. COLI
LOWER WABASH RIVER	51201130501	GIBSON	INB1351_T1002	HIGGINBOTHAM DITCH	E. COLI
LOWER WABASH RIVER	51201130501	GIBSON	INB1351_T1002	HIGGINBOTHAM DITCH	IMPAIRED BIOTIC COMMUNITIES
LOWER WABASH RIVER	51201130501	GIBSON	INB1351_T1003	JOHNSON DRAIN	IMPAIRED BIOTIC COMMUNITIES
LOWER WABASH RIVER	51201130501	GIBSON	INB1351_T1003	JOHNSON DRAIN	E. COLI
LOWER WABASH RIVER	51201130503	POSEY	INB1353_T1002	BLACK RIVER, SOUTHEAST TRIBUTARY	E. COLI
LOWER WABASH RIVER	51201130503	POSEY	INB1353_T1002	BLACK RIVER, SOUTHEAST TRIBUTARY	IMPAIRED BIOTIC COMMUNITIES
LOWER WABASH RIVER	51201130601	GIBSON	INB1361_01	WABASH RIVER	PCBS (FISH TISSUE)
LOWER WABASH RIVER	51201130602	POSEY	INB1362_01	WABASH RIVER	PCBS (FISH TISSUE)
LOWER WABASH RIVER	51201130603	POSEY	INB1363_02	WABASH RIVER	PCBS (FISH TISSUE)
LOWER WABASH RIVER	51201130703	POSEY	INB1373_T1009	CLEAR CREEK	E. COLI

BASIN	HYDROLOGIC UNIT CODE	COUNTY	ASSESSMENT UNIT ID	ASSESSMENT UNIT NAME	CAUSE OF IMPAIRMENT
LOWER WABASH RIVER	51201130706	VANDERBURGH	INB1376_01	LITTLE CREEK	E. COLI
LOWER WABASH RIVER	51201130706	VANDERBURGH	INB1376_01	LITTLE CREEK	IMPAIRED BIOTIC COMMUNITIES
LOWER WABASH RIVER	51201130706	VANDERBURGH	INB1376_T1001	LITTLE CREEK - UNNAMED TRIBUTARY	E. COLI
LOWER WABASH RIVER	51201130706	VANDERBURGH	INB1376_T1002	LITTLE CREEK - UNNAMED TRIBUTARY	E. COLI
LOWER WABASH RIVER	51201130706	VANDERBURGH	INB1376_T1003	LITTLE CREEK - UNNAMED TRIBUTARY	E. COLI
LOWER WABASH RIVER	51201130706	POSEY	INB1376_T1004	WOLF CREEK	IMPAIRED BIOTIC COMMUNITIES
LOWER WABASH RIVER	51201130707	POSEY	INB1377_01	LITTLE CREEK	PH
LOWER WABASH RIVER	51201130707	POSEY	INB1377_01	LITTLE CREEK	NUTRIENTS
LOWER WABASH RIVER	51201130707	POSEY	INB1377_T1003	LITTLE CREEK - UNNAMED TRIBUTARY	PH
LOWER WABASH RIVER	51201130707	POSEY	INB1377_T1003	LITTLE CREEK - UNNAMED TRIBUTARY	NUTRIENTS
LOWER WABASH RIVER	51201130709	POSEY	INB1379_01	BIG CREEK	IMPAIRED BIOTIC COMMUNITIES
LOWER WABASH RIVER	51201130709	POSEY	INB1379_T1007	ALEXANDER CREEK	IMPAIRED BIOTIC COMMUNITIES
LOWER WABASH RIVER	51201130709	POSEY	INB1379_T1009	LARGE DRAIN	IMPAIRED BIOTIC COMMUNITIES
LOWER WABASH RIVER	51201130709	POSEY	INB1379_T1011	WABASH RIVER - UNNAMED TRIBUTARY	IMPAIRED BIOTIC COMMUNITIES
LOWER WABASH RIVER	51201130801	POSEY	INB1381_01	WABASH RIVER	PCBS (FISH TISSUE)
LOWER WABASH RIVER	51201130803	POSEY	INB1383_01	WABASH RIVER	PCBS (FISH TISSUE)
LOWER WABASH RIVER	51201130803	POSEY	INB1383_T1005	HAWTHORNE CREEK	E. COLI
LOWER WABASH RIVER	51201130804	POSEY	INB1384_01	WABASH RIVER	PCBS (FISH TISSUE)
LOWER WABASH RIVER	51201130805	POSEY	INB1385_01	WABASH RIVER	PCBS (FISH TISSUE)
LOWER WABASH RIVER	51201130901	POSEY	INB1391_01	WABASH RIVER	PCBS (FISH TISSUE)
LOWER WABASH RIVER	51201130902	POSEY	INB1392_01	WABASH RIVER	PCBS (FISH TISSUE)
LOWER WABASH RIVER	51201130902	POSEY	INB1392_01	WABASH RIVER	IMPAIRED BIOTIC COMMUNITIES
LOWER WABASH RIVER	51201130903	POSEY	INB1393_01	WABASH RIVER	PCBS (FISH TISSUE)
LOWER WABASH RIVER	51201130903	POSEY	INB1394_01	WABASH RIVER	PCBS (FISH TISSUE)
GREAT LAKES	40400010102	LAPORTE	INC0112G_G1092	LAKE MICHIGAN SHORELINE-LAPORTE	PCBS (FISH TISSUE)
GREAT LAKES	40400010102	LAPORTE	INC0112G_G1092	LAKE MICHIGAN SHORELINE-LAPORTE	TOTAL MERCURY (FISH TISSUE)
GREAT LAKES	40400010104	LAPORTE	INC0114_T1006	DINGLER LAKE INLET	E. COLI

BASIN	HYDROLOGIC UNIT CODE	COUNTY	ASSESSMENT UNIT ID	ASSESSMENT UNIT NAME	CAUSE OF IMPAIRMENT
GREAT LAKES	40400010105	LAPORTE	INC0115_01	TRAIL CREEK	PCBS (FISH TISSUE)
GREAT LAKES	40400010105	LAPORTE	INC0115_01	TRAIL CREEK	TOTAL MERCURY (FISH TISSUE)
GREAT LAKES	40400010204	LAPORTE	INC0124_T1001	SPRING CREEK - UNNAMED TRIBUTARY	E. COLI
GREAT LAKES	40400010204	LAPORTE	INC0124_T1001A	SPRING CREEK - UNNAMED TRIBUTARY	E. COLI
GREAT LAKES	40400010204	LAPORTE	INC0124_T1001B	SPRING CREEK - UNNAMED TRIBUTARY	E. COLI
GREAT LAKES	40400010204	LAPORTE	INC0124_T1001B1	SPRING CREEK - UNNAMED TRIBUTARY	E. COLI
GREAT LAKES	40400010204	LAPORTE	INC0124_T1001B2	SPRING CREEK - UNNAMED TRIBUTARY	E. COLI
GREAT LAKES	40400010204	LA PORTE	INC0124_T1002	SPRING CREEK - UNNAMED TRIBUTARY	IMPAIRED BIOTIC COMMUNITIES
GREAT LAKES	40400010204	LAPORTE	INC0124_T1002A	SPRING CREEK - UNNAMED TRIBUTARY	E. COLI
GREAT LAKES	40400010204	LAPORTE	INC0124_T1002B	SPRING CREEK - UNNAMED TRIBUTARY	E. COLI
GREAT LAKES	40400010204	LAPORTE	INC0124_T1003	SPRING CREEK - UNNAMED TRIBUTARY	E. COLI
GREAT LAKES	40400010205	LAPORTE	INC0125_02A	GALENA RIVER - UNNAMED TRIBUTARY	E. COLI
GREAT LAKES	40400010205	LAPORTE	INC0125_02B	GALENA RIVER - UNNAMED TRIBUTARY	E. COLI
GREAT LAKES	40400010205	LAPORTE	INC0125_02B1	GALENA RIVER - UNNAMED TRIBUTARY	E. COLI
GREAT LAKES	40400010205	LAPORTE	INC0125_02C	GALENA RIVER - UNNAMED TRIBUTARY	E. COLI
GREAT LAKES	40400010205	LAPORTE	INC0125_02D	GALENA RIVER - UNNAMED TRIBUTARY	E. COLI
GREAT LAKES	40400010205	LAPORTE	INC0125_02E	GALENA RIVER - UNNAMED TRIBUTARY	E. COLI
GREAT LAKES	40400010205	LAPORTE	INC0125_T1001A	GALENA RIVER - UNNAMED TRIBUTARY	E. COLI
GREAT LAKES	40400010205	LAPORTE	INC0125_T1001A1	GALENA RIVER - UNNAMED TRIBUTARY	E. COLI
GREAT LAKES	40400010205	LAPORTE	INC0125_T1001A2	GALENA RIVER - UNNAMED TRIBUTARY	E. COLI
GREAT LAKES	40400010205	LAPORTE	INC0125_T1001B	GALENA RIVER - UNNAMED TRIBUTARY	E. COLI
GREAT LAKES	40400010205	LAPORTE	INC0125_T1002A	GALENA RIVER - UNNAMED TRIBUTARY	E. COLI
GREAT LAKES	40400010205	LAPORTE	INC0125_T1002A1	GALENA RIVER - UNNAMED TRIBUTARY	E. COLI
GREAT LAKES	40400010205	LAPORTE	INC0125_T1002B	GALENA RIVER - UNNAMED TRIBUTARY	E. COLI
GREAT LAKES	40400010205	LAPORTE	INC0125_T1002C	GALENA RIVER - UNNAMED TRIBUTARY	E. COLI
GREAT LAKES	40400010205	LAPORTE	INC0125_T1003	GALENA RIVER - UNNAMED TRIBUTARY	E. COLI
GREAT LAKES	40400010205	LAPORTE	INC0125_T1004	GALENA RIVER - UNNAMED TRIBUTARY	E. COLI
GREAT LAKES	40400010205	LAPORTE	INC0125_T1005	WARRICK DITCH	E. COLI
GREAT LAKES	40400010205	LAPORTE	INC0125_T1007	GALENA RIVER - UNNAMED TRIBUTARY	E. COLI

BASIN	HYDROLOGIC UNIT CODE	COUNTY	ASSESSMENT UNIT ID	ASSESSMENT UNIT NAME	CAUSE OF IMPAIRMENT
GREAT LAKES	40400010205	LAPORTE	INC0125_T1008	GALENA RIVER - UNNAMED TRIBUTARY	E. COLI
GREAT LAKES	40400010205	LAPORTE	INC0125_T1008C	GALENA RIVER - UNNAMED TRIBUTARY	E. COLI
GREAT LAKES	40400010205	LAPORTE	INC0125_T1009	GALENA RIVER - UNNAMED TRIBUTARY	E. COLI
GREAT LAKES	40400010205	LAPORTE	INC0125_T1010	GALENA RIVER - UNNAMED TRIBUTARY	E. COLI
GREAT LAKES	40400010301	PORTER	INC0131_T1001	SALT CREEK - UNNAMED TRIBUTARY	E. COLI
GREAT LAKES	40400010301	PORTER	INC0131_T1002	SALT CREEK - UNNAMED TRIBUTARY	E. COLI
GREAT LAKES	40400010302	PORTER	INC0132_T1007	BEAUTY CREEK	E. COLI
GREAT LAKES	40400010302	PORTER	INC0132_T1008	SALT CREEK - UNNAMED TRIBUTARY	E. COLI
GREAT LAKES	40400010302	PORTER	INC0132_T1008	SALT CREEK - UNNAMED TRIBUTARY	IMPAIRED BIOTIC COMMUNITIES
GREAT LAKES	40400010303	PORTER	INC0133_T1031	SALT CREEK	IMPAIRED BIOTIC COMMUNITIES
GREAT LAKES	40400010401	LAPORTE	INC0141_01	LITTLE CALUMET RIVER, EAST ARM	DISSOLVED OXYGEN
GREAT LAKES	40400010401	LAPORTE	INC0141_01	LITTLE CALUMET RIVER, EAST ARM	IMPAIRED BIOTIC COMMUNITIES
GREAT LAKES	40400010401	LAPORTE	INC0141_T1001	LITTLE CALUMET RIVER, EAST ARM - UNNAMED TRIBUTARY	DISSOLVED OXYGEN
GREAT LAKES	40400010401	PORTER	INC0141_T1002	LITTLE CALUMET RIVER, EAST ARM - UNNAMED TRIBUTARY	IMPAIRED BIOTIC COMMUNITIES
GREAT LAKES	40400010401	LAPORTE	INC0141_T1003	REYNOLDS CREEK	IMPAIRED BIOTIC COMMUNITIES
GREAT LAKES	40400010401	LAPORTE	INC0141_T1004	LITTLE CALUMET RIVER, EAST ARM - UNNAMED TRIBUTARY	E. COLI
GREAT LAKES	40400010401	LAPORTE	INC0141_T1004	LITTLE CALUMET RIVER, EAST ARM - UNNAMED TRIBUTARY	IMPAIRED BIOTIC COMMUNITIES
GREAT LAKES	40400010303	PORTER	INC0142_01	LITTLE CALUMET RIVER, EAST ARM	IMPAIRED BIOTIC COMMUNITIES
GREAT LAKES	40400010303	PORTER	INC0142_01	LITTLE CALUMET RIVER, EAST ARM	DISSOLVED OXYGEN
GREAT LAKES	40400010303	PORTER	INC0142_01	LITTLE CALUMET RIVER, EAST ARM	NUTRIENTS
GREAT LAKES	40400010303	PORTER	INC0142_T1001	LITTLE CALUMET RIVER, EAST ARM - UNNAMED TRIBUTARY	DISSOLVED OXYGEN
GREAT LAKES	40400010303	PORTER	INC0142_T1001	LITTLE CALUMET RIVER, EAST ARM - UNNAMED TRIBUTARY	IMPAIRED BIOTIC COMMUNITIES
GREAT LAKES	40400010303	PORTER	INC0142_T1001	LITTLE CALUMET RIVER, EAST ARM - UNNAMED TRIBUTARY	NUTRIENTS
GREAT LAKES	40400010303	PORTER	INC0142_T1001	LITTLE CALUMET RIVER, EAST ARM - UNNAMED TRIBUTARY	E. COLI
GREAT LAKES	40400010303	PORTER	INC0142_T1002	LITTLE CALUMET RIVER, EAST ARM - UNNAMED TRIBUTARY	E. COLI
GREAT LAKES	40400010303	PORTER	INC0142_T1002	LITTLE CALUMET RIVER, EAST ARM - UNNAMED TRIBUTARY	IMPAIRED BIOTIC COMMUNITIES
GREAT LAKES	40400010402	PORTER	INC0142_T1003	LITTLE CALUMET RIVER, EAST ARM - UNNAMED TRIBUTARY	E. COLI
GREAT LAKES	40400010402	PORTER	INC0142_T1003	LITTLE CALUMET RIVER, EAST ARM - UNNAMED TRIBUTARY	IMPAIRED BIOTIC COMMUNITIES

BASIN	HYDROLOGIC UNIT CODE	COUNTY	ASSESSMENT UNIT ID	ASSESSMENT UNIT NAME	CAUSE OF IMPAIRMENT
GREAT LAKES	40400010402	PORTER	INC0142_T1004	LITTLE CALUMET RIVER, EAST ARM - UNNAMED TRIBUTARY	IMPAIRED BIOTIC COMMUNITIES
GREAT LAKES	40400010402	PORTER	INC0142_T1004	LITTLE CALUMET RIVER, EAST ARM - UNNAMED TRIBUTARY	NUTRIENTS
GREAT LAKES	40400010402	PORTER	INC0142_T1004	LITTLE CALUMET RIVER, EAST ARM - UNNAMED TRIBUTARY	DISSOLVED OXYGEN
GREAT LAKES	40400010402	PORTER	INC0142_T1004	LITTLE CALUMET RIVER, EAST ARM - UNNAMED TRIBUTARY	E. COLI
GREAT LAKES	40400010403	PORTER	INC0143_04	LITTLE CALUMET RIVER, EAST ARM	PCBS (FISH TISSUE)
GREAT LAKES	40400010403	PORTER	INC0143_04	LITTLE CALUMET RIVER, EAST ARM	IMPAIRED BIOTIC COMMUNITIES
GREAT LAKES	40400010403	PORTER	INC0143_T1002	WILLOW CREEK (UPSTREAM F CHRISMAN DITCH)	DISSOLVED OXYGEN
GREAT LAKES	40400010403	PORTER	INC0143_T1005	LITTLE CALUMET RIVER, EAST ARM - UNNAMED TRIBUTARY	IMPAIRED BIOTIC COMMUNITIES
GREAT LAKES	40400010403	PORTER	INC0143_T1005	LITTLE CALUMET RIVER, EAST ARM - UNNAMED TRIBUTARY	NUTRIENTS
GREAT LAKES	40400010403	PORTER	INC0143_T1005	LITTLE CALUMET RIVER, EAST ARM - UNNAMED TRIBUTARY	DISSOLVED OXYGEN
GREAT LAKES	40400010403	PORTER	INC0143_T1005	LITTLE CALUMET RIVER, EAST ARM - UNNAMED TRIBUTARY	CHLORIDE
GREAT LAKES	40400010403	PORTER	INC0143_T1005	LITTLE CALUMET RIVER, EAST ARM - UNNAMED TRIBUTARY	E. COLI
GREAT LAKES	40400010403	PORTER	INC0143_T1006	COFFEE CREEK	DISSOLVED OXYGEN
GREAT LAKES	40400010403	PORTER	INC0143_T1006	COFFEE CREEK	IMPAIRED BIOTIC COMMUNITIES
GREAT LAKES	40400010403	PORTER	INC0143_T1006	COFFEE CREEK	E. COLI
GREAT LAKES	40400010403	PORTER	INC0143_T1007	COFFEE CREEK - UNNAMED TRIBUTARY	NUTRIENTS
GREAT LAKES	40400010403	PORTER	INC0143_T1007	COFFEE CREEK - UNNAMED TRIBUTARY	DISSOLVED OXYGEN
GREAT LAKES	40400010403	PORTER	INC0143_T1007	COFFEE CREEK - UNNAMED TRIBUTARY	IMPAIRED BIOTIC COMMUNITIES
GREAT LAKES	40400010403	PORTER	INC0143_T1008	PETERSON DITCH	DISSOLVED OXYGEN
GREAT LAKES	40400010403	PORTER	INC0143_T1008	PETERSON DITCH	E. COLI
GREAT LAKES	40400010403	PORTER	INC0143_T1008	PETERSON DITCH	IMPAIRED BIOTIC COMMUNITIES
GREAT LAKES	40400010508	LAKE	INC0158_T1005	LITTLE CALUMET RIVER	PCBS (FISH TISSUE)
GREAT LAKES	40400010509	PORTER	INC0159_01	LITTLE CALUMET RIVER	PCBS (FISH TISSUE)
GREAT LAKES	40400010509	PORTER	INC0159_02	LITTLE CALUMET RIVER	PCBS (FISH TISSUE)
GREAT LAKES	40400010509	PORTER	INC0159_T1001	WILLOW CREEK	DISSOLVED OXYGEN
GREAT LAKES	40400010509	PORTER	INC0159_T1001	WILLOW CREEK	PCBS (FISH TISSUE)
GREAT LAKES	40400010601	PORTER	INC0161_01	BROWN DITCH	E. COLI

BASIN	HYDROLOGIC UNIT CODE	COUNTY	ASSESSMENT UNIT ID	ASSESSMENT UNIT NAME	CAUSE OF IMPAIRMENT
GREAT LAKES	40400010601	PORTER	INC0161_02	BROWN DITCH	E. COLI
GREAT LAKES	40400010601	LAPORTE	INC0161_T1001	KINTZELE DITCH	E. COLI
GREAT LAKES	40400010602	PORTER	INC0162_03	DUNES CREEK	E. COLI
GREAT LAKES	40400010602	PORTER	INC0162_03	DUNES CREEK	IMPAIRED BIOTIC COMMUNITIES
GREAT LAKES	40400010603	LAKE	INC0163_T1001	INDIANA HARBOR CANAL	PCBS (FISH TISSUE)
GREAT LAKES	40400010603	LAKE	INC0163_T1001	INDIANA HARBOR CANAL	IMPAIRED BIOTIC COMMUNITIES
GREAT LAKES	40400010603	LAKE	INC0163_T1001	INDIANA HARBOR CANAL	OIL AND GREASE
GREAT LAKES	40400010603	LAKE	INC0163_T1001	INDIANA HARBOR CANAL	E. COLI
GREAT LAKES	40400010603	LAKE	INC0163_T1002	MICHIGAN, LAKE - UNNAMED TRIBUTARY	IMPAIRED BIOTIC COMMUNITIES
GREAT LAKES	40400010603	LAKE	INC0163G_G1074	MICHIGAN, LAKE	TOTAL MERCURY (FISH TISSUE)
GREAT LAKES	40400010603	LAKE	INC0163G_G1074	MICHIGAN, LAKE	PCBS (FISH TISSUE)
GREAT LAKES	40400010603	LAKE	INC0163G_G1075	MICHIGAN, LAKE	PCBS (FISH TISSUE)
GREAT LAKES	40400010603	LAKE	INC0163G_G1075	MICHIGAN, LAKE	TOTAL MERCURY (FISH TISSUE)
GREAT LAKES	40400010603	LAKE	INC0163G_G1078	MICHIGAN, LAKE	PCBS (FISH TISSUE)
GREAT LAKES	40400010603	LAKE	INC0163G_G1078	MICHIGAN, LAKE (SHORELINE)	FREE CYANIDE
GREAT LAKES	40400010603	LAKE	INC0163G_G1078	MICHIGAN, LAKE	TOTAL MERCURY (FISH TISSUE)
GREAT LAKES	40400010602	PORTER	INC0163G_G1093	MICHIGAN, LAKE	PCBS (FISH TISSUE)
GREAT LAKES	40400010602	PORTER	INC0163G_G1093	MICHIGAN, LAKE	TOTAL MERCURY (FISH TISSUE)
GREAT LAKES	4040001020020	LAKE	INC01P1002_00	MARQUETTE PARK LAGOONS (WEST)	PCBS (FISH TISSUE)
GREAT LAKES	4040001020010	LAKE	INC01P1019_00	WOLF LAKE	PHOSPHORUS
GREAT LAKES	4040001020020	LAKE	INC01P1083_00	MARQUETTE PARK LAGOONS (EAST)	PCBS (FISH TISSUE)
OHIO RIVER TRIBUTARIES	51402010102	PERRY	INE0112_T1007	NEGLIE CREEK - UNNAMED TRIBUTARY	IMPAIRED BIOTIC COMMUNITIES
OHIO RIVER TRIBUTARIES	51402010102	PERRY	INE0112_T1007	NEGLIE CREEK - UNNAMED TRIBUTARY	DISSOLVED OXYGEN
OHIO RIVER TRIBUTARIES	51402010103	PERRY	INE0113_01	DEER CREEK	DISSOLVED OXYGEN
OHIO RIVER TRIBUTARIES	51402010103	PERRY	INE0113_02	DEER CREEK	DISSOLVED OXYGEN
OHIO RIVER TRIBUTARIES	51402010301	PERRY	INE0131_T1003	TIGE CREEK (UPSTREAM OF I-64)	IMPAIRED BIOTIC COMMUNITIES
OHIO RIVER TRIBUTARIES	51402010301	PERRY	INE0131_T1008	WINDING BRANCH (DOWNSTREAM OF CELINA LAKE)	IMPAIRED BIOTIC COMMUNITIES

BASIN	HYDROLOGIC UNIT CODE	COUNTY	ASSESSMENT UNIT ID	ASSESSMENT UNIT NAME	CAUSE OF IMPAIRMENT
OHIO RIVER TRIBUTARIES	51402010302	PERRY	INE0132_T1004A	LITTLE SULPHUR CREEK	IMPAIRED BIOTIC COMMUNITIES
OHIO RIVER TRIBUTARIES	51402010302	PERRY	INE0132_T1007A	WHEATLEY CREEK	IMPAIRED BIOTIC COMMUNITIES
OHIO RIVER TRIBUTARIES	51402010303	PERRY	INE0133_01	MIDDLE FORK ANDERSON RIVER	DISSOLVED OXYGEN
OHIO RIVER TRIBUTARIES	51402010303	PERRY	INE0133_01	MIDDLE FORK ANDERSON RIVER	E. COLI
OHIO RIVER TRIBUTARIES	51402010303	PERRY	INE0133_02	MIDDLE FORK ANDERSON RIVER	DISSOLVED OXYGEN
OHIO RIVER TRIBUTARIES	51402010303	PERRY	INE0133_02	MIDDLE FORK ANDERSON RIVER	E. COLI
OHIO RIVER TRIBUTARIES	51402010303	PERRY	INE0133_03	MIDDLE FORK ANDERSON RIVER	DISSOLVED OXYGEN
OHIO RIVER TRIBUTARIES	51402010303	PERRY	INE0133_03	MIDDLE FORK ANDERSON RIVER	E. COLI
OHIO RIVER TRIBUTARIES	51402010303	PERRY	INE0133_04	MIDDLE FORK ANDERSON RIVER	DISSOLVED OXYGEN
OHIO RIVER TRIBUTARIES	51402010303	PERRY	INE0133_04	MIDDLE FORK ANDERSON RIVER	E. COLI
OHIO RIVER TRIBUTARIES	51402010304	PERRY	INE0134_01	MIDDLE FORK ANDERSON CREEK	IMPAIRED BIOTIC COMMUNITIES
OHIO RIVER TRIBUTARIES	51402010304	PERRY	INE0134_03	MIDDLE FORK ANDERSON RIVER	IMPAIRED BIOTIC COMMUNITIES
OHIO RIVER TRIBUTARIES	51402010304	PERRY	INE0134_T1001A	THEIS CREEK	IMPAIRED BIOTIC COMMUNITIES
OHIO RIVER TRIBUTARIES	51402010304	PERRY	INE0134_T1007	KRAUS CREEK	IMPAIRED BIOTIC COMMUNITIES
OHIO RIVER TRIBUTARIES	51402010401	CRAWFORD	INE0141_01	ANDERSON RIVER	IMPAIRED BIOTIC COMMUNITIES
OHIO RIVER TRIBUTARIES	51402010401	DUBOIS	INE0141_02	ANDERSON RIVER	IMPAIRED BIOTIC COMMUNITIES
OHIO RIVER TRIBUTARIES	51402010401	CRAWFORD	INE0141_T1001	MITCHELL CREEK	IMPAIRED BIOTIC COMMUNITIES
OHIO RIVER TRIBUTARIES	51402010402	DUBOIS	INE0142_01	HURRICANE CREEK	DISSOLVED OXYGEN
OHIO RIVER TRIBUTARIES	51402010402	DUBOIS	INE0142_01	HURRICANE CREEK	IMPAIRED BIOTIC COMMUNITIES
OHIO RIVER TRIBUTARIES	51402010402	DUBOIS	INE0142_01	HURRICANE CREEK	E. COLI
OHIO RIVER TRIBUTARIES	51402010402	PERRY	INE0142_02	HURRICANE CREEK	DISSOLVED OXYGEN
OHIO RIVER TRIBUTARIES	51402010402	PERRY	INE0142_02	HURRICANE CREEK	E. COLI
OHIO RIVER TRIBUTARIES	51402010402	PERRY	INE0142_02	HURRICANE CREEK	IMPAIRED BIOTIC COMMUNITIES
OHIO RIVER TRIBUTARIES	51402010402	PERRY	INE0142_03	HURRICANE CREEK	E. COLI
OHIO RIVER TRIBUTARIES	51402010402	PERRY	INE0142_03	HURRICANE CREEK	DISSOLVED OXYGEN
OHIO RIVER TRIBUTARIES	51402010402	PERRY	INE0142_03	HURRICANE CREEK	IMPAIRED BIOTIC COMMUNITIES

BASIN	HYDROLOGIC UNIT CODE	COUNTY	ASSESSMENT UNIT ID	ASSESSMENT UNIT NAME	CAUSE OF IMPAIRMENT
OHIO RIVER TRIBUTARIES	51402010403	PERRY	INE0143_T1008	ROCKHOUSE BRANCH	IMPAIRED BIOTIC COMMUNITIES
OHIO RIVER TRIBUTARIES	51402010404	PERRY	INE0144_T1007	CROOKS HOLLOW CREEK	IMPAIRED BIOTIC COMMUNITIES
OHIO RIVER TRIBUTARIES	51402010404	PERRY	INE0144_T1008	CROOKS HOLLOW CREEK	IMPAIRED BIOTIC COMMUNITIES
OHIO RIVER TRIBUTARIES	51402010404	SPENCER	INE0144_T1011	SWINGING CREEK - UNNAMED TRIBUTARY (MEINARD HOLLOW)	IMPAIRED BIOTIC COMMUNITIES
OHIO RIVER TRIBUTARIES	51402010404	PERRY	INE0144_T1015	LANMAN RUN	IMPAIRED BIOTIC COMMUNITIES
OHIO RIVER TRIBUTARIES	51402010405	PERRY	INE0145_01	ANDERSON RIVER	E. COLI
OHIO RIVER TRIBUTARIES	51402010405	PERRY	INE0145_01	ANDERSON RIVER	DISSOLVED OXYGEN
OHIO RIVER TRIBUTARIES	51402010404	SPENCER	INE0145_02	ANDERSON RIVER	IMPAIRED BIOTIC COMMUNITIES
OHIO RIVER TRIBUTARIES	51402010405	SPENCER	INE0145_02	ANDERSON RIVER	E. COLI
OHIO RIVER TRIBUTARIES	51402010405	SPENCER	INE0145_02	ANDERSON RIVER	DISSOLVED OXYGEN
OHIO RIVER TRIBUTARIES	51402010405	SPENCER	INE0145_03	ANDERSON RIVER	E. COLI
OHIO RIVER TRIBUTARIES	51402010405	SPENCER	INE0145_03	ANDERSON RIVER	DISSOLVED OXYGEN
OHIO RIVER TRIBUTARIES	51402010405	PERRY	INE0145_04	ANDERSON RIVER	IMPAIRED BIOTIC COMMUNITIES
OHIO RIVER TRIBUTARIES	51402010405	PERRY	INE0145_04	ANDERSON RIVER	E. COLI
OHIO RIVER TRIBUTARIES	51402010405	PERRY	INE0145_04	ANDERSON RIVER	DISSOLVED OXYGEN
OHIO RIVER TRIBUTARIES	51402010405	SPENCER	INE0145_05	ANDERSON RIVER	TOTAL MERCURY (FISH TISSUE)
OHIO RIVER TRIBUTARIES	51402010405	SPENCER	INE0145_06	ANDERSON RIVER	IMPAIRED BIOTIC COMMUNITIES
OHIO RIVER TRIBUTARIES	51402010405	SPENCER	INE0145_06	ANDERSON RIVER	TOTAL MERCURY (FISH TISSUE)
OHIO RIVER TRIBUTARIES	51402010405	SPENCER	INE0145_06	ANDERSON RIVER	PCBS (FISH TISSUE)
OHIO RIVER TRIBUTARIES	51402010405	SPENCER	INE0145_07	ANDERSON RIVER	PCBS (FISH TISSUE)
OHIO RIVER TRIBUTARIES	51402010405	SPENCER	INE0145_07	ANDERSON RIVER	TOTAL MERCURY (FISH TISSUE)
OHIO RIVER TRIBUTARIES	51402010405	SPENCER	INE0145_07	ANDERSON RIVER	IMPAIRED BIOTIC COMMUNITIES
OHIO RIVER TRIBUTARIES	51402010405	SPENCER	INE0145_T1001	ANDERSON RIVER	IMPAIRED BIOTIC COMMUNITIES
OHIO RIVER TRIBUTARIES	51402010501	SPENCER	INE0151_02	CROOKED CREEK	CHLORIDE
OHIO RIVER TRIBUTARIES	51402010501	SPENCER	INE0151_02	CROOKED CREEK	DISSOLVED OXYGEN
OHIO RIVER TRIBUTARIES	51402010501	SPENCER	INE0151_02	CROOKED CREEK	E. COLI

BASIN	HYDROLOGIC UNIT CODE	COUNTY	ASSESSMENT UNIT ID	ASSESSMENT UNIT NAME	CAUSE OF IMPAIRMENT
OHIO RIVER TRIBUTARIES	51402010501	SPENCER	INE0151_03	CROOKED CREEK	E. COLI
OHIO RIVER TRIBUTARIES	51402010501	SPENCER	INE0151_04	CROOKED CREEK	E. COLI
OHIO RIVER TRIBUTARIES	51402010503	SPENCER	INE0153_01	CROOKED CREEK	DISSOLVED OXYGEN
OHIO RIVER TRIBUTARIES	51402010503	SPENCER	INE0153_01	CROOKED CREEK	E. COLI
OHIO RIVER TRIBUTARIES	51402010503	SPENCER	INE0153_02	CROOKED CREEK	DISSOLVED OXYGEN
OHIO RIVER TRIBUTARIES	51402010503	SPENCER	INE0153_02	CROOKED CREEK	E. COLI
OHIO RIVER TRIBUTARIES	51402010503	SPENCER	INE0153_03	CROOKED CREEK	DISSOLVED OXYGEN
OHIO RIVER TRIBUTARIES	51402010503	SPENCER	INE0153_03	CROOKED CREEK	E. COLI
OHIO RIVER TRIBUTARIES	51402010503	SPENCER	INE0153_04	CROOKED CREEK	E. COLI
OHIO RIVER TRIBUTARIES	51402010503	SPENCER	INE0153_04	CROOKED CREEK	DISSOLVED OXYGEN
OHIO RIVER TRIBUTARIES	51402010503	SPENCER	INE0153_05	CROOKED CREEK	E. COLI
OHIO RIVER TRIBUTARIES	51402010503	SPENCER	INE0153_05	CROOKED CREEK	DISSOLVED OXYGEN
OHIO RIVER TRIBUTARIES	51402010503	SPENCER	INE0153_06	CROOKED CREEK	E. COLI
OHIO RIVER TRIBUTARIES	51402010503	SPENCER	INE0153_06	CROOKED CREEK	DISSOLVED OXYGEN
OHIO RIVER TRIBUTARIES	51402010503	SPENCER	INE0153_07	CROOKED CREEK	E. COLI
OHIO RIVER TRIBUTARIES	51402010503	SPENCER	INE0153_07	CROOKED CREEK	DISSOLVED OXYGEN
OHIO RIVER TRIBUTARIES	51402010503	SPENCER	INE0153_08	CROOKED CREEK	E. COLI
OHIO RIVER TRIBUTARIES	51402010503	SPENCER	INE0153_08	CROOKED CREEK	DISSOLVED OXYGEN
OHIO RIVER TRIBUTARIES	51402010503	SPENCER	INE0153_09	CROOKED CREEK	DISSOLVED OXYGEN
OHIO RIVER TRIBUTARIES	51402010503	SPENCER	INE0153_09	CROOKED CREEK	E. COLI
OHIO RIVER TRIBUTARIES	51402010503	SPENCER	INE0153_10	CROOKED CREEK	DISSOLVED OXYGEN
OHIO RIVER TRIBUTARIES	51402010503	SPENCER	INE0153_10	CROOKED CREEK	E. COLI
OHIO RIVER TRIBUTARIES	51402010503	SPENCER	INE0153_T1016	CROOKED CREEK - UNNAMED TRIBUTARY	IMPAIRED BIOTIC COMMUNITIES
OHIO RIVER TRIBUTARIES	51402010503	SPENCER	INE0153_T1017	CROOKED CREEK - UNNAMED TRIBUTARY	IMPAIRED BIOTIC COMMUNITIES
OHIO RIVER TRIBUTARIES	51402010503	SPENCER	INE0153_T1021	CROOKED CREEK - UNNAMED TRIBUTARY	E. COLI
OHIO RIVER TRIBUTARIES	51402010503	SPENCER	INE0153_T1021	CROOKED CREEK - UNNAMED TRIBUTARY	DISSOLVED OXYGEN

BASIN	HYDROLOGIC UNIT CODE	COUNTY	ASSESSMENT UNIT ID	ASSESSMENT UNIT NAME	CAUSE OF IMPAIRMENT
OHIO RIVER TRIBUTARIES	51402010703	SPENCER	INE0173_08	LITTLE SANDY CREEK	IMPAIRED BIOTIC COMMUNITIES
OHIO RIVER TRIBUTARIES	51402010703	SPENCER	INE0173_08	LITTLE SANDY CREEK	DISSOLVED OXYGEN
OHIO RIVER TRIBUTARIES	51402010703	SPENCER	INE0173_09	LITTLE SANDY CREEK	DISSOLVED OXYGEN
OHIO RIVER TRIBUTARIES	51402010703	SPENCER	INE0173_09	LITTLE SANDY CREEK	IMPAIRED BIOTIC COMMUNITIES
OHIO RIVER TRIBUTARIES	51402010703	SPENCER	INE0173_10	LITTLE SANDY CREEK	DISSOLVED OXYGEN
OHIO RIVER TRIBUTARIES	51402010703	SPENCER	INE0173_10	LITTLE SANDY CREEK	IMPAIRED BIOTIC COMMUNITIES
OHIO RIVER TRIBUTARIES	51402010703	SPENCER	INE0173_11	LITTLE SANDY CREEK	IMPAIRED BIOTIC COMMUNITIES
OHIO RIVER TRIBUTARIES	51402010703	SPENCER	INE0173_11	LITTLE SANDY CREEK	DISSOLVED OXYGEN
OHIO RIVER TRIBUTARIES	51402010703	SPENCER	INE0173_12	LITTLE SANDY CREEK	DISSOLVED OXYGEN
OHIO RIVER TRIBUTARIES	51402010703	SPENCER	INE0173_12	LITTLE SANDY CREEK	IMPAIRED BIOTIC COMMUNITIES
OHIO RIVER TRIBUTARIES	51402010703	SPENCER	INE0173_13	LITTLE SANDY CREEK	IMPAIRED BIOTIC COMMUNITIES
OHIO RIVER TRIBUTARIES	51402010703	SPENCER	INE0173_13	LITTLE SANDY CREEK	DISSOLVED OXYGEN
OHIO RIVER TRIBUTARIES	5140201070040	PERRY	INE0174_T1003A	ROCK RUN	IMPAIRED BIOTIC COMMUNITIES
OHIO RIVER TRIBUTARIES	5140201070070	SPENCER	INE0177_T1001A	NEST RUN	IMPAIRED BIOTIC COMMUNITIES
OHIO RIVER TRIBUTARIES	51402010801	SPENCER	INE0181_01	HONEY CREEK	E. COLI
OHIO RIVER TRIBUTARIES	51402010801	SPENCER	INE0181_02	HONEY CREEK	IMPAIRED BIOTIC COMMUNITIES
OHIO RIVER TRIBUTARIES	51402010801	SPENCER	INE0181_02	HONEY CREEK	DISSOLVED OXYGEN
OHIO RIVER TRIBUTARIES	51402010801	SPENCER	INE0181_T1001	HONEY CREEK - UNNAMED TRIBUTARY	E. COLI
OHIO RIVER TRIBUTARIES	51402010801	SPENCER	INE0181_T1002	HONEY CREEK - UNNAMED TRIBUTARY	E. COLI
OHIO RIVER TRIBUTARIES	51402010801	SPENCER	INE0181_T1003	HONEY CREEK - UNNAMED TRIBUTARY	E. COLI
OHIO RIVER TRIBUTARIES	51402010901	DUBOIS	INE0191_01	NORTH FORK LITTLE PIGEON CREEK	IMPAIRED BIOTIC COMMUNITIES
OHIO RIVER TRIBUTARIES	51402010901	DUBOIS	INE0191_02	NORTH FORK LITTLE PIGEON CREEK	IMPAIRED BIOTIC COMMUNITIES
OHIO RIVER TRIBUTARIES	51402010901	DUBOIS	INE0191_03	NORTH FORK LITTLE PIGEON CREEK	IMPAIRED BIOTIC COMMUNITIES
OHIO RIVER TRIBUTARIES	51402010901	DUBOIS	INE0191_T1002	NORTH FORK LITTLE PIGEON CREEK - UNNAMED TRIBUTARY	IMPAIRED BIOTIC COMMUNITIES
OHIO RIVER TRIBUTARIES	51402010905	WARRICK	INE0195_01	LITTLE PIGEON CREEK	DISSOLVED OXYGEN
OHIO RIVER TRIBUTARIES	51402010905	WARRICK	INE0195_01	LITTLE PIGEON CREEK	IMPAIRED BIOTIC COMMUNITIES

BASIN	HYDROLOGIC UNIT CODE	COUNTY	ASSESSMENT UNIT ID	ASSESSMENT UNIT NAME	CAUSE OF IMPAIRMENT
OHIO RIVER TRIBUTARIES	51402010905	WARRICK	INE0195_02	LITTLE PIGEON CREEK	IMPAIRED BIOTIC COMMUNITIES
OHIO RIVER TRIBUTARIES	51402010905	WARRICK	INE0195_02	LITTLE PIGEON CREEK	DISSOLVED OXYGEN
OHIO RIVER TRIBUTARIES	51402010905	WARRICK	INE0195_02	LITTLE PIGEON CREEK	E. COLI
OHIO RIVER TRIBUTARIES	51402010908	SPENCER	INE0198_01	LITTLE PIGEON CREEK	E. COLI
OHIO RIVER TRIBUTARIES	51402010908	SPENCER	INE0198_01	LITTLE PIGEON CREEK	DISSOLVED OXYGEN
OHIO RIVER TRIBUTARIES	51402010908	SPENCER	INE0198_01	LITTLE PIGEON CREEK	IMPAIRED BIOTIC COMMUNITIES
OHIO RIVER TRIBUTARIES	51402010908	WARRICK	INE0198_02	LITTLE PIGEON CREEK	IMPAIRED BIOTIC COMMUNITIES
OHIO RIVER TRIBUTARIES	51402010908	WARRICK	INE0198_02	LITTLE PIGEON CREEK	E. COLI
OHIO RIVER TRIBUTARIES	51402010908	WARRICK	INE0198_02	LITTLE PIGEON CREEK	DISSOLVED OXYGEN
OHIO RIVER TRIBUTARIES	51402010908	WARRICK	INE0198_03	LITTLE PIGEON CREEK	DISSOLVED OXYGEN
OHIO RIVER TRIBUTARIES	51402010908	WARRICK	INE0198_03	LITTLE PIGEON CREEK	E. COLI
OHIO RIVER TRIBUTARIES	51402010908	WARRICK	INE0198_03	LITTLE PIGEON CREEK	IMPAIRED BIOTIC COMMUNITIES
OHIO RIVER TRIBUTARIES	51402010908	WARRICK	INE0198_04	LITTLE PIGEON CREEK	DISSOLVED OXYGEN
OHIO RIVER TRIBUTARIES	51402010908	WARRICK	INE0198_04	LITTLE PIGEON CREEK	IMPAIRED BIOTIC COMMUNITIES
OHIO RIVER TRIBUTARIES	51402010908	WARRICK	INE0198_04	LITTLE PIGEON CREEK	E. COLI
OHIO RIVER TRIBUTARIES	51402010908	WARRICK	INE0198_05	LITTLE PIGEON CREEK	E. COLI
OHIO RIVER TRIBUTARIES	51402010908	WARRICK	INE0198_05	LITTLE PIGEON CREEK	DISSOLVED OXYGEN
OHIO RIVER TRIBUTARIES	51402010908	SPENCER	INE0198_06	LITTLE PIGEON CREEK	DISSOLVED OXYGEN
OHIO RIVER TRIBUTARIES	51402010908	SPENCER	INE0198_06	LITTLE PIGEON CREEK	E. COLI
OHIO RIVER TRIBUTARIES	51402010908	SPENCER	INE0198_T1018	EAST FORK LITTLE PIGEON CREEK	DISSOLVED OXYGEN
OHIO RIVER TRIBUTARIES	51402010908	SPENCER	INE0198_T1018	EAST FORK LITTLE PIGEON CREEK	NUTRIENTS
OHIO RIVER TRIBUTARIES	51402010908	SPENCER	INE0198_T1022	EAST FORK LITTLE PIGEON RIVER - UNNAMED TRIBUTARY	DISSOLVED OXYGEN
OHIO RIVER TRIBUTARIES	51402010908	SPENCER	INE0198_T1022	EAST FORK LITTLE PIGEON RIVER - UNNAMED TRIBUTARY	NUTRIENTS
OHIO RIVER TRIBUTARIES	51402010908	SPENCER	INE0198_T1023	EAST FORK LITTLE PIGEON RIVER - UNNAMED TRIBUTARY	NUTRIENTS
OHIO RIVER TRIBUTARIES	51402010908	SPENCER	INE0198_T1023	EAST FORK LITTLE PIGEON RIVER - UNNAMED TRIBUTARY	DISSOLVED OXYGEN
OHIO RIVER TRIBUTARIES	51402011003	WARRICK	INE01A3_01	LITTLE PIGEON CREEK	E. COLI

BASIN	HYDROLOGIC UNIT CODE	COUNTY	ASSESSMENT UNIT ID	ASSESSMENT UNIT NAME	CAUSE OF IMPAIRMENT
OHIO RIVER TRIBUTARIES	51402011003	WARRICK	INE01A3_02	LITTLE PIGEON CREEK	E. COLI
OHIO RIVER TRIBUTARIES	51402011003	WARRICK	INE01A3_03	LITTLE PIGEON CREEK	E. COLI
OHIO RIVER TRIBUTARIES	51402011003	WARRICK	INE01A3_05	LITLLE PIGEON CREEK	E. COLI
OHIO RIVER TRIBUTARIES	51402011003	SPENCER	INE01A3_06	LITTLE PIGEON CREEK	E. COLI
OHIO RIVER TRIBUTARIES	51402011003	SPENCER	INE01A3_07	LITTLE PIGEON CREEK	E. COLI
OHIO RIVER TRIBUTARIES	51402011004	SPENCER	INE01A4_01	LITTLE PIGEON CREEK	IMPAIRED BIOTIC COMMUNITIES
OHIO RIVER TRIBUTARIES	51402011004	WARRICK	INE01A4_02	LITTLE PIGEON CREEK	IMPAIRED BIOTIC COMMUNITIES
OHIO RIVER TRIBUTARIES	51402011004	SPENCER	INE01A4_03	LITTLE PIGEON CREEK	IMPAIRED BIOTIC COMMUNITIES
OHIO RIVER TRIBUTARIES	51402011004	SPENCER	INE01A4_T1041	HOOPPOLE DITCH - UNNAMED TRIBUTARY	DISSOLVED OXYGEN
OHIO RIVER TRIBUTARIES	51402011004	SPENCER	INE01A4_T1041	HOOPPOLE DITCH - UNNAMED TRIBUTARY	IMPAIRED BIOTIC COMMUNITIES
OHIO RIVER TRIBUTARIES	51402011006	SPENCER	INE01A6_01	LITTLE PIGEON CREEK	DISSOLVED OXYGEN
OHIO RIVER TRIBUTARIES	51402011006	SPENCER	INE01A6_01	LITTLE PIGEON CREEK	PCBS (FISH TISSUE)
OHIO RIVER TRIBUTARIES	51402011006	WARRICK	INE01A6_02	LITTLE PIGEON CREEK	PCBS (FISH TISSUE)
OHIO RIVER TRIBUTARIES	51402011006	WARRICK	INE01A6_02	LITTLE PIGEON CREEK	NUTRIENTS
OHIO RIVER TRIBUTARIES	51402011006	WARRICK	INE01A6_02	LITTLE PIGEON CREEK	E. COLI
OHIO RIVER TRIBUTARIES	51402011006	WARRICK	INE01A6_03	LITTLE PIGEON CREEK	PCBS (FISH TISSUE)
OHIO RIVER TRIBUTARIES	51402011006	WARRICK	INE01A6_03	LITTLE PIGEON CREEK	E. COLI
OHIO RIVER TRIBUTARIES	51402011006	WARRICK	INE01A6_03	LITTLE PIGEON CREEK	NUTRIENTS
OHIO RIVER TRIBUTARIES	51402011006	WARRICK	INE01A6_04	LITTLE PIGEON CREEK	PCBS (FISH TISSUE)
OHIO RIVER TRIBUTARIES	51402011006	WARRICK	INE01A6_04	LITTLE PIGEON CREEK	E. COLI
OHIO RIVER TRIBUTARIES	51402011101	WARRICK	INE01B1_03	CYPRESS CREEK	E. COLI
OHIO RIVER TRIBUTARIES	51402011101	WARRICK	INE01B1_04	CYPRESS CREEK	E. COLI
OHIO RIVER TRIBUTARIES	51402011101	WARRICK	INE01B1_05	CYPRESS CREEK	E. COLI
OHIO RIVER TRIBUTARIES	51402011101	WARRICK	INE01B1_06	CYPRESS CREEK	E. COLI
OHIO RIVER TRIBUTARIES	51402011101	WARRICK	INE01B1_07	CYPRESS CREEK	E. COLI
OHIO RIVER TRIBUTARIES	51402011101	WARRICK	INE01B1_08	CYPRESS CREEK	E. COLI

BASIN	HYDROLOGIC UNIT CODE	COUNTY	ASSESSMENT UNIT ID	ASSESSMENT UNIT NAME	CAUSE OF IMPAIRMENT
OHIO RIVER TRIBUTARIES	51402011102	WARRICK	INE01B2_01	CYPRESS CREEK	PESTICIDES
OHIO RIVER TRIBUTARIES	51402011102	WARRICK	INE01B2_01	CYPRESS CREEK	E. COLI
OHIO RIVER TRIBUTARIES	51402011102	WARRICK	INE01B2_02	CYPRESS CREEK	E. COLI
OHIO RIVER TRIBUTARIES	51402011102	WARRICK	INE01B2_02	CYPRESS CREEK	PESTICIDES
OHIO RIVER TRIBUTARIES	51402011102	WARRICK	INE01B2_03	CYPRESS CREEK	PESTICIDES
OHIO RIVER TRIBUTARIES	51402011102	WARRICK	INE01B2_03	CYPRESS CREEK	E. COLI
OHIO RIVER TRIBUTARIES	5140201140110	WARRICK	INE01EB_T1051	UNNAMED TRIB BARREN FORK	AMMONIA
OHIO RIVER TRIBUTARIES	5140201140110	WARRICK	INE01EB_T1051	UNNAMED TRIB BARREN FORK	PH
OHIO RIVER TRIBUTARIES	5140201140040	DUBOIS	INE01P1021_00	HOLLAND LAKE 1	TASTE AND ODOR
OHIO RIVER TRIBUTARIES	5140201140040	DUBOIS	INE01P1021_00	HOLLAND LAKE 1	ALGAE
OHIO RIVER TRIBUTARIES	5140201140040	DUBOIS	INE01P1054_00	HOLLAND LAKE 2	TASTE AND ODOR
OHIO RIVER TRIBUTARIES	5140201140040	DUBOIS	INE01P1054_00	HOLLAND LAKE 2	ALGAE
OHIO RIVER TRIBUTARIES	51402020101	GIBSON	INE0211_02	HURRICANE CREEK	PH
OHIO RIVER TRIBUTARIES	51402020101	GIBSON	INE0211_T1002	HURRICANE CREEK - UNNAMED TRIBUTARY	E. COLI
OHIO RIVER TRIBUTARIES	51402020104	GIBSON	INE0214_01	PIGEON CREEK	E. COLI
OHIO RIVER TRIBUTARIES	51402020104	GIBSON	INE0214_T1001	PIGEON CREEK - UNNAMED TRIBUTARY	E. COLI
OHIO RIVER TRIBUTARIES	51402020104	GIBSON	INE0214_T1002	PIGEON CREEK - UNNAMED TRIBUTARY	IMPAIRED BIOTIC COMMUNITIES
OHIO RIVER TRIBUTARIES	51402020104	GIBSON	INE0214_T1002	PIGEON CREEK - UNNAMED TRIBUTARY	E. COLI
OHIO RIVER TRIBUTARIES	51402020104	GIBSON	INE0214_T1002	PIGEON CREEK - UNNAMED TRIBUTARY	DISSOLVED OXYGEN
OHIO RIVER TRIBUTARIES	51402020104	GIBSON	INE0214_T1002	PIGEON CREEK - UNNAMED TRIBUTARY	NUTRIENTS
OHIO RIVER TRIBUTARIES	51402020106	GIBSON	INE0216_01	PIGEON CREEK	IMPAIRED BIOTIC COMMUNITIES
OHIO RIVER TRIBUTARIES	51402020106	GIBSON	INE0216_02	WABASH AND ERIE CANAL	E. COLI
OHIO RIVER TRIBUTARIES	51402020106	GIBSON	INE0216_T1002	SNAKE RUN	E. COLI
OHIO RIVER TRIBUTARIES	51402020106	GIBSON	INE0216_T1004	PIGEON CREEK - UNNAMED TRIBUTARY	E. COLI
OHIO RIVER TRIBUTARIES	51402020106	GIBSON	INE0216_T1005	PIGEON CREEK - UNNAMED TRIBUTARY	E. COLI
OHIO RIVER TRIBUTARIES	51402020106	GIBSON	INE0216_T1006	PIGEON CREEK - UNNAMED TRIBUTARY	E. COLI

BASIN	HYDROLOGIC UNIT CODE	COUNTY	ASSESSMENT UNIT ID	ASSESSMENT UNIT NAME	CAUSE OF IMPAIRMENT
OHIO RIVER TRIBUTARIES	51402020107	GIBSON	INE0217_03	PIGEON CREEK	E. COLI
OHIO RIVER TRIBUTARIES	51402020107	GIBSON	INE0217_04	WABASH AND ERIE CANAL	E. COLI
OHIO RIVER TRIBUTARIES	51402020107	GIBSON	INE0217_05	PIGEON CREEK - UNNAMED TRIBUTARY	E. COLI
OHIO RIVER TRIBUTARIES	51402020107	GIBSON	INE0217_T1003	SMITH FORK - UNNAMED TRIBUTARY	E. COLI
OHIO RIVER TRIBUTARIES	51402020107	GIBSON	INE0217_T1004	SMITH FORK - UNNAMED TRIBUTARY	E. COLI
OHIO RIVER TRIBUTARIES	51402020202	WARRICK	INE0222_01	BIG CREEK	E. COLI
OHIO RIVER TRIBUTARIES	51402020202	GIBSON	INE0222_T1003	BIG CREEK - UNNAMED TRIBUTARY	E. COLI
OHIO RIVER TRIBUTARIES	51402020202	WARRICK	INE0222_T1004	BIG CREEK - UNNAMED TRIBUTARY	E. COLI
OHIO RIVER TRIBUTARIES	51402020202	WARRICK	INE0222_T1005	BIG CREEK - UNNAMED TRIBUTARY	E. COLI
OHIO RIVER TRIBUTARIES	51402020203	GIBSON	INE0223_T1003	PIGEON CREEK - UNNAMED TRIBUTARY	E. COLI
OHIO RIVER TRIBUTARIES	51402020203	WARRICK	INE0223_T1004	PIGEON CREEK - UNNAMED TRIBUTARY	E. COLI
OHIO RIVER TRIBUTARIES	51402020203	WARRICK	INE0223_T1007	CLEAR BRANCH	E. COLI
OHIO RIVER TRIBUTARIES	51402020203	WARRICK	INE0223_T1008	PIGEON CREEK - UNNAMED TRIBUTARY	E. COLI
OHIO RIVER TRIBUTARIES	51402020203	WARRICK	INE0223_T1009	PIGEON CREEK - UNNAMED TRIBUTARY	E. COLI
OHIO RIVER TRIBUTARIES	51402020203	WARRICK	INE0223_T1010	SQUAW CREEK	E. COLI
OHIO RIVER TRIBUTARIES	51402020204	WARRICK	INE0224_01	PIGEON CREEK	IMPAIRED BIOTIC COMMUNITIES
OHIO RIVER TRIBUTARIES	51402020204	WARRICK	INE0224_01	PIGEON CREEK	DISSOLVED OXYGEN
OHIO RIVER TRIBUTARIES	51402020204	WARRICK	INE0224_01	PIGEON CREEK	NUTRIENTS
OHIO RIVER TRIBUTARIES	51402020204	WARRICK	INE0224_T1001	PIGEON CREEK - UNNAMED TRIBUTARY	E. COLI
OHIO RIVER TRIBUTARIES	51402020204	WARRICK	INE0224_T1008	PIGEON CREEK - UNNAMED TRIBUTARY	E. COLI
OHIO RIVER TRIBUTARIES	51402020301	WARRICK	INE0231_01	BLUEGRASS CREEK	E. COLI
OHIO RIVER TRIBUTARIES	51402020301	VANDERBURGH	INE0231_02	BLUEGRASS CREEK - UNNAMED TRIBUTARY	DISSOLVED OXYGEN
OHIO RIVER TRIBUTARIES	51402020301	VANDERBURGH	INE0231_02	BLUEGRASS CREEK - UNNAMED TRIBUTARY	IMPAIRED BIOTIC COMMUNITIES
OHIO RIVER TRIBUTARIES	51402020305	VANDERBURGH	INE0235_T1002	LOCUST CREEK - UNNAMED TRIBUTARY	E. COLI
OHIO RIVER TRIBUTARIES	51402020306	VANDERBURGH	INE0236_01	PIGEON CREEK	NUTRIENTS
OHIO RIVER TRIBUTARIES	51402020306	VANDERBURGH	INE0236_01	PIGEON CREEK	DISSOLVED OXYGEN

BASIN	HYDROLOGIC UNIT CODE	COUNTY	ASSESSMENT UNIT ID	ASSESSMENT UNIT NAME	CAUSE OF IMPAIRMENT
OHIO RIVER TRIBUTARIES	51402020306	VANDERBURGH	INE0236_02	PIGEON CREEK	PCBS (FISH TISSUE)
OHIO RIVER TRIBUTARIES	51402020401	VANDERBURGH	INE0241_02	CARPENTIER CREEK	E. COLI
OHIO RIVER TRIBUTARIES	5140202040120	VANDERBURGH	INE024C_T1004	PIGEON CREEK	PCBS (FISH TISSUE)
OHIO RIVER TRIBUTARIES	51402020601	VANDERBURGH	INE0261_01	BAYOU CREEK	DISSOLVED OXYGEN
OHIO RIVER TRIBUTARIES	51402020601	VANDERBURGH	INE0261_T1004	CYPRESS DALE DITCH	DISSOLVED OXYGEN
OHIO RIVER TRIBUTARIES	51402020601	VANDERBURGH	INE0261_T1005	EDMOND DITCH	DISSOLVED OXYGEN
OHIO RIVER TRIBUTARIES	51402020603	POSEY	INE0263_T1003	PERSIMMON POND DITCH	E. COLI
OHIO RIVER TRIBUTARIES	51402020604	POSEY	INE0264_T1001	MCFADDEN DITCH - UNNAMED TRIBUTARY	E. COLI
OHIO RIVER TRIBUTARIES	5140202070080	POSEY	INE02P1017_00	HOVEY LAKE	PCBS (FISH TISSUE)
GREAT MIAMI RIVER	50800011004	RANDOLPH	ING01A4_01	GREENVILLE CREEK	DISSOLVED OXYGEN
GREAT MIAMI RIVER	50800011004	RANDOLPH	ING01A4_01	GREENVILLE CREEK	E. COLI
GREAT MIAMI RIVER	50800011004	RANDOLPH	ING01A4_01	GREENVILLE CREEK	NUTRIENTS
GREAT MIAMI RIVER	50800011004	RANDOLPH	ING01A4_T1001	MORMAN DITCH	E. COLI
GREAT MIAMI RIVER	50800011004	RANDOLPH	ING01A4_T1001	MORMAN DITCH	NUTRIENTS
GREAT MIAMI RIVER	50800011004	RANDOLPH	ING01A4_T1001	MORMAN DITCH	DISSOLVED OXYGEN
GREAT MIAMI RIVER	50800011004	RANDOLPH	ING01A4_T1002	SPARTANBURG CREEK	E. COLI
GREAT MIAMI RIVER	50800011004	RANDOLPH	ING01A4_T1002	SPARTANBURG CREEK	DISSOLVED OXYGEN
GREAT MIAMI RIVER	50800011004	RANDOLPH	ING01A4_T1002	SPARTANBURG CREEK	NUTRIENTS
GREAT MIAMI RIVER	50800011004	RANDOLPH	ING01A4_T1004	HARSHMAN DITCH	DISSOLVED OXYGEN
GREAT MIAMI RIVER	50800011004	RANDOLPH	ING01A4_T1004	HARSHMAN DITCH	E. COLI
GREAT MIAMI RIVER	50800011004	RANDOLPH	ING01A4_T1004	HARSHMAN DITCH	NUTRIENTS
GREAT MIAMI RIVER	50800011004	RANDOLPH	ING01A4_T1005	ELSON DITCH	E. COLI
GREAT MIAMI RIVER	50800011004	RANDOLPH	ING01A4_T1005	ELSON DITCH	NUTRIENTS
GREAT MIAMI RIVER	50800011004	RANDOLPH	ING01A4_T1005	ELSON DITCH	DISSOLVED OXYGEN
GREAT MIAMI RIVER	50800020602	UNION	ING0262_01	LITTLE FOUR MILE CREEK	DISSOLVED OXYGEN
GREAT MIAMI RIVER	50800020602	UNION	ING0262_01	LITTLE FOUR MILE CREEK	E. COLI
GREAT MIAMI RIVER	50800020602	UNION	ING0262_01	LITTLE FOUR MILE CREEK	NUTRIENTS
GREAT MIAMI RIVER	50800020602	WAYNE	ING0262_01A	LITTLE FOUR MILE CREEK	NUTRIENTS

BASIN	HYDROLOGIC UNIT CODE	COUNTY	ASSESSMENT UNIT ID	ASSESSMENT UNIT NAME	CAUSE OF IMPAIRMENT
GREAT MIAMI RIVER	50800020602	WAYNE	ING0262_01A	LITTLE FOUR MILE CREEK	E. COLI
GREAT MIAMI RIVER	50800020602	WAYNE	ING0262_01A	LITTLE FOUR MILE CREEK	DISSOLVED OXYGEN
GREAT MIAMI RIVER	50800020602	UNION	ING0262_02	LITTLE FOUR MILE CREEK	DISSOLVED OXYGEN
GREAT MIAMI RIVER	50800020602	UNION	ING0262_02	LITTLE FOUR MILE CREEK	E. COLI
GREAT MIAMI RIVER	50800020602	UNION	ING0262_02	LITTLE FOUR MILE CREEK	NUTRIENTS
GREAT MIAMI RIVER	50800020602	UNION	ING0262_03	LITTLE FOUR MILE CREEK	NUTRIENTS
GREAT MIAMI RIVER	50800020602	UNION	ING0262_03	LITTLE FOUR MILE CREEK	DISSOLVED OXYGEN
GREAT MIAMI RIVER	50800020602	UNION	ING0262_03	LITTLE FOUR MILE CREEK	E. COLI
GREAT MIAMI RIVER	50800020602	UNION	ING0262_T1002	CHURCH CREEK	E. COLI
GREAT MIAMI RIVER	50800020602	UNION	ING0262_T1002	CHURCH CREEK	DISSOLVED OXYGEN
GREAT MIAMI RIVER	50800020602	UNION	ING0262_T1002	CHURCH CREEK	NUTRIENTS
GREAT MIAMI RIVER	50800020602	UNION	ING0262_T1003	FLEISCH RUN	NUTRIENTS
GREAT MIAMI RIVER	50800020602	UNION	ING0262_T1003	FLEISCH RUN	DISSOLVED OXYGEN
GREAT MIAMI RIVER	50800020602	UNION	ING0262_T1003	FLEISCH RUN	E. COLI
GREAT MIAMI RIVER	50800020802	UNION	ING0282_01	INDIAN CREEK	NUTRIENTS
GREAT MIAMI RIVER	50800020802	UNION	ING0282_01	INDIAN CREEK	DISSOLVED OXYGEN
GREAT MIAMI RIVER	50800020802	UNION	ING0282_01	INDIAN CREEK	E. COLI
GREAT MIAMI RIVER	50800020802	UNION	ING0282_02	INDIAN CREEK	DISSOLVED OXYGEN
GREAT MIAMI RIVER	50800020802	UNION	ING0282_02	INDIAN CREEK	E. COLI
GREAT MIAMI RIVER	50800020802	UNION	ING0282_02	INDIAN CREEK	NUTRIENTS
GREAT MIAMI RIVER	50800020802	UNION	ING0282_T1001	WEST FORK FOUR MILE RUN	DISSOLVED OXYGEN
GREAT MIAMI RIVER	50800020802	UNION	ING0282_T1001	WEST FORK FOUR MILE RUN	E. COLI
GREAT MIAMI RIVER	50800020802	UNION	ING0282_T1001	WEST FORK FOUR MILE RUN	NUTRIENTS
GREAT MIAMI RIVER	50800020802	UNION	ING0282_T1002	INDIAN CREEK - UNNAMED TRIBUTARY	E. COLI
GREAT MIAMI RIVER	50800020802	UNION	ING0282_T1002	INDIAN CREEK - UNNAMED TRIBUTARY	NUTRIENTS
GREAT MIAMI RIVER	50800020802	UNION	ING0282_T1002	INDIAN CREEK - UNNAMED TRIBUTARY	DISSOLVED OXYGEN
GREAT MIAMI RIVER	50800020802	UNION	ING0282_T1003	CHARLOTTESVILLE CREEK	E. COLI
GREAT MIAMI RIVER	50800020802	UNION	ING0282_T1003	CHARLOTTESVILLE CREEK	NUTRIENTS
GREAT MIAMI RIVER	50800020802	UNION	ING0282_T1003	CHARLOTTESVILLE CREEK	DISSOLVED OXYGEN

BASIN	HYDROLOGIC UNIT CODE	COUNTY	ASSESSMENT UNIT ID	ASSESSMENT UNIT NAME	CAUSE OF IMPAIRMENT
GREAT MIAMI RIVER	50800020802	FRANKLIN	ING0282_T1004	BRANDYWINE CREEK	DISSOLVED OXYGEN
GREAT MIAMI RIVER	50800020802	FRANKLIN	ING0282_T1004	BRANDYWINE CREEK	E. COLI
GREAT MIAMI RIVER	50800020802	FRANKLIN	ING0282_T1004	BRANDYWINE CREEK	NUTRIENTS
GREAT MIAMI RIVER	50800030101	WAYNE	ING0311_01	MORGAN CREEK	E. COLI
GREAT MIAMI RIVER	50800030101	WAYNE	ING0311_T1002	WEST BROOK	E. COLI
GREAT MIAMI RIVER	50800030102	WAYNE	ING0312_01	MARTINDALE CREEK	E. COLI
GREAT MIAMI RIVER	50800030102	WAYNE	ING0312_T1007	PRICE CREEK	E. COLI
GREAT MIAMI RIVER	50800030103	HENRY	ING0313_T1007	WHITE BRANCH	E. COLI
GREAT MIAMI RIVER	50800030106	HENRY	ING0316_01	SUMMONS CREEK	E. COLI
GREAT MIAMI RIVER	50800030107	WAYNE	ING0317_01	MARTINDALE CREEK	E. COLI
GREAT MIAMI RIVER	50800030107	WAYNE	ING0317_T1001	OSER CREEK	E. COLI
GREAT MIAMI RIVER	50800030107	WAYNE	ING0317_T1002	BEARD RUN	E. COLI
GREAT MIAMI RIVER	50800030108	WAYNE	ING0318_01	WHITEWATER RIVER	PCBS (FISH TISSUE)
GREAT MIAMI RIVER	50800030108	WAYNE	ING0318_02	WHITEWATER RIVER	IMPAIRED BIOTIC COMMUNITIES
GREAT MIAMI RIVER	50800030108	WAYNE	ING0318_T1002	NETTLE CREEK	PCBS (FISH TISSUE)
GREAT MIAMI RIVER	50800030108	WAYNE	ING0318_T1003	BEAR CREEK	PCBS (FISH TISSUE)
GREAT MIAMI RIVER	50800030108	WAYNE	ING0318_T1004	PRONGHORN RUN	PCBS (FISH TISSUE)
GREAT MIAMI RIVER	50800030201	RANDOLPH	ING0321_01	MUD CREEK	E. COLI
GREAT MIAMI RIVER	50800030201	RANDOLPH	ING0321_T1001	LITTLE MUD CREEK	E. COLI
GREAT MIAMI RIVER	50800030202	RANDOLPH	ING0322_T1012	BLOOMINGPORT CREEK	DISSOLVED OXYGEN
GREAT MIAMI RIVER	50800030203	WAYNE	ING0323_01	GREENS FORK	TOTAL MERCURY (FISH TISSUE)
GREAT MIAMI RIVER	50800030203	WAYNE	ING0323_T1019	GREENS FORK - UNNAMED TRIBUTARY	E. COLI
GREAT MIAMI RIVER	50800030203	WAYNE	ING0323_T1020	WILLIAMSBURG CREEK	E. COLI
GREAT MIAMI RIVER	50800030204	WAYNE	ING0324_T1005	FRANKLIN CREEK	E. COLI
GREAT MIAMI RIVER	50800030205	WAYNE	ING0325_01	WHITEWATER RIVER, WEST FORK	TOTAL MERCURY (FISH TISSUE)
GREAT MIAMI RIVER	50800030205	WAYNE	ING0325_T1005	MIXED CREEK	E. COLI
GREAT MIAMI RIVER	50800030301	WAYNE	ING0331_01	NOLANDS FORK	DISSOLVED OXYGEN
GREAT MIAMI RIVER	50800030301	WAYNE	ING0331_01	NOLANDS FORK	IMPAIRED BIOTIC COMMUNITIES
GREAT MIAMI RIVER	50800030303	WAYNE	ING0333_01	NOLANDS FORK	IMPAIRED BIOTIC COMMUNITIES

BASIN	HYDROLOGIC UNIT CODE	COUNTY	ASSESSMENT UNIT ID	ASSESSMENT UNIT NAME	CAUSE OF IMPAIRMENT
GREAT MIAMI RIVER	50800030303	WAYNE	ING0333_T1012	WEBSTER CREEK	IMPAIRED BIOTIC COMMUNITIES
GREAT MIAMI RIVER	50800030303	WAYNE	ING0333_T1013	WEB BRANCH	IMPAIRED BIOTIC COMMUNITIES
GREAT MIAMI RIVER	50800030303	WAYNE	ING0333_T1014	SINGLE CREEK	IMPAIRED BIOTIC COMMUNITIES
GREAT MIAMI RIVER	50800030303	WAYNE	ING0333_T1015	LONG CREEK	IMPAIRED BIOTIC COMMUNITIES
GREAT MIAMI RIVER	50800030303	WAYNE	ING0333_T1016	CAIN DITCH	IMPAIRED BIOTIC COMMUNITIES
GREAT MIAMI RIVER	50800030303	WAYNE	ING0333_T1017	RICH CREEK	IMPAIRED BIOTIC COMMUNITIES
GREAT MIAMI RIVER	50800030303	WAYNE	ING0333_T1018	FORK CREEK	IMPAIRED BIOTIC COMMUNITIES
GREAT MIAMI RIVER	50800030303	WAYNE	ING0333_T1019	NOLANDS FORK - UNNAMED TRIBUTARY	IMPAIRED BIOTIC COMMUNITIES
GREAT MIAMI RIVER	50800030303	WAYNE	ING0333_T1020	GEPHART DITCH	IMPAIRED BIOTIC COMMUNITIES
GREAT MIAMI RIVER	50800030303	WAYNE	ING0333_T1021	ROCK RUN CREEK	IMPAIRED BIOTIC COMMUNITIES
GREAT MIAMI RIVER	50800030401	FAYETTE	ING0341_01	KILLBUCK CREEK	TOTAL MERCURY (FISH TISSUE)
GREAT MIAMI RIVER	50800030404	FAYETTE	ING0344_01	KILLBUCK CREEK	TOTAL MERCURY (FISH TISSUE)
GREAT MIAMI RIVER	50800030405	FAYETTE	ING0345_01	WHITEWATER RIVER	PCBS (FISH TISSUE)
GREAT MIAMI RIVER	50800030408	FAYETTE	ING0348_01	WHITEWATER RIVER	PCBS (FISH TISSUE)
GREAT MIAMI RIVER	50800030408	FRANKLIN	ING0348_02	WHITEWATER RIVER	PCBS (FISH TISSUE)
GREAT MIAMI RIVER	50800030408	FRANKLIN	ING0348_03	WHITEWATER RIVER	PCBS (FISH TISSUE)
GREAT MIAMI RIVER	50800030408	FRANKLIN	ING0348_04	WHITEWATER CANAL	E. COLI
GREAT MIAMI RIVER	50800030502	FRANKLIN	ING0352_01	SALT CREEK	DISSOLVED OXYGEN
GREAT MIAMI RIVER	50800030502	FRANKLIN	ING0352_01	SALT CREEK	IMPAIRED BIOTIC COMMUNITIES
GREAT MIAMI RIVER	50800030502	FRANKLIN	ING0352_01	SALT CREEK	NUTRIENTS
GREAT MIAMI RIVER	50800030502	DECATUR	ING0352_T1003	RIGHTHAND FORK SALT CREEK	IMPAIRED BIOTIC COMMUNITIES
GREAT MIAMI RIVER	50800030503	RUSH	ING0353_01	BULL FORK	DISSOLVED OXYGEN
GREAT MIAMI RIVER	50800030503	FRANKLIN	ING0353_T1006	LONG BRANCH	DISSOLVED OXYGEN
GREAT MIAMI RIVER	50800030505	FRANKLIN	ING0355_T1002	HARVEY BRANCH	IMPAIRED BIOTIC COMMUNITIES
GREAT MIAMI RIVER	50800030601	RIPLEY	ING0361_02	PIPE CREEK	DISSOLVED OXYGEN
GREAT MIAMI RIVER	50800030601	RIPLEY	ING0361_T1005	PIPE CREEK - UNNAMED TRIBUTARY	DISSOLVED OXYGEN
GREAT MIAMI RIVER	50800030602	FRANKLIN	ING0362_01	WHITEWATER CANAL	E. COLI

BASIN	HYDROLOGIC UNIT CODE	COUNTY	ASSESSMENT UNIT ID	ASSESSMENT UNIT NAME	CAUSE OF IMPAIRMENT
GREAT MIAMI RIVER	50800030602	FRANKLIN	ING0362_01	WHITEWATER CANAL	PCBS (FISH TISSUE)
GREAT MIAMI RIVER	50800030602	FRANKLIN	ING0362_01	WHITEWATER CANAL	IMPAIRED BIOTIC COMMUNITIES
GREAT MIAMI RIVER	50800030605	FRANKLIN	ING0365_01	WHITEWATER RIVER	PCBS (FISH TISSUE)
GREAT MIAMI RIVER	50800030605	FRANKLIN	ING0365_02	WHITEWATER CANAL	PCBS (FISH TISSUE)
GREAT MIAMI RIVER	50800030605	FRANKLIN	ING0365_02	WHITEWATER CANAL	IMPAIRED BIOTIC COMMUNITIES
GREAT MIAMI RIVER	50800030605	FRANKLIN	ING0365_T1003	MCCARTY'S RUN	IMPAIRED BIOTIC COMMUNITIES
GREAT MIAMI RIVER	50800030707	WAYNE	ING0377_02	WHITEWATER RIVER, EAST FORK	PCBS (FISH TISSUE)
GREAT MIAMI RIVER	50800030707	WAYNE	ING0377_03	WHITEWATER RIVER, EAST FORK	PCBS (FISH TISSUE)
GREAT MIAMI RIVER	50800030707	WAYNE	ING0377_03	WHITEWATER RIVER, EAST FORK	E. COLI
GREAT MIAMI RIVER	50800030707	WAYNE	ING0377_T1006	WHITEWATER RIVER, WEST FORK - UNNAMED TRIBUTARY	PCBS (FISH TISSUE)
GREAT MIAMI RIVER	50800030707	WAYNE	ING0377_T1006A	WHITEWATER RIVER, WEST FORK - UNNAMED TRIBUTARY	PCBS (FISH TISSUE)
GREAT MIAMI RIVER	50800030707	WAYNE	ING0377_T1007	SHORT CREEK	PCBS (FISH TISSUE)
GREAT MIAMI RIVER	50800030711	UNION	ING037B_01	WHITEWATER RIVER, EAST FORK	PCBS (FISH TISSUE)
GREAT MIAMI RIVER	50800030712	UNION	ING037C_02	SILVER CREEK	NUTRIENTS
GREAT MIAMI RIVER	50800030712	UNION	ING037C_03	SILVER CREEK	NUTRIENTS
GREAT MIAMI RIVER	50800030713	UNION	ING037D_02	RICHLAND CREEK	E. COLI
GREAT MIAMI RIVER	50800030713	UNION	ING037D_03	WHITEWATER RIVER, EAST FORK	PCBS (FISH TISSUE)
GREAT MIAMI RIVER	50800030714	UNION	ING037E_05	HANNA CREEK	DISSOLVED OXYGEN
GREAT MIAMI RIVER	50800030714	UNION	ING037E_06	HANNA CREEK	DISSOLVED OXYGEN
GREAT MIAMI RIVER	50800030714	UNION	ING037E_T1001	DUBOIS CREEK	E. COLI
GREAT MIAMI RIVER	50800030716	UNION	ING037G_01	TEMPLETON CREEK	E. COLI
GREAT MIAMI RIVER	50800030716	UNION	ING037G_01	TEMPLETON CREEK	DISSOLVED OXYGEN
GREAT MIAMI RIVER	50800030716	FRANKLIN	ING037G_T1001	WHITEWATER RIVER, EAST FORK - UNNAMED TRIBUTARY	DISSOLVED OXYGEN
GREAT MIAMI RIVER	50800030716	FRANKLIN	ING037G_T1001	WHITEWATER RIVER, EAST FORK - UNNAMED TRIBUTARY	E. COLI
GREAT MIAMI RIVER	50800030716	FRANKLIN	ING037G_T1002	WHITEWATER RIVER, EAST FORK - UNNAMED TRIBUTARY	DISSOLVED OXYGEN
GREAT MIAMI RIVER	50800030716	FRANKLIN	ING037G_T1002	WHITEWATER RIVER, EAST FORK - UNNAMED TRIBUTARY	E. COLI
GREAT MIAMI RIVER	50800030717	UNION	ING037H_T1001	WHITEWATER RIVER, EAST FORK - UNNAMED TRIBUTARY	NUTRIENTS

BASIN	HYDROLOGIC UNIT CODE	COUNTY	ASSESSMENT UNIT ID	ASSESSMENT UNIT NAME	CAUSE OF IMPAIRMENT
GREAT MIAMI RIVER	50800030717	UNION	ING037H_T1003	WHITEWATER RIVER, EAST FORK - UNNAMED TRIBUTARY	NUTRIENTS
GREAT MIAMI RIVER	50800030717	FRANKLIN	ING037H_T1006	WHITEWATER RIVER, EAST FORK - UNNAMED TRIBUTARY	NUTRIENTS
GREAT MIAMI RIVER	50800030717	FRANKLIN	ING037H_T1007	WHITEWATER RIVER, EAST FORK - UNNAMED TRIBUTARY	NUTRIENTS
GREAT MIAMI RIVER	50800030801	DEARBORN	ING0381_01	BLUE CREEK	IMPAIRED BIOTIC COMMUNITIES
GREAT MIAMI RIVER	50800030801	DEARBORN	ING0381_01	BLUE CREEK	DISSOLVED OXYGEN
GREAT MIAMI RIVER	50800030802	FRANKLIN	ING0382_01	BLUE CREEK	IMPAIRED BIOTIC COMMUNITIES
GREAT MIAMI RIVER	50800030804	FRANKLIN	ING0384_T1003	RICHLAND CREEK	DISSOLVED OXYGEN
GREAT MIAMI RIVER	50800030804	FRANLKIN	ING0384_T1005	LITTLE CEDAR CREEK	DISSOLVED OXYGEN
GREAT MIAMI RIVER	50800030804	FRANLKIN	ING0384_T1005	LITTLE CEDAR CREEK	E. COLI
GREAT MIAMI RIVER	50800030805	FRANKLIN	ING0385_01	WHITEWATER RIVER	PCBS (FISH TISSUE)
GREAT MIAMI RIVER	50800030806	DEARBORN	ING0386_T1001	LOGAN CREEK	DISSOLVED OXYGEN
GREAT MIAMI RIVER	50800030806	DEARBORN	ING0386_T1001	LOGAN CREEK	PCBS (FISH TISSUE)
GREAT MIAMI RIVER	50800030806	DEARBORN	ING0386_T1001	LOGAN CREEK	TOTAL MERCURY (FISH TISSUE)
GREAT MIAMI RIVER	50800030806	FRANKLIN	ING0386_T1006	CRANES RUN	DISSOLVED OXYGEN
GREAT MIAMI RIVER	50800030806	FRANKLIN	ING0386_T1006A	CRANES RUN - UNNAMED TRIBUTARY	DISSOLVED OXYGEN
GREAT MIAMI RIVER	50800030806	FRANKLIN	ING0386_T1007	JOHNSON FORK - UNNAMED TRIBUTARY	DISSOLVED OXYGEN
GREAT MIAMI RIVER	50800030807	FRANKLIN	ING0387_02	DRY FORK, WHITEWATER RIVER	IMPAIRED BIOTIC COMMUNITIES
GREAT MIAMI RIVER	5080003070040	WAYNE	ING03P1012_00	MIDDLE FORK RESERVOIR	ALGAE
GREAT MIAMI RIVER	5080003070040	WAYNE	ING03P1012_00	MIDDLE FORK RESERVOIR	TASTE AND ODOR
GREAT MIAMI RIVER	5080003070180	FRANKLIN	ING03P1019_00	BROOKVILLE RESERVOIR	PCBS (FISH TISSUE)
OHIO RIVER	5090203	DEARBORN	INH1_01	OHIO RIVER - STATE LINE TO WOOLPER CREEK (KY)	DIOXIN (WATER)
OHIO RIVER	5090203	DEARBORN	INH1_01	OHIO RIVER - STATE LINE TO WOOLPER CREEK (KY)	PCBS (WATER)
OHIO RIVER	5090203	ОНЮ	INH1_02	OHIO RIVER - WOOLPER CREEK (KY) TO MIDDLE CREEK (KY)	DIOXIN (WATER)
OHIO RIVER	5090203	ОНЮ	INH1_02	OHIO RIVER - WOOLPER CREEK (KY) TO MIDDLE CREEK (KY)	PCBS (WATER)
OHIO RIVER	5090203	ОНЮ	INH1_03	OHIO RIVER - MIDDLE CREEK (KY) TO GRANTS CREEK (IN)	PCBS (WATER)
OHIO RIVER	5090203	ОНЮ	INH1_03	OHIO RIVER - MIDDLE CREEK (KY) TO GRANTS CREEK (IN)	DIOXIN (WATER)
OHIO RIVER	5090203	SWITZERLAND	INH1_04	OHIO RIVER - GRANTS CREEK (IN) TO HAMILTON, KY	DIOXIN (WATER)

BASIN	HYDROLOGIC UNIT CODE	COUNTY	ASSESSMENT UNIT ID	ASSESSMENT UNIT NAME	CAUSE OF IMPAIRMENT
OHIO RIVER	5090203	SWITZERLAND	INH1_04	OHIO RIVER - GRANTS CREEK (IN) TO HAMILTON, KY	PCBS (WATER)
OHIO RIVER	5090203	SWITZERLAND	INH1_05	OHIO RIVER - HAMILTON, KY TO WADE CREEK (IN)	DIOXIN (WATER)
OHIO RIVER	5090203	SWITZERLAND	INH1_05	OHIO RIVER - HAMILTON, KY TO WADE CREEK (IN)	PCBS (WATER)
OHIO RIVER	5090203	SWITZERLAND	INH1_06	OHIO RIVER - WADE CREEK (IN) TO BIG SUGAR CREEK (KY)	DIOXIN (WATER)
OHIO RIVER	5090203	SWITZERLAND	INH1_06	OHIO RIVER - WADE CREEK (IN) TO BIG SUGAR CREEK (KY)	PCBS (WATER)
OHIO RIVER	5090203	SWITZERLAND	INH1_07	OHIO RIVER - BIG SUGAR CREEK (KY) TO BRYANT CREEK (IN)	DIOXIN (WATER)
OHIO RIVER	5090203	SWITZERLAND	INH1_07	OHIO RIVER - BIG SUGAR CREEK (KY) TO BRYANT CREEK (IN)	PCBS (WATER)
OHIO RIVER	5090203	SWITZERLAND	INH1_08	OHIO RIVER - BRYANT CREEK (IN) TO MARKLAND LOCKS AND DAM	DIOXIN (WATER)
OHIO RIVER	5090203	SWITZERLAND	INH1_08	OHIO RIVER - BRYANT CREEK (IN) TO MARKLAND LOCKS AND DAM	PCBS (WATER)
OHIO RIVER	5090203	SWITZERLAND	INH2_01	OHIO RIVER - MARKLAND LOCKS AND DAM TO BLACK ROCK CREEK (KY)	DIOXIN (WATER)
OHIO RIVER	5090203	SWITZERLAND	INH2_01	OHIO RIVER - MARKLAND LOCKS AND DAM TO BLACK ROCK CREEK (KY)	PCBS (WATER)
OHIO RIVER	5140101	SWITZERLAND	INH2_01	OHIO RIVER - MARKLAND LOCKS AND DAM TO BLACK ROCK CREEK (KY)	TOTAL MERCURY (WATER)
OHIO RIVER	5090203	SWITZERLAND	INH2_02	OHIO RIVER - BLACK ROCK CREEK (KY) TO 2 MILES DS OF INDIAN C	DIOXIN (WATER)
OHIO RIVER	5090203	SWITZERLAND	INH2_02	OHIO RIVER - BLACK ROCK CREEK (KY) TO 2 MILES DS OF INDIAN C	PCBS (WATER)
OHIO RIVER	5140101	SWITZERLAND	INH2_02	OHIO RIVER - BLACK ROCK CREEK (KY) TO 2 MILES DS OF INDIAN CREEK (IN)	TOTAL MERCURY (WATER)
OHIO RIVER	5090203	SWITZERLAND	INH2_03	OHIO RIVER - 2 MILES DS OF INDIAN CREEK (IN) TO KENTUCKY RIV	DIOXIN (WATER)
OHIO RIVER	5090203	SWITZERLAND	INH2_03	OHIO RIVER - 2 MILES DS OF INDIAN CREEK (IN) TO KENTUCKY RIV	PCBS (WATER)
OHIO RIVER	5140101	SWITZERLAND	INH2_03	OHIO RIVER - 2 MILES DS OF INDIAN CREEK (IN) TO KENTUCKY RIVER (KY)	TOTAL MERCURY (WATER)
OHIO RIVER	5140101	JEFFERSON	INH3_01	OHIO RIVER - KENTYCKY RIVER (KY) TO INDIAN KENTUCK CREEK (IN	DIOXIN (WATER)
OHIO RIVER	5140101	JEFFERSON	INH3_01	OHIO RIVER - KENTYCKY RIVER (KY) TO INDIAN KENTUCK CREEK (IN	PCBS (WATER)
OHIO RIVER	5140101	JEFFERSON	INH3_01	OHIO RIVER - KENTYCKY RIVER (KY) TO INDIAN KENTUCK CREEK (IN)	TOTAL MERCURY (WATER)
OHIO RIVER	5140101	JEFFERSON	INH3_02	OHIO RIVER - INDIAN KENTUCK CREEK (IN) TO TO EAGLE HOLLOW, I	DIOXIN (WATER)
OHIO RIVER	5140101	JEFFERSON	INH3_02	OHIO RIVER - INDIAN KENTUCK CREEK (IN) TO TO EAGLE HOLLOW, I	PCBS (WATER)
OHIO RIVER	5140101	JEFFERSON	INH3_02	OHIO RIVER - INDIAN KENTUCK CREEK (IN) TO TO EAGLE HOLLOW, IN	TOTAL MERCURY (WATER)
OHIO RIVER	5140101	JEFFERSON	INH3_03	OHIO RIVER - EAGLE HOLLOW, IN TO CLIFTY CREEK (IN)	TOTAL MERCURY (WATER)
OHIO RIVER	5140101	JEFFERSON	INH3_03	OHIO RIVER - EAGLE HOLLOW, IN TO CLIFTY CREEK (IN)	DIOXIN (WATER)

BASIN	HYDROLOGIC UNIT CODE	COUNTY	ASSESSMENT UNIT ID	ASSESSMENT UNIT NAME	CAUSE OF IMPAIRMENT
OHIO RIVER	5140101	JEFFERSON	INH3_03	OHIO RIVER - EAGLE HOLLOW, IN TO CLIFTY CREEK (IN)	PCBS (WATER)
OHIO RIVER	5140101	JEFFERSON	INH3_04	OHIO RIVER - CLIFTY CREEK (IN) TO HARTE FALLS CREEK (IN)	TOTAL MERCURY (WATER)
OHIO RIVER	5140101	JEFFERSON	INH3_04	OHIO RIVER - CLIFTY CREEK (IN) TO HARTE FALLS CREEK (IN)	PCBS (WATER)
OHIO RIVER	5140101	JEFFERSON	INH3_04	OHIO RIVER - CLIFTY CREEK (IN) TO HARTE FALLS CREEK (IN)	DIOXIN (WATER)
OHIO RIVER	5140101	JEFFERSON	INH3_05	OHIO RIVER - HARTE FALLS (IN) TO MARBLE HILL, IN	DIOXIN (WATER)
OHIO RIVER	5140101	JEFFERSON	INH3_05	OHIO RIVER - HARTE FALLS (IN) TO MARBLE HILL, IN	PCBS (WATER)
OHIO RIVER	5140101	JEFFERSON	INH3_05	OHIO RIVER - HARTE FALLS (IN) TO MARBLE HILL, IN	TOTAL MERCURY (WATER)
OHIO RIVER	5140101	CLARK	INH3_06	OHIO RIVER - MARBLE HILL, IN TO PATTONS CREEK (KY)	DIOXIN (WATER)
OHIO RIVER	5140101	CLARK	INH3_06	OHIO RIVER - MARBLE HILL, IN TO PATTONS CREEK (KY)	PCBS (WATER)
OHIO RIVER	5140101	CLARK	INH3_06	OHIO RIVER - MARBLE HILL, IN TO PATTONS CREEK (KY)	TOTAL MERCURY (WATER)
OHIO RIVER	5140101	CLARK	INH3_07	OHIO RIVER - PATTONS CREEK (KY) TO WESTPORT, KY	DIOXIN (WATER)
OHIO RIVER	5140101	CLARK	INH3_07	OHIO RIVER - PATTONS CREEK (KY) TO WESTPORT, KY	PCBS (WATER)
OHIO RIVER	5140101	CLARK	INH3_07	OHIO RIVER - PATTONS CREEK (KY) TO WESTPORT, KY	TOTAL MERCURY (WATER)
OHIO RIVER	5140101	CLARK	INH3_08	OHIO RIVER - WESTPORT, KY TO OWEN CREEK (IN)	PCBS (WATER)
OHIO RIVER	5140101	CLARK	INH3_08	OHIO RIVER - WESTPORT, KY TO OWEN CREEK (IN)	TOTAL MERCURY (WATER)
OHIO RIVER	5140101	CLARK	INH3_08	OHIO RIVER - WESTPORT, KY TO OWEN CREEK (IN)	DIOXIN (WATER)
OHIO RIVER	5140101	CLARK	INH3_09	OHIO RIVER - OWN CREEK (IN) TO JENNY LIND RUN (IN)	PCBS (WATER)
OHIO RIVER	5140101	CLARK	INH3_09	OHIO RIVER - OWN CREEK (IN) TO JENNY LIND RUN (IN)	DIOXIN (WATER)
OHIO RIVER	5140101	CLARK	INH3_09	OHIO RIVER - OWN CREEK (IN) TO JENNY LIND RUN (IN)	TOTAL MERCURY (WATER)
OHIO RIVER	5140101	CLARK	INH3_10	OHIO RIVER - JENNY LIND RUN (IN) TO UTICA, IN	DIOXIN (WATER)
OHIO RIVER	5140101	CLARK	INH3_10	OHIO RIVER - JENNY LIND RUN (IN) TO UTICA, IN	E. COLI
OHIO RIVER	5140101	CLARK	INH3_10	OHIO RIVER - JENNY LIND RUN (IN) TO UTICA, IN	PCBS (WATER)
OHIO RIVER	5140101	CLARK	INH3_10	OHIO RIVER - JENNY LIND RUN (IN) TO UTICA, IN	TOTAL MERCURY (WATER)
OHIO RIVER	5140101	CLARK	INH3_11	OHIO RIVER - UTICA, IN TO JEFFERSONVILLE, IN	DIOXIN (WATER)
OHIO RIVER	5140101	CLARK	INH3_11	OHIO RIVER - UTICA, IN TO JEFFERSONVILLE, IN	PCBS (WATER)
OHIO RIVER	5140101	CLARK	INH3_11	OHIO RIVER - UTICA, IN TO JEFFERSONVILLE, IN	TOTAL MERCURY (WATER)

BASIN	HYDROLOGIC UNIT CODE	COUNTY	ASSESSMENT UNIT ID	ASSESSMENT UNIT NAME	CAUSE OF IMPAIRMENT
OHIO RIVER	5140101	CLARK	INH3_12	OHIO RIVER - JEFFERSONVILLE, IN TO MCALPINE LOCKS AND DAM	DIOXIN (WATER)
OHIO RIVER	5140101	CLARK	INH3_12	OHIO RIVER - JEFFERSONVILLE, IN TO MCALPINE LOCKS AND DAM	PCBS (WATER)
OHIO RIVER	5140101	CLARK	INH3_12	OHIO RIVER - JEFFERSONVILLE, IN TO MCALPINE LOCKS AND DAM	TOTAL MERCURY (WATER)
OHIO RIVER	5140101	CLARK	INH3_12	OHIO RIVER - JEFFERSONVILLE, IN TO MCALPINE LOCKS AND DAM	E. COLI
OHIO RIVER	5140101	FLOYD	INH3_13	OHIO RIVER - MCALPINE LOCKS AND DAM TO NEW ALBANY, IN	DIOXIN (WATER)
OHIO RIVER	5140101	FLOYD	INH3_13	OHIO RIVER - MCALPINE LOCKS AND DAM TO NEW ALBANY, IN	TOTAL MERCURY (WATER)
OHIO RIVER	5140101	FLOYD	INH3_13	OHIO RIVER - MCALPINE LOCKS AND DAM TO NEW ALBANY, IN	E. COLI
OHIO RIVER	5140101	FLOYD	INH3_13	OHIO RIVER - MCALPINE LOCKS AND DAM TO NEW ALBANY, IN	PCBS (WATER)
OHIO RIVER	5140101	FLOYD	INH4_01	OHIO RIVER - NEW ALBANY, IN TO MILL CREEK CUTOFF (KY)	E. COLI
OHIO RIVER	5140101	FLOYD	INH4_01	OHIO RIVER - NEW ALBANY, IN TO MILL CREEK CUTOFF (KY)	PCBS (WATER)
OHIO RIVER	5140101	FLOYD	INH4_01	OHIO RIVER - NEW ALBANY, IN TO MILL CREEK CUTOFF (KY)	DIOXIN (WATER)
OHIO RIVER	5140101	FLOYD	INH4_01	OHIO RIVER - NEW ALBANY, IN TO MILL CREEK CUTOFF (KY)	TOTAL MERCURY (WATER)
OHIO RIVER	5140101	HARRISON	INH4_02	OHIO RIVER - MILL CREEK CUTOFF (KY) TO SUGAR GROVE, IN	TOTAL MERCURY (WATER)
OHIO RIVER	5140101	HARRISON	INH4_02	OHIO RIVER - MILL CREEK CUTOFF (KY) TO SUGAR GROVE, IN	DIOXIN (WATER)
OHIO RIVER	5140101	HARRISON	INH4_02	OHIO RIVER - MILL CREEK CUTOFF (KY) TO SUGAR GROVE, IN	E. COLI
OHIO RIVER	5140101	HARRISON	INH4_02	OHIO RIVER - MILL CREEK CUTOFF (KY) TO SUGAR GROVE, IN	PCBS (WATER)
OHIO RIVER	5140101	HARRISON	INH4_03	OHIO RIVER - SUGAR GROVE, IN TO MEADOW LAWN, KY	DIOXIN (WATER)
OHIO RIVER	5140101	HARRISON	INH4_03	OHIO RIVER - SUGAR GROVE, IN TO MEADOW LAWN, KY	E. COLI
OHIO RIVER	5140101	HARRISON	INH4_03	OHIO RIVER - SUGAR GROVE, IN TO MEADOW LAWN, KY	TOTAL MERCURY (WATER)
OHIO RIVER	5140101	HARRISON	INH4_03	OHIO RIVER - SUGAR GROVE, IN TO MEADOW LAWN, KY	PCBS (WATER)
OHIO RIVER	5140101	HARRISON	INH4_04	OHIO RIVER - MEADOW LAWN, KY TO SALT RIVER (KY)	DIOXIN (WATER)
OHIO RIVER	5140101	HARRISON	INH4_04	OHIO RIVER - MEADOW LAWN, KY TO SALT RIVER (KY)	E. COLI
OHIO RIVER	5140101	HARRISON	INH4_04	OHIO RIVER - MEADOW LAWN, KY TO SALT RIVER (KY)	PCBS (WATER)
OHIO RIVER	5140101	HARRISON	INH4_04	OHIO RIVER - MEADOW LAWN, KY TO SALT RIVER (KY)	TOTAL MERCURY (WATER)
OHIO RIVER	5140101	HARRISON	INH4_05	OHIO RIVER - SALT RIVER (KY) TO MOSQUITO CREEK (IN)	DIOXIN (WATER)
OHIO RIVER	5140101	HARRISON	INH4_05	OHIO RIVER - SALT RIVER (KY) TO MOSQUITO CREEK (IN)	E. COLI

BASIN	HYDROLOGIC UNIT CODE	COUNTY	ASSESSMENT UNIT ID	ASSESSMENT UNIT NAME	CAUSE OF IMPAIRMENT
OHIO RIVER	5140101	HARRISON	INH4_05	OHIO RIVER - SALT RIVER (KY) TO MOSQUITO CREEK (IN)	PCBS (WATER)
OHIO RIVER	5140101	HARRISON	INH4_05	OHIO RIVER - SALT RIVER (KY) TO MOSQUITO CREEK (IN)	TOTAL MERCURY (WATER)
OHIO RIVER	5140201	HARRISON	INH5_01	OHIO RIVER - MOSQITO CREEK (IN) TO DOE RUN (KY)	TOTAL MERCURY (WATER)
OHIO RIVER	5140201	HARRISON	INH5_01	OHIO RIVER - MOSQITO CREEK (IN) TO DOE RUN (KY)	DIOXIN (WATER)
OHIO RIVER	5140201	HARRISON	INH5_01	OHIO RIVER - MOSQITO CREEK (IN) TO DOE RUN (KY)	PCBS (WATER)
OHIO RIVER	5140201	HARRISON	INH5_01	OHIO RIVER - MOSQITO CREEK (IN) TO DOE RUN (KY)	E. COLI
OHIO RIVER	5140201	HARRISON	INH5_02	OHIO RIVER - DOE RUN (KY) TO BUCK CREEK (KY)	DIOXIN (WATER)
OHIO RIVER	5140201	HARRISON	INH5_02	OHIO RIVER - DOE RUN (KY) TO BUCK CREEK (KY)	E. COLI
OHIO RIVER	5140201	HARRISON	INH5_02	OHIO RIVER - DOE RUN (KY) TO BUCK CREEK (KY)	PCBS (WATER)
OHIO RIVER	5140201	HARRISON	INH5_02	OHIO RIVER - DOE RUN (KY) TO BUCK CREEK (KY)	TOTAL MERCURY (WATER)
OHIO RIVER	5140201	HARRISON	INH5_03	OHIO RIVER - BUCK CREEK (KY) TO FRENCH CREEK (KY)	E. COLI
OHIO RIVER	5140201	HARRISON	INH5_03	OHIO RIVER - BUCK CREEK (KY) TO FRENCH CREEK (KY)	PCBS (WATER)
OHIO RIVER	5140201	HARRISON	INH5_03	OHIO RIVER - BUCK CREEK (KY) TO FRENCH CREEK (KY)	DIOXIN (WATER)
OHIO RIVER	5140201	HARRISON	INH5_03	OHIO RIVER - BUCK CREEK (KY) TO FRENCH CREEK (KY)	TOTAL MERCURY (WATER)
OHIO RIVER	5140201	HARRISON	INH5_04	OHIO RIVER - FRENCH CREEK (KY) TO NEW AMSTERDAM, IN	E. COLI
OHIO RIVER	5140201	HARRISON	INH5_04	OHIO RIVER - FRENCH CREEK (KY) TO NEW AMSTERDAM, IN	DIOXIN (WATER)
OHIO RIVER	5140201	HARRISON	INH5_04	OHIO RIVER - FRENCH CREEK (KY) TO NEW AMSTERDAM, IN	TOTAL MERCURY (WATER)
OHIO RIVER	5140201	HARRISON	INH5_04	OHIO RIVER - FRENCH CREEK (KY) TO NEW AMSTERDAM, IN	PCBS (WATER)
OHIO RIVER	5140201	HARRISON	INH5_05	OHIO RIVER - NEW AMSTERDAM, IN TO BLUE RIVER (IN)	TOTAL MERCURY (WATER)
OHIO RIVER	5140201	HARRISON	INH5_05	OHIO RIVER - NEW AMSTERDAM, IN TO BLUE RIVER (IN)	PCBS (WATER)
OHIO RIVER	5140201	HARRISON	INH5_05	OHIO RIVER - NEW AMSTERDAM, IN TO BLUE RIVER (IN)	DIOXIN (WATER)
OHIO RIVER	5140201	HARRISON	INH5_05	OHIO RIVER - NEW AMSTERDAM, IN TO BLUE RIVER (IN)	E. COLI
OHIO RIVER	5140201	CRAWFORD	INH5_06	OHIO RIVER - BLUE RIVER (IN) TO WOLF CREEK (KY)	E. COLI
OHIO RIVER	5140201	CRAWFORD	INH5_06	OHIO RIVER - BLUE RIVER (IN) TO WOLF CREEK (KY)	PCBS (WATER)
OHIO RIVER	5140201	CRAWFORD	INH5_06	OHIO RIVER - BLUE RIVER (IN) TO WOLF CREEK (KY)	DIOXIN (WATER)
OHIO RIVER	5140201	CRAWFORD	INH5_06	OHIO RIVER - BLUE RIVER (IN) TO WOLF CREEK (KY)	TOTAL MERCURY (WATER)

BASIN	HYDROLOGIC UNIT CODE	COUNTY	ASSESSMENT UNIT ID	ASSESSMENT UNIT NAME	CAUSE OF IMPAIRMENT
OHIO RIVER	5140201	CRAWFORD	INH5_07	OHIO RIVER - WOLF CREEK (KY) TO LITTLE BLUE RIVER (IN)	TOTAL MERCURY (WATER)
OHIO RIVER	5140201	CRAWFORD	INH5_07	OHIO RIVER - WOLF CREEK (KY) TO LITTLE BLUE RIVER (IN)	DIOXIN (WATER)
OHIO RIVER	5140201	CRAWFORD	INH5_07	OHIO RIVER - WOLF CREEK (KY) TO LITTLE BLUE RIVER (IN)	E. COLI
OHIO RIVER	5140201	CRAWFORD	INH5_07	OHIO RIVER - WOLF CREEK (KY) TO LITTLE BLUE RIVER (IN)	PCBS (WATER)
OHIO RIVER	5140201	PERRY	INH5_08	OHIO RIVER - LITTLE BLUE RIVER (IN) TO SPRING CREEK (KY)	TOTAL MERCURY (WATER)
OHIO RIVER	5140201	PERRY	INH5_08	OHIO RIVER - LITTLE BLUE RIVER (IN) TO SPRING CREEK (KY)	DIOXIN (WATER)
OHIO RIVER	5140201	PERRY	INH5_08	OHIO RIVER - LITTLE BLUE RIVER (IN) TO SPRING CREEK (KY)	E. COLI
OHIO RIVER	5140201	PERRY	INH5_08	OHIO RIVER - LITTLE BLUE RIVER (IN) TO SPRING CREEK (KY)	PCBS (WATER)
OHIO RIVER	5140201	PERRY	INH5_09	OHIO RIVER - SPRING CREEK (KY) TO OIL CREEK (IN)	DIOXIN (WATER)
OHIO RIVER	5140201	PERRY	INH5_09	OHIO RIVER - SPRING CREEK (KY) TO OIL CREEK (IN)	E. COLI
OHIO RIVER	5140201	PERRY	INH5_09	OHIO RIVER - SPRING CREEK (KY) TO OIL CREEK (IN)	PCBS (WATER)
OHIO RIVER	5140201	PERRY	INH5_09	OHIO RIVER - SPRING CREEK (KY) TO OIL CREEK (IN)	TOTAL MERCURY (WATER)
OHIO RIVER	5140201	PERRY	INH5_10	OHIO RIVER - OIL CREEK (IN) TO YELLOW BANK CREEK (KY)	TOTAL MERCURY (WATER)
OHIO RIVER	5140201	PERRY	INH5_10	OHIO RIVER - OIL CREEK (IN) TO YELLOW BANK CREEK (KY)	E. COLI
OHIO RIVER	5140201	PERRY	INH5_10	OHIO RIVER - OIL CREEK (IN) TO YELLOW BANK CREEK (KY)	PCBS (WATER)
OHIO RIVER	5140201	PERRY	INH5_10	OHIO RIVER - OIL CREEK (IN) TO YELLOW BANK CREEK (KY)	DIOXIN (WATER)
OHIO RIVER	5140201	PERRY	INH5_11	OHIO RIVER - YELLOW BANK CREEK (KY) TO SINKING CREEK (KY)	PCBS (WATER)
OHIO RIVER	5140201	PERRY	INH5_11	OHIO RIVER - YELLOW BANK CREEK (KY) TO SINKING CREEK (KY)	E. COLI
OHIO RIVER	5140201	PERRY	INH5_11	OHIO RIVER - YELLOW BANK CREEK (KY) TO SINKING CREEK (KY)	DIOXIN (WATER)
OHIO RIVER	5140201	PERRY	INH5_11	OHIO RIVER - YELLOW BANK CREEK (KY) TO SINKING CREEK (KY)	TOTAL MERCURY (WATER)
OHIO RIVER	5140201	PERRY	INH5_12	OHIO RIVER - SINKING CREEK (KY) TO BEAR CREEK (IN)	TOTAL MERCURY (WATER)
OHIO RIVER	5140201	PERRY	INH5_12	OHIO RIVER - SINKING CREEK (KY) TO BEAR CREEK (IN)	PCBS (WATER)
OHIO RIVER	5140201	PERRY	INH5_12	OHIO RIVER - SINKING CREEK (KY) TO BEAR CREEK (IN)	DIOXIN (WATER)
OHIO RIVER	5140201	PERRY	INH5_12	OHIO RIVER - SINKING CREEK (KY) TO BEAR CREEK (IN)	E. COLI
OHIO RIVER	5140201	PERRY	INH5_13	OHIO RIVER - BEAR CREEK (IN) TO CLOVER CREEK (KY)	DIOXIN (WATER)
OHIO RIVER	5140201	PERRY	INH5_13	OHIO RIVER - BEAR CREEK (IN) TO CLOVER CREEK (KY)	E. COLI

BASIN	HYDROLOGIC UNIT CODE	COUNTY	ASSESSMENT UNIT ID	ASSESSMENT UNIT NAME	CAUSE OF IMPAIRMENT
OHIO RIVER	5140201	PERRY	INH5_13	OHIO RIVER - BEAR CREEK (IN) TO CLOVER CREEK (KY)	PCBS (WATER)
OHIO RIVER	5140201	PERRY	INH5_13	OHIO RIVER - BEAR CREEK (IN) TO CLOVER CREEK (KY)	TOTAL MERCURY (WATER)
OHIO RIVER	5140201	PERRY	INH5_14	OHIO RIVER - CLOVER CREEK (KY) TO DEER CREEK (IN)	E. COLI
OHIO RIVER	5140201	PERRY	INH5_14	OHIO RIVER - CLOVER CREEK (KY) TO DEER CREEK (IN)	PCBS (WATER)
OHIO RIVER	5140201	PERRY	INH5_14	OHIO RIVER - CLOVER CREEK (KY) TO DEER CREEK (IN)	DIOXIN (WATER)
OHIO RIVER	5140201	PERRY	INH5_14	OHIO RIVER - CLOVER CREEK (KY) TO DEER CREEK (IN)	TOTAL MERCURY (WATER)
OHIO RIVER	5140201	PERRY	INH5_15	OHIO RIVER - DEER CREEK (IN) TO CANNELTON LOCKS AND DAM	TOTAL MERCURY (WATER)
OHIO RIVER	5140201	PERRY	INH5_15	OHIO RIVER - DEER CREEK (IN) TO CANNELTON LOCKS AND DAM	DIOXIN (WATER)
OHIO RIVER	5140201	PERRY	INH5_15	OHIO RIVER - DEER CREEK (IN) TO CANNELTON LOCKS AND DAM	E. COLI
OHIO RIVER	5140201	PERRY	INH5_15	OHIO RIVER - DEER CREEK (IN) TO CANNELTON LOCKS AND DAM	PCBS (WATER)
OHIO RIVER	5140201	PERRY	INH5_16	OHIO RIVER - CANNELTON LOCKS AND DAM TO TELL CITY, IN	DIOXIN (WATER)
OHIO RIVER	5140201	PERRY	INH5_16	OHIO RIVER - CANNELTON LOCKS AND DAM TO TELL CITY, IN	E. COLI
OHIO RIVER	5140201	PERRY	INH5_16	OHIO RIVER - CANNELTON LOCKS AND DAM TO TELL CITY, IN	PCBS (WATER)
OHIO RIVER	5140201	PERRY	INH5_16	OHIO RIVER - CANNELTON LOCKS AND DAM TO TELL CITY, IN	TOTAL MERCURY (WATER)
OHIO RIVER	5140201	PERRY	INH6_01	OHIO RIVER - TELL CITY, IN TO ANDERSON RIVER (IN)	DIOXIN (WATER)
OHIO RIVER	5140201	PERRY	INH6_01	OHIO RIVER - TELL CITY, IN TO ANDERSON RIVER (IN)	TOTAL MERCURY (WATER)
OHIO RIVER	5140201	PERRY	INH6_01	OHIO RIVER - TELL CITY, IN TO ANDERSON RIVER (IN)	E. COLI
OHIO RIVER	5140201	PERRY	INH6_01	OHIO RIVER - TELL CITY, IN TO ANDERSON RIVER (IN)	PCBS (WATER)
OHIO RIVER	5140201	SPENCER	INH6_02	OHIO RIVER - ANDERSON RIVER (IN) TO CROOKED CREEK (IN)	TOTAL MERCURY (WATER)
OHIO RIVER	5140201	SPENCER	INH6_02	OHIO RIVER - ANDERSON RIVER (IN) TO CROOKED CREEK (IN)	DIOXIN (WATER)
OHIO RIVER	5140201	SPENCER	INH6_02	OHIO RIVER - ANDERSON RIVER (IN) TO CROOKED CREEK (IN)	E. COLI
OHIO RIVER	5140201	SPENCER	INH6_02	OHIO RIVER - ANDERSON RIVER (IN) TO CROOKED CREEK (IN)	PCBS (WATER)
OHIO RIVER	5140201	SPENCER	INH6_03	OHIO RIVER - CROOKED CREEK (IN) TO YELLOW CREEK (KY) NEAR LE	PCBS (WATER)
OHIO RIVER	5140201	SPENCER	INH6_03	OHIO RIVER - CROOKED CREEK (IN) TO YELLOW CREEK (KY) NEAR LE	DIOXIN (WATER)
OHIO RIVER	5140201	SPENCER	INH6_03	OHIO RIVER - CROOKED CREEK (IN) TO YELLOW CREEK (KY) NEAR LE	TOTAL MERCURY (WATER)
OHIO RIVER	5140201	SPENCER	INH6_03	OHIO RIVER - CROOKED CREEK (IN) TO YELLOW CREEK (KY) NEAR LE	E. COLI

BASIN	HYDROLOGIC UNIT CODE	COUNTY	ASSESSMENT UNIT ID	ASSESSMENT UNIT NAME	CAUSE OF IMPAIRMENT
OHIO RIVER	5140201	SPENCER	INH6_04	OHIO RIVER - YELLOW CREEK (KY) NEAR LEWISPORT, KY TO GRANDVI	TOTAL MERCURY (WATER)
OHIO RIVER	5140201	SPENCER	INH6_04	OHIO RIVER - YELLOW CREEK (KY) NEAR LEWISPORT, KY TO GRANDVI	DIOXIN (WATER)
OHIO RIVER	5140201	SPENCER	INH6_04	OHIO RIVER - YELLOW CREEK (KY) NEAR LEWISPORT, KY TO GRANDVI	E. COLI
OHIO RIVER	5140201	SPENCER	INH6_04	OHIO RIVER - YELLOW CREEK (KY) NEAR LEWISPORT, KY TO GRANDVI	PCBS (WATER)
OHIO RIVER	5140201	SPENCER	INH6_05	OHIO RIVER - GRANDVIEW, IN TO ROCKPORT, IN	TOTAL MERCURY (WATER)
OHIO RIVER	5140201	SPENCER	INH6_05	OHIO RIVER - GRANDVIEW, IN TO ROCKPORT, IN	PCBS (WATER)
OHIO RIVER	5140201	SPENCER	INH6_05	OHIO RIVER - GRANDVIEW, IN TO ROCKPORT, IN	DIOXIN (WATER)
OHIO RIVER	5140201	SPENCER	INH6_05	OHIO RIVER - GRANDVIEW, IN TO ROCKPORT, IN	E. COLI
OHIO RIVER	5140201	SPENCER	INH6_06	OHIO RIVER - ROCKPORT, IN TO YELLOW CREEK (KY) NEAR OWNESBOR	PCBS (WATER)
OHIO RIVER	5140201	SPENCER	INH6_06	OHIO RIVER - ROCKPORT, IN TO YELLOW CREEK (KY) NEAR OWNESBOR	E. COLI
OHIO RIVER	5140201	SPENCER	INH6_06	OHIO RIVER - ROCKPORT, IN TO YELLOW CREEK (KY) NEAR OWNESBOR	DIOXIN (WATER)
OHIO RIVER	5140201	SPENCER	INH6_06	OHIO RIVER - ROCKPORT, IN TO YELLOW CREEK (KY) NEAR OWNESBOR	TOTAL MERCURY (WATER)
OHIO RIVER	5140201	SPENCER	INH6_07	OHIO RIVER - YELLOW CREEK (KY) TO CANEY CREEK (IN)	TOTAL MERCURY (WATER)
OHIO RIVER	5140201	SPENCER	INH6_07	OHIO RIVER - YELLOW CREEK (KY) TO CANEY CREEK (IN)	DIOXIN (WATER)
OHIO RIVER	5140201	SPENCER	INH6_07	OHIO RIVER - YELLOW CREEK (KY) TO CANEY CREEK (IN)	E. COLI
OHIO RIVER	5140201	SPENCER	INH6_07	OHIO RIVER - YELLOW CREEK (KY) TO CANEY CREEK (IN)	PCBS (WATER)
OHIO RIVER	5140201	SPENCER	INH6_08	OHIO RIVER - CANEY CREEK (IN) TO LITTLE PIGEON CREEK (IN)	TOTAL MERCURY (WATER)
OHIO RIVER	5140201	SPENCER	INH6_08	OHIO RIVER - CANEY CREEK (IN) TO LITTLE PIGEON CREEK (IN)	DIOXIN (WATER)
OHIO RIVER	5140201	SPENCER	INH6_08	OHIO RIVER - CANEY CREEK (IN) TO LITTLE PIGEON CREEK (IN)	PCBS (WATER)
OHIO RIVER	5140201	SPENCER	INH6_08	OHIO RIVER - CANEY CREEK (IN) TO LITTLE PIGEON CREEK (IN)	E. COLI
OHIO RIVER	5140201	SPENCER	INH6_09	OHIO RIVER - LITTLE PIGEON CREEK (IN) TO FRENCH ISLANDS NOS	TOTAL MERCURY (WATER)
OHIO RIVER	5140201	SPENCER	INH6_09	OHIO RIVER - LITTLE PIGEON CREEK (IN) TO FRENCH ISLANDS NOS	DIOXIN (WATER)
OHIO RIVER	5140201	SPENCER	INH6_09	OHIO RIVER - LITTLE PIGEON CREEK (IN) TO FRENCH ISLANDS NOS	E. COLI
OHIO RIVER	5140201	SPENCER	INH6_09	OHIO RIVER - LITTLE PIGEON CREEK (IN) TO FRENCH ISLANDS NOS	PCBS (WATER)
OHIO RIVER	5140201	WARRICK	INH6_10	OHIO RIVER - FRENCH ISLANDS, NOS 1 AND 2 TO NEWBURGH LOCKS A	TOTAL MERCURY (WATER)

BASIN	HYDROLOGIC UNIT CODE	COUNTY	ASSESSMENT UNIT ID	ASSESSMENT UNIT NAME	CAUSE OF IMPAIRMENT
OHIO RIVER	5140201	WARRICK	INH6_10	OHIO RIVER - FRENCH ISLANDS, NOS 1 AND 2 TO NEWBURGH LOCKS A	PCBS (WATER)
OHIO RIVER	5140201	WARRICK	INH6_10	OHIO RIVER - FRENCH ISLANDS, NOS 1 AND 2 TO NEWBURGH LOCKS A	DIOXIN (WATER)
OHIO RIVER	5140201	WARRICK	INH6_10	OHIO RIVER - FRENCH ISLANDS, NOS 1 AND 2 TO NEWBURGH LOCKS A	E. COLI
OHIO RIVER	5140201	WARRICK	INH7_01	OHIO RIVER - NEWBURGH LOCKS AND DAM TO GREEN RIVER (KY)	E. COLI
OHIO RIVER	5140201	WARRICK	INH7_01	OHIO RIVER - NEWBURGH LOCKS AND DAM TO GREEN RIVER (KY)	PCBS (WATER)
OHIO RIVER	5140201	WARRICK	INH7_01	OHIO RIVER - NEWBURGH LOCKS AND DAM TO GREEN RIVER (KY)	DIOXIN (WATER)
OHIO RIVER	5140201	WARRICK	INH7_01	OHIO RIVER - NEWBURGH LOCKS AND DAM TO GREEN RIVER (KY)	TOTAL MERCURY (WATER)
OHIO RIVER	5120202	VANDERBURGH	INH8_01	OHIO RIVER - EVANSVILLE, IN (UPSTREAM) TO EVANSVILLE, IN (DOWNSTREAM)	E. COLI
OHIO RIVER	5140202	VANDERBURGH	INH8_01	OHIO RIVER - EVANSVILLE, IN (UPSTREAM) TO EVANSVILLE, IN (D	DIOXIN (WATER)
OHIO RIVER	5140202	VANDERBURGH	INH8_01	OHIO RIVER - EVANSVILLE, IN (UPSTREAM) TO EVANSVILLE, IN (D	PCBS (WATER)
OHIO RIVER	5140202	VANDERBURGH	INH8_01	OHIO RIVER - EVANSVILLE, IN (UPSTREAM) TO EVANSVILLE, IN (D	TOTAL MERCURY (WATER)
OHIO RIVER	5140202	VANDERBURGH	INH8_02	OHIO RIVER - EVANSVILLE, IN (DOWNSTREAM) TO HENDERSON, KY	DIOXIN (WATER)
OHIO RIVER	5140202	VANDERBURGH	INH8_02	OHIO RIVER - EVANSVILLE, IN (DOWNSTREAM) TO HENDERSON, KY	PCBS (WATER)
OHIO RIVER	5140202	VANDERBURGH	INH8_02	OHIO RIVER - EVANSVILLE, IN (DOWNSTREAM) TO HENDERSON, KY	TOTAL MERCURY (WATER)
OHIO RIVER	5140202	VANDERBURGH	INH8_02	OHIO RIVER - EVANSVILLE, IN (DOWNSTREAM) TO HENDERSON, KY	E. COLI
OHIO RIVER	5140202	VANDERBURGH	INH8_03	OHIO RIVER - HENDERSON, KY TO CANOE CREEK (KY)	DIOXIN (WATER)
OHIO RIVER	5140202	VANDERBURGH	INH8_03	OHIO RIVER - HENDERSON, KY TO CANOE CREEK (KY)	TOTAL MERCURY (WATER)
OHIO RIVER	5140202	VANDERBURGH	INH8_03	OHIO RIVER - HENDERSON, KY TO CANOE CREEK (KY)	PCBS (WATER)
OHIO RIVER	5140202	VANDERBURGH	INH8_03	OHIO RIVER - HENDERSON, KY TO CANOE CREEK (KY)	E. COLI
OHIO RIVER	5140202	VANDERBURGH	INH8_04	OHIO RIVER - CANOE CREEK (KY) TO BAYOU CREEK (IN)	E. COLI
OHIO RIVER	5140202	VANDERBURGH	INH8_04	OHIO RIVER - CANOE CREEK (KY) TO BAYOU CREEK (IN)	PCBS (WATER)
OHIO RIVER	5140202	VANDERBURGH	INH8_04	OHIO RIVER - CANOE CREEK (KY) TO BAYOU CREEK (IN)	DIOXIN (WATER)
OHIO RIVER	5140202	VANDERBURGH	INH8_04	OHIO RIVER - CANOE CREEK (KY) TO BAYOU CREEK (IN)	TOTAL MERCURY (WATER)
OHIO RIVER	5140202	POSEY	INH8_05	OHIO RIVER - BAYOU CREEK (IN) TO DS END OF OHIO RIVER CHANNE	TOTAL MERCURY (WATER)
OHIO RIVER	5140202	POSEY	INH8_05	OHIO RIVER - BAYOU CREEK (IN) TO DS END OF OHIO RIVER CHANNE	DIOXIN (WATER)
OHIO RIVER	5140202	POSEY	INH8_05	OHIO RIVER - BAYOU CREEK (IN) TO DS END OF OHIO RIVER CHANNE	E. COLI

BASIN	HYDROLOGIC UNIT CODE	COUNTY	ASSESSMENT UNIT ID	ASSESSMENT UNIT NAME	CAUSE OF IMPAIRMENT
OHIO RIVER	5140202	POSEY	INH8_05	OHIO RIVER - BAYOU CREEK (IN) TO DS END OF OHIO RIVER CHANNE	PCBS (WATER)
OHIO RIVER	5140202	POSEY	INH8_06	OHIO RIVER - OHIO RIVER CHANNEL SOUTH OF DIAMOND ISLAND	TOTAL MERCURY (WATER)
OHIO RIVER	5140202	POSEY	INH8_06	OHIO RIVER - OHIO RIVER CHANNEL SOUTH OF DIAMOND ISLAND	DIOXIN (WATER)
OHIO RIVER	5140202	POSEY	INH8_06	OHIO RIVER - OHIO RIVER CHANNEL SOUTH OF DIAMOND ISLAND	PCBS (WATER)
OHIO RIVER	5140202	POSEY	INH8_06	OHIO RIVER - OHIO RIVER CHANNEL SOUTH OF DIAMOND ISLAND	E. COLI
OHIO RIVER	5140202	POSEY	INH8_07	OHIO RIVER - DS END OF DIAMOND ISLAND TO MOUNT VERNON, IN	DIOXIN (WATER)
OHIO RIVER	5140202	POSEY	INH8_07	OHIO RIVER - DS END OF DIAMOND ISLAND TO MOUNT VERNON, IN	E. COLI
OHIO RIVER	5140202	POSEY	INH8_07	OHIO RIVER - DS END OF DIAMOND ISLAND TO MOUNT VERNON, IN	PCBS (WATER)
OHIO RIVER	5140202	POSEY	INH8_07	OHIO RIVER - DS END OF DIAMOND ISLAND TO MOUNT VERNON, IN	TOTAL MERCURY (WATER)
OHIO RIVER	5140202	POSEY	INH8_08	OHIO RIVER - MOUNT VERNON, IN TO DS END OF OHIO RIVER CHANNE	DIOXIN (WATER)
OHIO RIVER	5140202	POSEY	INH8_08	OHIO RIVER - MOUNT VERNON, IN TO DS END OF OHIO RIVER CHANNE	E. COLI
OHIO RIVER	5140202	POSEY	INH8_08	OHIO RIVER - MOUNT VERNON, IN TO DS END OF OHIO RIVER CHANNE	PCBS (WATER)
OHIO RIVER	5140202	POSEY	INH8_08	OHIO RIVER - MOUNT VERNON, IN TO DS END OF OHIO RIVER CHANNE	TOTAL MERCURY (WATER)
OHIO RIVER	5140202	POSEY	INH8_09	OHIO RIVER CHANNEL EAST OF SLIM ISLAND	PCBS (WATER)
OHIO RIVER	5140202	POSEY	INH8_09	OHIO RIVER CHANNEL EAST OF SLIM ISLAND	E. COLI
OHIO RIVER	5140202	POSEY	INH8_09	OHIO RIVER CHANNEL EAST OF SLIM ISLAND	DIOXIN (WATER)
OHIO RIVER	5140202	POSEY	INH8_09	OHIO RIVER CHANNEL EAST OF SLIM ISLAND	TOTAL MERCURY (WATER)
OHIO RIVER	5140202	POSEY	INH8_10	OHIO RIVER - DS END OF SLIM ISLAND TO HOVEY LAKE DRAIN (IN)	E. COLI
OHIO RIVER	5140202	POSEY	INH8_10	OHIO RIVER - DS END OF SLIM ISLAND TO HOVEY LAKE DRAIN (IN)	PCBS (WATER)
OHIO RIVER	5140202	POSEY	INH8_10	OHIO RIVER - DS END OF SLIM ISLAND TO HOVEY LAKE DRAIN (IN)	TOTAL MERCURY (WATER)
OHIO RIVER	5140202	POSEY	INH8_10	OHIO RIVER - DS END OF SLIM ISLAND TO HOVEY LAKE DRAIN (IN)	DIOXIN (WATER)
OHIO RIVER	5120202	POSEY	INH8_11	OHIO RIVER - HOVEY LAKE DRAIN (IN) TO LOST CREEK (KY)	E. COLI
OHIO RIVER	5140202	POSEY	INH8_11	OHIO RIVER - HOVEY LAKE DRAIN (IN) TO LOST CREEK (JOHN T. MY	DIOXIN (WATER)
OHIO RIVER	5140202	POSEY	INH8_11	OHIO RIVER - HOVEY LAKE DRAIN (IN) TO LOST CREEK (JOHN T. MY	PCBS (WATER)
OHIO RIVER	5140202	POSEY	INH8_11	OHIO RIVER - HOVEY LAKE DRAIN (IN) TO LOST CREEK (JOHN T. MY	TOTAL MERCURY (WATER)
OHIO RIVER	5140202	POSEY	INH8_12	OHIO RIVER - LOST CREEK (KY) TO UNIONTOWN (JOHN T. MYERS) LO	PCBS (WATER)

BASIN	HYDROLOGIC UNIT CODE	COUNTY	ASSESSMENT UNIT ID	ASSESSMENT UNIT NAME	CAUSE OF IMPAIRMENT
OHIO RIVER	5140202	POSEY	INH8_12	OHIO RIVER - LOST CREEK (KY) TO UNIONTOWN (JOHN T. MYERS) LO	TOTAL MERCURY (WATER)
OHIO RIVER	5140202	POSEY	INH8_12	OHIO RIVER - LOST CREEK (KY) TO UNIONTOWN (JOHN T. MYERS) LO	DIOXIN (WATER)
OHIO RIVER	5120202	POSEY	INH9_01	OHIO RIVER - UNIONTOWN (JOHN T. MYERS) LOCKS AND DAM TO WABASH RIVER	E. COLI
OHIO RIVER	5140202	POSEY	INH9_01	OHIO RIVER - UNIONTOWN (JOHN T. MYERS) LOCKS AND DAM TO WABA	PCBS (WATER)
OHIO RIVER	5140202	POSEY	INH9_01	OHIO RIVER - UNIONTOWN (JOHN T. MYERS) LOCKS AND DAM TO WABA	DIOXIN (WATER)
OHIO RIVER	5140202	POSEY	INH9_01	OHIO RIVER - UNIONTOWN (JOHN T. MYERS) LOCKS AND DAM TO WABA	TOTAL MERCURY (WATER)
GREAT LAKES	40500010801	STEUBEN	INJ0181_T1001	BIG OTTER LAKE INLET	IMPAIRED BIOTIC COMMUNITIES
GREAT LAKES	40500010801	STEUBEN	INJ0181_T1002	FOLLETTE CREEK	IMPAIRED BIOTIC COMMUNITIES
GREAT LAKES	40500010801	STEUBEN	INJ0181_T1004	WALTERS LAKE INLET	IMPAIRED BIOTIC COMMUNITIES
GREAT LAKES	40500010801	STEUBEN	INJ0181_T1007	MARSH LAKE OUTLET	IMPAIRED BIOTIC COMMUNITIES
GREAT LAKES	40500010801	STEUBEN	INJ0181_T1008	GREEN LAKE OUTLET	IMPAIRED BIOTIC COMMUNITIES
GREAT LAKES	40500010804	STEUBEN	INJ0184_01	CROOKED CREEK	E. COLI
GREAT LAKES	40500011001	STEUBEN	INJ01A1_T1003	COLE DITCH	E. COLI
GREAT LAKES	40500011002	STEUBEN	INJ01A2_01	PIGEON CREEK	IMPAIRED BIOTIC COMMUNITIES
GREAT LAKES	40500011002	STEUBEN	INJ01A2_T1002	JOHNSON DITCH	E. COLI
GREAT LAKES	40500011002	STEUBEN	INJ01A2_T1004	MUD CREEK	CHLORIDE
GREAT LAKES	40500011003	STEUBEN	INJ01A3_01	PIGEON CREEK	IMPAIRED BIOTIC COMMUNITIES
GREAT LAKES	40500011003	STEUBEN	INJ01A3_T1002	PIGEON CREEK - UNNAMED TRIBUTARY	IMPAIRED BIOTIC COMMUNITIES
GREAT LAKES	40500011003	STEUBEN	INJ01A3_T1002	PIGEON CREEK - UNNAMED TRIBUTARY	E. COLI
GREAT LAKES	40500011003	STEUBEN	INJ01A3_T1003	PIGEON CREEK - UNNAMED TRIBUTARY	IMPAIRED BIOTIC COMMUNITIES
GREAT LAKES	40500011003	STEUBEN	INJ01A3_T1004	JOHNSON DITCH	IMPAIRED BIOTIC COMMUNITIES
GREAT LAKES	40500011003	STEUBEN	INJ01A3_T1005	JOHNSON DITCH - UNNAMED TRIBUTARY	IMPAIRED BIOTIC COMMUNITIES
GREAT LAKES	40500011004	STEUBEN	INJ01A4_01	SMATHERS DITCH	DISSOLVED OXYGEN
GREAT LAKES	40500011004	STEUBEN	INJ01A4_01	SMATHERS DITCH	E. COLI
GREAT LAKES	40500011004	STEUBEN	INJ01A4_01	SMATHERS DITCH	IMPAIRED BIOTIC COMMUNITIES
GREAT LAKES	40500011004	STEUBEN	INJ01A4_02	TURKEY CREEK	DISSOLVED OXYGEN
GREAT LAKES	40500011004	STEUBEN	INJ01A4_02	TURKEY CREEK	IMPAIRED BIOTIC COMMUNITIES

BASIN	HYDROLOGIC UNIT CODE	COUNTY	ASSESSMENT UNIT ID	ASSESSMENT UNIT NAME	CAUSE OF IMPAIRMENT
GREAT LAKES	40500011004	STEUBEN	INJ01A4_T1001	CONRAD DITCH	E. COLI
GREAT LAKES	40500011004	STEUBEN	INJ01A4_T1001	CONRAD DITCH	IMPAIRED BIOTIC COMMUNITIES
GREAT LAKES	40500011004	STEUBEN	INJ01A4_T1001	CONRAD DITCH	DISSOLVED OXYGEN
GREAT LAKES	40500011004	STEUBEN	INJ01A4_T1002	INLET TO LITTLE TURKEY LAKE	IMPAIRED BIOTIC COMMUNITIES
GREAT LAKES	40500011004	STEUBEN	INJ01A4_T1002	INLET TO LITTLE TURKEY LAKE	DISSOLVED OXYGEN
GREAT LAKES	40500011004	STEUBEN	INJ01A4_T1002	INLET TO LITTLE TURKEY LAKE	E. COLI
GREAT LAKES	40500011004	STEUBEN	INJ01A4_T1003	TURKEY CREEK - UNNAMED TRIBUTARY	DISSOLVED OXYGEN
GREAT LAKES	40500011004	STEUBEN	INJ01A4_T1003	TURKEY CREEK - UNNAMED TRIBUTARY	IMPAIRED BIOTIC COMMUNITIES
GREAT LAKES	40500011004	STEUBEN	INJ01A4_T1005	DEETZ DITCH	DISSOLVED OXYGEN
GREAT LAKES	40500011004	STEUBEN	INJ01A4_T1005	DEETZ DITCH	IMPAIRED BIOTIC COMMUNITIES
GREAT LAKES	40500011007	STEUBEN	INJ01A7_T1001	INLET TO OTTER LAKE	IMPAIRED BIOTIC COMMUNITIES
GREAT LAKES	40500011008	LAGRANGE	INJ01A8_T1002	INLET TO MUD LAKE	IMPAIRED BIOTIC COMMUNITIES
GREAT LAKES	40500011008	LAGRANGE	INJ01A8_T1003	MUD LAKE INLET - UNNAMED TRIBUTARY	DISSOLVED OXYGEN
GREAT LAKES	40500011008	LAGRANGE	INJ01A8_T1008	INLET TO LITTLE TURKEY LAKE	DISSOLVED OXYGEN
GREAT LAKES	40500011008	LAGRANGE	INJ01A8_T1008	INLET TO LITTLE TURKEY LAKE	IMPAIRED BIOTIC COMMUNITIES
GREAT LAKES	40500011009	LAGRANGE	INJ01A9_01	PIGEON CREEK	IMPAIRED BIOTIC COMMUNITIES
GREAT LAKES	40500011009	LAGRANGE	INJ01A9_T1001	PIGEON CREEK - UNNAMED TRIBUTARY	E. COLI
GREAT LAKES	40500011009	LAGRANGE	INJ01A9_T1001A	PIGEON CREEK - UNNAMED TRIBUTARY	E. COLI
GREAT LAKES	40500011010	LAGRANGE	INJ01AA_01	PIGEON CREEK	E. COLI
GREAT LAKES	40500011101	LAGRANGE	INJ01B1_01	FLY CREEK, EAST	DISSOLVED OXYGEN
GREAT LAKES	40500011101	LAGRANGE	INJ01B1_01	FLY CREEK, EAST	IMPAIRED BIOTIC COMMUNITIES
GREAT LAKES	40500011101	LAGRANGE	INJ01B1_01	FLY CREEK, EAST	E. COLI
GREAT LAKES	40500011101	LAGRANGE	INJ01B1_02	FLY CREEK, EAST	DISSOLVED OXYGEN
GREAT LAKES	40500011101	LAGRANGE	INJ01B1_02	FLY CREEK, EAST	IMPAIRED BIOTIC COMMUNITIES
GREAT LAKES	40500011101	LAGRANGE	INJ01B1_T1001	ROYER LAKE INLET	DISSOLVED OXYGEN
GREAT LAKES	40500011101	LAGRANGE	INJ01B1_T1001	ROYER LAKE INLET	E. COLI
GREAT LAKES	40500011101	LAGRANGE	INJ01B1_T1001	ROYER LAKE INLET	IMPAIRED BIOTIC COMMUNITIES

BASIN	HYDROLOGIC UNIT CODE	COUNTY	ASSESSMENT UNIT ID	ASSESSMENT UNIT NAME	CAUSE OF IMPAIRMENT
GREAT LAKES	40500011101	LAGRANGE	INJ01B1_T1002	ROYER LAKE INLET	DISSOLVED OXYGEN
GREAT LAKES	40500011101	LAGRANGE	INJ01B1_T1002	ROYER LAKE INLET	E. COLI
GREAT LAKES	40500011101	LAGRANGE	INJ01B1_T1002	ROYER LAKE INLET	IMPAIRED BIOTIC COMMUNITIES
GREAT LAKES	40500011101	LAGRANGE	INJ01B1_T1003	FISH LAKE INLET	DISSOLVED OXYGEN
GREAT LAKES	40500011101	LAGRANGE	INJ01B1_T1003	FISH LAKE INLET	E. COLI
GREAT LAKES	40500011101	LAGRANGE	INJ01B1_T1003	FISH LAKE INLET	IMPAIRED BIOTIC COMMUNITIES
GREAT LAKES	40500011101	LAGRANGE	INJ01B1_T1004	STONER DITCH	DISSOLVED OXYGEN
GREAT LAKES	40500011101	LAGRANGE	INJ01B1_T1004	STONER DITCH	IMPAIRED BIOTIC COMMUNITIES
GREAT LAKES	40500011102	LAGRANGE	INJ01B2_01	FLY CREEK	DISSOLVED OXYGEN
GREAT LAKES	40500011103	LAGRANGE	INJ01B3_01	PIGEON RIVER	IMPAIRED BIOTIC COMMUNITIES
GREAT LAKES	40500011103	LAGRANGE	INJ01B3_03	PIGEON RIVER	IMPAIRED BIOTIC COMMUNITIES
GREAT LAKES	40500011103	LAGRANGE	INJ01B3_T1001	CLINE LAKE INLET	E. COLI
GREAT LAKES	40500011105	LAGRANGE	INJ01B5_01	PAGE DITCH	IMPAIRED BIOTIC COMMUNITIES
GREAT LAKES	40500011105	LAGRANGE	INJ01B5_T1001	COTTON LAKE DITCH	E. COLI
GREAT LAKES	40500011105	LAGRANGE	INJ01B5_T1001	COTTON LAKE DITCH	IMPAIRED BIOTIC COMMUNITIES
GREAT LAKES	40500011105	LAGRANGE	INJ01B5_T1002	PAGE DITCH - UNNAMED TRIBUTARY	IMPAIRED BIOTIC COMMUNITIES
GREAT LAKES	40500011105	LAGRANGE	INJ01B5_T1003	TRUSDALE DITCH	IMPAIRED BIOTIC COMMUNITIES
GREAT LAKES	40500011106	LAGRANGE	INJ01B6_02	PIGEON RIVER	PCBS (FISH TISSUE)
GREAT LAKES	40500011106	LAGRANGE	INJ01B6_T1002	VAN NATTA DITCH	PCBS (FISH TISSUE)
GREAT LAKES	40500011107	LAGRANGE	INJ01B7_01	PIGEON RIVER	IMPAIRED BIOTIC COMMUNITIES
GREAT LAKES	40500011107	LAGRANGE	INJ01B7_01	PIGEON RIVER	E. COLI
GREAT LAKES	40500011107	LAGRANGE	INJ01B7_T1001	FETCH DITCH	IMPAIRED BIOTIC COMMUNITIES
GREAT LAKES	40500011107	ELKHART	INJ01B7_T1001A	FETCH DITCH - UNNAMED TRIBUTARY	E. COLI
GREAT LAKES	40500011107	ELKHART	INJ01B7_T1001A	FETCH DITCH - UNNAMED TRIBUTARY	IMPAIRED BIOTIC COMMUNITIES
GREAT LAKES	40500011107	LAGRANGE	INJ01B7_T1001B	FETCH DITCH	IMPAIRED BIOTIC COMMUNITIES
GREAT LAKES	40500011107	LAGRANGE	INJ01B7_T1001B	FETCH DITCH	E. COLI
GREAT LAKES	40500011201	LAGRANGE	INJ01C1_T1005	EMMA LAKE INLET	AMMONIA
GREAT LAKES	40500011201	LAGRANGE	INJ01C1_T1005	EMMA LAKE INLET	IMPAIRED BIOTIC COMMUNITIES

BASIN	HYDROLOGIC UNIT CODE	COUNTY	ASSESSMENT UNIT ID	ASSESSMENT UNIT NAME	CAUSE OF IMPAIRMENT
GREAT LAKES	40500011201	LAGRANGE	INJ01C2_T1001	LITTLE ELKHART RIVER - UNNAMED TRIBUTARY	DISSOLVED OXYGEN
GREAT LAKES	40500011201	LAGRANGE	INJ01C2_T1001	LITTLE ELKHART RIVER - UNNAMED TRIBUTARY	E. COLI
GREAT LAKES	40500011201	LAGRANGE	INJ01C2_T1001	LITTLE ELKHART RIVER - UNNAMED TRIBUTARY	IMPAIRED BIOTIC COMMUNITIES
GREAT LAKES	40500011204	LAGRANGE	INJ01C4_03	LITTLE ELKHART RIVER	E. COLI
GREAT LAKES	40500011204	ELKHART	INJ01C4_04	LITTLE ELKHART RIVER	E. COLI
GREAT LAKES	40500011205	ELKHART	INJ01C5_02	LITTLE ELKHART RIVER	IMPAIRED BIOTIC COMMUNITIES
GREAT LAKES	40500011205	ELKHART	INJ01C5_02	LITTLE ELKHART RIVER	E. COLI
GREAT LAKES	40500011305	ELKHART	INJ01D5_01	ST. JOSEPH RIVER	IMPAIRED BIOTIC COMMUNITIES
GREAT LAKES	40500011305	ELKHART	INJ01D5_01	ST. JOSEPH RIVER	PCBS (FISH TISSUE)
GREAT LAKES	40500011403	ELKHART	INJ01E3_01	CHRISTINA CREEK	PCBS (FISH TISSUE)
GREAT LAKES	40500011505	NOBLE	INJ01F5_01	ELKHART RIVER, MIDDLE BRANCH	DISSOLVED OXYGEN
GREAT LAKES	40500011505	NOBLE	INJ01F5_01	ELKHART RIVER, MIDDLE BRANCH	E. COLI
GREAT LAKES	40500011505	NOBLE	INJ01F5_01	ELKHART RIVER, MIDDLE BRANCH	IMPAIRED BIOTIC COMMUNITIES
GREAT LAKES	40500011507	NOBLE	INJ01F7_01	ELKHART RIVER, NORTH BRANCH	E. COLI
GREAT LAKES	40500011507	NOBLE	INJ01F7_T1001	ELKHART RIVER, NORTH BRANCH - UNNAMED TRIBUTARY	E. COLI
GREAT LAKES	40500011507	NOBLE	INJ01F7_T1002	BOYD DITCH	E. COLI
GREAT LAKES	40500011602	NOBLE	INJ01G2_01	CARROL CREEK	E. COLI
GREAT LAKES	40500011602	NOBLE	INJ01G2_01	CARROL CREEK	IMPAIRED BIOTIC COMMUNITIES
GREAT LAKES	40500011603	NOBLE	INJ01G3_01	CROFT DITCH	E. COLI
GREAT LAKES	40500011603	NOBLE	INJ01G3_T1001	RIMMEL BRANCH	E. COLI
GREAT LAKES	40500011603	NOBLE	INJ01G3_T1001	RIMMEL BRANCH	IMPAIRED BIOTIC COMMUNITIES
GREAT LAKES	40500011604	NOBLE	INJ01G4_01	ELKHART RIVER, SOUTH BRANCH	IMPAIRED BIOTIC COMMUNITIES
GREAT LAKES	40500011604	NOBLE	INJ01G4_01	ELKHART RIVER, SOUTH BRANCH	E. COLI
GREAT LAKES	40500011605	NOBLE	INJ01G5_01	ELKHART RIVER, SOUTH BRANCH	E. COLI
GREAT LAKES	40500011704	KOSCIUSKO	INJ01H2_T1003	HOOPINGARNER DITCH	E. COLI
GREAT LAKES	40500011704	KOSCIUSKO	INJ01H4_01	TURKEY CREEK	E. COLI
GREAT LAKES	40500011704	KOSCIUSKO	INJ01H4_T1001	SKINNER DITCH	E. COLI
GREAT LAKES	40500011704	ELKHART	INJ01H4_T1002	TURKEY CREEK - UNNAMED TRIBUTARY	E. COLI
GREAT LAKES	40500011705	KOSCIUSKO	INJ01H5_01	TURKEY CREEK	E. COLI

BASIN	HYDROLOGIC UNIT CODE	COUNTY	ASSESSMENT UNIT ID	ASSESSMENT UNIT NAME	CAUSE OF IMPAIRMENT
GREAT LAKES	40500011705	KOSCIUSKO	INJ01H5_01	TURKEY CREEK	IMPAIRED BIOTIC COMMUNITIES
GREAT LAKES	40500011706	ELKHART	INJ01H6_01	BERLIN COURT DITCH	DISSOLVED OXYGEN
GREAT LAKES	40500011706	ELKHART	INJ01H6_01	BERLIN COURT DITCH	E. COLI
GREAT LAKES	40500011706	ELKHART	INJ01H6_01	BERLIN COURT DITCH	NUTRIENTS
GREAT LAKES	40500011707	KOSCIUSKO	INJ01H7_04	TURKEY CREEK	E. COLI
GREAT LAKES	40500011707	KOSCIUSKO	INJ01H7_T1005	OMAR-NEFF DITCH	IMPAIRED BIOTIC COMMUNITIES
GREAT LAKES	40500011707	KOSCIUSKO	INJ01H7_T1005	OMAR-NEFF DITCH	E. COLI
GREAT LAKES	40500011708	ELKHART	INJ01H8_01	TURKEY CREEK	E. COLI
GREAT LAKES	40500011708	ELKHART	INJ01H8_T1003	DAUSMAN DITCH	IMPAIRED BIOTIC COMMUNITIES
GREAT LAKES	40500011709	ELKHART	INJ01H9_01	TURKEY CREEK	E. COLI
GREAT LAKES	40500011506	NOBLE	INJ01HF6_T1005	GRETZINGER DITCH	E. COLI
GREAT LAKES	40500011506	NOBLE	INJ01HF6_T1005	GRETZINGER DITCH	IMPAIRED BIOTIC COMMUNITIES
GREAT LAKES	40500011801	ELKHART	INJ01J1_03	STONY CREEK	E. COLI
GREAT LAKES	40500011802	NOBLE	INJ01J2_03	ELKHART RIVER	E. COLI
GREAT LAKES	40500011802	NOBLE	INJ01J2_04	ELKHART RIVER	E. COLI
GREAT LAKES	40500011803	NOBLE	INJ01J3_01	SOLOMON CREEK	IMPAIRED BIOTIC COMMUNITIES
GREAT LAKES	40500011803	NOBLE	INJ01J3_01	SOLOMON CREEK	E. COLI
GREAT LAKES	40500011803	NOBLE	INJ01J3_T1001	IDEN BRANCH	E. COLI
GREAT LAKES	40500011804	ELKHART	INJ01J4_01	SOLOMON CREEK	E. COLI
GREAT LAKES	40500011804	KOSCIUSKO	INJ01J4_T1001	CROMWELL DITCH	NUTRIENTS
GREAT LAKES	40500011804	KOSCIUSKO	INJ01J4_T1001	CROMWELL DITCH	IMPAIRED BIOTIC COMMUNITIES
GREAT LAKES	40500011804	KOSCIUSKO	INJ01J4_T1001	CROMWELL DITCH	CHLORIDE
GREAT LAKES	40500011804	KOSCIUSKO	INJ01J4_T1001	CROMWELL DITCH	DISSOLVED OXYGEN
GREAT LAKES	40500011804	KOSCIUSKO	INJ01J4_T1001	CROMWELL DITCH	E. COLI
GREAT LAKES	40500011805	ELKHART	INJ01J5_01	ELKHART RIVER	E. COLI
GREAT LAKES	40500011805	ELKHART	INJ01J5_02	ELKHART RIVER	E. COLI
GREAT LAKES	40500011901	ELKHART	INJ01K1_01	ROCK RUN CREEK	E. COLI
GREAT LAKES	40500011902	ELKHART	INJ01K2_02	ROCK RUN CREEK	E. COLI
GREAT LAKES	40500011904	ELKHART	INJ01K4_01	ELKHART RIVER	E. COLI
GREAT LAKES	40500011904	ELKHART	INJ01K4_03	ELKHART RIVER	E. COLI

BASIN	HYDROLOGIC UNIT CODE	COUNTY	ASSESSMENT UNIT ID	ASSESSMENT UNIT NAME	CAUSE OF IMPAIRMENT
GREAT LAKES	40500011904	ELKHART	INJ01K4_03	ELKHART RIVER	PCBS (FISH TISSUE)
GREAT LAKES	40500012001	ELKHART	INJ01L1_01	SAINT JOSEPH RIVER	PCBS (FISH TISSUE)
GREAT LAKES	40500012002	ELKHART	INJ01L2_01	PINE CREEK	E. COLI
GREAT LAKES	40500012002	ELKHART	INJ01L2_01B	PINE CREEK - UNNAMED TRIBUTARY	E. COLI
GREAT LAKES	40500012002	ELKHART	INJ01L2_02	PINE CREEK	E. COLI
GREAT LAKES	40500012002	ELKHART	INJ01L2_T1001	INDIAN CREEK	E. COLI
GREAT LAKES	40500012004	ELKHART	INJ01L4_01	SAINT JOSEPH RIVER	IMPAIRED BIOTIC COMMUNITIES
GREAT LAKES	40500012004	ELKHART	INJ01L4_01	SAINT JOSEPH RIVER	PCBS (FISH TISSUE)
GREAT LAKES	40500012004	ELKHART	INJ01L4_02	SAINT JOSEPH RIVER	PCBS (FISH TISSUE)
GREAT LAKES	40500012101	ST JOSEPH	INJ01M1_01	GRIMES DITCH	NUTRIENTS
GREAT LAKES	40500012101	ST JOSEPH	INJ01M1_01	GRIMES DITCH	DISSOLVED OXYGEN
GREAT LAKES	40500012101	ST JOSEPH	INJ01M1_01	GRIMES DITCH	E. COLI
GREAT LAKES	40500012101	ST JOSEPH	INJ01M1_01	GRIMES DITCH	IMPAIRED BIOTIC COMMUNITIES
GREAT LAKES	4050001200020	KOSCIUSKO	INJ01M2_01	MAYER DITCH	NUTRIENTS
GREAT LAKES	4050001200020	KOSCIUSKO	INJ01M2_01	MAYER DITCH	IMPAIRED BIOTIC COMMUNITIES
GREAT LAKES	4050001200020	KOSCIUSKO	INJ01M2_01	MAYER DITCH	CHLORIDE
GREAT LAKES	4050001200020	KOSCIUSKO	INJ01M2_01	MAYER DITCH	DISSOLVED OXYGEN
GREAT LAKES	40500012102	ELKHART	INJ01M2_T1001	WISLER DITCH	AMMONIA
GREAT LAKES	40500012102	ELKHART	INJ01M2_T1001	WISLER DITCH	NUTRIENTS
GREAT LAKES	40500012102	ELKHART	INJ01M2_T1001	WISLER DITCH	IMPAIRED BIOTIC COMMUNITIES
GREAT LAKES	40500012103	ELKHART	INJ01M3_01	BAUGO CREEK	IMPAIRED BIOTIC COMMUNITIES
GREAT LAKES	40500012104	ELKHART	INJ01M4_01	BAUGO CREEK	E. COLI
GREAT LAKES	40500012104	ST JOSEPH	INJ01M4_T1003	ROGERS DITCH	E. COLI
GREAT LAKES	40500012201	ELKHART	INJ01N1_01	COBUS CREEK	E. COLI
GREAT LAKES	40500012201	ELKHART	INJ01N1_01	COBUS CREEK	IMPAIRED BIOTIC COMMUNITIES
GREAT LAKES	40500012202	ELKHART	INJ01N2_04	SAINT JOSEPH RIVER	PCBS (FISH TISSUE)
GREAT LAKES	40500012203	ST JOSEPH	INJ01N3_01	SAINT JOSEPH RIVER	PCBS (FISH TISSUE)
GREAT LAKES	40500012203	ST JOSEPH	INJ01N3_T1002	ELLER DITCH	E. COLI

BASIN	HYDROLOGIC UNIT CODE	COUNTY	ASSESSMENT UNIT ID	ASSESSMENT UNIT NAME	CAUSE OF IMPAIRMENT
GREAT LAKES	40500012203	ST JOSEPH	INJ01N3_T1002	ELLER DITCH	IMPAIRED BIOTIC COMMUNITIES
GREAT LAKES	40500012204	ST. JOSEPH	INJ01N4_01	ST. JOSEPH RIVER	PCBS (FISH TISSUE)
GREAT LAKES	40500012204	ST JOSEPH	INJ01N4_T1002	WILLOW CREEK	IMPAIRED BIOTIC COMMUNITIES
GREAT LAKES	40500012204	ST JOSEPH	INJ01N4_T1002	WILLOW CREEK	E. COLI
GREAT LAKES	40500012205	ST JOSEPH	INJ01N5_01	SAINT JOSEPH RIVER	PCBS (FISH TISSUE)
GREAT LAKES	40500012205	ST JOSEPH	INJ01N5_T1003	BOWMAN CREEK	IMPAIRED BIOTIC COMMUNITIES
GREAT LAKES	40500012205	ST JOSEPH	INJ01N5_T1003	BOWMAN CREEK	E. COLI
GREAT LAKES	40500012206	ST JOSEPH	INJ01N6_01	JUDY CREEK	E. COLI
GREAT LAKES	40500012206	ST JOSEPH	INJ01N6_02	JUDY CREEK	E. COLI
GREAT LAKES	40500012207	ST JOSEPH	INJ01N7_01	SAINT JOSEPH RIVER	PCBS (FISH TISSUE)
GREAT LAKES	40500012208	ST JOSEPH	INJ01N8_01	SAINT JOSEPH RIVER	PCBS (FISH TISSUE)
GREAT LAKES	40500012208	ST JOSEPH	INJ01N8_T1002	SAINT JOSEPH RIVER - UNNAMED TRIBUTARY	IMPAIRED BIOTIC COMMUNITIES
GREAT LAKES	4050001200020	KOSCIUSKO	INJ01P1023_00	WAWASEE, LAKE	PCBS (FISH TISSUE)
GREAT LAKES	4050001170030	LAGRANGE	INJ01P1025_00	OLIVER LAKE	PCBS (FISH TISSUE)
GREAT LAKES	4050001170030	LAGRANGE	INJ01P1026_00	OLIN LAKE	PCBS (FISH TISSUE)
GREAT LAKES	4050001090020	STEUBEN	INJ01P1036_00	SNOW LAKE	IMPAIRED BIOTIC COMMUNITIES
GREAT LAKES	4050001090020	STEUBEN	INJ01P1037_00	MARSH LAKE	TOTAL MERCURY (FISH TISSUE)
GREAT LAKES	4050001090020	STEUBEN	INJ01P1037_00	MARSH LAKE	IMPAIRED BIOTIC COMMUNITIES
GREAT LAKES	4050001090030	STEUBEN	INJ01P1038_00	JAMES, LAKE	PCBS (FISH TISSUE)
GREAT LAKES	4050001090030	STEUBEN	INJ01P1038_00	JAMES, LAKE	IMPAIRED BIOTIC COMMUNITIES
GREAT LAKES	4050001090030	STEUBEN	INJ01P1039_00	JIMMERSON LAKE	IMPAIRED BIOTIC COMMUNITIES
GREAT LAKES	4050001090030	STEUBEN	INJ01P1039_00	JIMMERSON LAKE	TOTAL MERCURY (FISH TISSUE)
GREAT LAKES	4050001090020	STEUBEN	INJ01P1050_00	BIG OTTER LAKE	IMPAIRED BIOTIC COMMUNITIES
GREAT LAKES	4050001090020	STEUBEN	INJ01P1053_00	SEVEN SISTERS LAKES	IMPAIRED BIOTIC COMMUNITIES
GREAT LAKES	4050001110040	STEUBEN	INJ01P1075_00	FOX LAKE	PCBS (FISH TISSUE)
GREAT LAKES	4050001110040	STEUBEN	INJ01P1080_00	LONG LAKE	PHOSPHORUS
GREAT LAKES	4050001110040	STEUBEN	INJ01P1082_00	PLEASANT LAKE	PCBS (FISH TISSUE)

BASIN	HYDROLOGIC UNIT CODE	COUNTY	ASSESSMENT UNIT ID	ASSESSMENT UNIT NAME	CAUSE OF IMPAIRMENT
GREAT LAKES	4050001110040	STEUBEN	INJ01P1083_00	MESERVE LAKE	IMPAIRED BIOTIC COMMUNITIES
GREAT LAKES	4050001110090	DEKALB	INJ01P1088_00	UPPER STORY LAKE	PCBS (FISH TISSUE)
GREAT LAKES	4050001110110	STEUBEN	INJ01P1091_00	MCCLISH LAKE	TOTAL MERCURY (FISH TISSUE)
GREAT LAKES	4050001110110	LAGRANGE	INJ01P1093_00	LAKE OF THE WOODS	TOTAL MERCURY (FISH TISSUE)
GREAT LAKES	4050001110110	LAGRANGE	INJ01P1093_00	LAKE OF THE WOODS	IMPAIRED BIOTIC COMMUNITIES
GREAT LAKES	4050001110110	LAGRANGE	INJ01P1098_00	PRETTY LAKE	TOTAL MERCURY (FISH TISSUE)
GREAT LAKES	4050001110110	LAGRANGE	INJ01P1101_00	LITTLE TURKEY LAKE	PHOSPHORUS
GREAT LAKES	4050001120030	LAGRANGE	INJ01P1132_00	ROYER LAKE	IMPAIRED BIOTIC COMMUNITIES
GREAT LAKES	4050001120030	LAGRANGE	INJ01P1133_00	FISH LAKE	IMPAIRED BIOTIC COMMUNITIES
GREAT LAKES	4050001090060	STEUBEN	INJ01P1144_00	LIME LAKE	IMPAIRED BIOTIC COMMUNITIES
GREAT LAKES	4050001120050	LAGRANGE	INJ01P1157_00	NORTH TWIN LAKE	IMPAIRED BIOTIC COMMUNITIES
GREAT LAKES	4050001150050	ELKHART	INJ01P1174_00	SIMONTON LAKE	PCBS (FISH TISSUE)
GREAT LAKES	4050001200020	KOSCIUSKO	INJ01P1184_00	HAMMOND LAKE	PHOSPHORUS
GREAT LAKES	4050001200020	KOSCIUSKO	INJ01P1186_00	ROTHENBERGER LAKE	PHOSPHORUS
GREAT LAKES	4050001200020	KOSCIUSKO	INJ01P1187_00	BARREL AND A HALF LAKE	PHOSPHORUS
GREAT LAKES	4050001200010	NOBLE	INJ01P1193_00	KNAPP LAKE	IMPAIRED BIOTIC COMMUNITIES
GREAT LAKES	4050001200010	NOBLE	INJ01P1195_00	HINDMAN LAKE	IMPAIRED BIOTIC COMMUNITIES
GREAT LAKES	4050001200010	NOBLE	INJ01P1196_00	GORDY LAKE	IMPAIRED BIOTIC COMMUNITIES
GREAT LAKES	4050001200010	NOBLE	INJ01P1198_00	VILLAGE LAKE	IMPAIRED BIOTIC COMMUNITIES
GREAT LAKES	4050001180050	NOBLE	INJ01P1208_00	LOWER LONG LAKE	PHOSPHORUS
GREAT LAKES	4050001180050	NOBLE	INJ01P1210_00	UPPER LONG LAKE	PHOSPHORUS
GREAT LAKES	4050001180030	NOBLE	INJ01P1211_00	PORT MITCHELL LAKE	PHOSPHORUS
GREAT LAKES	4050001180030	NOBLE	INJ01P1222_00	MILLER LAKE	PHOSPHORUS
GREAT LAKES	4050001180010	NOBLE	INJ01P1223_00	RIVIR LAKE	PCBS (FISH TISSUE)
GREAT LAKES	4050001180010	NOBLE	INJ01P1223_00	RIVIR LAKE	TOTAL MERCURY (FISH TISSUE)
GREAT LAKES	4050001180010	NOBLE	INJ01P1223_00	RIVIR LAKE	PHOSPHORUS
GREAT LAKES	4050001180010	NOBLE	INJ01P1224_00	MUD LAKE	PHOSPHORUS
GREAT LAKES	4050001180010	NOBLE	INJ01P1226_00	SAND LAKE	PHOSPHORUS

BASIN	HYDROLOGIC UNIT CODE	COUNTY	ASSESSMENT UNIT ID	ASSESSMENT UNIT NAME	CAUSE OF IMPAIRMENT
GREAT LAKES	4050001180010	NOBLE	INJ01P1228_00	DOCK LAKE	PHOSPHORUS
GREAT LAKES	4050001180010	NOBLE	INJ01P1232_00	LONG LAKE	PHOSPHORUS
GREAT LAKES	4050001170050	NOBLE	INJ01P1240_00	HENDERSON LAKE	PCBS (FISH TISSUE)
GREAT LAKES	4050001170060	NOBLE	INJ01P1248_00	SYLVAN LAKE	PCBS (FISH TISSUE)
GREAT LAKES	4050001170030	LAGRANGE	INJ01P1261_00	MESSICK LAKE	IMPAIRED BIOTIC COMMUNITIES
GREAT LAKES	4050001170030	LAGRANGE	INJ01P1262_00	HACKENBURG LAKE	IMPAIRED BIOTIC COMMUNITIES
GREAT LAKES	4050001170020	LAGRANGE	INJ01P1263_00	DALLAS LAKE	IMPAIRED BIOTIC COMMUNITIES
GREAT LAKES	4050001170020	LAGRANGE	INJ01P1267_00	WITMER LAKE	IMPAIRED BIOTIC COMMUNITIES
UPPER ILLINOIS RIVER	71200010104	ST JOSEPH	INK0114_02	POTATO CREEK (DOWNSTREAM OF WORSTER LAKE)	PCBS (FISH TISSUE)
UPPER ILLINOIS RIVER	71200010104	ST JOSEPH	INK0114_02	POTATO CREEK (DOWNSTREAM OF WORSTER LAKE)	E. COLI
UPPER ILLINOIS RIVER	71200010104	ST JOSEPH	INK0114_02	POTATO CREEK (UPSTREAM OF WORSTER LAKE)	IMPAIRED BIOTIC COMMUNITIES
UPPER ILLINOIS RIVER	71200010105	ST JOSEPH	INK0115_01	POTATO CREEK	IMPAIRED BIOTIC COMMUNITIES
UPPER ILLINOIS RIVER	71200010105	ST JOSEPH	INK0115_01	POTATO CREEK	PCBS (FISH TISSUE)
UPPER ILLINOIS RIVER	71200010106	ST JOSEPH	INK0116_T1001	PINE CREEK-HORACE MILLER DITCH	PCBS (FISH TISSUE)
UPPER ILLINOIS RIVER	71200010203	ST JOSEPH	INK0123_01	GEYER DITCH	PCBS (FISH TISSUE)
UPPER ILLINOIS RIVER	71200010203	ST JOSEPH	INK0123_01A	GEYER DITCH - UNNAMED TRIBUTARY	PCBS (FISH TISSUE)
UPPER ILLINOIS RIVER	71200010203	ST JOSEPH	INK0123_01B	GEYER DITCH - UNNAMED TRIBUTARY	PCBS (FISH TISSUE)
UPPER ILLINOIS RIVER	71200010203	ST JOSEPH	INK0123_01C	GEYER DITCH - UNNAMED TRIBUTARY	PCBS (FISH TISSUE)
UPPER ILLINOIS RIVER	71200010203	ST JOSEPH	INK0123_T1001	GEYER DITCH - UNNAMED TRIBUTARY	PCBS (FISH TISSUE)
UPPER ILLINOIS RIVER	71200010203	ST JOSEPH	INK0123_T1002	GEYER DITCH - UNNAMED TRIBUTARY	PCBS (FISH TISSUE)
UPPER ILLINOIS RIVER	71200010203	ST JOSEPH	INK0123_T1003	GEYER DITCH - UNNAMED TRIBUTAR	PCBS (FISH TISSUE)
UPPER ILLINOIS RIVER	71200010203	ST JOSEPH	INK0123_T1004	GEYER DITCH - UNNAMED TRIBUTAR	PCBS (FISH TISSUE)
UPPER ILLINOIS RIVER	71200010204	ST JOSEPH	INK0124_03	NIESPODZIANY DITCH	IMPAIRED BIOTIC COMMUNITIES
UPPER ILLINOIS RIVER	71200010206	ST JOSEPH	INK0126_01	KANKAKEE RIVER CANAL	IMPAIRED BIOTIC COMMUNITIES
UPPER ILLINOIS RIVER	71200010206	ST JOSEPH	INK0126_01	KANKAKEE RIVER CANAL	PCBS (FISH TISSUE)
UPPER ILLINOIS RIVER	71200010206	ST JOSEPH	INK0126_02	KANKAKEE RIVER - UNNAMED TRIBUTARY	IMPAIRED BIOTIC COMMUNITIES
UPPER ILLINOIS RIVER	71200010206	ST JOSEPH	INK0126_02A	KANKAKEE RIVER - UNNAMED TRIBUTARY	IMPAIRED BIOTIC COMMUNITIES

BASIN	HYDROLOGIC UNIT CODE	COUNTY	ASSESSMENT UNIT ID	ASSESSMENT UNIT NAME	CAUSE OF IMPAIRMENT
UPPER ILLINOIS RIVER	71200010208	LAPORTE	INK0128_01A	LITTLE KANKAKEE RIVER	IMPAIRED BIOTIC COMMUNITIES
UPPER ILLINOIS RIVER	71200010208	LAPORTE	INK0128_T1001	COLLINS DITCH	IMPAIRED BIOTIC COMMUNITIES
UPPER ILLINOIS RIVER	71200010209	ST JOSEPH	INK0129_M1001	KANKAKEE RIVER	PCBS (FISH TISSUE)
UPPER ILLINOIS RIVER	71200010209	ST JOSEPH	INK0129_M1001A	KANKAKEE RIVER CANAL - UNNAMED DITCH	PCBS (FISH TISSUE)
UPPER ILLINOIS RIVER	71200010209	ST JOSEPH	INK0129_M1001B	KANKAKEE RIVER - UNNAMED TRIBUTARY	PCBS (FISH TISSUE)
UPPER ILLINOIS RIVER	71200010209	ST JOSEPH	INK0129_M1001C	KANKAKEE RIVER - UNNAMED TRIBUTARY	PCBS (FISH TISSUE)
ILLINOIS RIVER	71200010209	ST. JOSEPH	INK0129_M1001D	KANKAKEE RIVER - UNNAMED TRIBUTARY	PCBS (FISH TISSUE)
UPPER ILLINOIS RIVER	71200010209	ST JOSEPH	INK0129_M1001E	KANKAKEE RIVER - UNNAMED TRIBUTARY	PCBS (FISH TISSUE)
UPPER ILLINOIS RIVER	71200010209	ST JOSEPH	INK0129_M1001F	KANKAKEE RIVER - UNNAMED TRIBUTARY	PCBS (FISH TISSUE)
UPPER ILLINOIS RIVER	71200010209	ST JOSEPH	INK0129_M1001G	KANKAKEE RIVER - UNNAMED TRIBUTARY	PCBS (FISH TISSUE)
UPPER ILLINOIS RIVER	71200010209	ST JOSEPH	INK0129_M1001H	KANKAKEE RIVER - UNNAMED TRIBUTARY	PCBS (FISH TISSUE)
UPPER ILLINOIS RIVER	71200010209	ST JOSEPH	INK0129_M1001I	KANKAKEE RIVER - UNNAMED TRIBUTARY	PCBS (FISH TISSUE)
UPPER ILLINOIS RIVER	71200010209	LAPORTE	INK0129_T1001	RHODA DITCH	PCBS (FISH TISSUE)
UPPER ILLINOIS RIVER	71200010209	ST JOSEPH	INK0129_T1001A	RHODA DITCH - UNNAMED TRIBUTARY	PCBS (FISH TISSUE)
UPPER ILLINOIS RIVER	71200010209	LAPORTE	INK0129_T1002	BARRINGER DITCH	PCBS (FISH TISSUE)
UPPER ILLINOIS RIVER	71200010209	ST JOSEPH	INK0129_T1003	KALE LAKE INLET	PCBS (FISH TISSUE)
UPPER ILLINOIS RIVER	71200010305	ST JOSEPH	INK0135_01	BUNCH DITCH, WEST BRANCH	IMPAIRED BIOTIC COMMUNITIES
UPPER ILLINOIS RIVER	71200010305	ST JOSEPH	INK0135_01A	BUNCH DITCH, WEST BRANCH - UNNAMED TRIBUTARY	IMPAIRED BIOTIC COMMUNITIES
UPPER ILLINOIS RIVER	71200010305	ST JOSEPH	INK0135_02	BUNCH DITCH, EAST BRANCH	IMPAIRED BIOTIC COMMUNITIES
UPPER ILLINOIS RIVER	71200010305	MARSHALL	INK0135_T1001	MATTINGLY DITCH	IMPAIRED BIOTIC COMMUNITIES
UPPER ILLINOIS RIVER	71200010306	KOSCIUSKO	INK0136_T1001	LAKE ARM	PH
UPPER ILLINOIS RIVER	71200010306	KOSCIUSKO	INK0136_T1001	LAKE ARM	NUTRIENTS
UPPER ILLINOIS RIVER	71200010306	KOSCIUSKO	INK0136_T1001	LAKE ARM	DISSOLVED OXYGEN
UPPER ILLINOIS RIVER	71200010306	KOSCIUSKO	INK0136_T1001	LAKE ARM	E. COLI
UPPER ILLINOIS RIVER	71200010306	KOSCIUSKO	INK0136_T1001	LAKE ARM	IMPAIRED BIOTIC COMMUNITIES
UPPER ILLINOIS RIVER	71200010403	LAPORTE	INK0143_01	TRAVIS DITCH	IMPAIRED BIOTIC COMMUNITIES

BASIN	HYDROLOGIC UNIT CODE	COUNTY	ASSESSMENT UNIT ID	ASSESSMENT UNIT NAME	CAUSE OF IMPAIRMENT
UPPER ILLINOIS RIVER	71200010403	LAPORTE	INK0143_01A	TRAVIS DITCH - UNNAMED TRIBUTARY	IMPAIRED BIOTIC COMMUNITIES
UPPER ILLINOIS RIVER	71200010405	LAPORTE	INK0145_M1002	KANKAKEE RIVER	IMPAIRED BIOTIC COMMUNITIES
UPPER ILLINOIS RIVER	71200010405	LAPORTE	INK0145_M1002	KANKAKEE RIVER	PCBS (FISH TISSUE)
UPPER ILLINOIS RIVER	71200010407	LA PORTE	INK0147_T1002	MILL CREEK - UNNAMED TRIBUTARY	E. COLI
UPPER ILLINOIS RIVER	71200010408	STARKE	INK0148_M1003	KANKAKEE RIVER	IMPAIRED BIOTIC COMMUNITIES
UPPER ILLINOIS RIVER	71200010408	STARKE	INK0148_M1003	KANKAKEE RIVER	PCBS (FISH TISSUE)
UPPER ILLINOIS RIVER	71200010503	MARSHALL	INK0153_01	YELLOW RIVER	PCBS (FISH TISSUE)
UPPER ILLINOIS RIVER	71200010503	MARSHALL	INK0153_T1001	CLIFTON BRANCH	PCBS (FISH TISSUE)
UPPER ILLINOIS RIVER	71200010503	MARSHALL	INK0153_T1002	LOWRY DITCH	PCBS (FISH TISSUE)
UPPER ILLINOIS RIVER	7120001060060	STARKE	INK0155_03	YELLOW RIVER	PCBS (FISH TISSUE)
UPPER ILLINOIS RIVER	71200010505	STARKE	INK0155_03A	YELLOW RIVER - UNNAMED DITCH (OAK GROVE, IN)	PCBS (FISH TISSUE)
UPPER ILLINOIS RIVER	71200010505	STARKE	INK0155_T1004	YELLOW RIVER - UNNAMED TRIBUTARY DITCH	PCBS (FISH TISSUE)
UPPER ILLINOIS RIVER	71200010505	STARKE	INK0155_T1005	BOLEN DITCH	PCBS (FISH TISSUE)
UPPER ILLINOIS RIVER	71200010505	STARKE	INK0155_T1006	YELLOW RIVER - UNNAMED TRIBUTARY	PCBS (FISH TISSUE)
UPPER ILLINOIS RIVER	71200010506	STARKE	INK0156_01	YELLOW RIVER	PCBS (FISH TISSUE)
UPPER ILLINOIS RIVER	71200010506	STARKE	INK0156_T1001	YELLOW RIVER - UNNAMED TRIBUTARY	PCBS (FISH TISSUE)
UPPER ILLINOIS RIVER	71200010506	STARKE	INK0156_T1002	CANNON DITCH	PCBS (FISH TISSUE)
UPPER ILLINOIS RIVER	71200010506	STARKE	INK0156_T1003	CAVANAUGH DITCH	PCBS (FISH TISSUE)
UPPER ILLINOIS RIVER	71200010704	STARKE	INK0174_M1004	KANKAKEE RIVER	IMPAIRED BIOTIC COMMUNITIES
UPPER ILLINOIS RIVER	71200010704	STARKE	INK0174_M1004	KANKAKEE RIVER	PCBS (FISH TISSUE)
UPPER ILLINOIS RIVER	71200010705	STARKE	INK0175_M1005	KANKAKEE RIVER	IMPAIRED BIOTIC COMMUNITIES
UPPER ILLINOIS RIVER	71200010705	STARKE	INK0175_M1005	KANKAKEE RIVER - UNNAMED TRIBUTARY	PCBS (FISH TISSUE)
UPPER ILLINOIS RIVER	71200010804	LA PORTE	INK0184_01	PITNER DITCH	E. COLI
UPPER ILLINOIS RIVER	71200010806	STARKE	INK0186_M1006	KANKAKEE RIVER	IMPAIRED BIOTIC COMMUNITIES
UPPER ILLINOIS RIVER	71200010806	STARKE	INK0186_M1006	KANKAKEE RIVER	PCBS (FISH TISSUE)
UPPER ILLINOIS RIVER	71200010807	JASPER	INK0187_M1007	KANKAKEE RIVER	IMPAIRED BIOTIC COMMUNITIES

BASIN	HYDROLOGIC UNIT CODE	COUNTY	ASSESSMENT UNIT ID	ASSESSMENT UNIT NAME	CAUSE OF IMPAIRMENT
UPPER ILLINOIS RIVER	71200010807	LAPORTE	INK0187_M1007	KANKAKEE RIVER	PCBS (FISH TISSUE)
UPPER ILLINOIS RIVER	71200010809	JASPER	INK0189_M1008	KANKAKEE RIVER	PCBS (FISH TISSUE)
UPPER ILLINOIS RIVER	71200010809	PORTER	INK0189_M1008A	KANKAKEE RIVER - UNNAMED TRIBUTARY	PCBS (FISH TISSUE)
UPPER ILLINOIS RIVER	71200010809	PORTER	INK0189_M1008B	KANKAKEE RIVER - UNNAMED TRIBUTARY	PCBS (FISH TISSUE)
UPPER ILLINOIS RIVER	71200010809	PORTER	INK0189_M1008C	KANKAKEE RIVER - UNNAMED TRIBUTARY	PCBS (FISH TISSUE)
UPPER ILLINOIS RIVER	71200010901	JASPER	INK0191_01	WOLF CREEK	PCBS (FISH TISSUE)
UPPER ILLINOIS RIVER	71200010901	JASPER	INK0191_T1001	LATERAL NO. 77	PCBS (FISH TISSUE)
UPPER ILLINOIS RIVER	71200010901	JASPER	INK0191_T1002	SCHRADER DITCH	PCBS (FISH TISSUE)
UPPER ILLINOIS RIVER	71200010901	JASPER	INK0191_T1003	WOLF CREEK - UNNAMED TRIBUTARY (WHEATFIELD, IN)	PCBS (FISH TISSUE)
UPPER ILLINOIS RIVER	71200010902	JASPER	INK0192_01	WOLF CREEK	PCBS (FISH TISSUE)
UPPER ILLINOIS RIVER	71200010902	JASPER	INK0192_01	WOLF CREEK	DISSOLVED OXYGEN
UPPER ILLINOIS RIVER	71200010902	JASPER	INK0192_T1001	WOLF CREEK	PCBS (FISH TISSUE)
UPPER ILLINOIS RIVER	71200010902	JASPER	INK0192_T1002	WOLF CREEK	PCBS (FISH TISSUE)
UPPER ILLINOIS RIVER	71200010903	JASPER	INK0193_01	HODGE DITCH	DISSOLVED OXYGEN
UPPER ILLINOIS RIVER	71200010903	JASPER	INK0193_02	HODGE DITCH	DISSOLVED OXYGEN
UPPER ILLINOIS RIVER	71200010903	JASPER	INK0193_T1001	JAMES DITCH	DISSOLVED OXYGEN
UPPER ILLINOIS RIVER	71200010903	JASPER	INK0193_T1002	DELEHANTY DITCH	DISSOLVED OXYGEN
UPPER ILLINOIS RIVER	71200010903	JASPER	INK0193_T1003	JAMES DITCH	DISSOLVED OXYGEN
UPPER ILLINOIS RIVER	71200010903	JASPER	INK0193_T1003	JAMES DITCH	IMPAIRED BIOTIC COMMUNITIES
UPPER ILLINOIS RIVER	71200011001	LA PORTE	INK01A1_03	SLOCUM DITCH	IMPAIRED BIOTIC COMMUNITIES
UPPER ILLINOIS RIVER	71200011002	PORTER	INK01A2_01	CROOKED CREEK, WEST BRANCH	IMPAIRED BIOTIC COMMUNITIES
UPPER ILLINOIS RIVER	71200011002	PORTER	INK01A2_T1001	CROOKED CREEK, WEST BRANCH - UNNAMED TRIBUTARY	IMPAIRED BIOTIC COMMUNITIES
UPPER ILLINOIS RIVER	71200011003	PORTER	INK01A3_03	CROOKED CREEK - UNNAMED TRIBUTARY	PCBS (FISH TISSUE)
UPPER ILLINOIS RIVER	71200011003	PORTER	INK01A3_03	CROOKED CREEK - UNNAMED TRIBUTARY	IMPAIRED BIOTIC COMMUNITIES
UPPER ILLINOIS RIVER	71200011003	LAPORTE	INK01A3_T1005	FORBES DITCH	IMPAIRED BIOTIC COMMUNITIES
UPPER ILLINOIS RIVER	71200011003	LAPORTE	INK01A3_T1006	CROOKED CREEK	IMPAIRED BIOTIC COMMUNITIES

BASIN	HYDROLOGIC UNIT CODE	COUNTY	ASSESSMENT UNIT ID	ASSESSMENT UNIT NAME	CAUSE OF IMPAIRMENT
UPPER ILLINOIS RIVER	71200011004	PORTER	INK01A4_01	CROOKED CREEK	E. COLI
UPPER ILLINOIS RIVER	71200011004	PORTER	INK01A4_01	CROOKED CREEK	IMPAIRED BIOTIC COMMUNITIES
UPPER ILLINOIS RIVER	71200011004	PORTER	INK01A4_01	CROOKED CREEK	PCBS (FISH TISSUE)
UPPER ILLINOIS RIVER	71200011004	PORTER	INK01A4_T1001	CROOKED CREEK	IMPAIRED BIOTIC COMMUNITIES
UPPER ILLINOIS RIVER	71200011004	PORTER	INK01A4_T1002	KOSELKE DITCH - UNNAMED TRIBUTARY	IMPAIRED BIOTIC COMMUNITIES
UPPER ILLINOIS RIVER	71200011004	PORTER	INK01A4_T1003	KOSELKE DITCH	IMPAIRED BIOTIC COMMUNITIES
UPPER ILLINOIS RIVER	71200011004	PORTER	INK01A4_T1003A	KOSELKE DITCH - UNNAMED TRIBUTARY	IMPAIRED BIOTIC COMMUNITIES
UPPER ILLINOIS RIVER	71200011006	PORTER	INK01A6_01	HEINOLD DITCH - UNNAMED TRIBUTARY	PCBS (FISH TISSUE)
UPPER ILLINOIS RIVER	71200011007	PORTER	INK01A7_01	COBB DITCH	E. COLI
UPPER ILLINOIS RIVER	71200011007	PORTER	INK01A7_01	COBB DITCH	IMPAIRED BIOTIC COMMUNITIES
UPPER ILLINOIS RIVER	71200011007	PORTER	INK01A7_02	COBB DITCH	IMPAIRED BIOTIC COMMUNITIES
UPPER ILLINOIS RIVER	71200011007	PORTER	INK01A7_03	LUDINGTON DITCH	IMPAIRED BIOTIC COMMUNITIES
UPPER ILLINOIS RIVER	71200011007	PORTER	INK01A7_T1001	SELVERS CREEK	IMPAIRED BIOTIC COMMUNITIES
UPPER ILLINOIS RIVER	71200011007	PORTER	INK01A7_T1001	SELVERS CREEK	E. COLI
UPPER ILLINOIS RIVER	71200011010	PORTER	INK01AA_M1009	KANKAKEE RIVER	PCBS (FISH TISSUE)
UPPER ILLINOIS RIVER	71200011010	PORTER	INK01AA_T1002	BREYFOGEL DITCH	IMPAIRED BIOTIC COMMUNITIES
UPPER ILLINOIS RIVER	71200011010	PORTER	INK01AA_T1003	COBB CREEK - UNNAMED TRIBUTARY (HEBRON, IN)	IMPAIRED BIOTIC COMMUNITIES
UPPER ILLINOIS RIVER	71200011103	NEWTON	INK01B3_01	HIBLER DITCH - UNNAMED TRIBUTARY	PCBS (FISH TISSUE)
UPPER ILLINOIS RIVER	71200011103	NEWTON	INK01B3_M1010	KANKAKEE RIVER	PCBS (FISH TISSUE)
UPPER ILLINOIS RIVER	71200011204	LAKE	INK01C4_06	WILLIAMS DITCH	PCBS (FISH TISSUE)
UPPER ILLINOIS RIVER	71200011205	NEWTON	INK01C5_M1011	KANKAKEE RIVER	PCBS (FISH TISSUE)
UPPER ILLINOIS RIVER	71200011205	LAKE	INK01C5_M1011A	KANKAKEE RIVER - UNNAMED TRIBUTARY	PCBS (FISH TISSUE)
UPPER ILLINOIS RIVER	71200011205	LAKE	INK01C5_M1011B	KANKAKEE RIVER - UNNAMED TRIBUTARY	PCBS (FISH TISSUE)
UPPER ILLINOIS RIVER	71200011205	LAKE	INK01C5_T1001	KANKAKEE RIVER - UNNAMED TRIBUTARY	PCBS (FISH TISSUE)
UPPER ILLINOIS RIVER	71200011205	LAKE	INK01C5_T1002	KANKAKEE RIVER - UNNAMED TRIBUTARY	PCBS (FISH TISSUE)
UPPER ILLINOIS RIVER	71200011205	NEWTON	INK01C5_T1003	BOGUS ISLAND DITCH	PCBS (FISH TISSUE)

BASIN	HYDROLOGIC UNIT CODE	COUNTY	ASSESSMENT UNIT ID	ASSESSMENT UNIT NAME	CAUSE OF IMPAIRMENT
UPPER ILLINOIS RIVER	71200011205	LAKE	INK01C5_T1004	KANKAKEE RIVER - UNNAMED TRIBUTARY	PCBS (FISH TISSUE)
UPPER ILLINOIS RIVER	71200011205	LAKE	INK01C5_T1005	BEST DITCH	PCBS (FISH TISSUE)
UPPER ILLINOIS RIVER	71200011301	LAKE	INK01D1_04	STONY RUN, EAST BRANCH	IMPAIRED BIOTIC COMMUNITIES
UPPER ILLINOIS RIVER	71200011301	LAKE	INK01D1_T1004	STONY RUN, EAST BRANCH - UNNAMED TRIBUTARY	CHLORIDE
UPPER ILLINOIS RIVER	71200011301	LAKE	INK01D1_T1004	STONY RUN, EAST BRANCH - UNNAMED TRIBUTARY	NUTRIENTS
UPPER ILLINOIS RIVER	71200011302	LAKE	INK01D2_03	STONY RUN HEADWATER	IMPAIRED BIOTIC COMMUNITIES
UPPER ILLINOIS RIVER	71200011305	LAKE	INK01D5_01	SINGLETON DITCH	IMPAIRED BIOTIC COMMUNITIES
UPPER ILLINOIS RIVER	71200011305	LAKE	INK01D5_T1001	LITTLE DITCH	IMPAIRED BIOTIC COMMUNITIES
UPPER ILLINOIS RIVER	71200011305	LAKE	INK01D5_T1002	BRYANT DITCH	IMPAIRED BIOTIC COMMUNITIES
UPPER ILLINOIS RIVER	71200011305	LAKE	INK01D5_T1003	VANATTI DITCH	IMPAIRED BIOTIC COMMUNITIES
UPPER ILLINOIS RIVER	71200011306	LAKE	INK01D6_05	CEDAR CREEK	IMPAIRED BIOTIC COMMUNITIES
UPPER ILLINOIS RIVER	71200011306	LAKE	INK01D6_06	CEDAR LAKE (DOWNSTREAM OF CEDAR LAKE)	IMPAIRED BIOTIC COMMUNITIES
UPPER ILLINOIS RIVER	71200011306	LAKE	INK01D6_07	CEDAR CREEK	IMPAIRED BIOTIC COMMUNITIES
UPPER ILLINOIS RIVER	71200011306	LAKE	INK01D6_T1004	FOSS DITCH	IMPAIRED BIOTIC COMMUNITIES
UPPER ILLINOIS RIVER	71200011307	LAKE	INK01D7_03	BROWN DITCH	IMPAIRED BIOTIC COMMUNITIES
UPPER ILLINOIS RIVER	71200011307	LAKE	INK01D7_04	BROWN DITCH	IMPAIRED BIOTIC COMMUNITIES
UPPER ILLINOIS RIVER	71200011307	LAKE	INK01D7_T1004	BROWN DITCH - UNNAMED TRIBUTARY	IMPAIRED BIOTIC COMMUNITIES
UPPER ILLINOIS RIVER	71200011307	LAKE	INK01D7_T1005	TULLY DITCH	DISSOLVED OXYGEN
UPPER ILLINOIS RIVER	71200011307	LAKE	INK01D7_T1005	TULLY DITCH	IMPAIRED BIOTIC COMMUNITIES
UPPER ILLINOIS RIVER	71200011308	LAKE	INK01D8_T1006	BULL RUN	NUTRIENTS
UPPER ILLINOIS RIVER	71200011308	LAKE	INK01D8_T1008	WEST CREEK - UNNAMED TRIBUTARY	IMPAIRED BIOTIC COMMUNITIES
UPPER ILLINOIS RIVER	71200011308	LAKE	INK01D8_T1009	WEST CREEK - UNNAMED TRIBUTARY	IMPAIRED BIOTIC COMMUNITIES
UPPER ILLINOIS RIVER	71200011308	LAKE	INK01D8_T1010	WEST CREEK - UNNAMED TRIBUTARY	IMPAIRED BIOTIC COMMUNITIES
UPPER ILLINOIS RIVER	71200011309	LAKE	INK01D9_03	WEST CREEK	IMPAIRED BIOTIC COMMUNITIES
UPPER ILLINOIS RIVER	71200011309	LAKE	INK01D9_03	WEST CREEK	E. COLI
UPPER ILLINOIS RIVER	71200011309	LAKE	INK01D9_T1009	WEST CREEK - UNNAMED TRIBUTARY	IMPAIRED BIOTIC COMMUNITIES

BASIN	HYDROLOGIC UNIT CODE	COUNTY	ASSESSMENT UNIT ID	ASSESSMENT UNIT NAME	CAUSE OF IMPAIRMENT
UPPER ILLINOIS RIVER	71200011309	LAKE	INK01D9_T1010	WEST CREEK - UNNAMED TRIBUTARY	IMPAIRED BIOTIC COMMUNITIES
UPPER ILLINOIS RIVER	71200011309	LAKE	INK01D9_T1011	WEST CREEK - UNNAMED TRIBUTARY	IMPAIRED BIOTIC COMMUNITIES
UPPER ILLINOIS RIVER	71200011309	LAKE	INK01D9_T1012	WEST CREEK - UNNAMED TRIBUTARY	IMPAIRED BIOTIC COMMUNITIES
UPPER ILLINOIS RIVER	71200011309	LAKE	INK01D9_T1013	WEST CREEK - UNNAMED TRIBUTARY	IMPAIRED BIOTIC COMMUNITIES
UPPER ILLINOIS RIVER	71200011309	LAKE	INK01D9_T1014	WEST CREEK - UNNAMED TRIBUTARY	IMPAIRED BIOTIC COMMUNITIES
UPPER ILLINOIS RIVER	71200011309	LAKE	INK01D9_T1014A	WEST CREEK - UNNAMED TRIBUTARY	IMPAIRED BIOTIC COMMUNITIES
UPPER ILLINOIS RIVER	71200011309	LAKE	INK01D9_T1015	WEST CREEK - UNNAMED TRIBUTARY	IMPAIRED BIOTIC COMMUNITIES
UPPER ILLINOIS RIVER	71200011310	LAKE	INK01DA_T1001	WEST CREEK - UNNAMED TRIBUTARY	IMPAIRED BIOTIC COMMUNITIES
UPPER ILLINOIS RIVER	71200011311	LAKE	INK01DB_T1001	BRUCE DITCH	IMPAIRED BIOTIC COMMUNITIES
UPPER ILLINOIS RIVER	71200011311	LAKE	INK01DB_T1002	BRUCE DITCH - UNNAMED TRIBUTARY	IMPAIRED BIOTIC COMMUNITIES
UPPER ILLINOIS RIVER	71200011311	LAKE	INK01DB_T1003	BAILEY DITCH	IMPAIRED BIOTIC COMMUNITIES
UPPER ILLINOIS RIVER	7120001130060	LAKE	INK01P1022_00	CEDAR LAKE	PCBS (FISH TISSUE)
UPPER ILLINOIS RIVER	7120001030050	LAPORTE	INK01P1031_00	STONE LAKE	PCBS (FISH TISSUE)
UPPER ILLINOIS RIVER	7120001040010	STARKE	INK01P1036_00	KOONTZ LAKE	PHOSPHORUS
UPPER ILLINOIS RIVER	7120001060080	MARSHALL	INK01P1037_00	LAWRENCE LAKE	IMPAIRED BIOTIC COMMUNITIES
UPPER ILLINOIS RIVER	7120001060080	MARSHALL	INK01P1038_00	MYERS LAKE	IMPAIRED BIOTIC COMMUNITIES
UPPER ILLINOIS RIVER	7120001060080	MARSHALL	INK01P1040_00	COOK LAKE	PHOSPHORUS
UPPER ILLINOIS RIVER	7120001060080	MARSHALL	INK01P1041_00	KREIGHBAUM LAKE	PHOSPHORUS
UPPER ILLINOIS RIVER	7120001010050	ST JOSEPH	INK01P1055_00	NORTH CHAIN LAKE	PCBS (FISH TISSUE)
UPPER ILLINOIS RIVER	7120001010050	ST JOSEPH	INK01P1055_00	NORTH CHAIN LAKE	TOTAL MERCURY (FISH TISSUE)
UPPER ILLINOIS RIVER	7120001010130	LAPORTE	INK01P1059_00	UPPER FISH LAKE	PHOSPHORUS
UPPER ILLINOIS RIVER	7120001010130	LAPORTE	INK01P1060_00	LOWER FISH LAKE	PCBS (FISH TISSUE)
UPPER ILLINOIS RIVER	7120001020040	ST JOSEPH	INK01P1066_00	WORSTER LAKE	PCBS (FISH TISSUE)
UPPER ILLINOIS RIVER	7120001050060	ST JOSEPH	INK01P1068_00	PLEASANT LAKE	PHOSPHORUS
UPPER ILLINOIS RIVER	7120001050060	ST JOSEPH	INK01P1069_00	RIDDLES LAKE	PHOSPHORUS
UPPER ILLINOIS RIVER	7120001050090	MARSHALL	INK01P1073_00	LAKE OF THE WOODS	PCBS (FISH TISSUE)

BASIN	HYDROLOGIC UNIT CODE	COUNTY	ASSESSMENT UNIT ID	ASSESSMENT UNIT NAME	CAUSE OF IMPAIRMENT
UPPER ILLINOIS RIVER	7120001050090	MARSHALL	INK01P1073_00	LAKE OF THE WOODS	PHOSPHORUS
UPPER ILLINOIS RIVER	7120001060070	MARSHALL	INK01P1074_00	GILBERT LAKE	PHOSPHORUS
UPPER ILLINOIS RIVER	7120001060070	MARSHALL	INK01P1075_00	FLAT LAKE	PHOSPHORUS
UPPER ILLINOIS RIVER	7120001060010	MARSHALL	INK01P1076_00	DIXON LAKE	PHOSPHORUS
UPPER ILLINOIS RIVER	7120001070010	STARKE	INK01P1078_00	BASS LAKE	PCBS (FISH TISSUE)
UPPER ILLINOIS RIVER	7120001090060	PORTER	INK01P1089_00	FLINT LAKE	PCBS (FISH TISSUE)
UPPER ILLINOIS RIVER	7120001090060	PORTER	INK01P1089_00	FLINT LAKE	TOTAL MERCURY (FISH TISSUE)
UPPER ILLINOIS RIVER	7120001090060	PORTER	INK01P1091_00	LONG LAKE	PCBS (FISH TISSUE)
UPPER ILLINOIS RIVER	7120001090060	PORTER	INK01P1091_00	LONG LAKE	TOTAL MERCURY (FISH TISSUE)
UPPER ILLINOIS RIVER	71200020204	JASPER	INK0224_01	CARPENTER CREEK	CHLORIDE
UPPER ILLINOIS RIVER	71200020204	JASPER	INK0224_01	CARPENTER CREEK	NUTRIENTS
UPPER ILLINOIS RIVER	71200020205	JASPER	INK0225_02	CARPENTER CREEK	DISSOLVED OXYGEN
UPPER ILLINOIS RIVER	71200020205	JASPER	INK0225_02	CARPENTER CREEK	NUTRIENTS
UPPER ILLINOIS RIVER	71200020205	JASPER	INK0225_02	CARPENTER CREEK	CHLORIDE
UPPER ILLINOIS RIVER	71200020205	JASPER	INK0225_T1011	MAY DITCH	IMPAIRED BIOTIC COMMUNITIES
UPPER ILLINOIS RIVER	71200020206	JASPER	INK0226_05	SLOUGH CREEK	PCBS (FISH TISSUE)
UPPER ILLINOIS RIVER	71200020206	JASPER	INK0226_T1001	SLOUGH CREEK	PCBS (FISH TISSUE)
UPPER ILLINOIS RIVER	71200020206	JASPER	INK0226_T1002	BICE DITCH	PCBS (FISH TISSUE)
UPPER ILLINOIS RIVER	71200020206	JASPER	INK0226_T1005	SLOUGH CREEK-UNNAMED TRIBUTARY	PCBS (FISH TISSUE)
UPPER ILLINOIS RIVER	71200020301	JASPER	INK0231_T1002	ROWAN DITCH	NUTRIENTS
UPPER ILLINOIS RIVER	71200020301	JASPER	INK0231_T1002	ROWAN DITCH	DISSOLVED OXYGEN
UPPER ILLINOIS RIVER	71200020305	JASPER	INK0235_01	IROQUOIS RIVER	PCBS (FISH TISSUE)
UPPER ILLINOIS RIVER	71200020305	JASPER	INK0235_02	IROQUOIS RIVER	PCBS (FISH TISSUE)
UPPER ILLINOIS RIVER	71200020401	NEWTON	INK0241_01	CURTIS CREEK	IMPAIRED BIOTIC COMMUNITIES
UPPER ILLINOIS RIVER	71200020401	NEWTON	INK0241_01	CURTIS CREEK	CHLORIDE
UPPER ILLINOIS RIVER	71200020401	JASPER	INK0241_T1004	YEOMAN DITCH	CHLORIDE

BASIN	HYDROLOGIC UNIT CODE	COUNTY	ASSESSMENT UNIT ID	ASSESSMENT UNIT NAME	CAUSE OF IMPAIRMENT
UPPER ILLINOIS RIVER	71200020402	JASPER	INK0242_01	IROQUOIS RIVER	CHLORIDE
UPPER ILLINOIS RIVER	71200020402	JASPER	INK0242_01	IROQUOIS RIVER	DISSOLVED OXYGEN
UPPER ILLINOIS RIVER	71200020402	NEWTON	INK0242_01	IROQUOIS RIVER	IMPAIRED BIOTIC COMMUNITIES
UPPER ILLINOIS RIVER	71200020402	JASPER	INK0242_01	IROQUOIS RIVER	NUTRIENTS
UPPER ILLINOIS RIVER	71200020402	JASPER	INK0242_01	IROQUOIS RIVER	PCBS (FISH TISSUE)
UPPER ILLINOIS RIVER	71200020403	NEWTON	INK0243_T1003	WEIS DITCH	DISSOLVED OXYGEN
UPPER ILLINOIS RIVER	71200020403	NEWTON	INK0243_T1003	WEIS DITCH	IMPAIRED BIOTIC COMMUNITIES
UPPER ILLINOIS RIVER	71200020405	NEWTON	INK0245_01	IROQUOIS RIVER	IMPAIRED BIOTIC COMMUNITIES
UPPER ILLINOIS RIVER	71200020405	NEWTON	INK0245_01	IROQUOIS RIVER	PCBS (FISH TISSUE)
UPPER ILLINOIS RIVER	71200020405	JASPER	INK0245_T1002	SIMONIN DITCH	DISSOLVED OXYGEN
UPPER ILLINOIS RIVER	71200020501	NEWTON	INK0251_01	THOMPSON DITCH	DISSOLVED OXYGEN
UPPER ILLINOIS RIVER	71200020501	NEWTON	INK0251_01	THOMPSON DITCH	NUTRIENTS
UPPER ILLINOIS RIVER	71200020501	NEWTON	INK0251_02	CHIZUM DITCH	DISSOLVED OXYGEN
UPPER ILLINOIS RIVER	71200020501	NEWTON	INK0251_02	CHIZUM DITCH	IMPAIRED BIOTIC COMMUNITIES
UPPER ILLINOIS RIVER	71200020501	NEWTON	INK0251_02	CHIZUM DITCH	NUTRIENTS
UPPER ILLINOIS RIVER	71200020502	NEWTON	INK0252_03	HAMBRIDGE DITCH	IMPAIRED BIOTIC COMMUNITIES
UPPER ILLINOIS RIVER	71200020502	NEWTON	INK0252_04	WHALEY DITCH	IMPAIRED BIOTIC COMMUNITIES
UPPER ILLINOIS RIVER	71200020503	NEWTON	INK0253_01	IROQUOIS RIVER-UNNAMED TRIBUTARY	PCBS (FISH TISSUE)
UPPER ILLINOIS RIVER	71200020504	NEWTON	INK0254_01	MONTGOMERY DITCH	E. COLI
UPPER ILLINOIS RIVER	71200020504	BENTON	INK0254_T1001	MONTGOMERY DITCH	IMPAIRED BIOTIC COMMUNITIES
UPPER ILLINOIS RIVER	71200020505	NEWTON	INK0255_T1005	TALLEY DITCH	IMPAIRED BIOTIC COMMUNITIES
UPPER ILLINOIS RIVER	71200020505	NEWTON	INK0255_T1007	MONTGOMERY DITCH	NUTRIENTS
UPPER ILLINOIS RIVER	71200020505	NEWTON	INK0255_T1007	MONTGOMERY DITCH	IMPAIRED BIOTIC COMMUNITIES
UPPER ILLINOIS RIVER	71200020505	NEWTON	INK0255_T1007	MONTGOMERY DITCH	DISSOLVED OXYGEN
UPPER ILLINOIS RIVER	71200020505	NEWTON	INK0255_T1008	MORRISON DITCH	IMPAIRED BIOTIC COMMUNITIES
UPPER ILLINOIS RIVER	71200020505	NEWTON	INK0255_T1008	MORRISON DITCH	NUTRIENTS

BASIN	HYDROLOGIC UNIT CODE	COUNTY	ASSESSMENT UNIT ID	ASSESSMENT UNIT NAME	CAUSE OF IMPAIRMENT
UPPER ILLINOIS RIVER	71200020505	NEWTON	INK0255_T1008	MORRISON DITCH	DISSOLVED OXYGEN
UPPER ILLINOIS RIVER	71200020507	NEWTON	INK0257_04	IROQUOIS RIVER	PCBS (FISH TISSUE)
UPPER ILLINOIS RIVER	71200020704	BENTON	INK0274_T1001	MINIER LATERAL	E. COLI
UPPER ILLINOIS RIVER	71200020705	BENTON	INK0275_01	SUGAR CREEK	PCBS (FISH TISSUE)
UPPER ILLINOIS RIVER	71200020705	BENTON	INK0275_T1001	SUGAR CREEK-UNNAMED TRIBUTARY	PCBS (FISH TISSUE)
UPPER ILLINOIS RIVER	71200020705	BENTON	INK0275_T1002	SUGAR CREEK-UNNAMED TRIBUTARY	PCBS (FISH TISSUE)
UPPER ILLINOIS RIVER	71200020705	BENTON	INK0275_T1003	SUGAR CREEK-UNNAMED TRIBUTARY	PCBS (FISH TISSUE)
UPPER ILLINOIS RIVER	71200020705	BENTON	INK0275_T1004	SUGAR CREEK-UNNAMED TRIBUTARY	PCBS (FISH TISSUE)
UPPER ILLINOIS RIVER	71200020705	BENTON	INK0275_T1005	SUGAR CREEK-UNNAMED TRIBUTARY	PCBS (FISH TISSUE)
UPPER ILLINOIS RIVER	71200020705	BENTON	INK0275_T1006	SUGAR CREEK-UNNAMED TRIBUTARY	PCBS (FISH TISSUE)
UPPER ILLINOIS RIVER	71200021301	NEWTON	INK02D1_02	WENTWORTH CREEK	IMPAIRED BIOTIC COMMUNITIES
UPPER ILLINOIS RIVER	71200021302	NEWTON	INK02D2_01	BEAVER CREEK	PCBS (FISH TISSUE)
UPPER ILLINOIS RIVER	71200021302	NEWTON	INK02D2_01	BEAVER CREEK	IMPAIRED BIOTIC COMMUNITIES
UPPER ILLINOIS RIVER	71200021302	NEWTON	INK02D2_T1001	SHEEP DITCH	PCBS (FISH TISSUE)
UPPER ILLINOIS RIVER	71200021302	NEWTON	INK02D2_T1003	BEAVER CREEK-UNNAMED TRIBUTARY	PCBS (FISH TISSUE)
UPPER ILLINOIS RIVER	71200021302	NEWTON	INK02D2_T1004	DEARDURFF DITCH	PCBS (FISH TISSUE)
UPPER ILLINOIS RIVER	71200021304	NEWTON	INK02D4_01	HOUSEWORTH DITCH	DISSOLVED OXYGEN
UPPER ILLINOIS RIVER	71200021304	NEWTON	INK02D4_01	HOUSEWORTH DITCH	IMPAIRED BIOTIC COMMUNITIES
UPPER ILLINOIS RIVER	71200030304	LAKE	INK0333_01	CADY MARSH DITCH	NUTRIENTS
UPPER ILLINOIS RIVER	71200030304	LAKE	INK0333_01	CADY MARSH DITCH	CHLORIDE
UPPER ILLINOIS RIVER	71200030304	LAKE	INK0333_01	CADY MARSH DITCH	E. COLI
UPPER ILLINOIS RIVER	71200030304	LAKE	INK0333_01	CADY MARSH DITCH	IMPAIRED BIOTIC COMMUNITIES
UPPER ILLINOIS RIVER	71200030304	LAKE	INK0334_02	HART DITCH	IMPAIRED BIOTIC COMMUNITIES
UPPER ILLINOIS RIVER	71200030304	LAKE	INK0334_02	HART DITCH	NUTRIENTS
UPPER ILLINOIS RIVER	71200030304	LAKE	INK0334_02	HART DITCH	CHLORIDE
UPPER ILLINOIS RIVER	71200030304	LAKE	INK0334_02	HART DITCH	E. COLI

BASIN	HYDROLOGIC UNIT CODE	COUNTY	ASSESSMENT UNIT ID	ASSESSMENT UNIT NAME	CAUSE OF IMPAIRMENT
UPPER ILLINOIS RIVER	71200030304	LAKE	INK0334_T1002	DYER DITCH	E. COLI
UPPER ILLINOIS RIVER	71200030304	LAKE	INK0334_T1002	DYER DITCH	IMPAIRED BIOTIC COMMUNITIES
UPPER ILLINOIS RIVER	71200030304	LAKE	INK0334_T1002	DYER DITCH	NUTRIENTS
UPPER ILLINOIS RIVER	71200030304	LAKE	INK0334_T1002A	DYER DITCH - UNNAMED TRIBUTARY	E. COLI
UPPER ILLINOIS RIVER	71200030304	LAKE	INK0334_T1002A	DYER DITCH - UNNAMED TRIBUTARY	IMPAIRED BIOTIC COMMUNITIES
UPPER ILLINOIS RIVER	71200030304	LAKE	INK0334_T1002A	DYER DITCH - UNNAMED TRIBUTARY	NUTRIENTS
UPPER ILLINOIS RIVER	71200030304	LAKE	INK0334_T1003	HART DITCH - UNNAMED TRIBUTARY	NUTRIENTS
UPPER ILLINOIS RIVER	71200030304	LAKE	INK0334_T1003	HART DITCH - UNNAMED TRIBUTARY	E. COLI
UPPER ILLINOIS RIVER	71200030304	LAKE	INK0334_T1003	HART DITCH - UNNAMED TRIBUTARY	IMPAIRED BIOTIC COMMUNITIES
UPPER ILLINOIS RIVER	71200030304	LAKE	INK0334_T1006	SCHOON DITCH	IMPAIRED BIOTIC COMMUNITIES
UPPER ILLINOIS RIVER	71200030304	LAKE	INK0334_T1006	SCHOON DITCH	E. COLI
UPPER ILLINOIS RIVER	71200030304	LAKE	INK0334_T1006	SCHOON DITCH	NUTRIENTS
UPPER ILLINOIS RIVER	71200030305	LAKE	INK0335_01	LITTLE CALUMET RIVER	DISSOLVED OXYGEN
UPPER ILLINOIS RIVER	71200030305	LAKE	INK0335_01	LITTLE CALUMET RIVER	IMPAIRED BIOTIC COMMUNITIES
UPPER ILLINOIS RIVER	71200030305	LAKE	INK0335_01	LITTLE CALUMET RIVER	PCBS (FISH TISSUE)
UPPER ILLINOIS RIVER	71200030305	LAKE	INK0335_01	LITTLE CALUMET RIVER	CHLORIDE
UPPER ILLINOIS RIVER	71200030305	LAKE	INK0335_02	LITTLE CALUMET RIVER	CHLORIDE
UPPER ILLINOIS RIVER	71200030305	LAKE	INK0335_02	LITTLE CALUMET RIVER	DISSOLVED OXYGEN
UPPER ILLINOIS RIVER	71200030305	LAKE	INK0335_02	LITTLE CALUMET RIVER	IMPAIRED BIOTIC COMMUNITIES
UPPER ILLINOIS RIVER	71200030305	LAKE	INK0335_02	LITTLE CALUMET RIVER	PCBS (FISH TISSUE)
UPPER ILLINOIS RIVER	71200030305	LAKE	INK0335_03	LITTLE CALUMET RIVER	CHLORIDE
UPPER ILLINOIS RIVER	71200030305	LAKE	INK0335_03	LITTLE CALUMET RIVER	IMPAIRED BIOTIC COMMUNITIES
UPPER ILLINOIS RIVER	71200030305	LAKE	INK0335_03	LITTLE CALUMET RIVER	PCBS (FISH TISSUE)
UPPER ILLINOIS RIVER	71200030305	LAKE	INK0335_03	LITTLE CALUMET RIVER	DISSOLVED OXYGEN
UPPER ILLINOIS RIVER	71200030305	LAKE	INK0335_T1006	LITTLE CALUMET RIVER	FREE CYANIDE
UPPER ILLINOIS RIVER	71200030305	LAKE	INK0335_T1006	LITTLE CALUMET RIVER	NUTRIENTS
GREAT LAKES	71200030406	LAKE	INK0346_01	GRAND CALUMET RIVER	AMMONIA

BASIN	HYDROLOGIC UNIT CODE	COUNTY	ASSESSMENT UNIT ID	ASSESSMENT UNIT NAME	CAUSE OF IMPAIRMENT
GREAT LAKES	71200030406	LAKE	INK0346_01	GRAND CALUMET RIVER	FREE CYANIDE
GREAT LAKES	71200030406	LAKE	INK0346_01	GRAND CALUMET RIVER	IMPAIRED BIOTIC COMMUNITIES
GREAT LAKES	71200030406	LAKE	INK0346_01	GRAND CALUMET RIVER	OIL AND GREASE
GREAT LAKES	71200030406	LAKE	INK0346_01	GRAND CALUMET RIVER	PCBS (FISH TISSUE)
GREAT LAKES	71200030406	LAKE	INK0346_01	GRAND CALUMET RIVER	DISSOLVED OXYGEN
GREAT LAKES	71200030406	LAKE	INK0346_02	GRAND CALUMET RIVER (327 IAC 2-1.5-16)	AMMONIA
GREAT LAKES	71200030406	LAKE	INK0346_02	GRAND CALUMET RIVER (327 IAC 2-1.5-16)	IMPAIRED BIOTIC COMMUNITIES
GREAT LAKES	71200030406	LAKE	INK0346_02	GRAND CALUMET RIVER (327 IAC 2-1.5-16)	OIL AND GREASE
GREAT LAKES	71200030406	LAKE	INK0346_02	GRAND CALUMET RIVER (327 IAC 2-1.5-16)	PCBS (FISH TISSUE)
GREAT LAKES	71200030406	LAKE	INK0346_03	GRAND CALUMET RIVER (GARY, IN)	AMMONIA
GREAT LAKES	71200030406	LAKE	INK0346_03	GRAND CALUMET RIVER (GARY, IN)	IMPAIRED BIOTIC COMMUNITIES
GREAT LAKES	71200030406	LAKE	INK0346_03	GRAND CALUMET RIVER (GARY, IN)	PCBS (FISH TISSUE)
GREAT LAKES	71200030406	LAKE	INK0346_03	GRAND CALUMET RIVER (GARY, IN)	OIL AND GREASE
GREAT LAKES	71200030406	LAKE	INK0346_04	GRAND CALUMET RIVER (GARY, IN TO INDIANA HARBOR CANAL)	IMPAIRED BIOTIC COMMUNITIES
GREAT LAKES	71200030406	LAKE	INK0346_04	GRAND CALUMET RIVER (GARY, IN TO INDIANA HARBOR CANAL)	OIL AND GREASE
GREAT LAKES	71200030406	LAKE	INK0346_04	GRAND CALUMET RIVER (GARY, IN TO INDIANA HARBOR CANAL)	PCBS (FISH TISSUE)
GREAT LAKES	71200030406	LAKE	INK0346_04	GRAND CALUMET RIVER (GARY, IN TO INDIANA HARBOR CANAL)	E. COLI
GREAT LAKES	71200030407	LAKE	INK0347_01	GRAND CALUMET RIVER (INDIANA HARBOR CANAL TO ILLINOIS)	AMMONIA
GREAT LAKES	71200030407	LAKE	INK0347_01	GRAND CALUMET RIVER (INDIANA HARBOR CANAL TO ILLINOIS)	DISSOLVED OXYGEN
GREAT LAKES	71200030407	LAKE	INK0347_01	GRAND CALUMET RIVER (INDIANA HARBOR CANAL TO ILLINOIS)	E. COLI
GREAT LAKES	71200030407	LAKE	INK0347_01	GRAND CALUMET RIVER (INDIANA HARBOR CANAL TO ILLINOIS)	IMPAIRED BIOTIC COMMUNITIES
GREAT LAKES	71200030407	LAKE	INK0347_01	GRAND CALUMET RIVER (INDIANA HARBOR CANAL TO ILLINOIS)	NUTRIENTS
GREAT LAKES	71200030407	LAKE	INK0347_01	GRAND CALUMET RIVER (INDIANA HARBOR CANAL TO ILLINOIS)	PCBS (FISH TISSUE)
GREAT LAKES		LAKE	INM00G1000_00	LAKE MICHIGAN	TOTAL MERCURY (FISH TISSUE)
GREAT LAKES		LAKE	INM00G1000_00	LAKE MICHIGAN	PCBS (FISH TISSUE)
OHIO RIVER TRIBUTARIES	51401010201	RIPLEY	INN0121_02	INDIAN KENTUCK CREEK	E. COLI
OHIO RIVER TRIBUTARIES	51401010201	RIPLEY	INN0121_02	INDIAN KENTUCK CREEK	IMPAIRED BIOTIC COMMUNITIES

BASIN	HYDROLOGIC UNIT CODE	COUNTY	ASSESSMENT UNIT ID	ASSESSMENT UNIT NAME	CAUSE OF IMPAIRMENT
OHIO RIVER TRIBUTARIES	51401010201	RIPLEY	INN0121_02	INDIAN KENTUCK CREEK	NUTRIENTS
OHIO RIVER TRIBUTARIES	51401010201	RIPLEY	INN0121_T1002	VESTAL BRANCH	IMPAIRED BIOTIC COMMUNITIES
OHIO RIVER TRIBUTARIES	51401010201	RIPLEY	INN0121_T1002	VESTAL BRANCH	NUTRIENTS
OHIO RIVER TRIBUTARIES	51401010201	RIPLEY	INN0121_T1002	VESTAL BRANCH	PH
OHIO RIVER TRIBUTARIES	51401010202	RIPLEY	INN0122_01	WILSON FORK	IMPAIRED BIOTIC COMMUNITIES
OHIO RIVER TRIBUTARIES	51401010202	RIPLEY	INN0122_01	WILSON FORK	E. COLI
OHIO RIVER TRIBUTARIES	51401010202	JEFFERSON	INN0122_02	WILSON FORK	IMPAIRED BIOTIC COMMUNITIES
OHIO RIVER TRIBUTARIES	51401010203	RIPLEY	INN0123_01	WEST FORK INDIAN KENTUCK CREEK	E. COLI
OHIO RIVER TRIBUTARIES	51401010203	RIPLEY	INN0123_01	WEST FORK INDIAN KENTUCK CREEK	IMPAIRED BIOTIC COMMUNITIES
OHIO RIVER TRIBUTARIES	51401010203	RIPLEY	INN0123_01	WEST FORK INDIAN KENTUCK CREEK	NUTRIENTS
OHIO RIVER TRIBUTARIES	51401010203	RIPLEY	INN0123_01	WEST FORK INDIAN KENTUCK CREEK	DISSOLVED OXYGEN
OHIO RIVER TRIBUTARIES	51401010204	JEFFERSON	INN0124_02	WEST FORK INDIAN KENTUCK CREEK	NUTRIENTS
OHIO RIVER TRIBUTARIES	51401010204	JEFFERSON	INN0124_T1001	TODDYS BRANCH	IMPAIRED BIOTIC COMMUNITIES
OHIO RIVER TRIBUTARIES	51401010205	RIPLEY	INN0125_01	INDIAN KENTUCK CREEK	IMPAIRED BIOTIC COMMUNITIES
OHIO RIVER TRIBUTARIES	51401010205	JEFFERSON	INN0125_02	INDIAN KENTUCK CREEK	IMPAIRED BIOTIC COMMUNITIES
OHIO RIVER TRIBUTARIES	51401010205	JEFFERSON	INN0125_02	INDIAN KENTUCK CREEK	NUTRIENTS
OHIO RIVER TRIBUTARIES	51401010205	JEFFERSON	INN0125_T1005	SEALS FORK	IMPAIRED BIOTIC COMMUNITIES
OHIO RIVER TRIBUTARIES	51401010205	JEFFERSON	INN0125_T1006	BRUSHY FORK	IMPAIRED BIOTIC COMMUNITIES
OHIO RIVER TRIBUTARIES	51401010205	JEFFERSON	INN0125_T1006	BRUSHY FORK	NUTRIENTS
OHIO RIVER TRIBUTARIES	51401010302	JEFFERSON	INN0132_T1010	DEANS BRANCH	E. COLI
OHIO RIVER TRIBUTARIES	51401010302	JEFFERSON	INN0132_T1010	DEANS BRANCH	IMPAIRED BIOTIC COMMUNITIES
OHIO RIVER TRIBUTARIES	51401010401	CLARK	INN0141_T1002	EAST FORK FOURTEEN MILE CREEK - UNNAMED TRIBUTARY	DISSOLVED OXYGEN
OHIO RIVER TRIBUTARIES	51401010401	CLARK	INN0141_T1002	EAST FORK FOURTEEN MILE CREEK - UNNAMED TRIBUTARY	E. COLI
OHIO RIVER TRIBUTARIES	51401010401	CLARK	INN0141_T1002	EAST FORK FOURTEEN MILE CREEK - UNNAMED TRIBUTARY	IMPAIRED BIOTIC COMMUNITIES
OHIO RIVER TRIBUTARIES	51401010403	CLARK	INN0143_02	FOURTEENMILE CREEK	E. COLI
OHIO RIVER TRIBUTARIES	51401010403	CLARK	INN0143_03	FOURTEENMILE CREEK	E. COLI

BASIN	HYDROLOGIC UNIT CODE	COUNTY	ASSESSMENT UNIT ID	ASSESSMENT UNIT NAME	CAUSE OF IMPAIRMENT
OHIO RIVER TRIBUTARIES	51401010404	CLARK	INN0144_01	FOURTEENMILE CREEK	E. COLI
OHIO RIVER TRIBUTARIES	51401010404	CLARK	INN0144_T1001	DRY RUN	E. COLI
OHIO RIVER TRIBUTARIES	51401010404	CLARK	INN0144_T1002	NINE PENNY BRANCH	E. COLI
OHIO RIVER TRIBUTARIES	51401010404	CLARK	INN0144_T1003	YANKEE CREEK	E. COLI
OHIO RIVER TRIBUTARIES	51401010404	CLARK	INN0144_T1004	BIG BRANCH	E. COLI
OHIO RIVER TRIBUTARIES	51401010603	CLARK	INN0163_01	BULL CREEK	DISSOLVED OXYGEN
OHIO RIVER TRIBUTARIES	51401010603	CLARK	INN0163_01	BULL CREEK	E. COLI
OHIO RIVER TRIBUTARIES	51401010605	CLARK	INN0165_04	LANCASSANGE CREEK	E. COLI
OHIO RIVER TRIBUTARIES	51401010605	CLARK	INN0165_05	LANCASSANGE CREEK	E. COLI
OHIO RIVER TRIBUTARIES	51401010703	CLARK	INN0173_03	MUDDY FORK	E. COLI
OHIO RIVER TRIBUTARIES	51401010703	CLARK	INN0173_03	MUDDY FORK	IMPAIRED BIOTIC COMMUNITIES
OHIO RIVER TRIBUTARIES	51401010801	CLARK	INN0181_01	MILLER FORK	E. COLI
OHIO RIVER TRIBUTARIES	51401010801	CLARK	INN0181_02	MILLER FORK	E. COLI
OHIO RIVER TRIBUTARIES	51401010801	CLARK	INN0181_03	MILLER FORK	E. COLI
OHIO RIVER TRIBUTARIES	51401010801	CLARK	INN0181_04	MILLER FORK	E. COLI
OHIO RIVER TRIBUTARIES	51401010803	CLARK	INN0183_01	BLUE LICK CREEK	IMPAIRED BIOTIC COMMUNITIES
OHIO RIVER TRIBUTARIES	51401010803	CLARK	INN0183_01	BLUE LICK CREEK	E. COLI
OHIO RIVER TRIBUTARIES	51401010803	CLARK	INN0183_01	BLUE LICK CREEK	DISSOLVED OXYGEN
OHIO RIVER TRIBUTARIES	51401010803	CLARK	INN0183_T1001	LEFT BRANCH BLUE LICK CREEK	E. COLI
OHIO RIVER TRIBUTARIES	51401010803	CLARK	INN0183_T1002	RIGHT BRANCH BLUE LICK CREEK	E. COLI
OHIO RIVER TRIBUTARIES	51401010803	CLARK	INN0183_T1003	BARTLE KNOB RUN	E. COLI
OHIO RIVER TRIBUTARIES	51401010803	CLARK	INN0183_T1004	STICKY BRANCH	E. COLI
OHIO RIVER TRIBUTARIES	51401010803	CLARK	INN0183_T1005	BOWERY CREEK	E. COLI
OHIO RIVER TRIBUTARIES	51401010804	CLARK	INN0184_01	SINKING FORK	DISSOLVED OXYGEN
OHIO RIVER TRIBUTARIES	51401010804	CLARK	INN0184_01	SINKING FORK	E. COLI
OHIO RIVER TRIBUTARIES	51401010804	CLARK	INN0184_T1002	SUGAR RUN	IMPAIRED BIOTIC COMMUNITIES

BASIN	HYDROLOGIC UNIT CODE	COUNTY	ASSESSMENT UNIT ID	ASSESSMENT UNIT NAME	CAUSE OF IMPAIRMENT
OHIO RIVER TRIBUTARIES	51401010804	CLARK	INN0184_T1002	SUGAR RUN	E. COLI
OHIO RIVER TRIBUTARIES	51401010805	CLARK	INN0185_01	SILVER CREEK	E. COLI
OHIO RIVER TRIBUTARIES	51401010805	CLARK	INN0185_01	SILVER CREEK	IMPAIRED BIOTIC COMMUNITIES
OHIO RIVER TRIBUTARIES	51401010805	CLARK	INN0185_01	SILVER CREEK	DISSOLVED OXYGEN
OHIO RIVER TRIBUTARIES	51401010805	CLARK	INN0185_02	SILVER CREEK	E. COLI
OHIO RIVER TRIBUTARIES	51401010805	CLARK	INN0185_03	SILVER CREEK	E. COLI
OHIO RIVER TRIBUTARIES	51401010805	CLARK	INN0185_03	SILVER CREEK	IMPAIRED BIOTIC COMMUNITIES
OHIO RIVER TRIBUTARIES	51401010805	CLARK	INN0185_T1003	SILVER CREEK - UNNAMED TRIBUTARY	IMPAIRED BIOTIC COMMUNITIES
OHIO RIVER TRIBUTARIES	51401010805	CLARK	INN0185_T1004	SILVER CREEK	IMPAIRED BIOTIC COMMUNITIES
OHIO RIVER TRIBUTARIES	51401010806	CLARK	INN0186_01	SILVER CREEK	E. COLI
OHIO RIVER TRIBUTARIES	51401010806	CLARK	INN0186_02	SILVER CREEK	E. COLI
OHIO RIVER TRIBUTARIES	51401010806	CLARK	INN0186_03	SILVER CREEK	E. COLI
OHIO RIVER TRIBUTARIES	51401010806	CLARK	INN0186_04	SILVER CREEK	E. COLI
OHIO RIVER TRIBUTARIES	51401010806	CLARK	INN0186_05	SILVER CREEK	E. COLI
OHIO RIVER TRIBUTARIES	51401010806	FLOYD	INN0186_06	SILVER CREEK	E. COLI
OHIO RIVER TRIBUTARIES	51401010806	FLOYD	INN0186_06	SILVER CREEK	IMPAIRED BIOTIC COMMUNITIES
OHIO RIVER TRIBUTARIES	51401010806	CLARK	INN0186_07	SILVER CREEK	PCBS (FISH TISSUE)
OHIO RIVER TRIBUTARIES	51401010806	CLARK	INN0186_08	SILVER CREEK	PCBS (FISH TISSUE)
OHIO RIVER TRIBUTARIES	51401010904	FLOYD	INN0194_T1002	FALLING RUN	E. COLI
OHIO RIVER TRIBUTARIES	51401010904	FLOYD	INN0194_T1002	FALLING RUN	DISSOLVED OXYGEN
OHIO RIVER TRIBUTARIES	51401040205	HARRISON	INN0425_02	BUCK CREEK	E. COLI
OHIO RIVER TRIBUTARIES	51401040205	HARRISON	INN0425_02	BUCK CREEK	IMPAIRED BIOTIC COMMUNITIES
OHIO RIVER TRIBUTARIES	51401040205	HARRISON	INN0425_03	BUCK CREEK	E. COLI
OHIO RIVER TRIBUTARIES	51401040205	HARRISON	INN0425_03	BUCK CREEK	IMPAIRED BIOTIC COMMUNITIES
OHIO RIVER TRIBUTARIES	51401040301	CLARK	INN0431_01	INDIAN CREEK	IMPAIRED BIOTIC COMMUNITIES
OHIO RIVER TRIBUTARIES	51401040301	FLOYD	INN0431_02	INDIAN CREEK	NUTRIENTS

BASIN	HYDROLOGIC UNIT CODE	COUNTY	ASSESSMENT UNIT ID	ASSESSMENT UNIT NAME	CAUSE OF IMPAIRMENT
OHIO RIVER TRIBUTARIES	51401040301	FLOYD	INN0431_02	INDIAN CREEK	IMPAIRED BIOTIC COMMUNITIES
OHIO RIVER TRIBUTARIES	51401040301	FLOYD	INN0431_02	INDIAN CREEK	E. COLI
OHIO RIVER TRIBUTARIES	51401040301	FLOYD	INN0431_03	INDIAN CREEK	NUTRIENTS
OHIO RIVER TRIBUTARIES	51401040301	FLOYD	INN0431_03	INDIAN CREEK	E. COLI
OHIO RIVER TRIBUTARIES	51401040301	FLOYD	INN0431_03	INDIAN CREEK	IMPAIRED BIOTIC COMMUNITIES
OHIO RIVER TRIBUTARIES	51401040301	FLOYD	INN0431_04	INDIAN CREEK	NUTRIENTS
OHIO RIVER TRIBUTARIES	51401040301	FLOYD	INN0431_04	INDIAN CREEK	E. COLI
OHIO RIVER TRIBUTARIES	51401040301	FLOYD	INN0431_04	INDIAN CREEK	IMPAIRED BIOTIC COMMUNITIES
OHIO RIVER TRIBUTARIES	51401040303	FLOYD	INN0433_01	INDIAN CREEK	E. COLI
OHIO RIVER TRIBUTARIES	51401040303	FLOYD	INN0433_02	INDIAN CREEK	E. COLI
OHIO RIVER TRIBUTARIES	51401040304	FLOYD	INN0434_01	INDIAN CREEK	E. COLI
OHIO RIVER TRIBUTARIES	51401040304	FLOYD	INN0434_02	INDIAN CREEK	E. COLI
OHIO RIVER TRIBUTARIES	51401040401	HARRISON	INN0441_01	INDIAN CREEK	E. COLI
OHIO RIVER TRIBUTARIES	51401040401	HARRISON	INN0441_02	INDIAN CREEK	E. COLI
OHIO RIVER TRIBUTARIES	51401040403	HARRISON	INN0443_01	INDIAN CREEK	E. COLI
OHIO RIVER TRIBUTARIES	51401040403	HARRISON	INN0443_02	INDIAN CREEK	E. COLI
OHIO RIVER TRIBUTARIES	51401040403	HARRISON	INN0443_03	INDIAN CREEK	E. COLI
OHIO RIVER TRIBUTARIES	51401040403	HARRISON	INN0443_04	INDIAN CREEK	E. COLI
OHIO RIVER TRIBUTARIES	51401040403	HARRISON	INN0443_05	INDIAN CREEK	E. COLI
OHIO RIVER TRIBUTARIES	51401040403	HARRISON	INN0443_05	INDIAN CREEK	NUTRIENTS
OHIO RIVER TRIBUTARIES	51401040403	HARRISON	INN0443_T1001	CRANDALL BRANCH	E. COLI
OHIO RIVER TRIBUTARIES	51401040403	HARRISON	INN0443_T1002	CRANDALL BRANCH	IMPAIRED BIOTIC COMMUNITIES
OHIO RIVER TRIBUTARIES	51401040403	HARRISON	INN0443_T1002	CRANDALL BRANCH	E. COLI
OHIO RIVER TRIBUTARIES	51401040403	HARRISON	INN0443_T1004	RACCOON BRANCH	IMPAIRED BIOTIC COMMUNITIES
OHIO RIVER TRIBUTARIES	51401040403	HARRISON	INN0443_T1004	RACCOON BRANCH	E. COLI
OHIO RIVER TRIBUTARIES	51401041404	PERRY	INN0444_01	POISON CREEK	DISSOLVED OXYGEN

BASIN	HYDROLOGIC UNIT CODE	COUNTY	ASSESSMENT UNIT ID	ASSESSMENT UNIT NAME	CAUSE OF IMPAIRMENT
OHIO RIVER TRIBUTARIES	51401041404	PERRY	INN0444_02	POISON CREEK	DISSOLVED OXYGEN
OHIO RIVER TRIBUTARIES	51401041404	PERRY	INN0444_03	POISON CREEK	DISSOLVED OXYGEN
OHIO RIVER TRIBUTARIES	51401041404	PERRY	INN0444_04	POISON CREEK	DISSOLVED OXYGEN
OHIO RIVER TRIBUTARIES	51401041404	PERRY	INN0444_05	POISON CREEK	DISSOLVED OXYGEN
OHIO RIVER TRIBUTARIES	51401041404	PERRY	INN0444_T1001	LONG RUN	DISSOLVED OXYGEN
OHIO RIVER TRIBUTARIES	51401041404	PERRY	INN0444_T1002	POISON CREEK - UNNAMED TRIBUTARY	DISSOLVED OXYGEN
OHIO RIVER TRIBUTARIES	51401041404	PERRY	INN0444_T1004	TRIGGER BRANCH	DISSOLVED OXYGEN
OHIO RIVER TRIBUTARIES	51401041404	PERRY	INN0444_T1005	WHEATLY BRANCH	DISSOLVED OXYGEN
OHIO RIVER TRIBUTARIES	51401041404	PERRY	INN0444_T1007	CANEY BRANCH	DISSOLVED OXYGEN
OHIO RIVER TRIBUTARIES	51401040502	HARRISON	INN0451_03	INDIAN CREEK	NUTRIENTS
OHIO RIVER TRIBUTARIES	51401040502	HARRISON	INN0451_03	INDIAN CREEK	PCBS (FISH TISSUE)
OHIO RIVER TRIBUTARIES	51401040502	HARRISON	INN0452_01	INDIAN CREEK	NUTRIENTS
OHIO RIVER TRIBUTARIES	51401040502	HARRISON	INN0452_01	INDIAN CREEK	PCBS (FISH TISSUE)
OHIO RIVER TRIBUTARIES	51401040502	HARRISON	INN0452_02	INDIAN CREEK	NUTRIENTS
OHIO RIVER TRIBUTARIES	51401040502	HARRISON	INN0452_02	INDIAN CREEK	PCBS (FISH TISSUE)
OHIO RIVER TRIBUTARIES	51401040502	HARRISON	INN0452_03	INDIAN CREEK	NUTRIENTS
OHIO RIVER TRIBUTARIES	51401040502	HARRISON	INN0452_03	INDIAN CREEK	PCBS (FISH TISSUE)
OHIO RIVER TRIBUTARIES	51401040502	HARRISON	INN0452_04	INDIAN CREEK	PCBS (FISH TISSUE)
OHIO RIVER TRIBUTARIES	51401040502	HARRISON	INN0452_05	INDIAN CREEK	PCBS (FISH TISSUE)
OHIO RIVER TRIBUTARIES	51401040502	HARRISON	INN0452_06	INDIAN CREEK	PCBS (FISH TISSUE)
OHIO RIVER TRIBUTARIES	51401040502	HARRISON	INN0452_07	INDIAN CREEK	PCBS (FISH TISSUE)
OHIO RIVER TRIBUTARIES	51401040502	HARRISON	INN0452_08	INDIAN CREEK	PCBS (FISH TISSUE)
OHIO RIVER TRIBUTARIES	51401040502	HARRISON	INN0452_T1010	INDIAN CREEK - UNNAMED TRIBUTARY (BLUE SPRING HOLLOW)	PCBS (FISH TISSUE)
OHIO RIVER TRIBUTARIES	51401040502	HARRISON	INN0452_T1011	INDIAN CREEK - UNNAMED TRIBUTARY (BLUE SPRING HOLLOW)	PCBS (FISH TISSUE)
OHIO RIVER TRIBUTARIES	51401040601	WASHINGTON	INN0461_04	SOUTH FORK BLUE RIVER	DISSOLVED OXYGEN
OHIO RIVER TRIBUTARIES	51401040603	WASHINGTON	INN0463_01	BEAR CREEK	E. COLI

BASIN	HYDROLOGIC UNIT CODE	COUNTY	ASSESSMENT UNIT ID	ASSESSMENT UNIT NAME	CAUSE OF IMPAIRMENT
OHIO RIVER TRIBUTARIES	51401040603	WASHINGTON	INN0463_02	BEAR CREEK	E. COLI
OHIO RIVER TRIBUTARIES	51401040603	WASHINGTON	INN0463_03	BEAR CREEK	E. COLI
OHIO RIVER TRIBUTARIES	51401040603	WASHINGTON	INN0463_04	BEAR CREEK	E. COLI
OHIO RIVER TRIBUTARIES	51401040603	WASHINGTON	INN0463_T1004	LITTLE BEAR CREEK	E. COLI
OHIO RIVER TRIBUTARIES	51401040603	WASHINGTON	INN0463_T1005	LITTLE BEAR CREEK	E. COLI
OHIO RIVER TRIBUTARIES	51401040606	WASHINGTON	INN0466_04	SOUTH FORK BLUE RIVER	IMPAIRED BIOTIC COMMUNITIES
OHIO RIVER TRIBUTARIES	51401040704	WASHINGTON	INN0474_01	MILL CREEK	E. COLI
OHIO RIVER TRIBUTARIES	51401040704	WASHINGTON	INN0474_02	MILL CREEK	E. COLI
OHIO RIVER TRIBUTARIES	51401040704	WASHINGTON	INN0474_03	GOOSE CREEK	E. COLI
OHIO RIVER TRIBUTARIES	51401040704	WASHINGTON	INN0474_04	GOOSE CREEK	E. COLI
OHIO RIVER TRIBUTARIES	51401040704	WASHINGTON	INN0474_T1001	MILL CREEK - UNNAMED TRIBUTARY	E. COLI
OHIO RIVER TRIBUTARIES	51401040704	WASHINGTON	INN0474_T1002	GOOSE CREEK	E. COLI
OHIO RIVER TRIBUTARIES	51401040704	WASHINGTON	INN0474_T1003	GOOSE CREEK	E. COLI
OHIO RIVER TRIBUTARIES	51401040704	WASHINGTON	INN0474_T1004	GOOSE CREEK - UNNAMED TRIBUTARY	E. COLI
OHIO RIVER TRIBUTARIES	51401040704	WASHINGTON	INN0474_T1005	MILL CREEK - UNNAMED TRIBUTARY	E. COLI
OHIO RIVER TRIBUTARIES	51401040704	WASHINGTON	INN0474_T1006A	MILL CREEK - UNNAMED TRIBUTARY	E. COLI
OHIO RIVER TRIBUTARIES	51401040704	WASHINGTON	INN0474_T1007A	MILL CREEK - UNNAMED TRIBUTARY	E. COLI
OHIO RIVER TRIBUTARIES	51401040706	WASHINGTON	INN0476_01	BLUE RIVER	E. COLI
OHIO RIVER TRIBUTARIES	51401040706	WASHINGTON	INN0476_02	BLUE RIVER	E. COLI
OHIO RIVER TRIBUTARIES	51401040805	WASHINGTON	INN0485_02	BLUE RIVER	E. COLI
OHIO RIVER TRIBUTARIES	51401040805	HARRISON	INN0485_03	BLUE RIVER	E. COLI
OHIO RIVER TRIBUTARIES	51401040805	HARRISON	INN0485_04	BLUE RIVER	E. COLI
OHIO RIVER TRIBUTARIES	51401040805	CRAWFORD	INN0485_05	BLUE RIVER	E. COLI
OHIO RIVER TRIBUTARIES	51401040805	CRAWFORD	INN0485_06	BLUE RIVER	E. COLI
OHIO RIVER TRIBUTARIES	51401040805	CRAWFORD	INN0485_07	BLUE RIVER	E. COLI
OHIO RIVER TRIBUTARIES	51401040805	CRAWFORD	INN0485_08	BLUE RIVER	E. COLI

BASIN	HYDROLOGIC UNIT CODE	COUNTY	ASSESSMENT UNIT ID	ASSESSMENT UNIT NAME	CAUSE OF IMPAIRMENT
OHIO RIVER TRIBUTARIES	51401040805	CRAWFORD	INN0485_09	BLUE RIVER	E. COLI
OHIO RIVER TRIBUTARIES	51401040805	CRAWFORD	INN0485_10	BLUE RIVER	IMPAIRED BIOTIC COMMUNITIES
OHIO RIVER TRIBUTARIES	51401040805	CRAWFORD	INN0485_10	BLUE RIVER	E. COLI
OHIO RIVER TRIBUTARIES	51401040901	HARRISON	INN0491_02	BLUE RIVER	E. COLI
OHIO RIVER TRIBUTARIES	51401040901	HARRISON	INN0491_03	BLUE RIVER	E. COLI
OHIO RIVER TRIBUTARIES	51401040903	HARRISON	INN0493_01	BLUE RIVER	E. COLI
OHIO RIVER TRIBUTARIES	51401040903	HARRISON	INN0493_02	BLUE RIVER	E. COLI
OHIO RIVER TRIBUTARIES	51401040903	HARRISON	INN0493_03	BLUE RIVER	E. COLI
OHIO RIVER TRIBUTARIES	51401040903	HARRISON	INN0493_03	BLUE RIVER	NUTRIENTS
OHIO RIVER TRIBUTARIES	51401040903	HARRISON	INN0493_04	BLUE RIVER	E. COLI
OHIO RIVER TRIBUTARIES	51401040903	HARRISON	INN0493_04	BLUE RIVER	NUTRIENTS
OHIO RIVER TRIBUTARIES	51401040903	HARRISON	INN0493_05	BLUE RIVER	E. COLI
OHIO RIVER TRIBUTARIES	51401040903	HARRISON	INN0493_05	BLUE RIVER	NUTRIENTS
OHIO RIVER TRIBUTARIES	51401040905	HARRISON	INN0495_01	BLUE RIVER	PCBS (FISH TISSUE)
OHIO RIVER TRIBUTARIES	51401040905	HARRISON	INN0495_01	BLUE RIVER	E. COLI
OHIO RIVER TRIBUTARIES	51401040905	HARRISON	INN0495_01	BLUE RIVER	IMPAIRED BIOTIC COMMUNITIES
OHIO RIVER TRIBUTARIES	51401040905	HARRISON	INN0495_02	BLUE RIVER	E. COLI
OHIO RIVER TRIBUTARIES	51401040905	HARRISON	INN0495_02	BLUE RIVER	PCBS (FISH TISSUE)
OHIO RIVER TRIBUTARIES	51401040905	HARRISON	INN0495_03	BLUE RIVER	PCBS (FISH TISSUE)
OHIO RIVER TRIBUTARIES	51401040905	HARRISON	INN0495_03	BLUE RIVER	E. COLI
OHIO RIVER TRIBUTARIES	51401040905	HARRISON	INN0495_03	BLUE RIVER	IMPAIRED BIOTIC COMMUNITIES
OHIO RIVER TRIBUTARIES	51401040905	HARRISON	INN0495_04	BLUE RIVER	PCBS (FISH TISSUE)
OHIO RIVER TRIBUTARIES	51401040905	HARRISON	INN0495_04	BLUE RIVER	IMPAIRED BIOTIC COMMUNITIES
OHIO RIVER TRIBUTARIES	51401040905	HARRISON	INN0495_04	BLUE RIVER	E. COLI
OHIO RIVER TRIBUTARIES	51401041101	CRAWFORD	INN04B1_01	CAMP FORK CREEK	E. COLI
OHIO RIVER TRIBUTARIES	51401041101	CRAWFORD	INN04B1_02	CAMP FORK CREEK	DISSOLVED OXYGEN

BASIN	HYDROLOGIC UNIT CODE	COUNTY	ASSESSMENT UNIT ID	ASSESSMENT UNIT NAME	CAUSE OF IMPAIRMENT
OHIO RIVER TRIBUTARIES	51401041101	CRAWFORD	INN04B1_02	CAMP FORK CREEK	E. COLI
OHIO RIVER TRIBUTARIES	51401041102	CRAWFORD	INN04B2_T1005	OTTER CREEK - UNNAMED TRIBUTARY	IMPAIRED BIOTIC COMMUNITIES
OHIO RIVER TRIBUTARIES	51401041105	CRAWFORD	INN04B5_01	LITTLE BLUE RIVER	E. COLI
OHIO RIVER TRIBUTARIES	51401041105	CRAWFORD	INN04B5_02	LITTLE BLUE RIVER	E. COLI
OHIO RIVER TRIBUTARIES	51401041105	CRAWFORD	INN04B5_03	LITTLE BLUE RIVER	E. COLI
OHIO RIVER TRIBUTARIES	51401041105	CRAWFORD	INN04B5_04	LITTLE BLUE RIVER	E. COLI
OHIO RIVER TRIBUTARIES	51401041105	CRAWFORD	INN04B5_05	LITTLE BLUE RIVER	E. COLI
OHIO RIVER TRIBUTARIES	51401041105	CRAWFORD	INN04B5_06	LITTLE BLUE RIVER	E. COLI
OHIO RIVER TRIBUTARIES	51401041107	CRAWFORD	INN04B7_02	LITTLE BLUE RIVER	PCBS (FISH TISSUE)
OHIO RIVER TRIBUTARIES	51401041107	CRAWFORD	INN04B7_03	LITTLE BLUE RIVER	PCBS (FISH TISSUE)
OHIO RIVER TRIBUTARIES	51401041201	PERRY	INN04C1_02	OIL CREEK	DISSOLVED OXYGEN
OHIO RIVER TRIBUTARIES	51401041202	PERRY	INN04C2_01	LITTLE OIL CREEK	PCBS (FISH TISSUE)
OHIO RIVER TRIBUTARIES	51401041202	PERRY	INN04C2_01	LITTLE OIL CREEK	E. COLI
OHIO RIVER TRIBUTARIES	51401041202	PERRY	INN04C2_01	LITTLE OIL CREEK	DISSOLVED OXYGEN
OHIO RIVER TRIBUTARIES	51401041202	PERRY	INN04C2_02	LITTLE OIL CREEK	PCBS (FISH TISSUE)
OHIO RIVER TRIBUTARIES	51401041202	PERRY	INN04C2_02	LITTLE OIL CREEK	E. COLI
OHIO RIVER TRIBUTARIES	51401041202	PERRY	INN04C2_02	LITTLE OIL CREEK	DISSOLVED OXYGEN
OHIO RIVER TRIBUTARIES	51401041202	PERRY	INN04C2_T1001	BOONE CREEK	E. COLI
OHIO RIVER TRIBUTARIES	51401041203	PERRY	INN04C3_02	OIL CREEK	IMPAIRED BIOTIC COMMUNITIES
OHIO RIVER TRIBUTARIES	5140104120040	WASHINGTON	INN04P1029_00	SALINDA, LAKE	ALGAE
OHIO RIVER TRIBUTARIES	5140104120040	WASHINGTON	INN04P1029_00	SALINDA, LAKE	TASTE AND ODOR
PATOKA RIVER	51202090101	ORANGE	INP0911_01	PATOKA RIVER	E. COLI
PATOKA RIVER	51202090102	ORANGE	INP0912_01	PATOKA RIVER	E. COLI
PATOKA RIVER	51202090102	ORANGE	INP0912_01	PATOKA RIVER	DISSOLVED OXYGEN
PATOKA RIVER	51202090102	ORANGE	INP0912_02	PATOKA RIVER	DISSOLVED OXYGEN
PATOKA RIVER	51202090102	ORANGE	INP0912_T1001	HOGS DEFEAT CREEK	DISSOLVED OXYGEN
PATOKA RIVER	51202090102	ORANGE	INP0912_T1002	UNDERWOOD HOLLOW	E. COLI

BASIN	HYDROLOGIC UNIT CODE	COUNTY	ASSESSMENT UNIT ID	ASSESSMENT UNIT NAME	CAUSE OF IMPAIRMENT
PATOKA RIVER	51202090102	ORANGE	INP0912_T1002	UNDERWOOD HOLLOW	DISSOLVED OXYGEN
PATOKA RIVER	51202090102	ORANGE	INP0912_T1003	DILLARD CREEK	DISSOLVED OXYGEN
PATOKA RIVER	51202090102	ORANGE	INP0912_T1004	PATOKA RIVER - UNNAMED TRIBUTARY	DISSOLVED OXYGEN
PATOKA RIVER	51202090102	ORANGE	INP0912_T1005	PATOKA RIVER - UNNAMED TRIBUTARY	DISSOLVED OXYGEN
PATOKA RIVER	51202090102	ORANGE	INP0912_T1006	YOUNGS CREEK	E. COLI
PATOKA RIVER	51202090102	ORANGE	INP0912_T1006	YOUNGS CREEK	DISSOLVED OXYGEN
PATOKA RIVER	51202090105	DUBOIS	INP0915_T1001	LICK FORK	E. COLI
PATOKA RIVER	51202090105	DUBOIS	INP0915_T1001	LICK FORK	NUTRIENTS
PATOKA RIVER	51202090105	CRAWFORD	INP0915_T1002	RICEVILLE CREEK	NUTRIENTS
PATOKA RIVER	51202090105	CRAWFORD	INP0915_T1002	RICEVILLE CREEK	E. COLI
PATOKA RIVER	51202090105	CRAWFORD	INP0915_T1003	RITTER CREEK	NUTRIENTS
PATOKA RIVER	51202090105	CRAWFORD	INP0915_T1003	RITTER CREEK	E. COLI
PATOKA RIVER	51202090201	DUBOIS	INP0921_01	HALL CREEK	IMPAIRED BIOTIC COMMUNITIES
PATOKA RIVER	51202090201	DUBOIS	INP0921_01	HALL CREEK	E. COLI
PATOKA RIVER	51202090201	DUBOIS	INP0921_02	HALL CREEK	E. COLI
PATOKA RIVER	51202090201	DUBOIS	INP0921_02	HALL CREEK	IMPAIRED BIOTIC COMMUNITIES
PATOKA RIVER	51202090201	DUBOIS	INP0921_T1003	HALL CREEK - UNNAMED TRIBUTARY	E. COLI
PATOKA RIVER	51202090201	DUBOIS	INP0921_T1003	HALL CREEK - UNNAMED TRIBUTARY	IMPAIRED BIOTIC COMMUNITIES
PATOKA RIVER	51202090201	DUBOIS	INP0921_T1004	GRASSY FORK	E. COLI
PATOKA RIVER	51202090201	DUBOIS	INP0921_T1004	GRASSY FORK	NUTRIENTS
PATOKA RIVER	51202090201	DUBOIS	INP0921_T1004	GRASSY FORK	DISSOLVED OXYGEN
PATOKA RIVER	51202090202	DUBOIS	INP0922_01	STRAIGHT RIVER	E. COLI
PATOKA RIVER	51202090202	DUBOIS	INP0922_T1001	FLAT CREEK	E. COLI
PATOKA RIVER	51202090202	DUBOIS	INP0922_T1004	JAHN CREEK	E. COLI
PATOKA RIVER	51202090301	DUBOIS	INP0931_01	HUNLEY CREEK	E. COLI
PATOKA RIVER	51202090301	DUBOIS	INP0931_01	HUNLEY CREEK	IMPAIRED BIOTIC COMMUNITIES
PATOKA RIVER	51202090301	DUBOIS	INP0931_01	HUNLEY CREEK	DISSOLVED OXYGEN
PATOKA RIVER	51202090301	DUBOIS	INP0931_01	HUNLEY CREEK	NUTRIENTS
PATOKA RIVER	51202090301	DUBOIS	INP0931_T1002	HOLEY RUN	IMPAIRED BIOTIC COMMUNITIES

BASIN	HYDROLOGIC UNIT CODE	COUNTY	ASSESSMENT UNIT ID	ASSESSMENT UNIT NAME	CAUSE OF IMPAIRMENT
PATOKA RIVER	51202090301	DUBOIS	INP0931_T1002	HOLEY RUN	E. COLI
PATOKA RIVER	51202090301	DUBOIS	INP0931_T1002	HOLEY RUN	NUTRIENTS
PATOKA RIVER	51202090301	DUBOIS	INP0931_T1003	GREEN CREEK	NUTRIENTS
PATOKA RIVER	51202090301	DUBOIS	INP0931_T1003	GREEN CREEK	E. COLI
PATOKA RIVER	51202090301	DUBOIS	INP0931_T1003	GREEN CREEK	IMPAIRED BIOTIC COMMUNITIES
PATOKA RIVER	51202090302	DUBOIS	INP0932_01	BRUNER CREEK	E. COLI
PATOKA RIVER	51202090302	DUBOIS	INP0932_01	BRUNER CREEK	DISSOLVED OXYGEN
PATOKA RIVER	51202090302	DUBOIS	INP0932_02	BRUNER CREEK	DISSOLVED OXYGEN
PATOKA RIVER	51202090302	DUBOIS	INP0932_02	BRUNER CREEK	E. COLI
PATOKA RIVER	51202090302	DUBOIS	INP0932_T1001	SHORT CREEK	E. COLI
PATOKA RIVER	51202090302	DUBOIS	INP0932_T1001	SHORT CREEK	IMPAIRED BIOTIC COMMUNITIES
PATOKA RIVER	51202090303	DUBOIS	INP0933_01	HUNLEY CREEK	IMPAIRED BIOTIC COMMUNITIES
PATOKA RIVER	51202090303	DUBOIS	INP0933_01	HUNLEY CREEK	DISSOLVED OXYGEN
PATOKA RIVER	51202090303	DUBOIS	INP0933_02	HUNLEY CREEK	IMPAIRED BIOTIC COMMUNITIES
PATOKA RIVER	51202090303	DUBOIS	INP0933_T1001	INDIAN CREEK	DISSOLVED OXYGEN
PATOKA RIVER	51202090303	DUBOIS	INP0933_T1001	INDIAN CREEK	E. COLI
PATOKA RIVER	51202090303	DUBOIS	INP0933_T1001	INDIAN CREEK	IMPAIRED BIOTIC COMMUNITIES
PATOKA RIVER	51202090303	DUBOIS	INP0933_T1003	HUNLEY CREEK - UNNAMED TRIBUTARY	IMPAIRED BIOTIC COMMUNITIES
PATOKA RIVER	51202090402	DUBOIS	INP0942_02	PATOKA RIVER	DISSOLVED OXYGEN
PATOKA RIVER	51202090402	DUBOIS	INP0942_02	PATOKA RIVER	E. COLI
PATOKA RIVER	51202090403	DUBOIS	INP0943_01	PATOKA RIVER	E. COLI
PATOKA RIVER	51202090403	DUBOIS	INP0943_01	PATOKA RIVER	IMPAIRED BIOTIC COMMUNITIES
PATOKA RIVER	51202090403	DUBOIS	INP0943_T1001	POLSON CREEK	E. COLI
PATOKA RIVER	51202090403	DUBOIS	INP0943_T1002	BAUER CREEK	E. COLI
PATOKA RIVER	51202090403	DUBOIS	INP0943_T1006	TEDER CREEK	E. COLI
PATOKA RIVER	51202090404	DUBOIS	INP0944_01	PATOKA RIVER	E. COLI
PATOKA RIVER	51202090404	DUBOIS	INP0944_01	PATOKA RIVER	PCBS (FISH TISSUE)
PATOKA RIVER	51202090404	DUBOIS	INP0944_01	PATOKA RIVER	IMPAIRED BIOTIC COMMUNITIES

BASIN	HYDROLOGIC UNIT CODE	COUNTY	ASSESSMENT UNIT ID	ASSESSMENT UNIT NAME	CAUSE OF IMPAIRMENT
PATOKA RIVER	51202090404	DUBOIS	INP0944_02	PATOKA RIVER	PCBS (FISH TISSUE)
PATOKA RIVER	51202090404	DUBOIS	INP0944_02	PATOKA RIVER	IMPAIRED BIOTIC COMMUNITIES
PATOKA RIVER	51202090404	DUBOIS	INP0944_02	PATOKA RIVER	E. COLI
PATOKA RIVER	51202090404	DUBOIS	INP0944_T1004	BUFFALO STREAM	E. COLI
PATOKA RIVER	51202090405	DUBOIS	INP0945_01	ELL CREEK	E. COLI
PATOKA RIVER	51202090405	DUBOIS	INP0945_01	ELL CREEK	NUTRIENTS
PATOKA RIVER	51202090404	DUBOIS	INP0945_01A	ELL CREEK - UNNAMED TRIBUTARY	E. COLI
PATOKA RIVER	51202090404	DUBOIS	INP0945_01B	ELL CREEK - UNNAMED TRIBUTARY	E. COLI
PATOKA RIVER	51202090405	DUBOIS	INP0945_T1001	HUNTINGBURG LAKE OUTLET	IMPAIRED BIOTIC COMMUNITIES
PATOKA RIVER	51202090405	DUBOIS	INP0945_T1001	HUNTINGBURG LAKE OUTLET	DISSOLVED OXYGEN
PATOKA RIVER	51202090405	DUBOIS	INP0945_T1003	ELL CREEK - UNNAMED TRIBUTARY	NUTRIENTS
PATOKA RIVER	51202090406	DUBOIS	INP0946_01	PATOKA RIVER	E. COLI
PATOKA RIVER	51202090406	DUBOIS	INP0946_01	PATOKA RIVER	PCBS (FISH TISSUE)
PATOKA RIVER	51202090406	DUBOIS	INP0946_02	PATOKA RIVER	PCBS (FISH TISSUE)
PATOKA RIVER	51202090406	DUBOIS	INP0946_02	PATOKA RIVER	E. COLI
PATOKA RIVER	51202090406	DUBOIS	INP0946_02	PATOKA RIVER	IMPAIRED BIOTIC COMMUNITIES
PATOKA RIVER	51202090406	DUBOIS	INP0946_03	PATOKA RIVER	IMPAIRED BIOTIC COMMUNITIES
PATOKA RIVER	51202090406	DUBOIS	INP0946_03	PATOKA RIVER	PCBS (FISH TISSUE)
PATOKA RIVER	51202090406	DUBOIS	INP0946_03	PATOKA RIVER	E. COLI
PATOKA RIVER	51202090406	DUBOIS	INP0946_03	PATOKA RIVER	DISSOLVED OXYGEN
PATOKA RIVER	51202090406	DUBOIS	INP0946_03	PATOKA RIVER	NUTRIENTS
PATOKA RIVER	51202090406	DUBOIS	INP0946_T1001	DICK CREEK	NUTRIENTS
PATOKA RIVER	51202090406	DUBOIS	INP0946_T1001	DICK CREEK	E. COLI
PATOKA RIVER	51202090406	DUBOIS	INP0946_T1002	CROOKED CREEK	E. COLI
PATOKA RIVER	51202090406	DUBOIS	INP0946_T1002	CROOKED CREEK	NUTRIENTS
PATOKA RIVER	51202090406	DUBOIS	INP0946_T1003	ALTAR CREEK	E. COLI
PATOKA RIVER	51202090501	PIKE	INP0951_01	FLAT CREEK	IMPAIRED BIOTIC COMMUNITIES
PATOKA RIVER	51202090502	PIKE	INP0952_01	FLAT CREEK	E. COLI
PATOKA RIVER	51202090502	PIKE	INP0952_01	FLAT CREEK	IMPAIRED BIOTIC COMMUNITIES

BASIN	HYDROLOGIC UNIT CODE	COUNTY	ASSESSMENT UNIT ID	ASSESSMENT UNIT NAME	CAUSE OF IMPAIRMENT
PATOKA RIVER	51202090502	PIKE	INP0952_01	FLAT CREEK	DISSOLVED OXYGEN
PATOKA RIVER	51202090502	PIKE	INP0952_T1002	FLAT CREEK - UNNAMED TRIBUTARY	IMPAIRED BIOTIC COMMUNITIES
PATOKA RIVER	51202090502	PIKE	INP0952_T1002	FLAT CREEK - UNNAMED TRIBUTARY	E. COLI
PATOKA RIVER	51202090502	PIKE	INP0952_T1003	BONE CREEK	IMPAIRED BIOTIC COMMUNITIES
PATOKA RIVER	51202090502	PIKE	INP0952_T1003	BONE CREEK	E. COLI
PATOKA RIVER	51202090502	PIKE	INP0952_T1004	FLAT CREEK - UNNAMED TRIBUTARY	IMPAIRED BIOTIC COMMUNITIES
PATOKA RIVER	51202090502	PIKE	INP0952_T1004	FLAT CREEK - UNNAMED TRIBUTARY	E. COLI
PATOKA RIVER	51202090502	PIKE	INP0952_T1005	FLAT CREEK - UNNAMED TRIBUTARY	IMPAIRED BIOTIC COMMUNITIES
PATOKA RIVER	51202090503	DUBOIS	INP0953_01	FLAT CREEK	E. COLI
PATOKA RIVER	51202090503	DUBOIS	INP0953_T1004	FLAT CREEK - UNNAMED TRIBUTARY	NUTRIENTS
PATOKA RIVER	51202090503	DUBOIS	INP0953_T1004	FLAT CREEK - UNNAMED TRIBUTARY	E. COLI
PATOKA RIVER	51202090503	DUBOIS	INP0953_T1005	LITTLE FLAT CREEK	E. COLI
PATOKA RIVER	51202090503	DUBOIS	INP0953_T1006	LITTLE FLAT CREEK	E. COLI
PATOKA RIVER	51202090601	PIKE	INP0961_01	CUP CREEK	IMPAIRED BIOTIC COMMUNITIES
PATOKA RIVER	51202090601	PIKE	INP0961_01	CUP CREEK	E. COLI
PATOKA RIVER	51202090601	PIKE	INP0961_T1001	CUP CREEK - UNNAMED TRIBUTARY	IMPAIRED BIOTIC COMMUNITIES
PATOKA RIVER	51202090601	PIKE	INP0961_T1001	CUP CREEK - UNNAMED TRIBUTARY	E. COLI
PATOKA RIVER	51202090602	DUBOIS	INP0962_01	PATOKA RIVER	PCBS (FISH TISSUE)
PATOKA RIVER	51202090602	PIKE	INP0962_02	PATOKA RIVER	PCBS (FISH TISSUE)
PATOKA RIVER	51202090602	PIKE	INP0962_T1005	ROCK CREEK	E. COLI
PATOKA RIVER	51202090602	PIKE	INP0962_T1005	ROCK CREEK	IMPAIRED BIOTIC COMMUNITIES
PATOKA RIVER	51202090602	PIKE	INP0962_T1005	ROCK CREEK	DISSOLVED OXYGEN
PATOKA RIVER	51202090603	PIKE	INP0963_01	PATOKA RIVER	PCBS (FISH TISSUE)
PATOKA RIVER	51202090603	PIKE	INP0963_02	PATOKA RIVER	IMPAIRED BIOTIC COMMUNITIES
PATOKA RIVER	51202090603	PIKE	INP0963_02	PATOKA RIVER	PCBS (FISH TISSUE)
PATOKA RIVER	51202090603	PIKE	INP0963_02	PATOKA RIVER	TOTAL MERCURY (FISH TISSUE)
PATOKA RIVER	51202090603	PIKE	INP0963_03	PATOKA RIVER	PCBS (FISH TISSUE)
PATOKA RIVER	51202090603	PIKE	INP0963_03	PATOKA RIVER	IMPAIRED BIOTIC COMMUNITIES

BASIN	HYDROLOGIC UNIT CODE	COUNTY	ASSESSMENT UNIT ID	ASSESSMENT UNIT NAME	CAUSE OF IMPAIRMENT
PATOKA RIVER	51202090603	PIKE	INP0963_03	PATOKA RIVER	TOTAL MERCURY (FISH TISSUE)
PATOKA RIVER	51202090603	PIKE	INP0963_T1003	LICK CREEK	IMPAIRED BIOTIC COMMUNITIES
PATOKA RIVER	51202090603	PIKE	INP0963_T1004	BRUSTER BRANCH	IMPAIRED BIOTIC COMMUNITIES
PATOKA RIVER	51202090603	PIKE	INP0963_T1005	MILL CREEK	IMPAIRED BIOTIC COMMUNITIES
PATOKA RIVER	51202090604	PIKE	INP0964_01	PATOKA RIVER	PCBS (FISH TISSUE)
PATOKA RIVER	51202090604	PIKE	INP0964_02	PATOKA RIVER	IMPAIRED BIOTIC COMMUNITIES
PATOKA RIVER	51202090604	PIKE	INP0964_02	PATOKA RIVER	PCBS (FISH TISSUE)
PATOKA RIVER	51202090604	PIKE	INP0964_T1005	SUGAR CREEK	DISSOLVED OXYGEN
PATOKA RIVER	51202090605	PIKE	INP0965_01	PATOKA RIVER	PCBS (FISH TISSUE)
PATOKA RIVER	51202090701	PIKE	INP0971_01	PATOKA RIVER, SOUTH FORK	E. COLI
PATOKA RIVER	51202090701	PIKE	INP0971_01	PATOKA RIVER, SOUTH FORK	SULFATE
PATOKA RIVER	51202090701	PIKE	INP0971_01	PATOKA RIVER, SOUTH FORK	IMPAIRED BIOTIC COMMUNITIES
PATOKA RIVER	51202090701	PIKE	INP0971_T1001	PATOKA RIVER, SOUTH FORK - UNNAMED TRIBUTARY	IMPAIRED BIOTIC COMMUNITIES
PATOKA RIVER	51202090701	PIKE	INP0971_T1004	HOUCHIN DITCH	IMPAIRED BIOTIC COMMUNITIES
PATOKA RIVER	51202090702	PIKE	INP0972_01	PATOKA RIVER, SOUTH FORK	E. COLI
PATOKA RIVER	51202090702	PIKE	INP0972_01	PATOKA RIVER, SOUTH FORK	IMPAIRED BIOTIC COMMUNITIES
PATOKA RIVER	51202090702	PIKE	INP0972_T1001	ROUGH CREEK	IMPAIRED BIOTIC COMMUNITIES
PATOKA RIVER	51202090702	PIKE	INP0972_T1003	HONEY CREEK	IMPAIRED BIOTIC COMMUNITIES
PATOKA RIVER	51202090702	PIKE	INP0972_T1003	HONEY CREEK	E. COLI
PATOKA RIVER	51202090702	PIKE	INP0972_T1004	HONEY CREEK	IMPAIRED BIOTIC COMMUNITIES
PATOKA RIVER	51202090703	PIKE	INP0973_01	PATOKA RIVER, SOUTH FORK	IMPAIRED BIOTIC COMMUNITIES
PATOKA RIVER	51202090703	GIBSON	INP0973_01	PATOKA RIVER, SOUTH FORK	E. COLI
PATOKA RIVER	51202090703	PIKE	INP0973_T1001	HAT CREEK	IMPAIRED BIOTIC COMMUNITIES
PATOKA RIVER	51202090703	PIKE	INP0973_T1002	WHEELER CREEK	IMPAIRED BIOTIC COMMUNITIES
PATOKA RIVER	51202090703	PIKE	INP0973_T1004	LICK CREEK	IMPAIRED BIOTIC COMMUNITIES
PATOKA RIVER	51202090703	PIKE	INP0973_T1005	TURKEY CREEK	IMPAIRED BIOTIC COMMUNITIES
PATOKA RIVER	51202090801	GIBSON	INP0981_01	KEG CREEK, EAST FORK	E. COLI

BASIN	HYDROLOGIC UNIT CODE	COUNTY	ASSESSMENT UNIT ID	ASSESSMENT UNIT NAME	CAUSE OF IMPAIRMENT
PATOKA RIVER	51202090801	GIBSON	INP0981_01	KEG CREEK, EAST FORK	IMPAIRED BIOTIC COMMUNITIES
PATOKA RIVER	51202090801	GIBSON	INP0981_01	KEG CREEK, EAST FORK	NUTRIENTS
PATOKA RIVER	51202090802	PIKE	INP0982_01	PATOKA RIVER	PCBS (FISH TISSUE)
PATOKA RIVER	51202090802	GIBSON	INP0982_T1001	HURRICANE CREEK	IMPAIRED BIOTIC COMMUNITIES
PATOKA RIVER	51202090802	GIBSON	INP0982_T1001	HURRICANE CREEK	NUTRIENTS
PATOKA RIVER	51202090802	PIKE	INP0982_T1004	BIG CREEK	NUTRIENTS
PATOKA RIVER	51202090802	PIKE	INP0982_T1004	BIG CREEK	IMPAIRED BIOTIC COMMUNITIES
PATOKA RIVER	51202090804	GIBSON	INP0984_01	PATOKA RIVER	PCBS (FISH TISSUE)
PATOKA RIVER	51202090805	GIBSON	INP0985_01	PATOKA RIVER	PCBS (FISH TISSUE)
PATOKA RIVER	51202090806	GIBSON	INP0986_03	PATOKA RIVER	PCBS (FISH TISSUE)
PATOKA RIVER	51202090806	GIBSON	INP0986_03	PATOKA RIVER	IMPAIRED BIOTIC COMMUNITIES
PATOKA RIVER	51202090807	GIBSON	INP0987_01	PATOKA RIVER	IMPAIRED BIOTIC COMMUNITIES
PATOKA RIVER	51202090807	GIBSON	INP0987_01	PATOKA RIVER	PCBS (FISH TISSUE)
PATOKA RIVER	51202090807	GIBSON	INP0987_02	PATOKA RIVER	PCBS (FISH TISSUE)
PATOKA RIVER	51202090807	GIBSON	INP0987_02	PATOKA RIVER	IMPAIRED BIOTIC COMMUNITIES
OHIO RIVER TRIBUTARIES	50902030302	DEARBORN	INV0332_01	WEST FORK TANNERS CREEK	E. COLI
OHIO RIVER TRIBUTARIES	50902030302	DEARBORN	INV0332_02	WEST FORK TANNERS CREEK	E. COLI
OHIO RIVER TRIBUTARIES	50902030302	DEARBORN	INV0332_03	WEST FORK TANNERS CREEK	E. COLI
OHIO RIVER TRIBUTARIES	50902030302	DEARBORN	INV0332_04	WEST FORK TANNERS CREEK	E. COLI
OHIO RIVER TRIBUTARIES	50902030302	DEARBORN	INV0332_04	WEST FORK TANNERS CREEK	DISSOLVED OXYGEN
OHIO RIVER TRIBUTARIES	50902030303	DEARBORN	INV0333_T1009	BRUSHY FORK	DISSOLVED OXYGEN
OHIO RIVER TRIBUTARIES	50902030304	DEARBORN	INV0334_02	TANNERS CREEK	DISSOLVED OXYGEN
OHIO RIVER TRIBUTARIES	50902030304	DEARBORN	INV0334_02	TANNERS CREEK	PCBS (FISH TISSUE)
OHIO RIVER TRIBUTARIES	50902030304	DEARBORN	INV0334_02	TANNERS CREEK	IMPAIRED BIOTIC COMMUNITIES
OHIO RIVER TRIBUTARIES	50902030304	DEARBORN	INV0334_03	TANNERS CREEK	DISSOLVED OXYGEN
OHIO RIVER TRIBUTARIES	50902030304	DEARBORN	INV0334_03	TANNERS CREEK	PCBS (FISH TISSUE)
OHIO RIVER TRIBUTARIES	50902030304	DEARBORN	INV0334_03	TANNERS CREEK	IMPAIRED BIOTIC COMMUNITIES

BASIN	HYDROLOGIC UNIT CODE	COUNTY	ASSESSMENT UNIT ID	ASSESSMENT UNIT NAME	CAUSE OF IMPAIRMENT
OHIO RIVER TRIBUTARIES	50902030304	DEARBORN	INV0334_04	TANNERS CREEK	PCBS (FISH TISSUE)
OHIO RIVER TRIBUTARIES	50902030304	DEARBORN	INV0334_05	TANNERS CREEK	PCBS (FISH TISSUE)
OHIO RIVER TRIBUTARIES	50902030304	DEARBORN	INV0334_T1005	TURKEY FORK (UPSTREAM LMH UTILITIES)	E. COLI
OHIO RIVER TRIBUTARIES	50902030304	DEARBORN	INV0334_T1008	SALT FORK	E. COLI
OHIO RIVER TRIBUTARIES	50902030401	DEARBORN	INV0341_03	LITTLE HOGAN CREEK	E. COLI
OHIO RIVER TRIBUTARIES	50902030401	DEARBORN	INV0341_04	LITTLE HOGAN CREEK	E. COLI
OHIO RIVER TRIBUTARIES	50902030401	DEARBORN	INV0341_04	LITTLE HOGAN CREEK	IMPAIRED BIOTIC COMMUNITIES
OHIO RIVER TRIBUTARIES	50902030401	DEARBORN	INV0341_T1004	BURTON BRANCH	E. COLI
OHIO RIVER TRIBUTARIES	50902030401	DEARBORN	INV0341_T1005	LITTLE HOGAN CREEK - UNNAMED TRIBUTARY	E. COLI
OHIO RIVER TRIBUTARIES	50902030402	DEARBORN	INV0342_01	SOUTH HOGAN CREEK	IMPAIRED BIOTIC COMMUNITIES
OHIO RIVER TRIBUTARIES	50902030402	DEARBORN	INV0342_02	SOUTH HOGAN CREEK	E. COLI
OHIO RIVER TRIBUTARIES	50902030402	DEARBORN	INV0342_02	SOUTH HOGAN CREEK	IMPAIRED BIOTIC COMMUNITIES
OHIO RIVER TRIBUTARIES	50902030402	DEARBORN	INV0342_T1007	WHITAKER CREEK	E. COLI
OHIO RIVER TRIBUTARIES	50902030402	DEARBORN	INV0342_T1007	WHITAKER CREEK	IMPAIRED BIOTIC COMMUNITIES
OHIO RIVER TRIBUTARIES	50902030402	RIPLEY	INV0342_T1008	WHITAKER CREEK	IMPAIRED BIOTIC COMMUNITIES
OHIO RIVER TRIBUTARIES	50902030402	RIPLEY	INV0342_T1008	WHITAKER CREEK	E. COLI
OHIO RIVER TRIBUTARIES	50902030403	DEARBORN	INV0343_01	SOUTH HOGAN CREEK	E. COLI
OHIO RIVER TRIBUTARIES	50902030403	DEARBORN	INV0343_01	SOUTH HOGAN CREEK	IMPAIRED BIOTIC COMMUNITIES
OHIO RIVER TRIBUTARIES	50902030403	DEARBORN	INV0343_02	SOUTH HOGAN CREEK	PCBS (FISH TISSUE)
OHIO RIVER TRIBUTARIES	50902030403	DEARBORN	INV0343_03	SOUTH HOGAN CREEK	PCBS (FISH TISSUE)
OHIO RIVER TRIBUTARIES	50902030403	DEARBORN	INV0343_T1004	ALLEN BRANCH	IMPAIRED BIOTIC COMMUNITIES
OHIO RIVER TRIBUTARIES	50902030403	DEARBORN	INV0343_T1004	ALLEN BRANCH	DISSOLVED OXYGEN
OHIO RIVER TRIBUTARIES	50902030403	DEARBORN	INV0343_T1004	ALLEN BRANCH	E. COLI
OHIO RIVER TRIBUTARIES	50902030403	DEARBORN	INV0343_T1006	ALLEN BRANCH	IMPAIRED BIOTIC COMMUNITIES
OHIO RIVER TRIBUTARIES	50902030403	DEARBORN	INV0343_T1010	SOUTH HOGAN CREEK - UNNAMED TRIBUTARY	PCBS (FISH TISSUE)
OHIO RIVER TRIBUTARIES	50902030403	DEARBORN	INV0343_T1011	SOUTH HOGAN CREEK - UNNAMED TRIBUTARY	PCBS (FISH TISSUE)

BASIN	HYDROLOGIC UNIT CODE	COUNTY	ASSESSMENT UNIT ID	ASSESSMENT UNIT NAME	CAUSE OF IMPAIRMENT
OHIO RIVER TRIBUTARIES	50902030403	DEARBORN	INV0343_T1012	SOUTH HOGAN CREEK - UNNAMED TRIBUTARY	PCBS (FISH TISSUE)
OHIO RIVER TRIBUTARIES	50902030403	DEARBORN	INV0343_T1013	SOUTH HOGAN CREEK - UNNAMED TRIBUTARY	PCBS (FISH TISSUE)
OHIO RIVER TRIBUTARIES	50902030403	DEARBORN	INV0343_T1014	SOUTH HOGAN CREEK - UNNAMED TRIBUTARY	PCBS (FISH TISSUE)
OHIO RIVER TRIBUTARIES	50902030403	DEARBORN	INV0343_T1015	SOUTH HOGAN CREEK - UNNAMED TRIBUTARY	PCBS (FISH TISSUE)
OHIO RIVER TRIBUTARIES	50902030403	DEARBORN	INV0343_T1016	SOUTH HOGAN CREEK - UNNAMED TRIBUTARY	PCBS (FISH TISSUE)
OHIO RIVER TRIBUTARIES	50902030403	DEARBORN	INV0343_T1017	SOUTH HOGAN CREEK - UNNAMED TRIBUTARY	PCBS (FISH TISSUE)
OHIO RIVER TRIBUTARIES	50902030404	DEARBORN	INV0344_02	NORTH HOGAN CREEK	PCBS (FISH TISSUE)
OHIO RIVER TRIBUTARIES	50902030404	DEARBORN	INV0344_03	HOGAN CREEK	PCBS (FISH TISSUE)
OHIO RIVER TRIBUTARIES	50902030404	DEARBORN	INV0344_T1004	NORTH HOGAN CREEK - UNNAMED TRIBUTARY	PCBS (FISH TISSUE)
OHIO RIVER TRIBUTARIES	50902030404	DEARBORN	INV0344_T1005	NORTH HOGAN CREEK - UNNAMED TRIBUTARY	PCBS (FISH TISSUE)
OHIO RIVER TRIBUTARIES	50902030404	DEARBORN	INV0344_T1006	GOOSE RUN	E. COLI
OHIO RIVER TRIBUTARIES	50902030404	DEARBORN	INV0344_T1006	GOOSE RUN	PCBS (FISH TISSUE)
OHIO RIVER TRIBUTARIES	50902030404	DEARBORN	INV0344_T1006	GOOSE RUN	DISSOLVED OXYGEN
OHIO RIVER TRIBUTARIES	50902030501	DECATUR	INV0351_T1003	TUB CREEK	DISSOLVED OXYGEN
OHIO RIVER TRIBUTARIES	50902030501	DECATUR	INV0351_T1003	TUB CREEK	E. COLI
OHIO RIVER TRIBUTARIES	50902030501	DECATUR	INV0351_T1003	TUB CREEK	IMPAIRED BIOTIC COMMUNITIES
OHIO RIVER TRIBUTARIES	50902030506	RIPLEY	INV0356_01	LAUGHERY CREEK	IMPAIRED BIOTIC COMMUNITIES
OHIO RIVER TRIBUTARIES	50902030506	RIPLEY	INV0356_02	LAUGHERY CREEK	E. COLI
OHIO RIVER TRIBUTARIES	50902030602	ОНЮ	INV0362_T1005	BEAR BRANCH	E. COLI
OHIO RIVER TRIBUTARIES	50902030602	ОНЮ	INV0362_T1005	BEAR BRANCH	IMPAIRED BIOTIC COMMUNITIES
OHIO RIVER TRIBUTARIES	50902030603	DEARBORN	INV0363_02	HAYES BRANCH	IMPAIRED BIOTIC COMMUNITIES
OHIO RIVER TRIBUTARIES	50902030603	DEARBORN	INV0363_02	HAYES BRANCH	E. COLI
OHIO RIVER TRIBUTARIES	50902030604	DEARBORN	INV0364_02	LAUGHERY CREEK	TOTAL MERCURY (FISH TISSUE)
OHIO RIVER TRIBUTARIES	50902030604	DEARBORN	INV0364_03	LAUGHERY CREEK	PCBS (FISH TISSUE)
OHIO RIVER TRIBUTARIES	50902030604	DEARBORN	INV0364_03	LAUGHERY CREEK	TOTAL MERCURY (FISH TISSUE)
OHIO RIVER TRIBUTARIES	50902030604	DEARBORN	INV0364_T1006	LAUGHERY CREEK - UNNAMED TRIBUTARY (BAUM HOLLOW)	TOTAL MERCURY (FISH TISSUE)

BASIN	HYDROLOGIC UNIT CODE	COUNTY	ASSESSMENT UNIT ID	ASSESSMENT UNIT NAME	CAUSE OF IMPAIRMENT
OHIO RIVER TRIBUTARIES	50902030604	DEARBORN	INV0364_T1007	MUD LICK	PCBS (FISH TISSUE)
OHIO RIVER TRIBUTARIES	50902030604	DEARBORN	INV0364_T1007	MUD LICK	TOTAL MERCURY (FISH TISSUE)
OHIO RIVER TRIBUTARIES	50902030701	ОНЮ	INV0371_02	SOUTH FORK LAUGHERY CREEK	E. COLI
OHIO RIVER TRIBUTARIES	50902030701	OHIO	INV0371_T1005	LONG BRANCH	E. COLI
OHIO RIVER TRIBUTARIES	50902030701	OHIO	INV0371_T1006	MUD LICK CREEK	E. COLI
OHIO RIVER TRIBUTARIES	50902030702	DEARBORN	INV0372_01	LAUGHERY CREEK	PCBS (FISH TISSUE)
OHIO RIVER TRIBUTARIES	50902030702	OHIO	INV0372_01	LAUGHERY CREEK	TOTAL MERCURY (FISH TISSUE)
OHIO RIVER TRIBUTARIES	50902030702	DEARBORN	INV0372_02	LAUGHERY CREEK	PCBS (FISH TISSUE)
OHIO RIVER TRIBUTARIES	50902030702	DEARBORN	INV0372_02	LAUGHERY CREEK	TOTAL MERCURY (FISH TISSUE)
OHIO RIVER TRIBUTARIES	50902030702	DEARBORN	INV0372_02	LAUGHERY CREEK	IMPAIRED BIOTIC COMMUNITIES
OHIO RIVER TRIBUTARIES	50902030702	DEARBORN	INV0372_03	LAUGHERY CREEK	PCBS (FISH TISSUE)
OHIO RIVER TRIBUTARIES	50902030702	DEARBORN	INV0372_03	LAUGHERY CREEK	TOTAL MERCURY (FISH TISSUE)
OHIO RIVER TRIBUTARIES	50902030702	DEARBORN	INV0372_03	LAUGHERY CREEK	IMPAIRED BIOTIC COMMUNITIES
OHIO RIVER TRIBUTARIES	50902030702	DEARBORN	INV0372_04	LAUGHERY CREEK	IMPAIRED BIOTIC COMMUNITIES
OHIO RIVER TRIBUTARIES	50902030702	DEARBORN	INV0372_04	LAUGHERY CREEK	PCBS (FISH TISSUE)
OHIO RIVER TRIBUTARIES	50902030702	DEARBORN	INV0372_04	LAUGHERY CREEK	TOTAL MERCURY (FISH TISSUE)
OHIO RIVER TRIBUTARIES	50902030902	SWITZERLAND	INV0392_02	INDIAN CREEK	IMPAIRED BIOTIC COMMUNITIES
OHIO RIVER TRIBUTARIES	50902031007	SWITZERLAND	INV03A7_T1003	LOG LICK CREEK - UNNAMED TRIBUTARY	E. COLI
WHITE RIVER, WEST FORK	51202010102	RANDOLPH	INW0112_01	WHITE RIVER	IMPAIRED BIOTIC COMMUNITIES
WHITE RIVER, WEST FORK	51202010102	RANDOLPH	INW0112_01	WHITE RIVER	PCBS (FISH TISSUE)
WHITE RIVER, WEST FORK	51202010103	RANDOLPH	INW0113_01	WHITE RIVER	PCBS (FISH TISSUE)
WHITE RIVER, WEST FORK	51202010105	RANDOLPH	INW0115_01	WHITE RIVER	PCBS (FISH TISSUE)
WHITE RIVER, WEST FORK	51202010109	RANDOLPH	INW0119_01	WHITE RIVER	PCBS (FISH TISSUE)
WHITE RIVER, WEST FORK	51202010110	DELAWARE	INW011A_01	WHITE RIVER	PCBS (FISH TISSUE)
WHITE RIVER, WEST FORK	51202010111	DELAWARE	INW011B_01	WHITE RIVER	PCBS (FISH TISSUE)
WHITE RIVER, WEST FORK	51202010111	DELAWARE	INW011B_01	WHITE RIVER	IMPAIRED BIOTIC COMMUNITIES

BASIN	HYDROLOGIC UNIT CODE	COUNTY	ASSESSMENT UNIT ID	ASSESSMENT UNIT NAME	CAUSE OF IMPAIRMENT
WHITE RIVER, WEST FORK	51202010201	HENRY	INW0121_01	BUCK CREEK	E. COLI
WHITE RIVER, WEST FORK	51202010202	HENRY	INW0122_01	BELL CREEK	E. COLI
WHITE RIVER, WEST FORK	51202010203	DELAWARE	INW0123_01	NO NAME CREEK	E. COLI
WHITE RIVER, WEST FORK	51202010203	DELAWARE	INW0123_02	BELL CREEK	E. COLI
WHITE RIVER, WEST FORK	51202010203	DELAWARE	INW0123_T1001	WILLIAMS CREEK	E. COLI
WHITE RIVER, WEST FORK	51202010204	DELAWARE	INW0124_01	BUCK CREEK	E. COLI
WHITE RIVER, WEST FORK	51202010204	DELAWARE	INW0124_01	BUCK CREEK	PCBS (FISH TISSUE)
WHITE RIVER, WEST FORK	51202010204	DELAWARE	INW0124_01	BUCK CREEK	IMPAIRED BIOTIC COMMUNITIES
WHITE RIVER, WEST FORK	51202010305	DELAWARE	INW0135_01	WHITE RIVER	PCBS (FISH TISSUE)
WHITE RIVER, WEST FORK	51202010305	DELAWARE	INW0135_01	WHITE RIVER	NUTRIENTS
WHITE RIVER, WEST FORK	51202010305	DELAWARE	INW0135_T1001	YORK PRAIRIE CREEK	E. COLI
WHITE RIVER, WEST FORK	51202010306	DELAWARE	INW0136_01	WHITE RIVER	PCBS (FISH TISSUE)
WHITE RIVER, WEST FORK	51202010306	DELAWARE	INW0136_T1001	SMALL BRANCH	E. COLI
WHITE RIVER, WEST FORK	51202010307	MADISON	INW0137_01	KILLBUCK CREEK	PCBS (FISH TISSUE)
WHITE RIVER, WEST FORK	51202010307	MADISON	INW0137_01	KILLBUCK CREEK	IMPAIRED BIOTIC COMMUNITIES
WHITE RIVER, WEST FORK	51202010307	MADISON	INW0137_02	KILLBUCK CREEK	PCBS (FISH TISSUE)
WHITE RIVER, WEST FORK	51202010308	MADISON	INW0138_01	WHITE RIVER	PCBS (FISH TISSUE)
WHITE RIVER, WEST FORK	51202010308	MADISON	INW0138_01	WHITE RIVER	NUTRIENTS
WHITE RIVER, WEST FORK	51202010310	MADISON	INW013A_01	WHITE RIVER	PCBS (FISH TISSUE)
WHITE RIVER, WEST FORK	51202010310	MADISON	INW013A_02	WHITE RIVER	NUTRIENTS
WHITE RIVER, WEST FORK	51202010310	MADISON	INW013A_02	WHITE RIVER	PCBS (FISH TISSUE)
WHITE RIVER, WEST FORK	51202010405	MADISON	INW0145_01	PIPE CREEK	IMPAIRED BIOTIC COMMUNITIES
WHITE RIVER, WEST FORK	51202010405	MADISON	INW0145_01	PIPE CREEK	PCBS (FISH TISSUE)
WHITE RIVER, WEST FORK	51202010407	MADISON	INW0147_01	PIPE CREEK	PCBS (FISH TISSUE)
WHITE RIVER, WEST FORK	51202010505	HAMILTON	INW0155_T1001	LAMBERSON DITCH	E. COLI
WHITE RIVER, WEST FORK	51202010505	HAMILTON	INW0155_T1001	LAMBERSON DITCH	IMPAIRED BIOTIC COMMUNITIES

BASIN	HYDROLOGIC UNIT CODE	COUNTY	ASSESSMENT UNIT ID	ASSESSMENT UNIT NAME	CAUSE OF IMPAIRMENT
WHITE RIVER, WEST FORK	51202010602	TIPTON	INW0162_01	CICERO CREEK	IMPAIRED BIOTIC COMMUNITIES
WHITE RIVER, WEST FORK	51202010602	TIPTON	INW0162_01	CICERO CREEK	NUTRIENTS
WHITE RIVER, WEST FORK	51202010701	HAMILTON	INW0171_01	WHITE RIVER	PCBS (FISH TISSUE)
WHITE RIVER, WEST FORK	51202010701	HAMILTON	INW0171_02	WHITE RIVER	PCBS (FISH TISSUE)
WHITE RIVER, WEST FORK	51202010704	HAMILTON	INW0174_01	STONY CREEK	PCBS (FISH TISSUE)
WHITE RIVER, WEST FORK	51202010705	HAMILTON	INW0175_01	WHITE RIVER	IMPAIRED BIOTIC COMMUNITIES
WHITE RIVER, WEST FORK	51202010705	HAMILTON	INW0175_01	WHITE RIVER	PCBS (FISH TISSUE)
WHITE RIVER, WEST FORK	51202010705	HAMILTON	INW0175_02	WHITE RIVER	PCBS (FISH TISSUE)
WHITE RIVER, WEST FORK	51202010705	HAMILTON	INW0175_T1002	INGERMAN DITCH	E. COLI
WHITE RIVER, WEST FORK	51202010705	HAMILTON	INW0175_T1003	MALLORY GRANGER DITCH	E. COLI
WHITE RIVER, WEST FORK	51202010801	HENRY	INW0181_01	FALL CREEK	E. COLI
WHITE RIVER, WEST FORK	51202010801	HENRY	INW0181_T1001	HONEY CREEK	E. COLI
WHITE RIVER, WEST FORK	51202010802	MADISON	INW0182_01	SLY FORK	E. COLI
WHITE RIVER, WEST FORK	51202010803	HENRY	INW0183_01	FALL CREEK	E. COLI
WHITE RIVER, WEST FORK	51202010803	HENRY	INW0183_T1001	SUGAR CREEK	E. COLI
WHITE RIVER, WEST FORK	51202010803	HENRY	INW0183_T1002	DEER CREEK	E. COLI
WHITE RIVER, WEST FORK	51202010803	HENRY	INW0183_T1004	MUD CREEK	E. COLI
WHITE RIVER, WEST FORK	51202010803	HENRY	INW0183_T1005	LITTLE CREEK	E. COLI
WHITE RIVER, WEST FORK	51202010804	MADISON	INW0184_01	FALL CREEK	E. COLI
WHITE RIVER, WEST FORK	51202010804	MADISON	INW0184_T1002	PRAIRIE CREEK	E. COLI
WHITE RIVER, WEST FORK	51202010805	MADISON	INW0185_01	LICK CREEK	E. COLI
WHITE RIVER, WEST FORK	51202010805	MADISON	INW0185_T1001	CHADWICK DITCH	E. COLI
WHITE RIVER, WEST FORK	51202010805	MADISON	INW0185_T1002	FORT DITCH	E. COLI
WHITE RIVER, WEST FORK	51202010806	MADISON	INW0186_01	FOSTER BRANCH	E. COLI
WHITE RIVER, WEST FORK	51202010807	MADISON	INW0187_01	LICK CREEK	E. COLI
WHITE RIVER, WEST FORK	51202010808	MADISON	INW0188_01	FALL CREEK	E. COLI

BASIN	HYDROLOGIC UNIT CODE	COUNTY	ASSESSMENT UNIT ID	ASSESSMENT UNIT NAME	CAUSE OF IMPAIRMENT
WHITE RIVER, WEST FORK	51202010808	MADISON	INW0188_02	FALL CREEK	E. COLI
WHITE RIVER, WEST FORK	51202010809	HAMILTON	INW0189_01	FALL CREEK	PCBS (FISH TISSUE)
WHITE RIVER, WEST FORK	51202010902	MARION	INW0192_02	INDIAN CREEK	E. COLI
WHITE RIVER, WEST FORK	51202010902	MARION	INW0192_03	INDIAN CREEK	E. COLI
WHITE RIVER, WEST FORK	51202010902	MARION	INW0192_T1004	INDIAN BRANCH	E. COLI
WHITE RIVER, WEST FORK	51202010904	MARION	INW0194_01	FALL CREEK	PCBS (FISH TISSUE)
WHITE RIVER, WEST FORK	51202010904	MARION	INW0194_02	FALL CREEK	PCBS (FISH TISSUE)
WHITE RIVER, WEST FORK	51202010904	MARION	INW0194_03	FALL CREEK	PCBS (FISH TISSUE)
WHITE RIVER, WEST FORK	51202011001	HAMILTON	INW01A1_01	COOL CREEK	E. COLI
WHITE RIVER, WEST FORK	51202011001	HAMILTON	INW01A1_02	COOL CREEK	E. COLI
WHITE RIVER, WEST FORK	51202011001	HAMILTON	INW01A1_T1001	GRASSY BRANCH	E. COLI
WHITE RIVER, WEST FORK	51202011001	HAMILTON	INW01A1_T1003	COOL CREEK - UNNAMED TRIBUTARY	E. COLI
WHITE RIVER, WEST FORK	51202011002	HAMILTON	INW01A2_01	WHITE RIVER	PCBS (FISH TISSUE)
WHITE RIVER, WEST FORK	51202011003	HAMILTON	INW01A3_01	WHITE RIVER	PCBS (FISH TISSUE)
WHITE RIVER, WEST FORK	51202011003	HAMILTON	INW01A3_T1004	CARMEL CREEK	E. COLI
WHITE RIVER, WEST FORK	51202011003	HAMILTON	INW01A3_T1004	CARMEL CREEK	IMPAIRED BIOTIC COMMUNITIES
WHITE RIVER, WEST FORK	51202011006	MARION	INW01A6_01	WHITE RIVER	PCBS (FISH TISSUE)
WHITE RIVER, WEST FORK	51202011006	MARION	INW01A6_01	WHITE RIVER	NUTRIENTS
WHITE RIVER, WEST FORK	51202011006	MARION	INW01A6_02	WHITE RIVER	PCBS (FISH TISSUE)
WHITE RIVER, WEST FORK	51202011006	MARION	INW01A6_T1002	BROADRIPPLE TRIBUTARY	E. COLI
WHITE RIVER, WEST FORK	51202011006	MARION	INW01A6_T1002	BROADRIPPLE TRIBUTARY	NUTRIENTS
WHITE RIVER, WEST FORK	51202011101	BOONE	INW01B1_01	EAGLE CREEK	E. COLI
WHITE RIVER, WEST FORK	51202011102	BOONE	INW01B2_01	MOUNTS RUN	E. COLI
WHITE RIVER, WEST FORK	51202011103	BOONE	INW01B3_01	EAGLE CREEK	E. COLI
WHITE RIVER, WEST FORK	51202011103	BOONE	INW01B3_01	EAGLE CREEK	IMPAIRED BIOTIC COMMUNITIES
WHITE RIVER, WEST FORK	51202011103	BOONE	INW01B3_T1001	KREAGER DITCH	E. COLI

BASIN	HYDROLOGIC UNIT CODE	COUNTY	ASSESSMENT UNIT ID	ASSESSMENT UNIT NAME	CAUSE OF IMPAIRMENT
WHITE RIVER, WEST FORK	51202011103	BOONE	INW01B3_T1002	FINLEY CREEK	E. COLI
WHITE RIVER, WEST FORK	51202011104	HAMILTON	INW01B4_01	LITTLE EAGLE CREEK	E. COLI
WHITE RIVER, WEST FORK	51202011104	BOONE	INW01B4_02	LITTLE EAGLE CREEK	E. COLI
WHITE RIVER, WEST FORK	51202011104	HAMILTON	INW01B4_T1001	WOODRUFF BRANCH	E. COLI
WHITE RIVER, WEST FORK	51202011105	BOONE	INW01B5_01	EAGLE CREEK	E. COLI
WHITE RIVER, WEST FORK	51202011105	BOONE	INW01B5_T1001	LENOX DITCH	E. COLI
WHITE RIVER, WEST FORK	51202011105	BOONE	INW01B5_T1002	HOLLIDAY CREEK	E. COLI
WHITE RIVER, WEST FORK	51202011105	BOONE	INW01B5_T1003	JACKSON RUN	E. COLI
WHITE RIVER, WEST FORK	51202011106	BOONE	INW01B6_01	FISHBACK CREEK	E. COLI
WHITE RIVER, WEST FORK	51202011106	MARION	INW01B6_02	FISHBACK CREEK	E. COLI
WHITE RIVER, WEST FORK	51202011107	BOONE	INW01B7_01	EAGLE CREEK	E. COLI
WHITE RIVER, WEST FORK	51202011107	MARION	INW01B7_02	EAGLE CREEK	E. COLI
WHITE RIVER, WEST FORK	51202011107	BOONE	INW01B7_T1002	IRISHMAN RUN	E. COLI
WHITE RIVER, WEST FORK	51202011108	HENDRICKS	INW01B8_T1009	SCHOOL BRANCH	E. COLI
WHITE RIVER, WEST FORK	51202011109	MARION	INW01B9_01	LITTLE EAGLE CREEK	E. COLI
WHITE RIVER, WEST FORK	51202011109	MARION	INW01B9_02	LITTLE EAGLE CREEK	E. COLI
WHITE RIVER, WEST FORK	51202011109	MARION	INW01B9_02	LITTLE EAGLE CREEK	IMPAIRED BIOTIC COMMUNITIES
WHITE RIVER, WEST FORK	51202011109	MARION	INW01B9_T1001	GUION CREEK	E. COLI
WHITE RIVER, WEST FORK	51202011109	MARION	INW01B9_T1001	GUION CREEK	IMPAIRED BIOTIC COMMUNITIES
WHITE RIVER, WEST FORK	51202011110	MARION	INW01BA_01	EAGLE CREEK	E. COLI
WHITE RIVER, WEST FORK	51202011110	MARION	INW01BA_01	EAGLE CREEK	PCBS (FISH TISSUE)
WHITE RIVER, WEST FORK	51202011110	MARION	INW01BA_02	EAGLE CREEK	NUTRIENTS
WHITE RIVER, WEST FORK	51202011110	MARION	INW01BA_02	EAGLE CREEK	PCBS (FISH TISSUE)
WHITE RIVER, WEST FORK	51202011110	MARION	INW01BA_02	EAGLE CREEK	E. COLI
WHITE RIVER, WEST FORK	51202011201	MARION	INW01C1_01	WHITE RIVER	PCBS (FISH TISSUE)
WHITE RIVER, WEST FORK	51202011201	MARION	INW01C1_T1001	POGUES RUN	E. COLI

BASIN	HYDROLOGIC UNIT CODE	COUNTY	ASSESSMENT UNIT ID	ASSESSMENT UNIT NAME	CAUSE OF IMPAIRMENT
WHITE RIVER, WEST FORK	51202011201	MARION	INW01C1_T1001	POGUES RUN	IMPAIRED BIOTIC COMMUNITIES
WHITE RIVER, WEST FORK	51202011202	MARION	INW01C2_01	PLEASANT RUN	IMPAIRED BIOTIC COMMUNITIES
WHITE RIVER, WEST FORK	51202011202	MARION	INW01C2_02	PLEASANT RUN	IMPAIRED BIOTIC COMMUNITIES
WHITE RIVER, WEST FORK	51202011202	MARION	INW01C2_T1001	BEAN CREEK	IMPAIRED BIOTIC COMMUNITIES
WHITE RIVER, WEST FORK	51202011202	MARION	INW01C2_T1001	BEAN CREEK	E. COLI
WHITE RIVER, WEST FORK	51202011205	MARION	INW01C4_T1005	DOLLAR HIDE CREEK	E. COLI
WHITE RIVER, WEST FORK	51202011205	MARION	INW01C4_T1005	DOLLAR HIDE CREEK	IMPAIRED BIOTIC COMMUNITIES
WHITE RIVER, WEST FORK	51202011205	MARION	INW01C5_01	WHITE RIVER	PCBS (FISH TISSUE)
WHITE RIVER, WEST FORK	51202011205	MARION	INW01C5_02	WHITE RIVER	IMPAIRED BIOTIC COMMUNITIES
WHITE RIVER, WEST FORK	51202011205	MARION	INW01C5_02	WHITE RIVER	PCBS (FISH TISSUE)
WHITE RIVER, WEST FORK	51202011205	MARION	INW01C5_03	WHITE RIVER	PCBS (FISH TISSUE)
WHITE RIVER, WEST FORK	51202011205	MARION	INW01C5_T1001	HIGHLAND CREEK	PCBS (FISH TISSUE)
WHITE RIVER, WEST FORK	51202011205	MARION	INW01C5_T1003	STATE DITCH	IMPAIRED BIOTIC COMMUNITIES
WHITE RIVER, WEST FORK	51202011205	MARION	INW01C5_T1003	STATE DITCH	E. COLI
WHITE RIVER, WEST FORK	51202011206	MARION	INW01C6_01	PLEASANT RUN CREEK	E. COLI
WHITE RIVER, WEST FORK	51202011206	MARION	INW01C6_01	PLEASANT RUN CREEK	IMPAIRED BIOTIC COMMUNITIES
WHITE RIVER, WEST FORK	51202011206	JOHNSON	INW01C6_02	PLEASANT RUN CREEK	IMPAIRED BIOTIC COMMUNITIES
WHITE RIVER, WEST FORK	51202011206	JOHNSON	INW01C6_T1001	PLEASANT CREEK	IMPAIRED BIOTIC COMMUNITIES
WHITE RIVER, WEST FORK	51202011206	JOHNSON	INW01C6_T1001	PLEASANT CREEK	E. COLI
WHITE RIVER, WEST FORK	51202011206	MARION	INW01C6_T1002	BUFFALO CREEK	IMPAIRED BIOTIC COMMUNITIES
WHITE RIVER, WEST FORK	51202011206	MARION	INW01C6_T1002	BUFFALO CREEK	E. COLI
WHITE RIVER, WEST FORK	51202011301	HENDRICKS	INW01D1_01	WHITELICK CREEK, WEST FORK	E. COLI
WHITE RIVER, WEST FORK	51202011302	HENDRICKS	INW01D2_01	WHITE LICK CREEK	E. COLI
WHITE RIVER, WEST FORK	51202011302	HENDRICKS	INW01D2_02	WHITE LICK CREEK	E. COLI
WHITE RIVER, WEST FORK	51202011302	HENDRICKS	INW01D2_T1001	ETTER DITCH	E. COLI
WHITE RIVER, WEST FORK	51202011302	HENDRICKS	INW01D2_T1002	WILEY THOMPSON DITCH	E. COLI

BASIN	HYDROLOGIC UNIT CODE	COUNTY	ASSESSMENT UNIT ID	ASSESSMENT UNIT NAME	CAUSE OF IMPAIRMENT
WHITE RIVER, WEST FORK	51202011302	HENDRICKS	INW01D2_T1003	BEAMAN DITCH	E. COLI
WHITE RIVER, WEST FORK	51202011303	HENDRICKS	INW01D3_01	WHITE LICK CREEK	E. COLI
WHITE RIVER, WEST FORK	51202011303	HENDRICKS	INW01D3_02	WHITE LICK CREEK	E. COLI
WHITE RIVER, WEST FORK	51202011304	HENDRICKS	INW01D4_01	WHITE LICK CREEK, WEST FORK	E. COLI
WHITE RIVER, WEST FORK	51202011304	HENDRICKS	INW01D4_02	WHITE LICK CREEK, WEST FORK	E. COLI
WHITE RIVER, WEST FORK	51202011304	HENDRICKS	INW01D4_T1001	WHITE LICK CREEK, WEST FORK - UNNAMED TRIBUTARY	E. COLI
WHITE RIVER, WEST FORK	51202011305	HENDRICKS	INW01D5_01	WHITE LICK CREEK	DISSOLVED OXYGEN
WHITE RIVER, WEST FORK	51202011305	HENDRICKS	INW01D5_01	WHITE LICK CREEK	NUTRIENTS
WHITE RIVER, WEST FORK	51202011305	HENDRICKS	INW01D5_02	WHITE LICK CREEK	E. COLI
WHITE RIVER, WEST FORK	51202011305	HENDRICKS	INW01D5_T1001	COSNER BRANCH	E. COLI
WHITE RIVER, WEST FORK	51202011306	HENDRICKS	INW01D6_01	WHITE LICK CREEK	E. COLI
WHITE RIVER, WEST FORK	51202011306	HENDRICKS	INW01D6_02	WHITE LICK CREEK	E. COLI
WHITE RIVER, WEST FORK	51202011306	HENDRICKS	INW01D6_T1001	CLARKS CREEK	E. COLI
WHITE RIVER, WEST FORK	51202011307	HENDRICKS	INW01D7_01	MCCRAKEN CREEK	E. COLI
WHITE RIVER, WEST FORK	51202011307	MORGAN	INW01D7_02	MCCRAKEN CREEK	E. COLI
WHITE RIVER, WEST FORK	51202011307	HENDRICKS	INW01D7_T1001	MCCRAKEN CREEK - UNNAMED TRIBUTARY	E. COLI
WHITE RIVER, WEST FORK	5120201130070	MARION	INW01D7_T1120	MARS DITCH	E. COLI
WHITE RIVER, WEST FORK	5120201130070	MARION	INW01D7_T1120	MARS DITCH	IMPAIRED BIOTIC COMMUNITIES
WHITE RIVER, WEST FORK	51202011308	HENDRICKS	INW01D8_01	WHITE LICK CREEK, EAST FORK	IMPAIRED BIOTIC COMMUNITIES
WHITE RIVER, WEST FORK	51202011308	HENDRICKS	INW01D8_01	WHITE LICK CREEK, EAST FORK	E. COLI
WHITE RIVER, WEST FORK	51202011308	MARION	INW01D8_02	WHITE LICK CREEK, EAST FORK	IMPAIRED BIOTIC COMMUNITIES
WHITE RIVER, WEST FORK	51202011308	MARION	INW01D8_02	WHITE LICK CREEK, EAST FORK	E. COLI
WHITE RIVER, WEST FORK	51202011308	MARION	INW01D8_02A	WHITE LICK CREEK, EAST FORK - UNNAMED TRIBUTARY	E. COLI
WHITE RIVER, WEST FORK	51202011308	HENDRICKS	INW01D8_T1001	COX DITCH	E. COLI
WHITE RIVER, WEST FORK	51202011308	HENDRICKS	INW01D8_T1002	AVON CREEK	E. COLI
WHITE RIVER, WEST FORK	51202011308	HENDRICKS	INW01D8_T1003	SALEM CREEK	E. COLI

BASIN	HYDROLOGIC UNIT CODE	COUNTY	ASSESSMENT UNIT ID	ASSESSMENT UNIT NAME	CAUSE OF IMPAIRMENT
WHITE RIVER, WEST FORK	51202011309	HENDRICKS	INW01D9_01	WHITE LICK CREEK, EAST FORK	E. COLI
WHITE RIVER, WEST FORK	51202011309	MARION	INW01D9_01	WHITE LICK CREEK, EAST FORK	IMPAIRED BIOTIC COMMUNITIES
WHITE RIVER, WEST FORK	51202011309	HENDRICKS	INW01D9_02	WHITE LICK CREEK, EAST FORK	E. COLI
WHITE RIVER, WEST FORK	51202011309	MORGAN	INW01D9_T1002	SILON CREEK	E. COLI
WHITE RIVER, WEST FORK	51202011310	MORGAN	INW01DA_01	WHITE LICK CREEK	E. COLI
WHITE RIVER, WEST FORK	51202011310	MORGAN	INW01DA_02	WHITE LICK CREEK	E. COLI
WHITE RIVER, WEST FORK	51202011310	MORGAN	INW01DA_03	WHITE LICK CREEK	PCBS (FISH TISSUE)
WHITE RIVER, WEST FORK	51202011310	MORGAN	INW01DA_03	WHITE LICK CREEK	E. COLI
WHITE RIVER, WEST FORK	51202011310	MORGAN	INW01DA_03	WHITE LICK CREEK	NUTRIENTS
WHITE RIVER, WEST FORK	51202011310	MORGAN	INW01DA_T1005	MONICAL BRANCH	E. COLI
WHITE RIVER, WEST FORK	51202011310	MORGAN	INW01DA_T1005	MONICAL BRANCH	PCBS (FISH TISSUE)
WHITE RIVER, WEST FORK	51202011402	JOHNSON	INW01E2_01	WHITE RIVER	FREE CYANIDE
WHITE RIVER, WEST FORK	51202011402	JOHNSON	INW01E2_01	WHITE RIVER	PCBS (FISH TISSUE)
WHITE RIVER, WEST FORK	51202011402	MORGAN	INW01E2_02	WHITE RIVER	PCBS (FISH TISSUE)
WHITE RIVER, WEST FORK	51202011402	MORGAN	INW01E2_02	WHITE RIVER	NUTRIENTS
WHITE RIVER, WEST FORK	51202011402	MORGAN	INW01E2_02	WHITE RIVER	FREE CYANIDE
WHITE RIVER, WEST FORK	51202011403	JOHNSON	INW01E3_01	CROOKED CREEK	E. COLI
WHITE RIVER, WEST FORK	51202011403	MORGAN	INW01E3_02	CROOKED CREEK	E. COLI
WHITE RIVER, WEST FORK	51202011404	MORGAN	INW01E4_02	STOTTS PRONG, SOUTH FORK	E. COLI
WHITE RIVER, WEST FORK	51202011405	MORGAN	INW01E5_01	STOTTS CREEK	E. COLI
WHITE RIVER, WEST FORK	51202011405	MORGAN	INW01E5_T1004	STOTTS CREEK, NORTH PRONG	E. COLI
WHITE RIVER, WEST FORK	51202011407	MORGAN	INW01E7_02	WHITE RIVER	PCBS (FISH TISSUE)
WHITE RIVER, WEST FORK	51202011407	MORGAN	INW01E7_03	WHITE RIVER	PCBS (FISH TISSUE)
WHITE RIVER, WEST FORK	51202011503	MORGAN	INW01F3_01	WHITE RIVER	TOTAL MERCURY (WATER)
WHITE RIVER, WEST FORK	51202011503	MORGAN	INW01F3_01	WHITE RIVER	PCBS (FISH TISSUE)
WHITE RIVER, WEST FORK	51202011503	MORGAN	INW01F3_02	WHITE RIVER	NUTRIENTS

BASIN	HYDROLOGIC UNIT CODE	COUNTY	ASSESSMENT UNIT ID	ASSESSMENT UNIT NAME	CAUSE OF IMPAIRMENT
WHITE RIVER, WEST FORK	51202011503	MORGAN	INW01F3_02	WHITE RIVER	PCBS (FISH TISSUE)
WHITE RIVER, WEST FORK	51202011503	MORGAN	INW01F3_03	WHITE RIVER	PCBS (FISH TISSUE)
WHITE RIVER, WEST FORK	51202011702	MORGAN	INW01H2_01	WHITE RIVER	PCBS (FISH TISSUE)
WHITE RIVER, WEST FORK	51202011703	MORGAN	INW01H3_01	WHITE RIVER	PCBS (FISH TISSUE)
WHITE RIVER, WEST FORK	51202011704	MONROE	INW01H4_01	WHITE RIVER	PCBS (FISH TISSUE)
WHITE RIVER, WEST FORK	5120201080110	HAMILTON	INW01P1036_00	MORSE RESERVOIR	PCBS (FISH TISSUE)
WHITE RIVER, WEST FORK	5120201080110	HAMILTON	INW01P1036_00	MORSE RESERVOIR	ALGAE
WHITE RIVER, WEST FORK	5120201080110	HAMILTON	INW01P1036_00	MORSE RESERVOIR	TASTE AND ODOR
WHITE RIVER, WEST FORK	5120201100150	HAMILTON	INW01P1048_00	GEIST RESERVOIR	PCBS (FISH TISSUE)
WHITE RIVER, WEST FORK	5120201100150	HAMILTON	INW01P1048_00	GEIST RESERVOIR	TASTE AND ODOR
WHITE RIVER, WEST FORK	5120201100150	HAMILTON	INW01P1048_00	GEIST RESERVOIR	ALGAE
WHITE RIVER, WEST FORK	5120201120100	MARION	INW01P1069_00	EAGLE CREEK RESERVOIR	ALGAE
WHITE RIVER, WEST FORK	5120201120100	MARION	INW01P1069_00	EAGLE CREEK RESERVOIR	PCBS (FISH TISSUE)
WHITE RIVER, WEST FORK	5120201120100	MARION	INW01P1069_00	EAGLE CREEK RESERVOIR	TASTE AND ODOR
WHITE RIVER, WEST FORK	51202020101	BROWN	INW0211_T1002	BEANBLOSSOM CREEK	E. COLI
WHITE RIVER, WEST FORK	51202020101	BROWN	INW0211_T1004	HOPPERS BRANCH	E. COLI
WHITE RIVER, WEST FORK	51202020106	MONROE	INW0216_01	BEANBLOSSOM CREEK	PCBS (FISH TISSUE)
WHITE RIVER, WEST FORK	51202020107	MONROE	INW0217_01	BEANBLOSSOM CREEK	DISSOLVED OXYGEN
WHITE RIVER, WEST FORK	51202020107	MONROE	INW0217_01	BEANBLOSSOM CREEK	PCBS (FISH TISSUE)
WHITE RIVER, WEST FORK	51202020107	MONROE	INW0217_01	BEANBLOSSOM CREEK	IMPAIRED BIOTIC COMMUNITIES
WHITE RIVER, WEST FORK	5120202010070	MONROE	INW0217_T1015	SOUTH FORK GRIFFY CREEK	IMPAIRED BIOTIC COMMUNITIES
WHITE RIVER, WEST FORK	51202020108	MONROE	INW0218_01	BEANBLOSSOM CREEK	PCBS (FISH TISSUE)
WHITE RIVER, WEST FORK	51202020202	OWEN	INW0222_01	WHITE RIVER	NUTRIENTS
WHITE RIVER, WEST FORK	51202020202	OWEN	INW0222_01	WHITE RIVER	PCBS (FISH TISSUE)
WHITE RIVER, WEST FORK	51202020202	OWEN	INW0222_01	WHITE RIVER	TOTAL MERCURY (FISH TISSUE)
WHITE RIVER, WEST FORK	51202020202	OWEN	INW0222_01	WHITE RIVER	IMPAIRED BIOTIC COMMUNITIES

BASIN	HYDROLOGIC UNIT CODE	COUNTY	ASSESSMENT UNIT ID	ASSESSMENT UNIT NAME	CAUSE OF IMPAIRMENT
WHITE RIVER, WEST FORK	5120202020030	OWEN	INW0223_M1010	WHITE RIVER	PCBS (FISH TISSUE)
WHITE RIVER, WEST FORK	5120202020030	OWEN	INW0223_M1010	WHITE RIVER	TOTAL MERCURY (FISH TISSUE)
WHITE RIVER, WEST FORK	51202020203	OWEN	INW0223_T1003	MCCORMICKS CREEK	IMPAIRED BIOTIC COMMUNITIES
WHITE RIVER, WEST FORK	51202020203	OWEN	INW0223_T1003	MCCORMICKS CREEK	DISSOLVED OXYGEN
WHITE RIVER, WEST FORK	51202020205	OWEN	INW0225_01	WHITE RIVER	NUTRIENTS
WHITE RIVER, WEST FORK	51202020205	OWEN	INW0225_01	WHITE RIVER	PCBS (FISH TISSUE)
WHITE RIVER, WEST FORK	51202020205	OWEN	INW0225_01	WHITE RIVER	TOTAL MERCURY (FISH TISSUE)
WHITE RIVER, WEST FORK	51202020209	OWEN	INW0229_02	FISH CREEK	IMPAIRED BIOTIC COMMUNITIES
WHITE RIVER, WEST FORK	51202020210	OWEN	INW022A_01	WHITE RIVER	PCBS (FISH TISSUE)
WHITE RIVER, WEST FORK	51202020210	OWEN	INW022A_01	WHITE RIVER	TOTAL MERCURY (FISH TISSUE)
WHITE RIVER, WEST FORK	5120202020100	OWEN	INW022A_T1060	UNNAMED BRANCH EAST FORK FISH CREEK	IMPAIRED BIOTIC COMMUNITIES
WHITE RIVER, WEST FORK	51202020211	GREENE	INW022B_01	WHITE RIVER	PCBS (FISH TISSUE)
WHITE RIVER, WEST FORK	5120202020150	GREENE	INW022F_M1061	WHITE RIVER	PCBS (FISH TISSUE)
WHITE RIVER, WEST FORK	51202020301	MONROE	INW0231_01	RICHLAND CREEK	DISSOLVED OXYGEN
WHITE RIVER, WEST FORK	51202020301	MONROE	INW0231_01	RICHLAND CREEK	NUTRIENTS
WHITE RIVER, WEST FORK	51202020301	MONROE	INW0231_01	RICHLAND CREEK	PCBS (FISH TISSUE)
WHITE RIVER, WEST FORK	51202020301	GREENE	INW0231_02	RICHLAND CREEK	PCBS (FISH TISSUE)
WHITE RIVER, WEST FORK	51202020301	MONROE	INW0231_T1001	RICHLAND CREEK - UNNAMED TRIBUTARY	E. COLI
WHITE RIVER, WEST FORK	51202020301	MONROE	INW0231_T1001	RICHLAND CREEK - UNNAMED TRIBUTARY	IMPAIRED BIOTIC COMMUNITIES
WHITE RIVER, WEST FORK	51202020301	MONROE	INW0231_T1002	LITTLE RICHLAND CREEK	DISSOLVED OXYGEN
WHITE RIVER, WEST FORK	51202020302	GREENE	INW0232_T1001	RICHLAND CREEK - UNNAMED TRIBUTARY	E. COLI
WHITE RIVER, WEST FORK	51202020302	GREENE	INW0232_T1002	BLAKEMAN HOLLOW	DISSOLVED OXYGEN
WHITE RIVER, WEST FORK	51202020302	GREENE	INW0232_T1002	BLAKEMAN HOLLOW	E. COLI
WHITE RIVER, WEST FORK	51202020303	GREENE	INW0233_01	BRIDGE CREEK	E. COLI
WHITE RIVER, WEST FORK	51202020303	GREENE	INW0233_01	BRIDGE CREEK	IMPAIRED BIOTIC COMMUNITIES
WHITE RIVER, WEST FORK	51202020303	GREENE	INW0233_01	BRIDGE CREEK	DISSOLVED OXYGEN

BASIN	HYDROLOGIC UNIT CODE	COUNTY	ASSESSMENT UNIT ID	ASSESSMENT UNIT NAME	CAUSE OF IMPAIRMENT
WHITE RIVER, WEST FORK	51202020305	GREENE	INW0235_T1002	CAMP CREEK	E. COLI
WHITE RIVER, WEST FORK	51202020305	GREENE	INW0235_T1003	RICHLAND CREEK - UNNAMED TRIBUTARY	E. COLI
WHITE RIVER, WEST FORK	51202020306	GREENE	INW0236_T1001	CLIFTY BRANCH	E. COLI
WHITE RIVER, WEST FORK	51202020306	GREENE	INW0236_T1001	CLIFTY BRANCH	IMPAIRED BIOTIC COMMUNITIES
WHITE RIVER, WEST FORK	51202020306	GREENE	INW0236_T1002	CLIFTY BRANCH	NUTRIENTS
WHITE RIVER, WEST FORK	51202020306	GREENE	INW0236_T1002	CLIFTY BRANCH	DISSOLVED OXYGEN
WHITE RIVER, WEST FORK	51202020306	GREENE	INW0236_T1002	CLIFTY BRANCH	E. COLI
WHITE RIVER, WEST FORK	51202020306	GREENE	INW0236_T1003	STALCUP BRANCH	E. COLI
WHITE RIVER, WEST FORK	51202020307	GREENE	INW0237_01	PLUMMER CREEK	IMPAIRED BIOTIC COMMUNITIES
WHITE RIVER, WEST FORK	51202020307	GREENE	INW0237_02	PLUMMER CREEK	DISSOLVED OXYGEN
WHITE RIVER, WEST FORK	51202020307	GREENE	INW0237_02	PLUMMER CREEK	IMPAIRED BIOTIC COMMUNITIES
WHITE RIVER, WEST FORK	51202020307	GREENE	INW0237_T1003	BLACK ANKLE CREEK - UNNAMED TRIBUTARY	IMPAIRED BIOTIC COMMUNITIES
WHITE RIVER, WEST FORK	51202020308	GREENE	INW0238_T1004	WILDCAT BRANCH	IMPAIRED BIOTIC COMMUNITIES
WHITE RIVER, WEST FORK	51202020308	GREENE	INW0238_T1006	ORE BRANCH	IMPAIRED BIOTIC COMMUNITIES
WHITE RIVER, WEST FORK	51202020309	GREENE	INW0239_T1001	FLYBOW BRANCH	IMPAIRED BIOTIC COMMUNITIES
WHITE RIVER, WEST FORK	5120202040010	GREENE	INW0241_T1164	LITTLE RICHLAND CREEK	IMPAIRED BIOTIC COMMUNITIES
WHITE RIVER, WEST FORK	51202020402	GREENE	INW0242_01	LATTAS CREEK	E. COLI
WHITE RIVER, WEST FORK	51202020402	GREENE	INW0242_T1001	MILLER CREEK	IMPAIRED BIOTIC COMMUNITIES
WHITE RIVER, WEST FORK	51202020402	GREENE	INW0242_T1001	MILLER CREEK	E. COLI
WHITE RIVER, WEST FORK	51202020404	GREENE	INW0244_01	WHITE RIVER	NUTRIENTS
WHITE RIVER, WEST FORK	51202020404	GREENE	INW0244_01	WHITE RIVER	PCBS (FISH TISSUE)
WHITE RIVER, WEST FORK	51202020504	GREENE	INW0254_01	WHITE RIVER	PCBS (FISH TISSUE)
WHITE RIVER, WEST FORK	5120202050040	GREENE	INW0254_M1029	WHITE RIVER-NEWBERRY TRIBS	PCBS (FISH TISSUE)
WHITE RIVER, WEST FORK	51202020505	GREENE	INW0255_01	FOURMILE CREEK	IMPAIRED BIOTIC COMMUNITIES
WHITE RIVER, WEST FORK	51202020505	GREENE	INW0255_01	FOURMILE CREEK	E. COLI
WHITE RIVER, WEST FORK	51202020505	GREENE	INW0255_T1001	HALL BRANCH	E. COLI

BASIN	HYDROLOGIC UNIT CODE	COUNTY	ASSESSMENT UNIT ID	ASSESSMENT UNIT NAME	CAUSE OF IMPAIRMENT
WHITE RIVER, WEST FORK	51202020505	GREENE	INW0255_T1001	HALL BRANCH	IMPAIRED BIOTIC COMMUNITIES
WHITE RIVER, WEST FORK	51202020505	GREENE	INW0255_T1002	TIMMONS DITCH	E. COLI
WHITE RIVER, WEST FORK	51202020505	GREENE	INW0255_T1002	TIMMONS DITCH	IMPAIRED BIOTIC COMMUNITIES
WHITE RIVER, WEST FORK	51202020506	GREENE	INW0256_01	WHITE RIVER	PCBS (FISH TISSUE)
WHITE RIVER, WEST FORK	51202020506	GREENE	INW0256_01	WHITE RIVER	E. COLI
WHITE RIVER, WEST FORK	51202020506	GREENE	INW0256_01	WHITE RIVER	IMPAIRED BIOTIC COMMUNITIES
WHITE RIVER, WEST FORK	51202020508	DAVIESS	INW0258_01	WHITE RIVER	PCBS (FISH TISSUE)
WHITE RIVER, WEST FORK	5120202050080	GREENE	INW0258_M1030	WHITE RIVER, WEST FORK	PCBS (FISH TISSUE)
WHITE RIVER, WEST FORK	51202020602	GREENE	INW0262_01	BUCK CREEK	E. COLI
WHITE RIVER, WEST FORK	51202020603	GREENE	INW0263_01	BLACK CREEK	IMPAIRED BIOTIC COMMUNITIES
WHITE RIVER, WEST FORK	51202020603	SULLIVAN	INW0263_02	SPENCER CREEK	IMPAIRED BIOTIC COMMUNITIES
WHITE RIVER, WEST FORK	51202020604	GREENE	INW0264_01	BLACK CREEK	E. COLI
WHITE RIVER, WEST FORK	51202020605	KNOX	INW0265_01	BLACK CREEK	E. COLI
WHITE RIVER, WEST FORK	51202020605	KNOX	INW0265_T1001	SINGER DITCH	E. COLI
WHITE RIVER, WEST FORK	51202020605	KNOX	INW0265_T1002	HILL DITCH	E. COLI
WHITE RIVER, WEST FORK	51202020701	DAVIESS	INW0271_02	FLAT CREEK	NUTRIENTS
WHITE RIVER, WEST FORK	51202020701	DAVIESS	INW0271_02	FLAT CREEK	DISSOLVED OXYGEN
WHITE RIVER, WEST FORK	51202020701	DAVIESS	INW0271_T1003	FLAT CREEK	DISSOLVED OXYGEN
WHITE RIVER, WEST FORK	51202020701	DAVIESS	INW0271_T1003	FLAT CREEK	NUTRIENTS
WHITE RIVER, WEST FORK	51202020706	DAVIESS	INW0276_01	PRAIRIE CREEK, NORTH FORK	IMPAIRED BIOTIC COMMUNITIES
WHITE RIVER, WEST FORK	51202020706	DAVIESS	INW0276_02	PRAIRIE CREEK, NORTH FORK	IMPAIRED BIOTIC COMMUNITIES
WHITE RIVER, WEST FORK	51202020706	DAVIESS	INW0276_T1001	PRAIRIE CREEK, NORTH FORK - UNNAMED TRIBUTARY	NUTRIENTS
WHITE RIVER, WEST FORK	51202020706	DAVIESS	INW0276_T1001	PRAIRIE CREEK, NORTH FORK - UNNAMED TRIBUTARY	PH
WHITE RIVER, WEST FORK	51202020706	DAVIESS	INW0276_T1002	PRAIRIE CREEK, NORTH FORK - UNNAMED TRIBUTARY	E. COLI
WHITE RIVER, WEST FORK	51202020706	DAVIESS	INW0276_T1003	PRAIRIE CREEK, NORTH FORK - UNNAMED TRIBUTARY	E. COLI
WHITE RIVER, WEST FORK	51202020707	DAVIESS	INW0277_01	PRAIRIE CREEK	IMPAIRED BIOTIC COMMUNITIES

BASIN	HYDROLOGIC UNIT CODE	COUNTY	ASSESSMENT UNIT ID	ASSESSMENT UNIT NAME	CAUSE OF IMPAIRMENT
WHITE RIVER, WEST FORK	51202020803	KNOX	INW0283_01	WHITE RIVER	E. COLI
WHITE RIVER, WEST FORK	51202020803	KNOX	INW0283_01	WHITE RIVER	IMPAIRED BIOTIC COMMUNITIES
WHITE RIVER, WEST FORK	51202020803	KNOX	INW0283_01	WHITE RIVER	PCBS (FISH TISSUE)
WHITE RIVER, WEST FORK	51202020803	KNOX	INW0283_02	WHITE RIVER	E. COLI
WHITE RIVER, WEST FORK	51202020803	KNOX	INW0283_02	WHITE RIVER	PCBS (FISH TISSUE)
WHITE RIVER, WEST FORK	51202020804	KNOX	INW0284_01	WHITE RIVER	E. COLI
WHITE RIVER, WEST FORK	51202020804	KNOX	INW0284_01	WHITE RIVER	IMPAIRED BIOTIC COMMUNITIES
WHITE RIVER, WEST FORK	51202020804	KNOX	INW0284_01	WHITE RIVER	PCBS (FISH TISSUE)
WHITE RIVER, WEST FORK	51202020901	DAVIESS	INW0291_01	VEALE CREEK	E. COLI
WHITE RIVER, WEST FORK	51202020902	DAVIESS	INW0292_01	VEALE CREEK	E. COLI
WHITE RIVER, WEST FORK	51202020903	DAVIESS	INW0293_01	WHITE RIVER	IMPAIRED BIOTIC COMMUNITIES
WHITE RIVER, WEST FORK	51202020903	DAVIESS	INW0293_01	WHITE RIVER	PCBS (FISH TISSUE)
WHITE RIVER, WEST FORK	51202020903	DAVIESS	INW0293_T1001	HAWKINS CREEK	IMPAIRED BIOTIC COMMUNITIES
WHITE RIVER, WEST FORK	51202020905	KNOX	INW0295_T1001	KESSINGER DITCH - UNNAMED TRIBUTARY	PH
WHITE RIVER, WEST FORK	51202020905	KNOX	INW0295_T1001	KESSINGER DITCH - UNNAMED TRIBUTARY	DISSOLVED OXYGEN
WHITE RIVER, WEST FORK	51202020907	KNOX	INW0297_01	WHITE RIVER	IMPAIRED BIOTIC COMMUNITIES
WHITE RIVER, WEST FORK	51202020907	KNOX	INW0297_01	WHITE RIVER	PCBS (FISH TISSUE)
WHITE RIVER, WEST FORK	51202020907	DAVIESS	INW0297_02	WHITE RIVER	IMPAIRED BIOTIC COMMUNITIES
WHITE RIVER, WEST FORK	51202020907	DAVIESS	INW0297_02	WHITE RIVER	PCBS (FISH TISSUE)
WHITE RIVER, WEST FORK	51202021001	PIKE	INW02A1_01	WHITE RIVER	IMPAIRED BIOTIC COMMUNITIES
WHITE RIVER, WEST FORK	51202021001	PIKE	INW02A1_01	WHITE RIVER	E. COLI
WHITE RIVER, WEST FORK	51202021001	PIKE	INW02A1_01	WHITE RIVER	PCBS (FISH TISSUE)
WHITE RIVER, WEST FORK	51202021003	KNOX	INW02A3_01	WHITE RIVER	PCBS (FISH TISSUE)
WHITE RIVER, WEST FORK	51202021003	KNOX	INW02A3_01	WHITE RIVER	IMPAIRED BIOTIC COMMUNITIES
WHITE RIVER, WEST FORK	51202021003	KNOX	INW02A3_01	WHITE RIVER	E. COLI
WHITE RIVER, WEST FORK	51202021004	PIKE	INW02A4_01	HARBIN CREEK	E. COLI

BASIN	HYDROLOGIC UNIT CODE	COUNTY	ASSESSMENT UNIT ID	ASSESSMENT UNIT NAME	CAUSE OF IMPAIRMENT
WHITE RIVER, WEST FORK	51202021004	PIKE	INW02A4_02	CONGER CREEK	E. COLI
WHITE RIVER, WEST FORK	51202021004	PIKE	INW02A4_T1002	CONGER CREEK	E. COLI
WHITE RIVER, WEST FORK	51202021004	PIKE	INW02A4_T1003	HARBIN CREEK - UNNAMED TRIBUTARY	E. COLI
WHITE RIVER, WEST FORK	51202021006	GIBSON	INW02A6_02	WHITE RIVER	PCBS (FISH TISSUE)
WHITE RIVER, WEST FORK	51202021006	GIBSON	INW02A6_02	WHITE RIVER	E. COLI
WHITE RIVER, WEST FORK	51202021006	KNOX	INW02A6_03	WHITE RIVER	E. COLI
WHITE RIVER, WEST FORK	51202021006	KNOX	INW02A6_03	WHITE RIVER	PCBS (FISH TISSUE)
WHITE RIVER, WEST FORK	51202021007	KNOX	INW02A7_01	WHITE RIVER	IMPAIRED BIOTIC COMMUNITIES
WHITE RIVER, WEST FORK	51202021007	KNOX	INW02A7_01	WHITE RIVER	NUTRIENTS
WHITE RIVER, WEST FORK	51202021007	KNOX	INW02A7_01	WHITE RIVER	PCBS (FISH TISSUE)
WHITE RIVER, WEST FORK	5120202080010	DAVIESS	INW02P1045_00	PRAIRIE CREEK RESERVOIR NO. A-4-1 (FISHER DAM)	E. COLI
WHITE RIVER, WEST FORK	5120202010070	MONROE	INW02P1079_00	GRIFFY RESERVOIR	TOTAL MERCURY (FISH TISSUE)
WHITE RIVER, WEST FORK	51202030101	BOONE	INW0311_01	EDLIN DITCH	E. COLI
WHITE RIVER, WEST FORK	51202030101	BOONE	INW0311_T1002	GRASSY BRANCH	E. COLI
WHITE RIVER, WEST FORK	51202030102	HENDRICKS	INW0312_01	BIG WALNUT CREEK, EAST FORK	E. COLI
WHITE RIVER, WEST FORK	51202030104	HENDRICKS	INW0314_01	BIG WALNUT CREEK	E. COLI
WHITE RIVER, WEST FORK	51202030104	BOONE	INW0314_T1001	CUNNINGHAM DITCH	E. COLI
WHITE RIVER, WEST FORK	51202030201	PUTNAM	INW0321_01	OWL CREEK	E. COLI
WHITE RIVER, WEST FORK	51202030201	PUTNAM	INW0321_02	OWL CREEK	E. COLI
WHITE RIVER, WEST FORK	51202030201	PUTNAM	INW0321_T1003	OWL CREEK - UNNAMED TRIBUTARY	E. COLI
WHITE RIVER, WEST FORK	51202030201	PUTNAM	INW0321_T1005	OWL CREEK - UNNAMED TRIBUTARY	E. COLI
WHITE RIVER, WEST FORK	51202030201	PUTNAM	INW0321_T1007	OWL CREEK - UNNAMED TRIBUTARY	E. COLI
WHITE RIVER, WEST FORK	51202030202	PUTNAM	INW0322_01	LITTLE WALNUT CREEK	E. COLI
WHITE RIVER, WEST FORK	51202030202	PUTNAM	INW0322_02	LITTLE WALNUT CREEK	E. COLI
WHITE RIVER, WEST FORK	51202030202	PUTNAM	INW0322_03	JONES CREEK	E. COLI
WHITE RIVER, WEST FORK	51202030202	PUTNAM	INW0322_03	JONES CREEK	IMPAIRED BIOTIC COMMUNITIES

BASIN	HYDROLOGIC UNIT CODE	COUNTY	ASSESSMENT UNIT ID	ASSESSMENT UNIT NAME	CAUSE OF IMPAIRMENT
WHITE RIVER, WEST FORK	51202030202	PUTNAM	INW0322_04	JONES CREEK	E. COLI
WHITE RIVER, WEST FORK	51202030202	PUTNAM	INW0322_05	FALLS BRANCH	E. COLI
WHITE RIVER, WEST FORK	51202030202	PUTNAM	INW0322_T1003	LITTLE WALNUT CREEK - UNNAMED TRIBUTARY	E. COLI
WHITE RIVER, WEST FORK	51202030203	PUTNAM	INW0323_01	LITTLE WALNUT CREEK	E. COLI
WHITE RIVER, WEST FORK	51202030203	PUTNAM	INW0323_02	LONG BRANCH	E. COLI
WHITE RIVER, WEST FORK	51202030203	PUTNAM	INW0323_T1004	LEATHERMAN CREEK	E. COLI
WHITE RIVER, WEST FORK	51202030203	PUTNAM	INW0323_T1009	LONG BRANCH - UNNAMED TRIBUTARY	E. COLI
WHITE RIVER, WEST FORK	51202030301	PUTNAM	INW0331_02	LITTLE DEER CREEK	IMPAIRED BIOTIC COMMUNITIES
WHITE RIVER, WEST FORK	51202030303	PUTNAM	INW0333_01	DEER CREEK	E. COLI
WHITE RIVER, WEST FORK	51202030303	PUTNAM	INW0333_02	DEER CREEK	E. COLI
WHITE RIVER, WEST FORK	51202030303	PUTNAM	INW0333_T1001	MOSQUITO CREEK	E. COLI
WHITE RIVER, WEST FORK	51202030303	PUTNAM	INW0333_T1003	ROCKY CREEK	E. COLI
WHITE RIVER, WEST FORK	51202030303	PUTNAM	INW0333_T1004	DEWEESE CREEK - UNNAMED TRIBUTARY	E. COLI
WHITE RIVER, WEST FORK	51202030303	PUTNAM	INW0333_T1006	LEATHERWOOD CREEK	E. COLI
WHITE RIVER, WEST FORK	51202030401	PUTNAM	INW0341_01	BIG WALNUT CREEK	E. COLI
WHITE RIVER, WEST FORK	51202030401	HENDRICKS	INW0341_T1007	BIG WALNUT CREEK - UNNAMED TRIBUTARY	E. COLI
WHITE RIVER, WEST FORK	51202030402	PUTNAM	INW0342_01	CLEAR CREEK	E. COLI
WHITE RIVER, WEST FORK	51202030402	PUTNAM	INW0342_02	CLEAR CREEK	E. COLI
WHITE RIVER, WEST FORK	51202030402	PUTNAM	INW0342_T1001	CLEAR CREEK	E. COLI
WHITE RIVER, WEST FORK	51202030402	PUTNAM	INW0342_T1003	CLEAR CREEK - UNNAMED TRIBUTARY	E. COLI
WHITE RIVER, WEST FORK	51202030402	PUTNAM	INW0342_T1004	MILLER CREEK	E. COLI
WHITE RIVER, WEST FORK	51202030403	PUTNAM	INW0343_01	BIG WALNUT CREEK	E. COLI
WHITE RIVER, WEST FORK	51202030403	PUTNAM	INW0343_T1001	PLUM CREEK	E. COLI
WHITE RIVER, WEST FORK	51202030403	PUTNAM	INW0343_T1002	BLEDSOE BRANCH	E. COLI
WHITE RIVER, WEST FORK	51202030404	PUTNAM	INW0344_01	BIG WALNUT CREEK	E. COLI
WHITE RIVER, WEST FORK	51202030405	PUTNAM	INW0345_01	BIG WALNUT CREEK	E. COLI

BASIN	HYDROLOGIC UNIT CODE	COUNTY	ASSESSMENT UNIT ID	ASSESSMENT UNIT NAME	CAUSE OF IMPAIRMENT
WHITE RIVER, WEST FORK	51202030405	PUTNAM	INW0345_01	BIG WALNUT CREEK	TOTAL MERCURY (FISH TISSUE)
WHITE RIVER, WEST FORK	51202030405	PUTNAM	INW0345_02	BIG WALNUT CREEK	E. COLI
WHITE RIVER, WEST FORK	51202030405	PUTNAM	INW0345_02	BIG WALNUT CREEK	NUTRIENTS
WHITE RIVER, WEST FORK	51202030405	PUTNAM	INW0345_02	BIG WALNUT CREEK	TOTAL MERCURY (FISH TISSUE)
WHITE RIVER, WEST FORK	51202030405	PUTNAM	INW0345_T1002	MAIDEN RUN	IMPAIRED BIOTIC COMMUNITIES
WHITE RIVER, WEST FORK	51202030405	PUTNAM	INW0345_T1003	JOHNSON BRANCH	E. COLI
WHITE RIVER, WEST FORK	51202030503	HENDRICKS	INW0353_01A	MILL CREEK - UNNAMED TRIBUTARY	E. COLI
WHITE RIVER, WEST FORK	51202030508	PUTNAM	INW0358_01	MILL CREEK	E. COLI
WHITE RIVER, WEST FORK	51202030508	PUTNAM	INW0358_T1001	BELLE UNION BRANCH	E. COLI
WHITE RIVER, WEST FORK	51202030508	PUTNAM	INW0358_T1002	COTTON BRANCH - UNNAMED TRIBUTARY	E. COLI
WHITE RIVER, WEST FORK	51202030509	PUTNAM	INW0359_01	MILL CREEK	E. COLI
WHITE RIVER, WEST FORK	51202030509	PUTNAM	INW0359_T1001	VERMILLION BRANCH	E. COLI
WHITE RIVER, WEST FORK	51202030509	PUTNAM	INW0359_T1003	HIGGINS BRANCH	E. COLI
WHITE RIVER, WEST FORK	51202030509	PUTNAM	INW0359_T1004	HIGGINS BRANCH	E. COLI
WHITE RIVER, WEST FORK	51202030510	PUTNAM	INW035A_01	MILL CREEK	E. COLI
WHITE RIVER, WEST FORK	51202030510	OWEN	INW035A_T1005	MILL CREEK - UNNAMED TRIBUTARY	E. COLI
WHITE RIVER, WEST FORK	51202030512	PUTNAM	INW035C_03	MILL CREEK	E. COLI
WHITE RIVER, WEST FORK	51202030601	CLAY	INW0361_01	BIRCH CREEK	NUTRIENTS
WHITE RIVER, WEST FORK	51202030601	CLAY	INW0361_01	BIRCH CREEK	IMPAIRED BIOTIC COMMUNITIES
WHITE RIVER, WEST FORK	51202030601	CLAY	INW0361_01	BIRCH CREEK	DISSOLVED OXYGEN
WHITE RIVER, WEST FORK	51202030601	CLAY	INW0361_T1001	LITTLE BIRCH CREEK	NUTRIENTS
WHITE RIVER, WEST FORK	51202030601	CLAY	INW0361_T1001	LITTLE BIRCH CREEK	DISSOLVED OXYGEN
WHITE RIVER, WEST FORK	51202030601	CLAY	INW0361_T1001	LITTLE BIRCH CREEK	IMPAIRED BIOTIC COMMUNITIES
WHITE RIVER, WEST FORK	51202030701	CLAY	INW0371_01	CROYS CREEK	E. COLI
WHITE RIVER, WEST FORK	51202030701	CLAY	INW0371_T1001	VAN BUREN CREEK	E. COLI
WHITE RIVER, WEST FORK	51202030702	PUTNAM	INW0372_01	CROYS CREEK	IMPAIRED BIOTIC COMMUNITIES

BASIN	HYDROLOGIC UNIT CODE	COUNTY	ASSESSMENT UNIT ID	ASSESSMENT UNIT NAME	CAUSE OF IMPAIRMENT
WHITE RIVER, WEST FORK	51202030702	PUTNAM	INW0372_01	CROYS CREEK	E. COLI
WHITE RIVER, WEST FORK	51202030702	CLAY	INW0372_T1001	BILLY CREEK	E. COLI
WHITE RIVER, WEST FORK	51202030702	CLAY	INW0372_T1002	GUN CREEK	E. COLI
WHITE RIVER, WEST FORK	51202030702	CLAY	INW0372_T1003	WESLEY DRAIN - UNNAMED TRIBUTARY	E. COLI
WHITE RIVER, WEST FORK	51202030702	PUTNAM	INW0372_T1004	CHURCH CREEK - UNNAMED TRIBUTARY	E. COLI
WHITE RIVER, WEST FORK	51202030703	OWEN	INW0373_01	JORDAN CREEK	E. COLI
WHITE RIVER, WEST FORK	51202030703	CLAY	INW0373_02	JORDAN CREEK	E. COLI
WHITE RIVER, WEST FORK	51202030703	OWEN	INW0373_T1001	JORDAN CREEK, NORTH FORK	E. COLI
WHITE RIVER, WEST FORK	51202030703	OWEN	INW0373_T1003	JORDAN CREEK - UNNAMED TRIBUTARY	E. COLI
WHITE RIVER, WEST FORK	51202030704	CLAY	INW0374_01	EEL RIVER	E. COLI
WHITE RIVER, WEST FORK	51202030704	CLAY	INW0374_T1002	SLATE RUN	E. COLI
WHITE RIVER, WEST FORK	51202030704	CLAY	INW0374_T1003	AHLEMEYER BRANCH	E. COLI
WHITE RIVER, WEST FORK	51202030706	CLAY	INW0376_T1001	HOG CREEK	E. COLI
WHITE RIVER, WEST FORK	51202030706	CLAY	INW0376_T1001	HOG CREEK	IMPAIRED BIOTIC COMMUNITIES
WHITE RIVER, WEST FORK	51202030804	CLAY	INW0384_01	EEL RIVER - UNNAMED TRIBUTARY	IMPAIRED BIOTIC COMMUNITIES
WHITE RIVER, WEST FORK	51202030805	CLAY	INW0385_01	EEL RIVER	IMPAIRED BIOTIC COMMUNITIES
WHITE RIVER, WEST FORK	51202030811	GREENE	INW038B_01	EEL RIVER	NUTRIENTS
WHITE RIVER, EAST FORK	51202040102	HENRY	INW0412_01	BIG BLUE RIVER	IMPAIRED BIOTIC COMMUNITIES
WHITE RIVER, EAST FORK	51202040102	HENRY	INW0412_T1007	LICK BRANCH	E. COLI
WHITE RIVER, EAST FORK	51202040103	HENRY	INW0413_01	BIG BLUE RIVER	PCBS (FISH TISSUE)
WHITE RIVER, EAST FORK	51202040103	HENRY	INW0413_01	BIG BLUE RIVER	IMPAIRED BIOTIC COMMUNITIES
WHITE RIVER, EAST FORK	51202040106	HENRY	INW0416_01	BIG BLUE RIVER	IMPAIRED BIOTIC COMMUNITIES
WHITE RIVER, EAST FORK	51202040106	HENRY	INW0416_01	BIG BLUE RIVER	PCBS (FISH TISSUE)
WHITE RIVER, EAST FORK	51202040106	HENRY	INW0416_02	BIG BLUE RIVER	PCBS (FISH TISSUE)
WHITE RIVER, EAST FORK	51202040108	HENRY	INW0418_01	BIG BLUE RIVER	TOTAL MERCURY (FISH TISSUE)
WHITE RIVER, EAST FORK	51202040108	HENRY	INW0418_01	BIG BLUE RIVER	PCBS (FISH TISSUE)

BASIN	HYDROLOGIC UNIT CODE	COUNTY	ASSESSMENT UNIT ID	ASSESSMENT UNIT NAME	CAUSE OF IMPAIRMENT
WHITE RIVER, EAST FORK	51202040108	RUSH	INW0418_02	BIG BLUE RIVER	PCBS (FISH TISSUE)
WHITE RIVER, EAST FORK	51202040108	RUSH	INW0418_02	BIG BLUE RIVER	TOTAL MERCURY (FISH TISSUE)
WHITE RIVER, WEST FORK	51202040201	RUSH	INW0421_01	LITTLE BLUE RIVER	DISSOLVED OXYGEN
WHITE RIVER, WEST FORK	51202040203	RUSH	INW0423_01	LITTLE BLUE RIVER	IMPAIRED BIOTIC COMMUNITIES
WHITE RIVER, WEST FORK	51202040203	RUSH	INW0423_01	LITTLE BLUE RIVER	DISSOLVED OXYGEN
WHITE RIVER, EAST FORK	51202040205	SHELBY	INW0425_T1002	LITTLE BLUE RIVER - UNNAMED TRIBUTARY	E. COLI
WHITE RIVER, WEST FORK	51202040303	SHELBY	INW0433_01	BRANDYWINE CREEK	E. COLI
WHITE RIVER, EAST FORK	51202040304	SHELBY	INW0434_01	BRANDYWINE CREEK	E. COLI
WHITE RIVER, EAST FORK	51202040304	SHELBY	INW0434_T1003	CLARK DITCH	E. COLI
WHITE RIVER, EAST FORK	51202040401	HANCOCK	INW0441_01	SUGAR CREEK	DISSOLVED OXYGEN
WHITE RIVER, EAST FORK	51202040401	HANCOCK	INW0441_01	SUGAR CREEK	NUTRIENTS
WHITE RIVER, WEST FORK	51202040401	HENRY	INW0441_01	SUGAR CREEK	E. COLI
WHITE RIVER, WEST FORK	51202040401	HENRY	INW0441_T1001	HENDRICKS BROOK	E. COLI
WHITE RIVER, WEST FORK	51202040401	HENRY	INW0441_T1002	GRAIN CREEK	E. COLI
WHITE RIVER, WEST FORK	51202040401	HENRY	INW0441_T1003	PEE DEE DITCH	E. COLI
WHITE RIVER, WEST FORK	51202040402	HANCOCK	INW0442_01	SUGAR CREEK	IMPAIRED BIOTIC COMMUNITIES
WHITE RIVER, EAST FORK	51202040504	MARION	INW0454_01	BUCK CREEK	E. COLI
WHITE RIVER, WEST FORK	51202040504	MARION	INW0454_T1002	DOE CREEK	E. COLI
WHITE RIVER, EAST FORK	51202040504	MARION	INW0454_T1003	BIG RUN	E. COLI
WHITE RIVER, EAST FORK	51202040601	JOHNSON	INW0461_01	YOUNGS CREEK	E. COLI
WHITE RIVER, EAST FORK	51202040601	JOHNSON	INW0461_T1006	MOORES CREEK	E. COLI
WHITE RIVER, EAST FORK	51202040602	JOHNSON	INW0462_01	HURRICANE CREEK	E. COLI
WHITE RIVER, EAST FORK	51202040603	JOHNSON	INW0463_01	YOUNGS CREEK	E. COLI
WHITE RIVER, EAST FORK	51202040603	JOHNSON	INW0463_T1002	CANARY DITCH	E. COLI
WHITE RIVER, EAST FORK	51202040603	JOHNSON	INW0463_T1003	RAY CREEK	E. COLI
WHITE RIVER, EAST FORK	51202040604	JOHNSON	INW0464_01	YOUNGS CREEK	E. COLI

BASIN	HYDROLOGIC UNIT CODE	COUNTY	ASSESSMENT UNIT ID	ASSESSMENT UNIT NAME	CAUSE OF IMPAIRMENT
WHITE RIVER, EAST FORK	51202040604	JOHNSON	INW0464_02	YOUNGS CREEK	E. COLI
WHITE RIVER, EAST FORK	51202040701	SHELBY	INW0471_01	SNAIL CREEK	IMPAIRED BIOTIC COMMUNITIES
WHITE RIVER, WEST FORK	51202040701	SHELBY	INW0471_01	SNAIL CREEK	E. COLI
WHITE RIVER, WEST FORK	51202040701	JOHNSON	INW0471_T1001	SNODGRASS DITCH	E. COLI
WHITE RIVER, WEST FORK	51202040701	SHELBY	INW0471_T1002	SEXTON DITCH	DISSOLVED OXYGEN
WHITE RIVER, WEST FORK	51202040701	SHELBY	INW0471_T1002	SEXTON DITCH	E. COLI
WHITE RIVER, EAST FORK	51202040701	SHELBY	INW0471_T1004	DRY FORK	IMPAIRED BIOTIC COMMUNITIES
WHITE RIVER, EAST FORK	51202040702	JOHNSON	INW0472_T1001	LEATHERWOOD CREEK	DISSOLVED OXYGEN
WHITE RIVER, EAST FORK	51202040702	JOHNSON	INW0472_T1001	LEATHERWOOD CREEK	IMPAIRED BIOTIC COMMUNITIES
WHITE RIVER, EAST FORK	51202040702	JOHNSON	INW0472_T1001	LEATHERWOOD CREEK	E. COLI
WHITE RIVER, EAST FORK	51202040806	SHELBY	INW0486_02	BIG BLUE RIVER	PCBS (FISH TISSUE)
WHITE RIVER, EAST FORK	51202040807	SHELBY	INW0487_01	BIG BLUE RIVER	PCBS (FISH TISSUE)
WHITE RIVER, EAST FORK	5120204090010	JOHNSON	INW0491_01	EAST GRASSY CREEK	E. COLI
WHITE RIVER, EAST FORK	51202040903	BARTHOLOMEW	INW0493_01	DRIFTWOOD RIVER	E. COLI
WHITE RIVER, EAST FORK	5120204090030	JOHNSON	INW0493_T1050	BREWER DITCH	E. COLI
WHITE RIVER, EAST FORK	51202040904	BARTHOLOMEW	INW0494_01	DRIFTWOOD RIVER	E. COLI
WHITE RIVER, EAST FORK	5120204100060	BARTHOLOMEW	INW04A6_M1046	DRIFTWOOD RIVER (NORTH OF CR 400N)	E. COLI
WHITE RIVER, EAST FORK	51202050301	RUSH	INW0531_T1002	HODGE DITCH	NUTRIENTS
WHITE RIVER, EAST FORK	51202050301	RUSH	INW0531_T1002	HODGE DITCH	E. COLI
WHITE RIVER, EAST FORK	51202050301	RUSH	INW0531_T1002	HODGE DITCH	DISSOLVED OXYGEN
WHITE RIVER, EAST FORK	51202050402	RUSH	INW0542_02	FLATROCK RIVER	TOTAL MERCURY (FISH TISSUE)
WHITE RIVER, EAST FORK	51202050403	RUSH	INW0543_01	FLATROCK RIVER	TOTAL MERCURY (FISH TISSUE)
WHITE RIVER, EAST FORK	51202050404	RUSH	INW0544_01	FLATROCK RIVER	TOTAL MERCURY (FISH TISSUE)
WHITE RIVER, EAST FORK	5120205050020	SHELBY	INW0552_T1013	FLATROCK RIVER-WILLOW PARK	PCBS (FISH TISSUE)
WHITE RIVER, EAST FORK	51202060101	RUSH	INW0611_01	CLIFTY CREEK, NORTH BRANCH	E. COLI
WHITE RIVER, EAST FORK	51202060102	DECATUR	INW0612_01	CLIFTY CREEK, MIDDLE FORK	E. COLI

BASIN	HYDROLOGIC UNIT CODE	COUNTY	ASSESSMENT UNIT ID	ASSESSMENT UNIT NAME	CAUSE OF IMPAIRMENT
WHITE RIVER, EAST FORK	51202060102	DECATUR	INW0612_T1005	CLIFTY CREEK, SOUTH BRANCH	E. COLI
WHITE RIVER, EAST FORK	5120206010030	RUSH	INW0613_00	CLIFTY CREEK, NORTH FORK (HEADWATER)	E. COLI
WHITE RIVER, EAST FORK	51202060103	DECATUR	INW0613_03	CLIFTY CREEK	E. COLI
WHITE RIVER, EAST FORK	5120206010030	RUSH	INW0613_T1001	CLIFTY CREEK, NORTH FORK - UNNAMED TRIBUTARY	E. COLI
WHITE RIVER, EAST FORK	51202060104	DECATUR	INW0614_01	CLIFTY CREEK	E. COLI
WHITE RIVER, WEST FORK	51202060105	BARTHOLOMEW	INW0615_02	CLIFTY CREEK, FALL FORK	E. COLI
WHITE RIVER, WEST FORK	51202060105	BARTHOLOMEW	INW0615_03	CLIFTY CREEK, FALL FORK	E. COLI
WHITE RIVER, WEST FORK	51202060105	DECATUR	INW0615_T1002	CLIFTY CREEK, FALL FORK - UNNAMED TRIBUTARY	E. COLI
WHITE RIVER, WEST FORK	51202060105	DECATUR	INW0615_T1003	CLIFTY CREEK, FALL FORK - UNNAMED TRIBUTARY	E. COLI
WHITE RIVER, WEST FORK	51202060105	DECATUR	INW0615_T1004	CLIFTY CREEK, FALL FORK - UNNAMED TRIBUTARY	E. COLI
WHITE RIVER, WEST FORK	51202060105	DECATUR	INW0615_T1005	CLIFTY CREEK, MIDDLE FORK	E. COLI
WHITE RIVER, WEST FORK	51202060105	BARTHOLOMEW	INW0615_T1006	CLIFTY CREEK, MIDDLE FORK	E. COLI
WHITE RIVER, WEST FORK	51202060105	DECATUR	INW0615_T1006A	CLIFTY CREEK, MIDDLE FORK - UNNAMED TRIBUTARY	E. COLI
WHITE RIVER, EAST FORK	51202060107	BARTHOLOMEW	INW0617_01	CLIFTY CREEK	E. COLI
WHITE RIVER, EAST FORK	5120206010130	BARTHOLOMEW	INW061D_01	DUCK CREEK (DOWNSTREAM OF SHAEFER LAKE)	E. COLI
WHITE RIVER, EAST FORK	5120206010140	BARTHOLOMEW	INW061E_00	CLIFTY CREEK	E. COLI
WHITE RIVER, EAST FORK	5120206010150	BARTHOLOMEW	INW061F_00	SLOAN BRANCH CLIFTY CREEK	E. COLI
WHITE RIVER, EAST FORK	51202060205	BARTHOLOMEW	INW0625_01	WHITE RIVER	PCBS (FISH TISSUE)
WHITE RIVER, EAST FORK	51202060205	BARTHOLOMEW	INW0625_01	WHITE RIVER	E. COLI
WHITE RIVER, EAST FORK	51202060301	DECATUR	INW0631_01	SAND CREEK	E. COLI
WHITE RIVER, WEST FORK	51202060302	DECATUR	INW0632_01	MUDDY FORK SAND CREEK	E. COLI
WHITE RIVER, WEST FORK	51202060302	DECATUR	INW0632_02	MUDDY FORK SAND CREEK	IMPAIRED BIOTIC COMMUNITIES
WHITE RIVER, WEST FORK	51202060302	DECATUR	INW0632_02	MUDDY FORK SAND CREEK	E. COLI
WHITE RIVER, WEST FORK	51202060302	DECATUR	INW0632_T1004	MUDDY FORK SAND CREEK - UNNAMED TRIBUTARY	E. COLI
WHITE RIVER, EAST FORK	51202060303	DECATUR	INW0633_02	COBBS FORK	DISSOLVED OXYGEN
WHITE RIVER, EAST FORK	5120206030030	DECATUR	INW0633_T1006	MUDDY FORK (DOWNSTREAM OF GREENSBURG CITY PARK LAKE)	E. COLI

BASIN	HYDROLOGIC UNIT CODE	COUNTY	ASSESSMENT UNIT ID	ASSESSMENT UNIT NAME	CAUSE OF IMPAIRMENT
WHITE RIVER, WEST FORK	51202060304	DECATUR	INW0634_01	SAND CREEK	IMPAIRED BIOTIC COMMUNITIES
WHITE RIVER, WEST FORK	51202060304	DECATUR	INW0634_01	SAND CREEK	E. COLI
WHITE RIVER, EAST FORK	5120206030040	DECATUR	INW0634_T1004	SAND CREEK-GAYNORSVILLE	E. COLI
WHITE RIVER, WEST FORK	51202060304	DECATUR	INW0634_T1006	SAND CREEK - UNNAMED TRIBUTARY	E. COLI
WHITE RIVER, WEST FORK	51202060304	DECATUR	INW0634_T1007	LOST FORK	E. COLI
WHITE RIVER, EAST FORK	51202060305	DECATUR	INW0635_01	SAND CREEK	E. COLI
WHITE RIVER, EAST FORK	51202060308	DECATUR	INW0638_01	WYALOOSING CREEK	IMPAIRED BIOTIC COMMUNITIES
WHITE RIVER, EAST FORK	51202060310	BARTHOLOMEW	INW063A_02	SAND CREEK	E. COLI
WHITE RIVER, EAST FORK	51202060401	BARTHOLOMEW	INW0641_01	WHITE CREEK, EAST FORK	IMPAIRED BIOTIC COMMUNITIES
WHITE RIVER, EAST FORK	51202060401	BARTHOLOMEW	INW0641_02	WHITE CREEK, EAST FORK	IMPAIRED BIOTIC COMMUNITIES
WHITE RIVER, EAST FORK	51202060401	BARTHOLOMEW	INW0641_T1002	WHITE CREEK, EAST FORK - UNNAMED TRIBUTARY	IMPAIRED BIOTIC COMMUNITIES
WHITE RIVER, EAST FORK	5120206040030	JACKSON	INW0643_M1016	EAST FORK WHITE RIVER	PCBS (FISH TISSUE)
WHITE RIVER, EAST FORK	5120206040030	JACKSON	INW0643_M1016	EAST FORK WHITE RIVER	E. COLI
WHITE RIVER, WEST FORK	51202060404	JACKSON	INW0644_02	WHITE CREEK	IMPAIRED BIOTIC COMMUNITIES
WHITE RIVER, WEST FORK	51202060404	JACKSON	INW0644_02	WHITE CREEK	E. COLI
WHITE RIVER, EAST FORK	51202060405	JACKSON	INW0645_T1003	SPRAY CREEK	E. COLI
WHITE RIVER, EAST FORK	51202060501	JACKSON	INW0651_01	WHITE RIVER, EAST FORK	E. COLI
WHITE RIVER, EAST FORK	51202060501	JACKSON	INW0651_01	WHITE RIVER, EAST FORK	PCBS (FISH TISSUE)
WHITE RIVER, WEST FORK	51202060502	JACKSON	INW0652_01	WHITE RIVER, EAST FORK	E. COLI
WHITE RIVER, EAST FORK	51202060503	JACKSON	INW0653_01	WHITE RIVER, EAST FORK	PCBS (FISH TISSUE)
WHITE RIVER, EAST FORK	51202060503	JACKSON	INW0653_01	WHITE RIVER, EAST FORK	E. COLI
WHITE RIVER, EAST FORK	5120206050070	JACKSON	INW0657_00	WHITE CREEK	E. COLI
WHITE RIVER, EAST FORK	5120206050070	JACKSON	INW0657_T1024	WHITE CREEK-UNNAMED TRIBUTARY	E. COLI
WHITE RIVER, EAST FORK	5120206050070	JACKSON	INW0657_T1024	UNNAMED TRIBUTARY	CHLORIDE
WHITE RIVER, EAST FORK	5120206050070	JACKSON	INW0657_T1024	WHITE CREEK-UNNAMED TRIBUTARY	DISSOLVED OXYGEN
WHITE RIVER, EAST FORK	51202060601	JACKSON	INW0661_01	WHITE RIVER, EAST FORK	E. COLI

BASIN	HYDROLOGIC UNIT CODE	COUNTY	ASSESSMENT UNIT ID	ASSESSMENT UNIT NAME	CAUSE OF IMPAIRMENT
WHITE RIVER, EAST FORK	51202060601	JACKSON	INW0661_01	WHITE RIVER, EAST FORK	PCBS (FISH TISSUE)
WHITE RIVER, EAST FORK	51202060602	JACKSON	INW0662_01	WHITE RIVER, EAST FORK	PCBS (FISH TISSUE)
WHITE RIVER, EAST FORK	51202060602	JACKSON	INW0662_01	WHITE RIVER, EAST FORK	E. COLI
WHITE RIVER, EAST FORK	51202060603	JACKSON	INW0663_01	WHITE RIVER, EAST FORK	PCBS (FISH TISSUE)
WHITE RIVER, EAST FORK	5120206060040	JACKSON	INW0664_M1020	EAST FORK WHITE RIVER	E. COLI
WHITE RIVER, EAST FORK	5120206060040	JACKSON	INW0664_M1020	EAST FORK WHITE RIVER	PCBS (FISH TISSUE)
WHITE RIVER, EAST FORK	5120206030030	DECATUR	INW06P1030_00	GREENSBURG RESERVOIR	PCBS (FISH TISSUE)
WHITE RIVER, EAST FORK	51202070101	RIPLEY	INW0711_01	BIG CREEK	IMPAIRED BIOTIC COMMUNITIES
WHITE RIVER, EAST FORK	51202070101	RIPLEY	INW0711_02	BIG CREEK	IMPAIRED BIOTIC COMMUNITIES
WHITE RIVER, EAST FORK	51202070101	RIPLEY	INW0711_T1002	BIG CREEK - UNNAMED TRIBUTARY	IMPAIRED BIOTIC COMMUNITIES
WHITE RIVER, EAST FORK	51202070102	JEFFERSON	INW0712_01	BIG CREEK	IMPAIRED BIOTIC COMMUNITIES
WHITE RIVER, EAST FORK	51202070102	RIPLEY	INW0712_T1001	BIG CREEK - UNNAMED TRIBUTARY	IMPAIRED BIOTIC COMMUNITIES
WHITE RIVER, EAST FORK	51202070102	JEFFERSON	INW0712_T1002	BIG CREEK - UNNAMED TRIBUTARY	IMPAIRED BIOTIC COMMUNITIES
WHITE RIVER, EAST FORK	51202070102	JEFFERSON	INW0712_T1003	MARBLE CREEK	IMPAIRED BIOTIC COMMUNITIES
WHITE RIVER, EAST FORK	51202070103	JEFFERSON	INW0713_01	MIDDLE FORK CREEK	E. COLI
WHITE RIVER, EAST FORK	51202070103	JEFFERSON	INW0713_01	MIDDLE FORK CREEK	IMPAIRED BIOTIC COMMUNITIES
WHITE RIVER, EAST FORK	51202070103	JEFFERSON	INW0713_T1002	MIDDLE FORK CREEK - UNNAMED TRIBUTARY	IMPAIRED BIOTIC COMMUNITIES
WHITE RIVER, EAST FORK	51202070103	JEFFERSON	INW0713_T1002	MIDDLE FORK CREEK - UNNAMED TRIBUTARY	E. COLI
WHITE RIVER, EAST FORK	51202070103	JEFFERSON	INW0713_T1003	TURKEY BRANCH	E. COLI
WHITE RIVER, EAST FORK	51202070103	JEFFERSON	INW0713_T1003	TURKEY BRANCH	IMPAIRED BIOTIC COMMUNITIES
WHITE RIVER, EAST FORK	51202070104	JEFFERSON	INW0714_01	BIG CREEK	IMPAIRED BIOTIC COMMUNITIES
WHITE RIVER, EAST FORK	51202070105	JEFFERSON	INW0715_02	BIG CREEK	E. COLI
WHITE RIVER, EAST FORK	51202070105	JEFFERSON	INW0715_T1002	HARBERTS CREEK	IMPAIRED BIOTIC COMMUNITIES
WHITE RIVER, EAST FORK	51202070201	RIPLEY	INW0721_01	GRAHAM CREEK	DISSOLVED OXYGEN
WHITE RIVER, EAST FORK	51202070201	RIPLEY	INW0721_01	GRAHAM CREEK	NUTRIENTS
WHITE RIVER, EAST FORK	51202070201	RIPLEY	INW0721_T1001	GRAHAM CREEK, NORTH FORK	DISSOLVED OXYGEN

BASIN	HYDROLOGIC UNIT CODE	COUNTY	ASSESSMENT UNIT ID	ASSESSMENT UNIT NAME	CAUSE OF IMPAIRMENT
WHITE RIVER, EAST FORK	51202070202	RIPLEY	INW0722_01	LITTLE GRAHAM CREEK	PH
WHITE RIVER, EAST FORK	51202070202	RIPLEY	INW0722_01	LITTLE GRAHAM CREEK	DISSOLVED OXYGEN
WHITE RIVER, EAST FORK	51202070202	RIPLEY	INW0722_01	LITTLE GRAHAM CREEK	IMPAIRED BIOTIC COMMUNITIES
WHITE RIVER, EAST FORK	51202070202	RIPLEY	INW0722_01	LITTLE GRAHAM CREEK	NUTRIENTS
WHITE RIVER, EAST FORK	51202070202	JENNINGS	INW0722_02	LITTLE GRAHAM CREEK	IMPAIRED BIOTIC COMMUNITIES
WHITE RIVER, EAST FORK	51202070202	JENNINGS	INW0722_02	LITTLE GRAHAM CREEK	PH
WHITE RIVER, EAST FORK	51202070202	JENNINGS	INW0722_02	LITTLE GRAHAM CREEK	NUTRIENTS
WHITE RIVER, WEST FORK	51202070202	JENNINGS	INW0722_02	LITTLE GRAHAM CREEK	E. COLI
WHITE RIVER, EAST FORK	51202070202	JENNINGS	INW0722_02	LITTLE GRAHAM CREEK	DISSOLVED OXYGEN
WHITE RIVER, EAST FORK	51202070203	RIPLEY	INW0723_01	GRAHAM CREEK	DISSOLVED OXYGEN
WHITE RIVER, EAST FORK	51202070203	RIPLEY	INW0723_T1001	HUNGRY HOLLOW	DISSOLVED OXYGEN
WHITE RIVER, EAST FORK	51202070203	JENNINGS	INW0723_T1002	RUSH BRANCH	DISSOLVED OXYGEN
WHITE RIVER, WEST FORK	51202070204	JENNINGS	INW0724_02	GRAHAM CREEK	E. COLI
WHITE RIVER, EAST FORK	51202070301	RIPLEY	INW0731_01	OTTER CREEK	PH
WHITE RIVER, EAST FORK	51202070301	RIPLEY	INW0731_01	OTTER CREEK	NUTRIENTS
WHITE RIVER, EAST FORK	51202070301	RIPLEY	INW0731_01	OTTER CREEK	DISSOLVED OXYGEN
WHITE RIVER, EAST FORK	51202070301	RIPLEY	INW0731_01	OTTER CREEK	IMPAIRED BIOTIC COMMUNITIES
WHITE RIVER, EAST FORK	51202070301	RIPLEY	INW0731_T1001	LONG BRANCH	IMPAIRED BIOTIC COMMUNITIES
WHITE RIVER, EAST FORK	51202070301	RIPLEY	INW0731_T1001	LONG BRANCH	DISSOLVED OXYGEN
WHITE RIVER, EAST FORK	51202070301	RIPLEY	INW0731_T1001	LONG BRANCH	PH
WHITE RIVER, EAST FORK	51202070301	RIPLEY	INW0731_T1001	LONG BRANCH	NUTRIENTS
WHITE RIVER, EAST FORK	51202070301	RIPLEY	INW0731_T1002	LITTLE OTTER CREEK	PH
WHITE RIVER, EAST FORK	51202070301	RIPLEY	INW0731_T1002	LITTLE OTTER CREEK	IMPAIRED BIOTIC COMMUNITIES
WHITE RIVER, EAST FORK	51202070301	RIPLEY	INW0731_T1002	LITTLE OTTER CREEK	DISSOLVED OXYGEN
WHITE RIVER, EAST FORK	51202070302	RIPLEY	INW0732_01	OTTER CREEK	DISSOLVED OXYGEN
WHITE RIVER, EAST FORK	51202070302	RIPLEY	INW0732_01	OTTER CREEK	IMPAIRED BIOTIC COMMUNITIES

BASIN	HYDROLOGIC UNIT CODE	COUNTY	ASSESSMENT UNIT ID	ASSESSMENT UNIT NAME	CAUSE OF IMPAIRMENT
WHITE RIVER, EAST FORK	51202070302	JENNINGS	INW0732_02	OTTER CREEK	IMPAIRED BIOTIC COMMUNITIES
WHITE RIVER, EAST FORK	51202070302	JENNINGS	INW0732_02	OTTER CREEK	DISSOLVED OXYGEN
WHITE RIVER, EAST FORK	51202070302	RIPLEY	INW0732_T1001	FALLING TIMBER BRANCH	DISSOLVED OXYGEN
WHITE RIVER, EAST FORK	51202070302	RIPLEY	INW0732_T1001	FALLING TIMBER BRANCH	IMPAIRED BIOTIC COMMUNITIES
WHITE RIVER, EAST FORK	51202070303	JENNINGS	INW0733_01	OTTER CREEK	IMPAIRED BIOTIC COMMUNITIES
WHITE RIVER, EAST FORK	51202070303	JENNINGS	INW0733_T1005	CROOKED CREEK	IMPAIRED BIOTIC COMMUNITIES
WHITE RIVER, EAST FORK	51202070303	JENNINGS	INW0733_T1006	CROOKED CREEK - UNNAMED TRIBUTARY	IMPAIRED BIOTIC COMMUNITIES
WHITE RIVER, EAST FORK	51202070303	JENNINGS	INW0733_T1007	GOOSE RUN	IMPAIRED BIOTIC COMMUNITIES
WHITE RIVER, EAST FORK	51202070401	DECATUR	INW0741_01	VERNON FORK MUSCATATUCK RIVER	NUTRIENTS
WHITE RIVER, EAST FORK	51202070401	DECATUR	INW0741_01	VERNON FORK MUSCATATUCK RIVER	РН
WHITE RIVER, EAST FORK	51202070401	DECATUR	INW0741_01	VERNON FORK MUSCATATUCK RIVER	IMPAIRED BIOTIC COMMUNITIES
WHITE RIVER, EAST FORK	51202070401	DECATUR	INW0741_01	VERNON FORK MUSCATATUCK RIVER	DISSOLVED OXYGEN
WHITE RIVER, EAST FORK	51202070401	DECATUR	INW0741_02	VERNON FORK MUSCATATUCK RIVER	NUTRIENTS
WHITE RIVER, EAST FORK	51202070401	DECATUR	INW0741_02	VERNON FORK MUSCATATUCK RIVER	РН
WHITE RIVER, EAST FORK	51202070403	JENNINGS	INW0743_T1002	BRUSH CREEK	NUTRIENTS
WHITE RIVER, EAST FORK	51202070404	JENNINGS	INW0744_01	VERNON FORK MUSCATATUCK RIVER	IMPAIRED BIOTIC COMMUNITIES
WHITE RIVER, EAST FORK	51202070404	JENNINGS	INW0744_01	VERNON FORK MUSCATATUCK RIVER	NUTRIENTS
WHITE RIVER, EAST FORK	51202070404	JENNINGS	INW0744_T1002	LONG BRANCH	IMPAIRED BIOTIC COMMUNITIES
WHITE RIVER, EAST FORK	51202070404	JENNINGS	INW0744_T1002	LONG BRANCH	NUTRIENTS
WHITE RIVER, EAST FORK	51202070505	SCOTT	INW0755_02	STUCKER FORK	AMMONIA
WHITE RIVER, EAST FORK	51202070505	SCOTT	INW0755_02	STUCKER FORK	DISSOLVED OXYGEN
WHITE RIVER, EAST FORK	51202070505	SCOTT	INW0755_02	STUCKER FORK	IMPAIRED BIOTIC COMMUNITIES
WHITE RIVER, EAST FORK	51202070601	JEFFERSON	INW0761_01	LITTLE CREEK	E. COLI
WHITE RIVER, EAST FORK	51202070603	JEFFERSON	INW0763_01	BIG CREEK	E. COLI
WHITE RIVER, EAST FORK	51202070603	JEFFERSON	INW0763_T1001	WALTON CREEK	E. COLI
WHITE RIVER, WEST FORK	51202070605	JEFFERSON	INW0765_01	MUSCATATUCK RIVER	E. COLI

BASIN	HYDROLOGIC UNIT CODE	COUNTY	ASSESSMENT UNIT ID	ASSESSMENT UNIT NAME	CAUSE OF IMPAIRMENT
WHITE RIVER, WEST FORK	51202070605	SCOTT	INW0765_02	MUSCATATUCK RIVER	E. COLI
WHITE RIVER, EAST FORK	51202070606	JACKSON	INW0766_01	MUSCATATUCK RIVER	DISSOLVED OXYGEN
WHITE RIVER, EAST FORK	51202070606	SCOTT	INW0766_T1003	MUSCATATUCK RIVER - UNNAMED TRIBUTARY	E. COLI
WHITE RIVER, EAST FORK	51202070606	JACKSON	INW0766_T1004	DENS FORD DITCH	E. COLI
WHITE RIVER, WEST FORK	51202070701	JENNINGS	INW0771_01	VERNON FORK MUSCATATUCK RIVER	E. COLI
WHITE RIVER, EAST FORK	51202070701	JENNINGS	INW0771_01	VERNON FORK MUSCATATUCK RIVER	TOTAL MERCURY (FISH TISSUE)
WHITE RIVER, EAST FORK	51202070702	JENNINGS	INW0772_01	SIXMILE CREEK	IMPAIRED BIOTIC COMMUNITIES
WHITE RIVER, EAST FORK	51202070702	JENNINGS	INW0772_01A	SIXMILE CREEK	DISSOLVED OXYGEN
WHITE RIVER, EAST FORK	51202070702	JENNINGS	INW0772_01A	SIXMILE CREEK	IMPAIRED BIOTIC COMMUNITIES
WHITE RIVER, EAST FORK	51202070703	JENNINGS	INW0773_01	STORM CREEK	DISSOLVED OXYGEN
WHITE RIVER, EAST FORK	51202070703	JENNINGS	INW0773_01	STORM CREEK	IMPAIRED BIOTIC COMMUNITIES
WHITE RIVER, EAST FORK	51202070703	JACKSON	INW0773_02	STORM CREEK	IMPAIRED BIOTIC COMMUNITIES
WHITE RIVER, EAST FORK	51202070703	JACKSON	INW0773_02	STORM CREEK	DISSOLVED OXYGEN
WHITE RIVER, EAST FORK	51202070703	JENNINGS	INW0773_T1002	STORM CREEK - UNNAMED TRIBUTARY	IMPAIRED BIOTIC COMMUNITIES
WHITE RIVER, EAST FORK	51202070703	JENNINGS	INW0773_T1002	STORM CREEK - UNNAMED TRIBUTARY	DISSOLVED OXYGEN
WHITE RIVER, EAST FORK	51202070703	JACKSON	INW0773_T1004	STORM CREEK - UNNAMED TRIBUTARY	IMPAIRED BIOTIC COMMUNITIES
WHITE RIVER, EAST FORK	51202070703	JACKSON	INW0773_T1004	STORM CREEK - UNNAMED TRIBUTARY	DISSOLVED OXYGEN
WHITE RIVER, EAST FORK	51202070703	JENNINGS	INW0773_T1004A	STORM CREEK - UNNAMED TRIBUTARY	IMPAIRED BIOTIC COMMUNITIES
WHITE RIVER, EAST FORK	51202070703	JENNINGS	INW0773_T1004A	STORM CREEK - UNNAMED TRIBUTARY	DISSOLVED OXYGEN
WHITE RIVER, EAST FORK	51202070704	JENNINGS	INW0774_01	MUTTON CREEK	E. COLI
WHITE RIVER, EAST FORK	51202070704	JACKSON	INW0774_02	MUTTON CREEK	DISSOLVED OXYGEN
WHITE RIVER, EAST FORK	51202070704	JACKSON	INW0774_02	MUTTON CREEK	IMPAIRED BIOTIC COMMUNITIES
WHITE RIVER, EAST FORK	51202070704	JACKSON	INW0774_03	MUTTON CREEK	IMPAIRED BIOTIC COMMUNITIES
WHITE RIVER, WEST FORK	51202070704	JACKSON	INW0774_03	MUTTON CREEK	E. COLI
WHITE RIVER, EAST FORK	51202070704	JACKSON	INW0774_T1003	MUTTON CREEK - UNNAMED TRIBUTARY	DISSOLVED OXYGEN
WHITE RIVER, EAST FORK	51202070704	JACKSON	INW0774_T1003	MUTTON CREEK - UNNAMED TRIBUTARY	IMPAIRED BIOTIC COMMUNITIES

BASIN	HYDROLOGIC UNIT CODE	COUNTY	ASSESSMENT UNIT ID	ASSESSMENT UNIT NAME	CAUSE OF IMPAIRMENT
WHITE RIVER, EAST FORK	51202070704	JACKSON	INW0774_T1005	SANDY BRANCH	IMPAIRED BIOTIC COMMUNITIES
WHITE RIVER, EAST FORK	51202070704	JACKSON	INW0774_T1006	LUTHER MCDONALD DITCH	IMPAIRED BIOTIC COMMUNITIES
WHITE RIVER, EAST FORK	51202070705	JENNINGS	INW0775_01	VERNON FORK MUSCATATUCK RIVER	DISSOLVED OXYGEN
WHITE RIVER, EAST FORK	51202070705	JENNINGS	INW0775_01	VERNON FORK MUSCATATUCK RIVER	TOTAL MERCURY (FISH TISSUE)
WHITE RIVER, EAST FORK	51202070705	JENNINGS	INW0775_T1001	POLLY BRANCH	DISSOLVED OXYGEN
WHITE RIVER, EAST FORK	51202070705	JENNINGS	INW0775_T1001	POLLY BRANCH	TOTAL MERCURY (FISH TISSUE)
WHITE RIVER, EAST FORK	51202070705	JENNINGS	INW0775_T1003	TEA CREEK	DISSOLVED OXYGEN
WHITE RIVER, EAST FORK	51202070705	JENNINGS	INW0775_T1003	TEA CREEK	E. COLI
WHITE RIVER, EAST FORK	51202070705	JENNINGS	INW0775_T1003	TEA CREEK	IMPAIRED BIOTIC COMMUNITIES
WHITE RIVER, WEST FORK	51202070706	JACKSON	INW0776_01	VERNON FORK MUSCATATUCK RIVER	DISSOLVED OXYGEN
WHITE RIVER, EAST FORK	51202070802	WASHINGTON	INW0782_01	ELK CREEK	E. COLI
WHITE RIVER, WEST FORK	51202070803	SCOTT	INW0783_01	HONEY RUN	E. COLI
WHITE RIVER, WEST FORK	51202070803	SCOTT	INW0783_01	HONEY RUN	DISSOLVED OXYGEN
WHITE RIVER, WEST FORK	51202070803	SCOTT	INW0783_01	HONEY RUN	IMPAIRED BIOTIC COMMUNITIES
WHITE RIVER, WEST FORK	51202070803	WASHINGTON	INW0783_04	THOMAS DITCH	E. COLI
WHITE RIVER, WEST FORK	51202070803	WASHINGTON	INW0783_04	THOMAS DITCH	IMPAIRED BIOTIC COMMUNITIES
WHITE RIVER, WEST FORK	51202070803	WASHINGTON	INW0783_04	THOMAS DITCH	DISSOLVED OXYGEN
WHITE RIVER, EAST FORK	51202070902	WASHINGTON	INW0792_01	MUSCATATUCK RIVER	E. COLI
WHITE RIVER, EAST FORK	51202070902	JACKSON	INW0792_01	MUSCATATUCK RIVER	TOTAL MERCURY (FISH TISSUE)
WHITE RIVER, EAST FORK	51202070902	JACKSON	INW0792_02	SMART DITCH	E. COLI
WHITE RIVER, EAST FORK	51202070902	JACKSON	INW0792_02	SMART DITCH	DISSOLVED OXYGEN
WHITE RIVER, EAST FORK	51202070902	JACKSON	INW0792_02	SMART DITCH	IMPAIRED BIOTIC COMMUNITIES
WHITE RIVER, EAST FORK	51202070902	WASHINGTON	INW0792_03	MUSCATATUCK RIVER	DISSOLVED OXYGEN
WHITE RIVER, EAST FORK	51202070902	WASHINGTON	INW0792_03	MUSCATATUCK RIVER	E. COLI
WHITE RIVER, EAST FORK	51202070902	WASHINGTON	INW0792_03	MUSCATATUCK RIVER	TOTAL MERCURY (FISH TISSUE)
WHITE RIVER, EAST FORK	51202070904	WASHINGTON	INW0794_01	DELANEY CREEK	E. COLI

BASIN	HYDROLOGIC UNIT CODE	COUNTY	ASSESSMENT UNIT ID	ASSESSMENT UNIT NAME	CAUSE OF IMPAIRMENT
WHITE RIVER, EAST FORK	51202070904	WASHINGTON	INW0794_02	DELANEY CREEK	E. COLI
WHITE RIVER, EAST FORK	51202070904	WASHINGTON	INW0794_T1001	WINSLOW HOLLOW	E. COLI
WHITE RIVER, EAST FORK	51202070904	WASHINGTON	INW0794_T1002	SPURGEON HOLLOW	E. COLI
WHITE RIVER, EAST FORK	51202070904	WASHINGTON	INW0794_T1003	CLAY HILL HOLLOW	E. COLI
WHITE RIVER, EAST FORK	51202070904	WASHINGTON	INW0794_T1004	CLAY HILL HOLLOW	E. COLI
WHITE RIVER, EAST FORK	51202070904	WASHINGTON	INW0794_T1008	DUNCAN BRANCH	E. COLI
WHITE RIVER, EAST FORK	51202070905	JACKSON	INW0795_01	MUSCATATUCK RIVER	IMPAIRED BIOTIC COMMUNITIES
WHITE RIVER, EAST FORK	51202070905	JACKSON	INW0795_01	MUSCATATUCK RIVER	TOTAL MERCURY (FISH TISSUE)
WHITE RIVER, EAST FORK	51202070905	JACKSON	INW0795_01	MUSCATATUCK RIVER	DISSOLVED OXYGEN
WHITE RIVER, EAST FORK	51202070905	WASHINGTON	INW0795_02	MUSCATATUCK RIVER	TOTAL MERCURY (FISH TISSUE)
WHITE RIVER, EAST FORK	51202070905	WASHINGTON	INW0795_02	MUSCATATUCK RIVER	PCBS (FISH TISSUE)
WHITE RIVER, EAST FORK	51202070905	WASHINGTON	INW0795_02	MUSCATATUCK RIVER	DISSOLVED OXYGEN
WHITE RIVER, EAST FORK	51202070905	WASHINGTON	INW0795_02	MUSCATATUCK RIVER	IMPAIRED BIOTIC COMMUNITIES
WHITE RIVER, EAST FORK	5120207030050	SCOTT	INW07P1040_00	HARDY LAKE	PCBS (FISH TISSUE)
WHITE RIVER, WEST FORK	51202080101	WASHINGTON	INW0811_02	RUSH CREEK	DISSOLVED OXYGEN
WHITE RIVER, WEST FORK	51202080101	WASHINGTON	INW0811_02	RUSH CREEK	E. COLI
WHITE RIVER, EAST FORK	51202080102	WASHINGTON	INW0812_01	BUFFALO CREEK	E. COLI
WHITE RIVER, EAST FORK	51202080102	WASHINGTON	INW0812_T1002	BUFFALO CREEK	E. COLI
WHITE RIVER, EAST FORK	51202080103	WASHINGTON	INW0813_02	TWIN CREEK	E. COLI
WHITE RIVER, EAST FORK	51202080104	JACKSON	INW0814_01	EAST FORK WHITE RIVER	PCBS (FISH TISSUE)
WHITE RIVER, EAST FORK	51202080203	LAWRENCE	INW0821_T1004	CRAWFORD CREEK	DISSOLVED OXYGEN
WHITE RIVER, EAST FORK	51202080202	LAWRENCE	INW0822_01	GUTHRIE CREEK	IMPAIRED BIOTIC COMMUNITIES
WHITE RIVER, EAST FORK	51202080202	JACKSON	INW0822_T1001	CLEAR SPRING CREEK	IMPAIRED BIOTIC COMMUNITIES
WHITE RIVER, EAST FORK	51202080202	JACKSON	INW0822_T1002	DRY CREEK	IMPAIRED BIOTIC COMMUNITIES
WHITE RIVER, EAST FORK	51202080203	LAWRENCE	INW0823_01	GUTHRIE CREEK	E. COLI
WHITE RIVER, EAST FORK	51202080203	LAWRENCE	INW0823_01	GUTHRIE CREEK	DISSOLVED OXYGEN

BASIN	HYDROLOGIC UNIT CODE	COUNTY	ASSESSMENT UNIT ID	ASSESSMENT UNIT NAME	CAUSE OF IMPAIRMENT
WHITE RIVER, EAST FORK	51202080203	LAWRENCE	INW0823_02	GUTHRIE CREEK	E. COLI
WHITE RIVER, EAST FORK	51202080203	LAWRENCE	INW0823_T1003A	CRAWFORD CREEK	DISSOLVED OXYGEN
WHITE RIVER, EAST FORK	51202080302	WASHINGTON	INW0832_01	EAST FORK WHITE RIVER	PCBS (FISH TISSUE)
WHITE RIVER, EAST FORK	51202080302	LAWRENCE	INW0832_02	EAST FORK WHITE RIVER	PCBS (FISH TISSUE)
WHITE RIVER, EAST FORK	51202080302	WASHINGTON	INW0832_T1002	CLIFTY CREEK	E. COLI
WHITE RIVER, EAST FORK	51202080302	WASHINGTON	INW0832_T1002	CLIFTY CREEK	PCBS (FISH TISSUE)
WHITE RIVER, EAST FORK	51202080304	LAWRENCE	INW0834_01	EAST FORK WHITE RIVER	PCBS (FISH TISSUE)
WHITE RIVER, EAST FORK	51202080304	LAWRENCE	INW0834_02	EAST FORK WHITE RIVER	PCBS (FISH TISSUE)
WHITE RIVER, WEST FORK	51202080402	JACKSON	INW0842_01	LITTLE SALT CREEK	E. COLI
WHITE RIVER, WEST FORK	51202080402	JACKSON	INW0842_02	LITTLE SALT CREEK	E. COLI
WHITE RIVER, WEST FORK	51202080404	BROWN	INW0844_01	SOUTH FORK SALT CREEK	DISSOLVED OXYGEN
WHITE RIVER, WEST FORK	51202080404	BROWN	INW0844_01	SOUTH FORK SALT CREEK	IMPAIRED BIOTIC COMMUNITIES
WHITE RIVER, EAST FORK	51202080701	BROWN	INW0871_T1004A	CROOKED CREEK	E. COLI
WHITE RIVER, EAST FORK	51202080802	MONROE	INW0882_01	CLEAR CREEK	PCBS (FISH TISSUE)
WHITE RIVER, EAST FORK	51202080803	MONROE	INW0883_01	CLEAR CREEK	E. COLI
WHITE RIVER, EAST FORK	51202080803	MONROE	INW0883_01	CLEAR CREEK	PCBS (FISH TISSUE)
WHITE RIVER, EAST FORK	51202080803	MONROE	INW0883_02	CLEAR CREEK	E. COLI
WHITE RIVER, EAST FORK	51202080803	MONROE	INW0883_02	CLEAR CREEK	PCBS (FISH TISSUE)
WHITE RIVER, EAST FORK	51202080804	LAWRENCE	INW0884_T1002	HENDERSON CREEK	IMPAIRED BIOTIC COMMUNITIES
WHITE RIVER, EAST FORK	51202080806	MONROE	INW0886_01	SALT CREEK	TOTAL MERCURY (FISH TISSUE)
WHITE RIVER, EAST FORK	51202080806	LAWRENCE	INW0886_02	SALT CREEK	TOTAL MERCURY (FISH TISSUE)
WHITE RIVER, EAST FORK	51202080806	LAWRENCE	INW0886_02	SALT CREEK	PCBS (FISH TISSUE)
WHITE RIVER, EAST FORK	51202080806	LAWRENCE	INW0886_03	SALT CREEK	PCBS (FISH TISSUE)
WHITE RIVER, EAST FORK	51202080806	LAWRENCE	INW0886_03	SALT CREEK	TOTAL MERCURY (FISH TISSUE)
WHITE RIVER, EAST FORK	51202080806	LAWRENCE	INW0886_04	SALT CREEK	PCBS (FISH TISSUE)
WHITE RIVER, EAST FORK	51202080806	LAWRENCE	INW0886_04	SALT CREEK	TOTAL MERCURY (FISH TISSUE)

BASIN	HYDROLOGIC UNIT CODE	COUNTY	ASSESSMENT UNIT ID	ASSESSMENT UNIT NAME	CAUSE OF IMPAIRMENT
WHITE RIVER, EAST FORK	51202080806	LAWRENCE	INW0886_T1004	WOLF CREEK	IMPAIRED BIOTIC COMMUNITIES
WHITE RIVER, EAST FORK	51202080806	LAWRENCE	INW0886_T1007	PLEASANT RUN	PCBS (FISH TISSUE)
WHITE RIVER, EAST FORK	51202080806	LAWRENCE	INW0886_T1007	PLEASANT RUN	IMPAIRED BIOTIC COMMUNITIES
WHITE RIVER, EAST FORK	51202080807	LAWRENCE	INW0887_01	SALT CREEK	PCBS (FISH TISSUE)
WHITE RIVER, EAST FORK	51202080807	LAWRENCE	INW0887_01	SALT CREEK	TOTAL MERCURY (FISH TISSUE)
WHITE RIVER, WEST FORK	51202080902	LAWRENCE	INW0892_01	INDIAN CREEK	E. COLI
WHITE RIVER, WEST FORK	51202080902	LAWRENCE	INW0892_T1002	MITCHELL BRANCH	E. COLI
WHITE RIVER, WEST FORK	51202080903	LAWRENCE	INW0893_T1004	SPRING CREEK	E. COLI
WHITE RIVER, EAST FORK	51202080906	MARTIN	INW0896_01	INDIAN CREEK	TOTAL MERCURY (FISH TISSUE)
WHITE RIVER, EAST FORK	51202080906	MARTIN	INW0896_02	INDIAN CREEK	TOTAL MERCURY (FISH TISSUE)
WHITE RIVER, EAST FORK	51202081001	LAWRENCE	INW08A1_01	LEATHERWOOD CREEK	E. COLI
WHITE RIVER, EAST FORK	51202081001	LAWRENCE	INW08A1_02	SOUTH FORK LEATHERWOOD CREEK	E. COLI
WHITE RIVER, EAST FORK	51202081002	LAWRENCE	INW08A2_01	EAST FORK WHITE RIVER	PCBS (FISH TISSUE)
WHITE RIVER, EAST FORK	51202081003	LAWRENCE	INW08A3_01	EAST FORK WHITE RIVER	PCBS (FISH TISSUE)
WHITE RIVER, EAST FORK	51202081003	LAWRENCE	INW08A3_T1001	LEATHERWOOD CREEK	DISSOLVED OXYGEN
WHITE RIVER, EAST FORK	51202081003	LAWRENCE	INW08A3_T1001	LEATHERWOOD CREEK	E. COLI
WHITE RIVER, EAST FORK	51202081003	LAWRENCE	INW08A3_T1003	SPIDER CREEK	DISSOLVED OXYGEN
WHITE RIVER, EAST FORK	51202081003	LAWRENCE	INW08A3_T1003	SPIDER CREEK	E. COLI
WHITE RIVER, EAST FORK	51202081005	LAWRENCE	INW08A5_01	EAST FORK WHITE RIVER	PCBS (FISH TISSUE)
WHITE RIVER, WEST FORK	51202081005	LAWRENCE	INW08A5_01	EAST FORK WHITE RIVER	E. COLI
WHITE RIVER, EAST FORK	51202081006	MARTIN	INW08A6_01	EAST FORK WHITE RIVER	IMPAIRED BIOTIC COMMUNITIES
WHITE RIVER, EAST FORK	51202081006	LAWRENCE	INW08A6_01	EAST FORK WHITE RIVER	PCBS (FISH TISSUE)
WHITE RIVER, WEST FORK	51202081103	MARTIN	INW08B3_01	BOGGS CREEK	E. COLI
WHITE RIVER, EAST FORK	51202081103	MARTIN	INW08B3_02	BOGGS CREEK	E. COLI
WHITE RIVER, EAST FORK	51202081103	MARTIN	INW08B3_03	BOGGS CREEK	E. COLI
WHITE RIVER, EAST FORK	51202081205	ORANGE	INW08C5_01	LOST RIVER	E. COLI

BASIN	HYDROLOGIC UNIT CODE	COUNTY	ASSESSMENT UNIT ID	ASSESSMENT UNIT NAME	CAUSE OF IMPAIRMENT
WHITE RIVER, EAST FORK	51202081303	ORANGE	INW08D3_01	LICK CREEK	E. COLI
WHITE RIVER, EAST FORK	51202081303	ORANGE	INW08D3_02	LICK CREEK	E. COLI
WHITE RIVER, EAST FORK	51202081304	ORANGE	INW08D4_01	FRENCH LICK CREEK	E. COLI
WHITE RIVER, EAST FORK	51202081304	ORANGE	INW08D4_T1010	FRENCH LICK CREEK - UNNAMED TRIBUTARY	E. COLI
WHITE RIVER, EAST FORK	51202081304	ORANGE	INW08D4_T1010	FRENCH LICK CREEK - UNNAMED TRIBUTARY	IMPAIRED BIOTIC COMMUNITIES
WHITE RIVER, WEST FORK	51202081305	ORANGE	INW08D5_01	LOST RIVER	IMPAIRED BIOTIC COMMUNITIES
WHITE RIVER, WEST FORK	51202081305	ORANGE	INW08D5_01	LOST RIVER	E. COLI
WHITE RIVER, EAST FORK	51202081305	ORANGE	INW08D5_02	LOST RIVER	E. COLI
WHITE RIVER, EAST FORK	51202081305	ORANGE	INW08D5_03	LOST RIVER	E. COLI
WHITE RIVER, EAST FORK	51202081307	MARTIN	INW08D7_01	LOST RIVER	E. COLI
WHITE RIVER, EAST FORK	51202081308	MARTIN	INW08D8_01	LOST RIVER	E. COLI
WHITE RIVER, EAST FORK	51202081308	MARTIN	INW08D8_T1003	LOST RIVER - UNNAMED TRIBUTARY (HARNER HOLLOW)	IMPAIRED BIOTIC COMMUNITIES
WHITE RIVER, EAST FORK	51202081308	MARTIN	INW08D8_T1003	LOST RIVER - UNNAMED TRIBUTARY (HARNER HOLLOW)	DISSOLVED OXYGEN
WHITE RIVER, EAST FORK	51202081402	LAWRENCE	INW08E2_01	BEAVER CREEK	IMPAIRED BIOTIC COMMUNITIES
WHITE RIVER, EAST FORK	51202081403	MARTIN	INW08E3_01	BEAVER CREEK	DISSOLVED OXYGEN
WHITE RIVER, EAST FORK	51202081403	MARTIN	INW08E3_T1001	BEAVER CREEK - UNNAMED TRIBUTARY	DISSOLVED OXYGEN
WHITE RIVER, EAST FORK	51202081404	MARTIN	INW08E4_01	EAST FORK WHITE RIVER	PCBS (FISH TISSUE)
WHITE RIVER, EAST FORK	51202081404	MARTIN	INW08E4_02	EAST FORK WHITE RIVER	PCBS (FISH TISSUE)
WHITE RIVER, EAST FORK	51202081404	MARTIN	INW08E4_T1001	INDIAN CREEK	TOTAL MERCURY (FISH TISSUE)
WHITE RIVER, EAST FORK	51202081406	MARTIN	INW08E6_01	EAST FORK WHITE RIVER	PCBS (FISH TISSUE)
WHITE RIVER, EAST FORK	51202081407	MARTIN	INW08E7_01	EAST FORK WHITE RIVER	PCBS (FISH TISSUE)
WHITE RIVER, WEST FORK	51202081502	DUBOIS	INW08F2_01	LOWER EAST FORK WHITE RIVER	E. COLI
WHITE RIVER, EAST FORK	51202081502	MARTIN	INW08F2_01	LOWER EAST FORK WHITE RIVER	IMPAIRED BIOTIC COMMUNITIES
WHITE RIVER, EAST FORK	51202081502	MARTIN	INW08F2_01	LOWER EAST FORK WHITE RIVER	PCBS (FISH TISSUE)
WHITE RIVER, EAST FORK	51202081504	DAVIESS	INW08F4_01	EAST FORK WHITE RIVER	PCBS (FISH TISSUE)
WHITE RIVER, EAST FORK	51202081504	DUBOIS	INW08F4_02	EAST FORK WHITE RIVER	PCBS (FISH TISSUE)

BASIN	HYDROLOGIC UNIT CODE	COUNTY	ASSESSMENT UNIT ID	ASSESSMENT UNIT NAME	CAUSE OF IMPAIRMENT
WHITE RIVER, EAST FORK	51202081504	DAVIESS	INW08F4_T1001	SUGAR CREEK	E. COLI
WHITE RIVER, EAST FORK	51202081504	DAVIESS	INW08F4_T1001	SUGAR CREEK	DISSOLVED OXYGEN
WHITE RIVER, EAST FORK	51202081504	DAVIESS	INW08F4_T1002	EAST FORK WHITE RIVER - UNNAMED TRIBUTARY	DISSOLVED OXYGEN
WHITE RIVER, EAST FORK	51202081504	DAVIESS	INW08F4_T1002	EAST FORK WHITE RIVER - UNNAMED TRIBUTARY	E. COLI
WHITE RIVER, EAST FORK	51202081506	DUBOIS	INW08F6_01	EAST FORK WHITE RIVER	PCBS (FISH TISSUE)
WHITE RIVER, EAST FORK	51202081508	PIKE	INW08F8_01	EAST FORK WHITE RIVER	PCBS (FISH TISSUE)
WHITE RIVER, EAST FORK	51202081509	PIKE	INW08F9_01	EAST FORK WHITE RIVER	PCBS (FISH TISSUE)
WHITE RIVER, EAST FORK	5120208160060	ORANGE	INW08G6_02	LICK CREEK	E. COLI
WHITE RIVER, EAST FORK	5120208170060	MONROE	INW08P1024_00	MONROE RESERVOIR (LOWER)	ALGAE
WHITE RIVER, EAST FORK	5120208170060	MONROE	INW08P1024_00	MONROE RESERVOIR (LOWER)	TASTE AND ODOR
WHITE RIVER, EAST FORK	5120208170060	MONROE	INW08P1024_00	MONROE RESERVOIR (LOWER)	TOTAL MERCURY (FISH TISSUE)
WHITE RIVER, EAST FORK	5120208010050	WASHINGTON	INW08P1051_00	JOHN HAYS LAKE	ALGAE
WHITE RIVER, EAST FORK	5120208010050	WASHINGTON	INW08P1051_00	JOHN HAYS LAKE	TASTE AND ODOR
WHITE RIVER, EAST FORK	5120208090010	MONROE	INW08P1111_00	WEIMER LAKE	TOTAL MERCURY (FISH TISSUE)
WHITE RIVER, EAST FORK	5120208080040	MONROE	INW08P1140_00	MONROE RESERVOIR (UPPER)	TASTE AND ODOR
WHITE RIVER, EAST FORK	5120208080040	MONROE	INW08P1140_00	MONROE RESERVOIR (UPPER)	TOTAL MERCURY (FISH TISSUE)
WHITE RIVER, EAST FORK	5120208080040	MONROE	INW08P1140_00	MONROE RESERVOIR (UPPER)	ALGAE

ATTACHMENT 5

Waterbody Impairments Removed from Category 5 Based on Water Quality Improvements

BASIN	HYDROLOGIC UNIT CODE	COUNTY	ASSESSMENT UNIT ID	ASSESSMENT UNIT NAME	CAUSE OF IMPAIRMENT
UPPER WABASH RIVER	51201030404	DELAWARE	INB0344_02	MISSISSINEWA RIVER	PCBS (FISH TISSUE)
GREAT MIAMI RIVER	50800030503	FRANKLIN	ING0353_02	BULL FORK	DISSOLVED OXYGEN
GREAT MIAMI RIVER	50800030802	FRANKLIN	ING0382_02	WOLF CREEK	DISSOLVED OXYGEN
GREAT MIAMI RIVER	50800030804	FRANKLIN	ING0384_01	WHITEWATER RIVER	DISSOLVED OXYGEN
GREAT MIAMI RIVER	50800030806	FRANKLIN	ING0386_02	JOHNSON FORK	DISSOLVED OXYGEN
PATOKA RIVER	51202090102	ORANGE	INP0912_T1001	HOGS DEFEAT CREEK	E. COLI
PATOKA RIVER	51202090202	DUBOIS	INP0922_T1003	FLAT CREEK	E. COLI
PATOKA RIVER	51202090502	PIKE	INP0952_T1005	FLAT CREEK - UNNAMED TRIBUTARY	E. COLI
PATOKA RIVER	51202090701	PIKE	INP0971_01	PATOKA RIVER, SOUTH FORK	PH
PATOKA RIVER	51202090701	PIKE	INP0971_01	PATOKA RIVER, SOUTH FORK	DISSOLVED OXYGEN
PATOKA RIVER	51202090806	GIBSON	INP0986_03	PATOKA RIVER	E. COLI
PATOKA RIVER	51202090807	GIBSON	INP0987_01	PATOKA RIVER	E. COLI
PATOKA RIVER	51202090807	GIBSON	INP0987_02	PATOKA RIVER	E. COLI
WHITE RIVER, EAST FORK	51202040106	HENRY	INW0416_01	BIG BLUE RIVER	NUTRIENTS
WHITE RIVER, EAST FORK	51202040604	JOHNSON	INW0464_T1008	AMITY DITCH	E. COLI
WHITE RIVER, EAST FORK	51202050202	RUSH	INW0522_01	LITTLE FLATROCK RIVER	E. COLI
WHITE RIVER, EAST FORK	51202060105	DECATUR	INW0615_02	CLIFTY CREEK, FALL FORK	IMPAIRED BIOTIC COMMUNITIES
WHITE RIVER, EAST FORK	51202060310	BARTHOLOMEW	INW063A_02	SAND CREEK	DISSOLVED OXYGEN
WHITE RIVER, EAST FORK	51202070606	SCOTT	INW0766_01	MUSCATATUCK RIVER	E. COLI
WHITE RIVER, EAST FORK	51202070701	JENNINGS	INW0771_01	VERNON FORK MUSCATATUCK RIVER	РН
WHITE RIVER, EAST FORK	51202070701	JENNINGS	INW0771_01	VERNON FORK MUSCATATUCK RIVER	DISSOLVED OXYGEN
WHITE RIVER, EAST FORK	51202070701	JENNINGS	INW0771_01	VERNON FORK MUSCATATUCK RIVER	NUTRIENTS
WHITE RIVER, EAST FORK	51202070701	JENNINGS	INW0771_01	VERNON FORK MUSCATATUCK RIVER	IMPAIRED BIOTIC COMMUNITIES
WHITE RIVER, EAST FORK	51202070902	WASHINGTON	INW0792_01	MUSCATATUCK RIVER	DISSOLVED OXYGEN

ATTACHMENT 6 Waterbody Impairments Added to Category 5 (Indiana's 303(d) List)

BASIN	HYDROLOGIC UNIT CODE	COUNTY	ASSESSMENT UNIT ID	ASSESSMENT UNIT NAME	CAUSE OF IMPAIRMENT
LOWER WABASH RIVER	51201111505	SULLIVAN	INB11F5_T1003	SULPHUR CREEK	NICKEL (DISSOLVED)
LOWER WABASH RIVER	51201111505	SULLIVAN	INB11F5_T1003	SULPHUR CREEK	COPPER (DISSOLVED)
LOWER WABASH RIVER	51201111505	SULLIVAN	INB11F5_T1003	SULPHUR CREEK	ZINC (DISSOLVED)
LOWER WABASH RIVER	51201111505	SULLIVAN	INB11F5_T1005	SULPHUR CREEK	CADMIUM (DISSOLVED)
LOWER WABASH RIVER	51201111505	SULLIVAN	INB11F5_T1005	SULPHUR CREEK	ZINC (DISSOLVED)
GREAT MIAMI RIVER	50800030502	FRANKLIN	ING0352_01	SALT CREEK	IMPAIRED BIOTIC COMMUNITIES
GREAT MIAMI RIVER	50800030502	FRANKLIN	ING0352_01	SALT CREEK	NUTRIENTS
GREAT MIAMI RIVER	50800030502	DECATUR	ING0352_T1003	RIGHTHAND FORK SALT CREEK	IMPAIRED BIOTIC COMMUNITIES
GREAT MIAMI RIVER	50800030505	FRANKLIN	ING0355_T1002	HARVEY BRANCH	IMPAIRED BIOTIC COMMUNITIES
GREAT MIAMI RIVER	50800030601	RIPLEY	ING0361_02	PIPE CREEK	DISSOLVED OXYGEN
GREAT MIAMI RIVER	50800030601	RIPLEY	ING0361_T1005	PIPE CREEK - UNNAMED TRIBUTARY	DISSOLVED OXYGEN
GREAT MIAMI RIVER	50800030602	FRANKLIN	ING0362_01	WHITEWATER CANAL	E. COLI
GREAT MIAMI RIVER	50800030602	FRANKLIN	ING0362_01	WHITEWATER CANAL	IMPAIRED BIOTIC COMMUNITIES
GREAT MIAMI RIVER	50800030605	FRANKLIN	ING0365_02	WHITEWATER CANAL	IMPAIRED BIOTIC COMMUNITIES
GREAT MIAMI RIVER	50800030605	FRANKLIN	ING0365_T1003	MCCARTY'S RUN	IMPAIRED BIOTIC COMMUNITIES
GREAT MIAMI RIVER	50800030801	DEARBORN	ING0381_01	BLUE CREEK	IMPAIRED BIOTIC COMMUNITIES
GREAT MIAMI RIVER	50800030801	DEARBORN	ING0381_01	BLUE CREEK	DISSOLVED OXYGEN
GREAT MIAMI RIVER	50800030802	FRANKLIN	ING0382_01	BLUE CREEK	IMPAIRED BIOTIC COMMUNITIES
GREAT MIAMI RIVER	50800030806	DEARBORN	ING0386_T1001	LOGAN CREEK	DISSOLVED OXYGEN
GREAT MIAMI RIVER	50800030806	FRANKLIN	ING0386_T1006A	CRANES RUN - UNNAMED TRIBUTARY	DISSOLVED OXYGEN
GREAT MIAMI RIVER	50800030807	FRANKLIN	ING0387_02	DRY FORK, WHITEWATER RIVER	IMPAIRED BIOTIC COMMUNITIES
UPPER ILLINOIS RIVER	71200011308	LAKE	INK01D8_T1008	WEST CREEK - UNNAMED TRIBUTARY	IMPAIRED BIOTIC COMMUNITIES
GREAT LAKES	71200030406	LAKE	INK0346_01	GRAND CALUMET RIVER	DISSOLVED OXYGEN
OHIO RIVER TRIBUTARIES	51401040805	CRAWFORD	INN0485_10	BLUE RIVER	IMPAIRED BIOTIC COMMUNITIES
OHIO RIVER TRIBUTARIES	51401040905	HARRISON	INN0495_01	BLUE RIVER	IMPAIRED BIOTIC COMMUNITIES

BASIN	HYDROLOGIC UNIT CODE	COUNTY	ASSESSMENT UNIT ID	ASSESSMENT UNIT NAME	CAUSE OF IMPAIRMENT
OHIO RIVER TRIBUTARIES	51401040905	HARRISON	INN0495_03	BLUE RIVER	IMPAIRED BIOTIC COMMUNITIES
PATOKA RIVER	51202090101	ORANGE	INP0911_01	PATOKA RIVER	E. COLI
PATOKA RIVER	51202090201	DUBOIS	INP0921_T1004	GRASSY FORK	E. COLI
PATOKA RIVER	51202090201	DUBOIS	INP0921_T1004	GRASSY FORK	NUTRIENTS
PATOKA RIVER	51202090201	DUBOIS	INP0921_T1004	GRASSY FORK	DISSOLVED OXYGEN
PATOKA RIVER	51202090202	DUBOIS	INP0922_T1001	FLAT CREEK	E. COLI
PATOKA RIVER	51202090302	DUBOIS	INP0932_01	BRUNER CREEK	E. COLI
PATOKA RIVER	51202090302	DUBOIS	INP0932_02	BRUNER CREEK	E. COLI
PATOKA RIVER	51202090302	DUBOIS	INP0932_T1001	SHORT CREEK	E. COLI
PATOKA RIVER	51202090303	DUBOIS	INP0933_T1001	INDIAN CREEK	E. COLI
PATOKA RIVER	51202090403	DUBOIS	INP0943_T1006	TEDER CREEK	E. COLI
PATOKA RIVER	51202090404	DUBOIS	INP0944_T1004	BUFFALO STREAM	E. COLI
PATOKA RIVER	51202090405	DUBOIS	INP0945_01	ELL CREEK	E. COLI
PATOKA RIVER	51202090404	DUBOIS	INP0945_01A	ELL CREEK - UNNAMED TRIBUTARY	E. COLI
PATOKA RIVER	51202090404	DUBOIS	INP0945_01B	ELL CREEK - UNNAMED TRIBUTARY	E. COLI
PATOKA RIVER	51202090406	DUBOIS	INP0946_T1003	ALTAR CREEK	E. COLI
PATOKA RIVER	51202090702	PIKE	INP0972_T1004	HONEY CREEK	IMPAIRED BIOTIC COMMUNITIES
PATOKA RIVER	51202090703	GIBSON	INP0973_01	PATOKA RIVER, SOUTH FORK	E. COLI
PATOKA RIVER	51202090703	PIKE	INP0973_T1005	TURKEY CREEK	IMPAIRED BIOTIC COMMUNITIES
OHIO RIVER TRIBUTARIES	50902030304	DEARBORN	INV0334_03	TANNERS CREEK	IMPAIRED BIOTIC COMMUNITIES
OHIO RIVER TRIBUTARIES	50902030402	DEARBORN	INV0342_01	SOUTH HOGAN CREEK	IMPAIRED BIOTIC COMMUNITIES
OHIO RIVER TRIBUTARIES	50902030403	DEARBORN	INV0343_01	SOUTH HOGAN CREEK	IMPAIRED BIOTIC COMMUNITIES
WHITE RIVER, WEST FORK	51202040201	RUSH	INW0421_01	LITTLE BLUE RIVER	DISSOLVED OXYGEN
WHITE RIVER, WEST FORK	51202040203	RUSH	INW0423_01	LITTLE BLUE RIVER	IMPAIRED BIOTIC COMMUNITIES
WHITE RIVER, WEST FORK	51202040203	RUSH	INW0423_01	LITTLE BLUE RIVER	DISSOLVED OXYGEN
WHITE RIVER, WEST FORK	51202040303	SHELBY	INW0433_01	BRANDYWINE CREEK	E. COLI
WHITE RIVER, WEST FORK	51202040401	HENRY	INW0441_01	SUGAR CREEK	E. COLI
WHITE RIVER, WEST FORK	51202040401	HENRY	INW0441_T1001	HENDRICKS BROOK	E. COLI
WHITE RIVER, WEST FORK	51202040401	HENRY	INW0441_T1002	GRAIN CREEK	E. COLI

BASIN	HYDROLOGIC UNIT CODE	COUNTY	ASSESSMENT UNIT ID	ASSESSMENT UNIT NAME	CAUSE OF IMPAIRMENT
WHITE RIVER, WEST FORK	51202040401	HENRY	INW0441_T1003	PEE DEE DITCH	E. COLI
WHITE RIVER, WEST FORK	51202040402	HANCOCK	INW0442_01	SUGAR CREEK	IMPAIRED BIOTIC COMMUNITIES
WHITE RIVER, WEST FORK	51202040504	MARION	INW0454_T1002	DOE CREEK	E. COLI
WHITE RIVER, WEST FORK	51202040701	SHELBY	INW0471_01	SNAIL CREEK	E. COLI
WHITE RIVER, WEST FORK	51202040701	JOHNSON	INW0471_T1001	SNODGRASS DITCH	E. COLI
WHITE RIVER, WEST FORK	51202040701	SHELBY	INW0471_T1002	SEXTON DITCH	DISSOLVED OXYGEN
WHITE RIVER, WEST FORK	51202040701	SHELBY	INW0471_T1002	SEXTON DITCH	E. COLI
WHITE RIVER, WEST FORK	51202060105	BARTHOLOMEW	INW0615_02	CLIFTY CREEK, FALL FORK	E. COLI
WHITE RIVER, WEST FORK	51202060105	BARTHOLOMEW	INW0615_03	CLIFTY CREEK, FALL FORK	E. COLI
WHITE RIVER, WEST FORK	51202060105	DECATUR	INW0615_T1002	CLIFTY CREEK, FALL FORK - UNNAMED TRIBUTARY	E. COLI
WHITE RIVER, WEST FORK	51202060105	DECATUR	INW0615_T1003	CLIFTY CREEK, FALL FORK - UNNAMED TRIBUTARY	E. COLI
WHITE RIVER, WEST FORK	51202060105	DECATUR	INW0615_T1004	CLIFTY CREEK, FALL FORK - UNNAMED TRIBUTARY	E. COLI
WHITE RIVER, WEST FORK	51202060105	DECATUR	INW0615_T1005	CLIFTY CREEK, MIDDLE FORK	E. COLI
WHITE RIVER, WEST FORK	51202060105	BARTHOLOMEW	INW0615_T1006	CLIFTY CREEK, MIDDLE FORK	E. COLI
WHITE RIVER, WEST FORK	51202060105	DECATUR	INW0615_T1006A	CLIFTY CREEK, MIDDLE FORK - UNNAMED TRIBUTARY	E. COLI
WHITE RIVER, WEST FORK	51202060302	DECATUR	INW0632_01	MUDDY FORK SAND CREEK	E. COLI
WHITE RIVER, WEST FORK	51202060302	DECATUR	INW0632_02	MUDDY FORK SAND CREEK	IMPAIRED BIOTIC COMMUNITIES
WHITE RIVER, WEST FORK	51202060302	DECATUR	INW0632_02	MUDDY FORK SAND CREEK	E. COLI
WHITE RIVER, WEST FORK	51202060302	DECATUR	INW0632_T1004	MUDDY FORK SAND CREEK - UNNAMED TRIBUTARY	E. COLI
WHITE RIVER, WEST FORK	51202060304	DECATUR	INW0634_01	SAND CREEK	IMPAIRED BIOTIC COMMUNITIES
WHITE RIVER, WEST FORK	51202060304	DECATUR	INW0634_01	SAND CREEK	E. COLI
WHITE RIVER, WEST FORK	51202060304	DECATUR	INW0634_T1006	SAND CREEK - UNNAMED TRIBUTARY	E. COLI
WHITE RIVER, WEST FORK	51202060304	DECATUR	INW0634_T1007	LOST FORK	E. COLI
WHITE RIVER, WEST FORK	51202060404	JACKSON	INW0644_02	WHITE CREEK	IMPAIRED BIOTIC COMMUNITIES
WHITE RIVER, WEST FORK	51202060404	JACKSON	INW0644_02	WHITE CREEK	E. COLI
WHITE RIVER, WEST FORK	51202060502	JACKSON	INW0652_01	WHITE RIVER, EAST FORK	E. COLI

BASIN	HYDROLOGIC UNIT CODE	COUNTY	ASSESSMENT UNIT ID	ASSESSMENT UNIT NAME	CAUSE OF IMPAIRMENT
WHITE RIVER, WEST FORK	51202070202	JENNINGS	INW0722_02	LITTLE GRAHAM CREEK	E. COLI
WHITE RIVER, WEST FORK	51202070204	JENNINGS	INW0724_02	GRAHAM CREEK	E. COLI
WHITE RIVER, WEST FORK	51202070605	JEFFERSON	INW0765_01	MUSCATATUCK RIVER	E. COLI
WHITE RIVER, WEST FORK	51202070605	SCOTT	INW0765_02	MUSCATATUCK RIVER	E. COLI
WHITE RIVER, WEST FORK	51202070701	JENNINGS	INW0771_01	VERNON FORK MUSCATATUCK RIVER	E. COLI
WHITE RIVER, WEST FORK	51202070704	JACKSON	INW0774_03	MUTTON CREEK	E. COLI
WHITE RIVER, WEST FORK	51202070706	JACKSON	INW0776_01	VERNON FORK MUSCATATUCK RIVER	DISSOLVED OXYGEN
WHITE RIVER, WEST FORK	51202070803	SCOTT	INW0783_01	HONEY RUN	E. COLI
WHITE RIVER, WEST FORK	51202070803	SCOTT	INW0783_01	HONEY RUN	DISSOLVED OXYGEN
WHITE RIVER, WEST FORK	51202070803	SCOTT	INW0783_01	HONEY RUN	IMPAIRED BIOTIC COMMUNITIES
WHITE RIVER, WEST FORK	51202070803	WASHINGTON	INW0783_04	THOMAS DITCH	E. COLI
WHITE RIVER, WEST FORK	51202070803	WASHINGTON	INW0783_04	THOMAS DITCH	IMPAIRED BIOTIC COMMUNITIES
WHITE RIVER, WEST FORK	51202070803	WASHINGTON	INW0783_04	THOMAS DITCH	DISSOLVED OXYGEN
WHITE RIVER, WEST FORK	51202080101	WASHINGTON	INW0811_02	RUSH CREEK	DISSOLVED OXYGEN
WHITE RIVER, WEST FORK	51202080101	WASHINGTON	INW0811_02	RUSH CREEK	E. COLI
WHITE RIVER, WEST FORK	51202080402	JACKSON	INW0842_01	LITTLE SALT CREEK	E. COLI
WHITE RIVER, WEST FORK	51202080402	JACKSON	INW0842_02	LITTLE SALT CREEK	E. COLI
WHITE RIVER, WEST FORK	51202080404	BROWN	INW0844_01	SOUTH FORK SALT CREEK	DISSOLVED OXYGEN
WHITE RIVER, WEST FORK	51202080404	BROWN	INW0844_01	SOUTH FORK SALT CREEK	IMPAIRED BIOTIC COMMUNITIES
WHITE RIVER, WEST FORK	51202080902	LAWRENCE	INW0892_01	INDIAN CREEK	E. COLI
WHITE RIVER, WEST FORK	51202080902	LAWRENCE	INW0892_T1002	MITCHELL BRANCH	E. COLI
WHITE RIVER, WEST FORK	51202080903	LAWRENCE	INW0893_T1004	SPRING CREEK	E. COLI
WHITE RIVER, WEST FORK	51202081005	LAWRENCE	INW08A5_01	EAST FORK WHITE RIVER	E. COLI
WHITE RIVER, WEST FORK	51202081103	MARTIN	INW08B3_01	BOGGS CREEK	E. COLI
WHITE RIVER, WEST FORK	51202081305	ORANGE	INW08D5_01	LOST RIVER	IMPAIRED BIOTIC COMMUNITIES
WHITE RIVER, WEST FORK	51202081305	ORANGE	INW08D5_01	LOST RIVER	E. COLI

BASIN	HYDROLOGIC UNIT CODE	COUNTY	ASSESSMENT UNIT ID	ASSESSMENT UNIT NAME	CAUSE OF IMPAIRMENT
WHITE RIVER, WEST FORK	51202081502	DUBOIS	INW08F2_01	LOWER EAST FORK WHITE RIVER	E. COLI

ATTACHMENT 7 Category 5 Waters: Indiana's Draft 2016 303(d) List of Impaired Waters

BASIN	HYDROLOGIC UNIT CODE	COUNTY	ASSESSMENT UNIT ID	ASSESSMENT UNIT NAME	CAUSE OF IMPAIRMENT
GREAT LAKES	41000030401	STEUBEN	INA0341_01	WEST BRANCH FISH CREEK	E. COLI
GREAT LAKES	41000030401	STEUBEN	INA0341_01	WEST BRANCH FISH CREEK	IMPAIRED BIOTIC COMMUNITIES
GREAT LAKES	41000030401	STEUBEN	INA0341_02	WEST BRANCH FISH CREEK	IMPAIRED BIOTIC COMMUNITIES
GREAT LAKES	41000030401	STEUBEN	INA0341_02	WEST BRANCH FISH CREEK	E. COLI
GREAT LAKES	41000030402	STEUBEN	INA0342_01	FISH CREEK	E. COLI
GREAT LAKES	41000030402	STEUBEN	INA0342_T1003	FISH CREEK - UNNAMED TRIBUTARY	E. COLI
GREAT LAKES	41000030402	STEUBEN	INA0342_T1004	FISH CREEK - UNNAMED TRIBUTARY	E. COLI
GREAT LAKES	41000030404	DEKALB	INA0344_03	HIRAM SWEET DITCH	E. COLI
GREAT LAKES	41000030405	STEUBEN	INA0345_01	FISH CREEK	DISSOLVED OXYGEN
GREAT LAKES	41000030405	STEUBEN	INA0345_01	FISH CREEK	IMPAIRED BIOTIC COMMUNITIES
GREAT LAKES	41000030405	STEUBEN	INA0345_01	FISH CREEK	E. COLI
GREAT LAKES	41000030406	DEKALB	INA0346_01	FISH CREEK	E. COLI
GREAT LAKES	41000030406	DEKALB	INA0346_01	FISH CREEK	IMPAIRED BIOTIC COMMUNITIES
GREAT LAKES	41000030406	DEKALB	INA0346_02	FISH CREEK	E. COLI
GREAT LAKES	41000030406	DEKALB	INA0346_T1003	FISH CREEK - UNNAMED TRIBUTARY	IMPAIRED BIOTIC COMMUNITIES
GREAT LAKES	41000030502	DEKALB	INA0352_03	BIG RUN	E. COLI
GREAT LAKES	41000030502	DEKALB	INA0352_04	BIG RUN	E. COLI
GREAT LAKES	41000030502	DEKALB	INA0352_04	BIG RUN	IMPAIRED BIOTIC COMMUNITIES
GREAT LAKES	41000030502	DEKALB	INA0352_05	BIG RUN	IMPAIRED BIOTIC COMMUNITIES
GREAT LAKES	41000030505	DEKALB	INA0355_01	ST. JOSEPH RIVER	PCBS (FISH TISSUE)
GREAT LAKES	41000030506	DEKALB	INA0356_03	ST. JOSEPH RIVER	PCBS (FISH TISSUE)
GREAT LAKES	41000030601	DEKALB	INA0361_01	MCCULLOUGH DITCH	E. COLI
GREAT LAKES	41000030601	DEKALB	INA0361_01A	MCCULLOUGH DITCH - UPSTREAM INDIAN LAKE	E. COLI
GREAT LAKES	41000030601	DEKALB	INA0361_02	LEINS DITCH	E. COLI
GREAT LAKES	41000030601	DEKALB	INA0361_03	CEDAR CREEK	NUTRIENTS
GREAT LAKES	41000030601	DEKALB	INA0361_03	CEDAR CREEK	E. COLI
GREAT LAKES	41000030601	DEKALB	INA0361_04	CEDAR CREEK	E. COLI

BASIN	HYDROLOGIC UNIT CODE	COUNTY	ASSESSMENT UNIT ID	ASSESSMENT UNIT NAME	CAUSE OF IMPAIRMENT
GREAT LAKES	41000030601	DEKALB	INA0361_04	CEDAR CREEK	NUTRIENTS
GREAT LAKES	41000030601	DEKALB	INA0361_T1001	MCCULOUGH DITCH - UNNAMED TRIBUTARY	E. COLI
GREAT LAKES	41000030601	DEKALB	INA0361_T1002	MCCULOUGH DITCH - UNNAMED TRIBUTARY	E. COLI
GREAT LAKES	41000030602	DEKALB	INA0362_02	CEDAR CREEK	NUTRIENTS
GREAT LAKES	41000030602	DEKALB	INA0362_02	CEDAR CREEK	E. COLI
GREAT LAKES	41000030602	DEKALB	INA0362_03	CEDAR CREEK	NUTRIENTS
GREAT LAKES	41000030602	DEKALB	INA0362_03	CEDAR CREEK	E. COLI
GREAT LAKES	41000030602	DEKALB	INA0362_04	CEDAR CREEK	E. COLI
GREAT LAKES	41000030602	DEKALB	INA0362_04	CEDAR CREEK	NUTRIENTS
GREAT LAKES	41000030602	DEKALB	INA0362_T1004	SWARTZ DITCH	E. COLI
GREAT LAKES	41000030602	DEKALB	INA0363_03	CEDAR CREEK	NUTRIENTS
GREAT LAKES	41000030602	DEKALB	INA0363_03	CEDAR CREEK	E. COLI
GREAT LAKES	41000030603	DEKALB	INA0363_T1001	MATSON DITCH - UNNAMED TRIBUTARY	E. COLI
GREAT LAKES	41000030603	DEKALB	INA0363_T1001	MATSON DITCH - UNNAMED TRIBUTARY	IMPAIRED BIOTIC COMMUNITIES
GREAT LAKES	41000030604	DEKALB	INA0364_01	CEDAR CREEK	E. COLI
GREAT LAKES	41000030604	DEKALB	INA0364_01	CEDAR CREEK	PCBS (FISH TISSUE)
GREAT LAKES	41000030604	DEKALB	INA0364_02	CEDAR CREEK	PCBS (FISH TISSUE)
GREAT LAKES	41000030604	DEKALB	INA0364_02	CEDAR CREEK	E. COLI
GREAT LAKES	41000030604	DEKALB	INA0364_03	CEDAR CREEK	E. COLI
GREAT LAKES	41000030604	DEKALB	INA0364_03	CEDAR CREEK	PCBS (FISH TISSUE)
GREAT LAKES	41000030604	DEKALB	INA0364_04	CEDAR CREEK	PCBS (FISH TISSUE)
GREAT LAKES	41000030604	DEKALB	INA0364_04	CEDAR CREEK	E. COLI
GREAT LAKES	41000030604	DEKALB	INA0364_05	CEDAR CREEK	E. COLI
GREAT LAKES	41000030604	DEKALB	INA0364_05	CEDAR CREEK	PCBS (FISH TISSUE)
GREAT LAKES	41000030604	DEKALB	INA0364_06	CEDAR CREEK	E. COLI
GREAT LAKES	41000030604	DEKALB	INA0364_06	CEDAR CREEK	PCBS (FISH TISSUE)
GREAT LAKES	41000030604	DEKALB	INA0364_T1001	SMITH DITCH	E. COLI
GREAT LAKES	41000030604	DEKALB	INA0364_T1001	SMITH DITCH	IMPAIRED BIOTIC COMMUNITIES
GREAT LAKES	41000030604	DEKALB	INA0364_T1002	SMITH DITCH	E. COLI

BASIN	HYDROLOGIC UNIT CODE	COUNTY	ASSESSMENT UNIT ID	ASSESSMENT UNIT NAME	CAUSE OF IMPAIRMENT
GREAT LAKES	41000030702	DEKALB	INA0372_01	PECKHART DITCH	DISSOLVED OXYGEN
GREAT LAKES	41000030702	DEKALB	INA0372_01	PECKHART DITCH	E. COLI
GREAT LAKES	41000030702	DEKALB	INA0372_01	PECKHART DITCH	IMPAIRED BIOTIC COMMUNITIES
GREAT LAKES	41000030702	DEKALB	INA0372_02	DIEHL DITCH	E. COLI
GREAT LAKES	41000030702	DEKALB	INA0372_T1002	OBER DITCH	E. COLI
GREAT LAKES	41000030702	DEKALB	INA0372_T1002A	OBER DITCH	E. COLI
GREAT LAKES	41000030702	DEKALB	INA0372_T1003	OBER DITCH - UNNAMED TRIBUTARY	E. COLI
GREAT LAKES	41000030704	NOBLE	INA0374_03	BLACK CREEK	E. COLI
GREAT LAKES	41000030704	NOBLE	INA0374_04	BLACK CREEK	E. COLI
GREAT LAKES	41000030704	DEKALB	INA0374_05	BLACK CREEK	E. COLI
GREAT LAKES	41000030704	DEKALB	INA0374_05	BLACK CREEK	IMPAIRED BIOTIC COMMUNITIES
GREAT LAKES	41000030704	NOBLE	INA0374_T1008	BILGER DITCH	E. COLI
GREAT LAKES	41000030704	NOBLE	INA0374_T1009	WAHN DITCH	E. COLI
GREAT LAKES	41000030704	NOBLE	INA0374_T1010	BLACK CREEK - UNNAMED TRIBUTARY	E. COLI
GREAT LAKES	41000030705	DEKALB	INA0375_01	LITTLE CEDAR CREEK	E. COLI
GREAT LAKES	41000030705	DEKALB	INA0375_02	LITTLE CEDAR CREEK	E. COLI
GREAT LAKES	41000030705	DEKALB	INA0375_03	LITTLE CEDAR CREEK	E. COLI
GREAT LAKES	41000030705	DEKALB	INA0375_04	LITTLE CEDAR CREEK	E. COLI
GREAT LAKES	41000030705	DEKALB	INA0375_05	LITTLE CEDAR CREEK	E. COLI
GREAT LAKES	41000030705	DEKALB	INA0375_05	LITTLE CEDAR CREEK	IMPAIRED BIOTIC COMMUNITIES
GREAT LAKES	41000030705	ALLEN	INA0375_06	LITTLE CEDAR CREEK	E. COLI
GREAT LAKES	41000030705	ALLEN	INA0375_06	LITTLE CEDAR CREEK	IMPAIRED BIOTIC COMMUNITIES
GREAT LAKES	41000030705	DEKALB	INA0375_T1007	LITTLE CEDAR CREEK - UNNAMED TRIBUTARY	IMPAIRED BIOTIC COMMUNITIES
GREAT LAKES	41000030706	ALLEN	INA0376_02	WILLOW CREEK	E. COLI
GREAT LAKES	41000030706	ALLEN	INA0376_03	WILLOW CREEK	E. COLI
GREAT LAKES	41000030706	ALLEN	INA0376_T1004	KRUMLAUF BRANCH	E. COLI
GREAT LAKES	41000030707	DEKALB	INA0377_01	CEDAR CREEK	PCBS (FISH TISSUE)
GREAT LAKES	41000030707	DEKALB	INA0377_01	CEDAR CREEK	E. COLI
GREAT LAKES	41000030707	DEKALB	INA0377_02	CEDAR CREEK	E. COLI
GREAT LAKES	41000030707	DEKALB	INA0377_02	CEDAR CREEK	PCBS (FISH TISSUE)

BASIN	HYDROLOGIC UNIT CODE	COUNTY	ASSESSMENT UNIT ID	ASSESSMENT UNIT NAME	CAUSE OF IMPAIRMENT
GREAT LAKES	41000030707	DEKALB	INA0377_03	CEDAR CREEK	E. COLI
GREAT LAKES	41000030707	DEKALB	INA0377_03	CEDAR CREEK	IMPAIRED BIOTIC COMMUNITIES
GREAT LAKES	41000030707	DEKALB	INA0377_03	CEDAR CREEK	PCBS (FISH TISSUE)
GREAT LAKES	41000030707	ALLEN	INA0377_04	CEDAR CREEK	E. COLI
GREAT LAKES	41000030707	ALLEN	INA0377_04	CEDAR CREEK	IMPAIRED BIOTIC COMMUNITIES
GREAT LAKES	41000030707	ALLEN	INA0377_04	CEDAR CREEK	PCBS (FISH TISSUE)
GREAT LAKES	41000030707	DEKALB	INA0377_T1001	GARRETT CITY DITCH	E. COLI
GREAT LAKES	41000030707	DEKALB	INA0377_T1002	DOSCH DITCH	IMPAIRED BIOTIC COMMUNITIES
GREAT LAKES	41000030707	DEKALB	INA0377_T1002	DOSCH DITCH	NUTRIENTS
GREAT LAKES	41000030802	DEKALB	INA0382_01	ST. JOSEPH RIVER	E. COLI
GREAT LAKES	41000030802	DEKALB	INA0382_01	ST. JOSEPH RIVER	PCBS (FISH TISSUE)
GREAT LAKES	41000030802	DEKALB	INA0382_T1001	DAVIS DITCH	PCBS (FISH TISSUE)
GREAT LAKES	41000030803	ALLEN	INA0383_01	ST. JOSEPH RIVER	E. COLI
GREAT LAKES	41000030803	ALLEN	INA0383_T1003	BOGER DITCH	E. COLI
GREAT LAKES	41000030806	ALLEN	INA0386_01	ST. JOSEPH RIVER	IMPAIRED BIOTIC COMMUNITIES
GREAT LAKES	41000030806	ALLEN	INA0386_01	ST. JOSEPH RIVER	PCBS (FISH TISSUE)
GREAT LAKES	41000030806	ALLEN	INA0386_02	ST. JOSEPH RIVER	PCBS (FISH TISSUE)
GREAT LAKES	41000030806	ALLEN	INA0386_03	ST. JOSEPH RIVER	PCBS (FISH TISSUE)
GREAT LAKES	4100003090020	DEKALB	INA0392_01	PECKHART DITCH (HEADWATERS)	DISSOLVED OXYGEN
GREAT LAKES	4100003090020	DEKALB	INA0392_01	PECKHART DITCH (HEADWATERS)	IMPAIRED BIOTIC COMMUNITIES
GREAT LAKES	4100003020010	STEUBEN	INA03P1002_00	CLEAR LAKE	TOTAL MERCURY (FISH TISSUE)
GREAT LAKES	4100003020010	STEUBEN	INA03P1002_00	CLEAR LAKE	PCBS (FISH TISSUE)
GREAT LAKES	4100003050040	STEUBEN	INA03P1011_00	HAMILTON LAKE	PCBS (FISH TISSUE)
GREAT LAKES	4100003050040	STEUBEN	INA03P1011_00	HAMILTON LAKE	PHOSPHORUS
GREAT LAKES	4100003070050	ALLEN	INA03P1024_00	CEDARVILLE RESERVOIR	E. COLI
GREAT LAKES	4100003070050	ALLEN	INA03P1024_00	CEDARVILLE RESERVOIR	ALGAE
GREAT LAKES	4100003070050	ALLEN	INA03P1024_00	CEDARVILLE RESERVOIR	TASTE AND ODOR
GREAT LAKES	4100003070050	ALLEN	INA03P1024_00	CEDARVILLE RESERVOIR	PCBS (FISH TISSUE)

BASIN	HYDROLOGIC UNIT CODE	COUNTY	ASSESSMENT UNIT ID	ASSESSMENT UNIT NAME	CAUSE OF IMPAIRMENT
GREAT LAKES	4100003100040	ALLEN	INA03P1044_00	ST. JOSEPH RESERVOIR	E. COLI
GREAT LAKES	4100003100040	ALLEN	INA03P1044_00	ST. JOSEPH RESERVOIR	PCBS (FISH TISSUE)
GREAT LAKES	41000040305	ADAMS	INA0435_01	ST. MARY'S RIVER	IMPAIRED BIOTIC COMMUNITIES
GREAT LAKES	41000040305	ADAMS	INA0435_T1001	ST. MARY'S RIVER - UNNAMED TRIBUTARY	IMPAIRED BIOTIC COMMUNITIES
GREAT LAKES	41000040402	ADAMS	INA0442_01	GATES DITCH	NUTRIENTS
GREAT LAKES	41000040403	ADAMS	INA0443_T1001	FUCH DITCH	IMPAIRED BIOTIC COMMUNITIES
GREAT LAKES	41000040403	ADAMS	INA0443_T1001	FUCH DITCH	NUTRIENTS
GREAT LAKES	41000040406	ADAMS	INA0446_T1004	MARTZ CREEK	NUTRIENTS
GREAT LAKES	41000040406	ADAMS	INA0446_T1005	RUPPERT DITCH	NUTRIENTS
GREAT LAKES	41000040407	ADAMS	INA0447_01	BORUM RUN	IMPAIRED BIOTIC COMMUNITIES
GREAT LAKES	41000040407	ADAMS	INA0447_T1004	BLUHM DITCH	IMPAIRED BIOTIC COMMUNITIES
GREAT LAKES	41000040407	ADAMS	INA0447_T1005	HAHNERT DITCH	IMPAIRED BIOTIC COMMUNITIES
GREAT LAKES	41000040407	ADAMS	INA0447_T1006	HESSLER DITCH	IMPAIRED BIOTIC COMMUNITIES
GREAT LAKES	41000040407	ADAMS	INA0447_T1007	MILLER DITCH	IMPAIRED BIOTIC COMMUNITIES
GREAT LAKES	41000040408	ADAMS	INA0448_01	ST. MARYS RIVER	NUTRIENTS
GREAT LAKES	41000040408	ADAMS	INA0448_02	ST. MARYS RIVER	NUTRIENTS
GREAT LAKES	41000040408	ADAMS	INA0448_T1006	AYERS DITCH	IMPAIRED BIOTIC COMMUNITIES
GREAT LAKES	41000040408	ADAMS	INA0448_T1007	BROWN DITCH	IMPAIRED BIOTIC COMMUNITIES
GREAT LAKES	41000040408	ADAMS	INA0448_T1008	KOOS DITCH	DISSOLVED OXYGEN
GREAT LAKES	41000040504	ADAMS	INA0454_01	ST. MARYS RIVER	IMPAIRED BIOTIC COMMUNITIES
GREAT LAKES	41000040504	ADAMS	INA0454_01	ST. MARYS RIVER	NUTRIENTS
GREAT LAKES	41000040604	ALLEN	INA0464_01	ST. MARYS RIVER	NUTRIENTS
GREAT LAKES	41000040604	ALLEN	INA0464_02	ST. MARYS RIVER	NUTRIENTS
GREAT LAKES	41000040604	ALLEN	INA0464_03	ST. MARYS RIVER	NUTRIENTS
GREAT LAKES	41000040605	ALLEN	INA0465_03	SPY RUN CREEK	IMPAIRED BIOTIC COMMUNITIES
GREAT LAKES	41000040605	ALLEN	INA0465_T1003	LOWTHER NEUHAUS DITCH	IMPAIRED BIOTIC COMMUNITIES
GREAT LAKES	41000040606	ALLEN	INA0466_01	ST. MARYS RIVER	NUTRIENTS
GREAT LAKES	41000040606	ALLEN	INA0466_02	ST. MARYS RIVER	NUTRIENTS

BASIN	HYDROLOGIC UNIT CODE	COUNTY	ASSESSMENT UNIT ID	ASSESSMENT UNIT NAME	CAUSE OF IMPAIRMENT
GREAT LAKES	41000040606	ALLEN	INA0466_02	ST. MARYS RIVER	PCBS (FISH TISSUE)
GREAT LAKES	41000040606	ALLEN	INA0466_03	ST. MARYS RIVER	NUTRIENTS
GREAT LAKES	41000040606	ALLEN	INA0466_03	ST. MARYS RIVER	PCBS (FISH TISSUE)
GREAT LAKES	41000040606	ALLEN	INA0466_04	ST. MARYS RIVER	NUTRIENTS
GREAT LAKES	41000040606	ALLEN	INA0466_04	ST. MARYS RIVER	PCBS (FISH TISSUE)
GREAT LAKES	41000040606	ALLEN	INA0466_05	ST. MARYS RIVER	NUTRIENTS
GREAT LAKES	41000040606	ALLEN	INA0466_05	ST. MARYS RIVER	PCBS (FISH TISSUE)
GREAT LAKES	41000040606	ALLEN	INA0466_06	ST. MARYS RIVER	NUTRIENTS
GREAT LAKES	41000040606	ALLEN	INA0466_06	ST. MARYS RIVER	PCBS (FISH TISSUE)
GREAT LAKES	41000040606	ALLEN	INA0466_07	ST. MARYS RIVER	PCBS (FISH TISSUE)
GREAT LAKES	41000040606	ALLEN	INA0466_07	ST. MARYS RIVER	NUTRIENTS
GREAT LAKES	41000040606	ALLEN	INA0466_08	ST. MARYS RIVER	PCBS (FISH TISSUE)
GREAT LAKES	41000040606	ALLEN	INA0466_08	ST. MARYS RIVER	NUTRIENTS
GREAT LAKES	41000040606	RIPLEY	INA0466_T1001	JUNK DITCH	PCBS (FISH TISSUE)
GREAT LAKES	41000040606	RIPLEY	INA0466_T1003	JUNK DITCH	PCBS (FISH TISSUE)
GREAT LAKES	41000050102	JEFFERSON	INA0512_01	MAUMEE RIVER	PCBS (FISH TISSUE)
GREAT LAKES	41000050102	RIPLEY	INA0512_01	MAUMEE RIVER	NUTRIENTS
GREAT LAKES	41000050102	RIPLEY	INA0512_01	MAUMEE RIVER	IMPAIRED BIOTIC COMMUNITIES
GREAT LAKES	41000050102	JEFFERSON	INA0512_02	MAUMEE RIVER	IMPAIRED BIOTIC COMMUNITIES
GREAT LAKES	41000050102	RIPLEY	INA0512_02	MAUMEE RIVER	NUTRIENTS
GREAT LAKES	41000050102	RIPLEY	INA0512_02	MAUMEE RIVER	PCBS (FISH TISSUE)
GREAT LAKES	41000050102	JEFFERSON	INA0512_03	MAUMEE RIVER	PCBS (FISH TISSUE)
GREAT LAKES	41000050102	JEFFERSON	INA0512_03	MAUMEE RIVER	NUTRIENTS
GREAT LAKES	41000050102	JEFFERSON	INA0512_04	MAUMEE RIVER	NUTRIENTS
GREAT LAKES	41000050102	JEFFERSON	INA0512_04	MAUMEE RIVER	PCBS (FISH TISSUE)
GREAT LAKES	41000050102	CLARK	INA0512_05	MAUMEE RIVER	PCBS (FISH TISSUE)
GREAT LAKES	41000050102	CLARK	INA0512_05	MAUMEE RIVER	NUTRIENTS
GREAT LAKES	41000050103	CLARK	INA0513_01	MAUMEE RIVER	PCBS (FISH TISSUE)

BASIN	HYDROLOGIC UNIT CODE	COUNTY	ASSESSMENT UNIT ID	ASSESSMENT UNIT NAME	CAUSE OF IMPAIRMENT
GREAT LAKES	41000050103	CLARK	INA0513_01	MAUMEE RIVER	IMPAIRED BIOTIC COMMUNITIES
GREAT LAKES	41000050104	CLARK	INA0514_01	BLACK CREEK	E. COLI
GREAT LAKES	41000050104	CLARK	INA0514_01	BLACK CREEK	IMPAIRED BIOTIC COMMUNITIES
GREAT LAKES	41000050104	CLARK	INA0514_01	BLACK CREEK	NUTRIENTS
GREAT LAKES	41000050104	CLARK	INA0514_T1001	BLACK CREEK	E. COLI
GREAT LAKES	41000050104	CLARK	INA0514_T1002	BLACK CREEK - UNNAMED TRIBUTARY	E. COLI
GREAT LAKES	41000050105	CLARK	INA0515_01	MAUMEE RIVER	PCBS (FISH TISSUE)
GREAT LAKES	41000050105	CLARK	INA0515_02	MAUMEE RIVER	NUTRIENTS
GREAT LAKES	41000050105	CLARK	INA0515_02	MAUMEE RIVER	PCBS (FISH TISSUE)
GREAT LAKES	41000050106	CLARK	INA0516_01	MAUMEE RIVER	NUTRIENTS
GREAT LAKES	41000050106	CLARK	INA0516_01	MAUMEE RIVER	PCBS (FISH TISSUE)
GREAT LAKES	41000050202	WASHINGTON	INA0522_01	MAUMEE RIVER	NUTRIENTS
GREAT LAKES	41000050202	WASHINGTON	INA0522_01	MAUMEE RIVER	PCBS (FISH TISSUE)
GREAT LAKES	41000050202	WASHINGTON	INA0522_T1002	HAMM INTERCEPTOR DITCH	NUTRIENTS
GREAT LAKES	41000050202	WASHINGTON	INA0522_T1002	HAMM INTERCEPTOR DITCH	IMPAIRED BIOTIC COMMUNITIES
GREAT LAKES	41000050203	CRAWFORD	INA0523_01	HAMM INTERCEPTOR DITCH	IMPAIRED BIOTIC COMMUNITIES
GREAT LAKES	41000050203	CRAWFORD	INA0523_01	HAMM INTERCEPTOR DITCH	NUTRIENTS
GREAT LAKES	41000050203	PIKE	INA0523_T1001	SOWERS DITCH	IMPAIRED BIOTIC COMMUNITIES
GREAT LAKES	41000050203	CRAWFORD	INA0523_T1001	SOWERS DITCH	NUTRIENTS
GREAT LAKES	41000050203	PIKE	INA0523_T1002	JACKSON NUMBER TWO DITCH	IMPAIRED BIOTIC COMMUNITIES
GREAT LAKES	41000050203	DEARBORN	INA0523_T1002	JACKSON NUMBER TWO DITCH	NUTRIENTS
GREAT LAKES	41000050203	DEARBORN	INA0523_T1003	JACKSON DITCH	IMPAIRED BIOTIC COMMUNITIES
GREAT LAKES	41000050203	DEARBORN	INA0523_T1003	JACKSON DITCH	NUTRIENTS
GREAT LAKES	41000050203	DEARBORN	INA0523_T1004	HAMM DITCH	E. COLI
GREAT LAKES	41000050203	DEARBORN	INA0523_T1005	KNAPP DITCH	NUTRIENTS
GREAT LAKES	41000050203	DEARBORN	INA0523_T1005	KNAPP DITCH	IMPAIRED BIOTIC COMMUNITIES
GREAT LAKES	41000071203	ALLEN	INA07C3_T1006	GROMEAUX DITCH	IMPAIRED BIOTIC COMMUNITIES
GREAT LAKES	41000071204	ALLEN	INA07C4_01	FLATROCK CREEK	IMPAIRED BIOTIC COMMUNITIES

BASIN	HYDROLOGIC UNIT CODE	COUNTY	ASSESSMENT UNIT ID	ASSESSMENT UNIT NAME	CAUSE OF IMPAIRMENT
GREAT LAKES	41000071204	ALLEN	INA07C4_03	FLATROCK CREEK	DISSOLVED OXYGEN
GREAT LAKES	41000071204	ALLEN	INA07C4_03	FLATROCK CREEK	IMPAIRED BIOTIC COMMUNITIES
GREAT LAKES	41000071204	ALLEN	INA07C4_T1003	BROWN DITCH	IMPAIRED BIOTIC COMMUNITIES
GREAT LAKES	41000071204	BROWN	INA07C4_T1004	BROWN DITCH	IMPAIRED BIOTIC COMMUNITIES
UPPER WABASH RIVER	51201010403	OWEN	INB0143_01	BEAR CREEK	E. COLI
UPPER WABASH RIVER	51201010501	HENDRICKS	INB0151_02	WABASH RIVER	IMPAIRED BIOTIC COMMUNITIES
UPPER WABASH RIVER	51201010502	HENDRICKS	INB0152_03	WABASH RIVER	PCBS (FISH TISSUE)
UPPER WABASH RIVER	51201010502	HENDRICKS	INB0152_03	WABASH RIVER	NUTRIENTS
UPPER WABASH RIVER	51201010502	HENDRICKS	INB0152_03	WABASH RIVER	E. COLI
UPPER WABASH RIVER	51201010502	HENDRICKS	INB0152_T1004	WABASH RIVER - UNNAMED TRIBUTARY	E. COLI
UPPER WABASH RIVER	51201010502	PUTNAM	INB0152_T1004	WABASH RIVER - UNNAMED TRIBUTARY	NUTRIENTS
UPPER WABASH RIVER	51201010502	CLAY	INB0152_T1005	SWITZER DITCH	E. COLI
UPPER WABASH RIVER	51201010502	CLAY	INB0152_T1005	SWITZER DITCH	NUTRIENTS
UPPER WABASH RIVER	51201010502	CLAY	INB0152_T1006	BREWSTER DITCH	NUTRIENTS
UPPER WABASH RIVER	51201010502	CLAY	INB0152_T1006	BREWSTER DITCH	E. COLI
UPPER WABASH RIVER	51201010601	RUSH	INB0161_02	WABASH RIVER	PCBS (FISH TISSUE)
UPPER WABASH RIVER	51201010602	RUSH	INB0162_01	WABASH RIVER	PCBS (FISH TISSUE)
UPPER WABASH RIVER	51201010602	SHELBY	INB0162_T1008	THREEMILE CREEK	PCBS (FISH TISSUE)
UPPER WABASH RIVER	51201010603	RUSH	INB0163_01	SIXMILE CREEK	E. COLI
UPPER WABASH RIVER	51201010604	HANCOCK	INB0164_01	WABASH RIVER	PCBS (FISH TISSUE)
UPPER WABASH RIVER	51201010604	HANCOCK	INB0164_T1006	MEYER LAKE OUTLET	PCBS (FISH TISSUE)
UPPER WABASH RIVER	51201010701	SHELBY	INB0171_01	ROCK CREEK	E. COLI
UPPER WABASH RIVER	51201010701	HANCOCK	INB0171_01	ROCK CREEK	IMPAIRED BIOTIC COMMUNITIES
UPPER WABASH RIVER	51201010704	SHELBY	INB0174_01	ROCK CREEK	E. COLI
UPPER WABASH RIVER	51201010704	SHELBY	INB0174_01	ROCK CREEK	PCBS (FISH TISSUE)
UPPER WABASH RIVER	51201010704	SHELBY	INB0174_02	ROCK CREEK	PCBS (FISH TISSUE)

BASIN	HYDROLOGIC UNIT CODE	COUNTY	ASSESSMENT UNIT ID	ASSESSMENT UNIT NAME	CAUSE OF IMPAIRMENT
UPPER WABASH RIVER	51201010704	SHELBY	INB0174_T1006	WHITELOCK DITCH	PCBS (FISH TISSUE)
UPPER WABASH RIVER	51201010704	WELLS	INB0174_T1007	REDDING DITCH	PCBS (FISH TISSUE)
UPPER WABASH RIVER	51201010704	HUNTINGTON	INB0174_T1008	ROCK CREEK - UNNAMED TRIBUTARY	PCBS (FISH TISSUE)
UPPER WABASH RIVER	51201010704	HUNTINGTON	INB0174_T1009	ELKENBERRY DITCH	PCBS (FISH TISSUE)
UPPER WABASH RIVER	51201010801	WELLS	INB0181_01	WABASH RIVER	PCBS (FISH TISSUE)
UPPER WABASH RIVER	51201010902	WELLS	INB0192_01	EIGHTMILE CREEK	E. COLI
UPPER WABASH RIVER	51201010902	WELLS	INB0192_01	EIGHTMILE CREEK	IMPAIRED BIOTIC COMMUNITIES
UPPER WABASH RIVER	51201010904	HUNTINGTON	INB0194_01	EIGHTMILE CREEK	IMPAIRED BIOTIC COMMUNITIES
UPPER WABASH RIVER	51201011001	ALLEN	INB01A1_01	SEEGAR DITCH	DISSOLVED OXYGEN
UPPER WABASH RIVER	51201011001	ALLEN	INB01A1_01	SEEGAR DITCH	E. COLI
UPPER WABASH RIVER	51201011001	ALLEN	INB01A1_T1001	SEEGAR DITCH - UNNAMED TRIBUTARY	E. COLI
UPPER WABASH RIVER	51201011001	ALLEN	INB01A1_T1002	SEEGAR DITCH - UNNAMED TRIBUTARY	E. COLI
UPPER WABASH RIVER	51201011005	ALLEN	INB01A5_03	ABOITE CREEK	E. COLI
UPPER WABASH RIVER	51201011005	WHITLEY	INB01A5_T1007	BIG INDIAN CREEK	E. COLI
UPPER WABASH RIVER	51201011005	WHITLEY	INB01A5_T1007	BIG INDIAN CREEK	IMPAIRED BIOTIC COMMUNITIES
UPPER WABASH RIVER	51201011006	HUNTINGTON	INB01A6_T1002	CALF CREEK	IMPAIRED BIOTIC COMMUNITIES
UPPER WABASH RIVER	51201011006	HUNTINGTON	INB01A6_T1002	CALF CREEK	E. COLI
UPPER WABASH RIVER	51201011006	HUNTINGTON	INB01A6_T1005	ABOITE CREEK - UNNAMED TRIBUTARY	E. COLI
UPPER WABASH RIVER	51201011103	HUNTINGTON	INB01B3_01	LITTLE RIVER	E. COLI
UPPER WABASH RIVER	51201011103	HUNTINGTON	INB01B3_01	LITTLE RIVER	NUTRIENTS
UPPER WABASH RIVER	51201011103	HUNTINGTON	INB01B3_T1001	MUD CREEK	E. COLI
UPPER WABASH RIVER	51201011103	HUNTINGTON	INB01B3_T1001	MUD CREEK	IMPAIRED BIOTIC COMMUNITIES
UPPER WABASH RIVER	51201011201	HUNTINGTON	INB01C1_01	WEST BRANCH CLEAR CREEK	E. COLI
UPPER WABASH RIVER	51201011201	HUNTINGTON	INB01C1_01	WEST BRANCH CLEAR CREEK	NUTRIENTS
UPPER WABASH RIVER	51201011302	WABASH	INB01D2_02	SILVER CREEK	E. COLI
UPPER WABASH RIVER	51201011302	HUNTINGTON	INB01D2_T1008	NIEMAN CREEK	E. COLI

BASIN	HYDROLOGIC UNIT CODE	COUNTY	ASSESSMENT UNIT ID	ASSESSMENT UNIT NAME	CAUSE OF IMPAIRMENT
UPPER WABASH RIVER	51201011303	HUNTINGTON	INB01D3_01	WABASH RIVER	IMPAIRED BIOTIC COMMUNITIES
UPPER WABASH RIVER	51201011303	HUNTINGTON	INB01D3_01	WABASH RIVER	PCBS (FISH TISSUE)
UPPER WABASH RIVER	51201011303	HUNTINGTON	INB01D3_02	WABASH RIVER	PCBS (FISH TISSUE)
UPPER WABASH RIVER	51201011303	HUNTINGTON	INB01D3_03	WABASH RIVER	PCBS (FISH TISSUE)
UPPER WABASH RIVER	51201011305	WABASH	INB01D5_01	WABASH RIVER	PCBS (FISH TISSUE)
UPPER WABASH RIVER	51201011401	WABASH	INB01E1_01	WABASH RIVER	PCBS (FISH TISSUE)
UPPER WABASH RIVER	51201011403	WABASH	INB01E3_01	WABASH RIVER	PCBS (FISH TISSUE)
UPPER WABASH RIVER	51201011405	WABASH	INB01E5_01	WABASH RIVER	PCBS (FISH TISSUE)
UPPER WABASH RIVER	51201011406	MIAMI	INB01E6_01	WABASH RIVER	PCBS (FISH TISSUE)
UPPER WABASH RIVER	51201011407	MIAMI	INB01E7_01	WABASH RIVER	PCBS (FISH TISSUE)
UPPER WABASH RIVER	51201011502	GRANT	INB01F2_01	PIPE CREEK	IMPAIRED BIOTIC COMMUNITIES
UPPER WABASH RIVER	51201011504	MIAMI	INB01F4_01	HONEY CREEK	IMPAIRED BIOTIC COMMUNITIES
UPPER WABASH RIVER	51201011504	MIAMI	INB01F4_01	HONEY CREEK	E. COLI
UPPER WABASH RIVER	51201011505	MIAMI	INB01F5_02	PIPE CREEK	E. COLI
UPPER WABASH RIVER	51201011506	MIAMI	INB01F6_01	PIPE CREEK	E. COLI
UPPER WABASH RIVER	51201011506	MIAMI	INB01F6_T1001	GRAFF DITCH	E. COLI
UPPER WABASH RIVER	51201011506	MIAMI	INB01F6_T1002	LESHER DITCH	E. COLI
UPPER WABASH RIVER	51201011506	MIAMI	INB01F6_T1003	PIPE CREEK - UNNAMED TRIBUTARY	E. COLI
UPPER WABASH RIVER	51201011507	MIAMI	INB01F7_01	PIPE CREEK	PCBS (FISH TISSUE)
UPPER WABASH RIVER	51201011507	MIAMI	INB01F7_01	PIPE CREEK	E. COLI
UPPER WABASH RIVER	51201011507	CASS	INB01F7_02	PIPE CREEK	PCBS (FISH TISSUE)
UPPER WABASH RIVER	51201011507	CASS	INB01F7_T1005	BEAR CREEK	PCBS (FISH TISSUE)
UPPER WABASH RIVER	51201011601	MIAMI	INB01G1_01	LITTLE PIPE CREEK	IMPAIRED BIOTIC COMMUNITIES
UPPER WABASH RIVER	51201011602	MIAMI	INB01G2_02	WABASH RIVER	PCBS (FISH TISSUE)
UPPER WABASH RIVER	51201011602	MIAMI	INB01G2_03	WABASH RIVER	PCBS (FISH TISSUE)
UPPER WABASH RIVER	51201011603	CASS	INB01G3_01	WABASH RIVER	PCBS (FISH TISSUE)

BASIN	HYDROLOGIC UNIT CODE	COUNTY	ASSESSMENT UNIT ID	ASSESSMENT UNIT NAME	CAUSE OF IMPAIRMENT
UPPER WABASH RIVER	51201011603	CASS	INB01G3_02	WABASH RIVER	PCBS (FISH TISSUE)
UPPER WABASH RIVER	51201011603	CASS	INB01G3_03	WABASH RIVER	PCBS (FISH TISSUE)
UPPER WABASH RIVER	5120101090010	HUNTINGTON	INB01P1008_00	HUNTINGTON LAKE	PCBS (FISH TISSUE)
UPPER WABASH RIVER	51201020102	JAY	INB0212_02	LITTLE SALAMONIE RIVER	IMPAIRED BIOTIC COMMUNITIES
UPPER WABASH RIVER	51201020105	JAY	INB0215_02	SALAMONIE RIVER	NUTRIENTS
UPPER WABASH RIVER	51201020105	JAY	INB0215_02	SALAMONIE RIVER	E. COLI
UPPER WABASH RIVER	51201020105	JAY	INB0215_02	SALAMONIE RIVER	CHLORIDE
UPPER WABASH RIVER	51201020105	JAY	INB0215_02	SALAMONIE RIVER	PCBS (FISH TISSUE)
UPPER WABASH RIVER	51201020108	JAY	INB0218_02	SALAMONIE RIVER	PCBS (FISH TISSUE)
UPPER WABASH RIVER	51201020201	JAY	INB0221_04	SALAMONIE RIVER	PCBS (FISH TISSUE)
UPPER WABASH RIVER	51201020202	JAY	INB0222_03	SALAMONIE RIVER	PCBS (FISH TISSUE)
UPPER WABASH RIVER	51201020203	BLACKFORD	INB0223_01	SALAMONIE RIVER	E. COLI
UPPER WABASH RIVER	51201020203	BLACKFORD	INB0223_01	SALAMONIE RIVER	PCBS (FISH TISSUE)
UPPER WABASH RIVER	51201020301	WELLS	INB0231_01	SALAMONIE RIVER	E. COLI
UPPER WABASH RIVER	51201020301	WELLS	INB0231_01	SALAMONIE RIVER	PCBS (FISH TISSUE)
UPPER WABASH RIVER	51201020303	WELLS	INB0233_01	SALAMONIE RIVER	E. COLI
UPPER WABASH RIVER	51201020303	WELLS	INB0233_01	SALAMONIE RIVER	PCBS (FISH TISSUE)
UPPER WABASH RIVER	51201020306	WELLS	INB0236_01	SALAMONIE RIVER	PCBS (FISH TISSUE)
UPPER WABASH RIVER	51201020401	HUNTINGTON	INB0241_03	SALAMONIE RIVER	PCBS (FISH TISSUE)
UPPER WABASH RIVER	51201020401	HUNTINGTON	INB0241_T1014	SALAMONIE RIVER - UNNAMED TRIBUTARY	IMPAIRED BIOTIC COMMUNITIES
UPPER WABASH RIVER	51201020403	HUNTINGTON	INB0243_02	MAJENCIA CREEK	NUTRIENTS
UPPER WABASH RIVER	51201020403	HUNTINGTON	INB0243_02	MAJENCIA CREEK	IMPAIRED BIOTIC COMMUNITIES
UPPER WABASH RIVER	51201020405	HUNTINGTON	INB0245_04	SALAMONIE RIVER	E. COLI
UPPER WABASH RIVER	51201020405	HUNTINGTON	INB0245_04	SALAMONIE RIVER	PCBS (FISH TISSUE)
UPPER WABASH RIVER	51201020406	WABASH	INB0246_01	SALAMONIE RIVER (BELOW DAM)	PCBS (FISH TISSUE)
UPPER WABASH RIVER	5120102040080	HUNTINGTON	INB02P1007_00	SALAMONIE RESERVOIR	PCBS (FISH TISSUE)

BASIN	HYDROLOGIC UNIT CODE	COUNTY	ASSESSMENT UNIT ID	ASSESSMENT UNIT NAME	CAUSE OF IMPAIRMENT
UPPER WABASH RIVER	5120102040080	WABASH	INB02P1009_00	HOMINY RIDGE LAKE	TOTAL MERCURY (FISH TISSUE)
UPPER WABASH RIVER	51201030101	RANDOLPH	INB0311_02	LITTLE MISSISSINEWA RIVER	PCBS (FISH TISSUE)
UPPER WABASH RIVER	51201030101	RANDOLPH	INB0311_02	LITTLE MISSISSINEWA RIVER	E. COLI
UPPER WABASH RIVER	51201030101	RANDOLPH	INB0311_T1002	SHELLEY DITCH	E. COLI
UPPER WABASH RIVER	51201030101	RANDOLPH	INB0311_T1002	SHELLEY DITCH	PCBS (FISH TISSUE)
UPPER WABASH RIVER	51201030101	RANDOLPH	INB0311_T1003	GETTINGER DITCH	PCBS (FISH TISSUE)
UPPER WABASH RIVER	51201030102	RANDOLPH	INB0312_01	MISSISSINEWA RIVER	PCBS (FISH TISSUE)
UPPER WABASH RIVER	51201030102	RANDOLPH	INB0312_T1003	MISSISSINEWA RIVER - UNNAMED TRIBUTARY	E. COLI
UPPER WABASH RIVER	51201030102	RANDOLPH	INB0312_T1004	MITCHELL DITCH	E. COLI
UPPER WABASH RIVER	51201030102	RANDOLPH	INB0312_T1005	MISSISSINEWA RIVER - UNNAMED TRIBUTARY	E. COLI
UPPER WABASH RIVER	51201030102	RANDOLPH	INB0312_T1006	MISSISSINEWA RIVER - UNNAMED TRIBUTARY	E. COLI
UPPER WABASH RIVER	51201030102	RANDOLPH	INB0312_T1007	MISSISSINEWA RIVER - UNNAMED TRIBUTARY	E. COLI
UPPER WABASH RIVER	51201030103	RANDOLPH	INB0313_01	MISSISSINEWA RIVER	PCBS (FISH TISSUE)
UPPER WABASH RIVER	51201030103	RANDOLPH	INB0313_T1005	HARSHMAN CREEK	IMPAIRED BIOTIC COMMUNITIES
UPPER WABASH RIVER	51201030103	RANDOLPH	INB0313_T1005	HARSHMAN CREEK	E. COLI
UPPER WABASH RIVER	51201030103	RANDOLPH	INB0313_T1006	LOWS BRANCH	E. COLI
UPPER WABASH RIVER	51201030104	RANDOLPH	INB0314_02	MISSISSINEWA RIVER	PCBS (FISH TISSUE)
UPPER WABASH RIVER	51201030105	RANDOLPH	INB0315_01	MISSISSINEWA RIVER	PCBS (FISH TISSUE)
UPPER WABASH RIVER	51201030105	RANDOLPH	INB0315_T1005	MISSISSINEWA RIVER - UNNAMED TRIBUTARY	E. COLI
UPPER WABASH RIVER	51201030203	RANDOLPH	INB0323_01	MISSISSINEWA RIVER	E. COLI
UPPER WABASH RIVER	51201030203	RANDOLPH	INB0323_01	MISSISSINEWA RIVER	PCBS (FISH TISSUE)
UPPER WABASH RIVER	51201030203	RANDOLPH	INB0323_02	MISSISSINEWA RIVER	PCBS (FISH TISSUE)
UPPER WABASH RIVER	51201030204	RANDOLPH	INB0324_T1002	ELKHORN CREEK	IMPAIRED BIOTIC COMMUNITIES
UPPER WABASH RIVER	51201030204	RANDOLPH	INB0324_T1002	ELKHORN CREEK	E. COLI
UPPER WABASH RIVER	51201030206	RANDOLPH	INB0326_01	MISSISSINEWA RIVER	PCBS (FISH TISSUE)
UPPER WABASH RIVER	51201030301	BLACKFORD	INB0331_T1001	LITTLE LICK CREEK	E. COLI

BASIN	HYDROLOGIC UNIT CODE	COUNTY	ASSESSMENT UNIT ID	ASSESSMENT UNIT NAME	CAUSE OF IMPAIRMENT
UPPER WABASH RIVER	51201030302	BLACKFORD	INB0332_01	BIG LICK CREEK	E. COLI
UPPER WABASH RIVER	51201030302	BLACKFORD	INB0332_02	BIG LICK CREEK	E. COLI
UPPER WABASH RIVER	51201030302	BLACKFORD	INB0332_T1003	TOWNSAND LUCAS DITCH	E. COLI
UPPER WABASH RIVER	51201030402	DELAWARE	INB0342_01	MISSISSINEWA RIVER	E. COLI
UPPER WABASH RIVER	51201030402	DELAWARE	INB0342_01	MISSISSINEWA RIVER	PCBS (FISH TISSUE)
UPPER WABASH RIVER	51201030404	DELAWARE	INB0344_01	MISSISSINEWA RIVER	E. COLI
UPPER WABASH RIVER	51201030404	DELAWARE	INB0344_01	MISSISSINEWA RIVER	PCBS (FISH TISSUE)
UPPER WABASH RIVER	51201030501	DELAWARE	INB0351_01	MISSISSINEWA RIVER	PCBS (FISH TISSUE)
UPPER WABASH RIVER	51201030501	DELAWARE	INB0351_01	MISSISSINEWA RIVER	IMPAIRED BIOTIC COMMUNITIES
UPPER WABASH RIVER	51201030501	DELAWARE	INB0351_01	MISSISSINEWA RIVER	E. COLI
UPPER WABASH RIVER	51201030502	GRANT	INB0352_01	MISSISSINEWA RIVER	E. COLI
UPPER WABASH RIVER	51201030502	GRANT	INB0352_01	MISSISSINEWA RIVER	PCBS (FISH TISSUE)
UPPER WABASH RIVER	51201030508	GRANT	INB0358_01	DEER CREEK	E. COLI
UPPER WABASH RIVER	51201030508	GRANT	INB0358_02	DEER CREEK	E. COLI
UPPER WABASH RIVER	51201030510	GRANT	INB035A_02	MISSISSINEWA RIVER	E. COLI
UPPER WABASH RIVER	51201030510	GRANT	INB035A_02	MISSISSINEWA RIVER	PCBS (FISH TISSUE)
UPPER WABASH RIVER	51201030510	GRANT	INB035A_03	MISSISSINEWA RIVER	E. COLI
UPPER WABASH RIVER	51201030510	GRANT	INB035A_03	MISSISSINEWA RIVER	PCBS (FISH TISSUE)
UPPER WABASH RIVER	51201030511	GRANT	INB035B_01	MISSISSINEWA RIVER	E. COLI
UPPER WABASH RIVER	51201030511	GRANT	INB035B_01	MISSISSINEWA RIVER	PCBS (FISH TISSUE)
UPPER WABASH RIVER	51201030511	GRANT	INB035B_T1003	BOOTS CREEK	IMPAIRED BIOTIC COMMUNITIES
UPPER WABASH RIVER	51201030511	GRANT	INB035B_T1004	MASSEY CREEK	IMPAIRED BIOTIC COMMUNITIES
UPPER WABASH RIVER	51201030601	GRANT	INB0361_01	MISSISSINEWA RIVER	PCBS (FISH TISSUE)
UPPER WABASH RIVER	51201030601	GRANT	INB0361_01	MISSISSINEWA RIVER	E. COLI
UPPER WABASH RIVER	51201030601	GRANT	INB0361_02	MISSISSINEWA RIVER	E. COLI
UPPER WABASH RIVER	51201030601	GRANT	INB0361_02	MISSISSINEWA RIVER	PCBS (FISH TISSUE)

BASIN	HYDROLOGIC UNIT CODE	COUNTY	ASSESSMENT UNIT ID	ASSESSMENT UNIT NAME	CAUSE OF IMPAIRMENT
UPPER WABASH RIVER	51201030602	GRANT	INB0362_01	METOCINAH CREEK	E. COLI
UPPER WABASH RIVER	51201030606	MIAMI	INB0366_01	MISSISSINEWA RIVER	PCBS (FISH TISSUE)
UPPER WABASH RIVER	51201030606	MIAMI	INB0366_01	MISSISSINEWA RIVER	IMPAIRED BIOTIC COMMUNITIES
UPPER WABASH RIVER	5120103060090	WABASH	INB03P1022_00	MISSISSINEWA RESERVOIR	PCBS (FISH TISSUE)
UPPER WABASH RIVER	51201040101	NOBLE	INB0411_03	BLUE RIVER	IMPAIRED BIOTIC COMMUNITIES
UPPER WABASH RIVER	51201040101	NOBLE	INB0411_T1003	HOSLER DITCH	DISSOLVED OXYGEN
UPPER WABASH RIVER	51201040101	NOBLE	INB0411_T1003	HOSLER DITCH	IMPAIRED BIOTIC COMMUNITIES
UPPER WABASH RIVER	51201040101	WHITLEY	INB0411_T1004	GROWCOCK BRANCH	IMPAIRED BIOTIC COMMUNITIES
UPPER WABASH RIVER	51201040101	WHITLEY	INB0411_T1004	GROWCOCK BRANCH	DISSOLVED OXYGEN
UPPER WABASH RIVER	51201040101	NOBLE	INB0411_T1005	BLUE RIVER - UNNAMED TRIBUTARY	IMPAIRED BIOTIC COMMUNITIES
UPPER WABASH RIVER	51201040101	WHITLEY	INB0411_T1006	BLUE RIVER - UNNAMED TRIBUTARY	IMPAIRED BIOTIC COMMUNITIES
UPPER WABASH RIVER	51201040102	WHITLEY	INB0412_04	BLUE RIVER	IMPAIRED BIOTIC COMMUNITIES
UPPER WABASH RIVER	51201040102	WHITLEY	INB0412_T1006	MALONEY DITCH	NUTRIENTS
UPPER WABASH RIVER	51201040102	WHITLEY	INB0412_T1006	MALONEY DITCH	DISSOLVED OXYGEN
UPPER WABASH RIVER	51201040102	WHITLEY	INB0412_T1006	MALONEY DITCH	IMPAIRED BIOTIC COMMUNITIES
UPPER WABASH RIVER	51201040102	WHITLEY	INB0412_T1008	EMERICK DITCH	IMPAIRED BIOTIC COMMUNITIES
UPPER WABASH RIVER	51201040103	WHITLEY	INB0413_T1008	THORN CREEK	DISSOLVED OXYGEN
UPPER WABASH RIVER	51201040103	WHITLEY	INB0413_T1008	THORN CREEK	IMPAIRED BIOTIC COMMUNITIES
UPPER WABASH RIVER	51201040103	WHITLEY	INB0413_T1009	COLE DITCH	IMPAIRED BIOTIC COMMUNITIES
UPPER WABASH RIVER	51201040104	WHITLEY	INB0414_04	BLUE RIVER	IMPAIRED BIOTIC COMMUNITIES
UPPER WABASH RIVER	51201040104	WHITLEY	INB0414_04	BLUE RIVER	E. COLI
UPPER WABASH RIVER	51201040104	WHITLEY	INB0414_05	BLUE RIVER	E. COLI
UPPER WABASH RIVER	51201040104	WHITLEY	INB0414_T1003	BLUE BABE BRANCH	IMPAIRED BIOTIC COMMUNITIES
UPPER WABASH RIVER	51201040104	WHITLEY	INB0414_T1004	PHILLIPS DITCH	IMPAIRED BIOTIC COMMUNITIES
UPPER WABASH RIVER	51201040201	ALLEN	INB0421_01	EEL RIVER	IMPAIRED BIOTIC COMMUNITIES
UPPER WABASH RIVER	51201040201	ALLEN	INB0421_T1001	BENWARD DITCH	AMMONIA

BASIN	HYDROLOGIC UNIT CODE	COUNTY	ASSESSMENT UNIT ID	ASSESSMENT UNIT NAME	CAUSE OF IMPAIRMENT
UPPER WABASH RIVER	51201040201	ALLEN	INB0421_T1001	BENWARD DITCH	DISSOLVED OXYGEN
UPPER WABASH RIVER	51201040201	ALLEN	INB0421_T1001	BENWARD DITCH	IMPAIRED BIOTIC COMMUNITIES
UPPER WABASH RIVER	51201040201	ALLEN	INB0421_T1001	BENWARD DITCH	NUTRIENTS
UPPER WABASH RIVER	51201040201	ALLEN	INB0421_T1002	SHOAFF DAWSON DITCH	IMPAIRED BIOTIC COMMUNITIES
UPPER WABASH RIVER	51201040202	ALLEN	INB0422_02	EEL RIVER	IMPAIRED BIOTIC COMMUNITIES
UPPER WABASH RIVER	51201040202	ALLEN	INB0422_02	EEL RIVER	PCBS (FISH TISSUE)
UPPER WABASH RIVER	51201040202	ALLEN	INB0422_T1002	JOHNSON DITCH	DISSOLVED OXYGEN
UPPER WABASH RIVER	51201040202	ALLEN	INB0422_T1002	JOHNSON DITCH	IMPAIRED BIOTIC COMMUNITIES
UPPER WABASH RIVER	51201040202	ALLEN	INB0422_T1003	JOHNSON DITCH	NUTRIENTS
UPPER WABASH RIVER	51201040202	ALLEN	INB0422_T1003	JOHNSON DITCH	DISSOLVED OXYGEN
UPPER WABASH RIVER	51201040202	ALLEN	INB0422_T1003	JOHNSON DITCH	IMPAIRED BIOTIC COMMUNITIES
UPPER WABASH RIVER	51201040202	ALLEN	INB0422_T1004	JOHNSON DITCH - UNNAMED TRIBUTARY	DISSOLVED OXYGEN
UPPER WABASH RIVER	51201040202	ALLEN	INB0422_T1005	JOHNSON DRAIN	IMPAIRED BIOTIC COMMUNITIES
UPPER WABASH RIVER	51201040202	ALLEN	INB0422_T1005	JOHNSON DRAIN	NUTRIENTS
UPPER WABASH RIVER	51201040202	ALLEN	INB0422_T1005	JOHNSON DRAIN	DISSOLVED OXYGEN
UPPER WABASH RIVER	51201040203	WHITLEY	INB0423_01	EEL RIVER	E. COLI
UPPER WABASH RIVER	51201040203	WHITLEY	INB0423_01	EEL RIVER	PCBS (FISH TISSUE)
UPPER WABASH RIVER	51201040203	WHITLEY	INB0423_T1010	SMITH DITCH	IMPAIRED BIOTIC COMMUNITIES
UPPER WABASH RIVER	51201040203	WHITLEY	INB0423_T1012	KRIDER DITCH	IMPAIRED BIOTIC COMMUNITIES
UPPER WABASH RIVER	51201040203	WHITLEY	INB0423_T1013	EEL RIVER - UNNAMED TRIBUTARY	IMPAIRED BIOTIC COMMUNITIES
UPPER WABASH RIVER	51201040204	WHITLEY	INB0424_04	EEL RIVER	E. COLI
UPPER WABASH RIVER	51201040204	WHITLEY	INB0424_04	EEL RIVER	IMPAIRED BIOTIC COMMUNITIES
UPPER WABASH RIVER	51201040204	WHITLEY	INB0424_04	EEL RIVER	PCBS (FISH TISSUE)
UPPER WABASH RIVER	51201040204	WHITLEY	INB0424_T1001	SOLON DITCH	IMPAIRED BIOTIC COMMUNITIES
UPPER WABASH RIVER	51201040205	WHITLEY	INB0425_01	GANGWER DITCH	DISSOLVED OXYGEN
UPPER WABASH RIVER	51201040205	WHITLEY	INB0425_01	GANGWER DITCH	IMPAIRED BIOTIC COMMUNITIES

BASIN	HYDROLOGIC UNIT CODE	COUNTY	ASSESSMENT UNIT ID	ASSESSMENT UNIT NAME	CAUSE OF IMPAIRMENT
UPPER WABASH RIVER	51201040205	WHITLEY	INB0425_01	GANGWER DITCH	NUTRIENTS
UPPER WABASH RIVER	51201040205	WHITLEY	INB0425_02	GANGWER DITCH	IMPAIRED BIOTIC COMMUNITIES
UPPER WABASH RIVER	51201040205	ALLEN	INB0425_T1001	REHLING DITCH	DISSOLVED OXYGEN
UPPER WABASH RIVER	51201040205	WHITLEY	INB0425_T1002	KERCH DITCH	IMPAIRED BIOTIC COMMUNITIES
UPPER WABASH RIVER	51201040301	WHITLEY	INB0431_03	SPRING CREEK	IMPAIRED BIOTIC COMMUNITIES
UPPER WABASH RIVER	51201040301	WHITLEY	INB0431_T1004	JONES BRANCH	IMPAIRED BIOTIC COMMUNITIES
UPPER WABASH RIVER	51201040301	WHITLEY	INB0431_T1005	SPRING CREEK - UNNAMED TRIBUTARY	IMPAIRED BIOTIC COMMUNITIES
UPPER WABASH RIVER	51201040301	WHITLEY	INB0431_T1007	SCHUMAN DITCH	IMPAIRED BIOTIC COMMUNITIES
UPPER WABASH RIVER	51201040301	WHITLEY	INB0431_T1009	ELON MAYNARD DITCH	DISSOLVED OXYGEN
UPPER WABASH RIVER	51201040302	WHITLEY	INB0432_06	SPRING CREEK	E. COLI
UPPER WABASH RIVER	51201040302	WHITLEY	INB0432_06	SPRING CREEK	IMPAIRED BIOTIC COMMUNITIES
UPPER WABASH RIVER	51201040302	WHITLEY	INB0432_07	SPRING CREEK	E. COLI
UPPER WABASH RIVER	51201040302	WHITLEY	INB0432_07	SPRING CREEK	IMPAIRED BIOTIC COMMUNITIES
UPPER WABASH RIVER	51201040302	WHITLEY	INB0432_T1007	KALER BRANCH	IMPAIRED BIOTIC COMMUNITIES
UPPER WABASH RIVER	51201040302	WHITLEY	INB0432_T1010	KING BRANCH	IMPAIRED BIOTIC COMMUNITIES
UPPER WABASH RIVER	51201040302	WHITLEY	INB0432_T1011	COMPTON DITCH	IMPAIRED BIOTIC COMMUNITIES
UPPER WABASH RIVER	51201040302	WHITLEY	INB0432_T1012	SCHOENAUER DITCH	IMPAIRED BIOTIC COMMUNITIES
UPPER WABASH RIVER	51201040302	WHITLEY	INB0432_T1013	CLEAR CREEK	E. COLI
UPPER WABASH RIVER	51201040302	WHITLEY	INB0432_T1013	CLEAR CREEK	IMPAIRED BIOTIC COMMUNITIES
UPPER WABASH RIVER	51201040303	WHITLEY	INB0433_03	SUGAR CREEK	IMPAIRED BIOTIC COMMUNITIES
UPPER WABASH RIVER	51201040303	WHITLEY	INB0433_04	SUGAR CREEK	E. COLI
UPPER WABASH RIVER	51201040303	WHITLEY	INB0433_T1011	HUFFMAN BRANCH	E. COLI
UPPER WABASH RIVER	51201040303	WHITLEY	INB0433_T1011	HUFFMAN BRANCH	IMPAIRED BIOTIC COMMUNITIES
UPPER WABASH RIVER	51201040303	WHITLEY	INB0433_T1012	GABLE DITCH	E. COLI
UPPER WABASH RIVER	51201040303	WHITLEY	INB0433_T1013	SUGAR CREEK - UNNAMED TRIBUTARY	E. COLI
UPPER WABASH RIVER	51201040303	WHITLEY	INB0433_T1014	SUGAR CREEK - UNNAMED TRIBUTARY	IMPAIRED BIOTIC COMMUNITIES

BASIN	HYDROLOGIC UNIT CODE	COUNTY	ASSESSMENT UNIT ID	ASSESSMENT UNIT NAME	CAUSE OF IMPAIRMENT
UPPER WABASH RIVER	51201040303	WHITLEY	INB0433_T1014	SUGAR CREEK - UNNAMED TRIBUTARY	E. COLI
UPPER WABASH RIVER	51201040304	WHITLEY	INB0434_04	EEL RIVER	IMPAIRED BIOTIC COMMUNITIES
UPPER WABASH RIVER	51201040304	WHITLEY	INB0434_04	EEL RIVER	PCBS (FISH TISSUE)
UPPER WABASH RIVER	51201040304	WHITLEY	INB0434_05	EEL RIVER	PCBS (FISH TISSUE)
UPPER WABASH RIVER	51201040304	WHITLEY	INB0434_06	EEL RIVER	PCBS (FISH TISSUE)
UPPER WABASH RIVER	51201040304	WHITLEY	INB0434_T1008	COUNTY FARM DITCH	IMPAIRED BIOTIC COMMUNITIES
UPPER WABASH RIVER	51201040304	WHITLEY	INB0434_T1009	EEL RIVER - UNNAMED TRIBUTARY	IMPAIRED BIOTIC COMMUNITIES
UPPER WABASH RIVER	51201040304	WHITLEY	INB0434_T1011	STONY CREEK	E. COLI
UPPER WABASH RIVER	51201040304	WHITLEY	INB0434_T1011	STONY CREEK	IMPAIRED BIOTIC COMMUNITIES
UPPER WABASH RIVER	51201040304	WHITLEY	INB0434_T1012	EEL RIVER-UNNAMED TRIBUTARY	E. COLI
UPPER WABASH RIVER	51201040401	WHITLEY	INB0441_01	EEL RIVER	E. COLI
UPPER WABASH RIVER	51201040401	WHITLEY	INB0441_01	EEL RIVER	PCBS (FISH TISSUE)
UPPER WABASH RIVER	51201040402	KOSCIUSKO	INB0442_01	EEL RIVER	PCBS (FISH TISSUE)
UPPER WABASH RIVER	51201040403	KOSCIUSKO	INB0443_01	EEL RIVER	PCBS (FISH TISSUE)
UPPER WABASH RIVER	51201040403	WHITLEY	INB0443_T1011	WHEELER CREEK	E. COLI
UPPER WABASH RIVER	51201040403	WHITLEY	INB0443_T1011	WHEELER CREEK	IMPAIRED BIOTIC COMMUNITIES
UPPER WABASH RIVER	51201040404	WABASH	INB0444_01	EEL RIVER	PCBS (FISH TISSUE)
UPPER WABASH RIVER	51201040407	WABASH	INB0447_01	EEL RIVER	E. COLI
UPPER WABASH RIVER	51201040407	WABASH	INB0447_01	EEL RIVER	PCBS (FISH TISSUE)
UPPER WABASH RIVER	51201040407	WABASH	INB0447_02	EEL RIVER	E. COLI
UPPER WABASH RIVER	51201040407	WABASH	INB0447_02	EEL RIVER	IMPAIRED BIOTIC COMMUNITIES
UPPER WABASH RIVER	51201040407	WABASH	INB0447_02	EEL RIVER	PCBS (FISH TISSUE)
UPPER WABASH RIVER	51201040407	KOSCIUSKO	INB0447_T1001	SWANK CREEK	E. COLI
UPPER WABASH RIVER	51201040407	KOSCIUSKO	INB0447_T1002	SWANK CREEK - UNNAMED TRIBUTARY	E. COLI
UPPER WABASH RIVER	51201040501	WABASH	INB0451_02	SILVER CREEK	E. COLI
UPPER WABASH RIVER	51201040501	WABASH	INB0451_T1003	SILVER CREEK - UNNAMED TRIBUTARY	E. COLI

BASIN	HYDROLOGIC UNIT CODE	COUNTY	ASSESSMENT UNIT ID	ASSESSMENT UNIT NAME	CAUSE OF IMPAIRMENT
UPPER WABASH RIVER	51201040501	WABASH	INB0451_T1004	SILVER CREEK - UNNAMED TRIBUTARY	E. COLI
UPPER WABASH RIVER	51201040501	MIAMI	INB0451_T1005	SILVER CREEK - UNNAMED TRIBUTARY	E. COLI
UPPER WABASH RIVER	51201040501	WABASH	INB0451_T1006	NORDMAN DITCH	E. COLI
UPPER WABASH RIVER	51201040502	WABASH	INB0452_01	EEL RIVER	E. COLI
UPPER WABASH RIVER	51201040502	WABASH	INB0452_01	EEL RIVER	PCBS (FISH TISSUE)
UPPER WABASH RIVER	51201040503	WABASH	INB0453_01	BEARGRASS CREEK	E. COLI
UPPER WABASH RIVER	51201040503	WABASH	INB0453_02	BEARGRASS CREEK	E. COLI
UPPER WABASH RIVER	51201040505	WABASH	INB0455_02	SQUIRREL CREEK	E. COLI
UPPER WABASH RIVER	51201040505	MIAMI	INB0455_T1002	SQUIRREL CREEK - UNNAMED TRIBUTARY	E. COLI
UPPER WABASH RIVER	51201040505	MIAMI	INB0455_T1003	SQUIRREL CREEK - UNNAMED TRIBUTARY	E. COLI
UPPER WABASH RIVER	51201040506	MIAMI	INB0458_01	PAW PAW CREEK	E. COLI
UPPER WABASH RIVER	51201040506	MIAMI	INB0458_02	PAW PAW CREEK	E. COLI
UPPER WABASH RIVER	51201040509	WABASH	INB0459_01	EEL RIVER	E. COLI
UPPER WABASH RIVER	51201040509	WABASH	INB0459_01	EEL RIVER	PCBS (FISH TISSUE)
UPPER WABASH RIVER	51201040509	WABASH	INB0459_02	EEL RIVER	E. COLI
UPPER WABASH RIVER	51201040509	WABASH	INB0459_02	EEL RIVER	PCBS (FISH TISSUE)
UPPER WABASH RIVER	51201040509	MIAMI	INB0459_03	EEL RIVER	PCBS (FISH TISSUE)
UPPER WABASH RIVER	51201040509	MIAMI	INB0459_03	EEL RIVER	E. COLI
UPPER WABASH RIVER	51201040601	MIAMI	INB0461_01	EEL RIVER	PCBS (FISH TISSUE)
UPPER WABASH RIVER	51201040601	MIAMI	INB0461_T1005	FLOWERS CREEK	DISSOLVED OXYGEN
UPPER WABASH RIVER	51201040601	MIAMI	INB0461_T1005	FLOWERS CREEK	IMPAIRED BIOTIC COMMUNITIES
UPPER WABASH RIVER	51201040601	MIAMI	INB0461_T1005	FLOWERS CREEK	NUTRIENTS
UPPER WABASH RIVER	51201040603	MIAMI	INB0463_01	EEL RIVER	PCBS (FISH TISSUE)
UPPER WABASH RIVER	51201040603	MIAMI	INB0463_01	EEL RIVER	E. COLI
UPPER WABASH RIVER	51201040603	MIAMI	INB0463_02	EEL RIVER	E. COLI
UPPER WABASH RIVER	51201040603	MIAMI	INB0463_02	EEL RIVER	PCBS (FISH TISSUE)

BASIN	HYDROLOGIC UNIT CODE	COUNTY	ASSESSMENT UNIT ID	ASSESSMENT UNIT NAME	CAUSE OF IMPAIRMENT
UPPER WABASH RIVER	51201040603	MIAMI	INB0463_T1001	WASHONIS CREEK	E. COLI
UPPER WABASH RIVER	51201040603	MIAMI	INB0463_T1002	EEL RIVER - UNNAMED TRIBUTARY	E. COLI
UPPER WABASH RIVER	51201040603	MIAMI	INB0463_T1003	EEL RIVER - UNNAMED TRIBUTARY	E. COLI
UPPER WABASH RIVER	51201040701	CASS	INB0471_01	TWELVE MILE CREEK, EAST BRANCH	E. COLI
UPPER WABASH RIVER	51201040704	CASS	INB0474_02	EEL RIVER	PCBS (FISH TISSUE)
UPPER WABASH RIVER	51201040704	MIAMI	INB0474_T1008	EEL RIVER - UNNAMED TRIBUTARY	IMPAIRED BIOTIC COMMUNITIES
UPPER WABASH RIVER	51201040705	CASS	INB0475_01	EEL RIVER	PCBS (FISH TISSUE)
UPPER WABASH RIVER	51201040705	CASS	INB0475_01	EEL RIVER	FREE CYANIDE
UPPER WABASH RIVER	51201040705	CASS	INB0475_01	EEL RIVER	E. COLI
UPPER WABASH RIVER	51201040705	CASS	INB0475_02	EEL RIVER	PCBS (FISH TISSUE)
UPPER WABASH RIVER	51201040705	CASS	INB0475_T1001	MUD BRANCH	E. COLI
UPPER WABASH RIVER	51201040705	CASS	INB0475_T1002	EEL RIVER - UNNAMED TRIBUTARY	E. COLI
UPPER WABASH RIVER	51201040705	CASS	INB0475_T1003	SPRING CREEK	E. COLI
UPPER WABASH RIVER	5120104020020	WHITLEY	INB04P1032_00	BLUE LAKE	PHOSPHORUS
UPPER WABASH RIVER	5120104020030	WHITLEY	INB04P1033_00	LITTLE CEDAR LAKE	PHOSPHORUS
UPPER WABASH RIVER	5120104020030	WHITLEY	INB04P1035_00	SHRINER LAKE	IMPAIRED BIOTIC COMMUNITIES
UPPER WABASH RIVER	5120104030040	WHITLEY	INB04P1037_00	LARWILL LAKE	PHOSPHORUS
UPPER WABASH RIVER	5120104050020	KOSCIUSKO	INB04P1040_00	NORTH LITTLE LAKE	PHOSPHORUS
UPPER WABASH RIVER	5120104050020	KOSCIUSKO	INB04P1050_00	SILVER LAKE	PHOSPHORUS
UPPER WABASH RIVER	51201050103	CASS	INB0513_T1002	GALBREATH DITCH	IMPAIRED BIOTIC COMMUNITIES
UPPER WABASH RIVER	51201050104	CASS	INB0514_02	WABASH RIVER	PCBS (FISH TISSUE)
UPPER WABASH RIVER	51201050104	CASS	INB0514_T1007	GOOSE CREEK	E. COLI
UPPER WABASH RIVER	51201050104	CASS	INB0514_T1008	WABASH RIVER - UNNAMED TRIBUTARY	E. COLI
UPPER WABASH RIVER	51201050104	CASS	INB0514_T1009	WABASH RIVER - UNNAMED TRIBUTARY	E. COLI
UPPER WABASH RIVER	51201050104	CASS	INB0514_T1010	WABASH RIVER - UNNAMED TRIBUTARY	E. COLI
UPPER WABASH RIVER	51201050104	CASS	INB0514_T1011	WABASH RIVER - UNNAMED TRIBUTARY	E. COLI

BASIN	HYDROLOGIC UNIT CODE	COUNTY	ASSESSMENT UNIT ID	ASSESSMENT UNIT NAME	CAUSE OF IMPAIRMENT
UPPER WABASH RIVER	51201050104	CASS	INB0514_T1012	WABASH RIVER - UNNAMED TRIBUTARY	E. COLI
UPPER WABASH RIVER	51201050104	CASS	INB0514_T1013	WABASH RIVER - UNNAMED TRIBUTARY	E. COLI
UPPER WABASH RIVER	51201050104	CASS	INB0514_T1014	WABASH RIVER - UNNAMED TRIBUTARY	E. COLI
UPPER WABASH RIVER	51201050104	CASS	INB0514_T1015	GRANTS RUN	E. COLI
UPPER WABASH RIVER	51201050205	CARROLL	INB0525_01	ROCK CREEK	E. COLI
UPPER WABASH RIVER	51201050205	CARROLL	INB0525_T1004	ROCK CREEK - UNNAMED TRIBUTARY	E. COLI
UPPER WABASH RIVER	51201050206	CARROLL	INB0526_01	WABASH RIVER	PCBS (FISH TISSUE)
UPPER WABASH RIVER	51201050303	CARROLL	INB0533_01	WABASH RIVER	PCBS (FISH TISSUE)
UPPER WABASH RIVER	51201050303	CARROLL	INB0533_T1002	PLEASANT RUN	E. COLI
UPPER WABASH RIVER	51201050303	CARROLL	INB0533_T1003	TANNERY BRANCH	E. COLI
UPPER WABASH RIVER	51201050401	HOWARD	INB0541_01	DEER CREEK	NUTRIENTS
UPPER WABASH RIVER	51201050401	HOWARD	INB0541_01	DEER CREEK	E. COLI
UPPER WABASH RIVER	51201050401	HOWARD	INB0541_01	DEER CREEK	IMPAIRED BIOTIC COMMUNITIES
UPPER WABASH RIVER	51201050501	HOWARD	INB0551_01	LITTLE DEER CREEK	NUTRIENTS
UPPER WABASH RIVER	51201050501	HOWARD	INB0551_01	LITTLE DEER CREEK	E. COLI
UPPER WABASH RIVER	51201050501	HOWARD	INB0551_01	LITTLE DEER CREEK	IMPAIRED BIOTIC COMMUNITIES
UPPER WABASH RIVER	51201050503	CARROLL	INB0553_01	LITTLE DEER CREEK	E. COLI
UPPER WABASH RIVER	51201050504	CARROLL	INB0554_01	PAINT CREEK	E. COLI
UPPER WABASH RIVER	51201050504	CARROLL	INB0554_T1001	PRICE PLANK DITCH	E. COLI
UPPER WABASH RIVER	51201050504	CARROLL	INB0554_T1002	COHEE DITCH	E. COLI
UPPER WABASH RIVER	51201050506	CARROLL	INB0556_01	BACHELOR RUN	E. COLI
UPPER WABASH RIVER	51201050506	CARROLL	INB0556_T1001	KUNS DITCH	E. COLI
UPPER WABASH RIVER	51201050506	CARROLL	INB0556_T1002	SHIRAR DITCH	E. COLI
UPPER WABASH RIVER	51201050506	CARROLL	INB0556_T1003	BACHELOR RUN - UNNAMED TRIBUTARY	E. COLI
UPPER WABASH RIVER	51201050507	CASS	INB0557_01	DEER CREEK	E. COLI
UPPER WABASH RIVER	51201050507	CARROLL	INB0557_03	DEER CREEK	E. COLI

BASIN	HYDROLOGIC UNIT CODE	COUNTY	ASSESSMENT UNIT ID	ASSESSMENT UNIT NAME	CAUSE OF IMPAIRMENT
UPPER WABASH RIVER	51201050507	CARROLL	INB0557_03	DEER CREEK	PCBS (FISH TISSUE)
UPPER WABASH RIVER	51201050507	CARROLL	INB0557_T1005	DEER CREEK - UNNAMED TRIBUTARY	E. COLI
UPPER WABASH RIVER	51201050508	CARROLL	INB0558_01	DEER CREEK	E. COLI
UPPER WABASH RIVER	51201050508	CARROLL	INB0558_01	DEER CREEK	PCBS (FISH TISSUE)
UPPER WABASH RIVER	51201050508	CARROLL	INB0558_02	DEER CREEK	PCBS (FISH TISSUE)
UPPER WABASH RIVER	5120105050080	CARROLL	INB0558_T1008	DEER CREEK (AT CAMDEN)	E. COLI
UPPER WABASH RIVER	51201050601	CARROLL	INB0561_01	SUGAR CREEK	E. COLI
UPPER WABASH RIVER	51201050601	TIPPECANOE	INB0561_02	SUGAR CREEK	E. COLI
UPPER WABASH RIVER	51201050601	CARROLL	INB0561_T1001	SUGAR CREEK, BRANCH ONE	E. COLI
UPPER WABASH RIVER	51201050601	CARROLL	INB0561_T1002	HUGHES DITCH	E. COLI
UPPER WABASH RIVER	51201050601	CARROLL	INB0561_T1003	LITTLE SUGAR CREEK	E. COLI
UPPER WABASH RIVER	51201050601	TIPPECANOE	INB0561_T1004	SUGAR CREEK - UNNAMED TRIBUTARY	E. COLI
UPPER WABASH RIVER	51201050602	TIPPECANOE	INB0562_01	WABASH RIVER	PCBS (FISH TISSUE)
UPPER WABASH RIVER	51201050603	TIPPECANOE	INB0563_01	WABASH RIVER	IMPAIRED BIOTIC COMMUNITIES
UPPER WABASH RIVER	51201050603	TIPPECANOE	INB0563_01	WABASH RIVER	PCBS (FISH TISSUE)
UPPER WABASH RIVER	51201050603	CARROLL	INB0563_T1001	BUCK CREEK DITCH	IMPAIRED BIOTIC COMMUNITIES
UPPER WABASH RIVER	51201050603	CARROLL	INB0563_T1001	BUCK CREEK DITCH	E. COLI
UPPER WABASH RIVER	51201050603	TIPPECANOE	INB0563_T1002	BUCK CREEK	IMPAIRED BIOTIC COMMUNITIES
UPPER WABASH RIVER	51201050603	TIPPECANOE	INB0563_T1002	BUCK CREEK	E. COLI
UPPER WABASH RIVER	51201050603	TIPPECANOE	INB0563_T1003	BUCK CREEK - UNNAMED TRIBUTARY	E. COLI
UPPER WABASH RIVER	51201050603	TIPPECANOE	INB0563_T1003	BUCK CREEK - UNNAMED TRIBUTARY	IMPAIRED BIOTIC COMMUNITIES
UPPER WABASH RIVER	51201060103	NOBLE	INB0613_03	TIPPECANOE RIVER	NUTRIENTS
UPPER WABASH RIVER	51201060103	NOBLE	INB0613_03	TIPPECANOE RIVER	E. COLI
UPPER WABASH RIVER	51201060103	NOBLE	INB0613_03	TIPPECANOE RIVER	DISSOLVED OXYGEN
UPPER WABASH RIVER	51201060104	KOSCIUSKO	INB0614_01	GRASSY CREEK	IMPAIRED BIOTIC COMMUNITIES
UPPER WABASH RIVER	51201060105	WHITLEY	INB0615_T1001	GAFF DITCH	E. COLI

BASIN	HYDROLOGIC UNIT CODE	COUNTY	ASSESSMENT UNIT ID	ASSESSMENT UNIT NAME	CAUSE OF IMPAIRMENT
UPPER WABASH RIVER	51201060105	WHITLEY	INB0615_T1001	GAFF DITCH	IMPAIRED BIOTIC COMMUNITIES
UPPER WABASH RIVER	51201060202	KOSCIUSKO	INB0622_01	DEEDS CREEK	E. COLI
UPPER WABASH RIVER	51201060205	KOSCIUSKO	INB0625_01	TIPPECANOE RIVER	PCBS (FISH TISSUE)
UPPER WABASH RIVER	51201060205	KOSCIUSKO	INB0625_02	TIPPECANOE RIVER	PCBS (FISH TISSUE)
UPPER WABASH RIVER	51201060301	KOSCIUSKO	INB0631_T1001	SLOAN DITCH	E. COLI
UPPER WABASH RIVER	51201060302	KOSCIUSKO	INB0632_01	TIPPECANOE RIVER	E. COLI
UPPER WABASH RIVER	51201060302	KOSCIUSKO	INB0632_01	TIPPECANOE RIVER	PCBS (FISH TISSUE)
UPPER WABASH RIVER	51201060305	MARSHALL	INB0635_01	TIPPECANOE RIVER	E. COLI
UPPER WABASH RIVER	51201060305	MARSHALL	INB0635_01	TIPPECANOE RIVER	PCBS (FISH TISSUE)
UPPER WABASH RIVER	51201060305	MARSHALL	INB0635_02	TIPPECANOE RIVER	PCBS (FISH TISSUE)
UPPER WABASH RIVER	51201060305	KOSCIUSKO	INB0635_T1003	EASTERDAY DITCH	E. COLI
UPPER WABASH RIVER	51201060401	MARSHALL	INB0641_01	TIPPECANOE RIVER	PCBS (FISH TISSUE)
UPPER WABASH RIVER	51201060402	MARSHALL	INB0642_01	OUTLET CREEK	E. COLI
UPPER WABASH RIVER	51201060402	MARSHALL	INB0642_T1004	DEER CREEK	E. COLI
UPPER WABASH RIVER	5120106040030	MARSHALL	INB0643_T1006	OUTLET CREEK-UNNAMED TRIBUTARY	E. COLI
UPPER WABASH RIVER	51201060405	MARSHALL	INB0645_01	TIPPECANOE RIVER	E. COLI
UPPER WABASH RIVER	51201060405	MARSHALL	INB0645_01	TIPPECANOE RIVER	PCBS (FISH TISSUE)
UPPER WABASH RIVER	51201060405	MARSHALL	INB0645_T1002	CRAUDER DITCH	PCBS (FISH TISSUE)
UPPER WABASH RIVER	51201060405	MARSHALL	INB0645_T1002	CRAUDER DITCH	E. COLI
UPPER WABASH RIVER	51201060406	FULTON	INB0646_01	TIPPECANOE RIVER	PCBS (FISH TISSUE)
UPPER WABASH RIVER	51201060409	FULTON	INB0649_01	TIPPECANOE RIVER	PCBS (FISH TISSUE)
UPPER WABASH RIVER	51201060409	FULTON	INB0649_01	TIPPECANOE RIVER	E. COLI
UPPER WABASH RIVER	51201060501	FULTON	INB0651_T1001	ROBBINS DITCH	E. COLI
UPPER WABASH RIVER	51201060501	FULTON	INB0651_T1001	ROBBINS DITCH	IMPAIRED BIOTIC COMMUNITIES
UPPER WABASH RIVER	51201060502	FULTON	INB0652_02	MILL CREEK	IMPAIRED BIOTIC COMMUNITIES
UPPER WABASH RIVER	51201060503	FULTON	INB0653_T1004	SMITH DITCH	IMPAIRED BIOTIC COMMUNITIES

BASIN	HYDROLOGIC UNIT CODE	COUNTY	ASSESSMENT UNIT ID	ASSESSMENT UNIT NAME	CAUSE OF IMPAIRMENT
UPPER WABASH RIVER	51201060504	FULTON	INB0654_01	MUD CREEK	IMPAIRED BIOTIC COMMUNITIES
UPPER WABASH RIVER	51201060504	FULTON	INB0654_T1001	NEFF DITCH	IMPAIRED BIOTIC COMMUNITIES
UPPER WABASH RIVER	51201060504	FULTON	INB0654_T1001A	NEFF DITCH- UNNAMED TRIBUTARY	IMPAIRED BIOTIC COMMUNITIES
UPPER WABASH RIVER	51201060504	FULTON	INB0654_T1002	BAKER DITCH	IMPAIRED BIOTIC COMMUNITIES
UPPER WABASH RIVER	51201060504	FULTON	INB0654_T1003	WALTERS DITCH	IMPAIRED BIOTIC COMMUNITIES
UPPER WABASH RIVER	51201060505	FULTON	INB0655_01	GRUBE DITCH	E. COLI
UPPER WABASH RIVER	51201060505	FULTON	INB0655_02	WILSON DITCH	E. COLI
UPPER WABASH RIVER	51201060505	FULTON	INB0655_T1001	STEINKE DITCH	E. COLI
UPPER WABASH RIVER	51201060505	FULTON	INB0655_T1002	ARM NO 2	E. COLI
UPPER WABASH RIVER	51201060505	FULTON	INB0655_T1004	KERSEY DITCH	E. COLI
UPPER WABASH RIVER	51201060506	FULTON	INB0656_01	COLLINS DITCH	E. COLI
UPPER WABASH RIVER	51201060507	FULTON	INB0657_02	MUD CREEK - CESSNA DITCH	E. COLI
UPPER WABASH RIVER	51201060507	FULTON	INB0657_T1013	TILDEN DITCH	IMPAIRED BIOTIC COMMUNITIES
UPPER WABASH RIVER	51201060509	FULTON	INB0659_01	TIPPECANOE RIVER	E. COLI
UPPER WABASH RIVER	51201060509	FULTON	INB0659_02	TIPPECANOE RIVER	PCBS (FISH TISSUE)
UPPER WABASH RIVER	51201060509	FULTON	INB0659_02	TIPPECANOE RIVER	E. COLI
UPPER WABASH RIVER	51201060509	FULTON	INB0659_T1001	MCMAHAN DITCH	E. COLI
UPPER WABASH RIVER	51201060509	FULTON	INB0659_T1002	BLAIR DITCH	E. COLI
UPPER WABASH RIVER	51201060601	FULTON	INB0661_01	WILSON DITCH	E. COLI
UPPER WABASH RIVER	51201060601	FULTON	INB0661_T1004	COLLINS DITCH	E. COLI
UPPER WABASH RIVER	51201060602	STARKE	INB0662_01	HOUSE DITCH	DISSOLVED OXYGEN
UPPER WABASH RIVER	51201060602	STARKE	INB0662_01	HOUSE DITCH	E. COLI
UPPER WABASH RIVER	51201060602	STARKE	INB0662_01	HOUSE DITCH	IMPAIRED BIOTIC COMMUNITIES
UPPER WABASH RIVER	51201060602	STARKE	INB0662_T1001	MCGAFFEY BRANCH	IMPAIRED BIOTIC COMMUNITIES
UPPER WABASH RIVER	51201060602	STARKE	INB0662_T1002	CHAPMAN ARM	IMPAIRED BIOTIC COMMUNITIES
UPPER WABASH RIVER	51201060602	STARKE	INB0662_T1004	JAMES DITCH	IMPAIRED BIOTIC COMMUNITIES

BASIN	HYDROLOGIC UNIT CODE	COUNTY	ASSESSMENT UNIT ID	ASSESSMENT UNIT NAME	CAUSE OF IMPAIRMENT
UPPER WABASH RIVER	51201060603	FULTON	INB0663_01	TIPPECANOE RIVER	PCBS (FISH TISSUE)
UPPER WABASH RIVER	51201060603	FULTON	INB0663_01	TIPPECANOE RIVER	E. COLI
UPPER WABASH RIVER	51201060603	PULASKI	INB0663_02	TIPPECANOE RIVER	PCBS (FISH TISSUE)
UPPER WABASH RIVER	51201060604	PULASKI	INB0664_01	TIPPECANOE RIVER	PCBS (FISH TISSUE)
UPPER WABASH RIVER	51201060604	PULASKI	INB0664_01	TIPPECANOE RIVER	E. COLI
UPPER WABASH RIVER	51201060604	PULASKI	INB0664_T1001	SCHEUER DITCH	E. COLI
UPPER WABASH RIVER	51201060604	STARKE	INB0664_T1002	BARTEE DITCH	DISSOLVED OXYGEN
UPPER WABASH RIVER	51201060604	STARKE	INB0664_T1002	BARTEE DITCH	E. COLI
UPPER WABASH RIVER	51201060604	STARKE	INB0664_T1002	BARTEE DITCH	IMPAIRED BIOTIC COMMUNITIES
UPPER WABASH RIVER	51201060604	STARKE	INB0664_T1003	TAYLOR DITCH	E. COLI
UPPER WABASH RIVER	51201060606	PULASKI	INB0666_01	TIPPECANOE RIVER	PCBS (FISH TISSUE)
UPPER WABASH RIVER	51201060607	PULASKI	INB0667_01	MARSH DITCH	E. COLI
UPPER WABASH RIVER	51201060608	PULASKI	INB0668_01	TIPPECANOE RIVER	PCBS (FISH TISSUE)
UPPER WABASH RIVER	51201060608	PULASKI	INB0668_01	TIPPECANOE RIVER	E. COLI
UPPER WABASH RIVER	51201060608	PULASKI	INB0668_02	TIPPECANOE RIVER	E. COLI
UPPER WABASH RIVER	51201060608	PULASKI	INB0668_02	TIPPECANOE RIVER	PCBS (FISH TISSUE)
UPPER WABASH RIVER	51201060702	FULTON	INB0672_01	MILL CREEK	E. COLI
UPPER WABASH RIVER	51201060702	FULTON	INB0672_T1007	OLMSTEAD DITCH	E. COLI
UPPER WABASH RIVER	51201060702	FULTON	INB0672_T1009	CALLAHAN DITCH	E. COLI
UPPER WABASH RIVER	51201060704	PULASKI	INB0675_01	MILL CREEK	E. COLI
UPPER WABASH RIVER	51201060705	PULASKI	INB0675_T1005	MILL CREEK - UNNAMED TRIBUTARY	E. COLI
UPPER WABASH RIVER	51201060705	PULASKI	INB0675_T1006	GRAFFIS DITCH	E. COLI
UPPER WABASH RIVER	51201060705	PULASKI	INB0675_T1007	PRATHER DITCH	E. COLI
UPPER WABASH RIVER	51201060801	FULTON	INB0681_T1002	TRAVERS DITCH	E. COLI
UPPER WABASH RIVER	51201060801	FULTON	INB0681_T1002	TRAVERS DITCH	IMPAIRED BIOTIC COMMUNITIES
UPPER WABASH RIVER	51201060803	CASS	INB0683_01	LITTLE INDIAN CREEK	E. COLI

BASIN	HYDROLOGIC UNIT CODE	COUNTY	ASSESSMENT UNIT ID	ASSESSMENT UNIT NAME	CAUSE OF IMPAIRMENT
UPPER WABASH RIVER	51201060803	CASS	INB0683_01	LITTLE INDIAN CREEK	IMPAIRED BIOTIC COMMUNITIES
UPPER WABASH RIVER	51201060901	PULASKI	INB0691_01	AGNEW DITCH	E. COLI
UPPER WABASH RIVER	51201060901	PULASKI	INB0691_T1003	MOSS DITCH	E. COLI
UPPER WABASH RIVER	51201060901	PULASKI	INB0691_T1004	SMITH DITCH	E. COLI
UPPER WABASH RIVER	51201060902	PULASKI	INB0692_01	MUD CREEK	IMPAIRED BIOTIC COMMUNITIES
UPPER WABASH RIVER	51201060902	PULASKI	INB0692_T1004	HOFFMAN DITCH	IMPAIRED BIOTIC COMMUNITIES
UPPER WABASH RIVER	51201060903	PULASKI	INB0693_01	TIPPECANOE RIVER	PCBS (FISH TISSUE)
UPPER WABASH RIVER	51201060903	PULASKI	INB0693_02	TIPPECANOE RIVER	IMPAIRED BIOTIC COMMUNITIES
UPPER WABASH RIVER	51201060903	PULASKI	INB0693_02	TIPPECANOE RIVER	PCBS (FISH TISSUE)
UPPER WABASH RIVER	51201060903	PULASKI	INB0693_T1001	GISE DITCH	E. COLI
UPPER WABASH RIVER	51201060904	PULASKI	INB0694_01	TIPPECANOE RIVER	PCBS (FISH TISSUE)
UPPER WABASH RIVER	51201061001	STARKE	INB06A1_01	SCHOLTZ DITCH	E. COLI
UPPER WABASH RIVER	51201061001	STARKE	INB06A1_T1001	WEST ARM	E. COLI
UPPER WABASH RIVER	51201061001	PULASKI	INB06A1_T1002	SCHOLTZ DITCH - UNNAMED TRIBUTARY	E. COLI
UPPER WABASH RIVER	51201061001	PULASKI	INB06A1_T1003	ECKERT DITCH	E. COLI
UPPER WABASH RIVER	51201061001	PULASKI	INB06A1_T1004	SELMER DITCH	E. COLI
UPPER WABASH RIVER	51201061001	PULASKI	INB06A1_T1006	STROMBERG-TETZLOFF DITCH	E. COLI
UPPER WABASH RIVER	51201061001	PULASKI	INB06A1_T1007	MCCAULIFF DITCH	E. COLI
UPPER WABASH RIVER	51201061001	PULASKI	INB06A1_T1008	STEFFEL DITCH	IMPAIRED BIOTIC COMMUNITIES
UPPER WABASH RIVER	51201061001	PULASKI	INB06A1_T1008	STEFFEL DITCH	E. COLI
UPPER WABASH RIVER	51201061002	PULASKI	INB06A2_03	BIG MONON DITCH	E. COLI
UPPER WABASH RIVER	51201061002	STARKE	INB06A2_T1005	SHARP DITCH	E. COLI
UPPER WABASH RIVER	51201061002	PULASKI	INB06A2_T1006	BIG MONON DITCH - UNNAMED TRIBUTARY	E. COLI
UPPER WABASH RIVER	51201061002	PULASKI	INB06A2_T1007	BIG MONON DITCH - UNNAMED TRIBUTARY	E. COLI
UPPER WABASH RIVER	51201061002	PULASKI	INB06A2_T1009	EMMETT DITCH	E. COLI
UPPER WABASH RIVER	51201061002	PULASKI	INB06A2_T1010	DRESSLER DITCH	E. COLI

BASIN	HYDROLOGIC UNIT CODE	COUNTY	ASSESSMENT UNIT ID	ASSESSMENT UNIT NAME	CAUSE OF IMPAIRMENT
UPPER WABASH RIVER	51201061002	PULASKI	INB06A2_T1011	BIG MONON DITCH - UNNAMED TRIBUTARY	E. COLI
UPPER WABASH RIVER	51201061003	PULASKI	INB06A3_01	BIG MONON DITCH	E. COLI
UPPER WABASH RIVER	51201061003	PULASKI	INB06A3_T1001	THOMPSON DITCH	E. COLI
UPPER WABASH RIVER	51201061003	PULASKI	INB06A3_T1002	THOMPSON DITCH - UNNAMED TRIBUTARY	E. COLI
UPPER WABASH RIVER	51201061003	PULASKI	INB06A3_T1003	HUNTER BRANCH	E. COLI
UPPER WABASH RIVER	51201061003	PULASKI	INB06A3_T1004	THOMPSON DITCH - UNNAMED TRIBUTARY	E. COLI
UPPER WABASH RIVER	51201061003	STARKE	INB06A3_T1005	THOMPSON BRANCH	E. COLI
UPPER WABASH RIVER	51201061003	PULASKI	INB06A3_T1006	STELTER DITCH	E. COLI
UPPER WABASH RIVER	51201061003	PULASKI	INB06A3_T1007	KOEPKE DITCH	E. COLI
UPPER WABASH RIVER	51201061004	PULASKI	INB06A4_01	BIG MONON DITCH	E. COLI
UPPER WABASH RIVER	51201061004	PULASKI	INB06A4_T1001	LIZENRY DITCH	E. COLI
UPPER WABASH RIVER	51201061005	PULASKI	INB06A5_01	ANTRIM DITCH	E. COLI
UPPER WABASH RIVER	51201061005	PULASKI	INB06A5_T1001	ANTRIM DITCH - UNNAMED TRIBUTARY	E. COLI
UPPER WABASH RIVER	51201061005	JASPER	INB06A5_T1002	ANTRIM DITCH - UNNAMED TRIBUTARY	E. COLI
UPPER WABASH RIVER	51201061005	PULASKI	INB06A5_T1003	ANTRIM DITCH - UNNAMED TRIBUTARY	E. COLI
UPPER WABASH RIVER	51201061005	PULASKI	INB06A5_T1004	ANTHONY DITCH	E. COLI
UPPER WABASH RIVER	51201061005	PULASKI	INB06A5_T1005	MADAUS DITCH	E. COLI
UPPER WABASH RIVER	51201061005	PULASKI	INB06A5_T1006	COX DITCH	E. COLI
UPPER WABASH RIVER	51201061005	PULASKI	INB06A5_T1007	DUNKER DITCH	E. COLI
UPPER WABASH RIVER	51201061006	PULASKI	INB06A6_01	MOSLEY DITCH	E. COLI
UPPER WABASH RIVER	51201061006	PULASKI	INB06A6_T1001	HANSELL DITCH	E. COLI
UPPER WABASH RIVER	51201061006	PULASKI	INB06A6_T1002	MOSLEY BRANCH	E. COLI
UPPER WABASH RIVER	51201061007	PULASKI	INB06A7_01	BIG MONON DITCH	E. COLI
UPPER WABASH RIVER	51201061007	PULASKI	INB06A7_T1001	TIEDE DITCH	E. COLI
UPPER WABASH RIVER	51201061007	PULASKI	INB06A7_T1002	BIG MONON DITCH - UNNAMED TRIBUTARY	E. COLI
UPPER WABASH RIVER	51201061007	PULASKI	INB06A7_T1003	STEIN DITCH	E. COLI

BASIN	HYDROLOGIC UNIT CODE	COUNTY	ASSESSMENT UNIT ID	ASSESSMENT UNIT NAME	CAUSE OF IMPAIRMENT
UPPER WABASH RIVER	51201061007	PULASKI	INB06A7_T1004	MALCHOW DITCH	E. COLI
UPPER WABASH RIVER	51201061007	PULASKI	INB06A7_T1005	HUBBELL DITCH	E. COLI
UPPER WABASH RIVER	51201061007	PULASKI	INB06A7_T1007	BIG MONON DITCH - UNNAMED TRIBUTARY	E. COLI
UPPER WABASH RIVER	51201061008	WHITE	INB06A9_01	BIG MONON DITCH	E. COLI
UPPER WABASH RIVER	51201061008	WHITE	INB06A9_01	BIG MONON DITCH	IMPAIRED BIOTIC COMMUNITIES
UPPER WABASH RIVER	51201061008	PULASKI	INB06A9_T1001	BIG MONON DITCH - UNNAMED TRIBUTARY	E. COLI
UPPER WABASH RIVER	51201061008	PULASKI	INB06A9_T1001	BIG MONON DITCH - UNNAMED TRIBUTARY	IMPAIRED BIOTIC COMMUNITIES
UPPER WABASH RIVER	51201061008	PULASKI	INB06A9_T1002	BIG MONON DITCH - UNNAMED TRIBUTARY	IMPAIRED BIOTIC COMMUNITIES
UPPER WABASH RIVER	51201061008	PULASKI	INB06A9_T1002	BIG MONON DITCH - UNNAMED TRIBUTARY	E. COLI
UPPER WABASH RIVER	51201061008	PULASKI	INB06A9_T1003	BIG MONON DITCH - UNNAMED TRIBUTARY	E. COLI
UPPER WABASH RIVER	51201061008	PULASKI	INB06A9_T1003	BIG MONON DITCH - UNNAMED TRIBUTARY	IMPAIRED BIOTIC COMMUNITIES
UPPER WABASH RIVER	51201061101	WHITE	INB06B1_01	MCKILLIP DITCH	DISSOLVED OXYGEN
UPPER WABASH RIVER	51201061101	WHITE	INB06B1_01	MCKILLIP DITCH	E. COLI
UPPER WABASH RIVER	51201061101	WHITE	INB06B1_01	MCKILLIP DITCH	IMPAIRED BIOTIC COMMUNITIES
UPPER WABASH RIVER	51201061101	WHITE	INB06B1_01	MCKILLIP DITCH	NUTRIENTS
UPPER WABASH RIVER	51201061201	PULASKI	INB06C1_01	TIPPECANOE RIVER	PCBS (FISH TISSUE)
UPPER WABASH RIVER	51201061201	PULASKI	INB06C1_T1001	SWINGLE DITCH	E. COLI
UPPER WABASH RIVER	51201061201	WHITE	INB06C1_T1002	WELTZIN DITCH	IMPAIRED BIOTIC COMMUNITIES
UPPER WABASH RIVER	51201061201	WHITE	INB06C1_T1003	ACKERMAN-HEADLEE DITCH	IMPAIRED BIOTIC COMMUNITIES
UPPER WABASH RIVER	51201061202	WHITE	INB06C2_01	TIPPECANOE RIVER	PCBS (FISH TISSUE)
UPPER WABASH RIVER	51201061202	WHITE	INB06C2_T1001	HARP DITCH	E. COLI
UPPER WABASH RIVER	51201061202	PULASKI	INB06C2_T1002	HARP DITCH - UNNAMED TRIBUTARY	E. COLI
UPPER WABASH RIVER	51201061202	WHITE	INB06C2_T1003	TIPPECANOE RIVER - UNNAMED TRIBUARY	E. COLI
UPPER WABASH RIVER	51201061202	WHITE	INB06C2_T1004	TIPPECANOE RIVER - UNNAMED TRIBUARY	E. COLI
UPPER WABASH RIVER	51201061207	WHITE	INB06C7_01	HONEY CREEK	IMPAIRED BIOTIC COMMUNITIES
UPPER WABASH RIVER	51201061207	WHITE	INB06C7_01	HONEY CREEK	TOTAL MERCURY (FISH TISSUE)

BASIN	HYDROLOGIC UNIT CODE	COUNTY	ASSESSMENT UNIT ID	ASSESSMENT UNIT NAME	CAUSE OF IMPAIRMENT
UPPER WABASH RIVER	51201061208	WHITE	INB06C8_01	TIPPECANOE RIVER	NUTRIENTS
UPPER WABASH RIVER	51201061208	WHITE	INB06C8_01	TIPPECANOE RIVER	PCBS (FISH TISSUE)
UPPER WABASH RIVER	51201061301	WHITE	INB06D1_02	PIKE CREEK	PCBS (FISH TISSUE)
UPPER WABASH RIVER	51201061301	WHITE	INB06D1_T1009	HOUSTON DITCH	PCBS (FISH TISSUE)
UPPER WABASH RIVER	51201061301	WHITE	INB06D1_T1010	PIKE CREEK - UNNAMED TRIBUTARY	PCBS (FISH TISSUE)
UPPER WABASH RIVER	51201061301	WHITE	INB06D1_T1011	SUITS DITCH	PCBS (FISH TISSUE)
UPPER WABASH RIVER	51201061304	WHITE	INB06D4_01	TIPPECANOE RIVER	PCBS (FISH TISSUE)
UPPER WABASH RIVER	51201061305	WHITE	INB06D5_01	BIG CREEK	E. COLI
UPPER WABASH RIVER	51201061305	WHITE	INB06D6_01	SPRING CREEK	E. COLI
UPPER WABASH RIVER	51201061306	WHITE	INB06D6_T1001	EMERGE DITCH	E. COLI
UPPER WABASH RIVER	51201061306	WHITE	INB06D6_T1001A	EMERGE DITCH - UNNAMED TRIBUTARY	E. COLI
UPPER WABASH RIVER	51201061307	WHITE	INB06D7_T1001	MYERS DITCH	DISSOLVED OXYGEN
UPPER WABASH RIVER	51201061307	WHITE	INB06D7_T1001	MYERS DITCH	IMPAIRED BIOTIC COMMUNITIES
UPPER WABASH RIVER	51201061309	TIPPECANOE	INB06D9_01	TIPPECANOE RIVER	PCBS (FISH TISSUE)
UPPER WABASH RIVER	5120106010010	WHITLEY	INB06P1001_00	CROOKED LAKE	IMPAIRED BIOTIC COMMUNITIES
UPPER WABASH RIVER	5120106010080	KOSCIUSKO	INB06P1002_00	TIPPECANOE LAKE	PCBS (FISH TISSUE)
UPPER WABASH RIVER	5120106010080	KOSCIUSKO	INB06P1002_00	TIPPECANOE LAKE	IMPAIRED BIOTIC COMMUNITIES
UPPER WABASH RIVER	5120106020040	KOSCIUSKO	INB06P1005_00	PIKE LAKE	PCBS (FISH TISSUE)
UPPER WABASH RIVER	5120106020040	KOSCIUSKO	INB06P1005_00	PIKE LAKE	PHOSPHORUS
UPPER WABASH RIVER	5120106020060	KOSCIUSKO	INB06P1007_00	WINONA LAKE	PCBS (FISH TISSUE)
UPPER WABASH RIVER	5120106020080	KOSCIUSKO	INB06P1008_00	CENTER LAKE	PHOSPHORUS
UPPER WABASH RIVER	5120106050020	FULTON	INB06P1016_00	LAKE MANITOU	PHOSPHORUS
UPPER WABASH RIVER	5120106060010	MARSHALL	INB06P1019_00	MAXINKUCKEE, LAKE	PCBS (FISH TISSUE)
UPPER WABASH RIVER	5120106060010	MARSHALL	INB06P1019_00	MAXINKUCKEE, LAKE	TOTAL MERCURY (FISH TISSUE)
UPPER WABASH RIVER	5120106120110	WHITE	INB06P1033_00	LAKE SHAFER	E. COLI
UPPER WABASH RIVER	5120106010070	KOSCIUSKO	INB06P1035_00	LITTLE BARBEE LAKE	TOTAL MERCURY (FISH TISSUE)

BASIN	HYDROLOGIC UNIT CODE	COUNTY	ASSESSMENT UNIT ID	ASSESSMENT UNIT NAME	CAUSE OF IMPAIRMENT
UPPER WABASH RIVER	5120106010040	KOSCIUSKO	INB06P1046_00	THE BACKWATERS	PHOSPHORUS
UPPER WABASH RIVER	5120106010030	NOBLE	INB06P1048_00	BAUGHER LAKE	PHOSPHORUS
UPPER WABASH RIVER	5120106010010	NOBLE	INB06P1049_00	BIG LAKE	PHOSPHORUS
UPPER WABASH RIVER	5120106010070	KOSCIUSKO	INB06P1050_00	BIG BARBEE LAKE	PHOSPHORUS
UPPER WABASH RIVER	5120106010020	WHITLEY	INB06P1053_00	GOOSE LAKE	PHOSPHORUS
UPPER WABASH RIVER	5120106010080	KOSCIUSKO	INB06P1056_00	JAMES LAKE	IMPAIRED BIOTIC COMMUNITIES
UPPER WABASH RIVER	5120106010010	WHITLEY	INB06P1059_00	LITTLE CROOKED LAKE	PHOSPHORUS
UPPER WABASH RIVER	5120106010020	WHITLEY	INB06P1060_00	LOON LAKE	PHOSPHORUS
UPPER WABASH RIVER	5120106010080	KOSCIUSKO	INB06P1063_00	OSWEGO LAKE	IMPAIRED BIOTIC COMMUNITIES
UPPER WABASH RIVER	5120106010070	KOSCIUSKO	INB06P1067_00	SECHRIST LAKE	IMPAIRED BIOTIC COMMUNITIES
UPPER WABASH RIVER	5120106010050	WHITLEY	INB06P1069_00	TROY CEDAR LAKE	PHOSPHORUS
UPPER WABASH RIVER	5120106020030	KOSCIUSKO	INB06P1071_00	LITTLE CHAPMAN LAKE	PHOSPHORUS
UPPER WABASH RIVER	5120106020040	KOSCIUSKO	INB06P1072_00	LITTLE PIKE LAKE	PHOSPHORUS
UPPER WABASH RIVER	5120106030030	KOSCIUSKO	INB06P1073_00	CALDWELL LAKE	PHOSPHORUS
UPPER WABASH RIVER	5120106030040	KOSCIUSKO	INB06P1077_00	PALESTINE LAKE	PCBS (FISH TISSUE)
UPPER WABASH RIVER	5120106030040	KOSCIUSKO	INB06P1077_00	PALESTINE LAKE	PHOSPHORUS
UPPER WABASH RIVER	5120106040050	KOSCIUSKO	INB06P1078_00	BEAVER DAM LAKE	PHOSPHORUS
UPPER WABASH RIVER	5120106050050	FULTON	INB06P1086_00	SOUTH MUD LAKE	PHOSPHORUS
UPPER WABASH RIVER	5120106060080	FULTON	INB06P1090_00	BRUCE LAKE	PHOSPHORUS
UPPER WABASH RIVER	5120106140020	CARROLL	INB06P1092_00	FREEMAN, LAKE	PCBS (FISH TISSUE)
UPPER WABASH RIVER	5120106010010	NOBLE	INB06P1100_00	CRANE LAKE	PHOSPHORUS
UPPER WABASH RIVER	51201070103	TIPTON	INB0713_01	TURKEY CREEK	NUTRIENTS
UPPER WABASH RIVER	51201070103	TIPTON	INB0713_01	TURKEY CREEK	DISSOLVED OXYGEN
UPPER WABASH RIVER	51201070103	TIPTON	INB0713_T1001	TURKEY CREEK - UNNAMED TRIBUTARY	E. COLI
UPPER WABASH RIVER	51201070103	TIPTON	INB0713_T1002	TURKEY CREEK - UNNAMED TRIBUTARY	E. COLI
UPPER WABASH RIVER	51201070103	TIPTON	INB0713_T1003	TURKEY CREEK - UNNAMED TRIBUTARY	E. COLI

BASIN	HYDROLOGIC UNIT CODE	COUNTY	ASSESSMENT UNIT ID	ASSESSMENT UNIT NAME	CAUSE OF IMPAIRMENT
UPPER WABASH RIVER	51201070104	GRANT	INB0714_T1005	WILDCAT CREEK - UNNAMED TRIBUTARY	E. COLI
UPPER WABASH RIVER	51201070104	TIPTON	INB0714_T1007	WILDCAT CREEK - UNNAMED TRIBUTARY	E. COLI
UPPER WABASH RIVER	51201070106	HOWARD	INB0716_T1002	WILDCAT CREEK - UNNAMED TRIBUTARY	E. COLI
UPPER WABASH RIVER	51201070106	HOWARD	INB0716_T1003	WILDCAT CREEK - UNNAMED TRIBUTARY	E. COLI
UPPER WABASH RIVER	51201070106	TIPTON	INB0716_T1004	WILDCAT CREEK - UNNAMED TRIBUTARY	E. COLI
UPPER WABASH RIVER	51201070107	HOWARD	INB0717_01	WILDCAT CREEK	PCBS (FISH TISSUE)
UPPER WABASH RIVER	51201070107	HOWARD	INB0717_T1009	WILDCAT CREEK - UNNAMED TRIBUTARY	E. COLI
UPPER WABASH RIVER	51201070107	HOWARD	INB0717_T1010	WILDCAT CREEK - UNNAMED TRIBUTARY	E. COLI
UPPER WABASH RIVER	51201070107	HOWARD	INB0717_T1011	WILDCAT CREEK - UNNAMED TRIBUTARY	E. COLI
UPPER WABASH RIVER	51201070108	HOWARD	INB0718_02	KOKOMO CREEK	PCBS (FISH TISSUE)
UPPER WABASH RIVER	51201070108	HOWARD	INB0718_T1006	KOKOMO CREEK - UNNAMED TRIBUTARY	E. COLI
UPPER WABASH RIVER	51201070109	HOWARD	INB0719_01	WILDCAT CREEK	PCBS (FISH TISSUE)
UPPER WABASH RIVER	51201070202	CARROLL	INB0722_T1013	MIDDLE FORK BRANCH - SCOFIELD DITCH	DISSOLVED OXYGEN
UPPER WABASH RIVER	51201070204	CARROLL	INB0724_T1001	WILDCAT CREEK, MIDDLE FORK - UNNAMED TRIBUTARY	E. COLI
UPPER WABASH RIVER	51201070205	TIPPECANOE	INB0725_02	WILDCAT CREEK, MIDDLE FORK	PCBS (FISH TISSUE)
UPPER WABASH RIVER	51201070205	TIPPECANOE	INB0725_02A	WILDCAT CREEK, MIDDLE FORK - UNNAMED TRIBUTARY	PCBS (FISH TISSUE)
UPPER WABASH RIVER	51201070103	TIPTON	INB0731_01	TURKEY CREEK	AMMONIA
UPPER WABASH RIVER	51201070103	TIPTON	INB0731_01	TURKEY CREEK	CHLORIDE
UPPER WABASH RIVER	51201070103	TIPTON	INB0731_01	TURKEY CREEK	DISSOLVED OXYGEN
UPPER WABASH RIVER	51201070302	CLINTON	INB0732_01	KILMORE CREEK	DISSOLVED OXYGEN
UPPER WABASH RIVER	51201070302	CLINTON	INB0732_01	KILMORE CREEK	NUTRIENTS
UPPER WABASH RIVER	51201070302	TIPTON	INB0732_T1001	SHANTY CREEK	IMPAIRED BIOTIC COMMUNITIES
UPPER WABASH RIVER	51201070304	CLINTON	INB0734_03	WILDCAT CREEK, SOUTH FORK	DISSOLVED OXYGEN
UPPER WABASH RIVER	51201070304	CLINTON	INB0734_03	WILDCAT CREEK, SOUTH FORK	PCBS (FISH TISSUE)
UPPER WABASH RIVER	51201070304	CLINTON	INB0734_04	TALBERT DITCH	DISSOLVED OXYGEN
UPPER WABASH RIVER	51201070307	CLINTON	INB0737_T1004	LICK RUN	DISSOLVED OXYGEN

BASIN	HYDROLOGIC UNIT CODE	COUNTY	ASSESSMENT UNIT ID	ASSESSMENT UNIT NAME	CAUSE OF IMPAIRMENT
UPPER WABASH RIVER	51201070307	CLINTON	INB0737_T1004	LICK RUN	IMPAIRED BIOTIC COMMUNITIES
UPPER WABASH RIVER	51201070308	CLINTON	INB0738_01	WILDCAT CREEK, SOUTH FORK	E. COLI
UPPER WABASH RIVER	51201070308	CLINTON	INB0738_01	WILDCAT CREEK, SOUTH FORK	PCBS (FISH TISSUE)
UPPER WABASH RIVER	51201070308	CLINTON	INB0738_02	WILDCAT CREEK, SOUTH FORK	PCBS (FISH TISSUE)
UPPER WABASH RIVER	51201070308	CLINTON	INB0738_03	WILDCAT CREEK, SOUTH FORK - UNNAMED TRIBUTARY	PCBS (FISH TISSUE)
UPPER WABASH RIVER	51201070310	TIPPECANOE	INB073A_01	WILDCAT CREEK, SOUTH FORK	PCBS (FISH TISSUE)
UPPER WABASH RIVER	51201070311	TIPPECANOE	INB073B_01	WILDCAT CREEK, SOUTH FORK	PCBS (FISH TISSUE)
UPPER WABASH RIVER	51201070311	TIPPECANOE	INB073B_02	WILDCAT CREEK, SOUTH FORK	PCBS (FISH TISSUE)
UPPER WABASH RIVER	51201070401	HOWARD	INB0741_03	WILDCAT CREEK, LITTLE, EAST FORK	PCBS (FISH TISSUE)
UPPER WABASH RIVER	51201070401	HOWARD	INB0741_04	WILDCAT CREEK, LITTLE, WEST FORK	PCBS (FISH TISSUE)
UPPER WABASH RIVER	51201070401	TIPTON	INB0741_T1006	KELLY DITCH	DISSOLVED OXYGEN
UPPER WABASH RIVER	51201070401	TIPTON	INB0741_T1006	KELLY DITCH	NUTRIENTS
UPPER WABASH RIVER	51201070401	TIPTON	INB0741_T1006	KELLY DITCH	PCBS (FISH TISSUE)
UPPER WABASH RIVER	51201070402	HOWARD	INB0742_04	LITTLE WILDCAT CREEK	NUTRIENTS
UPPER WABASH RIVER	51201070403	HOWARD	INB0743_04	WILDCAT CREEK	PCBS (FISH TISSUE)
UPPER WABASH RIVER	51201070405	HOWARD	INB0745_04	WILDCAT CREEK	PCBS (FISH TISSUE)
UPPER WABASH RIVER	51201070405	HOWARD	INB0745_04	WILDCAT CREEK	IMPAIRED BIOTIC COMMUNITIES
UPPER WABASH RIVER	51201070405	HOWARD	INB0745_T1008	WILDCAT CREEK - UNNAMED TRIBUTARY	IMPAIRED BIOTIC COMMUNITIES
UPPER WABASH RIVER	51201070406	HOWARD	INB0746_03	WILDCAT CREEK	PCBS (FISH TISSUE)
UPPER WABASH RIVER	51201070406	CARROLL	INB0746_03A	WILDCAT CREEK - UNNAMED TRIBUTARY	E. COLI
UPPER WABASH RIVER	51201070406	CARROLL	INB0746_03B	WILDCAT CREEK - UNNAMED TRIBUTARY	E. COLI
UPPER WABASH RIVER	51201070406	CARROLL	INB0746_03C	WILDCAT CREEK - UNNAMED TRIBUTARY	E. COLI
UPPER WABASH RIVER	51201070407	CARROLL	INB0747_01	WILDCAT CREEK	PCBS (FISH TISSUE)
UPPER WABASH RIVER	51201070407	CARROLL	INB0747_T1005	WILDCAT CREEK - UNNAMED TRIBUTARY	PCBS (FISH TISSUE)
UPPER WABASH RIVER	51201070408	CARROLL	INB0748_01	WILDCAT CREEK	PCBS (FISH TISSUE)
UPPER WABASH RIVER	51201070409	TIPPECANOE	INB0749_01	WILDCAT CREEK	PCBS (FISH TISSUE)

BASIN	HYDROLOGIC UNIT CODE	COUNTY	ASSESSMENT UNIT ID	ASSESSMENT UNIT NAME	CAUSE OF IMPAIRMENT
UPPER WABASH RIVER	51201070409	TIPPECANOE	INB0749_02	WILDCAT CREEK	PCBS (FISH TISSUE)
UPPER WABASH RIVER	51201070409	TIPPECANOE	INB0749_03	WILDCAT CREEK	PCBS (FISH TISSUE)
UPPER WABASH RIVER	5120107010090	HOWARD	INB07P1003_00	KOKOMO RESERVOIR 2	ALGAE
UPPER WABASH RIVER	5120107010090	HOWARD	INB07P1003_00	KOKOMO RESERVOIR 2	E. COLI
UPPER WABASH RIVER	5120107010090	HOWARD	INB07P1003_00	KOKOMO RESERVOIR 2	TASTE AND ODOR
LOWER WABASH RIVER	51201080104	TIPPECANOE	INB0814_01	ELLIOT DITCH	IMPAIRED BIOTIC COMMUNITIES
LOWER WABASH RIVER	51201080104	TIPPECANOE	INB0814_01	ELLIOT DITCH	PCBS (FISH TISSUE)
LOWER WABASH RIVER	51201080106	TIPPECANOE	INB0816_01	WEA CREEK	E. COLI
LOWER WABASH RIVER	51201080106	TIPPECANOE	INB0816_01	WEA CREEK	PCBS (FISH TISSUE)
LOWER WABASH RIVER	51201080106	TIPPECANOE	INB0816_02	WEA CREEK	E. COLI
LOWER WABASH RIVER	51201080106	TIPPECANOE	INB0816_02	WEA CREEK	PCBS (FISH TISSUE)
LOWER WABASH RIVER	51201080106	TIPPECANOE	INB0816_06A	WEA CREEK - UNNAMED TRIBUTARY	E. COLI
LOWER WABASH RIVER	51201080106	TIPPECANOE	INB0816_06A	WEA CREEK - UNNAMED TRIBUTARY	PCBS (FISH TISSUE)
LOWER WABASH RIVER	51201080202	TIPPECANOE	INB0822_01	BURNETTE CREEK	E. COLI
LOWER WABASH RIVER	51201080202	TIPPECANOE	INB0822_02	BURNETTE CREEK (DOWNSTREAM OF BATTLE GROUND, IN)	IMPAIRED BIOTIC COMMUNITIES
LOWER WABASH RIVER	51201080202	TIPPECANOE	INB0822_02	BURNETTE CREEK (DOWNSTREAM OF BATTLE GROUND, IN)	E. COLI
LOWER WABASH RIVER	51201080203	TIPPECANOE	INB0823_01	WABASH RIVER	PCBS (FISH TISSUE)
LOWER WABASH RIVER	51201080304	WARREN	INB0834_02	MUD PINE CREEK	PCBS (FISH TISSUE)
LOWER WABASH RIVER	51201080304	WARREN	INB0834_03	MUD PINE CREEK	PCBS (FISH TISSUE)
LOWER WABASH RIVER	51201080304	WARREN	INB0834_04	MUD PINE CREEK	PCBS (FISH TISSUE)
LOWER WABASH RIVER	51201080304	WARREN	INB0834_T1006	MUD PINE CREEK - UNNAMED TRIBUTARY	PCBS (FISH TISSUE)
LOWER WABASH RIVER	51201080304	WARREN	INB0834_T1007	MUD PINE CREEK - UNNAMED TRIBUTARY	PCBS (FISH TISSUE)
LOWER WABASH RIVER	51201080304	WARREN	INB0834_T1008	MUD PINE CREEK - UNNAMED TRIBUTARY	PCBS (FISH TISSUE)
LOWER WABASH RIVER	51201080304	WARREN	INB0834_T1009	MUD PINE CREEK - UNNAMED TRIBUTARY	PCBS (FISH TISSUE)
LOWER WABASH RIVER	51201080304	WARREN	INB0834_T1010	MUD PINE CREEK - UNNAMED TRIBUTARY	PCBS (FISH TISSUE)
LOWER WABASH RIVER	51201080304	WARREN	INB0834_T1011	MUD PINE CREEK - UNNAMED TRIBUTARY	PCBS (FISH TISSUE)

BASIN	HYDROLOGIC UNIT CODE	COUNTY	ASSESSMENT UNIT ID	ASSESSMENT UNIT NAME	CAUSE OF IMPAIRMENT
LOWER WABASH RIVER	51201080304	WARREN	INB0834_T1012	MUD PINE CREEK - UNNAMED TRIBUTARY	PCBS (FISH TISSUE)
LOWER WABASH RIVER	51201080304	WARREN	INB0834_T1013	SPRING BRANCH	PCBS (FISH TISSUE)
LOWER WABASH RIVER	51201080401	WHITE	INB0841_02	BIG PINE CREEK (HEADWATER)	NUTRIENTS
LOWER WABASH RIVER	51201080401	WHITE	INB0841_02	BIG PINE CREEK (HEADWATER)	DISSOLVED OXYGEN
LOWER WABASH RIVER	51201080401	WHITE	INB0841_02	BIG PINE CREEK (HEADWATER)	IMPAIRED BIOTIC COMMUNITIES
LOWER WABASH RIVER	51201080401	WHITE	INB0841_T1004	BIG PINE CREEK - UNNAMED TRIBUTARY	DISSOLVED OXYGEN
LOWER WABASH RIVER	51201080401	WHITE	INB0841_T1004	BIG PINE CREEK - UNNAMED TRIBUTARY	NUTRIENTS
LOWER WABASH RIVER	51201080401	WHITE	INB0841_T1005	VANATTA-O'CONNER DITCH	IMPAIRED BIOTIC COMMUNITIES
LOWER WABASH RIVER	51201080401	WHITE	INB0841_T1005	VANATTA-O'CONNER DITCH	NUTRIENTS
LOWER WABASH RIVER	51201080401	WHITE	INB0841_T1005	VANATTA-O'CONNER DITCH	DISSOLVED OXYGEN
LOWER WABASH RIVER	51201080401	WHITE	INB0841_T1006	ROUDEBUSH DITCH	NUTRIENTS
LOWER WABASH RIVER	51201080401	WHITE	INB0841_T1006	ROUDEBUSH DITCH	DISSOLVED OXYGEN
LOWER WABASH RIVER	51201080402	BENTON	INB0842_02	BIG PINE CREEK	IMPAIRED BIOTIC COMMUNITIES
LOWER WABASH RIVER	51201080402	BENTON	INB0842_T1003	MILLER DITCH	IMPAIRED BIOTIC COMMUNITIES
LOWER WABASH RIVER	51201080403	BENTON	INB0843_01	LITTLE PINE CREEK	E. COLI
LOWER WABASH RIVER	51201080403	BENTON	INB0843_02	LITTLE PINE CREEK	E. COLI
LOWER WABASH RIVER	51201080403	BENTON	INB0843_T1001	LITTLE PINE CREEK - UNNAMED TRIBUTARY	E. COLI
LOWER WABASH RIVER	51201080404	BENTON	INB0844_T1004	OWENS DITCH	IMPAIRED BIOTIC COMMUNITIES
LOWER WABASH RIVER	51201080405	BENTON	INB0845_T1003	BRUMM DITCH	IMPAIRED BIOTIC COMMUNITIES
LOWER WABASH RIVER	51201080406	BENTON	INB0846_T1002	DARBY DITCH	IMPAIRED BIOTIC COMMUNITIES
LOWER WABASH RIVER	51201080407	BENTON	INB0847_T1005	BIG PINE CREEK - UNNAMED TRIBUTARY	NUTRIENTS
LOWER WABASH RIVER	51201080409	WARREN	INB0849_01	BIG PINE CREEK	E. COLI
LOWER WABASH RIVER	51201080409	WARREN	INB0849_T1007	BIG PINE CREEK - UNNAMED TRIBUTARY	E. COLI
LOWER WABASH RIVER	51201080410	WARREN	INB084A_01	BIG PINE CREEK	PCBS (FISH TISSUE)
LOWER WABASH RIVER	51201080410	WARREN	INB084A_01	BIG PINE CREEK	E. COLI
LOWER WABASH RIVER	51201080410	WARREN	INB084A_02	BIG PINE CREEK	PCBS (FISH TISSUE)

BASIN	HYDROLOGIC UNIT CODE	COUNTY	ASSESSMENT UNIT ID	ASSESSMENT UNIT NAME	CAUSE OF IMPAIRMENT
LOWER WABASH RIVER	51201080410	WARREN	INB084A_02	BIG PINE CREEK	E. COLI
LOWER WABASH RIVER	51201080410	WARREN	INB084A_03	BIG PINE CREEK	PCBS (FISH TISSUE)
LOWER WABASH RIVER	51201080410	WARREN	INB084A_04	BIG PINE CREEK	PCBS (FISH TISSUE)
LOWER WABASH RIVER	51201080410	WARREN	INB084A_05	BIG PINE CREEK	PCBS (FISH TISSUE)
LOWER WABASH RIVER	51201080502	TIPPECANOE	INB0852_01	WABASH RIVER	PCBS (FISH TISSUE)
LOWER WABASH RIVER	51201080503	TIPPECANOE	INB0853_01	WABASH RIVER	PCBS (FISH TISSUE)
LOWER WABASH RIVER	51201080504	TIPPECANOE	INB0854_01	FLINT CREEK	DISSOLVED OXYGEN
LOWER WABASH RIVER	51201080504	TIPPECANOE	INB0854_01	FLINT CREEK	NUTRIENTS
LOWER WABASH RIVER	51201080507	FOUNTAIN	INB0857_01	WABASH RIVER	PCBS (FISH TISSUE)
LOWER WABASH RIVER	51201080507	FOUNTAIN	INB0857_T1004	WABASH RIVER - UNNAMED TRIBUTARY	E. COLI
LOWER WABASH RIVER	51201080507	FOUNTAIN	INB0857_T1004	WABASH RIVER - UNNAMED TRIBUTARY	IMPAIRED BIOTIC COMMUNITIES
LOWER WABASH RIVER	51201080510	FOUNTAIN	INB085A_01	WABASH RIVER	PCBS (FISH TISSUE)
LOWER WABASH RIVER	51201080601	TIPPECANOE	INB0861_01	BIG SHAWNEE CREEK	E. COLI
LOWER WABASH RIVER	51201080601	FOUNTAIN	INB0861_02	BIG SHAWNEE CREEK	E. COLI
LOWER WABASH RIVER	51201080601	FOUNTAIN	INB0861_T1001	SLUSH RUN	E. COLI
LOWER WABASH RIVER	51201080602	FOUNTAIN	INB0862_01	BIG SHAWNEE CREEK	E. COLI
LOWER WABASH RIVER	51201080602	FOUNTAIN	INB0862_T1001	KELL DITCH	E. COLI
LOWER WABASH RIVER	51201080602	FOUNTAIN	INB0862_T1002	LITTLE SHAWNEE CREEK	E. COLI
LOWER WABASH RIVER	51201080602	FOUNTAIN	INB0862_T1003	BODLEY BRANCH	E. COLI
LOWER WABASH RIVER	51201080603	WARREN	INB0863_01	WABASH RIVER	PCBS (FISH TISSUE)
LOWER WABASH RIVER	51201080604	WARREN	INB0864_01	WABASH RIVER	PCBS (FISH TISSUE)
LOWER WABASH RIVER	51201080606	WARREN	INB0866_02	OPOSSUM RUN	E. COLI
LOWER WABASH RIVER	51201080607	FOUNTAIN	INB0867_01	WABASH RIVER	PCBS (FISH TISSUE)
LOWER WABASH RIVER	51201080607	FOUNTAIN	INB0867_T1001	BEAR CREEK	E. COLI
LOWER WABASH RIVER	51201080608	FOUNTAIN	INB0868_01	WABASH RIVER	PCBS (FISH TISSUE)
LOWER WABASH RIVER	51201080703	MONTGOMERY	INB0873_01	COAL CREEK, NORTH FORK	E. COLI

BASIN	HYDROLOGIC UNIT CODE	COUNTY	ASSESSMENT UNIT ID	ASSESSMENT UNIT NAME	CAUSE OF IMPAIRMENT
LOWER WABASH RIVER	51201080703	MONTGOMERY	INB0873_01	COAL CREEK, NORTH FORK	IMPAIRED BIOTIC COMMUNITIES
LOWER WABASH RIVER	51201080703	MONTGOMERY	INB0873_01	COAL CREEK, NORTH FORK	NUTRIENTS
LOWER WABASH RIVER	51201080704	FOUNTAIN	INB0874_01	COAL CREEK	E. COLI
LOWER WABASH RIVER	51201080704	FOUNTAIN	INB0874_T1001	COAL CREEK - UNNAMED TRIBUTARY	E. COLI
LOWER WABASH RIVER	51201080704	FOUNTAIN	INB0874_T1002	COAL CREEK - UNNAMED TRIBUTARY	E. COLI
LOWER WABASH RIVER	51201080708	FOUNTAIN	INB0878_01	DRY RUN	E. COLI
LOWER WABASH RIVER	51201080708	FOUNTAIN	INB0878_02	DRY RUN	E. COLI
LOWER WABASH RIVER	51201080708	FOUNTAIN	INB0878_03	COAL CREEK	E. COLI
LOWER WABASH RIVER	51201080708	FOUNTAIN	INB0878_T1001	DRY RUN - UNNAMED TRIBUTARY	E. COLI
LOWER WABASH RIVER	51201080708	FOUNTAIN	INB0878_T1002	DRY RUN - UNNAMED TRIBUTARY	E. COLI
LOWER WABASH RIVER	51201080708	FOUNTAIN	INB0878_T1003	DRY RUN - UNNAMED TRIBUTARY	E. COLI
LOWER WABASH RIVER	51201080708	FOUNTAIN	INB0878_T1004	DRY RUN - UNNAMED TRIBUTARY	E. COLI
LOWER WABASH RIVER	51201080708	FOUNTAIN	INB0878_T1005	DRY RUN - UNNAMED TRIBUTARY	E. COLI
LOWER WABASH RIVER	51201080708	FOUNTAIN	INB0878_T1006	COAL CREEK - UNNAMED TRIBUTARY	E. COLI
LOWER WABASH RIVER	51201080803	FOUNTAIN	INB0883_01	WABASH RIVER	PCBS (FISH TISSUE)
LOWER WABASH RIVER	51201080902	FOUNTAIN	INB0892_01	PRAIRIE CREEK	E. COLI
LOWER WABASH RIVER	51201080903	FOUNTAIN	INB0893_02	COAL CREEK	E. COLI
LOWER WABASH RIVER	51201080903	FOUNTAIN	INB0893_T1001	COAL CREEK - UNNAMED TRIBUTARY	E. COLI
LOWER WABASH RIVER	51201080903	FOUNTAIN	INB0893_T1002	COAL CREEK - UNNAMED TRIBUTARY	E. COLI
LOWER WABASH RIVER	51201080903	FOUNTAIN	INB0893_T1003	COAL CREEK - UNNAMED TRIBUTARY	E. COLI
LOWER WABASH RIVER	51201080903	FOUNTAIN	INB0893_T1004	COAL CREEK - UNNAMED TRIBUTARY	E. COLI
LOWER WABASH RIVER	51201080903	FOUNTAIN	INB0893_T1005	COAL CREEK - UNNAMED TRIBUTARY	E. COLI
LOWER WABASH RIVER	51201081103	VERMILLION	INB08B3_03	LITTLE VERMILLION RIVER	E. COLI
LOWER WABASH RIVER	51201081103	VERMILLION	INB08B3_03	LITTLE VERMILLION RIVER	IMPAIRED BIOTIC COMMUNITIES
LOWER WABASH RIVER	51201081104	VERMILLION	INB08B4_01	LITTLE VERMILLION RIVER	E. COLI
LOWER WABASH RIVER	51201081201	BOONE	INB08C1_01	BIG RACCOON CREEK	IMPAIRED BIOTIC COMMUNITIES

BASIN	HYDROLOGIC UNIT CODE	COUNTY	ASSESSMENT UNIT ID	ASSESSMENT UNIT NAME	CAUSE OF IMPAIRMENT
LOWER WABASH RIVER	51201081204	MONTGOMERY	INB08C4_01	CORNSTALK CREEK	IMPAIRED BIOTIC COMMUNITIES
LOWER WABASH RIVER	51201081205	PUTNAM	INB08C5_01	RAMP CREEK, NORTH	IMPAIRED BIOTIC COMMUNITIES
LOWER WABASH RIVER	51201081205	PUTNAM	INB08C5_T1008	RAMP CREEK	IMPAIRED BIOTIC COMMUNITIES
LOWER WABASH RIVER	51201081206	PUTNAM	INB08C6_03	BIG RACCOON CREEK	IMPAIRED BIOTIC COMMUNITIES
LOWER WABASH RIVER	51201081301	PARKE	INB08D1_02	RACCOON CREEK, SOUTH FORK	IMPAIRED BIOTIC COMMUNITIES
LOWER WABASH RIVER	51201081301	PARKE	INB08D1_02	RACCOON CREEK, SOUTH FORK	E. COLI
LOWER WABASH RIVER	51201081301	PARKE	INB08D1_T1005	RACCOON CREEK, SOUTH FORK - UNNAMED TRIBUTARY	E. COLI
LOWER WABASH RIVER	51201081301	PARKE	INB08D1_T1006	RACCOON CREEK, SOUTH FORK - UNNAMED TRIBUTARY	E. COLI
LOWER WABASH RIVER	51201081302	PARKE	INB08D2_02	LITTLE RACCOON CREEK	PH
LOWER WABASH RIVER	51201081302	PARKE	INB08D2_T1011	LITTLE RACCOON CREEK - UNNAMED TRIBUTARY	PH
LOWER WABASH RIVER	51201081302	PARKE	INB08D2_T1012	LITTLE RACCOON CREEK - UNNAMED TRIBUTARY	PH
LOWER WABASH RIVER	51201081305	PARKE	INB08D5_01	LITTLE RACCOON CREEK	E. COLI
LOWER WABASH RIVER	51201081403	PARKE	INB08E3_01	BIG RACCOON CREEK	E. COLI
LOWER WABASH RIVER	51201081403	PARKE	INB08E3_02	BIG RACCOON CREEK	E. COLI
LOWER WABASH RIVER	51201081503	PARKE	INB08F3_T1001	ROCK RUN	E. COLI
LOWER WABASH RIVER	51201081503	PARKE	INB08F3_T1001	ROCK RUN	IMPAIRED BIOTIC COMMUNITIES
LOWER WABASH RIVER	51201081504	PARKE	INB08F4_01	BIG RACCOON CREEK	PCBS (FISH TISSUE)
LOWER WABASH RIVER	51201081504	PARKE	INB08F4_T1001	BIG RACCOON CREEK - UNNAMED TRIBUTARY	PCBS (FISH TISSUE)
LOWER WABASH RIVER	51201081504	PARKE	INB08F4_T1002	BIG RACCOON CREEK - UNNAMED TRIBUTARY	PCBS (FISH TISSUE)
LOWER WABASH RIVER	51201081504	PARKE	INB08F4_T1003	BIG RACCOON CREEK - UNNAMED TRIBUTARY	PCBS (FISH TISSUE)
LOWER WABASH RIVER	51201081504	PARKE	INB08F4_T1004	BIG RACCOON CREEK - UNNAMED TRIBUTARY	PCBS (FISH TISSUE)
LOWER WABASH RIVER	51201081504	PARKE	INB08F4_T1005	BIG RACCOON CREEK - UNNAMED TRIBUTARY	PCBS (FISH TISSUE)
LOWER WABASH RIVER	51201081504	PARKE	INB08F4_T1006	BIG RACCOON CREEK - UNNAMED TRIBUTARY	PCBS (FISH TISSUE)
LOWER WABASH RIVER	51201081504	PARKE	INB08F4_T1007	BIG RACCOON CREEK - UNNAMED TRIBUTARY	PCBS (FISH TISSUE)
LOWER WABASH RIVER	51201081504	PARKE	INB08F4_T1008	BIG RACCOON CREEK - UNNAMED TRIBUTARY	PCBS (FISH TISSUE)
LOWER WABASH RIVER	51201081504	PARKE	INB08F4_T1009	BIG RACCOON CREEK - UNNAMED TRIBUTARY	PCBS (FISH TISSUE)

BASIN	HYDROLOGIC UNIT CODE	COUNTY	ASSESSMENT UNIT ID	ASSESSMENT UNIT NAME	CAUSE OF IMPAIRMENT
LOWER WABASH RIVER	51201081601	PARKE	INB08G1_T1006	JIM BRANCH	E. COLI
LOWER WABASH RIVER	51201081601	PARKE	INB08G1_T1006	JIM BRANCH	DISSOLVED OXYGEN
LOWER WABASH RIVER	51201081602	VERMILLION	INB08G2_01	WABASH RIVER	PCBS (FISH TISSUE)
LOWER WABASH RIVER	51201081603	VERMILLION	INB08G3_01	WABASH RIVER	PCBS (FISH TISSUE)
LOWER WABASH RIVER	51201081605	VERMILLION	INB08G5_03	WABASH RIVER	PCBS (FISH TISSUE)
LOWER WABASH RIVER	51201081606	VERMILLION	INB08G6_02	NORTON CREEK	E. COLI
LOWER WABASH RIVER	51201081606	VERMILLION	INB08G6_T1006	NORTON CREEK - UNNAMED TRIBUTARY	DISSOLVED OXYGEN
LOWER WABASH RIVER	51201081606	VERMILLION	INB08G6_T1006	NORTON CREEK - UNNAMED TRIBUTARY	E. COLI
LOWER WABASH RIVER	51201081606	VERMILLION	INB08G6_T1006	NORTON CREEK - UNNAMED TRIBUTARY	IMPAIRED BIOTIC COMMUNITIES
LOWER WABASH RIVER	51201081607	VERMILLION	INB08G7_01	WABASH RIVER	PCBS (FISH TISSUE)
LOWER WABASH RIVER	5120108160110	PARKE	INB08P1067_00	CECIL M. HARDEN RESERVOIR	PCBS (FISH TISSUE)
LOWER WABASH RIVER	51201100101	CLINTON	INB1011_02	SUGAR CREEK	IMPAIRED BIOTIC COMMUNITIES
LOWER WABASH RIVER	51201100101	CLINTON	INB1011_05	MALLOT DITCH	IMPAIRED BIOTIC COMMUNITIES
LOWER WABASH RIVER	51201100102	CLINTON	INB1012_T1005	STOWERS DITCH	IMPAIRED BIOTIC COMMUNITIES
LOWER WABASH RIVER	51201100102	CLINTON	INB1012_T1007	SCOTT WINCOOP DITCH	IMPAIRED BIOTIC COMMUNITIES
LOWER WABASH RIVER	51201100103	BOONE	INB1013_T1004	MUD CREEK	IMPAIRED BIOTIC COMMUNITIES
LOWER WABASH RIVER	51201100103	BOONE	INB1013_T1007	MUD CREEK - UNNAMED TRIBUTARY	IMPAIRED BIOTIC COMMUNITIES
LOWER WABASH RIVER	51201100104	BOONE	INB1014_03	BROWNS WONDER CREEK	IMPAIRED BIOTIC COMMUNITIES
LOWER WABASH RIVER	51201100104	BOONE	INB1014_T1003	HOSKINS DITCH	IMPAIRED BIOTIC COMMUNITIES
LOWER WABASH RIVER	51201100104	BOONE	INB1014_T1004	ROSS DITCH	IMPAIRED BIOTIC COMMUNITIES
LOWER WABASH RIVER	51201100105	BOONE	INB1015_03	SUGAR CREEK	E. COLI
LOWER WABASH RIVER	51201100105	BOONE	INB1015_03	SUGAR CREEK	IMPAIRED BIOTIC COMMUNITIES
LOWER WABASH RIVER	51201100105	CLINTON	INB1015_T1005	DAVIS DITCH	E. COLI
LOWER WABASH RIVER	51201100105	CLINTON	INB1015_T1005	DAVIS DITCH	IMPAIRED BIOTIC COMMUNITIES
LOWER WABASH RIVER	51201100105	BOONE	INB1015_T1006	BARNES DITCH	E. COLI
LOWER WABASH RIVER	51201100105	BOONE	INB1015_T1006	BARNES DITCH	IMPAIRED BIOTIC COMMUNITIES

BASIN	HYDROLOGIC UNIT CODE	COUNTY	ASSESSMENT UNIT ID	ASSESSMENT UNIT NAME	CAUSE OF IMPAIRMENT
LOWER WABASH RIVER	51201100106	CLINTON	INB1016_03	REAGAN RUN	E. COLI
LOWER WABASH RIVER	51201100107	BOONE	INB1017_T1004	SPRING CREEK	E. COLI
LOWER WABASH RIVER	51201100201	CLINTON	INB1021_01	LITTLE POTATO CREEK	E. COLI
LOWER WABASH RIVER	51201100201	CLINTON	INB1021_01	LITTLE POTATO CREEK	IMPAIRED BIOTIC COMMUNITIES
LOWER WABASH RIVER	51201100201	CLINTON	INB1021_01	LITTLE POTATO CREEK	NUTRIENTS
LOWER WABASH RIVER	51201100201	CLINTON	INB1021_01	LITTLE POTATO CREEK	PH
LOWER WABASH RIVER	51201100204	MONTGOMERY	INB1024_01	LYE CREEK	E. COLI
LOWER WABASH RIVER	51201100302	MONTGOMERY	INB1032_01	LITTLE SUGAR CREEK	PCBS (FISH TISSUE)
LOWER WABASH RIVER	51201100303	MONTGOMERY	INB1033_01	SUGAR CREEK, WALNUT FORK	E. COLI
LOWER WABASH RIVER	51201100303	MONTGOMERY	INB1033_01	SUGAR CREEK, WALNUT FORK	PCBS (FISH TISSUE)
LOWER WABASH RIVER	51201100303	MONTGOMERY	INB1033_01A	SUGAR CREEK, WALNUT FORK - UNNAMED TRIBUTARY	PCBS (FISH TISSUE)
LOWER WABASH RIVER	51201100303	MONTGOMERY	INB1033_T1002	SUGAR CREEK, WALNUT FORK - UNNAMED TRIBUTARY	PCBS (FISH TISSUE)
LOWER WABASH RIVER	51201100404	BOONE	INB1044_01	GOLDSBERRY CREEK	E. COLI
LOWER WABASH RIVER	51201100405	MONTGOMERY	INB1045_01	SUGAR CREEK	E. COLI
LOWER WABASH RIVER	51201100405	MONTGOMERY	INB1045_01	SUGAR CREEK	NUTRIENTS
LOWER WABASH RIVER	51201100406	MONTGOMERY	INB1046_01	SUGAR CREEK	E. COLI
LOWER WABASH RIVER	51201100407	MONTGOMERY	INB1047_01	SUGAR CREEK	E. COLI
LOWER WABASH RIVER	51201100407	MONTGOMERY	INB1047_01	SUGAR CREEK	PCBS (FISH TISSUE)
LOWER WABASH RIVER	51201100407	MONTGOMERY	INB1047_T1003	SUGAR CREEK - UNNAMED TRIBUTARY	PCBS (FISH TISSUE)
LOWER WABASH RIVER	51201100407	MONTGOMERY	INB1047_T1004	SUGAR CREEK - UNNAMED TRIBUTARY	PCBS (FISH TISSUE)
LOWER WABASH RIVER	51201100501	FOUNTAIN	INB1051_T1011	SUGAR MILL CREEK - UNNAMED TRIBUTARY	E. COLI
LOWER WABASH RIVER	51201100502	FOUNTAIN	INB1052_01	SUGAR MILL CREEK	E. COLI
LOWER WABASH RIVER	51201100503	FOUNTAIN	INB1053_01	SUGAR MILL CREEK	E. COLI
LOWER WABASH RIVER	51201100503	PARKE	INB1053_T1002	GREEN CREEK	E. COLI
LOWER WABASH RIVER	51201100503	PARKE	INB1053_T1002	GREEN CREEK	IMPAIRED BIOTIC COMMUNITIES
LOWER WABASH RIVER	51201100604	MONTGOMERY	INB1064_01	SUGAR CREEK	NUTRIENTS

BASIN	HYDROLOGIC UNIT CODE	COUNTY	ASSESSMENT UNIT ID	ASSESSMENT UNIT NAME	CAUSE OF IMPAIRMENT
LOWER WABASH RIVER	51201100604	MONTGOMERY	INB1064_01	SUGAR CREEK	PCBS (FISH TISSUE)
LOWER WABASH RIVER	51201100604	MONTGOMERY	INB1064_01	SUGAR CREEK	E. COLI
LOWER WABASH RIVER	51201100604	MONTGOMERY	INB1064_02	SUGAR CREEK	PCBS (FISH TISSUE)
LOWER WABASH RIVER	51201100604	MONTGOMERY	INB1064_02	SUGAR CREEK	NUTRIENTS
LOWER WABASH RIVER	51201100604	MONTGOMERY	INB1064_T1003	SUGAR CREEK - UNNAMED TRIBUTARY	E. COLI
LOWER WABASH RIVER	51201100606	MONTGOMERY	INB1066_05	SUGAR CREEK	PCBS (FISH TISSUE)
LOWER WABASH RIVER	51201100607	PARKE	INB1067_01	SUGAR CREEK	E. COLI
LOWER WABASH RIVER	51201100607	PARKE	INB1067_01	SUGAR CREEK	PCBS (FISH TISSUE)
LOWER WABASH RIVER	51201100607	PARKE	INB1067_01	SUGAR CREEK	NUTRIENTS
LOWER WABASH RIVER	51201100607	PARKE	INB1067_02	SUGAR CREEK	E. COLI
LOWER WABASH RIVER	51201100607	PARKE	INB1067_02	SUGAR CREEK	PCBS (FISH TISSUE)
LOWER WABASH RIVER	51201100609	PARKE	INB1069_01	SUGAR CREEK	PCBS (FISH TISSUE)
LOWER WABASH RIVER	51201100609	PARKE	INB1069_01	SUGAR CREEK	NUTRIENTS
LOWER WABASH RIVER	51201110302	VERMILLION	INB1132_01	BROUILLETS CREEK	E. COLI
LOWER WABASH RIVER	51201110406	VIGO	INB1146_03	OTTER CREEK	РН
LOWER WABASH RIVER	51201110503	VIGO	INB1153_01	SUGAR CREEK	IMPAIRED BIOTIC COMMUNITIES
LOWER WABASH RIVER	51201110504	VIGO	INB1154_03	SUGAR CREEK	IMPAIRED BIOTIC COMMUNITIES
LOWER WABASH RIVER	51201110604	VIGO	INB1164_01	WABASH RIVER	NUTRIENTS
LOWER WABASH RIVER	51201110604	VIGO	INB1164_01	WABASH RIVER	PCBS (FISH TISSUE)
LOWER WABASH RIVER	51201110604	VIGO	INB1164_02	WABASH RIVER	NUTRIENTS
LOWER WABASH RIVER	51201110604	VIGO	INB1164_02	WABASH RIVER	PCBS (FISH TISSUE)
LOWER WABASH RIVER	51201110605	VIGO	INB1165_03	WABASH RIVER	PCBS (FISH TISSUE)
LOWER WABASH RIVER	51201110605	VIGO	INB1165_03	WABASH RIVER	NUTRIENTS
LOWER WABASH RIVER	51201110704	VIGO	INB1174_02	HONEY CREEK	E. COLI
LOWER WABASH RIVER	51201110904	VIGO	INB1194_01	WABASH RIVER	PCBS (FISH TISSUE)
LOWER WABASH RIVER	51201111103	VIGO	INB11B3_01	WABASH RIVER	PCBS (FISH TISSUE)

BASIN	HYDROLOGIC UNIT CODE	COUNTY	ASSESSMENT UNIT ID	ASSESSMENT UNIT NAME	CAUSE OF IMPAIRMENT
LOWER WABASH RIVER	51201111106	SULLIVAN	INB11B6_01	WABASH RIVER	PCBS (FISH TISSUE)
LOWER WABASH RIVER	51201111201	SULLIVAN	INB11C1_02	TURMAN CREEK	E. COLI
LOWER WABASH RIVER	51201111201	SULLIVAN	INB11C1_02	TURMAN CREEK	IMPAIRED BIOTIC COMMUNITIES
LOWER WABASH RIVER	51201111201	SULLIVAN	INB11C1_T1001	TURMAN CREEK - UNNAMED TRIBUTARY	E. COLI
LOWER WABASH RIVER	51201111201	SULLIVAN	INB11C1_T1002	TURMAN CREEK - UNNAMED TRIBUTARY	E. COLI
LOWER WABASH RIVER	51201111201	SULLIVAN	INB11C1_T1003	TURMAN CREEK - UNNAMED TRIBUTARY	E. COLI
LOWER WABASH RIVER	51201111203	SULLIVAN	INB11C3_01	TURMAN CREEK	E. COLI
LOWER WABASH RIVER	51201111203	SULLIVAN	INB11C3_01	TURMAN CREEK	IMPAIRED BIOTIC COMMUNITIES
LOWER WABASH RIVER	51201111303	SULLIVAN	INB11D3_01	WABASH RIVER	PCBS (FISH TISSUE)
LOWER WABASH RIVER	51201111501	SULLIVAN	INB11F1_01	BUSSERON CREEK	IMPAIRED BIOTIC COMMUNITIES
LOWER WABASH RIVER	51201111502	SULLIVAN	INB11F2_02	BUSSERON, WEST FORK	E. COLI
LOWER WABASH RIVER	51201111503	SULLIVAN	INB11F3_01	BIG BRANCH	IMPAIRED BIOTIC COMMUNITIES
LOWER WABASH RIVER	51201111503	GREENE	INB11F3_T1003	POSSOM HOLLOW	IMPAIRED BIOTIC COMMUNITIES
LOWER WABASH RIVER	51201111504	SULLIVAN	INB11F4_01	BIG BRANCH	IMPAIRED BIOTIC COMMUNITIES
LOWER WABASH RIVER	51201111504	GREENE	INB11F4_T1001	MUD CREEK	IMPAIRED BIOTIC COMMUNITIES
LOWER WABASH RIVER	51201111504	GREENE	INB11F4_T1001	MUD CREEK	NUTRIENTS
LOWER WABASH RIVER	51201111504	SULLIVAN	INB11F4_T1003	MUD CREEK	NUTRIENTS
LOWER WABASH RIVER	51201111504	SULLIVAN	INB11F4_T1003	MUD CREEK	IMPAIRED BIOTIC COMMUNITIES
LOWER WABASH RIVER	51201111504	SULLIVAN	INB11F4_T1003A	MUD CREEK - UNNAMED TRIBUTARY	IMPAIRED BIOTIC COMMUNITIES
LOWER WABASH RIVER	51201111504	SULLIVAN	INB11F4_T1003A	MUD CREEK - UNNAMED TRIBUTARY	NUTRIENTS
LOWER WABASH RIVER	51201111504	SULLIVAN	INB11F4_T1003B	MUD CREEK - UNNAMED TRIBUTARY	IMPAIRED BIOTIC COMMUNITIES
LOWER WABASH RIVER	51201111504	SULLIVAN	INB11F4_T1003B	MUD CREEK - UNNAMED TRIBUTARY	NUTRIENTS
LOWER WABASH RIVER	51201111505	SULLIVAN	INB11F5_01	BUSSERON CREEK	DISSOLVED OXYGEN
LOWER WABASH RIVER	51201111505	SULLIVAN	INB11F5_01	BUSSERON CREEK	IMPAIRED BIOTIC COMMUNITIES
LOWER WABASH RIVER	51201111505	SULLIVAN	INB11F5_01	BUSSERON CREEK	TOTAL MERCURY (FISH TISSUE)
LOWER WABASH RIVER	51201111505	SULLIVAN	INB11F5_T1002	KETTLE CREEK	DISSOLVED OXYGEN

BASIN	HYDROLOGIC UNIT CODE	COUNTY	ASSESSMENT UNIT ID	ASSESSMENT UNIT NAME	CAUSE OF IMPAIRMENT
LOWER WABASH RIVER	51201111505	SULLIVAN	INB11F5_T1003	SULPHUR CREEK	IMPAIRED BIOTIC COMMUNITIES
LOWER WABASH RIVER	51201111505	SULLIVAN	INB11F5_T1003	SULPHUR CREEK	NUTRIENTS
LOWER WABASH RIVER	51201111505	SULLIVAN	INB11F5_T1003	SULPHUR CREEK	РН
LOWER WABASH RIVER	51201111505	SULLIVAN	INB11F5_T1003	SULPHUR CREEK	NICKEL (DISSOLVED)
LOWER WABASH RIVER	51201111505	SULLIVAN	INB11F5_T1003	SULPHUR CREEK	COPPER (DISSOLVED)
LOWER WABASH RIVER	51201111505	SULLIVAN	INB11F5_T1003	SULPHUR CREEK	ZINC (DISSOLVED)
LOWER WABASH RIVER	51201111505	SULLIVAN	INB11F5_T1005	SULPHUR CREEK	PH
LOWER WABASH RIVER	51201111505	SULLIVAN	INB11F5_T1005	SULPHUR CREEK	NUTRIENTS
LOWER WABASH RIVER	51201111505	SULLIVAN	INB11F5_T1005	SULPHUR CREEK	IMPAIRED BIOTIC COMMUNITIES
LOWER WABASH RIVER	51201111505	SULLIVAN	INB11F5_T1005	SULPHUR CREEK	CADMIUM (DISSOLVED)
LOWER WABASH RIVER	51201111505	SULLIVAN	INB11F5_T1005	SULPHUR CREEK	ZINC (DISSOLVED)
LOWER WABASH RIVER	51201111506	SULLIVAN	INB11F6_01	BUSSERON CREEK	IMPAIRED BIOTIC COMMUNITIES
LOWER WABASH RIVER	51201111506	SULLIVAN	INB11F6_02	KETTLE CREEK	DISSOLVED OXYGEN
LOWER WABASH RIVER	51201111506	SULLIVAN	INB11F6_T1001	KETTLE CREEK	IMPAIRED BIOTIC COMMUNITIES
LOWER WABASH RIVER	51201111506	SULLIVAN	INB11F6_T1001	KETTLE CREEK	NUTRIENTS
LOWER WABASH RIVER	51201111507	SULLIVAN	INB11F7_01	BUTTERMILK CREEK	IMPAIRED BIOTIC COMMUNITIES
LOWER WABASH RIVER	51201111508	SULLIVAN	INB11F8_01	BUSSERON CREEK	IMPAIRED BIOTIC COMMUNITIES
LOWER WABASH RIVER	51201111509	SULLIVAN	INB11F9_01	BUSSERON CREEK	IMPAIRED BIOTIC COMMUNITIES
LOWER WABASH RIVER	51201111509	SULLIVAN	INB11F9_T1001	ROBBINS BRANCH	NUTRIENTS
LOWER WABASH RIVER	51201111509	SULLIVAN	INB11F9_T1001	ROBBINS BRANCH	IMPAIRED BIOTIC COMMUNITIES
LOWER WABASH RIVER	51201111509	SULLIVAN	INB11F9_T1003	BUCK CREEK	IMPAIRED BIOTIC COMMUNITIES
LOWER WABASH RIVER	51201111509	SULLIVAN	INB11F9_T1003	BUCK CREEK	NUTRIENTS
LOWER WABASH RIVER	51201111509	SULLIVAN	INB11F9_T1004	BUCK CREEK - UNNAMED TRIBUTARY	IMPAIRED BIOTIC COMMUNITIES
LOWER WABASH RIVER	51201111509	SULLIVAN	INB11F9_T1004	BUCK CREEK - UNNAMED TRIBUTARY	NUTRIENTS
LOWER WABASH RIVER	51201111512	SULLIVAN	INB11FC_01	BUSSERON CREEK	IMPAIRED BIOTIC COMMUNITIES
LOWER WABASH RIVER	51201111602	SULLIVAN	INB11G2_05	WABASH RIVER	PCBS (FISH TISSUE)

BASIN	HYDROLOGIC UNIT CODE	COUNTY	ASSESSMENT UNIT ID	ASSESSMENT UNIT NAME	CAUSE OF IMPAIRMENT
LOWER WABASH RIVER	51201111502	SULLIVAN	INB11G3_05	BUSSERON CREEK, WEST FORK	E. COLI
LOWER WABASH RIVER	51201111502	SULLIVAN	INB11G3_06	BUSSERON CREEK, WEST FORK	E. COLI
LOWER WABASH RIVER	51201111603	SULLIVAN	INB11G3_07	WABASH RIVER	NUTRIENTS
LOWER WABASH RIVER	51201111603	SULLIVAN	INB11G3_07	WABASH RIVER	PCBS (FISH TISSUE)
LOWER WABASH RIVER	51201111701	KNOX	INB11H1_01	WABASH RIVER	PCBS (FISH TISSUE)
LOWER WABASH RIVER	51201111703	KNOX	INB11H3_01	WABASH RIVER	PCBS (FISH TISSUE)
LOWER WABASH RIVER	51201111801	SULLIVAN	INB11J1_01	MARIA CREEK	IMPAIRED BIOTIC COMMUNITIES
LOWER WABASH RIVER	51201111801	KNOX	INB11J1_01	MARIA CREEK	E. COLI
LOWER WABASH RIVER	51201111801	KNOX	INB11J1_01A	MARIA CREEK	E. COLI
LOWER WABASH RIVER	51201111801	SULLIVAN	INB11J1_T1001	MARIA CREEK	IMPAIRED BIOTIC COMMUNITIES
LOWER WABASH RIVER	51201111801	SULLIVAN	INB11J1_T1001	MARIA CREEK	E. COLI
LOWER WABASH RIVER	51201111801	SULLIVAN	INB11J1_T1001	MARIA CREEK	DISSOLVED OXYGEN
LOWER WABASH RIVER	51201111801	SULLIVAN	INB11J1_T1002	MARIA CREEK - UNNAMED TRIBUTARY	E. COLI
LOWER WABASH RIVER	51201111801	SULLIVAN	INB11J1_T1003	MARIA CREEK - UNNAMED TRIBUTARY	E. COLI
LOWER WABASH RIVER	51201111801	KNOX	INB11J1_T1004	MARIA CREEK - UNNAMED TRIBUTARY	E. COLI
LOWER WABASH RIVER	51201111801	KNOX	INB11J1_T1005	MARIA CREEK - UNNAMED TRIBUTARY	E. COLI
LOWER WABASH RIVER	51201111802	KNOX	INB11J2_01	MARIA CREEK	E. COLI
LOWER WABASH RIVER	51201111901	KNOX	INB11K1_03	WABASH RIVER	PCBS (FISH TISSUE)
LOWER WABASH RIVER	51201111902	KNOX	INB11K2_01	SNAPP CREEK	IMPAIRED BIOTIC COMMUNITIES
LOWER WABASH RIVER	51201111902	KNOX	INB11K2_T1001	SNAPP CREEK	IMPAIRED BIOTIC COMMUNITIES
LOWER WABASH RIVER	51201111902	KNOX	INB11K2_T1001	SNAPP CREEK	E. COLI
LOWER WABASH RIVER	51201111902	KNOX	INB11K2_T1001	SNAPP CREEK	DISSOLVED OXYGEN
LOWER WABASH RIVER	51201111902	KNOX	INB11K2_T1002	KELSO CREEK	IMPAIRED BIOTIC COMMUNITIES
LOWER WABASH RIVER	51201111903	KNOX	INB11K3_01	WABASH RIVER	PCBS (FISH TISSUE)
LOWER WABASH RIVER	51201111903	KNOX	INB11K3_01	WABASH RIVER	IMPAIRED BIOTIC COMMUNITIES
LOWER WABASH RIVER	51201111903	KNOX	INB11K3_01	WABASH RIVER	NUTRIENTS

BASIN	HYDROLOGIC UNIT CODE	COUNTY	ASSESSMENT UNIT ID	ASSESSMENT UNIT NAME	CAUSE OF IMPAIRMENT
LOWER WABASH RIVER	5120111150020	SULLIVAN	INB11P1028_00	TURTLE CREEK RESERVOIR	PCBS (FISH TISSUE)
LOWER WABASH RIVER	51201130201	KNOX	INB1321_01	WABASH RIVER	PCBS (FISH TISSUE)
LOWER WABASH RIVER	51201130202	KNOX	INB1322_03	SWAN POND DITCH	E. COLI
LOWER WABASH RIVER	51201130202	KNOX	INB1322_03	SWAN POND DITCH	IMPAIRED BIOTIC COMMUNITIES
LOWER WABASH RIVER	51201130204	KNOX	INB1324_01	WABASH RIVER	PCBS (FISH TISSUE)
LOWER WABASH RIVER	51201130206	KNOX	INB1326_01	WABASH RIVER	PCBS (FISH TISSUE)
LOWER WABASH RIVER	51201130301	GIBSON	INB1331_01	BROWN DITCH	IMPAIRED BIOTIC COMMUNITIES
LOWER WABASH RIVER	51201130301	GIBSON	INB1331_01	BROWN DITCH	E. COLI
LOWER WABASH RIVER	51201130301	GIBSON	INB1331_T1003	BROWN DITCH - UNNAMED TRIBUTARY	E. COLI
LOWER WABASH RIVER	51201130301	GIBSON	INB1331_T1003	BROWN DITCH - UNNAMED TRIBUTARY	IMPAIRED BIOTIC COMMUNITIES
LOWER WABASH RIVER	51201130304	GIBSON	INB1334_01	WABASH RIVER	PCBS (FISH TISSUE)
LOWER WABASH RIVER	51201130305	GIBSON	INB1335_03	WABASH RIVER	PCBS (FISH TISSUE)
LOWER WABASH RIVER	51201130501	GIBSON	INB1351_01	HIGGINBOTHAM DITCH	IMPAIRED BIOTIC COMMUNITIES
LOWER WABASH RIVER	51201130501	GIBSON	INB1351_01	HIGGINBOTHAM DITCH	E. COLI
LOWER WABASH RIVER	51201130501	GIBSON	INB1351_T1001	SKELTON BRANCH	IMPAIRED BIOTIC COMMUNITIES
LOWER WABASH RIVER	51201130501	GIBSON	INB1351_T1001	SKELTON BRANCH	E. COLI
LOWER WABASH RIVER	51201130501	GIBSON	INB1351_T1002	HIGGINBOTHAM DITCH	E. COLI
LOWER WABASH RIVER	51201130501	GIBSON	INB1351_T1002	HIGGINBOTHAM DITCH	IMPAIRED BIOTIC COMMUNITIES
LOWER WABASH RIVER	51201130501	GIBSON	INB1351_T1003	JOHNSON DRAIN	IMPAIRED BIOTIC COMMUNITIES
LOWER WABASH RIVER	51201130501	GIBSON	INB1351_T1003	JOHNSON DRAIN	E. COLI
LOWER WABASH RIVER	51201130503	POSEY	INB1353_T1002	BLACK RIVER, SOUTHEAST TRIBUTARY	E. COLI
LOWER WABASH RIVER	51201130503	POSEY	INB1353_T1002	BLACK RIVER, SOUTHEAST TRIBUTARY	IMPAIRED BIOTIC COMMUNITIES
LOWER WABASH RIVER	51201130601	GIBSON	INB1361_01	WABASH RIVER	PCBS (FISH TISSUE)
LOWER WABASH RIVER	51201130602	POSEY	INB1362_01	WABASH RIVER	PCBS (FISH TISSUE)
LOWER WABASH RIVER	51201130603	POSEY	INB1363_02	WABASH RIVER	PCBS (FISH TISSUE)
LOWER WABASH RIVER	51201130703	POSEY	INB1373_T1009	CLEAR CREEK	E. COLI

BASIN	HYDROLOGIC UNIT CODE	COUNTY	ASSESSMENT UNIT ID	ASSESSMENT UNIT NAME	CAUSE OF IMPAIRMENT
LOWER WABASH RIVER	51201130706	VANDERBURGH	INB1376_01	LITTLE CREEK	E. COLI
LOWER WABASH RIVER	51201130706	VANDERBURGH	INB1376_01	LITTLE CREEK	IMPAIRED BIOTIC COMMUNITIES
LOWER WABASH RIVER	51201130706	VANDERBURGH	INB1376_T1001	LITTLE CREEK - UNNAMED TRIBUTARY	E. COLI
LOWER WABASH RIVER	51201130706	VANDERBURGH	INB1376_T1002	LITTLE CREEK - UNNAMED TRIBUTARY	E. COLI
LOWER WABASH RIVER	51201130706	VANDERBURGH	INB1376_T1003	LITTLE CREEK - UNNAMED TRIBUTARY	E. COLI
LOWER WABASH RIVER	51201130706	POSEY	INB1376_T1004	WOLF CREEK	IMPAIRED BIOTIC COMMUNITIES
LOWER WABASH RIVER	51201130707	POSEY	INB1377_01	LITTLE CREEK	PH
LOWER WABASH RIVER	51201130707	POSEY	INB1377_01	LITTLE CREEK	NUTRIENTS
LOWER WABASH RIVER	51201130707	POSEY	INB1377_T1003	LITTLE CREEK - UNNAMED TRIBUTARY	PH
LOWER WABASH RIVER	51201130707	POSEY	INB1377_T1003	LITTLE CREEK - UNNAMED TRIBUTARY	NUTRIENTS
LOWER WABASH RIVER	51201130709	POSEY	INB1379_01	BIG CREEK	IMPAIRED BIOTIC COMMUNITIES
LOWER WABASH RIVER	51201130709	POSEY	INB1379_T1007	ALEXANDER CREEK	IMPAIRED BIOTIC COMMUNITIES
LOWER WABASH RIVER	51201130709	POSEY	INB1379_T1009	LARGE DRAIN	IMPAIRED BIOTIC COMMUNITIES
LOWER WABASH RIVER	51201130709	POSEY	INB1379_T1011	WABASH RIVER - UNNAMED TRIBUTARY	IMPAIRED BIOTIC COMMUNITIES
LOWER WABASH RIVER	51201130801	POSEY	INB1381_01	WABASH RIVER	PCBS (FISH TISSUE)
LOWER WABASH RIVER	51201130803	POSEY	INB1383_01	WABASH RIVER	PCBS (FISH TISSUE)
LOWER WABASH RIVER	51201130803	POSEY	INB1383_T1005	HAWTHORNE CREEK	E. COLI
LOWER WABASH RIVER	51201130804	POSEY	INB1384_01	WABASH RIVER	PCBS (FISH TISSUE)
LOWER WABASH RIVER	51201130805	POSEY	INB1385_01	WABASH RIVER	PCBS (FISH TISSUE)
LOWER WABASH RIVER	51201130901	POSEY	INB1391_01	WABASH RIVER	PCBS (FISH TISSUE)
LOWER WABASH RIVER	51201130902	POSEY	INB1392_01	WABASH RIVER	PCBS (FISH TISSUE)
LOWER WABASH RIVER	51201130902	POSEY	INB1392_01	WABASH RIVER	IMPAIRED BIOTIC COMMUNITIES
LOWER WABASH RIVER	51201130903	POSEY	INB1393_01	WABASH RIVER	PCBS (FISH TISSUE)
LOWER WABASH RIVER	51201130903	POSEY	INB1394_01	WABASH RIVER	PCBS (FISH TISSUE)
GREAT LAKES	40400010102	LAPORTE	INC0112G_G1092	LAKE MICHIGAN SHORELINE-LAPORTE	PCBS (FISH TISSUE)
GREAT LAKES	40400010102	LAPORTE	INC0112G_G1092	LAKE MICHIGAN SHORELINE-LAPORTE	TOTAL MERCURY (FISH TISSUE)
GREAT LAKES	40400010104	LAPORTE	INC0114_T1006	DINGLER LAKE INLET	E. COLI

BASIN	HYDROLOGIC UNIT CODE	COUNTY	ASSESSMENT UNIT ID	ASSESSMENT UNIT NAME	CAUSE OF IMPAIRMENT
GREAT LAKES	40400010105	LAPORTE	INC0115_01	TRAIL CREEK	PCBS (FISH TISSUE)
GREAT LAKES	40400010105	LAPORTE	INC0115_01	TRAIL CREEK	TOTAL MERCURY (FISH TISSUE)
GREAT LAKES	40400010204	LAPORTE	INC0124_T1001	SPRING CREEK - UNNAMED TRIBUTARY	E. COLI
GREAT LAKES	40400010204	LAPORTE	INC0124_T1001A	SPRING CREEK - UNNAMED TRIBUTARY	E. COLI
GREAT LAKES	40400010204	LAPORTE	INC0124_T1001B	SPRING CREEK - UNNAMED TRIBUTARY	E. COLI
GREAT LAKES	40400010204	LAPORTE	INC0124_T1001B1	SPRING CREEK - UNNAMED TRIBUTARY	E. COLI
GREAT LAKES	40400010204	LAPORTE	INC0124_T1001B2	SPRING CREEK - UNNAMED TRIBUTARY	E. COLI
GREAT LAKES	40400010204	LA PORTE	INC0124_T1002	SPRING CREEK - UNNAMED TRIBUTARY	IMPAIRED BIOTIC COMMUNITIES
GREAT LAKES	40400010204	LAPORTE	INC0124_T1002A	SPRING CREEK - UNNAMED TRIBUTARY	E. COLI
GREAT LAKES	40400010204	LAPORTE	INC0124_T1002B	SPRING CREEK - UNNAMED TRIBUTARY	E. COLI
GREAT LAKES	40400010204	LAPORTE	INC0124_T1003	SPRING CREEK - UNNAMED TRIBUTARY	E. COLI
GREAT LAKES	40400010205	LAPORTE	INC0125_02A	GALENA RIVER - UNNAMED TRIBUTARY	E. COLI
GREAT LAKES	40400010205	LAPORTE	INC0125_02B	GALENA RIVER - UNNAMED TRIBUTARY	E. COLI
GREAT LAKES	40400010205	LAPORTE	INC0125_02B1	GALENA RIVER - UNNAMED TRIBUTARY	E. COLI
GREAT LAKES	40400010205	LAPORTE	INC0125_02C	GALENA RIVER - UNNAMED TRIBUTARY	E. COLI
GREAT LAKES	40400010205	LAPORTE	INC0125_02D	GALENA RIVER - UNNAMED TRIBUTARY	E. COLI
GREAT LAKES	40400010205	LAPORTE	INC0125_02E	GALENA RIVER - UNNAMED TRIBUTARY	E. COLI
GREAT LAKES	40400010205	LAPORTE	INC0125_T1001A	GALENA RIVER - UNNAMED TRIBUTARY	E. COLI
GREAT LAKES	40400010205	LAPORTE	INC0125_T1001A1	GALENA RIVER - UNNAMED TRIBUTARY	E. COLI
GREAT LAKES	40400010205	LAPORTE	INC0125_T1001A2	GALENA RIVER - UNNAMED TRIBUTARY	E. COLI
GREAT LAKES	40400010205	LAPORTE	INC0125_T1001B	GALENA RIVER - UNNAMED TRIBUTARY	E. COLI
GREAT LAKES	40400010205	LAPORTE	INC0125_T1002A	GALENA RIVER - UNNAMED TRIBUTARY	E. COLI
GREAT LAKES	40400010205	LAPORTE	INC0125_T1002A1	GALENA RIVER - UNNAMED TRIBUTARY	E. COLI
GREAT LAKES	40400010205	LAPORTE	INC0125_T1002B	GALENA RIVER - UNNAMED TRIBUTARY	E. COLI
GREAT LAKES	40400010205	LAPORTE	INC0125_T1002C	GALENA RIVER - UNNAMED TRIBUTARY	E. COLI
GREAT LAKES	40400010205	LAPORTE	INC0125_T1003	GALENA RIVER - UNNAMED TRIBUTARY	E. COLI
GREAT LAKES	40400010205	LAPORTE	INC0125_T1004	GALENA RIVER - UNNAMED TRIBUTARY	E. COLI
GREAT LAKES	40400010205	LAPORTE	INC0125_T1005	WARRICK DITCH	E. COLI
GREAT LAKES	40400010205	LAPORTE	INC0125_T1007	GALENA RIVER - UNNAMED TRIBUTARY	E. COLI

BASIN	HYDROLOGIC UNIT CODE	COUNTY	ASSESSMENT UNIT ID	ASSESSMENT UNIT NAME	CAUSE OF IMPAIRMENT
GREAT LAKES	40400010205	LAPORTE	INC0125_T1008	GALENA RIVER - UNNAMED TRIBUTARY	E. COLI
GREAT LAKES	40400010205	LAPORTE	INC0125_T1008C	GALENA RIVER - UNNAMED TRIBUTARY	E. COLI
GREAT LAKES	40400010205	LAPORTE	INC0125_T1009	GALENA RIVER - UNNAMED TRIBUTARY	E. COLI
GREAT LAKES	40400010205	LAPORTE	INC0125_T1010	GALENA RIVER - UNNAMED TRIBUTARY	E. COLI
GREAT LAKES	40400010301	PORTER	INC0131_T1001	SALT CREEK - UNNAMED TRIBUTARY	E. COLI
GREAT LAKES	40400010301	PORTER	INC0131_T1002	SALT CREEK - UNNAMED TRIBUTARY	E. COLI
GREAT LAKES	40400010302	PORTER	INC0132_T1007	BEAUTY CREEK	E. COLI
GREAT LAKES	40400010302	PORTER	INC0132_T1008	SALT CREEK - UNNAMED TRIBUTARY	E. COLI
GREAT LAKES	40400010302	PORTER	INC0132_T1008	SALT CREEK - UNNAMED TRIBUTARY	IMPAIRED BIOTIC COMMUNITIES
GREAT LAKES	40400010303	PORTER	INC0133_T1031	SALT CREEK	IMPAIRED BIOTIC COMMUNITIES
GREAT LAKES	40400010401	LAPORTE	INC0141_01	LITTLE CALUMET RIVER, EAST ARM	DISSOLVED OXYGEN
GREAT LAKES	40400010401	LAPORTE	INC0141_01	LITTLE CALUMET RIVER, EAST ARM	IMPAIRED BIOTIC COMMUNITIES
GREAT LAKES	40400010401	LAPORTE	INC0141_T1001	LITTLE CALUMET RIVER, EAST ARM - UNNAMED TRIBUTARY	DISSOLVED OXYGEN
GREAT LAKES	40400010401	PORTER	INC0141_T1002	LITTLE CALUMET RIVER, EAST ARM - UNNAMED TRIBUTARY	IMPAIRED BIOTIC COMMUNITIES
GREAT LAKES	40400010401	LAPORTE	INC0141_T1003	REYNOLDS CREEK	IMPAIRED BIOTIC COMMUNITIES
GREAT LAKES	40400010401	LAPORTE	INC0141_T1004	LITTLE CALUMET RIVER, EAST ARM - UNNAMED TRIBUTARY	E. COLI
GREAT LAKES	40400010401	LAPORTE	INC0141_T1004	LITTLE CALUMET RIVER, EAST ARM - UNNAMED TRIBUTARY	IMPAIRED BIOTIC COMMUNITIES
GREAT LAKES	40400010303	PORTER	INC0142_01	LITTLE CALUMET RIVER, EAST ARM	IMPAIRED BIOTIC COMMUNITIES
GREAT LAKES	40400010303	PORTER	INC0142_01	LITTLE CALUMET RIVER, EAST ARM	DISSOLVED OXYGEN
GREAT LAKES	40400010303	PORTER	INC0142_01	LITTLE CALUMET RIVER, EAST ARM	NUTRIENTS
GREAT LAKES	40400010303	PORTER	INC0142_T1001	LITTLE CALUMET RIVER, EAST ARM - UNNAMED TRIBUTARY	DISSOLVED OXYGEN
GREAT LAKES	40400010303	PORTER	INC0142_T1001	LITTLE CALUMET RIVER, EAST ARM - UNNAMED TRIBUTARY	IMPAIRED BIOTIC COMMUNITIES
GREAT LAKES	40400010303	PORTER	INC0142_T1001	LITTLE CALUMET RIVER, EAST ARM - UNNAMED TRIBUTARY	NUTRIENTS
GREAT LAKES	40400010303	PORTER	INC0142_T1001	LITTLE CALUMET RIVER, EAST ARM - UNNAMED TRIBUTARY	E. COLI
GREAT LAKES	40400010303	PORTER	INC0142_T1002	LITTLE CALUMET RIVER, EAST ARM - UNNAMED TRIBUTARY	E. COLI
GREAT LAKES	40400010303	PORTER	INC0142_T1002	LITTLE CALUMET RIVER, EAST ARM - UNNAMED TRIBUTARY	IMPAIRED BIOTIC COMMUNITIES
GREAT LAKES	40400010402	PORTER	INC0142_T1003	LITTLE CALUMET RIVER, EAST ARM - UNNAMED TRIBUTARY	E. COLI
GREAT LAKES	40400010402	PORTER	INC0142_T1003	LITTLE CALUMET RIVER, EAST ARM - UNNAMED TRIBUTARY	IMPAIRED BIOTIC COMMUNITIES

BASIN	HYDROLOGIC UNIT CODE	COUNTY	ASSESSMENT UNIT ID	ASSESSMENT UNIT NAME	CAUSE OF IMPAIRMENT
GREAT LAKES	40400010402	PORTER	INC0142_T1004	LITTLE CALUMET RIVER, EAST ARM - UNNAMED TRIBUTARY	IMPAIRED BIOTIC COMMUNITIES
GREAT LAKES	40400010402	PORTER	INC0142_T1004	LITTLE CALUMET RIVER, EAST ARM - UNNAMED TRIBUTARY	NUTRIENTS
GREAT LAKES	40400010402	PORTER	INC0142_T1004	LITTLE CALUMET RIVER, EAST ARM - UNNAMED TRIBUTARY	DISSOLVED OXYGEN
GREAT LAKES	40400010402	PORTER	INC0142_T1004	LITTLE CALUMET RIVER, EAST ARM - UNNAMED TRIBUTARY	E. COLI
GREAT LAKES	40400010403	PORTER	INC0143_04	LITTLE CALUMET RIVER, EAST ARM	PCBS (FISH TISSUE)
GREAT LAKES	40400010403	PORTER	INC0143_04	LITTLE CALUMET RIVER, EAST ARM	IMPAIRED BIOTIC COMMUNITIES
GREAT LAKES	40400010403	PORTER	INC0143_T1002	WILLOW CREEK (UPSTREAM F CHRISMAN DITCH)	DISSOLVED OXYGEN
GREAT LAKES	40400010403	PORTER	INC0143_T1005	LITTLE CALUMET RIVER, EAST ARM - UNNAMED TRIBUTARY	IMPAIRED BIOTIC COMMUNITIES
GREAT LAKES	40400010403	PORTER	INC0143_T1005	LITTLE CALUMET RIVER, EAST ARM - UNNAMED TRIBUTARY	NUTRIENTS
GREAT LAKES	40400010403	PORTER	INC0143_T1005	LITTLE CALUMET RIVER, EAST ARM - UNNAMED TRIBUTARY	DISSOLVED OXYGEN
GREAT LAKES	40400010403	PORTER	INC0143_T1005	LITTLE CALUMET RIVER, EAST ARM - UNNAMED TRIBUTARY	CHLORIDE
GREAT LAKES	40400010403	PORTER	INC0143_T1005	LITTLE CALUMET RIVER, EAST ARM - UNNAMED TRIBUTARY	E. COLI
GREAT LAKES	40400010403	PORTER	INC0143_T1006	COFFEE CREEK	DISSOLVED OXYGEN
GREAT LAKES	40400010403	PORTER	INC0143_T1006	COFFEE CREEK	IMPAIRED BIOTIC COMMUNITIES
GREAT LAKES	40400010403	PORTER	INC0143_T1006	COFFEE CREEK	E. COLI
GREAT LAKES	40400010403	PORTER	INC0143_T1007	COFFEE CREEK - UNNAMED TRIBUTARY	NUTRIENTS
GREAT LAKES	40400010403	PORTER	INC0143_T1007	COFFEE CREEK - UNNAMED TRIBUTARY	DISSOLVED OXYGEN
GREAT LAKES	40400010403	PORTER	INC0143_T1007	COFFEE CREEK - UNNAMED TRIBUTARY	IMPAIRED BIOTIC COMMUNITIES
GREAT LAKES	40400010403	PORTER	INC0143_T1008	PETERSON DITCH	DISSOLVED OXYGEN
GREAT LAKES	40400010403	PORTER	INC0143_T1008	PETERSON DITCH	E. COLI
GREAT LAKES	40400010403	PORTER	INC0143_T1008	PETERSON DITCH	IMPAIRED BIOTIC COMMUNITIES
GREAT LAKES	40400010508	LAKE	INC0158_T1005	LITTLE CALUMET RIVER	PCBS (FISH TISSUE)
GREAT LAKES	40400010509	PORTER	INC0159_01	LITTLE CALUMET RIVER	PCBS (FISH TISSUE)
GREAT LAKES	40400010509	PORTER	INC0159_02	LITTLE CALUMET RIVER	PCBS (FISH TISSUE)
GREAT LAKES	40400010509	PORTER	INC0159_T1001	WILLOW CREEK	DISSOLVED OXYGEN
GREAT LAKES	40400010509	PORTER	INC0159_T1001	WILLOW CREEK	PCBS (FISH TISSUE)
GREAT LAKES	40400010601	PORTER	INC0161_01	BROWN DITCH	E. COLI

BASIN	HYDROLOGIC UNIT CODE	COUNTY	ASSESSMENT UNIT ID	ASSESSMENT UNIT NAME	CAUSE OF IMPAIRMENT
GREAT LAKES	40400010601	PORTER	INC0161_02	BROWN DITCH	E. COLI
GREAT LAKES	40400010601	LAPORTE	INC0161_T1001	KINTZELE DITCH	E. COLI
GREAT LAKES	40400010602	PORTER	INC0162_03	DUNES CREEK	E. COLI
GREAT LAKES	40400010602	PORTER	INC0162_03	DUNES CREEK	IMPAIRED BIOTIC COMMUNITIES
GREAT LAKES	40400010603	LAKE	INC0163_T1001	INDIANA HARBOR CANAL	PCBS (FISH TISSUE)
GREAT LAKES	40400010603	LAKE	INC0163_T1001	INDIANA HARBOR CANAL	IMPAIRED BIOTIC COMMUNITIES
GREAT LAKES	40400010603	LAKE	INC0163_T1001	INDIANA HARBOR CANAL	OIL AND GREASE
GREAT LAKES	40400010603	LAKE	INC0163_T1001	INDIANA HARBOR CANAL	E. COLI
GREAT LAKES	40400010603	LAKE	INC0163_T1002	MICHIGAN, LAKE - UNNAMED TRIBUTARY	IMPAIRED BIOTIC COMMUNITIES
GREAT LAKES	40400010603	LAKE	INC0163G_G1074	MICHIGAN, LAKE	TOTAL MERCURY (FISH TISSUE)
GREAT LAKES	40400010603	LAKE	INC0163G_G1074	MICHIGAN, LAKE	PCBS (FISH TISSUE)
GREAT LAKES	40400010603	LAKE	INC0163G_G1075	MICHIGAN, LAKE	PCBS (FISH TISSUE)
GREAT LAKES	40400010603	LAKE	INC0163G_G1075	MICHIGAN, LAKE	TOTAL MERCURY (FISH TISSUE)
GREAT LAKES	40400010603	LAKE	INC0163G_G1078	MICHIGAN, LAKE	PCBS (FISH TISSUE)
GREAT LAKES	40400010603	LAKE	INC0163G_G1078	MICHIGAN, LAKE (SHORELINE)	FREE CYANIDE
GREAT LAKES	40400010603	LAKE	INC0163G_G1078	MICHIGAN, LAKE	TOTAL MERCURY (FISH TISSUE)
GREAT LAKES	40400010602	PORTER	INC0163G_G1093	MICHIGAN, LAKE	PCBS (FISH TISSUE)
GREAT LAKES	40400010602	PORTER	INC0163G_G1093	MICHIGAN, LAKE	TOTAL MERCURY (FISH TISSUE)
GREAT LAKES	4040001020020	LAKE	INC01P1002_00	MARQUETTE PARK LAGOONS (WEST)	PCBS (FISH TISSUE)
GREAT LAKES	4040001020010	LAKE	INC01P1019_00	WOLF LAKE	PHOSPHORUS
GREAT LAKES	4040001020020	LAKE	INC01P1083_00	MARQUETTE PARK LAGOONS (EAST)	PCBS (FISH TISSUE)
OHIO RIVER TRIBUTARIES	51402010102	PERRY	INE0112_T1007	NEGLIE CREEK - UNNAMED TRIBUTARY	IMPAIRED BIOTIC COMMUNITIES
OHIO RIVER TRIBUTARIES	51402010102	PERRY	INE0112_T1007	NEGLIE CREEK - UNNAMED TRIBUTARY	DISSOLVED OXYGEN
OHIO RIVER TRIBUTARIES	51402010103	PERRY	INE0113_01	DEER CREEK	DISSOLVED OXYGEN
OHIO RIVER TRIBUTARIES	51402010103	PERRY	INE0113_02	DEER CREEK	DISSOLVED OXYGEN
OHIO RIVER TRIBUTARIES	51402010301	PERRY	INE0131_T1003	TIGE CREEK (UPSTREAM OF I-64)	IMPAIRED BIOTIC COMMUNITIES
OHIO RIVER TRIBUTARIES	51402010301	PERRY	INE0131_T1008	WINDING BRANCH (DOWNSTREAM OF CELINA LAKE)	IMPAIRED BIOTIC COMMUNITIES

BASIN	HYDROLOGIC UNIT CODE	COUNTY	ASSESSMENT UNIT ID	ASSESSMENT UNIT NAME	CAUSE OF IMPAIRMENT
OHIO RIVER TRIBUTARIES	51402010302	PERRY	INE0132_T1004A	LITTLE SULPHUR CREEK	IMPAIRED BIOTIC COMMUNITIES
OHIO RIVER TRIBUTARIES	51402010302	PERRY	INE0132_T1007A	WHEATLEY CREEK	IMPAIRED BIOTIC COMMUNITIES
OHIO RIVER TRIBUTARIES	51402010303	PERRY	INE0133_01	MIDDLE FORK ANDERSON RIVER	DISSOLVED OXYGEN
OHIO RIVER TRIBUTARIES	51402010303	PERRY	INE0133_01	MIDDLE FORK ANDERSON RIVER	E. COLI
OHIO RIVER TRIBUTARIES	51402010303	PERRY	INE0133_02	MIDDLE FORK ANDERSON RIVER	DISSOLVED OXYGEN
OHIO RIVER TRIBUTARIES	51402010303	PERRY	INE0133_02	MIDDLE FORK ANDERSON RIVER	E. COLI
OHIO RIVER TRIBUTARIES	51402010303	PERRY	INE0133_03	MIDDLE FORK ANDERSON RIVER	DISSOLVED OXYGEN
OHIO RIVER TRIBUTARIES	51402010303	PERRY	INE0133_03	MIDDLE FORK ANDERSON RIVER	E. COLI
OHIO RIVER TRIBUTARIES	51402010303	PERRY	INE0133_04	MIDDLE FORK ANDERSON RIVER	DISSOLVED OXYGEN
OHIO RIVER TRIBUTARIES	51402010303	PERRY	INE0133_04	MIDDLE FORK ANDERSON RIVER	E. COLI
OHIO RIVER TRIBUTARIES	51402010304	PERRY	INE0134_01	MIDDLE FORK ANDERSON CREEK	IMPAIRED BIOTIC COMMUNITIES
OHIO RIVER TRIBUTARIES	51402010304	PERRY	INE0134_03	MIDDLE FORK ANDERSON RIVER	IMPAIRED BIOTIC COMMUNITIES
OHIO RIVER TRIBUTARIES	51402010304	PERRY	INE0134_T1001A	THEIS CREEK	IMPAIRED BIOTIC COMMUNITIES
OHIO RIVER TRIBUTARIES	51402010304	PERRY	INE0134_T1007	KRAUS CREEK	IMPAIRED BIOTIC COMMUNITIES
OHIO RIVER TRIBUTARIES	51402010401	CRAWFORD	INE0141_01	ANDERSON RIVER	IMPAIRED BIOTIC COMMUNITIES
OHIO RIVER TRIBUTARIES	51402010401	DUBOIS	INE0141_02	ANDERSON RIVER	IMPAIRED BIOTIC COMMUNITIES
OHIO RIVER TRIBUTARIES	51402010401	CRAWFORD	INE0141_T1001	MITCHELL CREEK	IMPAIRED BIOTIC COMMUNITIES
OHIO RIVER TRIBUTARIES	51402010402	DUBOIS	INE0142_01	HURRICANE CREEK	DISSOLVED OXYGEN
OHIO RIVER TRIBUTARIES	51402010402	DUBOIS	INE0142_01	HURRICANE CREEK	IMPAIRED BIOTIC COMMUNITIES
OHIO RIVER TRIBUTARIES	51402010402	DUBOIS	INE0142_01	HURRICANE CREEK	E. COLI
OHIO RIVER TRIBUTARIES	51402010402	PERRY	INE0142_02	HURRICANE CREEK	DISSOLVED OXYGEN
OHIO RIVER TRIBUTARIES	51402010402	PERRY	INE0142_02	HURRICANE CREEK	E. COLI
OHIO RIVER TRIBUTARIES	51402010402	PERRY	INE0142_02	HURRICANE CREEK	IMPAIRED BIOTIC COMMUNITIES
OHIO RIVER TRIBUTARIES	51402010402	PERRY	INE0142_03	HURRICANE CREEK	E. COLI
OHIO RIVER TRIBUTARIES	51402010402	PERRY	INE0142_03	HURRICANE CREEK	DISSOLVED OXYGEN
OHIO RIVER TRIBUTARIES	51402010402	PERRY	INE0142_03	HURRICANE CREEK	IMPAIRED BIOTIC COMMUNITIES

BASIN	HYDROLOGIC UNIT CODE	COUNTY	ASSESSMENT UNIT ID	ASSESSMENT UNIT NAME	CAUSE OF IMPAIRMENT
OHIO RIVER TRIBUTARIES	51402010403	PERRY	INE0143_T1008	ROCKHOUSE BRANCH	IMPAIRED BIOTIC COMMUNITIES
OHIO RIVER TRIBUTARIES	51402010404	PERRY	INE0144_T1007	CROOKS HOLLOW CREEK	IMPAIRED BIOTIC COMMUNITIES
OHIO RIVER TRIBUTARIES	51402010404	PERRY	INE0144_T1008	CROOKS HOLLOW CREEK	IMPAIRED BIOTIC COMMUNITIES
OHIO RIVER TRIBUTARIES	51402010404	SPENCER	INE0144_T1011	SWINGING CREEK - UNNAMED TRIBUTARY (MEINARD HOLLOW)	IMPAIRED BIOTIC COMMUNITIES
OHIO RIVER TRIBUTARIES	51402010404	PERRY	INE0144_T1015	LANMAN RUN	IMPAIRED BIOTIC COMMUNITIES
OHIO RIVER TRIBUTARIES	51402010405	PERRY	INE0145_01	ANDERSON RIVER	E. COLI
OHIO RIVER TRIBUTARIES	51402010405	PERRY	INE0145_01	ANDERSON RIVER	DISSOLVED OXYGEN
OHIO RIVER TRIBUTARIES	51402010404	SPENCER	INE0145_02	ANDERSON RIVER	IMPAIRED BIOTIC COMMUNITIES
OHIO RIVER TRIBUTARIES	51402010405	SPENCER	INE0145_02	ANDERSON RIVER	E. COLI
OHIO RIVER TRIBUTARIES	51402010405	SPENCER	INE0145_02	ANDERSON RIVER	DISSOLVED OXYGEN
OHIO RIVER TRIBUTARIES	51402010405	SPENCER	INE0145_03	ANDERSON RIVER	E. COLI
OHIO RIVER TRIBUTARIES	51402010405	SPENCER	INE0145_03	ANDERSON RIVER	DISSOLVED OXYGEN
OHIO RIVER TRIBUTARIES	51402010405	PERRY	INE0145_04	ANDERSON RIVER	IMPAIRED BIOTIC COMMUNITIES
OHIO RIVER TRIBUTARIES	51402010405	PERRY	INE0145_04	ANDERSON RIVER	E. COLI
OHIO RIVER TRIBUTARIES	51402010405	PERRY	INE0145_04	ANDERSON RIVER	DISSOLVED OXYGEN
OHIO RIVER TRIBUTARIES	51402010405	SPENCER	INE0145_05	ANDERSON RIVER	TOTAL MERCURY (FISH TISSUE)
OHIO RIVER TRIBUTARIES	51402010405	SPENCER	INE0145_06	ANDERSON RIVER	IMPAIRED BIOTIC COMMUNITIES
OHIO RIVER TRIBUTARIES	51402010405	SPENCER	INE0145_06	ANDERSON RIVER	TOTAL MERCURY (FISH TISSUE)
OHIO RIVER TRIBUTARIES	51402010405	SPENCER	INE0145_06	ANDERSON RIVER	PCBS (FISH TISSUE)
OHIO RIVER TRIBUTARIES	51402010405	SPENCER	INE0145_07	ANDERSON RIVER	PCBS (FISH TISSUE)
OHIO RIVER TRIBUTARIES	51402010405	SPENCER	INE0145_07	ANDERSON RIVER	TOTAL MERCURY (FISH TISSUE)
OHIO RIVER TRIBUTARIES	51402010405	SPENCER	INE0145_07	ANDERSON RIVER	IMPAIRED BIOTIC COMMUNITIES
OHIO RIVER TRIBUTARIES	51402010405	SPENCER	INE0145_T1001	ANDERSON RIVER	IMPAIRED BIOTIC COMMUNITIES
OHIO RIVER TRIBUTARIES	51402010501	SPENCER	INE0151_02	CROOKED CREEK	CHLORIDE
OHIO RIVER TRIBUTARIES	51402010501	SPENCER	INE0151_02	CROOKED CREEK	DISSOLVED OXYGEN
OHIO RIVER TRIBUTARIES	51402010501	SPENCER	INE0151_02	CROOKED CREEK	E. COLI

BASIN	HYDROLOGIC UNIT CODE	COUNTY	ASSESSMENT UNIT ID	ASSESSMENT UNIT NAME	CAUSE OF IMPAIRMENT
OHIO RIVER TRIBUTARIES	51402010501	SPENCER	INE0151_03	CROOKED CREEK	E. COLI
OHIO RIVER TRIBUTARIES	51402010501	SPENCER	INE0151_04	CROOKED CREEK	E. COLI
OHIO RIVER TRIBUTARIES	51402010503	SPENCER	INE0153_01	CROOKED CREEK	DISSOLVED OXYGEN
OHIO RIVER TRIBUTARIES	51402010503	SPENCER	INE0153_01	CROOKED CREEK	E. COLI
OHIO RIVER TRIBUTARIES	51402010503	SPENCER	INE0153_02	CROOKED CREEK	DISSOLVED OXYGEN
OHIO RIVER TRIBUTARIES	51402010503	SPENCER	INE0153_02	CROOKED CREEK	E. COLI
OHIO RIVER TRIBUTARIES	51402010503	SPENCER	INE0153_03	CROOKED CREEK	DISSOLVED OXYGEN
OHIO RIVER TRIBUTARIES	51402010503	SPENCER	INE0153_03	CROOKED CREEK	E. COLI
OHIO RIVER TRIBUTARIES	51402010503	SPENCER	INE0153_04	CROOKED CREEK	E. COLI
OHIO RIVER TRIBUTARIES	51402010503	SPENCER	INE0153_04	CROOKED CREEK	DISSOLVED OXYGEN
OHIO RIVER TRIBUTARIES	51402010503	SPENCER	INE0153_05	CROOKED CREEK	E. COLI
OHIO RIVER TRIBUTARIES	51402010503	SPENCER	INE0153_05	CROOKED CREEK	DISSOLVED OXYGEN
OHIO RIVER TRIBUTARIES	51402010503	SPENCER	INE0153_06	CROOKED CREEK	E. COLI
OHIO RIVER TRIBUTARIES	51402010503	SPENCER	INE0153_06	CROOKED CREEK	DISSOLVED OXYGEN
OHIO RIVER TRIBUTARIES	51402010503	SPENCER	INE0153_07	CROOKED CREEK	E. COLI
OHIO RIVER TRIBUTARIES	51402010503	SPENCER	INE0153_07	CROOKED CREEK	DISSOLVED OXYGEN
OHIO RIVER TRIBUTARIES	51402010503	SPENCER	INE0153_08	CROOKED CREEK	E. COLI
OHIO RIVER TRIBUTARIES	51402010503	SPENCER	INE0153_08	CROOKED CREEK	DISSOLVED OXYGEN
OHIO RIVER TRIBUTARIES	51402010503	SPENCER	INE0153_09	CROOKED CREEK	DISSOLVED OXYGEN
OHIO RIVER TRIBUTARIES	51402010503	SPENCER	INE0153_09	CROOKED CREEK	E. COLI
OHIO RIVER TRIBUTARIES	51402010503	SPENCER	INE0153_10	CROOKED CREEK	DISSOLVED OXYGEN
OHIO RIVER TRIBUTARIES	51402010503	SPENCER	INE0153_10	CROOKED CREEK	E. COLI
OHIO RIVER TRIBUTARIES	51402010503	SPENCER	INE0153_T1016	CROOKED CREEK - UNNAMED TRIBUTARY	IMPAIRED BIOTIC COMMUNITIES
OHIO RIVER TRIBUTARIES	51402010503	SPENCER	INE0153_T1017	CROOKED CREEK - UNNAMED TRIBUTARY	IMPAIRED BIOTIC COMMUNITIES
OHIO RIVER TRIBUTARIES	51402010503	SPENCER	INE0153_T1021	CROOKED CREEK - UNNAMED TRIBUTARY	E. COLI
OHIO RIVER TRIBUTARIES	51402010503	SPENCER	INE0153_T1021	CROOKED CREEK - UNNAMED TRIBUTARY	DISSOLVED OXYGEN

BASIN	HYDROLOGIC UNIT CODE	COUNTY	ASSESSMENT UNIT ID	ASSESSMENT UNIT NAME	CAUSE OF IMPAIRMENT
OHIO RIVER TRIBUTARIES	51402010703	SPENCER	INE0173_08	LITTLE SANDY CREEK	IMPAIRED BIOTIC COMMUNITIES
OHIO RIVER TRIBUTARIES	51402010703	SPENCER	INE0173_08	LITTLE SANDY CREEK	DISSOLVED OXYGEN
OHIO RIVER TRIBUTARIES	51402010703	SPENCER	INE0173_09	LITTLE SANDY CREEK	DISSOLVED OXYGEN
OHIO RIVER TRIBUTARIES	51402010703	SPENCER	INE0173_09	LITTLE SANDY CREEK	IMPAIRED BIOTIC COMMUNITIES
OHIO RIVER TRIBUTARIES	51402010703	SPENCER	INE0173_10	LITTLE SANDY CREEK	DISSOLVED OXYGEN
OHIO RIVER TRIBUTARIES	51402010703	SPENCER	INE0173_10	LITTLE SANDY CREEK	IMPAIRED BIOTIC COMMUNITIES
OHIO RIVER TRIBUTARIES	51402010703	SPENCER	INE0173_11	LITTLE SANDY CREEK	IMPAIRED BIOTIC COMMUNITIES
OHIO RIVER TRIBUTARIES	51402010703	SPENCER	INE0173_11	LITTLE SANDY CREEK	DISSOLVED OXYGEN
OHIO RIVER TRIBUTARIES	51402010703	SPENCER	INE0173_12	LITTLE SANDY CREEK	DISSOLVED OXYGEN
OHIO RIVER TRIBUTARIES	51402010703	SPENCER	INE0173_12	LITTLE SANDY CREEK	IMPAIRED BIOTIC COMMUNITIES
OHIO RIVER TRIBUTARIES	51402010703	SPENCER	INE0173_13	LITTLE SANDY CREEK	IMPAIRED BIOTIC COMMUNITIES
OHIO RIVER TRIBUTARIES	51402010703	SPENCER	INE0173_13	LITTLE SANDY CREEK	DISSOLVED OXYGEN
OHIO RIVER TRIBUTARIES	5140201070040	PERRY	INE0174_T1003A	ROCK RUN	IMPAIRED BIOTIC COMMUNITIES
OHIO RIVER TRIBUTARIES	5140201070070	SPENCER	INE0177_T1001A	NEST RUN	IMPAIRED BIOTIC COMMUNITIES
OHIO RIVER TRIBUTARIES	51402010801	SPENCER	INE0181_01	HONEY CREEK	E. COLI
OHIO RIVER TRIBUTARIES	51402010801	SPENCER	INE0181_02	HONEY CREEK	IMPAIRED BIOTIC COMMUNITIES
OHIO RIVER TRIBUTARIES	51402010801	SPENCER	INE0181_02	HONEY CREEK	DISSOLVED OXYGEN
OHIO RIVER TRIBUTARIES	51402010801	SPENCER	INE0181_T1001	HONEY CREEK - UNNAMED TRIBUTARY	E. COLI
OHIO RIVER TRIBUTARIES	51402010801	SPENCER	INE0181_T1002	HONEY CREEK - UNNAMED TRIBUTARY	E. COLI
OHIO RIVER TRIBUTARIES	51402010801	SPENCER	INE0181_T1003	HONEY CREEK - UNNAMED TRIBUTARY	E. COLI
OHIO RIVER TRIBUTARIES	51402010901	DUBOIS	INE0191_01	NORTH FORK LITTLE PIGEON CREEK	IMPAIRED BIOTIC COMMUNITIES
OHIO RIVER TRIBUTARIES	51402010901	DUBOIS	INE0191_02	NORTH FORK LITTLE PIGEON CREEK	IMPAIRED BIOTIC COMMUNITIES
OHIO RIVER TRIBUTARIES	51402010901	DUBOIS	INE0191_03	NORTH FORK LITTLE PIGEON CREEK	IMPAIRED BIOTIC COMMUNITIES
OHIO RIVER TRIBUTARIES	51402010901	DUBOIS	INE0191_T1002	NORTH FORK LITTLE PIGEON CREEK - UNNAMED TRIBUTARY	IMPAIRED BIOTIC COMMUNITIES
OHIO RIVER TRIBUTARIES	51402010905	WARRICK	INE0195_01	LITTLE PIGEON CREEK	DISSOLVED OXYGEN
OHIO RIVER TRIBUTARIES	51402010905	WARRICK	INE0195_01	LITTLE PIGEON CREEK	IMPAIRED BIOTIC COMMUNITIES

BASIN	HYDROLOGIC UNIT CODE	COUNTY	ASSESSMENT UNIT ID	ASSESSMENT UNIT NAME	CAUSE OF IMPAIRMENT
OHIO RIVER TRIBUTARIES	51402010905	WARRICK	INE0195_02	LITTLE PIGEON CREEK	IMPAIRED BIOTIC COMMUNITIES
OHIO RIVER TRIBUTARIES	51402010905	WARRICK	INE0195_02	LITTLE PIGEON CREEK	DISSOLVED OXYGEN
OHIO RIVER TRIBUTARIES	51402010905	WARRICK	INE0195_02	LITTLE PIGEON CREEK	E. COLI
OHIO RIVER TRIBUTARIES	51402010908	SPENCER	INE0198_01	LITTLE PIGEON CREEK	E. COLI
OHIO RIVER TRIBUTARIES	51402010908	SPENCER	INE0198_01	LITTLE PIGEON CREEK	DISSOLVED OXYGEN
OHIO RIVER TRIBUTARIES	51402010908	SPENCER	INE0198_01	LITTLE PIGEON CREEK	IMPAIRED BIOTIC COMMUNITIES
OHIO RIVER TRIBUTARIES	51402010908	WARRICK	INE0198_02	LITTLE PIGEON CREEK	IMPAIRED BIOTIC COMMUNITIES
OHIO RIVER TRIBUTARIES	51402010908	WARRICK	INE0198_02	LITTLE PIGEON CREEK	E. COLI
OHIO RIVER TRIBUTARIES	51402010908	WARRICK	INE0198_02	LITTLE PIGEON CREEK	DISSOLVED OXYGEN
OHIO RIVER TRIBUTARIES	51402010908	WARRICK	INE0198_03	LITTLE PIGEON CREEK	DISSOLVED OXYGEN
OHIO RIVER TRIBUTARIES	51402010908	WARRICK	INE0198_03	LITTLE PIGEON CREEK	E. COLI
OHIO RIVER TRIBUTARIES	51402010908	WARRICK	INE0198_03	LITTLE PIGEON CREEK	IMPAIRED BIOTIC COMMUNITIES
OHIO RIVER TRIBUTARIES	51402010908	WARRICK	INE0198_04	LITTLE PIGEON CREEK	DISSOLVED OXYGEN
OHIO RIVER TRIBUTARIES	51402010908	WARRICK	INE0198_04	LITTLE PIGEON CREEK	IMPAIRED BIOTIC COMMUNITIES
OHIO RIVER TRIBUTARIES	51402010908	WARRICK	INE0198_04	LITTLE PIGEON CREEK	E. COLI
OHIO RIVER TRIBUTARIES	51402010908	WARRICK	INE0198_05	LITTLE PIGEON CREEK	E. COLI
OHIO RIVER TRIBUTARIES	51402010908	WARRICK	INE0198_05	LITTLE PIGEON CREEK	DISSOLVED OXYGEN
OHIO RIVER TRIBUTARIES	51402010908	SPENCER	INE0198_06	LITTLE PIGEON CREEK	DISSOLVED OXYGEN
OHIO RIVER TRIBUTARIES	51402010908	SPENCER	INE0198_06	LITTLE PIGEON CREEK	E. COLI
OHIO RIVER TRIBUTARIES	51402010908	SPENCER	INE0198_T1018	EAST FORK LITTLE PIGEON CREEK	DISSOLVED OXYGEN
OHIO RIVER TRIBUTARIES	51402010908	SPENCER	INE0198_T1018	EAST FORK LITTLE PIGEON CREEK	NUTRIENTS
OHIO RIVER TRIBUTARIES	51402010908	SPENCER	INE0198_T1022	EAST FORK LITTLE PIGEON RIVER - UNNAMED TRIBUTARY	DISSOLVED OXYGEN
OHIO RIVER TRIBUTARIES	51402010908	SPENCER	INE0198_T1022	EAST FORK LITTLE PIGEON RIVER - UNNAMED TRIBUTARY	NUTRIENTS
OHIO RIVER TRIBUTARIES	51402010908	SPENCER	INE0198_T1023	EAST FORK LITTLE PIGEON RIVER - UNNAMED TRIBUTARY	NUTRIENTS
OHIO RIVER TRIBUTARIES	51402010908	SPENCER	INE0198_T1023	EAST FORK LITTLE PIGEON RIVER - UNNAMED TRIBUTARY	DISSOLVED OXYGEN
OHIO RIVER TRIBUTARIES	51402011003	WARRICK	INE01A3_01	LITTLE PIGEON CREEK	E. COLI

BASIN	HYDROLOGIC UNIT CODE	COUNTY	ASSESSMENT UNIT ID	ASSESSMENT UNIT NAME	CAUSE OF IMPAIRMENT
OHIO RIVER TRIBUTARIES	51402011003	WARRICK	INE01A3_02	LITTLE PIGEON CREEK	E. COLI
OHIO RIVER TRIBUTARIES	51402011003	WARRICK	INE01A3_03	LITTLE PIGEON CREEK	E. COLI
OHIO RIVER TRIBUTARIES	51402011003	WARRICK	INE01A3_05	LITLLE PIGEON CREEK	E. COLI
OHIO RIVER TRIBUTARIES	51402011003	SPENCER	INE01A3_06	LITTLE PIGEON CREEK	E. COLI
OHIO RIVER TRIBUTARIES	51402011003	SPENCER	INE01A3_07	LITTLE PIGEON CREEK	E. COLI
OHIO RIVER TRIBUTARIES	51402011004	SPENCER	INE01A4_01	LITTLE PIGEON CREEK	IMPAIRED BIOTIC COMMUNITIES
OHIO RIVER TRIBUTARIES	51402011004	WARRICK	INE01A4_02	LITTLE PIGEON CREEK	IMPAIRED BIOTIC COMMUNITIES
OHIO RIVER TRIBUTARIES	51402011004	SPENCER	INE01A4_03	LITTLE PIGEON CREEK	IMPAIRED BIOTIC COMMUNITIES
OHIO RIVER TRIBUTARIES	51402011004	SPENCER	INE01A4_T1041	HOOPPOLE DITCH - UNNAMED TRIBUTARY	DISSOLVED OXYGEN
OHIO RIVER TRIBUTARIES	51402011004	SPENCER	INE01A4_T1041	HOOPPOLE DITCH - UNNAMED TRIBUTARY	IMPAIRED BIOTIC COMMUNITIES
OHIO RIVER TRIBUTARIES	51402011006	SPENCER	INE01A6_01	LITTLE PIGEON CREEK	DISSOLVED OXYGEN
OHIO RIVER TRIBUTARIES	51402011006	SPENCER	INE01A6_01	LITTLE PIGEON CREEK	PCBS (FISH TISSUE)
OHIO RIVER TRIBUTARIES	51402011006	WARRICK	INE01A6_02	LITTLE PIGEON CREEK	PCBS (FISH TISSUE)
OHIO RIVER TRIBUTARIES	51402011006	WARRICK	INE01A6_02	LITTLE PIGEON CREEK	NUTRIENTS
OHIO RIVER TRIBUTARIES	51402011006	WARRICK	INE01A6_02	LITTLE PIGEON CREEK	E. COLI
OHIO RIVER TRIBUTARIES	51402011006	WARRICK	INE01A6_03	LITTLE PIGEON CREEK	PCBS (FISH TISSUE)
OHIO RIVER TRIBUTARIES	51402011006	WARRICK	INE01A6_03	LITTLE PIGEON CREEK	E. COLI
OHIO RIVER TRIBUTARIES	51402011006	WARRICK	INE01A6_03	LITTLE PIGEON CREEK	NUTRIENTS
OHIO RIVER TRIBUTARIES	51402011006	WARRICK	INE01A6_04	LITTLE PIGEON CREEK	PCBS (FISH TISSUE)
OHIO RIVER TRIBUTARIES	51402011006	WARRICK	INE01A6_04	LITTLE PIGEON CREEK	E. COLI
OHIO RIVER TRIBUTARIES	51402011101	WARRICK	INE01B1_03	CYPRESS CREEK	E. COLI
OHIO RIVER TRIBUTARIES	51402011101	WARRICK	INE01B1_04	CYPRESS CREEK	E. COLI
OHIO RIVER TRIBUTARIES	51402011101	WARRICK	INE01B1_05	CYPRESS CREEK	E. COLI
OHIO RIVER TRIBUTARIES	51402011101	WARRICK	INE01B1_06	CYPRESS CREEK	E. COLI
OHIO RIVER TRIBUTARIES	51402011101	WARRICK	INE01B1_07	CYPRESS CREEK	E. COLI
OHIO RIVER TRIBUTARIES	51402011101	WARRICK	INE01B1_08	CYPRESS CREEK	E. COLI

BASIN	HYDROLOGIC UNIT CODE	COUNTY	ASSESSMENT UNIT ID	ASSESSMENT UNIT NAME	CAUSE OF IMPAIRMENT
OHIO RIVER TRIBUTARIES	51402011102	WARRICK	INE01B2_01	CYPRESS CREEK	PESTICIDES
OHIO RIVER TRIBUTARIES	51402011102	WARRICK	INE01B2_01	CYPRESS CREEK	E. COLI
OHIO RIVER TRIBUTARIES	51402011102	WARRICK	INE01B2_02	CYPRESS CREEK	E. COLI
OHIO RIVER TRIBUTARIES	51402011102	WARRICK	INE01B2_02	CYPRESS CREEK	PESTICIDES
OHIO RIVER TRIBUTARIES	51402011102	WARRICK	INE01B2_03	CYPRESS CREEK	PESTICIDES
OHIO RIVER TRIBUTARIES	51402011102	WARRICK	INE01B2_03	CYPRESS CREEK	E. COLI
OHIO RIVER TRIBUTARIES	5140201140110	WARRICK	INE01EB_T1051	UNNAMED TRIB BARREN FORK	AMMONIA
OHIO RIVER TRIBUTARIES	5140201140110	WARRICK	INE01EB_T1051	UNNAMED TRIB BARREN FORK	PH
OHIO RIVER TRIBUTARIES	5140201140040	DUBOIS	INE01P1021_00	HOLLAND LAKE 1	TASTE AND ODOR
OHIO RIVER TRIBUTARIES	5140201140040	DUBOIS	INE01P1021_00	HOLLAND LAKE 1	ALGAE
OHIO RIVER TRIBUTARIES	5140201140040	DUBOIS	INE01P1054_00	HOLLAND LAKE 2	TASTE AND ODOR
OHIO RIVER TRIBUTARIES	5140201140040	DUBOIS	INE01P1054_00	HOLLAND LAKE 2	ALGAE
OHIO RIVER TRIBUTARIES	51402020101	GIBSON	INE0211_02	HURRICANE CREEK	PH
OHIO RIVER TRIBUTARIES	51402020101	GIBSON	INE0211_T1002	HURRICANE CREEK - UNNAMED TRIBUTARY	E. COLI
OHIO RIVER TRIBUTARIES	51402020104	GIBSON	INE0214_01	PIGEON CREEK	E. COLI
OHIO RIVER TRIBUTARIES	51402020104	GIBSON	INE0214_T1001	PIGEON CREEK - UNNAMED TRIBUTARY	E. COLI
OHIO RIVER TRIBUTARIES	51402020104	GIBSON	INE0214_T1002	PIGEON CREEK - UNNAMED TRIBUTARY	IMPAIRED BIOTIC COMMUNITIES
OHIO RIVER TRIBUTARIES	51402020104	GIBSON	INE0214_T1002	PIGEON CREEK - UNNAMED TRIBUTARY	E. COLI
OHIO RIVER TRIBUTARIES	51402020104	GIBSON	INE0214_T1002	PIGEON CREEK - UNNAMED TRIBUTARY	DISSOLVED OXYGEN
OHIO RIVER TRIBUTARIES	51402020104	GIBSON	INE0214_T1002	PIGEON CREEK - UNNAMED TRIBUTARY	NUTRIENTS
OHIO RIVER TRIBUTARIES	51402020106	GIBSON	INE0216_01	PIGEON CREEK	IMPAIRED BIOTIC COMMUNITIES
OHIO RIVER TRIBUTARIES	51402020106	GIBSON	INE0216_02	WABASH AND ERIE CANAL	E. COLI
OHIO RIVER TRIBUTARIES	51402020106	GIBSON	INE0216_T1002	SNAKE RUN	E. COLI
OHIO RIVER TRIBUTARIES	51402020106	GIBSON	INE0216_T1004	PIGEON CREEK - UNNAMED TRIBUTARY	E. COLI
OHIO RIVER TRIBUTARIES	51402020106	GIBSON	INE0216_T1005	PIGEON CREEK - UNNAMED TRIBUTARY	E. COLI
OHIO RIVER TRIBUTARIES	51402020106	GIBSON	INE0216_T1006	PIGEON CREEK - UNNAMED TRIBUTARY	E. COLI

BASIN	HYDROLOGIC UNIT CODE	COUNTY	ASSESSMENT UNIT ID	ASSESSMENT UNIT NAME	CAUSE OF IMPAIRMENT
OHIO RIVER TRIBUTARIES	51402020107	GIBSON	INE0217_03	PIGEON CREEK	E. COLI
OHIO RIVER TRIBUTARIES	51402020107	GIBSON	INE0217_04	WABASH AND ERIE CANAL	E. COLI
OHIO RIVER TRIBUTARIES	51402020107	GIBSON	INE0217_05	PIGEON CREEK - UNNAMED TRIBUTARY	E. COLI
OHIO RIVER TRIBUTARIES	51402020107	GIBSON	INE0217_T1003	SMITH FORK - UNNAMED TRIBUTARY	E. COLI
OHIO RIVER TRIBUTARIES	51402020107	GIBSON	INE0217_T1004	SMITH FORK - UNNAMED TRIBUTARY	E. COLI
OHIO RIVER TRIBUTARIES	51402020202	WARRICK	INE0222_01	BIG CREEK	E. COLI
OHIO RIVER TRIBUTARIES	51402020202	GIBSON	INE0222_T1003	BIG CREEK - UNNAMED TRIBUTARY	E. COLI
OHIO RIVER TRIBUTARIES	51402020202	WARRICK	INE0222_T1004	BIG CREEK - UNNAMED TRIBUTARY	E. COLI
OHIO RIVER TRIBUTARIES	51402020202	WARRICK	INE0222_T1005	BIG CREEK - UNNAMED TRIBUTARY	E. COLI
OHIO RIVER TRIBUTARIES	51402020203	GIBSON	INE0223_T1003	PIGEON CREEK - UNNAMED TRIBUTARY	E. COLI
OHIO RIVER TRIBUTARIES	51402020203	WARRICK	INE0223_T1004	PIGEON CREEK - UNNAMED TRIBUTARY	E. COLI
OHIO RIVER TRIBUTARIES	51402020203	WARRICK	INE0223_T1007	CLEAR BRANCH	E. COLI
OHIO RIVER TRIBUTARIES	51402020203	WARRICK	INE0223_T1008	PIGEON CREEK - UNNAMED TRIBUTARY	E. COLI
OHIO RIVER TRIBUTARIES	51402020203	WARRICK	INE0223_T1009	PIGEON CREEK - UNNAMED TRIBUTARY	E. COLI
OHIO RIVER TRIBUTARIES	51402020203	WARRICK	INE0223_T1010	SQUAW CREEK	E. COLI
OHIO RIVER TRIBUTARIES	51402020204	WARRICK	INE0224_01	PIGEON CREEK	IMPAIRED BIOTIC COMMUNITIES
OHIO RIVER TRIBUTARIES	51402020204	WARRICK	INE0224_01	PIGEON CREEK	DISSOLVED OXYGEN
OHIO RIVER TRIBUTARIES	51402020204	WARRICK	INE0224_01	PIGEON CREEK	NUTRIENTS
OHIO RIVER TRIBUTARIES	51402020204	WARRICK	INE0224_T1001	PIGEON CREEK - UNNAMED TRIBUTARY	E. COLI
OHIO RIVER TRIBUTARIES	51402020204	WARRICK	INE0224_T1008	PIGEON CREEK - UNNAMED TRIBUTARY	E. COLI
OHIO RIVER TRIBUTARIES	51402020301	WARRICK	INE0231_01	BLUEGRASS CREEK	E. COLI
OHIO RIVER TRIBUTARIES	51402020301	VANDERBURGH	INE0231_02	BLUEGRASS CREEK - UNNAMED TRIBUTARY	DISSOLVED OXYGEN
OHIO RIVER TRIBUTARIES	51402020301	VANDERBURGH	INE0231_02	BLUEGRASS CREEK - UNNAMED TRIBUTARY	IMPAIRED BIOTIC COMMUNITIES
OHIO RIVER TRIBUTARIES	51402020305	VANDERBURGH	INE0235_T1002	LOCUST CREEK - UNNAMED TRIBUTARY	E. COLI
OHIO RIVER TRIBUTARIES	51402020306	VANDERBURGH	INE0236_01	PIGEON CREEK	NUTRIENTS
OHIO RIVER TRIBUTARIES	51402020306	VANDERBURGH	INE0236_01	PIGEON CREEK	DISSOLVED OXYGEN

BASIN	HYDROLOGIC UNIT CODE	COUNTY	ASSESSMENT UNIT ID	ASSESSMENT UNIT NAME	CAUSE OF IMPAIRMENT
OHIO RIVER TRIBUTARIES	51402020306	VANDERBURGH	INE0236_02	PIGEON CREEK	PCBS (FISH TISSUE)
OHIO RIVER TRIBUTARIES	51402020401	VANDERBURGH	INE0241_02	CARPENTIER CREEK	E. COLI
OHIO RIVER TRIBUTARIES	5140202040120	VANDERBURGH	INE024C_T1004	PIGEON CREEK	PCBS (FISH TISSUE)
OHIO RIVER TRIBUTARIES	51402020601	VANDERBURGH	INE0261_01	BAYOU CREEK	DISSOLVED OXYGEN
OHIO RIVER TRIBUTARIES	51402020601	VANDERBURGH	INE0261_T1004	CYPRESS DALE DITCH	DISSOLVED OXYGEN
OHIO RIVER TRIBUTARIES	51402020601	VANDERBURGH	INE0261_T1005	EDMOND DITCH	DISSOLVED OXYGEN
OHIO RIVER TRIBUTARIES	51402020603	POSEY	INE0263_T1003	PERSIMMON POND DITCH	E. COLI
OHIO RIVER TRIBUTARIES	51402020604	POSEY	INE0264_T1001	MCFADDEN DITCH - UNNAMED TRIBUTARY	E. COLI
OHIO RIVER TRIBUTARIES	5140202070080	POSEY	INE02P1017_00	HOVEY LAKE	PCBS (FISH TISSUE)
GREAT MIAMI RIVER	50800011004	RANDOLPH	ING01A4_01	GREENVILLE CREEK	DISSOLVED OXYGEN
GREAT MIAMI RIVER	50800011004	RANDOLPH	ING01A4_01	GREENVILLE CREEK	E. COLI
GREAT MIAMI RIVER	50800011004	RANDOLPH	ING01A4_01	GREENVILLE CREEK	NUTRIENTS
GREAT MIAMI RIVER	50800011004	RANDOLPH	ING01A4_T1001	MORMAN DITCH	E. COLI
GREAT MIAMI RIVER	50800011004	RANDOLPH	ING01A4_T1001	MORMAN DITCH	NUTRIENTS
GREAT MIAMI RIVER	50800011004	RANDOLPH	ING01A4_T1001	MORMAN DITCH	DISSOLVED OXYGEN
GREAT MIAMI RIVER	50800011004	RANDOLPH	ING01A4_T1002	SPARTANBURG CREEK	E. COLI
GREAT MIAMI RIVER	50800011004	RANDOLPH	ING01A4_T1002	SPARTANBURG CREEK	DISSOLVED OXYGEN
GREAT MIAMI RIVER	50800011004	RANDOLPH	ING01A4_T1002	SPARTANBURG CREEK	NUTRIENTS
GREAT MIAMI RIVER	50800011004	RANDOLPH	ING01A4_T1004	HARSHMAN DITCH	DISSOLVED OXYGEN
GREAT MIAMI RIVER	50800011004	RANDOLPH	ING01A4_T1004	HARSHMAN DITCH	E. COLI
GREAT MIAMI RIVER	50800011004	RANDOLPH	ING01A4_T1004	HARSHMAN DITCH	NUTRIENTS
GREAT MIAMI RIVER	50800011004	RANDOLPH	ING01A4_T1005	ELSON DITCH	E. COLI
GREAT MIAMI RIVER	50800011004	RANDOLPH	ING01A4_T1005	ELSON DITCH	NUTRIENTS
GREAT MIAMI RIVER	50800011004	RANDOLPH	ING01A4_T1005	ELSON DITCH	DISSOLVED OXYGEN
GREAT MIAMI RIVER	50800020602	UNION	ING0262_01	LITTLE FOUR MILE CREEK	DISSOLVED OXYGEN
GREAT MIAMI RIVER	50800020602	UNION	ING0262_01	LITTLE FOUR MILE CREEK	E. COLI
GREAT MIAMI RIVER	50800020602	UNION	ING0262_01	LITTLE FOUR MILE CREEK	NUTRIENTS
GREAT MIAMI RIVER	50800020602	WAYNE	ING0262_01A	LITTLE FOUR MILE CREEK	NUTRIENTS

BASIN	HYDROLOGIC UNIT CODE	COUNTY	ASSESSMENT UNIT ID	ASSESSMENT UNIT NAME	CAUSE OF IMPAIRMENT
GREAT MIAMI RIVER	50800020602	WAYNE	ING0262_01A	LITTLE FOUR MILE CREEK	E. COLI
GREAT MIAMI RIVER	50800020602	WAYNE	ING0262_01A	LITTLE FOUR MILE CREEK	DISSOLVED OXYGEN
GREAT MIAMI RIVER	50800020602	UNION	ING0262_02	LITTLE FOUR MILE CREEK	DISSOLVED OXYGEN
GREAT MIAMI RIVER	50800020602	UNION	ING0262_02	LITTLE FOUR MILE CREEK	E. COLI
GREAT MIAMI RIVER	50800020602	UNION	ING0262_02	LITTLE FOUR MILE CREEK	NUTRIENTS
GREAT MIAMI RIVER	50800020602	UNION	ING0262_03	LITTLE FOUR MILE CREEK	NUTRIENTS
GREAT MIAMI RIVER	50800020602	UNION	ING0262_03	LITTLE FOUR MILE CREEK	DISSOLVED OXYGEN
GREAT MIAMI RIVER	50800020602	UNION	ING0262_03	LITTLE FOUR MILE CREEK	E. COLI
GREAT MIAMI RIVER	50800020602	UNION	ING0262_T1002	CHURCH CREEK	E. COLI
GREAT MIAMI RIVER	50800020602	UNION	ING0262_T1002	CHURCH CREEK	DISSOLVED OXYGEN
GREAT MIAMI RIVER	50800020602	UNION	ING0262_T1002	CHURCH CREEK	NUTRIENTS
GREAT MIAMI RIVER	50800020602	UNION	ING0262_T1003	FLEISCH RUN	NUTRIENTS
GREAT MIAMI RIVER	50800020602	UNION	ING0262_T1003	FLEISCH RUN	DISSOLVED OXYGEN
GREAT MIAMI RIVER	50800020602	UNION	ING0262_T1003	FLEISCH RUN	E. COLI
GREAT MIAMI RIVER	50800020802	UNION	ING0282_01	INDIAN CREEK	NUTRIENTS
GREAT MIAMI RIVER	50800020802	UNION	ING0282_01	INDIAN CREEK	DISSOLVED OXYGEN
GREAT MIAMI RIVER	50800020802	UNION	ING0282_01	INDIAN CREEK	E. COLI
GREAT MIAMI RIVER	50800020802	UNION	ING0282_02	INDIAN CREEK	DISSOLVED OXYGEN
GREAT MIAMI RIVER	50800020802	UNION	ING0282_02	INDIAN CREEK	E. COLI
GREAT MIAMI RIVER	50800020802	UNION	ING0282_02	INDIAN CREEK	NUTRIENTS
GREAT MIAMI RIVER	50800020802	UNION	ING0282_T1001	WEST FORK FOUR MILE RUN	DISSOLVED OXYGEN
GREAT MIAMI RIVER	50800020802	UNION	ING0282_T1001	WEST FORK FOUR MILE RUN	E. COLI
GREAT MIAMI RIVER	50800020802	UNION	ING0282_T1001	WEST FORK FOUR MILE RUN	NUTRIENTS
GREAT MIAMI RIVER	50800020802	UNION	ING0282_T1002	INDIAN CREEK - UNNAMED TRIBUTARY	E. COLI
GREAT MIAMI RIVER	50800020802	UNION	ING0282_T1002	INDIAN CREEK - UNNAMED TRIBUTARY	NUTRIENTS
GREAT MIAMI RIVER	50800020802	UNION	ING0282_T1002	INDIAN CREEK - UNNAMED TRIBUTARY	DISSOLVED OXYGEN
GREAT MIAMI RIVER	50800020802	UNION	ING0282_T1003	CHARLOTTESVILLE CREEK	E. COLI
GREAT MIAMI RIVER	50800020802	UNION	ING0282_T1003	CHARLOTTESVILLE CREEK	NUTRIENTS
GREAT MIAMI RIVER	50800020802	UNION	ING0282_T1003	CHARLOTTESVILLE CREEK	DISSOLVED OXYGEN

BASIN	HYDROLOGIC UNIT CODE	COUNTY	ASSESSMENT UNIT ID	ASSESSMENT UNIT NAME	CAUSE OF IMPAIRMENT
GREAT MIAMI RIVER	50800020802	FRANKLIN	ING0282_T1004	BRANDYWINE CREEK	DISSOLVED OXYGEN
GREAT MIAMI RIVER	50800020802	FRANKLIN	ING0282_T1004	BRANDYWINE CREEK	E. COLI
GREAT MIAMI RIVER	50800020802	FRANKLIN	ING0282_T1004	BRANDYWINE CREEK	NUTRIENTS
GREAT MIAMI RIVER	50800030101	WAYNE	ING0311_01	MORGAN CREEK	E. COLI
GREAT MIAMI RIVER	50800030101	WAYNE	ING0311_T1002	WEST BROOK	E. COLI
GREAT MIAMI RIVER	50800030102	WAYNE	ING0312_01	MARTINDALE CREEK	E. COLI
GREAT MIAMI RIVER	50800030102	WAYNE	ING0312_T1007	PRICE CREEK	E. COLI
GREAT MIAMI RIVER	50800030103	HENRY	ING0313_T1007	WHITE BRANCH	E. COLI
GREAT MIAMI RIVER	50800030106	HENRY	ING0316_01	SUMMONS CREEK	E. COLI
GREAT MIAMI RIVER	50800030107	WAYNE	ING0317_01	MARTINDALE CREEK	E. COLI
GREAT MIAMI RIVER	50800030107	WAYNE	ING0317_T1001	OSER CREEK	E. COLI
GREAT MIAMI RIVER	50800030107	WAYNE	ING0317_T1002	BEARD RUN	E. COLI
GREAT MIAMI RIVER	50800030108	WAYNE	ING0318_01	WHITEWATER RIVER	PCBS (FISH TISSUE)
GREAT MIAMI RIVER	50800030108	WAYNE	ING0318_02	WHITEWATER RIVER	IMPAIRED BIOTIC COMMUNITIES
GREAT MIAMI RIVER	50800030108	WAYNE	ING0318_T1002	NETTLE CREEK	PCBS (FISH TISSUE)
GREAT MIAMI RIVER	50800030108	WAYNE	ING0318_T1003	BEAR CREEK	PCBS (FISH TISSUE)
GREAT MIAMI RIVER	50800030108	WAYNE	ING0318_T1004	PRONGHORN RUN	PCBS (FISH TISSUE)
GREAT MIAMI RIVER	50800030201	RANDOLPH	ING0321_01	MUD CREEK	E. COLI
GREAT MIAMI RIVER	50800030201	RANDOLPH	ING0321_T1001	LITTLE MUD CREEK	E. COLI
GREAT MIAMI RIVER	50800030202	RANDOLPH	ING0322_T1012	BLOOMINGPORT CREEK	DISSOLVED OXYGEN
GREAT MIAMI RIVER	50800030203	WAYNE	ING0323_01	GREENS FORK	TOTAL MERCURY (FISH TISSUE)
GREAT MIAMI RIVER	50800030203	WAYNE	ING0323_T1019	GREENS FORK - UNNAMED TRIBUTARY	E. COLI
GREAT MIAMI RIVER	50800030203	WAYNE	ING0323_T1020	WILLIAMSBURG CREEK	E. COLI
GREAT MIAMI RIVER	50800030204	WAYNE	ING0324_T1005	FRANKLIN CREEK	E. COLI
GREAT MIAMI RIVER	50800030205	WAYNE	ING0325_01	WHITEWATER RIVER, WEST FORK	TOTAL MERCURY (FISH TISSUE)
GREAT MIAMI RIVER	50800030205	WAYNE	ING0325_T1005	MIXED CREEK	E. COLI
GREAT MIAMI RIVER	50800030301	WAYNE	ING0331_01	NOLANDS FORK	DISSOLVED OXYGEN
GREAT MIAMI RIVER	50800030301	WAYNE	ING0331_01	NOLANDS FORK	IMPAIRED BIOTIC COMMUNITIES
GREAT MIAMI RIVER	50800030303	WAYNE	ING0333_01	NOLANDS FORK	IMPAIRED BIOTIC COMMUNITIES

BASIN	HYDROLOGIC UNIT CODE	COUNTY	ASSESSMENT UNIT ID	ASSESSMENT UNIT NAME	CAUSE OF IMPAIRMENT
GREAT MIAMI RIVER	50800030303	WAYNE	ING0333_T1012	WEBSTER CREEK	IMPAIRED BIOTIC COMMUNITIES
GREAT MIAMI RIVER	50800030303	WAYNE	ING0333_T1013	WEB BRANCH	IMPAIRED BIOTIC COMMUNITIES
GREAT MIAMI RIVER	50800030303	WAYNE	ING0333_T1014	SINGLE CREEK	IMPAIRED BIOTIC COMMUNITIES
GREAT MIAMI RIVER	50800030303	WAYNE	ING0333_T1015	LONG CREEK	IMPAIRED BIOTIC COMMUNITIES
GREAT MIAMI RIVER	50800030303	WAYNE	ING0333_T1016	CAIN DITCH	IMPAIRED BIOTIC COMMUNITIES
GREAT MIAMI RIVER	50800030303	WAYNE	ING0333_T1017	RICH CREEK	IMPAIRED BIOTIC COMMUNITIES
GREAT MIAMI RIVER	50800030303	WAYNE	ING0333_T1018	FORK CREEK	IMPAIRED BIOTIC COMMUNITIES
GREAT MIAMI RIVER	50800030303	WAYNE	ING0333_T1019	NOLANDS FORK - UNNAMED TRIBUTARY	IMPAIRED BIOTIC COMMUNITIES
GREAT MIAMI RIVER	50800030303	WAYNE	ING0333_T1020	GEPHART DITCH	IMPAIRED BIOTIC COMMUNITIES
GREAT MIAMI RIVER	50800030303	WAYNE	ING0333_T1021	ROCK RUN CREEK	IMPAIRED BIOTIC COMMUNITIES
GREAT MIAMI RIVER	50800030401	FAYETTE	ING0341_01	KILLBUCK CREEK	TOTAL MERCURY (FISH TISSUE)
GREAT MIAMI RIVER	50800030404	FAYETTE	ING0344_01	KILLBUCK CREEK	TOTAL MERCURY (FISH TISSUE)
GREAT MIAMI RIVER	50800030405	FAYETTE	ING0345_01	WHITEWATER RIVER	PCBS (FISH TISSUE)
GREAT MIAMI RIVER	50800030408	FAYETTE	ING0348_01	WHITEWATER RIVER	PCBS (FISH TISSUE)
GREAT MIAMI RIVER	50800030408	FRANKLIN	ING0348_02	WHITEWATER RIVER	PCBS (FISH TISSUE)
GREAT MIAMI RIVER	50800030408	FRANKLIN	ING0348_03	WHITEWATER RIVER	PCBS (FISH TISSUE)
GREAT MIAMI RIVER	50800030408	FRANKLIN	ING0348_04	WHITEWATER CANAL	E. COLI
GREAT MIAMI RIVER	50800030502	FRANKLIN	ING0352_01	SALT CREEK	DISSOLVED OXYGEN
GREAT MIAMI RIVER	50800030502	FRANKLIN	ING0352_01	SALT CREEK	IMPAIRED BIOTIC COMMUNITIES
GREAT MIAMI RIVER	50800030502	FRANKLIN	ING0352_01	SALT CREEK	NUTRIENTS
GREAT MIAMI RIVER	50800030502	DECATUR	ING0352_T1003	RIGHTHAND FORK SALT CREEK	IMPAIRED BIOTIC COMMUNITIES
GREAT MIAMI RIVER	50800030503	RUSH	ING0353_01	BULL FORK	DISSOLVED OXYGEN
GREAT MIAMI RIVER	50800030503	FRANKLIN	ING0353_T1006	LONG BRANCH	DISSOLVED OXYGEN
GREAT MIAMI RIVER	50800030505	FRANKLIN	ING0355_T1002	HARVEY BRANCH	IMPAIRED BIOTIC COMMUNITIES
GREAT MIAMI RIVER	50800030601	RIPLEY	ING0361_02	PIPE CREEK	DISSOLVED OXYGEN
GREAT MIAMI RIVER	50800030601	RIPLEY	ING0361_T1005	PIPE CREEK - UNNAMED TRIBUTARY	DISSOLVED OXYGEN
GREAT MIAMI RIVER	50800030602	FRANKLIN	ING0362_01	WHITEWATER CANAL	E. COLI

BASIN	HYDROLOGIC UNIT CODE	COUNTY	ASSESSMENT UNIT ID	ASSESSMENT UNIT NAME	CAUSE OF IMPAIRMENT
GREAT MIAMI RIVER	50800030602	FRANKLIN	ING0362_01	WHITEWATER CANAL	PCBS (FISH TISSUE)
GREAT MIAMI RIVER	50800030602	FRANKLIN	ING0362_01	WHITEWATER CANAL	IMPAIRED BIOTIC COMMUNITIES
GREAT MIAMI RIVER	50800030605	FRANKLIN	ING0365_01	WHITEWATER RIVER	PCBS (FISH TISSUE)
GREAT MIAMI RIVER	50800030605	FRANKLIN	ING0365_02	WHITEWATER CANAL	PCBS (FISH TISSUE)
GREAT MIAMI RIVER	50800030605	FRANKLIN	ING0365_02	WHITEWATER CANAL	IMPAIRED BIOTIC COMMUNITIES
GREAT MIAMI RIVER	50800030605	FRANKLIN	ING0365_T1003	MCCARTY'S RUN	IMPAIRED BIOTIC COMMUNITIES
GREAT MIAMI RIVER	50800030707	WAYNE	ING0377_02	WHITEWATER RIVER, EAST FORK	PCBS (FISH TISSUE)
GREAT MIAMI RIVER	50800030707	WAYNE	ING0377_03	WHITEWATER RIVER, EAST FORK	PCBS (FISH TISSUE)
GREAT MIAMI RIVER	50800030707	WAYNE	ING0377_03	WHITEWATER RIVER, EAST FORK	E. COLI
GREAT MIAMI RIVER	50800030707	WAYNE	ING0377_T1006	WHITEWATER RIVER, WEST FORK - UNNAMED TRIBUTARY	PCBS (FISH TISSUE)
GREAT MIAMI RIVER	50800030707	WAYNE	ING0377_T1006A	WHITEWATER RIVER, WEST FORK - UNNAMED TRIBUTARY	PCBS (FISH TISSUE)
GREAT MIAMI RIVER	50800030707	WAYNE	ING0377_T1007	SHORT CREEK	PCBS (FISH TISSUE)
GREAT MIAMI RIVER	50800030711	UNION	ING037B_01	WHITEWATER RIVER, EAST FORK	PCBS (FISH TISSUE)
GREAT MIAMI RIVER	50800030712	UNION	ING037C_02	SILVER CREEK	NUTRIENTS
GREAT MIAMI RIVER	50800030712	UNION	ING037C_03	SILVER CREEK	NUTRIENTS
GREAT MIAMI RIVER	50800030713	UNION	ING037D_02	RICHLAND CREEK	E. COLI
GREAT MIAMI RIVER	50800030713	UNION	ING037D_03	WHITEWATER RIVER, EAST FORK	PCBS (FISH TISSUE)
GREAT MIAMI RIVER	50800030714	UNION	ING037E_05	HANNA CREEK	DISSOLVED OXYGEN
GREAT MIAMI RIVER	50800030714	UNION	ING037E_06	HANNA CREEK	DISSOLVED OXYGEN
GREAT MIAMI RIVER	50800030714	UNION	ING037E_T1001	DUBOIS CREEK	E. COLI
GREAT MIAMI RIVER	50800030716	UNION	ING037G_01	TEMPLETON CREEK	E. COLI
GREAT MIAMI RIVER	50800030716	UNION	ING037G_01	TEMPLETON CREEK	DISSOLVED OXYGEN
GREAT MIAMI RIVER	50800030716	FRANKLIN	ING037G_T1001	WHITEWATER RIVER, EAST FORK - UNNAMED TRIBUTARY	DISSOLVED OXYGEN
GREAT MIAMI RIVER	50800030716	FRANKLIN	ING037G_T1001	WHITEWATER RIVER, EAST FORK - UNNAMED TRIBUTARY	E. COLI
GREAT MIAMI RIVER	50800030716	FRANKLIN	ING037G_T1002	WHITEWATER RIVER, EAST FORK - UNNAMED TRIBUTARY	DISSOLVED OXYGEN
GREAT MIAMI RIVER	50800030716	FRANKLIN	ING037G_T1002	WHITEWATER RIVER, EAST FORK - UNNAMED TRIBUTARY	E. COLI
GREAT MIAMI RIVER	50800030717	UNION	ING037H_T1001	WHITEWATER RIVER, EAST FORK - UNNAMED TRIBUTARY	NUTRIENTS

BASIN	HYDROLOGIC UNIT CODE	COUNTY	ASSESSMENT UNIT ID	ASSESSMENT UNIT NAME	CAUSE OF IMPAIRMENT
GREAT MIAMI RIVER	50800030717	UNION	ING037H_T1003	WHITEWATER RIVER, EAST FORK - UNNAMED TRIBUTARY	NUTRIENTS
GREAT MIAMI RIVER	50800030717	FRANKLIN	ING037H_T1006	WHITEWATER RIVER, EAST FORK - UNNAMED TRIBUTARY	NUTRIENTS
GREAT MIAMI RIVER	50800030717	FRANKLIN	ING037H_T1007	WHITEWATER RIVER, EAST FORK - UNNAMED TRIBUTARY	NUTRIENTS
GREAT MIAMI RIVER	50800030801	DEARBORN	ING0381_01	BLUE CREEK	IMPAIRED BIOTIC COMMUNITIES
GREAT MIAMI RIVER	50800030801	DEARBORN	ING0381_01	BLUE CREEK	DISSOLVED OXYGEN
GREAT MIAMI RIVER	50800030802	FRANKLIN	ING0382_01	BLUE CREEK	IMPAIRED BIOTIC COMMUNITIES
GREAT MIAMI RIVER	50800030804	FRANKLIN	ING0384_T1003	RICHLAND CREEK	DISSOLVED OXYGEN
GREAT MIAMI RIVER	50800030804	FRANLKIN	ING0384_T1005	LITTLE CEDAR CREEK	DISSOLVED OXYGEN
GREAT MIAMI RIVER	50800030804	FRANLKIN	ING0384_T1005	LITTLE CEDAR CREEK	E. COLI
GREAT MIAMI RIVER	50800030805	FRANKLIN	ING0385_01	WHITEWATER RIVER	PCBS (FISH TISSUE)
GREAT MIAMI RIVER	50800030806	DEARBORN	ING0386_T1001	LOGAN CREEK	DISSOLVED OXYGEN
GREAT MIAMI RIVER	50800030806	DEARBORN	ING0386_T1001	LOGAN CREEK	PCBS (FISH TISSUE)
GREAT MIAMI RIVER	50800030806	DEARBORN	ING0386_T1001	LOGAN CREEK	TOTAL MERCURY (FISH TISSUE)
GREAT MIAMI RIVER	50800030806	FRANKLIN	ING0386_T1006	CRANES RUN	DISSOLVED OXYGEN
GREAT MIAMI RIVER	50800030806	FRANKLIN	ING0386_T1006A	CRANES RUN - UNNAMED TRIBUTARY	DISSOLVED OXYGEN
GREAT MIAMI RIVER	50800030806	FRANKLIN	ING0386_T1007	JOHNSON FORK - UNNAMED TRIBUTARY	DISSOLVED OXYGEN
GREAT MIAMI RIVER	50800030807	FRANKLIN	ING0387_02	DRY FORK, WHITEWATER RIVER	IMPAIRED BIOTIC COMMUNITIES
GREAT MIAMI RIVER	5080003070040	WAYNE	ING03P1012_00	MIDDLE FORK RESERVOIR	ALGAE
GREAT MIAMI RIVER	5080003070040	WAYNE	ING03P1012_00	MIDDLE FORK RESERVOIR	TASTE AND ODOR
GREAT MIAMI RIVER	5080003070180	FRANKLIN	ING03P1019_00	BROOKVILLE RESERVOIR	PCBS (FISH TISSUE)
OHIO RIVER	5090203	DEARBORN	INH1_01	OHIO RIVER - STATE LINE TO WOOLPER CREEK (KY)	DIOXIN (WATER)
OHIO RIVER	5090203	DEARBORN	INH1_01	OHIO RIVER - STATE LINE TO WOOLPER CREEK (KY)	PCBS (WATER)
OHIO RIVER	5090203	OHIO	INH1_02	OHIO RIVER - WOOLPER CREEK (KY) TO MIDDLE CREEK (KY)	DIOXIN (WATER)
OHIO RIVER	5090203	OHIO	INH1_02	OHIO RIVER - WOOLPER CREEK (KY) TO MIDDLE CREEK (KY)	PCBS (WATER)
OHIO RIVER	5090203	OHIO	INH1_03	OHIO RIVER - MIDDLE CREEK (KY) TO GRANTS CREEK (IN)	PCBS (WATER)
OHIO RIVER	5090203	OHIO	INH1_03	OHIO RIVER - MIDDLE CREEK (KY) TO GRANTS CREEK (IN)	DIOXIN (WATER)
OHIO RIVER	5090203	SWITZERLAND	INH1_04	OHIO RIVER - GRANTS CREEK (IN) TO HAMILTON, KY	DIOXIN (WATER)

BASIN	HYDROLOGIC UNIT CODE	COUNTY	ASSESSMENT UNIT ID	ASSESSMENT UNIT NAME	CAUSE OF IMPAIRMENT
OHIO RIVER	5090203	SWITZERLAND	INH1_04	OHIO RIVER - GRANTS CREEK (IN) TO HAMILTON, KY	PCBS (WATER)
OHIO RIVER	5090203	SWITZERLAND	INH1_05	OHIO RIVER - HAMILTON, KY TO WADE CREEK (IN)	DIOXIN (WATER)
OHIO RIVER	5090203	SWITZERLAND	INH1_05	OHIO RIVER - HAMILTON, KY TO WADE CREEK (IN)	PCBS (WATER)
OHIO RIVER	5090203	SWITZERLAND	INH1_06	OHIO RIVER - WADE CREEK (IN) TO BIG SUGAR CREEK (KY)	DIOXIN (WATER)
OHIO RIVER	5090203	SWITZERLAND	INH1_06	OHIO RIVER - WADE CREEK (IN) TO BIG SUGAR CREEK (KY)	PCBS (WATER)
OHIO RIVER	5090203	SWITZERLAND	INH1_07	OHIO RIVER - BIG SUGAR CREEK (KY) TO BRYANT CREEK (IN)	DIOXIN (WATER)
OHIO RIVER	5090203	SWITZERLAND	INH1_07	OHIO RIVER - BIG SUGAR CREEK (KY) TO BRYANT CREEK (IN)	PCBS (WATER)
OHIO RIVER	5090203	SWITZERLAND	INH1_08	OHIO RIVER - BRYANT CREEK (IN) TO MARKLAND LOCKS AND DAM	DIOXIN (WATER)
OHIO RIVER	5090203	SWITZERLAND	INH1_08	OHIO RIVER - BRYANT CREEK (IN) TO MARKLAND LOCKS AND DAM	PCBS (WATER)
OHIO RIVER	5090203	SWITZERLAND	INH2_01	OHIO RIVER - MARKLAND LOCKS AND DAM TO BLACK ROCK CREEK (KY)	DIOXIN (WATER)
OHIO RIVER	5090203	SWITZERLAND	INH2_01	OHIO RIVER - MARKLAND LOCKS AND DAM TO BLACK ROCK CREEK (KY)	PCBS (WATER)
OHIO RIVER	5140101	SWITZERLAND	INH2_01	OHIO RIVER - MARKLAND LOCKS AND DAM TO BLACK ROCK CREEK (KY)	TOTAL MERCURY (WATER)
OHIO RIVER	5090203	SWITZERLAND	INH2_02	OHIO RIVER - BLACK ROCK CREEK (KY) TO 2 MILES DS OF INDIAN C	DIOXIN (WATER)
OHIO RIVER	5090203	SWITZERLAND	INH2_02	OHIO RIVER - BLACK ROCK CREEK (KY) TO 2 MILES DS OF INDIAN C	PCBS (WATER)
OHIO RIVER	5140101	SWITZERLAND	INH2_02	OHIO RIVER - BLACK ROCK CREEK (KY) TO 2 MILES DS OF INDIAN CREEK (IN)	TOTAL MERCURY (WATER)
OHIO RIVER	5090203	SWITZERLAND	INH2_03	OHIO RIVER - 2 MILES DS OF INDIAN CREEK (IN) TO KENTUCKY RIV	DIOXIN (WATER)
OHIO RIVER	5090203	SWITZERLAND	INH2_03	OHIO RIVER - 2 MILES DS OF INDIAN CREEK (IN) TO KENTUCKY RIV	PCBS (WATER)
OHIO RIVER	5140101	SWITZERLAND	INH2_03	OHIO RIVER - 2 MILES DS OF INDIAN CREEK (IN) TO KENTUCKY RIVER (KY)	TOTAL MERCURY (WATER)
OHIO RIVER	5140101	JEFFERSON	INH3_01	OHIO RIVER - KENTYCKY RIVER (KY) TO INDIAN KENTUCK CREEK (IN	DIOXIN (WATER)
OHIO RIVER	5140101	JEFFERSON	INH3_01	OHIO RIVER - KENTYCKY RIVER (KY) TO INDIAN KENTUCK CREEK (IN	PCBS (WATER)
OHIO RIVER	5140101	JEFFERSON	INH3_01	OHIO RIVER - KENTYCKY RIVER (KY) TO INDIAN KENTUCK CREEK (IN)	TOTAL MERCURY (WATER)
OHIO RIVER	5140101	JEFFERSON	INH3_02	OHIO RIVER - INDIAN KENTUCK CREEK (IN) TO TO EAGLE HOLLOW, I	DIOXIN (WATER)
OHIO RIVER	5140101	JEFFERSON	INH3_02	OHIO RIVER - INDIAN KENTUCK CREEK (IN) TO TO EAGLE HOLLOW, I	PCBS (WATER)
OHIO RIVER	5140101	JEFFERSON	INH3_02	OHIO RIVER - INDIAN KENTUCK CREEK (IN) TO TO EAGLE HOLLOW, IN	TOTAL MERCURY (WATER)
OHIO RIVER	5140101	JEFFERSON	INH3_03	OHIO RIVER - EAGLE HOLLOW, IN TO CLIFTY CREEK (IN)	TOTAL MERCURY (WATER)
OHIO RIVER	5140101	JEFFERSON	INH3_03	OHIO RIVER - EAGLE HOLLOW, IN TO CLIFTY CREEK (IN)	DIOXIN (WATER)

BASIN	HYDROLOGIC UNIT CODE	COUNTY	ASSESSMENT UNIT ID	ASSESSMENT UNIT NAME	CAUSE OF IMPAIRMENT
OHIO RIVER	5140101	JEFFERSON	INH3_03	OHIO RIVER - EAGLE HOLLOW, IN TO CLIFTY CREEK (IN)	PCBS (WATER)
OHIO RIVER	5140101	JEFFERSON	INH3_04	OHIO RIVER - CLIFTY CREEK (IN) TO HARTE FALLS CREEK (IN)	TOTAL MERCURY (WATER)
OHIO RIVER	5140101	JEFFERSON	INH3_04	OHIO RIVER - CLIFTY CREEK (IN) TO HARTE FALLS CREEK (IN)	PCBS (WATER)
OHIO RIVER	5140101	JEFFERSON	INH3_04	OHIO RIVER - CLIFTY CREEK (IN) TO HARTE FALLS CREEK (IN)	DIOXIN (WATER)
OHIO RIVER	5140101	JEFFERSON	INH3_05	OHIO RIVER - HARTE FALLS (IN) TO MARBLE HILL, IN	DIOXIN (WATER)
OHIO RIVER	5140101	JEFFERSON	INH3_05	OHIO RIVER - HARTE FALLS (IN) TO MARBLE HILL, IN	PCBS (WATER)
OHIO RIVER	5140101	JEFFERSON	INH3_05	OHIO RIVER - HARTE FALLS (IN) TO MARBLE HILL, IN	TOTAL MERCURY (WATER)
OHIO RIVER	5140101	CLARK	INH3_06	OHIO RIVER - MARBLE HILL, IN TO PATTONS CREEK (KY)	DIOXIN (WATER)
OHIO RIVER	5140101	CLARK	INH3_06	OHIO RIVER - MARBLE HILL, IN TO PATTONS CREEK (KY)	PCBS (WATER)
OHIO RIVER	5140101	CLARK	INH3_06	OHIO RIVER - MARBLE HILL, IN TO PATTONS CREEK (KY)	TOTAL MERCURY (WATER)
OHIO RIVER	5140101	CLARK	INH3_07	OHIO RIVER - PATTONS CREEK (KY) TO WESTPORT, KY	DIOXIN (WATER)
OHIO RIVER	5140101	CLARK	INH3_07	OHIO RIVER - PATTONS CREEK (KY) TO WESTPORT, KY	PCBS (WATER)
OHIO RIVER	5140101	CLARK	INH3_07	OHIO RIVER - PATTONS CREEK (KY) TO WESTPORT, KY	TOTAL MERCURY (WATER)
OHIO RIVER	5140101	CLARK	INH3_08	OHIO RIVER - WESTPORT, KY TO OWEN CREEK (IN)	PCBS (WATER)
OHIO RIVER	5140101	CLARK	INH3_08	OHIO RIVER - WESTPORT, KY TO OWEN CREEK (IN)	TOTAL MERCURY (WATER)
OHIO RIVER	5140101	CLARK	INH3_08	OHIO RIVER - WESTPORT, KY TO OWEN CREEK (IN)	DIOXIN (WATER)
OHIO RIVER	5140101	CLARK	INH3_09	OHIO RIVER - OWN CREEK (IN) TO JENNY LIND RUN (IN)	PCBS (WATER)
OHIO RIVER	5140101	CLARK	INH3_09	OHIO RIVER - OWN CREEK (IN) TO JENNY LIND RUN (IN)	DIOXIN (WATER)
OHIO RIVER	5140101	CLARK	INH3_09	OHIO RIVER - OWN CREEK (IN) TO JENNY LIND RUN (IN)	TOTAL MERCURY (WATER)
OHIO RIVER	5140101	CLARK	INH3_10	OHIO RIVER - JENNY LIND RUN (IN) TO UTICA, IN	DIOXIN (WATER)
OHIO RIVER	5140101	CLARK	INH3_10	OHIO RIVER - JENNY LIND RUN (IN) TO UTICA, IN	E. COLI
OHIO RIVER	5140101	CLARK	INH3_10	OHIO RIVER - JENNY LIND RUN (IN) TO UTICA, IN	PCBS (WATER)
OHIO RIVER	5140101	CLARK	INH3_10	OHIO RIVER - JENNY LIND RUN (IN) TO UTICA, IN	TOTAL MERCURY (WATER)
OHIO RIVER	5140101	CLARK	INH3_11	OHIO RIVER - UTICA, IN TO JEFFERSONVILLE, IN	DIOXIN (WATER)
OHIO RIVER	5140101	CLARK	INH3_11	OHIO RIVER - UTICA, IN TO JEFFERSONVILLE, IN	PCBS (WATER)
OHIO RIVER	5140101	CLARK	INH3_11	OHIO RIVER - UTICA, IN TO JEFFERSONVILLE, IN	TOTAL MERCURY (WATER)

BASIN	HYDROLOGIC UNIT CODE	COUNTY	ASSESSMENT UNIT ID	ASSESSMENT UNIT NAME	CAUSE OF IMPAIRMENT
OHIO RIVER	5140101	CLARK	INH3_12	OHIO RIVER - JEFFERSONVILLE, IN TO MCALPINE LOCKS AND DAM	DIOXIN (WATER)
OHIO RIVER	5140101	CLARK	INH3_12	OHIO RIVER - JEFFERSONVILLE, IN TO MCALPINE LOCKS AND DAM	PCBS (WATER)
OHIO RIVER	5140101	CLARK	INH3_12	OHIO RIVER - JEFFERSONVILLE, IN TO MCALPINE LOCKS AND DAM	TOTAL MERCURY (WATER)
OHIO RIVER	5140101	CLARK	INH3_12	OHIO RIVER - JEFFERSONVILLE, IN TO MCALPINE LOCKS AND DAM	E. COLI
OHIO RIVER	5140101	FLOYD	INH3_13	OHIO RIVER - MCALPINE LOCKS AND DAM TO NEW ALBANY, IN	DIOXIN (WATER)
OHIO RIVER	5140101	FLOYD	INH3_13	OHIO RIVER - MCALPINE LOCKS AND DAM TO NEW ALBANY, IN	TOTAL MERCURY (WATER)
OHIO RIVER	5140101	FLOYD	INH3_13	OHIO RIVER - MCALPINE LOCKS AND DAM TO NEW ALBANY, IN	E. COLI
OHIO RIVER	5140101	FLOYD	INH3_13	OHIO RIVER - MCALPINE LOCKS AND DAM TO NEW ALBANY, IN	PCBS (WATER)
OHIO RIVER	5140101	FLOYD	INH4_01	OHIO RIVER - NEW ALBANY, IN TO MILL CREEK CUTOFF (KY)	E. COLI
OHIO RIVER	5140101	FLOYD	INH4_01	OHIO RIVER - NEW ALBANY, IN TO MILL CREEK CUTOFF (KY)	PCBS (WATER)
OHIO RIVER	5140101	FLOYD	INH4_01	OHIO RIVER - NEW ALBANY, IN TO MILL CREEK CUTOFF (KY)	DIOXIN (WATER)
OHIO RIVER	5140101	FLOYD	INH4_01	OHIO RIVER - NEW ALBANY, IN TO MILL CREEK CUTOFF (KY)	TOTAL MERCURY (WATER)
OHIO RIVER	5140101	HARRISON	INH4_02	OHIO RIVER - MILL CREEK CUTOFF (KY) TO SUGAR GROVE, IN	TOTAL MERCURY (WATER)
OHIO RIVER	5140101	HARRISON	INH4_02	OHIO RIVER - MILL CREEK CUTOFF (KY) TO SUGAR GROVE, IN	DIOXIN (WATER)
OHIO RIVER	5140101	HARRISON	INH4_02	OHIO RIVER - MILL CREEK CUTOFF (KY) TO SUGAR GROVE, IN	E. COLI
OHIO RIVER	5140101	HARRISON	INH4_02	OHIO RIVER - MILL CREEK CUTOFF (KY) TO SUGAR GROVE, IN	PCBS (WATER)
OHIO RIVER	5140101	HARRISON	INH4_03	OHIO RIVER - SUGAR GROVE, IN TO MEADOW LAWN, KY	DIOXIN (WATER)
OHIO RIVER	5140101	HARRISON	INH4_03	OHIO RIVER - SUGAR GROVE, IN TO MEADOW LAWN, KY	E. COLI
OHIO RIVER	5140101	HARRISON	INH4_03	OHIO RIVER - SUGAR GROVE, IN TO MEADOW LAWN, KY	TOTAL MERCURY (WATER)
OHIO RIVER	5140101	HARRISON	INH4_03	OHIO RIVER - SUGAR GROVE, IN TO MEADOW LAWN, KY	PCBS (WATER)
OHIO RIVER	5140101	HARRISON	INH4_04	OHIO RIVER - MEADOW LAWN, KY TO SALT RIVER (KY)	DIOXIN (WATER)
OHIO RIVER	5140101	HARRISON	INH4_04	OHIO RIVER - MEADOW LAWN, KY TO SALT RIVER (KY)	E. COLI
OHIO RIVER	5140101	HARRISON	INH4_04	OHIO RIVER - MEADOW LAWN, KY TO SALT RIVER (KY)	PCBS (WATER)
OHIO RIVER	5140101	HARRISON	INH4_04	OHIO RIVER - MEADOW LAWN, KY TO SALT RIVER (KY)	TOTAL MERCURY (WATER)
OHIO RIVER	5140101	HARRISON	INH4_05	OHIO RIVER - SALT RIVER (KY) TO MOSQUITO CREEK (IN)	DIOXIN (WATER)
OHIO RIVER	5140101	HARRISON	INH4_05	OHIO RIVER - SALT RIVER (KY) TO MOSQUITO CREEK (IN)	E. COLI

BASIN	HYDROLOGIC UNIT CODE	COUNTY	ASSESSMENT UNIT ID	ASSESSMENT UNIT NAME	CAUSE OF IMPAIRMENT
OHIO RIVER	5140101	HARRISON	INH4_05	OHIO RIVER - SALT RIVER (KY) TO MOSQUITO CREEK (IN)	PCBS (WATER)
OHIO RIVER	5140101	HARRISON	INH4_05	OHIO RIVER - SALT RIVER (KY) TO MOSQUITO CREEK (IN)	TOTAL MERCURY (WATER)
OHIO RIVER	5140201	HARRISON	INH5_01	OHIO RIVER - MOSQITO CREEK (IN) TO DOE RUN (KY)	TOTAL MERCURY (WATER)
OHIO RIVER	5140201	HARRISON	INH5_01	OHIO RIVER - MOSQITO CREEK (IN) TO DOE RUN (KY)	DIOXIN (WATER)
OHIO RIVER	5140201	HARRISON	INH5_01	OHIO RIVER - MOSQITO CREEK (IN) TO DOE RUN (KY)	PCBS (WATER)
OHIO RIVER	5140201	HARRISON	INH5_01	OHIO RIVER - MOSQITO CREEK (IN) TO DOE RUN (KY)	E. COLI
OHIO RIVER	5140201	HARRISON	INH5_02	OHIO RIVER - DOE RUN (KY) TO BUCK CREEK (KY)	DIOXIN (WATER)
OHIO RIVER	5140201	HARRISON	INH5_02	OHIO RIVER - DOE RUN (KY) TO BUCK CREEK (KY)	E. COLI
OHIO RIVER	5140201	HARRISON	INH5_02	OHIO RIVER - DOE RUN (KY) TO BUCK CREEK (KY)	PCBS (WATER)
OHIO RIVER	5140201	HARRISON	INH5_02	OHIO RIVER - DOE RUN (KY) TO BUCK CREEK (KY)	TOTAL MERCURY (WATER)
OHIO RIVER	5140201	HARRISON	INH5_03	OHIO RIVER - BUCK CREEK (KY) TO FRENCH CREEK (KY)	E. COLI
OHIO RIVER	5140201	HARRISON	INH5_03	OHIO RIVER - BUCK CREEK (KY) TO FRENCH CREEK (KY)	PCBS (WATER)
OHIO RIVER	5140201	HARRISON	INH5_03	OHIO RIVER - BUCK CREEK (KY) TO FRENCH CREEK (KY)	DIOXIN (WATER)
OHIO RIVER	5140201	HARRISON	INH5_03	OHIO RIVER - BUCK CREEK (KY) TO FRENCH CREEK (KY)	TOTAL MERCURY (WATER)
OHIO RIVER	5140201	HARRISON	INH5_04	OHIO RIVER - FRENCH CREEK (KY) TO NEW AMSTERDAM, IN	E. COLI
OHIO RIVER	5140201	HARRISON	INH5_04	OHIO RIVER - FRENCH CREEK (KY) TO NEW AMSTERDAM, IN	DIOXIN (WATER)
OHIO RIVER	5140201	HARRISON	INH5_04	OHIO RIVER - FRENCH CREEK (KY) TO NEW AMSTERDAM, IN	TOTAL MERCURY (WATER)
OHIO RIVER	5140201	HARRISON	INH5_04	OHIO RIVER - FRENCH CREEK (KY) TO NEW AMSTERDAM, IN	PCBS (WATER)
OHIO RIVER	5140201	HARRISON	INH5_05	OHIO RIVER - NEW AMSTERDAM, IN TO BLUE RIVER (IN)	TOTAL MERCURY (WATER)
OHIO RIVER	5140201	HARRISON	INH5_05	OHIO RIVER - NEW AMSTERDAM, IN TO BLUE RIVER (IN)	PCBS (WATER)
OHIO RIVER	5140201	HARRISON	INH5_05	OHIO RIVER - NEW AMSTERDAM, IN TO BLUE RIVER (IN)	DIOXIN (WATER)
OHIO RIVER	5140201	HARRISON	INH5_05	OHIO RIVER - NEW AMSTERDAM, IN TO BLUE RIVER (IN)	E. COLI
OHIO RIVER	5140201	CRAWFORD	INH5_06	OHIO RIVER - BLUE RIVER (IN) TO WOLF CREEK (KY)	E. COLI
OHIO RIVER	5140201	CRAWFORD	INH5_06	OHIO RIVER - BLUE RIVER (IN) TO WOLF CREEK (KY)	PCBS (WATER)
OHIO RIVER	5140201	CRAWFORD	INH5_06	OHIO RIVER - BLUE RIVER (IN) TO WOLF CREEK (KY)	DIOXIN (WATER)
OHIO RIVER	5140201	CRAWFORD	INH5_06	OHIO RIVER - BLUE RIVER (IN) TO WOLF CREEK (KY)	TOTAL MERCURY (WATER)

BASIN	HYDROLOGIC UNIT CODE	COUNTY	ASSESSMENT UNIT ID	ASSESSMENT UNIT NAME	CAUSE OF IMPAIRMENT
OHIO RIVER	5140201	CRAWFORD	INH5_07	OHIO RIVER - WOLF CREEK (KY) TO LITTLE BLUE RIVER (IN)	TOTAL MERCURY (WATER)
OHIO RIVER	5140201	CRAWFORD	INH5_07	OHIO RIVER - WOLF CREEK (KY) TO LITTLE BLUE RIVER (IN)	DIOXIN (WATER)
OHIO RIVER	5140201	CRAWFORD	INH5_07	OHIO RIVER - WOLF CREEK (KY) TO LITTLE BLUE RIVER (IN)	E. COLI
OHIO RIVER	5140201	CRAWFORD	INH5_07	OHIO RIVER - WOLF CREEK (KY) TO LITTLE BLUE RIVER (IN)	PCBS (WATER)
OHIO RIVER	5140201	PERRY	INH5_08	OHIO RIVER - LITTLE BLUE RIVER (IN) TO SPRING CREEK (KY)	TOTAL MERCURY (WATER)
OHIO RIVER	5140201	PERRY	INH5_08	OHIO RIVER - LITTLE BLUE RIVER (IN) TO SPRING CREEK (KY)	DIOXIN (WATER)
OHIO RIVER	5140201	PERRY	INH5_08	OHIO RIVER - LITTLE BLUE RIVER (IN) TO SPRING CREEK (KY)	E. COLI
OHIO RIVER	5140201	PERRY	INH5_08	OHIO RIVER - LITTLE BLUE RIVER (IN) TO SPRING CREEK (KY)	PCBS (WATER)
OHIO RIVER	5140201	PERRY	INH5_09	OHIO RIVER - SPRING CREEK (KY) TO OIL CREEK (IN)	DIOXIN (WATER)
OHIO RIVER	5140201	PERRY	INH5_09	OHIO RIVER - SPRING CREEK (KY) TO OIL CREEK (IN)	E. COLI
OHIO RIVER	5140201	PERRY	INH5_09	OHIO RIVER - SPRING CREEK (KY) TO OIL CREEK (IN)	PCBS (WATER)
OHIO RIVER	5140201	PERRY	INH5_09	OHIO RIVER - SPRING CREEK (KY) TO OIL CREEK (IN)	TOTAL MERCURY (WATER)
OHIO RIVER	5140201	PERRY	INH5_10	OHIO RIVER - OIL CREEK (IN) TO YELLOW BANK CREEK (KY)	TOTAL MERCURY (WATER)
OHIO RIVER	5140201	PERRY	INH5_10	OHIO RIVER - OIL CREEK (IN) TO YELLOW BANK CREEK (KY)	E. COLI
OHIO RIVER	5140201	PERRY	INH5_10	OHIO RIVER - OIL CREEK (IN) TO YELLOW BANK CREEK (KY)	PCBS (WATER)
OHIO RIVER	5140201	PERRY	INH5_10	OHIO RIVER - OIL CREEK (IN) TO YELLOW BANK CREEK (KY)	DIOXIN (WATER)
OHIO RIVER	5140201	PERRY	INH5_11	OHIO RIVER - YELLOW BANK CREEK (KY) TO SINKING CREEK (KY)	PCBS (WATER)
OHIO RIVER	5140201	PERRY	INH5_11	OHIO RIVER - YELLOW BANK CREEK (KY) TO SINKING CREEK (KY)	E. COLI
OHIO RIVER	5140201	PERRY	INH5_11	OHIO RIVER - YELLOW BANK CREEK (KY) TO SINKING CREEK (KY)	DIOXIN (WATER)
OHIO RIVER	5140201	PERRY	INH5_11	OHIO RIVER - YELLOW BANK CREEK (KY) TO SINKING CREEK (KY)	TOTAL MERCURY (WATER)
OHIO RIVER	5140201	PERRY	INH5_12	OHIO RIVER - SINKING CREEK (KY) TO BEAR CREEK (IN)	TOTAL MERCURY (WATER)
OHIO RIVER	5140201	PERRY	INH5_12	OHIO RIVER - SINKING CREEK (KY) TO BEAR CREEK (IN)	PCBS (WATER)
OHIO RIVER	5140201	PERRY	INH5_12	OHIO RIVER - SINKING CREEK (KY) TO BEAR CREEK (IN)	DIOXIN (WATER)
OHIO RIVER	5140201	PERRY	INH5_12	OHIO RIVER - SINKING CREEK (KY) TO BEAR CREEK (IN)	E. COLI
OHIO RIVER	5140201	PERRY	INH5_13	OHIO RIVER - BEAR CREEK (IN) TO CLOVER CREEK (KY)	DIOXIN (WATER)
OHIO RIVER	5140201	PERRY	INH5_13	OHIO RIVER - BEAR CREEK (IN) TO CLOVER CREEK (KY)	E. COLI

BASIN	HYDROLOGIC UNIT CODE	COUNTY	ASSESSMENT UNIT ID	ASSESSMENT UNIT NAME	CAUSE OF IMPAIRMENT
OHIO RIVER	5140201	PERRY	INH5_13	OHIO RIVER - BEAR CREEK (IN) TO CLOVER CREEK (KY)	PCBS (WATER)
OHIO RIVER	5140201	PERRY	INH5_13	OHIO RIVER - BEAR CREEK (IN) TO CLOVER CREEK (KY)	TOTAL MERCURY (WATER)
OHIO RIVER	5140201	PERRY	INH5_14	OHIO RIVER - CLOVER CREEK (KY) TO DEER CREEK (IN)	E. COLI
OHIO RIVER	5140201	PERRY	INH5_14	OHIO RIVER - CLOVER CREEK (KY) TO DEER CREEK (IN)	PCBS (WATER)
OHIO RIVER	5140201	PERRY	INH5_14	OHIO RIVER - CLOVER CREEK (KY) TO DEER CREEK (IN)	DIOXIN (WATER)
OHIO RIVER	5140201	PERRY	INH5_14	OHIO RIVER - CLOVER CREEK (KY) TO DEER CREEK (IN)	TOTAL MERCURY (WATER)
OHIO RIVER	5140201	PERRY	INH5_15	OHIO RIVER - DEER CREEK (IN) TO CANNELTON LOCKS AND DAM	TOTAL MERCURY (WATER)
OHIO RIVER	5140201	PERRY	INH5_15	OHIO RIVER - DEER CREEK (IN) TO CANNELTON LOCKS AND DAM	DIOXIN (WATER)
OHIO RIVER	5140201	PERRY	INH5_15	OHIO RIVER - DEER CREEK (IN) TO CANNELTON LOCKS AND DAM	E. COLI
OHIO RIVER	5140201	PERRY	INH5_15	OHIO RIVER - DEER CREEK (IN) TO CANNELTON LOCKS AND DAM	PCBS (WATER)
OHIO RIVER	5140201	PERRY	INH5_16	OHIO RIVER - CANNELTON LOCKS AND DAM TO TELL CITY, IN	DIOXIN (WATER)
OHIO RIVER	5140201	PERRY	INH5_16	OHIO RIVER - CANNELTON LOCKS AND DAM TO TELL CITY, IN	E. COLI
OHIO RIVER	5140201	PERRY	INH5_16	OHIO RIVER - CANNELTON LOCKS AND DAM TO TELL CITY, IN	PCBS (WATER)
OHIO RIVER	5140201	PERRY	INH5_16	OHIO RIVER - CANNELTON LOCKS AND DAM TO TELL CITY, IN	TOTAL MERCURY (WATER)
OHIO RIVER	5140201	PERRY	INH6_01	OHIO RIVER - TELL CITY, IN TO ANDERSON RIVER (IN)	DIOXIN (WATER)
OHIO RIVER	5140201	PERRY	INH6_01	OHIO RIVER - TELL CITY, IN TO ANDERSON RIVER (IN)	TOTAL MERCURY (WATER)
OHIO RIVER	5140201	PERRY	INH6_01	OHIO RIVER - TELL CITY, IN TO ANDERSON RIVER (IN)	E. COLI
OHIO RIVER	5140201	PERRY	INH6_01	OHIO RIVER - TELL CITY, IN TO ANDERSON RIVER (IN)	PCBS (WATER)
OHIO RIVER	5140201	SPENCER	INH6_02	OHIO RIVER - ANDERSON RIVER (IN) TO CROOKED CREEK (IN)	TOTAL MERCURY (WATER)
OHIO RIVER	5140201	SPENCER	INH6_02	OHIO RIVER - ANDERSON RIVER (IN) TO CROOKED CREEK (IN)	DIOXIN (WATER)
OHIO RIVER	5140201	SPENCER	INH6_02	OHIO RIVER - ANDERSON RIVER (IN) TO CROOKED CREEK (IN)	E. COLI
OHIO RIVER	5140201	SPENCER	INH6_02	OHIO RIVER - ANDERSON RIVER (IN) TO CROOKED CREEK (IN)	PCBS (WATER)
OHIO RIVER	5140201	SPENCER	INH6_03	OHIO RIVER - CROOKED CREEK (IN) TO YELLOW CREEK (KY) NEAR LE	PCBS (WATER)
OHIO RIVER	5140201	SPENCER	INH6_03	OHIO RIVER - CROOKED CREEK (IN) TO YELLOW CREEK (KY) NEAR LE	DIOXIN (WATER)
OHIO RIVER	5140201	SPENCER	INH6_03	OHIO RIVER - CROOKED CREEK (IN) TO YELLOW CREEK (KY) NEAR LE	TOTAL MERCURY (WATER)
OHIO RIVER	5140201	SPENCER	INH6_03	OHIO RIVER - CROOKED CREEK (IN) TO YELLOW CREEK (KY) NEAR LE	E. COLI

BASIN	HYDROLOGIC UNIT CODE	COUNTY	ASSESSMENT UNIT ID	ASSESSMENT UNIT NAME	CAUSE OF IMPAIRMENT
OHIO RIVER	5140201	SPENCER	INH6_04	OHIO RIVER - YELLOW CREEK (KY) NEAR LEWISPORT, KY TO GRANDVI	TOTAL MERCURY (WATER)
OHIO RIVER	5140201	SPENCER	INH6_04	OHIO RIVER - YELLOW CREEK (KY) NEAR LEWISPORT, KY TO GRANDVI	DIOXIN (WATER)
OHIO RIVER	5140201	SPENCER	INH6_04	OHIO RIVER - YELLOW CREEK (KY) NEAR LEWISPORT, KY TO GRANDVI	E. COLI
OHIO RIVER	5140201	SPENCER	INH6_04	OHIO RIVER - YELLOW CREEK (KY) NEAR LEWISPORT, KY TO GRANDVI	PCBS (WATER)
OHIO RIVER	5140201	SPENCER	INH6_05	OHIO RIVER - GRANDVIEW, IN TO ROCKPORT, IN	TOTAL MERCURY (WATER)
OHIO RIVER	5140201	SPENCER	INH6_05	OHIO RIVER - GRANDVIEW, IN TO ROCKPORT, IN	PCBS (WATER)
OHIO RIVER	5140201	SPENCER	INH6_05	OHIO RIVER - GRANDVIEW, IN TO ROCKPORT, IN	DIOXIN (WATER)
OHIO RIVER	5140201	SPENCER	INH6_05	OHIO RIVER - GRANDVIEW, IN TO ROCKPORT, IN	E. COLI
OHIO RIVER	5140201	SPENCER	INH6_06	OHIO RIVER - ROCKPORT, IN TO YELLOW CREEK (KY) NEAR OWNESBOR	PCBS (WATER)
OHIO RIVER	5140201	SPENCER	INH6_06	OHIO RIVER - ROCKPORT, IN TO YELLOW CREEK (KY) NEAR OWNESBOR	E. COLI
OHIO RIVER	5140201	SPENCER	INH6_06	OHIO RIVER - ROCKPORT, IN TO YELLOW CREEK (KY) NEAR OWNESBOR	DIOXIN (WATER)
OHIO RIVER	5140201	SPENCER	INH6_06	OHIO RIVER - ROCKPORT, IN TO YELLOW CREEK (KY) NEAR OWNESBOR	TOTAL MERCURY (WATER)
OHIO RIVER	5140201	SPENCER	INH6_07	OHIO RIVER - YELLOW CREEK (KY) TO CANEY CREEK (IN)	TOTAL MERCURY (WATER)
OHIO RIVER	5140201	SPENCER	INH6_07	OHIO RIVER - YELLOW CREEK (KY) TO CANEY CREEK (IN)	DIOXIN (WATER)
OHIO RIVER	5140201	SPENCER	INH6_07	OHIO RIVER - YELLOW CREEK (KY) TO CANEY CREEK (IN)	E. COLI
OHIO RIVER	5140201	SPENCER	INH6_07	OHIO RIVER - YELLOW CREEK (KY) TO CANEY CREEK (IN)	PCBS (WATER)
OHIO RIVER	5140201	SPENCER	INH6_08	OHIO RIVER - CANEY CREEK (IN) TO LITTLE PIGEON CREEK (IN)	TOTAL MERCURY (WATER)
OHIO RIVER	5140201	SPENCER	INH6_08	OHIO RIVER - CANEY CREEK (IN) TO LITTLE PIGEON CREEK (IN)	DIOXIN (WATER)
OHIO RIVER	5140201	SPENCER	INH6_08	OHIO RIVER - CANEY CREEK (IN) TO LITTLE PIGEON CREEK (IN)	PCBS (WATER)
OHIO RIVER	5140201	SPENCER	INH6_08	OHIO RIVER - CANEY CREEK (IN) TO LITTLE PIGEON CREEK (IN)	E. COLI
OHIO RIVER	5140201	SPENCER	INH6_09	OHIO RIVER - LITTLE PIGEON CREEK (IN) TO FRENCH ISLANDS NOS	TOTAL MERCURY (WATER)
OHIO RIVER	5140201	SPENCER	INH6_09	OHIO RIVER - LITTLE PIGEON CREEK (IN) TO FRENCH ISLANDS NOS	DIOXIN (WATER)
OHIO RIVER	5140201	SPENCER	INH6_09	OHIO RIVER - LITTLE PIGEON CREEK (IN) TO FRENCH ISLANDS NOS	E. COLI
OHIO RIVER	5140201	SPENCER	INH6_09	OHIO RIVER - LITTLE PIGEON CREEK (IN) TO FRENCH ISLANDS NOS	PCBS (WATER)
OHIO RIVER	5140201	WARRICK	INH6_10	OHIO RIVER - FRENCH ISLANDS, NOS 1 AND 2 TO NEWBURGH LOCKS A	TOTAL MERCURY (WATER)

BASIN	HYDROLOGIC UNIT CODE	COUNTY	ASSESSMENT UNIT ID	ASSESSMENT UNIT NAME	CAUSE OF IMPAIRMENT
OHIO RIVER	5140201	WARRICK	INH6_10	OHIO RIVER - FRENCH ISLANDS, NOS 1 AND 2 TO NEWBURGH LOCKS A	PCBS (WATER)
OHIO RIVER	5140201	WARRICK	INH6_10	OHIO RIVER - FRENCH ISLANDS, NOS 1 AND 2 TO NEWBURGH LOCKS A	DIOXIN (WATER)
OHIO RIVER	5140201	WARRICK	INH6_10	OHIO RIVER - FRENCH ISLANDS, NOS 1 AND 2 TO NEWBURGH LOCKS A	E. COLI
OHIO RIVER	5140201	WARRICK	INH7_01	OHIO RIVER - NEWBURGH LOCKS AND DAM TO GREEN RIVER (KY)	E. COLI
OHIO RIVER	5140201	WARRICK	INH7_01	OHIO RIVER - NEWBURGH LOCKS AND DAM TO GREEN RIVER (KY)	PCBS (WATER)
OHIO RIVER	5140201	WARRICK	INH7_01	OHIO RIVER - NEWBURGH LOCKS AND DAM TO GREEN RIVER (KY)	DIOXIN (WATER)
OHIO RIVER	5140201	WARRICK	INH7_01	OHIO RIVER - NEWBURGH LOCKS AND DAM TO GREEN RIVER (KY)	TOTAL MERCURY (WATER)
OHIO RIVER	5120202	VANDERBURGH	INH8_01	OHIO RIVER - EVANSVILLE, IN (UPSTREAM) TO EVANSVILLE, IN (DOWNSTREAM)	E. COLI
OHIO RIVER	5140202	VANDERBURGH	INH8_01	OHIO RIVER - EVANSVILLE, IN (UPSTREAM) TO EVANSVILLE, IN (D	DIOXIN (WATER)
OHIO RIVER	5140202	VANDERBURGH	INH8_01	OHIO RIVER - EVANSVILLE, IN (UPSTREAM) TO EVANSVILLE, IN (D	PCBS (WATER)
OHIO RIVER	5140202	VANDERBURGH	INH8_01	OHIO RIVER - EVANSVILLE, IN (UPSTREAM) TO EVANSVILLE, IN (D	TOTAL MERCURY (WATER)
OHIO RIVER	5140202	VANDERBURGH	INH8_02	OHIO RIVER - EVANSVILLE, IN (DOWNSTREAM) TO HENDERSON, KY	DIOXIN (WATER)
OHIO RIVER	5140202	VANDERBURGH	INH8_02	OHIO RIVER - EVANSVILLE, IN (DOWNSTREAM) TO HENDERSON, KY	PCBS (WATER)
OHIO RIVER	5140202	VANDERBURGH	INH8_02	OHIO RIVER - EVANSVILLE, IN (DOWNSTREAM) TO HENDERSON, KY	TOTAL MERCURY (WATER)
OHIO RIVER	5140202	VANDERBURGH	INH8_02	OHIO RIVER - EVANSVILLE, IN (DOWNSTREAM) TO HENDERSON, KY	E. COLI
OHIO RIVER	5140202	VANDERBURGH	INH8_03	OHIO RIVER - HENDERSON, KY TO CANOE CREEK (KY)	DIOXIN (WATER)
OHIO RIVER	5140202	VANDERBURGH	INH8_03	OHIO RIVER - HENDERSON, KY TO CANOE CREEK (KY)	TOTAL MERCURY (WATER)
OHIO RIVER	5140202	VANDERBURGH	INH8_03	OHIO RIVER - HENDERSON, KY TO CANOE CREEK (KY)	PCBS (WATER)
OHIO RIVER	5140202	VANDERBURGH	INH8_03	OHIO RIVER - HENDERSON, KY TO CANOE CREEK (KY)	E. COLI
OHIO RIVER	5140202	VANDERBURGH	INH8_04	OHIO RIVER - CANOE CREEK (KY) TO BAYOU CREEK (IN)	E. COLI
OHIO RIVER	5140202	VANDERBURGH	INH8_04	OHIO RIVER - CANOE CREEK (KY) TO BAYOU CREEK (IN)	PCBS (WATER)
OHIO RIVER	5140202	VANDERBURGH	INH8_04	OHIO RIVER - CANOE CREEK (KY) TO BAYOU CREEK (IN)	DIOXIN (WATER)
OHIO RIVER	5140202	VANDERBURGH	INH8_04	OHIO RIVER - CANOE CREEK (KY) TO BAYOU CREEK (IN)	TOTAL MERCURY (WATER)
OHIO RIVER	5140202	POSEY	INH8_05	OHIO RIVER - BAYOU CREEK (IN) TO DS END OF OHIO RIVER CHANNE	TOTAL MERCURY (WATER)
OHIO RIVER	5140202	POSEY	INH8_05	OHIO RIVER - BAYOU CREEK (IN) TO DS END OF OHIO RIVER CHANNE	DIOXIN (WATER)
OHIO RIVER	5140202	POSEY	INH8_05	OHIO RIVER - BAYOU CREEK (IN) TO DS END OF OHIO RIVER CHANNE	E. COLI

BASIN	HYDROLOGIC UNIT CODE	COUNTY	ASSESSMENT UNIT ID	ASSESSMENT UNIT NAME	CAUSE OF IMPAIRMENT
OHIO RIVER	5140202	POSEY	INH8_05	OHIO RIVER - BAYOU CREEK (IN) TO DS END OF OHIO RIVER CHANNE	PCBS (WATER)
OHIO RIVER	5140202	POSEY	INH8_06	OHIO RIVER - OHIO RIVER CHANNEL SOUTH OF DIAMOND ISLAND	TOTAL MERCURY (WATER)
OHIO RIVER	5140202	POSEY	INH8_06	OHIO RIVER - OHIO RIVER CHANNEL SOUTH OF DIAMOND ISLAND	DIOXIN (WATER)
OHIO RIVER	5140202	POSEY	INH8_06	OHIO RIVER - OHIO RIVER CHANNEL SOUTH OF DIAMOND ISLAND	PCBS (WATER)
OHIO RIVER	5140202	POSEY	INH8_06	OHIO RIVER - OHIO RIVER CHANNEL SOUTH OF DIAMOND ISLAND	E. COLI
OHIO RIVER	5140202	POSEY	INH8_07	OHIO RIVER - DS END OF DIAMOND ISLAND TO MOUNT VERNON, IN	DIOXIN (WATER)
OHIO RIVER	5140202	POSEY	INH8_07	OHIO RIVER - DS END OF DIAMOND ISLAND TO MOUNT VERNON, IN	E. COLI
OHIO RIVER	5140202	POSEY	INH8_07	OHIO RIVER - DS END OF DIAMOND ISLAND TO MOUNT VERNON, IN	PCBS (WATER)
OHIO RIVER	5140202	POSEY	INH8_07	OHIO RIVER - DS END OF DIAMOND ISLAND TO MOUNT VERNON, IN	TOTAL MERCURY (WATER)
OHIO RIVER	5140202	POSEY	INH8_08	OHIO RIVER - MOUNT VERNON, IN TO DS END OF OHIO RIVER CHANNE	DIOXIN (WATER)
OHIO RIVER	5140202	POSEY	INH8_08	OHIO RIVER - MOUNT VERNON, IN TO DS END OF OHIO RIVER CHANNE	E. COLI
OHIO RIVER	5140202	POSEY	INH8_08	OHIO RIVER - MOUNT VERNON, IN TO DS END OF OHIO RIVER CHANNE	PCBS (WATER)
OHIO RIVER	5140202	POSEY	INH8_08	OHIO RIVER - MOUNT VERNON, IN TO DS END OF OHIO RIVER CHANNE	TOTAL MERCURY (WATER)
OHIO RIVER	5140202	POSEY	INH8_09	OHIO RIVER CHANNEL EAST OF SLIM ISLAND	PCBS (WATER)
OHIO RIVER	5140202	POSEY	INH8_09	OHIO RIVER CHANNEL EAST OF SLIM ISLAND	E. COLI
OHIO RIVER	5140202	POSEY	INH8_09	OHIO RIVER CHANNEL EAST OF SLIM ISLAND	DIOXIN (WATER)
OHIO RIVER	5140202	POSEY	INH8_09	OHIO RIVER CHANNEL EAST OF SLIM ISLAND	TOTAL MERCURY (WATER)
OHIO RIVER	5140202	POSEY	INH8_10	OHIO RIVER - DS END OF SLIM ISLAND TO HOVEY LAKE DRAIN (IN)	E. COLI
OHIO RIVER	5140202	POSEY	INH8_10	OHIO RIVER - DS END OF SLIM ISLAND TO HOVEY LAKE DRAIN (IN)	PCBS (WATER)
OHIO RIVER	5140202	POSEY	INH8_10	OHIO RIVER - DS END OF SLIM ISLAND TO HOVEY LAKE DRAIN (IN)	TOTAL MERCURY (WATER)
OHIO RIVER	5140202	POSEY	INH8_10	OHIO RIVER - DS END OF SLIM ISLAND TO HOVEY LAKE DRAIN (IN)	DIOXIN (WATER)
OHIO RIVER	5120202	POSEY	INH8_11	OHIO RIVER - HOVEY LAKE DRAIN (IN) TO LOST CREEK (KY)	E. COLI
OHIO RIVER	5140202	POSEY	INH8_11	OHIO RIVER - HOVEY LAKE DRAIN (IN) TO LOST CREEK (JOHN T. MY	DIOXIN (WATER)
OHIO RIVER	5140202	POSEY	INH8_11	OHIO RIVER - HOVEY LAKE DRAIN (IN) TO LOST CREEK (JOHN T. MY	PCBS (WATER)
OHIO RIVER	5140202	POSEY	INH8_11	OHIO RIVER - HOVEY LAKE DRAIN (IN) TO LOST CREEK (JOHN T. MY	TOTAL MERCURY (WATER)
OHIO RIVER	5140202	POSEY	INH8_12	OHIO RIVER - LOST CREEK (KY) TO UNIONTOWN (JOHN T. MYERS) LO	PCBS (WATER)

BASIN	HYDROLOGIC UNIT CODE	COUNTY	ASSESSMENT UNIT ID	ASSESSMENT UNIT NAME	CAUSE OF IMPAIRMENT
OHIO RIVER	5140202	POSEY	INH8_12	OHIO RIVER - LOST CREEK (KY) TO UNIONTOWN (JOHN T. MYERS) LO	TOTAL MERCURY (WATER)
OHIO RIVER	5140202	POSEY	INH8_12	OHIO RIVER - LOST CREEK (KY) TO UNIONTOWN (JOHN T. MYERS) LO	DIOXIN (WATER)
OHIO RIVER	5120202	POSEY	INH9_01	OHIO RIVER - UNIONTOWN (JOHN T. MYERS) LOCKS AND DAM TO WABASH RIVER	E. COLI
OHIO RIVER	5140202	POSEY	INH9_01	OHIO RIVER - UNIONTOWN (JOHN T. MYERS) LOCKS AND DAM TO WABA	PCBS (WATER)
OHIO RIVER	5140202	POSEY	INH9_01	OHIO RIVER - UNIONTOWN (JOHN T. MYERS) LOCKS AND DAM TO WABA	DIOXIN (WATER)
OHIO RIVER	5140202	POSEY	INH9_01	OHIO RIVER - UNIONTOWN (JOHN T. MYERS) LOCKS AND DAM TO WABA	TOTAL MERCURY (WATER)
GREAT LAKES	40500010801	STEUBEN	INJ0181_T1001	BIG OTTER LAKE INLET	IMPAIRED BIOTIC COMMUNITIES
GREAT LAKES	40500010801	STEUBEN	INJ0181_T1002	FOLLETTE CREEK	IMPAIRED BIOTIC COMMUNITIES
GREAT LAKES	40500010801	STEUBEN	INJ0181_T1004	WALTERS LAKE INLET	IMPAIRED BIOTIC COMMUNITIES
GREAT LAKES	40500010801	STEUBEN	INJ0181_T1007	MARSH LAKE OUTLET	IMPAIRED BIOTIC COMMUNITIES
GREAT LAKES	40500010801	STEUBEN	INJ0181_T1008	GREEN LAKE OUTLET	IMPAIRED BIOTIC COMMUNITIES
GREAT LAKES	40500010804	STEUBEN	INJ0184_01	CROOKED CREEK	E. COLI
GREAT LAKES	40500011001	STEUBEN	INJ01A1_T1003	COLE DITCH	E. COLI
GREAT LAKES	40500011002	STEUBEN	INJ01A2_01	PIGEON CREEK	IMPAIRED BIOTIC COMMUNITIES
GREAT LAKES	40500011002	STEUBEN	INJ01A2_T1002	JOHNSON DITCH	E. COLI
GREAT LAKES	40500011002	STEUBEN	INJ01A2_T1004	MUD CREEK	CHLORIDE
GREAT LAKES	40500011003	STEUBEN	INJ01A3_01	PIGEON CREEK	IMPAIRED BIOTIC COMMUNITIES
GREAT LAKES	40500011003	STEUBEN	INJ01A3_T1002	PIGEON CREEK - UNNAMED TRIBUTARY	IMPAIRED BIOTIC COMMUNITIES
GREAT LAKES	40500011003	STEUBEN	INJ01A3_T1002	PIGEON CREEK - UNNAMED TRIBUTARY	E. COLI
GREAT LAKES	40500011003	STEUBEN	INJ01A3_T1003	PIGEON CREEK - UNNAMED TRIBUTARY	IMPAIRED BIOTIC COMMUNITIES
GREAT LAKES	40500011003	STEUBEN	INJ01A3_T1004	JOHNSON DITCH	IMPAIRED BIOTIC COMMUNITIES
GREAT LAKES	40500011003	STEUBEN	INJ01A3_T1005	JOHNSON DITCH - UNNAMED TRIBUTARY	IMPAIRED BIOTIC COMMUNITIES
GREAT LAKES	40500011004	STEUBEN	INJ01A4_01	SMATHERS DITCH	DISSOLVED OXYGEN
GREAT LAKES	40500011004	STEUBEN	INJ01A4_01	SMATHERS DITCH	E. COLI
GREAT LAKES	40500011004	STEUBEN	INJ01A4_01	SMATHERS DITCH	IMPAIRED BIOTIC COMMUNITIES
GREAT LAKES	40500011004	STEUBEN	INJ01A4_02	TURKEY CREEK	DISSOLVED OXYGEN
GREAT LAKES	40500011004	STEUBEN	INJ01A4_02	TURKEY CREEK	IMPAIRED BIOTIC COMMUNITIES

BASIN	HYDROLOGIC UNIT CODE	COUNTY	ASSESSMENT UNIT ID	ASSESSMENT UNIT NAME	CAUSE OF IMPAIRMENT
GREAT LAKES	40500011004	STEUBEN	INJ01A4_T1001	CONRAD DITCH	E. COLI
GREAT LAKES	40500011004	STEUBEN	INJ01A4_T1001	CONRAD DITCH	IMPAIRED BIOTIC COMMUNITIES
GREAT LAKES	40500011004	STEUBEN	INJ01A4_T1001	CONRAD DITCH	DISSOLVED OXYGEN
GREAT LAKES	40500011004	STEUBEN	INJ01A4_T1002	INLET TO LITTLE TURKEY LAKE	IMPAIRED BIOTIC COMMUNITIES
GREAT LAKES	40500011004	STEUBEN	INJ01A4_T1002	INLET TO LITTLE TURKEY LAKE	DISSOLVED OXYGEN
GREAT LAKES	40500011004	STEUBEN	INJ01A4_T1002	INLET TO LITTLE TURKEY LAKE	E. COLI
GREAT LAKES	40500011004	STEUBEN	INJ01A4_T1003	TURKEY CREEK - UNNAMED TRIBUTARY	DISSOLVED OXYGEN
GREAT LAKES	40500011004	STEUBEN	INJ01A4_T1003	TURKEY CREEK - UNNAMED TRIBUTARY	IMPAIRED BIOTIC COMMUNITIES
GREAT LAKES	40500011004	STEUBEN	INJ01A4_T1005	DEETZ DITCH	DISSOLVED OXYGEN
GREAT LAKES	40500011004	STEUBEN	INJ01A4_T1005	DEETZ DITCH	IMPAIRED BIOTIC COMMUNITIES
GREAT LAKES	40500011007	STEUBEN	INJ01A7_T1001	INLET TO OTTER LAKE	IMPAIRED BIOTIC COMMUNITIES
GREAT LAKES	40500011008	LAGRANGE	INJ01A8_T1002	INLET TO MUD LAKE	IMPAIRED BIOTIC COMMUNITIES
GREAT LAKES	40500011008	LAGRANGE	INJ01A8_T1003	MUD LAKE INLET - UNNAMED TRIBUTARY	DISSOLVED OXYGEN
GREAT LAKES	40500011008	LAGRANGE	INJ01A8_T1008	INLET TO LITTLE TURKEY LAKE	DISSOLVED OXYGEN
GREAT LAKES	40500011008	LAGRANGE	INJ01A8_T1008	INLET TO LITTLE TURKEY LAKE	IMPAIRED BIOTIC COMMUNITIES
GREAT LAKES	40500011009	LAGRANGE	INJ01A9_01	PIGEON CREEK	IMPAIRED BIOTIC COMMUNITIES
GREAT LAKES	40500011009	LAGRANGE	INJ01A9_T1001	PIGEON CREEK - UNNAMED TRIBUTARY	E. COLI
GREAT LAKES	40500011009	LAGRANGE	INJ01A9_T1001A	PIGEON CREEK - UNNAMED TRIBUTARY	E. COLI
GREAT LAKES	40500011010	LAGRANGE	INJ01AA_01	PIGEON CREEK	E. COLI
GREAT LAKES	40500011101	LAGRANGE	INJ01B1_01	FLY CREEK, EAST	DISSOLVED OXYGEN
GREAT LAKES	40500011101	LAGRANGE	INJ01B1_01	FLY CREEK, EAST	IMPAIRED BIOTIC COMMUNITIES
GREAT LAKES	40500011101	LAGRANGE	INJ01B1_01	FLY CREEK, EAST	E. COLI
GREAT LAKES	40500011101	LAGRANGE	INJ01B1_02	FLY CREEK, EAST	DISSOLVED OXYGEN
GREAT LAKES	40500011101	LAGRANGE	INJ01B1_02	FLY CREEK, EAST	IMPAIRED BIOTIC COMMUNITIES
GREAT LAKES	40500011101	LAGRANGE	INJ01B1_T1001	ROYER LAKE INLET	DISSOLVED OXYGEN
GREAT LAKES	40500011101	LAGRANGE	INJ01B1_T1001	ROYER LAKE INLET	E. COLI
GREAT LAKES	40500011101	LAGRANGE	INJ01B1_T1001	ROYER LAKE INLET	IMPAIRED BIOTIC COMMUNITIES

BASIN	HYDROLOGIC UNIT CODE	COUNTY	ASSESSMENT UNIT ID	ASSESSMENT UNIT NAME	CAUSE OF IMPAIRMENT
GREAT LAKES	40500011101	LAGRANGE	INJ01B1_T1002	ROYER LAKE INLET	DISSOLVED OXYGEN
GREAT LAKES	40500011101	LAGRANGE	INJ01B1_T1002	ROYER LAKE INLET	E. COLI
GREAT LAKES	40500011101	LAGRANGE	INJ01B1_T1002	ROYER LAKE INLET	IMPAIRED BIOTIC COMMUNITIES
GREAT LAKES	40500011101	LAGRANGE	INJ01B1_T1003	FISH LAKE INLET	DISSOLVED OXYGEN
GREAT LAKES	40500011101	LAGRANGE	INJ01B1_T1003	FISH LAKE INLET	E. COLI
GREAT LAKES	40500011101	LAGRANGE	INJ01B1_T1003	FISH LAKE INLET	IMPAIRED BIOTIC COMMUNITIES
GREAT LAKES	40500011101	LAGRANGE	INJ01B1_T1004	STONER DITCH	DISSOLVED OXYGEN
GREAT LAKES	40500011101	LAGRANGE	INJ01B1_T1004	STONER DITCH	IMPAIRED BIOTIC COMMUNITIES
GREAT LAKES	40500011102	LAGRANGE	INJ01B2_01	FLY CREEK	DISSOLVED OXYGEN
GREAT LAKES	40500011103	LAGRANGE	INJ01B3_01	PIGEON RIVER	IMPAIRED BIOTIC COMMUNITIES
GREAT LAKES	40500011103	LAGRANGE	INJ01B3_03	PIGEON RIVER	IMPAIRED BIOTIC COMMUNITIES
GREAT LAKES	40500011103	LAGRANGE	INJ01B3_T1001	CLINE LAKE INLET	E. COLI
GREAT LAKES	40500011105	LAGRANGE	INJ01B5_01	PAGE DITCH	IMPAIRED BIOTIC COMMUNITIES
GREAT LAKES	40500011105	LAGRANGE	INJ01B5_T1001	COTTON LAKE DITCH	E. COLI
GREAT LAKES	40500011105	LAGRANGE	INJ01B5_T1001	COTTON LAKE DITCH	IMPAIRED BIOTIC COMMUNITIES
GREAT LAKES	40500011105	LAGRANGE	INJ01B5_T1002	PAGE DITCH - UNNAMED TRIBUTARY	IMPAIRED BIOTIC COMMUNITIES
GREAT LAKES	40500011105	LAGRANGE	INJ01B5_T1003	TRUSDALE DITCH	IMPAIRED BIOTIC COMMUNITIES
GREAT LAKES	40500011106	LAGRANGE	INJ01B6_02	PIGEON RIVER	PCBS (FISH TISSUE)
GREAT LAKES	40500011106	LAGRANGE	INJ01B6_T1002	VAN NATTA DITCH	PCBS (FISH TISSUE)
GREAT LAKES	40500011107	LAGRANGE	INJ01B7_01	PIGEON RIVER	IMPAIRED BIOTIC COMMUNITIES
GREAT LAKES	40500011107	LAGRANGE	INJ01B7_01	PIGEON RIVER	E. COLI
GREAT LAKES	40500011107	LAGRANGE	INJ01B7_T1001	FETCH DITCH	IMPAIRED BIOTIC COMMUNITIES
GREAT LAKES	40500011107	ELKHART	INJ01B7_T1001A	FETCH DITCH - UNNAMED TRIBUTARY	E. COLI
GREAT LAKES	40500011107	ELKHART	INJ01B7_T1001A	FETCH DITCH - UNNAMED TRIBUTARY	IMPAIRED BIOTIC COMMUNITIES
GREAT LAKES	40500011107	LAGRANGE	INJ01B7_T1001B	FETCH DITCH	IMPAIRED BIOTIC COMMUNITIES
GREAT LAKES	40500011107	LAGRANGE	INJ01B7_T1001B	FETCH DITCH	E. COLI
GREAT LAKES	40500011201	LAGRANGE	INJ01C1_T1005	EMMA LAKE INLET	AMMONIA
GREAT LAKES	40500011201	LAGRANGE	INJ01C1_T1005	EMMA LAKE INLET	IMPAIRED BIOTIC COMMUNITIES

BASIN	HYDROLOGIC UNIT CODE	COUNTY	ASSESSMENT UNIT ID	ASSESSMENT UNIT NAME	CAUSE OF IMPAIRMENT
GREAT LAKES	40500011201	LAGRANGE	INJ01C2_T1001	LITTLE ELKHART RIVER - UNNAMED TRIBUTARY	DISSOLVED OXYGEN
GREAT LAKES	40500011201	LAGRANGE	INJ01C2_T1001	LITTLE ELKHART RIVER - UNNAMED TRIBUTARY	E. COLI
GREAT LAKES	40500011201	LAGRANGE	INJ01C2_T1001	LITTLE ELKHART RIVER - UNNAMED TRIBUTARY	IMPAIRED BIOTIC COMMUNITIES
GREAT LAKES	40500011204	LAGRANGE	INJ01C4_03	LITTLE ELKHART RIVER	E. COLI
GREAT LAKES	40500011204	ELKHART	INJ01C4_04	LITTLE ELKHART RIVER	E. COLI
GREAT LAKES	40500011205	ELKHART	INJ01C5_02	LITTLE ELKHART RIVER	IMPAIRED BIOTIC COMMUNITIES
GREAT LAKES	40500011205	ELKHART	INJ01C5_02	LITTLE ELKHART RIVER	E. COLI
GREAT LAKES	40500011305	ELKHART	INJ01D5_01	ST. JOSEPH RIVER	IMPAIRED BIOTIC COMMUNITIES
GREAT LAKES	40500011305	ELKHART	INJ01D5_01	ST. JOSEPH RIVER	PCBS (FISH TISSUE)
GREAT LAKES	40500011403	ELKHART	INJ01E3_01	CHRISTINA CREEK	PCBS (FISH TISSUE)
GREAT LAKES	40500011505	NOBLE	INJ01F5_01	ELKHART RIVER, MIDDLE BRANCH	DISSOLVED OXYGEN
GREAT LAKES	40500011505	NOBLE	INJ01F5_01	ELKHART RIVER, MIDDLE BRANCH	E. COLI
GREAT LAKES	40500011505	NOBLE	INJ01F5_01	ELKHART RIVER, MIDDLE BRANCH	IMPAIRED BIOTIC COMMUNITIES
GREAT LAKES	40500011507	NOBLE	INJ01F7_01	ELKHART RIVER, NORTH BRANCH	E. COLI
GREAT LAKES	40500011507	NOBLE	INJ01F7_T1001	ELKHART RIVER, NORTH BRANCH - UNNAMED TRIBUTARY	E. COLI
GREAT LAKES	40500011507	NOBLE	INJ01F7_T1002	BOYD DITCH	E. COLI
GREAT LAKES	40500011602	NOBLE	INJ01G2_01	CARROL CREEK	E. COLI
GREAT LAKES	40500011602	NOBLE	INJ01G2_01	CARROL CREEK	IMPAIRED BIOTIC COMMUNITIES
GREAT LAKES	40500011603	NOBLE	INJ01G3_01	CROFT DITCH	E. COLI
GREAT LAKES	40500011603	NOBLE	INJ01G3_T1001	RIMMEL BRANCH	E. COLI
GREAT LAKES	40500011603	NOBLE	INJ01G3_T1001	RIMMEL BRANCH	IMPAIRED BIOTIC COMMUNITIES
GREAT LAKES	40500011604	NOBLE	INJ01G4_01	ELKHART RIVER, SOUTH BRANCH	IMPAIRED BIOTIC COMMUNITIES
GREAT LAKES	40500011604	NOBLE	INJ01G4_01	ELKHART RIVER, SOUTH BRANCH	E. COLI
GREAT LAKES	40500011605	NOBLE	INJ01G5_01	ELKHART RIVER, SOUTH BRANCH	E. COLI
GREAT LAKES	40500011704	KOSCIUSKO	INJ01H2_T1003	HOOPINGARNER DITCH	E. COLI
GREAT LAKES	40500011704	KOSCIUSKO	INJ01H4_01	TURKEY CREEK	E. COLI
GREAT LAKES	40500011704	KOSCIUSKO	INJ01H4_T1001	SKINNER DITCH	E. COLI
GREAT LAKES	40500011704	ELKHART	INJ01H4_T1002	TURKEY CREEK - UNNAMED TRIBUTARY	E. COLI
GREAT LAKES	40500011705	KOSCIUSKO	INJ01H5_01	TURKEY CREEK	E. COLI

BASIN	HYDROLOGIC UNIT CODE	COUNTY	ASSESSMENT UNIT ID	ASSESSMENT UNIT NAME	CAUSE OF IMPAIRMENT
GREAT LAKES	40500011705	KOSCIUSKO	INJ01H5_01	TURKEY CREEK	IMPAIRED BIOTIC COMMUNITIES
GREAT LAKES	40500011706	ELKHART	INJ01H6_01	BERLIN COURT DITCH	DISSOLVED OXYGEN
GREAT LAKES	40500011706	ELKHART	INJ01H6_01	BERLIN COURT DITCH	E. COLI
GREAT LAKES	40500011706	ELKHART	INJ01H6_01	BERLIN COURT DITCH	NUTRIENTS
GREAT LAKES	40500011707	KOSCIUSKO	INJ01H7_04	TURKEY CREEK	E. COLI
GREAT LAKES	40500011707	KOSCIUSKO	INJ01H7_T1005	OMAR-NEFF DITCH	IMPAIRED BIOTIC COMMUNITIES
GREAT LAKES	40500011707	KOSCIUSKO	INJ01H7_T1005	OMAR-NEFF DITCH	E. COLI
GREAT LAKES	40500011708	ELKHART	INJ01H8_01	TURKEY CREEK	E. COLI
GREAT LAKES	40500011708	ELKHART	INJ01H8_T1003	DAUSMAN DITCH	IMPAIRED BIOTIC COMMUNITIES
GREAT LAKES	40500011709	ELKHART	INJ01H9_01	TURKEY CREEK	E. COLI
GREAT LAKES	40500011506	NOBLE	INJ01HF6_T1005	GRETZINGER DITCH	E. COLI
GREAT LAKES	40500011506	NOBLE	INJ01HF6_T1005	GRETZINGER DITCH	IMPAIRED BIOTIC COMMUNITIES
GREAT LAKES	40500011801	ELKHART	INJ01J1_03	STONY CREEK	E. COLI
GREAT LAKES	40500011802	NOBLE	INJ01J2_03	ELKHART RIVER	E. COLI
GREAT LAKES	40500011802	NOBLE	INJ01J2_04	ELKHART RIVER	E. COLI
GREAT LAKES	40500011803	NOBLE	INJ01J3_01	SOLOMON CREEK	IMPAIRED BIOTIC COMMUNITIES
GREAT LAKES	40500011803	NOBLE	INJ01J3_01	SOLOMON CREEK	E. COLI
GREAT LAKES	40500011803	NOBLE	INJ01J3_T1001	IDEN BRANCH	E. COLI
GREAT LAKES	40500011804	ELKHART	INJ01J4_01	SOLOMON CREEK	E. COLI
GREAT LAKES	40500011804	KOSCIUSKO	INJ01J4_T1001	CROMWELL DITCH	NUTRIENTS
GREAT LAKES	40500011804	KOSCIUSKO	INJ01J4_T1001	CROMWELL DITCH	IMPAIRED BIOTIC COMMUNITIES
GREAT LAKES	40500011804	KOSCIUSKO	INJ01J4_T1001	CROMWELL DITCH	CHLORIDE
GREAT LAKES	40500011804	KOSCIUSKO	INJ01J4_T1001	CROMWELL DITCH	DISSOLVED OXYGEN
GREAT LAKES	40500011804	KOSCIUSKO	INJ01J4_T1001	CROMWELL DITCH	E. COLI
GREAT LAKES	40500011805	ELKHART	INJ01J5_01	ELKHART RIVER	E. COLI
GREAT LAKES	40500011805	ELKHART	INJ01J5_02	ELKHART RIVER	E. COLI
GREAT LAKES	40500011901	ELKHART	INJ01K1_01	ROCK RUN CREEK	E. COLI
GREAT LAKES	40500011902	ELKHART	INJ01K2_02	ROCK RUN CREEK	E. COLI
GREAT LAKES	40500011904	ELKHART	INJ01K4_01	ELKHART RIVER	E. COLI
GREAT LAKES	40500011904	ELKHART	INJ01K4_03	ELKHART RIVER	E. COLI

BASIN	HYDROLOGIC UNIT CODE	COUNTY	ASSESSMENT UNIT ID	ASSESSMENT UNIT NAME	CAUSE OF IMPAIRMENT
GREAT LAKES	40500011904	ELKHART	INJ01K4_03	ELKHART RIVER	PCBS (FISH TISSUE)
GREAT LAKES	40500012001	ELKHART	INJ01L1_01	SAINT JOSEPH RIVER	PCBS (FISH TISSUE)
GREAT LAKES	40500012002	ELKHART	INJ01L2_01	PINE CREEK	E. COLI
GREAT LAKES	40500012002	ELKHART	INJ01L2_01B	PINE CREEK - UNNAMED TRIBUTARY	E. COLI
GREAT LAKES	40500012002	ELKHART	INJ01L2_02	PINE CREEK	E. COLI
GREAT LAKES	40500012002	ELKHART	INJ01L2_T1001	INDIAN CREEK	E. COLI
GREAT LAKES	40500012004	ELKHART	INJ01L4_01	SAINT JOSEPH RIVER	IMPAIRED BIOTIC COMMUNITIES
GREAT LAKES	40500012004	ELKHART	INJ01L4_01	SAINT JOSEPH RIVER	PCBS (FISH TISSUE)
GREAT LAKES	40500012004	ELKHART	INJ01L4_02	SAINT JOSEPH RIVER	PCBS (FISH TISSUE)
GREAT LAKES	40500012101	ST JOSEPH	INJ01M1_01	GRIMES DITCH	NUTRIENTS
GREAT LAKES	40500012101	ST JOSEPH	INJ01M1_01	GRIMES DITCH	DISSOLVED OXYGEN
GREAT LAKES	40500012101	ST JOSEPH	INJ01M1_01	GRIMES DITCH	E. COLI
GREAT LAKES	40500012101	ST JOSEPH	INJ01M1_01	GRIMES DITCH	IMPAIRED BIOTIC COMMUNITIES
GREAT LAKES	4050001200020	KOSCIUSKO	INJ01M2_01	MAYER DITCH	NUTRIENTS
GREAT LAKES	4050001200020	KOSCIUSKO	INJ01M2_01	MAYER DITCH	IMPAIRED BIOTIC COMMUNITIES
GREAT LAKES	4050001200020	KOSCIUSKO	INJ01M2_01	MAYER DITCH	CHLORIDE
GREAT LAKES	4050001200020	KOSCIUSKO	INJ01M2_01	MAYER DITCH	DISSOLVED OXYGEN
GREAT LAKES	40500012102	ELKHART	INJ01M2_T1001	WISLER DITCH	AMMONIA
GREAT LAKES	40500012102	ELKHART	INJ01M2_T1001	WISLER DITCH	NUTRIENTS
GREAT LAKES	40500012102	ELKHART	INJ01M2_T1001	WISLER DITCH	IMPAIRED BIOTIC COMMUNITIES
GREAT LAKES	40500012103	ELKHART	INJ01M3_01	BAUGO CREEK	IMPAIRED BIOTIC COMMUNITIES
GREAT LAKES	40500012104	ELKHART	INJ01M4_01	BAUGO CREEK	E. COLI
GREAT LAKES	40500012104	ST JOSEPH	INJ01M4_T1003	ROGERS DITCH	E. COLI
GREAT LAKES	40500012201	ELKHART	INJ01N1_01	COBUS CREEK	E. COLI
GREAT LAKES	40500012201	ELKHART	INJ01N1_01	COBUS CREEK	IMPAIRED BIOTIC COMMUNITIES
GREAT LAKES	40500012202	ELKHART	INJ01N2_04	SAINT JOSEPH RIVER	PCBS (FISH TISSUE)
GREAT LAKES	40500012203	ST JOSEPH	INJ01N3_01	SAINT JOSEPH RIVER	PCBS (FISH TISSUE)
GREAT LAKES	40500012203	ST JOSEPH	INJ01N3_T1002	ELLER DITCH	E. COLI

BASIN	HYDROLOGIC UNIT CODE	COUNTY	ASSESSMENT UNIT ID	ASSESSMENT UNIT NAME	CAUSE OF IMPAIRMENT
GREAT LAKES	40500012203	ST JOSEPH	INJ01N3_T1002	ELLER DITCH	IMPAIRED BIOTIC COMMUNITIES
GREAT LAKES	40500012204	ST. JOSEPH	INJ01N4_01	ST. JOSEPH RIVER	PCBS (FISH TISSUE)
GREAT LAKES	40500012204	ST JOSEPH	INJ01N4_T1002	WILLOW CREEK	IMPAIRED BIOTIC COMMUNITIES
GREAT LAKES	40500012204	ST JOSEPH	INJ01N4_T1002	WILLOW CREEK	E. COLI
GREAT LAKES	40500012205	ST JOSEPH	INJ01N5_01	SAINT JOSEPH RIVER	PCBS (FISH TISSUE)
GREAT LAKES	40500012205	ST JOSEPH	INJ01N5_T1003	BOWMAN CREEK	IMPAIRED BIOTIC COMMUNITIES
GREAT LAKES	40500012205	ST JOSEPH	INJ01N5_T1003	BOWMAN CREEK	E. COLI
GREAT LAKES	40500012206	ST JOSEPH	INJ01N6_01	JUDY CREEK	E. COLI
GREAT LAKES	40500012206	ST JOSEPH	INJ01N6_02	JUDY CREEK	E. COLI
GREAT LAKES	40500012207	ST JOSEPH	INJ01N7_01	SAINT JOSEPH RIVER	PCBS (FISH TISSUE)
GREAT LAKES	40500012208	ST JOSEPH	INJ01N8_01	SAINT JOSEPH RIVER	PCBS (FISH TISSUE)
GREAT LAKES	40500012208	ST JOSEPH	INJ01N8_T1002	SAINT JOSEPH RIVER - UNNAMED TRIBUTARY	IMPAIRED BIOTIC COMMUNITIES
GREAT LAKES	4050001200020	KOSCIUSKO	INJ01P1023_00	WAWASEE, LAKE	PCBS (FISH TISSUE)
GREAT LAKES	4050001170030	LAGRANGE	INJ01P1025_00	OLIVER LAKE	PCBS (FISH TISSUE)
GREAT LAKES	4050001170030	LAGRANGE	INJ01P1026_00	OLIN LAKE	PCBS (FISH TISSUE)
GREAT LAKES	4050001090020	STEUBEN	INJ01P1036_00	SNOW LAKE	IMPAIRED BIOTIC COMMUNITIES
GREAT LAKES	4050001090020	STEUBEN	INJ01P1037_00	MARSH LAKE	TOTAL MERCURY (FISH TISSUE)
GREAT LAKES	4050001090020	STEUBEN	INJ01P1037_00	MARSH LAKE	IMPAIRED BIOTIC COMMUNITIES
GREAT LAKES	4050001090030	STEUBEN	INJ01P1038_00	JAMES, LAKE	PCBS (FISH TISSUE)
GREAT LAKES	4050001090030	STEUBEN	INJ01P1038_00	JAMES, LAKE	IMPAIRED BIOTIC COMMUNITIES
GREAT LAKES	4050001090030	STEUBEN	INJ01P1039_00	JIMMERSON LAKE	IMPAIRED BIOTIC COMMUNITIES
GREAT LAKES	4050001090030	STEUBEN	INJ01P1039_00	JIMMERSON LAKE	TOTAL MERCURY (FISH TISSUE)
GREAT LAKES	4050001090020	STEUBEN	INJ01P1050_00	BIG OTTER LAKE	IMPAIRED BIOTIC COMMUNITIES
GREAT LAKES	4050001090020	STEUBEN	INJ01P1053_00	SEVEN SISTERS LAKES	IMPAIRED BIOTIC COMMUNITIES
GREAT LAKES	4050001110040	STEUBEN	INJ01P1075_00	FOX LAKE	PCBS (FISH TISSUE)
GREAT LAKES	4050001110040	STEUBEN	INJ01P1080_00	LONG LAKE	PHOSPHORUS
GREAT LAKES	4050001110040	STEUBEN	INJ01P1082_00	PLEASANT LAKE	PCBS (FISH TISSUE)

BASIN	HYDROLOGIC UNIT CODE	COUNTY	ASSESSMENT UNIT ID	ASSESSMENT UNIT NAME	CAUSE OF IMPAIRMENT
GREAT LAKES	4050001110040	STEUBEN	INJ01P1083_00	MESERVE LAKE	IMPAIRED BIOTIC COMMUNITIES
GREAT LAKES	4050001110090	DEKALB	INJ01P1088_00	UPPER STORY LAKE	PCBS (FISH TISSUE)
GREAT LAKES	4050001110110	STEUBEN	INJ01P1091_00	MCCLISH LAKE	TOTAL MERCURY (FISH TISSUE)
GREAT LAKES	4050001110110	LAGRANGE	INJ01P1093_00	LAKE OF THE WOODS	TOTAL MERCURY (FISH TISSUE)
GREAT LAKES	4050001110110	LAGRANGE	INJ01P1093_00	LAKE OF THE WOODS	IMPAIRED BIOTIC COMMUNITIES
GREAT LAKES	4050001110110	LAGRANGE	INJ01P1098_00	PRETTY LAKE	TOTAL MERCURY (FISH TISSUE)
GREAT LAKES	4050001110110	LAGRANGE	INJ01P1101_00	LITTLE TURKEY LAKE	PHOSPHORUS
GREAT LAKES	4050001120030	LAGRANGE	INJ01P1132_00	ROYER LAKE	IMPAIRED BIOTIC COMMUNITIES
GREAT LAKES	4050001120030	LAGRANGE	INJ01P1133_00	FISH LAKE	IMPAIRED BIOTIC COMMUNITIES
GREAT LAKES	4050001090060	STEUBEN	INJ01P1144_00	LIME LAKE	IMPAIRED BIOTIC COMMUNITIES
GREAT LAKES	4050001120050	LAGRANGE	INJ01P1157_00	NORTH TWIN LAKE	IMPAIRED BIOTIC COMMUNITIES
GREAT LAKES	4050001150050	ELKHART	INJ01P1174_00	SIMONTON LAKE	PCBS (FISH TISSUE)
GREAT LAKES	4050001200020	KOSCIUSKO	INJ01P1184_00	HAMMOND LAKE	PHOSPHORUS
GREAT LAKES	4050001200020	KOSCIUSKO	INJ01P1186_00	ROTHENBERGER LAKE	PHOSPHORUS
GREAT LAKES	4050001200020	KOSCIUSKO	INJ01P1187_00	BARREL AND A HALF LAKE	PHOSPHORUS
GREAT LAKES	4050001200010	NOBLE	INJ01P1193_00	KNAPP LAKE	IMPAIRED BIOTIC COMMUNITIES
GREAT LAKES	4050001200010	NOBLE	INJ01P1195_00	HINDMAN LAKE	IMPAIRED BIOTIC COMMUNITIES
GREAT LAKES	4050001200010	NOBLE	INJ01P1196_00	GORDY LAKE	IMPAIRED BIOTIC COMMUNITIES
GREAT LAKES	4050001200010	NOBLE	INJ01P1198_00	VILLAGE LAKE	IMPAIRED BIOTIC COMMUNITIES
GREAT LAKES	4050001180050	NOBLE	INJ01P1208_00	LOWER LONG LAKE	PHOSPHORUS
GREAT LAKES	4050001180050	NOBLE	INJ01P1210_00	UPPER LONG LAKE	PHOSPHORUS
GREAT LAKES	4050001180030	NOBLE	INJ01P1211_00	PORT MITCHELL LAKE	PHOSPHORUS
GREAT LAKES	4050001180030	NOBLE	INJ01P1222_00	MILLER LAKE	PHOSPHORUS
GREAT LAKES	4050001180010	NOBLE	INJ01P1223_00	RIVIR LAKE	PCBS (FISH TISSUE)
GREAT LAKES	4050001180010	NOBLE	INJ01P1223_00	RIVIR LAKE	TOTAL MERCURY (FISH TISSUE)
GREAT LAKES	4050001180010	NOBLE	INJ01P1223_00	RIVIR LAKE	PHOSPHORUS
GREAT LAKES	4050001180010	NOBLE	INJ01P1224_00	MUD LAKE	PHOSPHORUS
GREAT LAKES	4050001180010	NOBLE	INJ01P1226_00	SAND LAKE	PHOSPHORUS

BASIN	HYDROLOGIC UNIT CODE	COUNTY	ASSESSMENT UNIT ID	ASSESSMENT UNIT NAME	CAUSE OF IMPAIRMENT
GREAT LAKES	4050001180010	NOBLE	INJ01P1228_00	DOCK LAKE	PHOSPHORUS
GREAT LAKES	4050001180010	NOBLE	INJ01P1232_00	LONG LAKE	PHOSPHORUS
GREAT LAKES	4050001170050	NOBLE	INJ01P1240_00	HENDERSON LAKE	PCBS (FISH TISSUE)
GREAT LAKES	4050001170060	NOBLE	INJ01P1248_00	SYLVAN LAKE	PCBS (FISH TISSUE)
GREAT LAKES	4050001170030	LAGRANGE	INJ01P1261_00	MESSICK LAKE	IMPAIRED BIOTIC COMMUNITIES
GREAT LAKES	4050001170030	LAGRANGE	INJ01P1262_00	HACKENBURG LAKE	IMPAIRED BIOTIC COMMUNITIES
GREAT LAKES	4050001170020	LAGRANGE	INJ01P1263_00	DALLAS LAKE	IMPAIRED BIOTIC COMMUNITIES
GREAT LAKES	4050001170020	LAGRANGE	INJ01P1267_00	WITMER LAKE	IMPAIRED BIOTIC COMMUNITIES
UPPER ILLINOIS RIVER	71200010104	ST JOSEPH	INK0114_02	POTATO CREEK (DOWNSTREAM OF WORSTER LAKE)	PCBS (FISH TISSUE)
UPPER ILLINOIS RIVER	71200010104	ST JOSEPH	INK0114_02	POTATO CREEK (DOWNSTREAM OF WORSTER LAKE)	E. COLI
UPPER ILLINOIS RIVER	71200010104	ST JOSEPH	INK0114_02	POTATO CREEK (UPSTREAM OF WORSTER LAKE)	IMPAIRED BIOTIC COMMUNITIES
UPPER ILLINOIS RIVER	71200010105	ST JOSEPH	INK0115_01	POTATO CREEK	IMPAIRED BIOTIC COMMUNITIES
UPPER ILLINOIS RIVER	71200010105	ST JOSEPH	INK0115_01	POTATO CREEK	PCBS (FISH TISSUE)
UPPER ILLINOIS RIVER	71200010106	ST JOSEPH	INK0116_T1001	PINE CREEK-HORACE MILLER DITCH	PCBS (FISH TISSUE)
UPPER ILLINOIS RIVER	71200010203	ST JOSEPH	INK0123_01	GEYER DITCH	PCBS (FISH TISSUE)
UPPER ILLINOIS RIVER	71200010203	ST JOSEPH	INK0123_01A	GEYER DITCH - UNNAMED TRIBUTARY	PCBS (FISH TISSUE)
UPPER ILLINOIS RIVER	71200010203	ST JOSEPH	INK0123_01B	GEYER DITCH - UNNAMED TRIBUTARY	PCBS (FISH TISSUE)
UPPER ILLINOIS RIVER	71200010203	ST JOSEPH	INK0123_01C	GEYER DITCH - UNNAMED TRIBUTARY	PCBS (FISH TISSUE)
UPPER ILLINOIS RIVER	71200010203	ST JOSEPH	INK0123_T1001	GEYER DITCH - UNNAMED TRIBUTARY	PCBS (FISH TISSUE)
UPPER ILLINOIS RIVER	71200010203	ST JOSEPH	INK0123_T1002	GEYER DITCH - UNNAMED TRIBUTARY	PCBS (FISH TISSUE)
UPPER ILLINOIS RIVER	71200010203	ST JOSEPH	INK0123_T1003	GEYER DITCH - UNNAMED TRIBUTAR	PCBS (FISH TISSUE)
UPPER ILLINOIS RIVER	71200010203	ST JOSEPH	INK0123_T1004	GEYER DITCH - UNNAMED TRIBUTAR	PCBS (FISH TISSUE)
UPPER ILLINOIS RIVER	71200010204	ST JOSEPH	INK0124_03	NIESPODZIANY DITCH	IMPAIRED BIOTIC COMMUNITIES
UPPER ILLINOIS RIVER	71200010206	ST JOSEPH	INK0126_01	KANKAKEE RIVER CANAL	IMPAIRED BIOTIC COMMUNITIES
UPPER ILLINOIS RIVER	71200010206	ST JOSEPH	INK0126_01	KANKAKEE RIVER CANAL	PCBS (FISH TISSUE)
UPPER ILLINOIS RIVER	71200010206	ST JOSEPH	INK0126_02	KANKAKEE RIVER - UNNAMED TRIBUTARY	IMPAIRED BIOTIC COMMUNITIES
UPPER ILLINOIS RIVER	71200010206	ST JOSEPH	INK0126_02A	KANKAKEE RIVER - UNNAMED TRIBUTARY	IMPAIRED BIOTIC COMMUNITIES

BASIN	HYDROLOGIC UNIT CODE	COUNTY	ASSESSMENT UNIT ID	ASSESSMENT UNIT NAME	CAUSE OF IMPAIRMENT
UPPER ILLINOIS RIVER	71200010208	LAPORTE	INK0128_01A	LITTLE KANKAKEE RIVER	IMPAIRED BIOTIC COMMUNITIES
UPPER ILLINOIS RIVER	71200010208	LAPORTE	INK0128_T1001	COLLINS DITCH	IMPAIRED BIOTIC COMMUNITIES
UPPER ILLINOIS RIVER	71200010209	ST JOSEPH	INK0129_M1001	KANKAKEE RIVER	PCBS (FISH TISSUE)
UPPER ILLINOIS RIVER	71200010209	ST JOSEPH	INK0129_M1001A	KANKAKEE RIVER CANAL - UNNAMED DITCH	PCBS (FISH TISSUE)
UPPER ILLINOIS RIVER	71200010209	ST JOSEPH	INK0129_M1001B	KANKAKEE RIVER - UNNAMED TRIBUTARY	PCBS (FISH TISSUE)
UPPER ILLINOIS RIVER	71200010209	ST JOSEPH	INK0129_M1001C	KANKAKEE RIVER - UNNAMED TRIBUTARY	PCBS (FISH TISSUE)
ILLINOIS RIVER	71200010209	ST. JOSEPH	INK0129_M1001D	KANKAKEE RIVER - UNNAMED TRIBUTARY	PCBS (FISH TISSUE)
UPPER ILLINOIS RIVER	71200010209	ST JOSEPH	INK0129_M1001E	KANKAKEE RIVER - UNNAMED TRIBUTARY	PCBS (FISH TISSUE)
UPPER ILLINOIS RIVER	71200010209	ST JOSEPH	INK0129_M1001F	KANKAKEE RIVER - UNNAMED TRIBUTARY	PCBS (FISH TISSUE)
UPPER ILLINOIS RIVER	71200010209	ST JOSEPH	INK0129_M1001G	KANKAKEE RIVER - UNNAMED TRIBUTARY	PCBS (FISH TISSUE)
UPPER ILLINOIS RIVER	71200010209	ST JOSEPH	INK0129_M1001H	KANKAKEE RIVER - UNNAMED TRIBUTARY	PCBS (FISH TISSUE)
UPPER ILLINOIS RIVER	71200010209	ST JOSEPH	INK0129_M1001I	KANKAKEE RIVER - UNNAMED TRIBUTARY	PCBS (FISH TISSUE)
UPPER ILLINOIS RIVER	71200010209	LAPORTE	INK0129_T1001	RHODA DITCH	PCBS (FISH TISSUE)
UPPER ILLINOIS RIVER	71200010209	ST JOSEPH	INK0129_T1001A	RHODA DITCH - UNNAMED TRIBUTARY	PCBS (FISH TISSUE)
UPPER ILLINOIS RIVER	71200010209	LAPORTE	INK0129_T1002	BARRINGER DITCH	PCBS (FISH TISSUE)
UPPER ILLINOIS RIVER	71200010209	ST JOSEPH	INK0129_T1003	KALE LAKE INLET	PCBS (FISH TISSUE)
UPPER ILLINOIS RIVER	71200010305	ST JOSEPH	INK0135_01	BUNCH DITCH, WEST BRANCH	IMPAIRED BIOTIC COMMUNITIES
UPPER ILLINOIS RIVER	71200010305	ST JOSEPH	INK0135_01A	BUNCH DITCH, WEST BRANCH - UNNAMED TRIBUTARY	IMPAIRED BIOTIC COMMUNITIES
UPPER ILLINOIS RIVER	71200010305	ST JOSEPH	INK0135_02	BUNCH DITCH, EAST BRANCH	IMPAIRED BIOTIC COMMUNITIES
UPPER ILLINOIS RIVER	71200010305	MARSHALL	INK0135_T1001	MATTINGLY DITCH	IMPAIRED BIOTIC COMMUNITIES
UPPER ILLINOIS RIVER	71200010306	KOSCIUSKO	INK0136_T1001	LAKE ARM	PH
UPPER ILLINOIS RIVER	71200010306	KOSCIUSKO	INK0136_T1001	LAKE ARM	NUTRIENTS
UPPER ILLINOIS RIVER	71200010306	KOSCIUSKO	INK0136_T1001	LAKE ARM	DISSOLVED OXYGEN
UPPER ILLINOIS RIVER	71200010306	KOSCIUSKO	INK0136_T1001	LAKE ARM	E. COLI
UPPER ILLINOIS RIVER	71200010306	KOSCIUSKO	INK0136_T1001	LAKE ARM	IMPAIRED BIOTIC COMMUNITIES
UPPER ILLINOIS RIVER	71200010403	LAPORTE	INK0143_01	TRAVIS DITCH	IMPAIRED BIOTIC COMMUNITIES

BASIN	HYDROLOGIC UNIT CODE	COUNTY	ASSESSMENT UNIT ID	ASSESSMENT UNIT NAME	CAUSE OF IMPAIRMENT
UPPER ILLINOIS RIVER	71200010403	LAPORTE	INK0143_01A	TRAVIS DITCH - UNNAMED TRIBUTARY	IMPAIRED BIOTIC COMMUNITIES
UPPER ILLINOIS RIVER	71200010405	LAPORTE	INK0145_M1002	KANKAKEE RIVER	IMPAIRED BIOTIC COMMUNITIES
UPPER ILLINOIS RIVER	71200010405	LAPORTE	INK0145_M1002	KANKAKEE RIVER	PCBS (FISH TISSUE)
UPPER ILLINOIS RIVER	71200010407	LA PORTE	INK0147_T1002	MILL CREEK - UNNAMED TRIBUTARY	E. COLI
UPPER ILLINOIS RIVER	71200010408	STARKE	INK0148_M1003	KANKAKEE RIVER	IMPAIRED BIOTIC COMMUNITIES
UPPER ILLINOIS RIVER	71200010408	STARKE	INK0148_M1003	KANKAKEE RIVER	PCBS (FISH TISSUE)
UPPER ILLINOIS RIVER	71200010503	MARSHALL	INK0153_01	YELLOW RIVER	PCBS (FISH TISSUE)
UPPER ILLINOIS RIVER	71200010503	MARSHALL	INK0153_T1001	CLIFTON BRANCH	PCBS (FISH TISSUE)
UPPER ILLINOIS RIVER	71200010503	MARSHALL	INK0153_T1002	LOWRY DITCH	PCBS (FISH TISSUE)
UPPER ILLINOIS RIVER	7120001060060	STARKE	INK0155_03	YELLOW RIVER	PCBS (FISH TISSUE)
UPPER ILLINOIS RIVER	71200010505	STARKE	INK0155_03A	YELLOW RIVER - UNNAMED DITCH (OAK GROVE, IN)	PCBS (FISH TISSUE)
UPPER ILLINOIS RIVER	71200010505	STARKE	INK0155_T1004	YELLOW RIVER - UNNAMED TRIBUTARY DITCH	PCBS (FISH TISSUE)
UPPER ILLINOIS RIVER	71200010505	STARKE	INK0155_T1005	BOLEN DITCH	PCBS (FISH TISSUE)
UPPER ILLINOIS RIVER	71200010505	STARKE	INK0155_T1006	YELLOW RIVER - UNNAMED TRIBUTARY	PCBS (FISH TISSUE)
UPPER ILLINOIS RIVER	71200010506	STARKE	INK0156_01	YELLOW RIVER	PCBS (FISH TISSUE)
UPPER ILLINOIS RIVER	71200010506	STARKE	INK0156_T1001	YELLOW RIVER - UNNAMED TRIBUTARY	PCBS (FISH TISSUE)
UPPER ILLINOIS RIVER	71200010506	STARKE	INK0156_T1002	CANNON DITCH	PCBS (FISH TISSUE)
UPPER ILLINOIS RIVER	71200010506	STARKE	INK0156_T1003	CAVANAUGH DITCH	PCBS (FISH TISSUE)
UPPER ILLINOIS RIVER	71200010704	STARKE	INK0174_M1004	KANKAKEE RIVER	IMPAIRED BIOTIC COMMUNITIES
UPPER ILLINOIS RIVER	71200010704	STARKE	INK0174_M1004	KANKAKEE RIVER	PCBS (FISH TISSUE)
UPPER ILLINOIS RIVER	71200010705	STARKE	INK0175_M1005	KANKAKEE RIVER	IMPAIRED BIOTIC COMMUNITIES
UPPER ILLINOIS RIVER	71200010705	STARKE	INK0175_M1005	KANKAKEE RIVER - UNNAMED TRIBUTARY	PCBS (FISH TISSUE)
UPPER ILLINOIS RIVER	71200010804	LA PORTE	INK0184_01	PITNER DITCH	E. COLI
UPPER ILLINOIS RIVER	71200010806	STARKE	INK0186_M1006	KANKAKEE RIVER	IMPAIRED BIOTIC COMMUNITIES
UPPER ILLINOIS RIVER	71200010806	STARKE	INK0186_M1006	KANKAKEE RIVER	PCBS (FISH TISSUE)
UPPER ILLINOIS RIVER	71200010807	JASPER	INK0187_M1007	KANKAKEE RIVER	IMPAIRED BIOTIC COMMUNITIES

BASIN	HYDROLOGIC UNIT CODE	COUNTY	ASSESSMENT UNIT ID	ASSESSMENT UNIT NAME	CAUSE OF IMPAIRMENT
UPPER ILLINOIS RIVER	71200010807	LAPORTE	INK0187_M1007	KANKAKEE RIVER	PCBS (FISH TISSUE)
UPPER ILLINOIS RIVER	71200010809	JASPER	INK0189_M1008	KANKAKEE RIVER	PCBS (FISH TISSUE)
UPPER ILLINOIS RIVER	71200010809	PORTER	INK0189_M1008A	KANKAKEE RIVER - UNNAMED TRIBUTARY	PCBS (FISH TISSUE)
UPPER ILLINOIS RIVER	71200010809	PORTER	INK0189_M1008B	KANKAKEE RIVER - UNNAMED TRIBUTARY	PCBS (FISH TISSUE)
UPPER ILLINOIS RIVER	71200010809	PORTER	INK0189_M1008C	KANKAKEE RIVER - UNNAMED TRIBUTARY	PCBS (FISH TISSUE)
UPPER ILLINOIS RIVER	71200010901	JASPER	INK0191_01	WOLF CREEK	PCBS (FISH TISSUE)
UPPER ILLINOIS RIVER	71200010901	JASPER	INK0191_T1001	LATERAL NO. 77	PCBS (FISH TISSUE)
UPPER ILLINOIS RIVER	71200010901	JASPER	INK0191_T1002	SCHRADER DITCH	PCBS (FISH TISSUE)
UPPER ILLINOIS RIVER	71200010901	JASPER	INK0191_T1003	WOLF CREEK - UNNAMED TRIBUTARY (WHEATFIELD, IN)	PCBS (FISH TISSUE)
UPPER ILLINOIS RIVER	71200010902	JASPER	INK0192_01	WOLF CREEK	PCBS (FISH TISSUE)
UPPER ILLINOIS RIVER	71200010902	JASPER	INK0192_01	WOLF CREEK	DISSOLVED OXYGEN
UPPER ILLINOIS RIVER	71200010902	JASPER	INK0192_T1001	WOLF CREEK	PCBS (FISH TISSUE)
UPPER ILLINOIS RIVER	71200010902	JASPER	INK0192_T1002	WOLF CREEK	PCBS (FISH TISSUE)
UPPER ILLINOIS RIVER	71200010903	JASPER	INK0193_01	HODGE DITCH	DISSOLVED OXYGEN
UPPER ILLINOIS RIVER	71200010903	JASPER	INK0193_02	HODGE DITCH	DISSOLVED OXYGEN
UPPER ILLINOIS RIVER	71200010903	JASPER	INK0193_T1001	JAMES DITCH	DISSOLVED OXYGEN
UPPER ILLINOIS RIVER	71200010903	JASPER	INK0193_T1002	DELEHANTY DITCH	DISSOLVED OXYGEN
UPPER ILLINOIS RIVER	71200010903	JASPER	INK0193_T1003	JAMES DITCH	DISSOLVED OXYGEN
UPPER ILLINOIS RIVER	71200010903	JASPER	INK0193_T1003	JAMES DITCH	IMPAIRED BIOTIC COMMUNITIES
UPPER ILLINOIS RIVER	71200011001	LA PORTE	INK01A1_03	SLOCUM DITCH	IMPAIRED BIOTIC COMMUNITIES
UPPER ILLINOIS RIVER	71200011002	PORTER	INK01A2_01	CROOKED CREEK, WEST BRANCH	IMPAIRED BIOTIC COMMUNITIES
UPPER ILLINOIS RIVER	71200011002	PORTER	INK01A2_T1001	CROOKED CREEK, WEST BRANCH - UNNAMED TRIBUTARY	IMPAIRED BIOTIC COMMUNITIES
UPPER ILLINOIS RIVER	71200011003	PORTER	INK01A3_03	CROOKED CREEK - UNNAMED TRIBUTARY	PCBS (FISH TISSUE)
UPPER ILLINOIS RIVER	71200011003	PORTER	INK01A3_03	CROOKED CREEK - UNNAMED TRIBUTARY	IMPAIRED BIOTIC COMMUNITIES
UPPER ILLINOIS RIVER	71200011003	LAPORTE	INK01A3_T1005	FORBES DITCH	IMPAIRED BIOTIC COMMUNITIES
UPPER ILLINOIS RIVER	71200011003	LAPORTE	INK01A3_T1006	CROOKED CREEK	IMPAIRED BIOTIC COMMUNITIES

BASIN	HYDROLOGIC UNIT CODE	COUNTY	ASSESSMENT UNIT ID	ASSESSMENT UNIT NAME	CAUSE OF IMPAIRMENT
UPPER ILLINOIS RIVER	71200011004	PORTER	INK01A4_01	CROOKED CREEK	E. COLI
UPPER ILLINOIS RIVER	71200011004	PORTER	INK01A4_01	CROOKED CREEK	IMPAIRED BIOTIC COMMUNITIES
UPPER ILLINOIS RIVER	71200011004	PORTER	INK01A4_01	CROOKED CREEK	PCBS (FISH TISSUE)
UPPER ILLINOIS RIVER	71200011004	PORTER	INK01A4_T1001	CROOKED CREEK	IMPAIRED BIOTIC COMMUNITIES
UPPER ILLINOIS RIVER	71200011004	PORTER	INK01A4_T1002	KOSELKE DITCH - UNNAMED TRIBUTARY	IMPAIRED BIOTIC COMMUNITIES
UPPER ILLINOIS RIVER	71200011004	PORTER	INK01A4_T1003	KOSELKE DITCH	IMPAIRED BIOTIC COMMUNITIES
UPPER ILLINOIS RIVER	71200011004	PORTER	INK01A4_T1003A	KOSELKE DITCH - UNNAMED TRIBUTARY	IMPAIRED BIOTIC COMMUNITIES
UPPER ILLINOIS RIVER	71200011006	PORTER	INK01A6_01	HEINOLD DITCH - UNNAMED TRIBUTARY	PCBS (FISH TISSUE)
UPPER ILLINOIS RIVER	71200011007	PORTER	INK01A7_01	COBB DITCH	E. COLI
UPPER ILLINOIS RIVER	71200011007	PORTER	INK01A7_01	COBB DITCH	IMPAIRED BIOTIC COMMUNITIES
UPPER ILLINOIS RIVER	71200011007	PORTER	INK01A7_02	COBB DITCH	IMPAIRED BIOTIC COMMUNITIES
UPPER ILLINOIS RIVER	71200011007	PORTER	INK01A7_03	LUDINGTON DITCH	IMPAIRED BIOTIC COMMUNITIES
UPPER ILLINOIS RIVER	71200011007	PORTER	INK01A7_T1001	SELVERS CREEK	IMPAIRED BIOTIC COMMUNITIES
UPPER ILLINOIS RIVER	71200011007	PORTER	INK01A7_T1001	SELVERS CREEK	E. COLI
UPPER ILLINOIS RIVER	71200011010	PORTER	INK01AA_M1009	KANKAKEE RIVER	PCBS (FISH TISSUE)
UPPER ILLINOIS RIVER	71200011010	PORTER	INK01AA_T1002	BREYFOGEL DITCH	IMPAIRED BIOTIC COMMUNITIES
UPPER ILLINOIS RIVER	71200011010	PORTER	INK01AA_T1003	COBB CREEK - UNNAMED TRIBUTARY (HEBRON, IN)	IMPAIRED BIOTIC COMMUNITIES
UPPER ILLINOIS RIVER	71200011103	NEWTON	INK01B3_01	HIBLER DITCH - UNNAMED TRIBUTARY	PCBS (FISH TISSUE)
UPPER ILLINOIS RIVER	71200011103	NEWTON	INK01B3_M1010	KANKAKEE RIVER	PCBS (FISH TISSUE)
UPPER ILLINOIS RIVER	71200011204	LAKE	INK01C4_06	WILLIAMS DITCH	PCBS (FISH TISSUE)
UPPER ILLINOIS RIVER	71200011205	NEWTON	INK01C5_M1011	KANKAKEE RIVER	PCBS (FISH TISSUE)
UPPER ILLINOIS RIVER	71200011205	LAKE	INK01C5_M1011A	KANKAKEE RIVER - UNNAMED TRIBUTARY	PCBS (FISH TISSUE)
UPPER ILLINOIS RIVER	71200011205	LAKE	INK01C5_M1011B	KANKAKEE RIVER - UNNAMED TRIBUTARY	PCBS (FISH TISSUE)
UPPER ILLINOIS RIVER	71200011205	LAKE	INK01C5_T1001	KANKAKEE RIVER - UNNAMED TRIBUTARY	PCBS (FISH TISSUE)
UPPER ILLINOIS RIVER	71200011205	LAKE	INK01C5_T1002	KANKAKEE RIVER - UNNAMED TRIBUTARY	PCBS (FISH TISSUE)
UPPER ILLINOIS RIVER	71200011205	NEWTON	INK01C5_T1003	BOGUS ISLAND DITCH	PCBS (FISH TISSUE)

BASIN	HYDROLOGIC UNIT CODE	COUNTY	ASSESSMENT UNIT ID	ASSESSMENT UNIT NAME	CAUSE OF IMPAIRMENT
UPPER ILLINOIS RIVER	71200011205	LAKE	INK01C5_T1004	KANKAKEE RIVER - UNNAMED TRIBUTARY	PCBS (FISH TISSUE)
UPPER ILLINOIS RIVER	71200011205	LAKE	INK01C5_T1005	BEST DITCH	PCBS (FISH TISSUE)
UPPER ILLINOIS RIVER	71200011301	LAKE	INK01D1_04	STONY RUN, EAST BRANCH	IMPAIRED BIOTIC COMMUNITIES
UPPER ILLINOIS RIVER	71200011301	LAKE	INK01D1_T1004	STONY RUN, EAST BRANCH - UNNAMED TRIBUTARY	CHLORIDE
UPPER ILLINOIS RIVER	71200011301	LAKE	INK01D1_T1004	STONY RUN, EAST BRANCH - UNNAMED TRIBUTARY	NUTRIENTS
UPPER ILLINOIS RIVER	71200011302	LAKE	INK01D2_03	STONY RUN HEADWATER	IMPAIRED BIOTIC COMMUNITIES
UPPER ILLINOIS RIVER	71200011305	LAKE	INK01D5_01	SINGLETON DITCH	IMPAIRED BIOTIC COMMUNITIES
UPPER ILLINOIS RIVER	71200011305	LAKE	INK01D5_T1001	LITTLE DITCH	IMPAIRED BIOTIC COMMUNITIES
UPPER ILLINOIS RIVER	71200011305	LAKE	INK01D5_T1002	BRYANT DITCH	IMPAIRED BIOTIC COMMUNITIES
UPPER ILLINOIS RIVER	71200011305	LAKE	INK01D5_T1003	VANATTI DITCH	IMPAIRED BIOTIC COMMUNITIES
UPPER ILLINOIS RIVER	71200011306	LAKE	INK01D6_05	CEDAR CREEK	IMPAIRED BIOTIC COMMUNITIES
UPPER ILLINOIS RIVER	71200011306	LAKE	INK01D6_06	CEDAR LAKE (DOWNSTREAM OF CEDAR LAKE)	IMPAIRED BIOTIC COMMUNITIES
UPPER ILLINOIS RIVER	71200011306	LAKE	INK01D6_07	CEDAR CREEK	IMPAIRED BIOTIC COMMUNITIES
UPPER ILLINOIS RIVER	71200011306	LAKE	INK01D6_T1004	FOSS DITCH	IMPAIRED BIOTIC COMMUNITIES
UPPER ILLINOIS RIVER	71200011307	LAKE	INK01D7_03	BROWN DITCH	IMPAIRED BIOTIC COMMUNITIES
UPPER ILLINOIS RIVER	71200011307	LAKE	INK01D7_04	BROWN DITCH	IMPAIRED BIOTIC COMMUNITIES
UPPER ILLINOIS RIVER	71200011307	LAKE	INK01D7_T1004	BROWN DITCH - UNNAMED TRIBUTARY	IMPAIRED BIOTIC COMMUNITIES
UPPER ILLINOIS RIVER	71200011307	LAKE	INK01D7_T1005	TULLY DITCH	DISSOLVED OXYGEN
UPPER ILLINOIS RIVER	71200011307	LAKE	INK01D7_T1005	TULLY DITCH	IMPAIRED BIOTIC COMMUNITIES
UPPER ILLINOIS RIVER	71200011308	LAKE	INK01D8_T1006	BULL RUN	NUTRIENTS
UPPER ILLINOIS RIVER	71200011308	LAKE	INK01D8_T1008	WEST CREEK - UNNAMED TRIBUTARY	IMPAIRED BIOTIC COMMUNITIES
UPPER ILLINOIS RIVER	71200011308	LAKE	INK01D8_T1009	WEST CREEK - UNNAMED TRIBUTARY	IMPAIRED BIOTIC COMMUNITIES
UPPER ILLINOIS RIVER	71200011308	LAKE	INK01D8_T1010	WEST CREEK - UNNAMED TRIBUTARY	IMPAIRED BIOTIC COMMUNITIES
UPPER ILLINOIS RIVER	71200011309	LAKE	INK01D9_03	WEST CREEK	IMPAIRED BIOTIC COMMUNITIES
UPPER ILLINOIS RIVER	71200011309	LAKE	INK01D9_03	WEST CREEK	E. COLI
UPPER ILLINOIS RIVER	71200011309	LAKE	INK01D9_T1009	WEST CREEK - UNNAMED TRIBUTARY	IMPAIRED BIOTIC COMMUNITIES

BASIN	HYDROLOGIC UNIT CODE	COUNTY	ASSESSMENT UNIT ID	ASSESSMENT UNIT NAME	CAUSE OF IMPAIRMENT
UPPER ILLINOIS RIVER	71200011309	LAKE	INK01D9_T1010	WEST CREEK - UNNAMED TRIBUTARY	IMPAIRED BIOTIC COMMUNITIES
UPPER ILLINOIS RIVER	71200011309	LAKE	INK01D9_T1011	WEST CREEK - UNNAMED TRIBUTARY	IMPAIRED BIOTIC COMMUNITIES
UPPER ILLINOIS RIVER	71200011309	LAKE	INK01D9_T1012	WEST CREEK - UNNAMED TRIBUTARY	IMPAIRED BIOTIC COMMUNITIES
UPPER ILLINOIS RIVER	71200011309	LAKE	INK01D9_T1013	WEST CREEK - UNNAMED TRIBUTARY	IMPAIRED BIOTIC COMMUNITIES
UPPER ILLINOIS RIVER	71200011309	LAKE	INK01D9_T1014	WEST CREEK - UNNAMED TRIBUTARY	IMPAIRED BIOTIC COMMUNITIES
UPPER ILLINOIS RIVER	71200011309	LAKE	INK01D9_T1014A	WEST CREEK - UNNAMED TRIBUTARY	IMPAIRED BIOTIC COMMUNITIES
UPPER ILLINOIS RIVER	71200011309	LAKE	INK01D9_T1015	WEST CREEK - UNNAMED TRIBUTARY	IMPAIRED BIOTIC COMMUNITIES
UPPER ILLINOIS RIVER	71200011310	LAKE	INK01DA_T1001	WEST CREEK - UNNAMED TRIBUTARY	IMPAIRED BIOTIC COMMUNITIES
UPPER ILLINOIS RIVER	71200011311	LAKE	INK01DB_T1001	BRUCE DITCH	IMPAIRED BIOTIC COMMUNITIES
UPPER ILLINOIS RIVER	71200011311	LAKE	INK01DB_T1002	BRUCE DITCH - UNNAMED TRIBUTARY	IMPAIRED BIOTIC COMMUNITIES
UPPER ILLINOIS RIVER	71200011311	LAKE	INK01DB_T1003	BAILEY DITCH	IMPAIRED BIOTIC COMMUNITIES
UPPER ILLINOIS RIVER	7120001130060	LAKE	INK01P1022_00	CEDAR LAKE	PCBS (FISH TISSUE)
UPPER ILLINOIS RIVER	7120001030050	LAPORTE	INK01P1031_00	STONE LAKE	PCBS (FISH TISSUE)
UPPER ILLINOIS RIVER	7120001040010	STARKE	INK01P1036_00	KOONTZ LAKE	PHOSPHORUS
UPPER ILLINOIS RIVER	7120001060080	MARSHALL	INK01P1037_00	LAWRENCE LAKE	IMPAIRED BIOTIC COMMUNITIES
UPPER ILLINOIS RIVER	7120001060080	MARSHALL	INK01P1038_00	MYERS LAKE	IMPAIRED BIOTIC COMMUNITIES
UPPER ILLINOIS RIVER	7120001060080	MARSHALL	INK01P1040_00	COOK LAKE	PHOSPHORUS
UPPER ILLINOIS RIVER	7120001060080	MARSHALL	INK01P1041_00	KREIGHBAUM LAKE	PHOSPHORUS
UPPER ILLINOIS RIVER	7120001010050	ST JOSEPH	INK01P1055_00	NORTH CHAIN LAKE	PCBS (FISH TISSUE)
UPPER ILLINOIS RIVER	7120001010050	ST JOSEPH	INK01P1055_00	NORTH CHAIN LAKE	TOTAL MERCURY (FISH TISSUE)
UPPER ILLINOIS RIVER	7120001010130	LAPORTE	INK01P1059_00	UPPER FISH LAKE	PHOSPHORUS
UPPER ILLINOIS RIVER	7120001010130	LAPORTE	INK01P1060_00	LOWER FISH LAKE	PCBS (FISH TISSUE)
UPPER ILLINOIS RIVER	7120001020040	ST JOSEPH	INK01P1066_00	WORSTER LAKE	PCBS (FISH TISSUE)
UPPER ILLINOIS RIVER	7120001050060	ST JOSEPH	INK01P1068_00	PLEASANT LAKE	PHOSPHORUS
UPPER ILLINOIS RIVER	7120001050060	ST JOSEPH	INK01P1069_00	RIDDLES LAKE	PHOSPHORUS
UPPER ILLINOIS RIVER	7120001050090	MARSHALL	INK01P1073_00	LAKE OF THE WOODS	PCBS (FISH TISSUE)

BASIN	HYDROLOGIC UNIT CODE	COUNTY	ASSESSMENT UNIT ID	ASSESSMENT UNIT NAME	CAUSE OF IMPAIRMENT
UPPER ILLINOIS RIVER	7120001050090	MARSHALL	INK01P1073_00	LAKE OF THE WOODS	PHOSPHORUS
UPPER ILLINOIS RIVER	7120001060070	MARSHALL	INK01P1074_00	GILBERT LAKE	PHOSPHORUS
UPPER ILLINOIS RIVER	7120001060070	MARSHALL	INK01P1075_00	FLAT LAKE	PHOSPHORUS
UPPER ILLINOIS RIVER	7120001060010	MARSHALL	INK01P1076_00	DIXON LAKE	PHOSPHORUS
UPPER ILLINOIS RIVER	7120001070010	STARKE	INK01P1078_00	BASS LAKE	PCBS (FISH TISSUE)
UPPER ILLINOIS RIVER	7120001090060	PORTER	INK01P1089_00	FLINT LAKE	PCBS (FISH TISSUE)
UPPER ILLINOIS RIVER	7120001090060	PORTER	INK01P1089_00	FLINT LAKE	TOTAL MERCURY (FISH TISSUE)
UPPER ILLINOIS RIVER	7120001090060	PORTER	INK01P1091_00	LONG LAKE	PCBS (FISH TISSUE)
UPPER ILLINOIS RIVER	7120001090060	PORTER	INK01P1091_00	LONG LAKE	TOTAL MERCURY (FISH TISSUE)
UPPER ILLINOIS RIVER	71200020204	JASPER	INK0224_01	CARPENTER CREEK	CHLORIDE
UPPER ILLINOIS RIVER	71200020204	JASPER	INK0224_01	CARPENTER CREEK	NUTRIENTS
UPPER ILLINOIS RIVER	71200020205	JASPER	INK0225_02	CARPENTER CREEK	DISSOLVED OXYGEN
UPPER ILLINOIS RIVER	71200020205	JASPER	INK0225_02	CARPENTER CREEK	NUTRIENTS
UPPER ILLINOIS RIVER	71200020205	JASPER	INK0225_02	CARPENTER CREEK	CHLORIDE
UPPER ILLINOIS RIVER	71200020205	JASPER	INK0225_T1011	MAY DITCH	IMPAIRED BIOTIC COMMUNITIES
UPPER ILLINOIS RIVER	71200020206	JASPER	INK0226_05	SLOUGH CREEK	PCBS (FISH TISSUE)
UPPER ILLINOIS RIVER	71200020206	JASPER	INK0226_T1001	SLOUGH CREEK	PCBS (FISH TISSUE)
UPPER ILLINOIS RIVER	71200020206	JASPER	INK0226_T1002	BICE DITCH	PCBS (FISH TISSUE)
UPPER ILLINOIS RIVER	71200020206	JASPER	INK0226_T1005	SLOUGH CREEK-UNNAMED TRIBUTARY	PCBS (FISH TISSUE)
UPPER ILLINOIS RIVER	71200020301	JASPER	INK0231_T1002	ROWAN DITCH	NUTRIENTS
UPPER ILLINOIS RIVER	71200020301	JASPER	INK0231_T1002	ROWAN DITCH	DISSOLVED OXYGEN
UPPER ILLINOIS RIVER	71200020305	JASPER	INK0235_01	IROQUOIS RIVER	PCBS (FISH TISSUE)
UPPER ILLINOIS RIVER	71200020305	JASPER	INK0235_02	IROQUOIS RIVER	PCBS (FISH TISSUE)
UPPER ILLINOIS RIVER	71200020401	NEWTON	INK0241_01	CURTIS CREEK	IMPAIRED BIOTIC COMMUNITIES
UPPER ILLINOIS RIVER	71200020401	NEWTON	INK0241_01	CURTIS CREEK	CHLORIDE
UPPER ILLINOIS RIVER	71200020401	JASPER	INK0241_T1004	YEOMAN DITCH	CHLORIDE

BASIN	HYDROLOGIC UNIT CODE	COUNTY	ASSESSMENT UNIT ID	ASSESSMENT UNIT NAME	CAUSE OF IMPAIRMENT
UPPER ILLINOIS RIVER	71200020402	JASPER	INK0242_01	IROQUOIS RIVER	CHLORIDE
UPPER ILLINOIS RIVER	71200020402	JASPER	INK0242_01	IROQUOIS RIVER	DISSOLVED OXYGEN
UPPER ILLINOIS RIVER	71200020402	NEWTON	INK0242_01	IROQUOIS RIVER	IMPAIRED BIOTIC COMMUNITIES
UPPER ILLINOIS RIVER	71200020402	JASPER	INK0242_01	IROQUOIS RIVER	NUTRIENTS
UPPER ILLINOIS RIVER	71200020402	JASPER	INK0242_01	IROQUOIS RIVER	PCBS (FISH TISSUE)
UPPER ILLINOIS RIVER	71200020403	NEWTON	INK0243_T1003	WEIS DITCH	DISSOLVED OXYGEN
UPPER ILLINOIS RIVER	71200020403	NEWTON	INK0243_T1003	WEIS DITCH	IMPAIRED BIOTIC COMMUNITIES
UPPER ILLINOIS RIVER	71200020405	NEWTON	INK0245_01	IROQUOIS RIVER	IMPAIRED BIOTIC COMMUNITIES
UPPER ILLINOIS RIVER	71200020405	NEWTON	INK0245_01	IROQUOIS RIVER	PCBS (FISH TISSUE)
UPPER ILLINOIS RIVER	71200020405	JASPER	INK0245_T1002	SIMONIN DITCH	DISSOLVED OXYGEN
UPPER ILLINOIS RIVER	71200020501	NEWTON	INK0251_01	THOMPSON DITCH	DISSOLVED OXYGEN
UPPER ILLINOIS RIVER	71200020501	NEWTON	INK0251_01	THOMPSON DITCH	NUTRIENTS
UPPER ILLINOIS RIVER	71200020501	NEWTON	INK0251_02	CHIZUM DITCH	DISSOLVED OXYGEN
UPPER ILLINOIS RIVER	71200020501	NEWTON	INK0251_02	CHIZUM DITCH	IMPAIRED BIOTIC COMMUNITIES
UPPER ILLINOIS RIVER	71200020501	NEWTON	INK0251_02	CHIZUM DITCH	NUTRIENTS
UPPER ILLINOIS RIVER	71200020502	NEWTON	INK0252_03	HAMBRIDGE DITCH	IMPAIRED BIOTIC COMMUNITIES
UPPER ILLINOIS RIVER	71200020502	NEWTON	INK0252_04	WHALEY DITCH	IMPAIRED BIOTIC COMMUNITIES
UPPER ILLINOIS RIVER	71200020503	NEWTON	INK0253_01	IROQUOIS RIVER-UNNAMED TRIBUTARY	PCBS (FISH TISSUE)
UPPER ILLINOIS RIVER	71200020504	NEWTON	INK0254_01	MONTGOMERY DITCH	E. COLI
UPPER ILLINOIS RIVER	71200020504	BENTON	INK0254_T1001	MONTGOMERY DITCH	IMPAIRED BIOTIC COMMUNITIES
UPPER ILLINOIS RIVER	71200020505	NEWTON	INK0255_T1005	TALLEY DITCH	IMPAIRED BIOTIC COMMUNITIES
UPPER ILLINOIS RIVER	71200020505	NEWTON	INK0255_T1007	MONTGOMERY DITCH	NUTRIENTS
UPPER ILLINOIS RIVER	71200020505	NEWTON	INK0255_T1007	MONTGOMERY DITCH	IMPAIRED BIOTIC COMMUNITIES
UPPER ILLINOIS RIVER	71200020505	NEWTON	INK0255_T1007	MONTGOMERY DITCH	DISSOLVED OXYGEN
UPPER ILLINOIS RIVER	71200020505	NEWTON	INK0255_T1008	MORRISON DITCH	IMPAIRED BIOTIC COMMUNITIES
UPPER ILLINOIS RIVER	71200020505	NEWTON	INK0255_T1008	MORRISON DITCH	NUTRIENTS

BASIN	HYDROLOGIC UNIT CODE	COUNTY	ASSESSMENT UNIT ID	ASSESSMENT UNIT NAME	CAUSE OF IMPAIRMENT
UPPER ILLINOIS RIVER	71200020505	NEWTON	INK0255_T1008	MORRISON DITCH	DISSOLVED OXYGEN
UPPER ILLINOIS RIVER	71200020507	NEWTON	INK0257_04	IROQUOIS RIVER	PCBS (FISH TISSUE)
UPPER ILLINOIS RIVER	71200020704	BENTON	INK0274_T1001	MINIER LATERAL	E. COLI
UPPER ILLINOIS RIVER	71200020705	BENTON	INK0275_01	SUGAR CREEK	PCBS (FISH TISSUE)
UPPER ILLINOIS RIVER	71200020705	BENTON	INK0275_T1001	SUGAR CREEK-UNNAMED TRIBUTARY	PCBS (FISH TISSUE)
UPPER ILLINOIS RIVER	71200020705	BENTON	INK0275_T1002	SUGAR CREEK-UNNAMED TRIBUTARY	PCBS (FISH TISSUE)
UPPER ILLINOIS RIVER	71200020705	BENTON	INK0275_T1003	SUGAR CREEK-UNNAMED TRIBUTARY	PCBS (FISH TISSUE)
UPPER ILLINOIS RIVER	71200020705	BENTON	INK0275_T1004	SUGAR CREEK-UNNAMED TRIBUTARY	PCBS (FISH TISSUE)
UPPER ILLINOIS RIVER	71200020705	BENTON	INK0275_T1005	SUGAR CREEK-UNNAMED TRIBUTARY	PCBS (FISH TISSUE)
UPPER ILLINOIS RIVER	71200020705	BENTON	INK0275_T1006	SUGAR CREEK-UNNAMED TRIBUTARY	PCBS (FISH TISSUE)
UPPER ILLINOIS RIVER	71200021301	NEWTON	INK02D1_02	WENTWORTH CREEK	IMPAIRED BIOTIC COMMUNITIES
UPPER ILLINOIS RIVER	71200021302	NEWTON	INK02D2_01	BEAVER CREEK	PCBS (FISH TISSUE)
UPPER ILLINOIS RIVER	71200021302	NEWTON	INK02D2_01	BEAVER CREEK	IMPAIRED BIOTIC COMMUNITIES
UPPER ILLINOIS RIVER	71200021302	NEWTON	INK02D2_T1001	SHEEP DITCH	PCBS (FISH TISSUE)
UPPER ILLINOIS RIVER	71200021302	NEWTON	INK02D2_T1003	BEAVER CREEK-UNNAMED TRIBUTARY	PCBS (FISH TISSUE)
UPPER ILLINOIS RIVER	71200021302	NEWTON	INK02D2_T1004	DEARDURFF DITCH	PCBS (FISH TISSUE)
UPPER ILLINOIS RIVER	71200021304	NEWTON	INK02D4_01	HOUSEWORTH DITCH	DISSOLVED OXYGEN
UPPER ILLINOIS RIVER	71200021304	NEWTON	INK02D4_01	HOUSEWORTH DITCH	IMPAIRED BIOTIC COMMUNITIES
UPPER ILLINOIS RIVER	71200030304	LAKE	INK0333_01	CADY MARSH DITCH	NUTRIENTS
UPPER ILLINOIS RIVER	71200030304	LAKE	INK0333_01	CADY MARSH DITCH	CHLORIDE
UPPER ILLINOIS RIVER	71200030304	LAKE	INK0333_01	CADY MARSH DITCH	E. COLI
UPPER ILLINOIS RIVER	71200030304	LAKE	INK0333_01	CADY MARSH DITCH	IMPAIRED BIOTIC COMMUNITIES
UPPER ILLINOIS RIVER	71200030304	LAKE	INK0334_02	HART DITCH	IMPAIRED BIOTIC COMMUNITIES
UPPER ILLINOIS RIVER	71200030304	LAKE	INK0334_02	HART DITCH	NUTRIENTS
UPPER ILLINOIS RIVER	71200030304	LAKE	INK0334_02	HART DITCH	CHLORIDE
UPPER ILLINOIS RIVER	71200030304	LAKE	INK0334_02	HART DITCH	E. COLI

BASIN	HYDROLOGIC UNIT CODE	COUNTY	ASSESSMENT UNIT ID	ASSESSMENT UNIT NAME	CAUSE OF IMPAIRMENT
UPPER ILLINOIS RIVER	71200030304	LAKE	INK0334_T1002	DYER DITCH	E. COLI
UPPER ILLINOIS RIVER	71200030304	LAKE	INK0334_T1002	DYER DITCH	IMPAIRED BIOTIC COMMUNITIES
UPPER ILLINOIS RIVER	71200030304	LAKE	INK0334_T1002	DYER DITCH	NUTRIENTS
UPPER ILLINOIS RIVER	71200030304	LAKE	INK0334_T1002A	DYER DITCH - UNNAMED TRIBUTARY	E. COLI
UPPER ILLINOIS RIVER	71200030304	LAKE	INK0334_T1002A	DYER DITCH - UNNAMED TRIBUTARY	IMPAIRED BIOTIC COMMUNITIES
UPPER ILLINOIS RIVER	71200030304	LAKE	INK0334_T1002A	DYER DITCH - UNNAMED TRIBUTARY	NUTRIENTS
UPPER ILLINOIS RIVER	71200030304	LAKE	INK0334_T1003	HART DITCH - UNNAMED TRIBUTARY	NUTRIENTS
UPPER ILLINOIS RIVER	71200030304	LAKE	INK0334_T1003	HART DITCH - UNNAMED TRIBUTARY	E. COLI
UPPER ILLINOIS RIVER	71200030304	LAKE	INK0334_T1003	HART DITCH - UNNAMED TRIBUTARY	IMPAIRED BIOTIC COMMUNITIES
UPPER ILLINOIS RIVER	71200030304	LAKE	INK0334_T1006	SCHOON DITCH	IMPAIRED BIOTIC COMMUNITIES
UPPER ILLINOIS RIVER	71200030304	LAKE	INK0334_T1006	SCHOON DITCH	E. COLI
UPPER ILLINOIS RIVER	71200030304	LAKE	INK0334_T1006	SCHOON DITCH	NUTRIENTS
UPPER ILLINOIS RIVER	71200030305	LAKE	INK0335_01	LITTLE CALUMET RIVER	DISSOLVED OXYGEN
UPPER ILLINOIS RIVER	71200030305	LAKE	INK0335_01	LITTLE CALUMET RIVER	IMPAIRED BIOTIC COMMUNITIES
UPPER ILLINOIS RIVER	71200030305	LAKE	INK0335_01	LITTLE CALUMET RIVER	PCBS (FISH TISSUE)
UPPER ILLINOIS RIVER	71200030305	LAKE	INK0335_01	LITTLE CALUMET RIVER	CHLORIDE
UPPER ILLINOIS RIVER	71200030305	LAKE	INK0335_02	LITTLE CALUMET RIVER	CHLORIDE
UPPER ILLINOIS RIVER	71200030305	LAKE	INK0335_02	LITTLE CALUMET RIVER	DISSOLVED OXYGEN
UPPER ILLINOIS RIVER	71200030305	LAKE	INK0335_02	LITTLE CALUMET RIVER	IMPAIRED BIOTIC COMMUNITIES
UPPER ILLINOIS RIVER	71200030305	LAKE	INK0335_02	LITTLE CALUMET RIVER	PCBS (FISH TISSUE)
UPPER ILLINOIS RIVER	71200030305	LAKE	INK0335_03	LITTLE CALUMET RIVER	CHLORIDE
UPPER ILLINOIS RIVER	71200030305	LAKE	INK0335_03	LITTLE CALUMET RIVER	IMPAIRED BIOTIC COMMUNITIES
UPPER ILLINOIS RIVER	71200030305	LAKE	INK0335_03	LITTLE CALUMET RIVER	PCBS (FISH TISSUE)
UPPER ILLINOIS RIVER	71200030305	LAKE	INK0335_03	LITTLE CALUMET RIVER	DISSOLVED OXYGEN
UPPER ILLINOIS RIVER	71200030305	LAKE	INK0335_T1006	LITTLE CALUMET RIVER	FREE CYANIDE
UPPER ILLINOIS RIVER	71200030305	LAKE	INK0335_T1006	LITTLE CALUMET RIVER	NUTRIENTS
GREAT LAKES	71200030406	LAKE	INK0346_01	GRAND CALUMET RIVER	AMMONIA

BASIN	HYDROLOGIC UNIT CODE	COUNTY	ASSESSMENT UNIT ID	ASSESSMENT UNIT NAME	CAUSE OF IMPAIRMENT
GREAT LAKES	71200030406	LAKE	INK0346_01	GRAND CALUMET RIVER	FREE CYANIDE
GREAT LAKES	71200030406	LAKE	INK0346_01	GRAND CALUMET RIVER	IMPAIRED BIOTIC COMMUNITIES
GREAT LAKES	71200030406	LAKE	INK0346_01	GRAND CALUMET RIVER	OIL AND GREASE
GREAT LAKES	71200030406	LAKE	INK0346_01	GRAND CALUMET RIVER	PCBS (FISH TISSUE)
GREAT LAKES	71200030406	LAKE	INK0346_01	GRAND CALUMET RIVER	DISSOLVED OXYGEN
GREAT LAKES	71200030406	LAKE	INK0346_02	GRAND CALUMET RIVER (327 IAC 2-1.5-16)	AMMONIA
GREAT LAKES	71200030406	LAKE	INK0346_02	GRAND CALUMET RIVER (327 IAC 2-1.5-16)	IMPAIRED BIOTIC COMMUNITIES
GREAT LAKES	71200030406	LAKE	INK0346_02	GRAND CALUMET RIVER (327 IAC 2-1.5-16)	OIL AND GREASE
GREAT LAKES	71200030406	LAKE	INK0346_02	GRAND CALUMET RIVER (327 IAC 2-1.5-16)	PCBS (FISH TISSUE)
GREAT LAKES	71200030406	LAKE	INK0346_03	GRAND CALUMET RIVER (GARY, IN)	AMMONIA
GREAT LAKES	71200030406	LAKE	INK0346_03	GRAND CALUMET RIVER (GARY, IN)	IMPAIRED BIOTIC COMMUNITIES
GREAT LAKES	71200030406	LAKE	INK0346_03	GRAND CALUMET RIVER (GARY, IN)	PCBS (FISH TISSUE)
GREAT LAKES	71200030406	LAKE	INK0346_03	GRAND CALUMET RIVER (GARY, IN)	OIL AND GREASE
GREAT LAKES	71200030406	LAKE	INK0346_04	GRAND CALUMET RIVER (GARY, IN TO INDIANA HARBOR CANAL)	IMPAIRED BIOTIC COMMUNITIES
GREAT LAKES	71200030406	LAKE	INK0346_04	GRAND CALUMET RIVER (GARY, IN TO INDIANA HARBOR CANAL)	OIL AND GREASE
GREAT LAKES	71200030406	LAKE	INK0346_04	GRAND CALUMET RIVER (GARY, IN TO INDIANA HARBOR CANAL)	PCBS (FISH TISSUE)
GREAT LAKES	71200030406	LAKE	INK0346_04	GRAND CALUMET RIVER (GARY, IN TO INDIANA HARBOR CANAL)	E. COLI
GREAT LAKES	71200030407	LAKE	INK0347_01	GRAND CALUMET RIVER (INDIANA HARBOR CANAL TO ILLINOIS)	AMMONIA
GREAT LAKES	71200030407	LAKE	INK0347_01	GRAND CALUMET RIVER (INDIANA HARBOR CANAL TO ILLINOIS)	DISSOLVED OXYGEN
GREAT LAKES	71200030407	LAKE	INK0347_01	GRAND CALUMET RIVER (INDIANA HARBOR CANAL TO ILLINOIS)	E. COLI
GREAT LAKES	71200030407	LAKE	INK0347_01	GRAND CALUMET RIVER (INDIANA HARBOR CANAL TO ILLINOIS)	IMPAIRED BIOTIC COMMUNITIES
GREAT LAKES	71200030407	LAKE	INK0347_01	GRAND CALUMET RIVER (INDIANA HARBOR CANAL TO ILLINOIS)	NUTRIENTS
GREAT LAKES	71200030407	LAKE	INK0347_01	GRAND CALUMET RIVER (INDIANA HARBOR CANAL TO ILLINOIS)	PCBS (FISH TISSUE)
GREAT LAKES		LAKE	INM00G1000_00	LAKE MICHIGAN	TOTAL MERCURY (FISH TISSUE)
GREAT LAKES		LAKE	INM00G1000_00	LAKE MICHIGAN	PCBS (FISH TISSUE)
OHIO RIVER TRIBUTARIES	51401010201	RIPLEY	INN0121_02	INDIAN KENTUCK CREEK	E. COLI
OHIO RIVER TRIBUTARIES	51401010201	RIPLEY	INN0121_02	INDIAN KENTUCK CREEK	IMPAIRED BIOTIC COMMUNITIES

BASIN	HYDROLOGIC UNIT CODE	COUNTY	ASSESSMENT UNIT ID	ASSESSMENT UNIT NAME	CAUSE OF IMPAIRMENT
OHIO RIVER TRIBUTARIES	51401010201	RIPLEY	INN0121_02	INDIAN KENTUCK CREEK	NUTRIENTS
OHIO RIVER TRIBUTARIES	51401010201	RIPLEY	INN0121_T1002	VESTAL BRANCH	IMPAIRED BIOTIC COMMUNITIES
OHIO RIVER TRIBUTARIES	51401010201	RIPLEY	INN0121_T1002	VESTAL BRANCH	NUTRIENTS
OHIO RIVER TRIBUTARIES	51401010201	RIPLEY	INN0121_T1002	VESTAL BRANCH	РН
OHIO RIVER TRIBUTARIES	51401010202	RIPLEY	INN0122_01	WILSON FORK	IMPAIRED BIOTIC COMMUNITIES
OHIO RIVER TRIBUTARIES	51401010202	RIPLEY	INN0122_01	WILSON FORK	E. COLI
OHIO RIVER TRIBUTARIES	51401010202	JEFFERSON	INN0122_02	WILSON FORK	IMPAIRED BIOTIC COMMUNITIES
OHIO RIVER TRIBUTARIES	51401010203	RIPLEY	INN0123_01	WEST FORK INDIAN KENTUCK CREEK	E. COLI
OHIO RIVER TRIBUTARIES	51401010203	RIPLEY	INN0123_01	WEST FORK INDIAN KENTUCK CREEK	IMPAIRED BIOTIC COMMUNITIES
OHIO RIVER TRIBUTARIES	51401010203	RIPLEY	INN0123_01	WEST FORK INDIAN KENTUCK CREEK	NUTRIENTS
OHIO RIVER TRIBUTARIES	51401010203	RIPLEY	INN0123_01	WEST FORK INDIAN KENTUCK CREEK	DISSOLVED OXYGEN
OHIO RIVER TRIBUTARIES	51401010204	JEFFERSON	INN0124_02	WEST FORK INDIAN KENTUCK CREEK	NUTRIENTS
OHIO RIVER TRIBUTARIES	51401010204	JEFFERSON	INN0124_T1001	TODDYS BRANCH	IMPAIRED BIOTIC COMMUNITIES
OHIO RIVER TRIBUTARIES	51401010205	RIPLEY	INN0125_01	INDIAN KENTUCK CREEK	IMPAIRED BIOTIC COMMUNITIES
OHIO RIVER TRIBUTARIES	51401010205	JEFFERSON	INN0125_02	INDIAN KENTUCK CREEK	IMPAIRED BIOTIC COMMUNITIES
OHIO RIVER TRIBUTARIES	51401010205	JEFFERSON	INN0125_02	INDIAN KENTUCK CREEK	NUTRIENTS
OHIO RIVER TRIBUTARIES	51401010205	JEFFERSON	INN0125_T1005	SEALS FORK	IMPAIRED BIOTIC COMMUNITIES
OHIO RIVER TRIBUTARIES	51401010205	JEFFERSON	INN0125_T1006	BRUSHY FORK	IMPAIRED BIOTIC COMMUNITIES
OHIO RIVER TRIBUTARIES	51401010205	JEFFERSON	INN0125_T1006	BRUSHY FORK	NUTRIENTS
OHIO RIVER TRIBUTARIES	51401010302	JEFFERSON	INN0132_T1010	DEANS BRANCH	E. COLI
OHIO RIVER TRIBUTARIES	51401010302	JEFFERSON	INN0132_T1010	DEANS BRANCH	IMPAIRED BIOTIC COMMUNITIES
OHIO RIVER TRIBUTARIES	51401010401	CLARK	INN0141_T1002	EAST FORK FOURTEEN MILE CREEK - UNNAMED TRIBUTARY	DISSOLVED OXYGEN
OHIO RIVER TRIBUTARIES	51401010401	CLARK	INN0141_T1002	EAST FORK FOURTEEN MILE CREEK - UNNAMED TRIBUTARY	E. COLI
OHIO RIVER TRIBUTARIES	51401010401	CLARK	INN0141_T1002	EAST FORK FOURTEEN MILE CREEK - UNNAMED TRIBUTARY	IMPAIRED BIOTIC COMMUNITIES
OHIO RIVER TRIBUTARIES	51401010403	CLARK	INN0143_02	FOURTEENMILE CREEK	E. COLI
OHIO RIVER TRIBUTARIES	51401010403	CLARK	INN0143_03	FOURTEENMILE CREEK	E. COLI

BASIN	HYDROLOGIC UNIT CODE	COUNTY	ASSESSMENT UNIT ID	ASSESSMENT UNIT NAME	CAUSE OF IMPAIRMENT
OHIO RIVER TRIBUTARIES	51401010404	CLARK	INN0144_01	FOURTEENMILE CREEK	E. COLI
OHIO RIVER TRIBUTARIES	51401010404	CLARK	INN0144_T1001	DRY RUN	E. COLI
OHIO RIVER TRIBUTARIES	51401010404	CLARK	INN0144_T1002	NINE PENNY BRANCH	E. COLI
OHIO RIVER TRIBUTARIES	51401010404	CLARK	INN0144_T1003	YANKEE CREEK	E. COLI
OHIO RIVER TRIBUTARIES	51401010404	CLARK	INN0144_T1004	BIG BRANCH	E. COLI
OHIO RIVER TRIBUTARIES	51401010603	CLARK	INN0163_01	BULL CREEK	DISSOLVED OXYGEN
OHIO RIVER TRIBUTARIES	51401010603	CLARK	INN0163_01	BULL CREEK	E. COLI
OHIO RIVER TRIBUTARIES	51401010605	CLARK	INN0165_04	LANCASSANGE CREEK	E. COLI
OHIO RIVER TRIBUTARIES	51401010605	CLARK	INN0165_05	LANCASSANGE CREEK	E. COLI
OHIO RIVER TRIBUTARIES	51401010703	CLARK	INN0173_03	MUDDY FORK	E. COLI
OHIO RIVER TRIBUTARIES	51401010703	CLARK	INN0173_03	MUDDY FORK	IMPAIRED BIOTIC COMMUNITIES
OHIO RIVER TRIBUTARIES	51401010801	CLARK	INN0181_01	MILLER FORK	E. COLI
OHIO RIVER TRIBUTARIES	51401010801	CLARK	INN0181_02	MILLER FORK	E. COLI
OHIO RIVER TRIBUTARIES	51401010801	CLARK	INN0181_03	MILLER FORK	E. COLI
OHIO RIVER TRIBUTARIES	51401010801	CLARK	INN0181_04	MILLER FORK	E. COLI
OHIO RIVER TRIBUTARIES	51401010803	CLARK	INN0183_01	BLUE LICK CREEK	IMPAIRED BIOTIC COMMUNITIES
OHIO RIVER TRIBUTARIES	51401010803	CLARK	INN0183_01	BLUE LICK CREEK	E. COLI
OHIO RIVER TRIBUTARIES	51401010803	CLARK	INN0183_01	BLUE LICK CREEK	DISSOLVED OXYGEN
OHIO RIVER TRIBUTARIES	51401010803	CLARK	INN0183_T1001	LEFT BRANCH BLUE LICK CREEK	E. COLI
OHIO RIVER TRIBUTARIES	51401010803	CLARK	INN0183_T1002	RIGHT BRANCH BLUE LICK CREEK	E. COLI
OHIO RIVER TRIBUTARIES	51401010803	CLARK	INN0183_T1003	BARTLE KNOB RUN	E. COLI
OHIO RIVER TRIBUTARIES	51401010803	CLARK	INN0183_T1004	STICKY BRANCH	E. COLI
OHIO RIVER TRIBUTARIES	51401010803	CLARK	INN0183_T1005	BOWERY CREEK	E. COLI
OHIO RIVER TRIBUTARIES	51401010804	CLARK	INN0184_01	SINKING FORK	DISSOLVED OXYGEN
OHIO RIVER TRIBUTARIES	51401010804	CLARK	INN0184_01	SINKING FORK	E. COLI
OHIO RIVER TRIBUTARIES	51401010804	CLARK	INN0184_T1002	SUGAR RUN	IMPAIRED BIOTIC COMMUNITIES

BASIN	HYDROLOGIC UNIT CODE	COUNTY	ASSESSMENT UNIT ID	ASSESSMENT UNIT NAME	CAUSE OF IMPAIRMENT
OHIO RIVER TRIBUTARIES	51401010804	CLARK	INN0184_T1002	SUGAR RUN	E. COLI
OHIO RIVER TRIBUTARIES	51401010805	CLARK	INN0185_01	SILVER CREEK	E. COLI
OHIO RIVER TRIBUTARIES	51401010805	CLARK	INN0185_01	SILVER CREEK	IMPAIRED BIOTIC COMMUNITIES
OHIO RIVER TRIBUTARIES	51401010805	CLARK	INN0185_01	SILVER CREEK	DISSOLVED OXYGEN
OHIO RIVER TRIBUTARIES	51401010805	CLARK	INN0185_02	SILVER CREEK	E. COLI
OHIO RIVER TRIBUTARIES	51401010805	CLARK	INN0185_03	SILVER CREEK	E. COLI
OHIO RIVER TRIBUTARIES	51401010805	CLARK	INN0185_03	SILVER CREEK	IMPAIRED BIOTIC COMMUNITIES
OHIO RIVER TRIBUTARIES	51401010805	CLARK	INN0185_T1003	SILVER CREEK - UNNAMED TRIBUTARY	IMPAIRED BIOTIC COMMUNITIES
OHIO RIVER TRIBUTARIES	51401010805	CLARK	INN0185_T1004	SILVER CREEK	IMPAIRED BIOTIC COMMUNITIES
OHIO RIVER TRIBUTARIES	51401010806	CLARK	INN0186_01	SILVER CREEK	E. COLI
OHIO RIVER TRIBUTARIES	51401010806	CLARK	INN0186_02	SILVER CREEK	E. COLI
OHIO RIVER TRIBUTARIES	51401010806	CLARK	INN0186_03	SILVER CREEK	E. COLI
OHIO RIVER TRIBUTARIES	51401010806	CLARK	INN0186_04	SILVER CREEK	E. COLI
OHIO RIVER TRIBUTARIES	51401010806	CLARK	INN0186_05	SILVER CREEK	E. COLI
OHIO RIVER TRIBUTARIES	51401010806	FLOYD	INN0186_06	SILVER CREEK	E. COLI
OHIO RIVER TRIBUTARIES	51401010806	FLOYD	INN0186_06	SILVER CREEK	IMPAIRED BIOTIC COMMUNITIES
OHIO RIVER TRIBUTARIES	51401010806	CLARK	INN0186_07	SILVER CREEK	PCBS (FISH TISSUE)
OHIO RIVER TRIBUTARIES	51401010806	CLARK	INN0186_08	SILVER CREEK	PCBS (FISH TISSUE)
OHIO RIVER TRIBUTARIES	51401010904	FLOYD	INN0194_T1002	FALLING RUN	E. COLI
OHIO RIVER TRIBUTARIES	51401010904	FLOYD	INN0194_T1002	FALLING RUN	DISSOLVED OXYGEN
OHIO RIVER TRIBUTARIES	51401040205	HARRISON	INN0425_02	BUCK CREEK	E. COLI
OHIO RIVER TRIBUTARIES	51401040205	HARRISON	INN0425_02	BUCK CREEK	IMPAIRED BIOTIC COMMUNITIES
OHIO RIVER TRIBUTARIES	51401040205	HARRISON	INN0425_03	BUCK CREEK	E. COLI
OHIO RIVER TRIBUTARIES	51401040205	HARRISON	INN0425_03	BUCK CREEK	IMPAIRED BIOTIC COMMUNITIES
OHIO RIVER TRIBUTARIES	51401040301	CLARK	INN0431_01	INDIAN CREEK	IMPAIRED BIOTIC COMMUNITIES
OHIO RIVER TRIBUTARIES	51401040301	FLOYD	INN0431_02	INDIAN CREEK	NUTRIENTS

BASIN	HYDROLOGIC UNIT CODE	COUNTY	ASSESSMENT UNIT ID	ASSESSMENT UNIT NAME	CAUSE OF IMPAIRMENT
OHIO RIVER TRIBUTARIES	51401040301	FLOYD	INN0431_02	INDIAN CREEK	IMPAIRED BIOTIC COMMUNITIES
OHIO RIVER TRIBUTARIES	51401040301	FLOYD	INN0431_02	INDIAN CREEK	E. COLI
OHIO RIVER TRIBUTARIES	51401040301	FLOYD	INN0431_03	INDIAN CREEK	NUTRIENTS
OHIO RIVER TRIBUTARIES	51401040301	FLOYD	INN0431_03	INDIAN CREEK	E. COLI
OHIO RIVER TRIBUTARIES	51401040301	FLOYD	INN0431_03	INDIAN CREEK	IMPAIRED BIOTIC COMMUNITIES
OHIO RIVER TRIBUTARIES	51401040301	FLOYD	INN0431_04	INDIAN CREEK	NUTRIENTS
OHIO RIVER TRIBUTARIES	51401040301	FLOYD	INN0431_04	INDIAN CREEK	E. COLI
OHIO RIVER TRIBUTARIES	51401040301	FLOYD	INN0431_04	INDIAN CREEK	IMPAIRED BIOTIC COMMUNITIES
OHIO RIVER TRIBUTARIES	51401040303	FLOYD	INN0433_01	INDIAN CREEK	E. COLI
OHIO RIVER TRIBUTARIES	51401040303	FLOYD	INN0433_02	INDIAN CREEK	E. COLI
OHIO RIVER TRIBUTARIES	51401040304	FLOYD	INN0434_01	INDIAN CREEK	E. COLI
OHIO RIVER TRIBUTARIES	51401040304	FLOYD	INN0434_02	INDIAN CREEK	E. COLI
OHIO RIVER TRIBUTARIES	51401040401	HARRISON	INN0441_01	INDIAN CREEK	E. COLI
OHIO RIVER TRIBUTARIES	51401040401	HARRISON	INN0441_02	INDIAN CREEK	E. COLI
OHIO RIVER TRIBUTARIES	51401040403	HARRISON	INN0443_01	INDIAN CREEK	E. COLI
OHIO RIVER TRIBUTARIES	51401040403	HARRISON	INN0443_02	INDIAN CREEK	E. COLI
OHIO RIVER TRIBUTARIES	51401040403	HARRISON	INN0443_03	INDIAN CREEK	E. COLI
OHIO RIVER TRIBUTARIES	51401040403	HARRISON	INN0443_04	INDIAN CREEK	E. COLI
OHIO RIVER TRIBUTARIES	51401040403	HARRISON	INN0443_05	INDIAN CREEK	E. COLI
OHIO RIVER TRIBUTARIES	51401040403	HARRISON	INN0443_05	INDIAN CREEK	NUTRIENTS
OHIO RIVER TRIBUTARIES	51401040403	HARRISON	INN0443_T1001	CRANDALL BRANCH	E. COLI
OHIO RIVER TRIBUTARIES	51401040403	HARRISON	INN0443_T1002	CRANDALL BRANCH	IMPAIRED BIOTIC COMMUNITIES
OHIO RIVER TRIBUTARIES	51401040403	HARRISON	INN0443_T1002	CRANDALL BRANCH	E. COLI
OHIO RIVER TRIBUTARIES	51401040403	HARRISON	INN0443_T1004	RACCOON BRANCH	IMPAIRED BIOTIC COMMUNITIES
OHIO RIVER TRIBUTARIES	51401040403	HARRISON	INN0443_T1004	RACCOON BRANCH	E. COLI
OHIO RIVER TRIBUTARIES	51401041404	PERRY	INN0444_01	POISON CREEK	DISSOLVED OXYGEN

BASIN	HYDROLOGIC UNIT CODE	COUNTY	ASSESSMENT UNIT ID	ASSESSMENT UNIT NAME	CAUSE OF IMPAIRMENT
OHIO RIVER TRIBUTARIES	51401041404	PERRY	INN0444_02	POISON CREEK	DISSOLVED OXYGEN
OHIO RIVER TRIBUTARIES	51401041404	PERRY	INN0444_03	POISON CREEK	DISSOLVED OXYGEN
OHIO RIVER TRIBUTARIES	51401041404	PERRY	INN0444_04	POISON CREEK	DISSOLVED OXYGEN
OHIO RIVER TRIBUTARIES	51401041404	PERRY	INN0444_05	POISON CREEK	DISSOLVED OXYGEN
OHIO RIVER TRIBUTARIES	51401041404	PERRY	INN0444_T1001	LONG RUN	DISSOLVED OXYGEN
OHIO RIVER TRIBUTARIES	51401041404	PERRY	INN0444_T1002	POISON CREEK - UNNAMED TRIBUTARY	DISSOLVED OXYGEN
OHIO RIVER TRIBUTARIES	51401041404	PERRY	INN0444_T1004	TRIGGER BRANCH	DISSOLVED OXYGEN
OHIO RIVER TRIBUTARIES	51401041404	PERRY	INN0444_T1005	WHEATLY BRANCH	DISSOLVED OXYGEN
OHIO RIVER TRIBUTARIES	51401041404	PERRY	INN0444_T1007	CANEY BRANCH	DISSOLVED OXYGEN
OHIO RIVER TRIBUTARIES	51401040502	HARRISON	INN0451_03	INDIAN CREEK	NUTRIENTS
OHIO RIVER TRIBUTARIES	51401040502	HARRISON	INN0451_03	INDIAN CREEK	PCBS (FISH TISSUE)
OHIO RIVER TRIBUTARIES	51401040502	HARRISON	INN0452_01	INDIAN CREEK	NUTRIENTS
OHIO RIVER TRIBUTARIES	51401040502	HARRISON	INN0452_01	INDIAN CREEK	PCBS (FISH TISSUE)
OHIO RIVER TRIBUTARIES	51401040502	HARRISON	INN0452_02	INDIAN CREEK	NUTRIENTS
OHIO RIVER TRIBUTARIES	51401040502	HARRISON	INN0452_02	INDIAN CREEK	PCBS (FISH TISSUE)
OHIO RIVER TRIBUTARIES	51401040502	HARRISON	INN0452_03	INDIAN CREEK	NUTRIENTS
OHIO RIVER TRIBUTARIES	51401040502	HARRISON	INN0452_03	INDIAN CREEK	PCBS (FISH TISSUE)
OHIO RIVER TRIBUTARIES	51401040502	HARRISON	INN0452_04	INDIAN CREEK	PCBS (FISH TISSUE)
OHIO RIVER TRIBUTARIES	51401040502	HARRISON	INN0452_05	INDIAN CREEK	PCBS (FISH TISSUE)
OHIO RIVER TRIBUTARIES	51401040502	HARRISON	INN0452_06	INDIAN CREEK	PCBS (FISH TISSUE)
OHIO RIVER TRIBUTARIES	51401040502	HARRISON	INN0452_07	INDIAN CREEK	PCBS (FISH TISSUE)
OHIO RIVER TRIBUTARIES	51401040502	HARRISON	INN0452_08	INDIAN CREEK	PCBS (FISH TISSUE)
OHIO RIVER TRIBUTARIES	51401040502	HARRISON	INN0452_T1010	INDIAN CREEK - UNNAMED TRIBUTARY (BLUE SPRING HOLLOW)	PCBS (FISH TISSUE)
OHIO RIVER TRIBUTARIES	51401040502	HARRISON	INN0452_T1011	INDIAN CREEK - UNNAMED TRIBUTARY (BLUE SPRING HOLLOW)	PCBS (FISH TISSUE)
OHIO RIVER TRIBUTARIES	51401040601	WASHINGTON	INN0461_04	SOUTH FORK BLUE RIVER	DISSOLVED OXYGEN
OHIO RIVER TRIBUTARIES	51401040603	WASHINGTON	INN0463_01	BEAR CREEK	E. COLI

BASIN	HYDROLOGIC UNIT CODE	COUNTY	ASSESSMENT UNIT ID	ASSESSMENT UNIT NAME	CAUSE OF IMPAIRMENT
OHIO RIVER TRIBUTARIES	51401040603	WASHINGTON	INN0463_02	BEAR CREEK	E. COLI
OHIO RIVER TRIBUTARIES	51401040603	WASHINGTON	INN0463_03	BEAR CREEK	E. COLI
OHIO RIVER TRIBUTARIES	51401040603	WASHINGTON	INN0463_04	BEAR CREEK	E. COLI
OHIO RIVER TRIBUTARIES	51401040603	WASHINGTON	INN0463_T1004	LITTLE BEAR CREEK	E. COLI
OHIO RIVER TRIBUTARIES	51401040603	WASHINGTON	INN0463_T1005	LITTLE BEAR CREEK	E. COLI
OHIO RIVER TRIBUTARIES	51401040606	WASHINGTON	INN0466_04	SOUTH FORK BLUE RIVER	IMPAIRED BIOTIC COMMUNITIES
OHIO RIVER TRIBUTARIES	51401040704	WASHINGTON	INN0474_01	MILL CREEK	E. COLI
OHIO RIVER TRIBUTARIES	51401040704	WASHINGTON	INN0474_02	MILL CREEK	E. COLI
OHIO RIVER TRIBUTARIES	51401040704	WASHINGTON	INN0474_03	GOOSE CREEK	E. COLI
OHIO RIVER TRIBUTARIES	51401040704	WASHINGTON	INN0474_04	GOOSE CREEK	E. COLI
OHIO RIVER TRIBUTARIES	51401040704	WASHINGTON	INN0474_T1001	MILL CREEK - UNNAMED TRIBUTARY	E. COLI
OHIO RIVER TRIBUTARIES	51401040704	WASHINGTON	INN0474_T1002	GOOSE CREEK	E. COLI
OHIO RIVER TRIBUTARIES	51401040704	WASHINGTON	INN0474_T1003	GOOSE CREEK	E. COLI
OHIO RIVER TRIBUTARIES	51401040704	WASHINGTON	INN0474_T1004	GOOSE CREEK - UNNAMED TRIBUTARY	E. COLI
OHIO RIVER TRIBUTARIES	51401040704	WASHINGTON	INN0474_T1005	MILL CREEK - UNNAMED TRIBUTARY	E. COLI
OHIO RIVER TRIBUTARIES	51401040704	WASHINGTON	INN0474_T1006A	MILL CREEK - UNNAMED TRIBUTARY	E. COLI
OHIO RIVER TRIBUTARIES	51401040704	WASHINGTON	INN0474_T1007A	MILL CREEK - UNNAMED TRIBUTARY	E. COLI
OHIO RIVER TRIBUTARIES	51401040706	WASHINGTON	INN0476_01	BLUE RIVER	E. COLI
OHIO RIVER TRIBUTARIES	51401040706	WASHINGTON	INN0476_02	BLUE RIVER	E. COLI
OHIO RIVER TRIBUTARIES	51401040805	WASHINGTON	INN0485_02	BLUE RIVER	E. COLI
OHIO RIVER TRIBUTARIES	51401040805	HARRISON	INN0485_03	BLUE RIVER	E. COLI
OHIO RIVER TRIBUTARIES	51401040805	HARRISON	INN0485_04	BLUE RIVER	E. COLI
OHIO RIVER TRIBUTARIES	51401040805	CRAWFORD	INN0485_05	BLUE RIVER	E. COLI
OHIO RIVER TRIBUTARIES	51401040805	CRAWFORD	INN0485_06	BLUE RIVER	E. COLI
OHIO RIVER TRIBUTARIES	51401040805	CRAWFORD	INN0485_07	BLUE RIVER	E. COLI
OHIO RIVER TRIBUTARIES	51401040805	CRAWFORD	INN0485_08	BLUE RIVER	E. COLI

BASIN	HYDROLOGIC UNIT CODE	COUNTY	ASSESSMENT UNIT ID	ASSESSMENT UNIT NAME	CAUSE OF IMPAIRMENT
OHIO RIVER TRIBUTARIES	51401040805	CRAWFORD	INN0485_09	BLUE RIVER	E. COLI
OHIO RIVER TRIBUTARIES	51401040805	CRAWFORD	INN0485_10	BLUE RIVER	IMPAIRED BIOTIC COMMUNITIES
OHIO RIVER TRIBUTARIES	51401040805	CRAWFORD	INN0485_10	BLUE RIVER	E. COLI
OHIO RIVER TRIBUTARIES	51401040901	HARRISON	INN0491_02	BLUE RIVER	E. COLI
OHIO RIVER TRIBUTARIES	51401040901	HARRISON	INN0491_03	BLUE RIVER	E. COLI
OHIO RIVER TRIBUTARIES	51401040903	HARRISON	INN0493_01	BLUE RIVER	E. COLI
OHIO RIVER TRIBUTARIES	51401040903	HARRISON	INN0493_02	BLUE RIVER	E. COLI
OHIO RIVER TRIBUTARIES	51401040903	HARRISON	INN0493_03	BLUE RIVER	E. COLI
OHIO RIVER TRIBUTARIES	51401040903	HARRISON	INN0493_03	BLUE RIVER	NUTRIENTS
OHIO RIVER TRIBUTARIES	51401040903	HARRISON	INN0493_04	BLUE RIVER	E. COLI
OHIO RIVER TRIBUTARIES	51401040903	HARRISON	INN0493_04	BLUE RIVER	NUTRIENTS
OHIO RIVER TRIBUTARIES	51401040903	HARRISON	INN0493_05	BLUE RIVER	E. COLI
OHIO RIVER TRIBUTARIES	51401040903	HARRISON	INN0493_05	BLUE RIVER	NUTRIENTS
OHIO RIVER TRIBUTARIES	51401040905	HARRISON	INN0495_01	BLUE RIVER	PCBS (FISH TISSUE)
OHIO RIVER TRIBUTARIES	51401040905	HARRISON	INN0495_01	BLUE RIVER	E. COLI
OHIO RIVER TRIBUTARIES	51401040905	HARRISON	INN0495_01	BLUE RIVER	IMPAIRED BIOTIC COMMUNITIES
OHIO RIVER TRIBUTARIES	51401040905	HARRISON	INN0495_02	BLUE RIVER	E. COLI
OHIO RIVER TRIBUTARIES	51401040905	HARRISON	INN0495_02	BLUE RIVER	PCBS (FISH TISSUE)
OHIO RIVER TRIBUTARIES	51401040905	HARRISON	INN0495_03	BLUE RIVER	PCBS (FISH TISSUE)
OHIO RIVER TRIBUTARIES	51401040905	HARRISON	INN0495_03	BLUE RIVER	E. COLI
OHIO RIVER TRIBUTARIES	51401040905	HARRISON	INN0495_03	BLUE RIVER	IMPAIRED BIOTIC COMMUNITIES
OHIO RIVER TRIBUTARIES	51401040905	HARRISON	INN0495_04	BLUE RIVER	PCBS (FISH TISSUE)
OHIO RIVER TRIBUTARIES	51401040905	HARRISON	INN0495_04	BLUE RIVER	IMPAIRED BIOTIC COMMUNITIES
OHIO RIVER TRIBUTARIES	51401040905	HARRISON	INN0495_04	BLUE RIVER	E. COLI
OHIO RIVER TRIBUTARIES	51401041101	CRAWFORD	INN04B1_01	CAMP FORK CREEK	E. COLI
OHIO RIVER TRIBUTARIES	51401041101	CRAWFORD	INN04B1_02	CAMP FORK CREEK	DISSOLVED OXYGEN

BASIN	HYDROLOGIC UNIT CODE	COUNTY	ASSESSMENT UNIT ID	ASSESSMENT UNIT NAME	CAUSE OF IMPAIRMENT
OHIO RIVER TRIBUTARIES	51401041101	CRAWFORD	INN04B1_02	CAMP FORK CREEK	E. COLI
OHIO RIVER TRIBUTARIES	51401041102	CRAWFORD	INN04B2_T1005	OTTER CREEK - UNNAMED TRIBUTARY	IMPAIRED BIOTIC COMMUNITIES
OHIO RIVER TRIBUTARIES	51401041105	CRAWFORD	INN04B5_01	LITTLE BLUE RIVER	E. COLI
OHIO RIVER TRIBUTARIES	51401041105	CRAWFORD	INN04B5_02	LITTLE BLUE RIVER	E. COLI
OHIO RIVER TRIBUTARIES	51401041105	CRAWFORD	INN04B5_03	LITTLE BLUE RIVER	E. COLI
OHIO RIVER TRIBUTARIES	51401041105	CRAWFORD	INN04B5_04	LITTLE BLUE RIVER	E. COLI
OHIO RIVER TRIBUTARIES	51401041105	CRAWFORD	INN04B5_05	LITTLE BLUE RIVER	E. COLI
OHIO RIVER TRIBUTARIES	51401041105	CRAWFORD	INN04B5_06	LITTLE BLUE RIVER	E. COLI
OHIO RIVER TRIBUTARIES	51401041107	CRAWFORD	INN04B7_02	LITTLE BLUE RIVER	PCBS (FISH TISSUE)
OHIO RIVER TRIBUTARIES	51401041107	CRAWFORD	INN04B7_03	LITTLE BLUE RIVER	PCBS (FISH TISSUE)
OHIO RIVER TRIBUTARIES	51401041201	PERRY	INN04C1_02	OIL CREEK	DISSOLVED OXYGEN
OHIO RIVER TRIBUTARIES	51401041202	PERRY	INN04C2_01	LITTLE OIL CREEK	PCBS (FISH TISSUE)
OHIO RIVER TRIBUTARIES	51401041202	PERRY	INN04C2_01	LITTLE OIL CREEK	E. COLI
OHIO RIVER TRIBUTARIES	51401041202	PERRY	INN04C2_01	LITTLE OIL CREEK	DISSOLVED OXYGEN
OHIO RIVER TRIBUTARIES	51401041202	PERRY	INN04C2_02	LITTLE OIL CREEK	PCBS (FISH TISSUE)
OHIO RIVER TRIBUTARIES	51401041202	PERRY	INN04C2_02	LITTLE OIL CREEK	E. COLI
OHIO RIVER TRIBUTARIES	51401041202	PERRY	INN04C2_02	LITTLE OIL CREEK	DISSOLVED OXYGEN
OHIO RIVER TRIBUTARIES	51401041202	PERRY	INN04C2_T1001	BOONE CREEK	E. COLI
OHIO RIVER TRIBUTARIES	51401041203	PERRY	INN04C3_02	OIL CREEK	IMPAIRED BIOTIC COMMUNITIES
OHIO RIVER TRIBUTARIES	5140104120040	WASHINGTON	INN04P1029_00	SALINDA, LAKE	ALGAE
OHIO RIVER TRIBUTARIES	5140104120040	WASHINGTON	INN04P1029_00	SALINDA, LAKE	TASTE AND ODOR
PATOKA RIVER	51202090101	ORANGE	INP0911_01	PATOKA RIVER	E. COLI
PATOKA RIVER	51202090102	ORANGE	INP0912_01	PATOKA RIVER	E. COLI
PATOKA RIVER	51202090102	ORANGE	INP0912_01	PATOKA RIVER	DISSOLVED OXYGEN
PATOKA RIVER	51202090102	ORANGE	INP0912_02	PATOKA RIVER	DISSOLVED OXYGEN
PATOKA RIVER	51202090102	ORANGE	INP0912_T1001	HOGS DEFEAT CREEK	DISSOLVED OXYGEN
PATOKA RIVER	51202090102	ORANGE	INP0912_T1002	UNDERWOOD HOLLOW	E. COLI

BASIN	HYDROLOGIC UNIT CODE	COUNTY	ASSESSMENT UNIT ID	ASSESSMENT UNIT NAME	CAUSE OF IMPAIRMENT
PATOKA RIVER	51202090102	ORANGE	INP0912_T1002	UNDERWOOD HOLLOW	DISSOLVED OXYGEN
PATOKA RIVER	51202090102	ORANGE	INP0912_T1003	DILLARD CREEK	DISSOLVED OXYGEN
PATOKA RIVER	51202090102	ORANGE	INP0912_T1004	PATOKA RIVER - UNNAMED TRIBUTARY	DISSOLVED OXYGEN
PATOKA RIVER	51202090102	ORANGE	INP0912_T1005	PATOKA RIVER - UNNAMED TRIBUTARY	DISSOLVED OXYGEN
PATOKA RIVER	51202090102	ORANGE	INP0912_T1006	YOUNGS CREEK	E. COLI
PATOKA RIVER	51202090102	ORANGE	INP0912_T1006	YOUNGS CREEK	DISSOLVED OXYGEN
PATOKA RIVER	51202090105	DUBOIS	INP0915_T1001	LICK FORK	E. COLI
PATOKA RIVER	51202090105	DUBOIS	INP0915_T1001	LICK FORK	NUTRIENTS
PATOKA RIVER	51202090105	CRAWFORD	INP0915_T1002	RICEVILLE CREEK	NUTRIENTS
PATOKA RIVER	51202090105	CRAWFORD	INP0915_T1002	RICEVILLE CREEK	E. COLI
PATOKA RIVER	51202090105	CRAWFORD	INP0915_T1003	RITTER CREEK	NUTRIENTS
PATOKA RIVER	51202090105	CRAWFORD	INP0915_T1003	RITTER CREEK	E. COLI
PATOKA RIVER	51202090201	DUBOIS	INP0921_01	HALL CREEK	IMPAIRED BIOTIC COMMUNITIES
PATOKA RIVER	51202090201	DUBOIS	INP0921_01	HALL CREEK	E. COLI
PATOKA RIVER	51202090201	DUBOIS	INP0921_02	HALL CREEK	E. COLI
PATOKA RIVER	51202090201	DUBOIS	INP0921_02	HALL CREEK	IMPAIRED BIOTIC COMMUNITIES
PATOKA RIVER	51202090201	DUBOIS	INP0921_T1003	HALL CREEK - UNNAMED TRIBUTARY	E. COLI
PATOKA RIVER	51202090201	DUBOIS	INP0921_T1003	HALL CREEK - UNNAMED TRIBUTARY	IMPAIRED BIOTIC COMMUNITIES
PATOKA RIVER	51202090201	DUBOIS	INP0921_T1004	GRASSY FORK	E. COLI
PATOKA RIVER	51202090201	DUBOIS	INP0921_T1004	GRASSY FORK	NUTRIENTS
PATOKA RIVER	51202090201	DUBOIS	INP0921_T1004	GRASSY FORK	DISSOLVED OXYGEN
PATOKA RIVER	51202090202	DUBOIS	INP0922_01	STRAIGHT RIVER	E. COLI
PATOKA RIVER	51202090202	DUBOIS	INP0922_T1001	FLAT CREEK	E. COLI
PATOKA RIVER	51202090202	DUBOIS	INP0922_T1004	JAHN CREEK	E. COLI
PATOKA RIVER	51202090301	DUBOIS	INP0931_01	HUNLEY CREEK	E. COLI
PATOKA RIVER	51202090301	DUBOIS	INP0931_01	HUNLEY CREEK	IMPAIRED BIOTIC COMMUNITIES
PATOKA RIVER	51202090301	DUBOIS	INP0931_01	HUNLEY CREEK	DISSOLVED OXYGEN
PATOKA RIVER	51202090301	DUBOIS	INP0931_01	HUNLEY CREEK	NUTRIENTS
PATOKA RIVER	51202090301	DUBOIS	INP0931_T1002	HOLEY RUN	IMPAIRED BIOTIC COMMUNITIES

BASIN	HYDROLOGIC UNIT CODE	COUNTY	ASSESSMENT UNIT ID	ASSESSMENT UNIT NAME	CAUSE OF IMPAIRMENT
PATOKA RIVER	51202090301	DUBOIS	INP0931_T1002	HOLEY RUN	E. COLI
PATOKA RIVER	51202090301	DUBOIS	INP0931_T1002	HOLEY RUN	NUTRIENTS
PATOKA RIVER	51202090301	DUBOIS	INP0931_T1003	GREEN CREEK	NUTRIENTS
PATOKA RIVER	51202090301	DUBOIS	INP0931_T1003	GREEN CREEK	E. COLI
PATOKA RIVER	51202090301	DUBOIS	INP0931_T1003	GREEN CREEK	IMPAIRED BIOTIC COMMUNITIES
PATOKA RIVER	51202090302	DUBOIS	INP0932_01	BRUNER CREEK	E. COLI
PATOKA RIVER	51202090302	DUBOIS	INP0932_01	BRUNER CREEK	DISSOLVED OXYGEN
PATOKA RIVER	51202090302	DUBOIS	INP0932_02	BRUNER CREEK	DISSOLVED OXYGEN
PATOKA RIVER	51202090302	DUBOIS	INP0932_02	BRUNER CREEK	E. COLI
PATOKA RIVER	51202090302	DUBOIS	INP0932_T1001	SHORT CREEK	E. COLI
PATOKA RIVER	51202090302	DUBOIS	INP0932_T1001	SHORT CREEK	IMPAIRED BIOTIC COMMUNITIES
PATOKA RIVER	51202090303	DUBOIS	INP0933_01	HUNLEY CREEK	IMPAIRED BIOTIC COMMUNITIES
PATOKA RIVER	51202090303	DUBOIS	INP0933_01	HUNLEY CREEK	DISSOLVED OXYGEN
PATOKA RIVER	51202090303	DUBOIS	INP0933_02	HUNLEY CREEK	IMPAIRED BIOTIC COMMUNITIES
PATOKA RIVER	51202090303	DUBOIS	INP0933_T1001	INDIAN CREEK	DISSOLVED OXYGEN
PATOKA RIVER	51202090303	DUBOIS	INP0933_T1001	INDIAN CREEK	E. COLI
PATOKA RIVER	51202090303	DUBOIS	INP0933_T1001	INDIAN CREEK	IMPAIRED BIOTIC COMMUNITIES
PATOKA RIVER	51202090303	DUBOIS	INP0933_T1003	HUNLEY CREEK - UNNAMED TRIBUTARY	IMPAIRED BIOTIC COMMUNITIES
PATOKA RIVER	51202090402	DUBOIS	INP0942_02	PATOKA RIVER	DISSOLVED OXYGEN
PATOKA RIVER	51202090402	DUBOIS	INP0942_02	PATOKA RIVER	E. COLI
PATOKA RIVER	51202090403	DUBOIS	INP0943_01	PATOKA RIVER	E. COLI
PATOKA RIVER	51202090403	DUBOIS	INP0943_01	PATOKA RIVER	IMPAIRED BIOTIC COMMUNITIES
PATOKA RIVER	51202090403	DUBOIS	INP0943_T1001	POLSON CREEK	E. COLI
PATOKA RIVER	51202090403	DUBOIS	INP0943_T1002	BAUER CREEK	E. COLI
PATOKA RIVER	51202090403	DUBOIS	INP0943_T1006	TEDER CREEK	E. COLI
PATOKA RIVER	51202090404	DUBOIS	INP0944_01	PATOKA RIVER	E. COLI
PATOKA RIVER	51202090404	DUBOIS	INP0944_01	PATOKA RIVER	PCBS (FISH TISSUE)
PATOKA RIVER	51202090404	DUBOIS	INP0944_01	PATOKA RIVER	IMPAIRED BIOTIC COMMUNITIES

BASIN	HYDROLOGIC UNIT CODE	COUNTY	ASSESSMENT UNIT ID	ASSESSMENT UNIT NAME	CAUSE OF IMPAIRMENT
PATOKA RIVER	51202090404	DUBOIS	INP0944_02	PATOKA RIVER	PCBS (FISH TISSUE)
PATOKA RIVER	51202090404	DUBOIS	INP0944_02	PATOKA RIVER	IMPAIRED BIOTIC COMMUNITIES
PATOKA RIVER	51202090404	DUBOIS	INP0944_02	PATOKA RIVER	E. COLI
PATOKA RIVER	51202090404	DUBOIS	INP0944_T1004	BUFFALO STREAM	E. COLI
PATOKA RIVER	51202090405	DUBOIS	INP0945_01	ELL CREEK	E. COLI
PATOKA RIVER	51202090405	DUBOIS	INP0945_01	ELL CREEK	NUTRIENTS
PATOKA RIVER	51202090404	DUBOIS	INP0945_01A	ELL CREEK - UNNAMED TRIBUTARY	E. COLI
PATOKA RIVER	51202090404	DUBOIS	INP0945_01B	ELL CREEK - UNNAMED TRIBUTARY	E. COLI
PATOKA RIVER	51202090405	DUBOIS	INP0945_T1001	HUNTINGBURG LAKE OUTLET	IMPAIRED BIOTIC COMMUNITIES
PATOKA RIVER	51202090405	DUBOIS	INP0945_T1001	HUNTINGBURG LAKE OUTLET	DISSOLVED OXYGEN
PATOKA RIVER	51202090405	DUBOIS	INP0945_T1003	ELL CREEK - UNNAMED TRIBUTARY	NUTRIENTS
PATOKA RIVER	51202090406	DUBOIS	INP0946_01	PATOKA RIVER	E. COLI
PATOKA RIVER	51202090406	DUBOIS	INP0946_01	PATOKA RIVER	PCBS (FISH TISSUE)
PATOKA RIVER	51202090406	DUBOIS	INP0946_02	PATOKA RIVER	PCBS (FISH TISSUE)
PATOKA RIVER	51202090406	DUBOIS	INP0946_02	PATOKA RIVER	E. COLI
PATOKA RIVER	51202090406	DUBOIS	INP0946_02	PATOKA RIVER	IMPAIRED BIOTIC COMMUNITIES
PATOKA RIVER	51202090406	DUBOIS	INP0946_03	PATOKA RIVER	IMPAIRED BIOTIC COMMUNITIES
PATOKA RIVER	51202090406	DUBOIS	INP0946_03	PATOKA RIVER	PCBS (FISH TISSUE)
PATOKA RIVER	51202090406	DUBOIS	INP0946_03	PATOKA RIVER	E. COLI
PATOKA RIVER	51202090406	DUBOIS	INP0946_03	PATOKA RIVER	DISSOLVED OXYGEN
PATOKA RIVER	51202090406	DUBOIS	INP0946_03	PATOKA RIVER	NUTRIENTS
PATOKA RIVER	51202090406	DUBOIS	INP0946_T1001	DICK CREEK	NUTRIENTS
PATOKA RIVER	51202090406	DUBOIS	INP0946_T1001	DICK CREEK	E. COLI
PATOKA RIVER	51202090406	DUBOIS	INP0946_T1002	CROOKED CREEK	E. COLI
PATOKA RIVER	51202090406	DUBOIS	INP0946_T1002	CROOKED CREEK	NUTRIENTS
PATOKA RIVER	51202090406	DUBOIS	INP0946_T1003	ALTAR CREEK	E. COLI
PATOKA RIVER	51202090501	PIKE	INP0951_01	FLAT CREEK	IMPAIRED BIOTIC COMMUNITIES
PATOKA RIVER	51202090502	PIKE	INP0952_01	FLAT CREEK	E. COLI
PATOKA RIVER	51202090502	PIKE	INP0952_01	FLAT CREEK	IMPAIRED BIOTIC COMMUNITIES

BASIN	HYDROLOGIC UNIT CODE	COUNTY	ASSESSMENT UNIT ID	ASSESSMENT UNIT NAME	CAUSE OF IMPAIRMENT
PATOKA RIVER	51202090502	PIKE	INP0952_01	FLAT CREEK	DISSOLVED OXYGEN
PATOKA RIVER	51202090502	PIKE	INP0952_T1002	FLAT CREEK - UNNAMED TRIBUTARY	IMPAIRED BIOTIC COMMUNITIES
PATOKA RIVER	51202090502	PIKE	INP0952_T1002	FLAT CREEK - UNNAMED TRIBUTARY	E. COLI
PATOKA RIVER	51202090502	PIKE	INP0952_T1003	BONE CREEK	IMPAIRED BIOTIC COMMUNITIES
PATOKA RIVER	51202090502	PIKE	INP0952_T1003	BONE CREEK	E. COLI
PATOKA RIVER	51202090502	PIKE	INP0952_T1004	FLAT CREEK - UNNAMED TRIBUTARY	IMPAIRED BIOTIC COMMUNITIES
PATOKA RIVER	51202090502	PIKE	INP0952_T1004	FLAT CREEK - UNNAMED TRIBUTARY	E. COLI
PATOKA RIVER	51202090502	PIKE	INP0952_T1005	FLAT CREEK - UNNAMED TRIBUTARY	IMPAIRED BIOTIC COMMUNITIES
PATOKA RIVER	51202090503	DUBOIS	INP0953_01	FLAT CREEK	E. COLI
PATOKA RIVER	51202090503	DUBOIS	INP0953_T1004	FLAT CREEK - UNNAMED TRIBUTARY	NUTRIENTS
PATOKA RIVER	51202090503	DUBOIS	INP0953_T1004	FLAT CREEK - UNNAMED TRIBUTARY	E. COLI
PATOKA RIVER	51202090503	DUBOIS	INP0953_T1005	LITTLE FLAT CREEK	E. COLI
PATOKA RIVER	51202090503	DUBOIS	INP0953_T1006	LITTLE FLAT CREEK	E. COLI
PATOKA RIVER	51202090601	PIKE	INP0961_01	CUP CREEK	IMPAIRED BIOTIC COMMUNITIES
PATOKA RIVER	51202090601	PIKE	INP0961_01	CUP CREEK	E. COLI
PATOKA RIVER	51202090601	PIKE	INP0961_T1001	CUP CREEK - UNNAMED TRIBUTARY	IMPAIRED BIOTIC COMMUNITIES
PATOKA RIVER	51202090601	PIKE	INP0961_T1001	CUP CREEK - UNNAMED TRIBUTARY	E. COLI
PATOKA RIVER	51202090602	DUBOIS	INP0962_01	PATOKA RIVER	PCBS (FISH TISSUE)
PATOKA RIVER	51202090602	PIKE	INP0962_02	PATOKA RIVER	PCBS (FISH TISSUE)
PATOKA RIVER	51202090602	PIKE	INP0962_T1005	ROCK CREEK	E. COLI
PATOKA RIVER	51202090602	PIKE	INP0962_T1005	ROCK CREEK	IMPAIRED BIOTIC COMMUNITIES
PATOKA RIVER	51202090602	PIKE	INP0962_T1005	ROCK CREEK	DISSOLVED OXYGEN
PATOKA RIVER	51202090603	PIKE	INP0963_01	PATOKA RIVER	PCBS (FISH TISSUE)
PATOKA RIVER	51202090603	PIKE	INP0963_02	PATOKA RIVER	IMPAIRED BIOTIC COMMUNITIES
PATOKA RIVER	51202090603	PIKE	INP0963_02	PATOKA RIVER	PCBS (FISH TISSUE)
PATOKA RIVER	51202090603	PIKE	INP0963_02	PATOKA RIVER	TOTAL MERCURY (FISH TISSUE)
PATOKA RIVER	51202090603	PIKE	INP0963_03	PATOKA RIVER	PCBS (FISH TISSUE)
PATOKA RIVER	51202090603	PIKE	INP0963_03	PATOKA RIVER	IMPAIRED BIOTIC COMMUNITIES

BASIN	HYDROLOGIC UNIT CODE	COUNTY	ASSESSMENT UNIT ID	ASSESSMENT UNIT NAME	CAUSE OF IMPAIRMENT
PATOKA RIVER	51202090603	PIKE	INP0963_03	PATOKA RIVER	TOTAL MERCURY (FISH TISSUE)
PATOKA RIVER	51202090603	PIKE	INP0963_T1003	LICK CREEK	IMPAIRED BIOTIC COMMUNITIES
PATOKA RIVER	51202090603	PIKE	INP0963_T1004	BRUSTER BRANCH	IMPAIRED BIOTIC COMMUNITIES
PATOKA RIVER	51202090603	PIKE	INP0963_T1005	MILL CREEK	IMPAIRED BIOTIC COMMUNITIES
PATOKA RIVER	51202090604	PIKE	INP0964_01	PATOKA RIVER	PCBS (FISH TISSUE)
PATOKA RIVER	51202090604	PIKE	INP0964_02	PATOKA RIVER	IMPAIRED BIOTIC COMMUNITIES
PATOKA RIVER	51202090604	PIKE	INP0964_02	PATOKA RIVER	PCBS (FISH TISSUE)
PATOKA RIVER	51202090604	PIKE	INP0964_T1005	SUGAR CREEK	DISSOLVED OXYGEN
PATOKA RIVER	51202090605	PIKE	INP0965_01	PATOKA RIVER	PCBS (FISH TISSUE)
PATOKA RIVER	51202090701	PIKE	INP0971_01	PATOKA RIVER, SOUTH FORK	E. COLI
PATOKA RIVER	51202090701	PIKE	INP0971_01	PATOKA RIVER, SOUTH FORK	SULFATE
PATOKA RIVER	51202090701	PIKE	INP0971_01	PATOKA RIVER, SOUTH FORK	IMPAIRED BIOTIC COMMUNITIES
PATOKA RIVER	51202090701	PIKE	INP0971_T1001	PATOKA RIVER, SOUTH FORK - UNNAMED TRIBUTARY	IMPAIRED BIOTIC COMMUNITIES
PATOKA RIVER	51202090701	PIKE	INP0971_T1004	HOUCHIN DITCH	IMPAIRED BIOTIC COMMUNITIES
PATOKA RIVER	51202090702	PIKE	INP0972_01	PATOKA RIVER, SOUTH FORK	E. COLI
PATOKA RIVER	51202090702	PIKE	INP0972_01	PATOKA RIVER, SOUTH FORK	IMPAIRED BIOTIC COMMUNITIES
PATOKA RIVER	51202090702	PIKE	INP0972_T1001	ROUGH CREEK	IMPAIRED BIOTIC COMMUNITIES
PATOKA RIVER	51202090702	PIKE	INP0972_T1003	HONEY CREEK	IMPAIRED BIOTIC COMMUNITIES
PATOKA RIVER	51202090702	PIKE	INP0972_T1003	HONEY CREEK	E. COLI
PATOKA RIVER	51202090702	PIKE	INP0972_T1004	HONEY CREEK	IMPAIRED BIOTIC COMMUNITIES
PATOKA RIVER	51202090703	PIKE	INP0973_01	PATOKA RIVER, SOUTH FORK	IMPAIRED BIOTIC COMMUNITIES
PATOKA RIVER	51202090703	GIBSON	INP0973_01	PATOKA RIVER, SOUTH FORK	E. COLI
PATOKA RIVER	51202090703	PIKE	INP0973_T1001	HAT CREEK	IMPAIRED BIOTIC COMMUNITIES
PATOKA RIVER	51202090703	PIKE	INP0973_T1002	WHEELER CREEK	IMPAIRED BIOTIC COMMUNITIES
PATOKA RIVER	51202090703	PIKE	INP0973_T1004	LICK CREEK	IMPAIRED BIOTIC COMMUNITIES
PATOKA RIVER	51202090703	PIKE	INP0973_T1005	TURKEY CREEK	IMPAIRED BIOTIC COMMUNITIES
PATOKA RIVER	51202090801	GIBSON	INP0981_01	KEG CREEK, EAST FORK	E. COLI

BASIN	HYDROLOGIC UNIT CODE	COUNTY	ASSESSMENT UNIT ID	ASSESSMENT UNIT NAME	CAUSE OF IMPAIRMENT
PATOKA RIVER	51202090801	GIBSON	INP0981_01	KEG CREEK, EAST FORK	IMPAIRED BIOTIC COMMUNITIES
PATOKA RIVER	51202090801	GIBSON	INP0981_01	KEG CREEK, EAST FORK	NUTRIENTS
PATOKA RIVER	51202090802	PIKE	INP0982_01	PATOKA RIVER	PCBS (FISH TISSUE)
PATOKA RIVER	51202090802	GIBSON	INP0982_T1001	HURRICANE CREEK	IMPAIRED BIOTIC COMMUNITIES
PATOKA RIVER	51202090802	GIBSON	INP0982_T1001	HURRICANE CREEK	NUTRIENTS
PATOKA RIVER	51202090802	PIKE	INP0982_T1004	BIG CREEK	NUTRIENTS
PATOKA RIVER	51202090802	PIKE	INP0982_T1004	BIG CREEK	IMPAIRED BIOTIC COMMUNITIES
PATOKA RIVER	51202090804	GIBSON	INP0984_01	PATOKA RIVER	PCBS (FISH TISSUE)
PATOKA RIVER	51202090805	GIBSON	INP0985_01	PATOKA RIVER	PCBS (FISH TISSUE)
PATOKA RIVER	51202090806	GIBSON	INP0986_03	PATOKA RIVER	PCBS (FISH TISSUE)
PATOKA RIVER	51202090806	GIBSON	INP0986_03	PATOKA RIVER	IMPAIRED BIOTIC COMMUNITIES
PATOKA RIVER	51202090807	GIBSON	INP0987_01	PATOKA RIVER	IMPAIRED BIOTIC COMMUNITIES
PATOKA RIVER	51202090807	GIBSON	INP0987_01	PATOKA RIVER	PCBS (FISH TISSUE)
PATOKA RIVER	51202090807	GIBSON	INP0987_02	PATOKA RIVER	PCBS (FISH TISSUE)
PATOKA RIVER	51202090807	GIBSON	INP0987_02	PATOKA RIVER	IMPAIRED BIOTIC COMMUNITIES
OHIO RIVER TRIBUTARIES	50902030302	DEARBORN	INV0332_01	WEST FORK TANNERS CREEK	E. COLI
OHIO RIVER TRIBUTARIES	50902030302	DEARBORN	INV0332_02	WEST FORK TANNERS CREEK	E. COLI
OHIO RIVER TRIBUTARIES	50902030302	DEARBORN	INV0332_03	WEST FORK TANNERS CREEK	E. COLI
OHIO RIVER TRIBUTARIES	50902030302	DEARBORN	INV0332_04	WEST FORK TANNERS CREEK	E. COLI
OHIO RIVER TRIBUTARIES	50902030302	DEARBORN	INV0332_04	WEST FORK TANNERS CREEK	DISSOLVED OXYGEN
OHIO RIVER TRIBUTARIES	50902030303	DEARBORN	INV0333_T1009	BRUSHY FORK	DISSOLVED OXYGEN
OHIO RIVER TRIBUTARIES	50902030304	DEARBORN	INV0334_02	TANNERS CREEK	DISSOLVED OXYGEN
OHIO RIVER TRIBUTARIES	50902030304	DEARBORN	INV0334_02	TANNERS CREEK	PCBS (FISH TISSUE)
OHIO RIVER TRIBUTARIES	50902030304	DEARBORN	INV0334_02	TANNERS CREEK	IMPAIRED BIOTIC COMMUNITIES
OHIO RIVER TRIBUTARIES	50902030304	DEARBORN	INV0334_03	TANNERS CREEK	DISSOLVED OXYGEN
OHIO RIVER TRIBUTARIES	50902030304	DEARBORN	INV0334_03	TANNERS CREEK	PCBS (FISH TISSUE)
OHIO RIVER TRIBUTARIES	50902030304	DEARBORN	INV0334_03	TANNERS CREEK	IMPAIRED BIOTIC COMMUNITIES

BASIN	HYDROLOGIC UNIT CODE	COUNTY	ASSESSMENT UNIT ID	ASSESSMENT UNIT NAME	CAUSE OF IMPAIRMENT
OHIO RIVER TRIBUTARIES	50902030304	DEARBORN	INV0334_04	TANNERS CREEK	PCBS (FISH TISSUE)
OHIO RIVER TRIBUTARIES	50902030304	DEARBORN	INV0334_05	TANNERS CREEK	PCBS (FISH TISSUE)
OHIO RIVER TRIBUTARIES	50902030304	DEARBORN	INV0334_T1005	TURKEY FORK (UPSTREAM LMH UTILITIES)	E. COLI
OHIO RIVER TRIBUTARIES	50902030304	DEARBORN	INV0334_T1008	SALT FORK	E. COLI
OHIO RIVER TRIBUTARIES	50902030401	DEARBORN	INV0341_03	LITTLE HOGAN CREEK	E. COLI
OHIO RIVER TRIBUTARIES	50902030401	DEARBORN	INV0341_04	LITTLE HOGAN CREEK	E. COLI
OHIO RIVER TRIBUTARIES	50902030401	DEARBORN	INV0341_04	LITTLE HOGAN CREEK	IMPAIRED BIOTIC COMMUNITIES
OHIO RIVER TRIBUTARIES	50902030401	DEARBORN	INV0341_T1004	BURTON BRANCH	E. COLI
OHIO RIVER TRIBUTARIES	50902030401	DEARBORN	INV0341_T1005	LITTLE HOGAN CREEK - UNNAMED TRIBUTARY	E. COLI
OHIO RIVER TRIBUTARIES	50902030402	DEARBORN	INV0342_01	SOUTH HOGAN CREEK	IMPAIRED BIOTIC COMMUNITIES
OHIO RIVER TRIBUTARIES	50902030402	DEARBORN	INV0342_02	SOUTH HOGAN CREEK	E. COLI
OHIO RIVER TRIBUTARIES	50902030402	DEARBORN	INV0342_02	SOUTH HOGAN CREEK	IMPAIRED BIOTIC COMMUNITIES
OHIO RIVER TRIBUTARIES	50902030402	DEARBORN	INV0342_T1007	WHITAKER CREEK	E. COLI
OHIO RIVER TRIBUTARIES	50902030402	DEARBORN	INV0342_T1007	WHITAKER CREEK	IMPAIRED BIOTIC COMMUNITIES
OHIO RIVER TRIBUTARIES	50902030402	RIPLEY	INV0342_T1008	WHITAKER CREEK	IMPAIRED BIOTIC COMMUNITIES
OHIO RIVER TRIBUTARIES	50902030402	RIPLEY	INV0342_T1008	WHITAKER CREEK	E. COLI
OHIO RIVER TRIBUTARIES	50902030403	DEARBORN	INV0343_01	SOUTH HOGAN CREEK	E. COLI
OHIO RIVER TRIBUTARIES	50902030403	DEARBORN	INV0343_01	SOUTH HOGAN CREEK	IMPAIRED BIOTIC COMMUNITIES
OHIO RIVER TRIBUTARIES	50902030403	DEARBORN	INV0343_02	SOUTH HOGAN CREEK	PCBS (FISH TISSUE)
OHIO RIVER TRIBUTARIES	50902030403	DEARBORN	INV0343_03	SOUTH HOGAN CREEK	PCBS (FISH TISSUE)
OHIO RIVER TRIBUTARIES	50902030403	DEARBORN	INV0343_T1004	ALLEN BRANCH	IMPAIRED BIOTIC COMMUNITIES
OHIO RIVER TRIBUTARIES	50902030403	DEARBORN	INV0343_T1004	ALLEN BRANCH	DISSOLVED OXYGEN
OHIO RIVER TRIBUTARIES	50902030403	DEARBORN	INV0343_T1004	ALLEN BRANCH	E. COLI
OHIO RIVER TRIBUTARIES	50902030403	DEARBORN	INV0343_T1006	ALLEN BRANCH	IMPAIRED BIOTIC COMMUNITIES
OHIO RIVER TRIBUTARIES	50902030403	DEARBORN	INV0343_T1010	SOUTH HOGAN CREEK - UNNAMED TRIBUTARY	PCBS (FISH TISSUE)
OHIO RIVER TRIBUTARIES	50902030403	DEARBORN	INV0343_T1011	SOUTH HOGAN CREEK - UNNAMED TRIBUTARY	PCBS (FISH TISSUE)

BASIN	HYDROLOGIC UNIT CODE	COUNTY	ASSESSMENT UNIT ID	ASSESSMENT UNIT NAME	CAUSE OF IMPAIRMENT
OHIO RIVER TRIBUTARIES	50902030403	DEARBORN	INV0343_T1012	SOUTH HOGAN CREEK - UNNAMED TRIBUTARY	PCBS (FISH TISSUE)
OHIO RIVER TRIBUTARIES	50902030403	DEARBORN	INV0343_T1013	SOUTH HOGAN CREEK - UNNAMED TRIBUTARY	PCBS (FISH TISSUE)
OHIO RIVER TRIBUTARIES	50902030403	DEARBORN	INV0343_T1014	SOUTH HOGAN CREEK - UNNAMED TRIBUTARY	PCBS (FISH TISSUE)
OHIO RIVER TRIBUTARIES	50902030403	DEARBORN	INV0343_T1015	SOUTH HOGAN CREEK - UNNAMED TRIBUTARY	PCBS (FISH TISSUE)
OHIO RIVER TRIBUTARIES	50902030403	DEARBORN	INV0343_T1016	SOUTH HOGAN CREEK - UNNAMED TRIBUTARY	PCBS (FISH TISSUE)
OHIO RIVER TRIBUTARIES	50902030403	DEARBORN	INV0343_T1017	SOUTH HOGAN CREEK - UNNAMED TRIBUTARY	PCBS (FISH TISSUE)
OHIO RIVER TRIBUTARIES	50902030404	DEARBORN	INV0344_02	NORTH HOGAN CREEK	PCBS (FISH TISSUE)
OHIO RIVER TRIBUTARIES	50902030404	DEARBORN	INV0344_03	HOGAN CREEK	PCBS (FISH TISSUE)
OHIO RIVER TRIBUTARIES	50902030404	DEARBORN	INV0344_T1004	NORTH HOGAN CREEK - UNNAMED TRIBUTARY	PCBS (FISH TISSUE)
OHIO RIVER TRIBUTARIES	50902030404	DEARBORN	INV0344_T1005	NORTH HOGAN CREEK - UNNAMED TRIBUTARY	PCBS (FISH TISSUE)
OHIO RIVER TRIBUTARIES	50902030404	DEARBORN	INV0344_T1006	GOOSE RUN	E. COLI
OHIO RIVER TRIBUTARIES	50902030404	DEARBORN	INV0344_T1006	GOOSE RUN	PCBS (FISH TISSUE)
OHIO RIVER TRIBUTARIES	50902030404	DEARBORN	INV0344_T1006	GOOSE RUN	DISSOLVED OXYGEN
OHIO RIVER TRIBUTARIES	50902030501	DECATUR	INV0351_T1003	TUB CREEK	DISSOLVED OXYGEN
OHIO RIVER TRIBUTARIES	50902030501	DECATUR	INV0351_T1003	TUB CREEK	E. COLI
OHIO RIVER TRIBUTARIES	50902030501	DECATUR	INV0351_T1003	TUB CREEK	IMPAIRED BIOTIC COMMUNITIES
OHIO RIVER TRIBUTARIES	50902030506	RIPLEY	INV0356_01	LAUGHERY CREEK	IMPAIRED BIOTIC COMMUNITIES
OHIO RIVER TRIBUTARIES	50902030506	RIPLEY	INV0356_02	LAUGHERY CREEK	E. COLI
OHIO RIVER TRIBUTARIES	50902030602	ОНЮ	INV0362_T1005	BEAR BRANCH	E. COLI
OHIO RIVER TRIBUTARIES	50902030602	ОНЮ	INV0362_T1005	BEAR BRANCH	IMPAIRED BIOTIC COMMUNITIES
OHIO RIVER TRIBUTARIES	50902030603	DEARBORN	INV0363_02	HAYES BRANCH	IMPAIRED BIOTIC COMMUNITIES
OHIO RIVER TRIBUTARIES	50902030603	DEARBORN	INV0363_02	HAYES BRANCH	E. COLI
OHIO RIVER TRIBUTARIES	50902030604	DEARBORN	INV0364_02	LAUGHERY CREEK	TOTAL MERCURY (FISH TISSUE)
OHIO RIVER TRIBUTARIES	50902030604	DEARBORN	INV0364_03	LAUGHERY CREEK	PCBS (FISH TISSUE)
OHIO RIVER TRIBUTARIES	50902030604	DEARBORN	INV0364_03	LAUGHERY CREEK	TOTAL MERCURY (FISH TISSUE)
OHIO RIVER TRIBUTARIES	50902030604	DEARBORN	INV0364_T1006	LAUGHERY CREEK - UNNAMED TRIBUTARY (BAUM HOLLOW)	TOTAL MERCURY (FISH TISSUE)

BASIN	HYDROLOGIC UNIT CODE	COUNTY	ASSESSMENT UNIT ID	ASSESSMENT UNIT NAME	CAUSE OF IMPAIRMENT
OHIO RIVER TRIBUTARIES	50902030604	DEARBORN	INV0364_T1007	MUD LICK	PCBS (FISH TISSUE)
OHIO RIVER TRIBUTARIES	50902030604	DEARBORN	INV0364_T1007	MUD LICK	TOTAL MERCURY (FISH TISSUE)
OHIO RIVER TRIBUTARIES	50902030701	ОНЮ	INV0371_02	SOUTH FORK LAUGHERY CREEK	E. COLI
OHIO RIVER TRIBUTARIES	50902030701	OHIO	INV0371_T1005	LONG BRANCH	E. COLI
OHIO RIVER TRIBUTARIES	50902030701	OHIO	INV0371_T1006	MUD LICK CREEK	E. COLI
OHIO RIVER TRIBUTARIES	50902030702	DEARBORN	INV0372_01	LAUGHERY CREEK	PCBS (FISH TISSUE)
OHIO RIVER TRIBUTARIES	50902030702	OHIO	INV0372_01	LAUGHERY CREEK	TOTAL MERCURY (FISH TISSUE)
OHIO RIVER TRIBUTARIES	50902030702	DEARBORN	INV0372_02	LAUGHERY CREEK	PCBS (FISH TISSUE)
OHIO RIVER TRIBUTARIES	50902030702	DEARBORN	INV0372_02	LAUGHERY CREEK	TOTAL MERCURY (FISH TISSUE)
OHIO RIVER TRIBUTARIES	50902030702	DEARBORN	INV0372_02	LAUGHERY CREEK	IMPAIRED BIOTIC COMMUNITIES
OHIO RIVER TRIBUTARIES	50902030702	DEARBORN	INV0372_03	LAUGHERY CREEK	PCBS (FISH TISSUE)
OHIO RIVER TRIBUTARIES	50902030702	DEARBORN	INV0372_03	LAUGHERY CREEK	TOTAL MERCURY (FISH TISSUE)
OHIO RIVER TRIBUTARIES	50902030702	DEARBORN	INV0372_03	LAUGHERY CREEK	IMPAIRED BIOTIC COMMUNITIES
OHIO RIVER TRIBUTARIES	50902030702	DEARBORN	INV0372_04	LAUGHERY CREEK	IMPAIRED BIOTIC COMMUNITIES
OHIO RIVER TRIBUTARIES	50902030702	DEARBORN	INV0372_04	LAUGHERY CREEK	PCBS (FISH TISSUE)
OHIO RIVER TRIBUTARIES	50902030702	DEARBORN	INV0372_04	LAUGHERY CREEK	TOTAL MERCURY (FISH TISSUE)
OHIO RIVER TRIBUTARIES	50902030902	SWITZERLAND	INV0392_02	INDIAN CREEK	IMPAIRED BIOTIC COMMUNITIES
OHIO RIVER TRIBUTARIES	50902031007	SWITZERLAND	INV03A7_T1003	LOG LICK CREEK - UNNAMED TRIBUTARY	E. COLI
WHITE RIVER, WEST FORK	51202010102	RANDOLPH	INW0112_01	WHITE RIVER	IMPAIRED BIOTIC COMMUNITIES
WHITE RIVER, WEST FORK	51202010102	RANDOLPH	INW0112_01	WHITE RIVER	PCBS (FISH TISSUE)
WHITE RIVER, WEST FORK	51202010103	RANDOLPH	INW0113_01	WHITE RIVER	PCBS (FISH TISSUE)
WHITE RIVER, WEST FORK	51202010105	RANDOLPH	INW0115_01	WHITE RIVER	PCBS (FISH TISSUE)
WHITE RIVER, WEST FORK	51202010109	RANDOLPH	INW0119_01	WHITE RIVER	PCBS (FISH TISSUE)
WHITE RIVER, WEST FORK	51202010110	DELAWARE	INW011A_01	WHITE RIVER	PCBS (FISH TISSUE)
WHITE RIVER, WEST FORK	51202010111	DELAWARE	INW011B_01	WHITE RIVER	PCBS (FISH TISSUE)
WHITE RIVER, WEST FORK	51202010111	DELAWARE	INW011B_01	WHITE RIVER	IMPAIRED BIOTIC COMMUNITIES

BASIN	HYDROLOGIC UNIT CODE	COUNTY	ASSESSMENT UNIT ID	ASSESSMENT UNIT NAME	CAUSE OF IMPAIRMENT
WHITE RIVER, WEST FORK	51202010201	HENRY	INW0121_01	BUCK CREEK	E. COLI
WHITE RIVER, WEST FORK	51202010202	HENRY	INW0122_01	BELL CREEK	E. COLI
WHITE RIVER, WEST FORK	51202010203	DELAWARE	INW0123_01	NO NAME CREEK	E. COLI
WHITE RIVER, WEST FORK	51202010203	DELAWARE	INW0123_02	BELL CREEK	E. COLI
WHITE RIVER, WEST FORK	51202010203	DELAWARE	INW0123_T1001	WILLIAMS CREEK	E. COLI
WHITE RIVER, WEST FORK	51202010204	DELAWARE	INW0124_01	BUCK CREEK	E. COLI
WHITE RIVER, WEST FORK	51202010204	DELAWARE	INW0124_01	BUCK CREEK	PCBS (FISH TISSUE)
WHITE RIVER, WEST FORK	51202010204	DELAWARE	INW0124_01	BUCK CREEK	IMPAIRED BIOTIC COMMUNITIES
WHITE RIVER, WEST FORK	51202010305	DELAWARE	INW0135_01	WHITE RIVER	PCBS (FISH TISSUE)
WHITE RIVER, WEST FORK	51202010305	DELAWARE	INW0135_01	WHITE RIVER	NUTRIENTS
WHITE RIVER, WEST FORK	51202010305	DELAWARE	INW0135_T1001	YORK PRAIRIE CREEK	E. COLI
WHITE RIVER, WEST FORK	51202010306	DELAWARE	INW0136_01	WHITE RIVER	PCBS (FISH TISSUE)
WHITE RIVER, WEST FORK	51202010306	DELAWARE	INW0136_T1001	SMALL BRANCH	E. COLI
WHITE RIVER, WEST FORK	51202010307	MADISON	INW0137_01	KILLBUCK CREEK	PCBS (FISH TISSUE)
WHITE RIVER, WEST FORK	51202010307	MADISON	INW0137_01	KILLBUCK CREEK	IMPAIRED BIOTIC COMMUNITIES
WHITE RIVER, WEST FORK	51202010307	MADISON	INW0137_02	KILLBUCK CREEK	PCBS (FISH TISSUE)
WHITE RIVER, WEST FORK	51202010308	MADISON	INW0138_01	WHITE RIVER	PCBS (FISH TISSUE)
WHITE RIVER, WEST FORK	51202010308	MADISON	INW0138_01	WHITE RIVER	NUTRIENTS
WHITE RIVER, WEST FORK	51202010310	MADISON	INW013A_01	WHITE RIVER	PCBS (FISH TISSUE)
WHITE RIVER, WEST FORK	51202010310	MADISON	INW013A_02	WHITE RIVER	NUTRIENTS
WHITE RIVER, WEST FORK	51202010310	MADISON	INW013A_02	WHITE RIVER	PCBS (FISH TISSUE)
WHITE RIVER, WEST FORK	51202010405	MADISON	INW0145_01	PIPE CREEK	IMPAIRED BIOTIC COMMUNITIES
WHITE RIVER, WEST FORK	51202010405	MADISON	INW0145_01	PIPE CREEK	PCBS (FISH TISSUE)
WHITE RIVER, WEST FORK	51202010407	MADISON	INW0147_01	PIPE CREEK	PCBS (FISH TISSUE)
WHITE RIVER, WEST FORK	51202010505	HAMILTON	INW0155_T1001	LAMBERSON DITCH	E. COLI
WHITE RIVER, WEST FORK	51202010505	HAMILTON	INW0155_T1001	LAMBERSON DITCH	IMPAIRED BIOTIC COMMUNITIES

BASIN	HYDROLOGIC UNIT CODE	COUNTY	ASSESSMENT UNIT ID	ASSESSMENT UNIT NAME	CAUSE OF IMPAIRMENT
WHITE RIVER, WEST FORK	51202010602	TIPTON	INW0162_01	CICERO CREEK	IMPAIRED BIOTIC COMMUNITIES
WHITE RIVER, WEST FORK	51202010602	TIPTON	INW0162_01	CICERO CREEK	NUTRIENTS
WHITE RIVER, WEST FORK	51202010701	HAMILTON	INW0171_01	WHITE RIVER	PCBS (FISH TISSUE)
WHITE RIVER, WEST FORK	51202010701	HAMILTON	INW0171_02	WHITE RIVER	PCBS (FISH TISSUE)
WHITE RIVER, WEST FORK	51202010704	HAMILTON	INW0174_01	STONY CREEK	PCBS (FISH TISSUE)
WHITE RIVER, WEST FORK	51202010705	HAMILTON	INW0175_01	WHITE RIVER	IMPAIRED BIOTIC COMMUNITIES
WHITE RIVER, WEST FORK	51202010705	HAMILTON	INW0175_01	WHITE RIVER	PCBS (FISH TISSUE)
WHITE RIVER, WEST FORK	51202010705	HAMILTON	INW0175_02	WHITE RIVER	PCBS (FISH TISSUE)
WHITE RIVER, WEST FORK	51202010705	HAMILTON	INW0175_T1002	INGERMAN DITCH	E. COLI
WHITE RIVER, WEST FORK	51202010705	HAMILTON	INW0175_T1003	MALLORY GRANGER DITCH	E. COLI
WHITE RIVER, WEST FORK	51202010801	HENRY	INW0181_01	FALL CREEK	E. COLI
WHITE RIVER, WEST FORK	51202010801	HENRY	INW0181_T1001	HONEY CREEK	E. COLI
WHITE RIVER, WEST FORK	51202010802	MADISON	INW0182_01	SLY FORK	E. COLI
WHITE RIVER, WEST FORK	51202010803	HENRY	INW0183_01	FALL CREEK	E. COLI
WHITE RIVER, WEST FORK	51202010803	HENRY	INW0183_T1001	SUGAR CREEK	E. COLI
WHITE RIVER, WEST FORK	51202010803	HENRY	INW0183_T1002	DEER CREEK	E. COLI
WHITE RIVER, WEST FORK	51202010803	HENRY	INW0183_T1004	MUD CREEK	E. COLI
WHITE RIVER, WEST FORK	51202010803	HENRY	INW0183_T1005	LITTLE CREEK	E. COLI
WHITE RIVER, WEST FORK	51202010804	MADISON	INW0184_01	FALL CREEK	E. COLI
WHITE RIVER, WEST FORK	51202010804	MADISON	INW0184_T1002	PRAIRIE CREEK	E. COLI
WHITE RIVER, WEST FORK	51202010805	MADISON	INW0185_01	LICK CREEK	E. COLI
WHITE RIVER, WEST FORK	51202010805	MADISON	INW0185_T1001	CHADWICK DITCH	E. COLI
WHITE RIVER, WEST FORK	51202010805	MADISON	INW0185_T1002	FORT DITCH	E. COLI
WHITE RIVER, WEST FORK	51202010806	MADISON	INW0186_01	FOSTER BRANCH	E. COLI
WHITE RIVER, WEST FORK	51202010807	MADISON	INW0187_01	LICK CREEK	E. COLI
WHITE RIVER, WEST FORK	51202010808	MADISON	INW0188_01	FALL CREEK	E. COLI

BASIN	HYDROLOGIC UNIT CODE	COUNTY	ASSESSMENT UNIT ID	ASSESSMENT UNIT NAME	CAUSE OF IMPAIRMENT
WHITE RIVER, WEST FORK	51202010808	MADISON	INW0188_02	FALL CREEK	E. COLI
WHITE RIVER, WEST FORK	51202010809	HAMILTON	INW0189_01	FALL CREEK	PCBS (FISH TISSUE)
WHITE RIVER, WEST FORK	51202010902	MARION	INW0192_02	INDIAN CREEK	E. COLI
WHITE RIVER, WEST FORK	51202010902	MARION	INW0192_03	INDIAN CREEK	E. COLI
WHITE RIVER, WEST FORK	51202010902	MARION	INW0192_T1004	INDIAN BRANCH	E. COLI
WHITE RIVER, WEST FORK	51202010904	MARION	INW0194_01	FALL CREEK	PCBS (FISH TISSUE)
WHITE RIVER, WEST FORK	51202010904	MARION	INW0194_02	FALL CREEK	PCBS (FISH TISSUE)
WHITE RIVER, WEST FORK	51202010904	MARION	INW0194_03	FALL CREEK	PCBS (FISH TISSUE)
WHITE RIVER, WEST FORK	51202011001	HAMILTON	INW01A1_01	COOL CREEK	E. COLI
WHITE RIVER, WEST FORK	51202011001	HAMILTON	INW01A1_02	COOL CREEK	E. COLI
WHITE RIVER, WEST FORK	51202011001	HAMILTON	INW01A1_T1001	GRASSY BRANCH	E. COLI
WHITE RIVER, WEST FORK	51202011001	HAMILTON	INW01A1_T1003	COOL CREEK - UNNAMED TRIBUTARY	E. COLI
WHITE RIVER, WEST FORK	51202011002	HAMILTON	INW01A2_01	WHITE RIVER	PCBS (FISH TISSUE)
WHITE RIVER, WEST FORK	51202011003	HAMILTON	INW01A3_01	WHITE RIVER	PCBS (FISH TISSUE)
WHITE RIVER, WEST FORK	51202011003	HAMILTON	INW01A3_T1004	CARMEL CREEK	E. COLI
WHITE RIVER, WEST FORK	51202011003	HAMILTON	INW01A3_T1004	CARMEL CREEK	IMPAIRED BIOTIC COMMUNITIES
WHITE RIVER, WEST FORK	51202011006	MARION	INW01A6_01	WHITE RIVER	PCBS (FISH TISSUE)
WHITE RIVER, WEST FORK	51202011006	MARION	INW01A6_01	WHITE RIVER	NUTRIENTS
WHITE RIVER, WEST FORK	51202011006	MARION	INW01A6_02	WHITE RIVER	PCBS (FISH TISSUE)
WHITE RIVER, WEST FORK	51202011006	MARION	INW01A6_T1002	BROADRIPPLE TRIBUTARY	E. COLI
WHITE RIVER, WEST FORK	51202011006	MARION	INW01A6_T1002	BROADRIPPLE TRIBUTARY	NUTRIENTS
WHITE RIVER, WEST FORK	51202011101	BOONE	INW01B1_01	EAGLE CREEK	E. COLI
WHITE RIVER, WEST FORK	51202011102	BOONE	INW01B2_01	MOUNTS RUN	E. COLI
WHITE RIVER, WEST FORK	51202011103	BOONE	INW01B3_01	EAGLE CREEK	E. COLI
WHITE RIVER, WEST FORK	51202011103	BOONE	INW01B3_01	EAGLE CREEK	IMPAIRED BIOTIC COMMUNITIES
WHITE RIVER, WEST FORK	51202011103	BOONE	INW01B3_T1001	KREAGER DITCH	E. COLI

BASIN	HYDROLOGIC UNIT CODE	COUNTY	ASSESSMENT UNIT ID	ASSESSMENT UNIT NAME	CAUSE OF IMPAIRMENT
WHITE RIVER, WEST FORK	51202011103	BOONE	INW01B3_T1002	FINLEY CREEK	E. COLI
WHITE RIVER, WEST FORK	51202011104	HAMILTON	INW01B4_01	LITTLE EAGLE CREEK	E. COLI
WHITE RIVER, WEST FORK	51202011104	BOONE	INW01B4_02	LITTLE EAGLE CREEK	E. COLI
WHITE RIVER, WEST FORK	51202011104	HAMILTON	INW01B4_T1001	WOODRUFF BRANCH	E. COLI
WHITE RIVER, WEST FORK	51202011105	BOONE	INW01B5_01	EAGLE CREEK	E. COLI
WHITE RIVER, WEST FORK	51202011105	BOONE	INW01B5_T1001	LENOX DITCH	E. COLI
WHITE RIVER, WEST FORK	51202011105	BOONE	INW01B5_T1002	HOLLIDAY CREEK	E. COLI
WHITE RIVER, WEST FORK	51202011105	BOONE	INW01B5_T1003	JACKSON RUN	E. COLI
WHITE RIVER, WEST FORK	51202011106	BOONE	INW01B6_01	FISHBACK CREEK	E. COLI
WHITE RIVER, WEST FORK	51202011106	MARION	INW01B6_02	FISHBACK CREEK	E. COLI
WHITE RIVER, WEST FORK	51202011107	BOONE	INW01B7_01	EAGLE CREEK	E. COLI
WHITE RIVER, WEST FORK	51202011107	MARION	INW01B7_02	EAGLE CREEK	E. COLI
WHITE RIVER, WEST FORK	51202011107	BOONE	INW01B7_T1002	IRISHMAN RUN	E. COLI
WHITE RIVER, WEST FORK	51202011108	HENDRICKS	INW01B8_T1009	SCHOOL BRANCH	E. COLI
WHITE RIVER, WEST FORK	51202011109	MARION	INW01B9_01	LITTLE EAGLE CREEK	E. COLI
WHITE RIVER, WEST FORK	51202011109	MARION	INW01B9_02	LITTLE EAGLE CREEK	E. COLI
WHITE RIVER, WEST FORK	51202011109	MARION	INW01B9_02	LITTLE EAGLE CREEK	IMPAIRED BIOTIC COMMUNITIES
WHITE RIVER, WEST FORK	51202011109	MARION	INW01B9_T1001	GUION CREEK	E. COLI
WHITE RIVER, WEST FORK	51202011109	MARION	INW01B9_T1001	GUION CREEK	IMPAIRED BIOTIC COMMUNITIES
WHITE RIVER, WEST FORK	51202011110	MARION	INW01BA_01	EAGLE CREEK	E. COLI
WHITE RIVER, WEST FORK	51202011110	MARION	INW01BA_01	EAGLE CREEK	PCBS (FISH TISSUE)
WHITE RIVER, WEST FORK	51202011110	MARION	INW01BA_02	EAGLE CREEK	NUTRIENTS
WHITE RIVER, WEST FORK	51202011110	MARION	INW01BA_02	EAGLE CREEK	PCBS (FISH TISSUE)
WHITE RIVER, WEST FORK	51202011110	MARION	INW01BA_02	EAGLE CREEK	E. COLI
WHITE RIVER, WEST FORK	51202011201	MARION	INW01C1_01	WHITE RIVER	PCBS (FISH TISSUE)
WHITE RIVER, WEST FORK	51202011201	MARION	INW01C1_T1001	POGUES RUN	E. COLI

BASIN	HYDROLOGIC UNIT CODE	COUNTY	ASSESSMENT UNIT ID	ASSESSMENT UNIT NAME	CAUSE OF IMPAIRMENT
WHITE RIVER, WEST FORK	51202011201	MARION	INW01C1_T1001	POGUES RUN	IMPAIRED BIOTIC COMMUNITIES
WHITE RIVER, WEST FORK	51202011202	MARION	INW01C2_01	PLEASANT RUN	IMPAIRED BIOTIC COMMUNITIES
WHITE RIVER, WEST FORK	51202011202	MARION	INW01C2_02	PLEASANT RUN	IMPAIRED BIOTIC COMMUNITIES
WHITE RIVER, WEST FORK	51202011202	MARION	INW01C2_T1001	BEAN CREEK	IMPAIRED BIOTIC COMMUNITIES
WHITE RIVER, WEST FORK	51202011202	MARION	INW01C2_T1001	BEAN CREEK	E. COLI
WHITE RIVER, WEST FORK	51202011205	MARION	INW01C4_T1005	DOLLAR HIDE CREEK	E. COLI
WHITE RIVER, WEST FORK	51202011205	MARION	INW01C4_T1005	DOLLAR HIDE CREEK	IMPAIRED BIOTIC COMMUNITIES
WHITE RIVER, WEST FORK	51202011205	MARION	INW01C5_01	WHITE RIVER	PCBS (FISH TISSUE)
WHITE RIVER, WEST FORK	51202011205	MARION	INW01C5_02	WHITE RIVER	IMPAIRED BIOTIC COMMUNITIES
WHITE RIVER, WEST FORK	51202011205	MARION	INW01C5_02	WHITE RIVER	PCBS (FISH TISSUE)
WHITE RIVER, WEST FORK	51202011205	MARION	INW01C5_03	WHITE RIVER	PCBS (FISH TISSUE)
WHITE RIVER, WEST FORK	51202011205	MARION	INW01C5_T1001	HIGHLAND CREEK	PCBS (FISH TISSUE)
WHITE RIVER, WEST FORK	51202011205	MARION	INW01C5_T1003	STATE DITCH	IMPAIRED BIOTIC COMMUNITIES
WHITE RIVER, WEST FORK	51202011205	MARION	INW01C5_T1003	STATE DITCH	E. COLI
WHITE RIVER, WEST FORK	51202011206	MARION	INW01C6_01	PLEASANT RUN CREEK	E. COLI
WHITE RIVER, WEST FORK	51202011206	MARION	INW01C6_01	PLEASANT RUN CREEK	IMPAIRED BIOTIC COMMUNITIES
WHITE RIVER, WEST FORK	51202011206	JOHNSON	INW01C6_02	PLEASANT RUN CREEK	IMPAIRED BIOTIC COMMUNITIES
WHITE RIVER, WEST FORK	51202011206	JOHNSON	INW01C6_T1001	PLEASANT CREEK	IMPAIRED BIOTIC COMMUNITIES
WHITE RIVER, WEST FORK	51202011206	JOHNSON	INW01C6_T1001	PLEASANT CREEK	E. COLI
WHITE RIVER, WEST FORK	51202011206	MARION	INW01C6_T1002	BUFFALO CREEK	IMPAIRED BIOTIC COMMUNITIES
WHITE RIVER, WEST FORK	51202011206	MARION	INW01C6_T1002	BUFFALO CREEK	E. COLI
WHITE RIVER, WEST FORK	51202011301	HENDRICKS	INW01D1_01	WHITELICK CREEK, WEST FORK	E. COLI
WHITE RIVER, WEST FORK	51202011302	HENDRICKS	INW01D2_01	WHITE LICK CREEK	E. COLI
WHITE RIVER, WEST FORK	51202011302	HENDRICKS	INW01D2_02	WHITE LICK CREEK	E. COLI
WHITE RIVER, WEST FORK	51202011302	HENDRICKS	INW01D2_T1001	ETTER DITCH	E. COLI
WHITE RIVER, WEST FORK	51202011302	HENDRICKS	INW01D2_T1002	WILEY THOMPSON DITCH	E. COLI

BASIN	HYDROLOGIC UNIT CODE	COUNTY	ASSESSMENT UNIT ID	ASSESSMENT UNIT NAME	CAUSE OF IMPAIRMENT
WHITE RIVER, WEST FORK	51202011302	HENDRICKS	INW01D2_T1003	BEAMAN DITCH	E. COLI
WHITE RIVER, WEST FORK	51202011303	HENDRICKS	INW01D3_01	WHITE LICK CREEK	E. COLI
WHITE RIVER, WEST FORK	51202011303	HENDRICKS	INW01D3_02	WHITE LICK CREEK	E. COLI
WHITE RIVER, WEST FORK	51202011304	HENDRICKS	INW01D4_01	WHITE LICK CREEK, WEST FORK	E. COLI
WHITE RIVER, WEST FORK	51202011304	HENDRICKS	INW01D4_02	WHITE LICK CREEK, WEST FORK	E. COLI
WHITE RIVER, WEST FORK	51202011304	HENDRICKS	INW01D4_T1001	WHITE LICK CREEK, WEST FORK - UNNAMED TRIBUTARY	E. COLI
WHITE RIVER, WEST FORK	51202011305	HENDRICKS	INW01D5_01	WHITE LICK CREEK	DISSOLVED OXYGEN
WHITE RIVER, WEST FORK	51202011305	HENDRICKS	INW01D5_01	WHITE LICK CREEK	NUTRIENTS
WHITE RIVER, WEST FORK	51202011305	HENDRICKS	INW01D5_02	WHITE LICK CREEK	E. COLI
WHITE RIVER, WEST FORK	51202011305	HENDRICKS	INW01D5_T1001	COSNER BRANCH	E. COLI
WHITE RIVER, WEST FORK	51202011306	HENDRICKS	INW01D6_01	WHITE LICK CREEK	E. COLI
WHITE RIVER, WEST FORK	51202011306	HENDRICKS	INW01D6_02	WHITE LICK CREEK	E. COLI
WHITE RIVER, WEST FORK	51202011306	HENDRICKS	INW01D6_T1001	CLARKS CREEK	E. COLI
WHITE RIVER, WEST FORK	51202011307	HENDRICKS	INW01D7_01	MCCRAKEN CREEK	E. COLI
WHITE RIVER, WEST FORK	51202011307	MORGAN	INW01D7_02	MCCRAKEN CREEK	E. COLI
WHITE RIVER, WEST FORK	51202011307	HENDRICKS	INW01D7_T1001	MCCRAKEN CREEK - UNNAMED TRIBUTARY	E. COLI
WHITE RIVER, WEST FORK	5120201130070	MARION	INW01D7_T1120	MARS DITCH	E. COLI
WHITE RIVER, WEST FORK	5120201130070	MARION	INW01D7_T1120	MARS DITCH	IMPAIRED BIOTIC COMMUNITIES
WHITE RIVER, WEST FORK	51202011308	HENDRICKS	INW01D8_01	WHITE LICK CREEK, EAST FORK	IMPAIRED BIOTIC COMMUNITIES
WHITE RIVER, WEST FORK	51202011308	HENDRICKS	INW01D8_01	WHITE LICK CREEK, EAST FORK	E. COLI
WHITE RIVER, WEST FORK	51202011308	MARION	INW01D8_02	WHITE LICK CREEK, EAST FORK	IMPAIRED BIOTIC COMMUNITIES
WHITE RIVER, WEST FORK	51202011308	MARION	INW01D8_02	WHITE LICK CREEK, EAST FORK	E. COLI
WHITE RIVER, WEST FORK	51202011308	MARION	INW01D8_02A	WHITE LICK CREEK, EAST FORK - UNNAMED TRIBUTARY	E. COLI
WHITE RIVER, WEST FORK	51202011308	HENDRICKS	INW01D8_T1001	COX DITCH	E. COLI
WHITE RIVER, WEST FORK	51202011308	HENDRICKS	INW01D8_T1002	AVON CREEK	E. COLI
WHITE RIVER, WEST FORK	51202011308	HENDRICKS	INW01D8_T1003	SALEM CREEK	E. COLI

BASIN	HYDROLOGIC UNIT CODE	COUNTY	ASSESSMENT UNIT ID	ASSESSMENT UNIT NAME	CAUSE OF IMPAIRMENT
WHITE RIVER, WEST FORK	51202011309	HENDRICKS	INW01D9_01	WHITE LICK CREEK, EAST FORK	E. COLI
WHITE RIVER, WEST FORK	51202011309	MARION	INW01D9_01	WHITE LICK CREEK, EAST FORK	IMPAIRED BIOTIC COMMUNITIES
WHITE RIVER, WEST FORK	51202011309	HENDRICKS	INW01D9_02	WHITE LICK CREEK, EAST FORK	E. COLI
WHITE RIVER, WEST FORK	51202011309	MORGAN	INW01D9_T1002	SILON CREEK	E. COLI
WHITE RIVER, WEST FORK	51202011310	MORGAN	INW01DA_01	WHITE LICK CREEK	E. COLI
WHITE RIVER, WEST FORK	51202011310	MORGAN	INW01DA_02	WHITE LICK CREEK	E. COLI
WHITE RIVER, WEST FORK	51202011310	MORGAN	INW01DA_03	WHITE LICK CREEK	PCBS (FISH TISSUE)
WHITE RIVER, WEST FORK	51202011310	MORGAN	INW01DA_03	WHITE LICK CREEK	E. COLI
WHITE RIVER, WEST FORK	51202011310	MORGAN	INW01DA_03	WHITE LICK CREEK	NUTRIENTS
WHITE RIVER, WEST FORK	51202011310	MORGAN	INW01DA_T1005	MONICAL BRANCH	E. COLI
WHITE RIVER, WEST FORK	51202011310	MORGAN	INW01DA_T1005	MONICAL BRANCH	PCBS (FISH TISSUE)
WHITE RIVER, WEST FORK	51202011402	JOHNSON	INW01E2_01	WHITE RIVER	FREE CYANIDE
WHITE RIVER, WEST FORK	51202011402	JOHNSON	INW01E2_01	WHITE RIVER	PCBS (FISH TISSUE)
WHITE RIVER, WEST FORK	51202011402	MORGAN	INW01E2_02	WHITE RIVER	PCBS (FISH TISSUE)
WHITE RIVER, WEST FORK	51202011402	MORGAN	INW01E2_02	WHITE RIVER	NUTRIENTS
WHITE RIVER, WEST FORK	51202011402	MORGAN	INW01E2_02	WHITE RIVER	FREE CYANIDE
WHITE RIVER, WEST FORK	51202011403	JOHNSON	INW01E3_01	CROOKED CREEK	E. COLI
WHITE RIVER, WEST FORK	51202011403	MORGAN	INW01E3_02	CROOKED CREEK	E. COLI
WHITE RIVER, WEST FORK	51202011404	MORGAN	INW01E4_02	STOTTS PRONG, SOUTH FORK	E. COLI
WHITE RIVER, WEST FORK	51202011405	MORGAN	INW01E5_01	STOTTS CREEK	E. COLI
WHITE RIVER, WEST FORK	51202011405	MORGAN	INW01E5_T1004	STOTTS CREEK, NORTH PRONG	E. COLI
WHITE RIVER, WEST FORK	51202011407	MORGAN	INW01E7_02	WHITE RIVER	PCBS (FISH TISSUE)
WHITE RIVER, WEST FORK	51202011407	MORGAN	INW01E7_03	WHITE RIVER	PCBS (FISH TISSUE)
WHITE RIVER, WEST FORK	51202011503	MORGAN	INW01F3_01	WHITE RIVER	TOTAL MERCURY (WATER)
WHITE RIVER, WEST FORK	51202011503	MORGAN	INW01F3_01	WHITE RIVER	PCBS (FISH TISSUE)
WHITE RIVER, WEST FORK	51202011503	MORGAN	INW01F3_02	WHITE RIVER	NUTRIENTS

BASIN	HYDROLOGIC UNIT CODE	COUNTY	ASSESSMENT UNIT ID	ASSESSMENT UNIT NAME	CAUSE OF IMPAIRMENT
WHITE RIVER, WEST FORK	51202011503	MORGAN	INW01F3_02	WHITE RIVER	PCBS (FISH TISSUE)
WHITE RIVER, WEST FORK	51202011503	MORGAN	INW01F3_03	WHITE RIVER	PCBS (FISH TISSUE)
WHITE RIVER, WEST FORK	51202011702	MORGAN	INW01H2_01	WHITE RIVER	PCBS (FISH TISSUE)
WHITE RIVER, WEST FORK	51202011703	MORGAN	INW01H3_01	WHITE RIVER	PCBS (FISH TISSUE)
WHITE RIVER, WEST FORK	51202011704	MONROE	INW01H4_01	WHITE RIVER	PCBS (FISH TISSUE)
WHITE RIVER, WEST FORK	5120201080110	HAMILTON	INW01P1036_00	MORSE RESERVOIR	PCBS (FISH TISSUE)
WHITE RIVER, WEST FORK	5120201080110	HAMILTON	INW01P1036_00	MORSE RESERVOIR	ALGAE
WHITE RIVER, WEST FORK	5120201080110	HAMILTON	INW01P1036_00	MORSE RESERVOIR	TASTE AND ODOR
WHITE RIVER, WEST FORK	5120201100150	HAMILTON	INW01P1048_00	GEIST RESERVOIR	PCBS (FISH TISSUE)
WHITE RIVER, WEST FORK	5120201100150	HAMILTON	INW01P1048_00	GEIST RESERVOIR	TASTE AND ODOR
WHITE RIVER, WEST FORK	5120201100150	HAMILTON	INW01P1048_00	GEIST RESERVOIR	ALGAE
WHITE RIVER, WEST FORK	5120201120100	MARION	INW01P1069_00	EAGLE CREEK RESERVOIR	ALGAE
WHITE RIVER, WEST FORK	5120201120100	MARION	INW01P1069_00	EAGLE CREEK RESERVOIR	PCBS (FISH TISSUE)
WHITE RIVER, WEST FORK	5120201120100	MARION	INW01P1069_00	EAGLE CREEK RESERVOIR	TASTE AND ODOR
WHITE RIVER, WEST FORK	51202020101	BROWN	INW0211_T1002	BEANBLOSSOM CREEK	E. COLI
WHITE RIVER, WEST FORK	51202020101	BROWN	INW0211_T1004	HOPPERS BRANCH	E. COLI
WHITE RIVER, WEST FORK	51202020106	MONROE	INW0216_01	BEANBLOSSOM CREEK	PCBS (FISH TISSUE)
WHITE RIVER, WEST FORK	51202020107	MONROE	INW0217_01	BEANBLOSSOM CREEK	DISSOLVED OXYGEN
WHITE RIVER, WEST FORK	51202020107	MONROE	INW0217_01	BEANBLOSSOM CREEK	PCBS (FISH TISSUE)
WHITE RIVER, WEST FORK	51202020107	MONROE	INW0217_01	BEANBLOSSOM CREEK	IMPAIRED BIOTIC COMMUNITIES
WHITE RIVER, WEST FORK	5120202010070	MONROE	INW0217_T1015	SOUTH FORK GRIFFY CREEK	IMPAIRED BIOTIC COMMUNITIES
WHITE RIVER, WEST FORK	51202020108	MONROE	INW0218_01	BEANBLOSSOM CREEK	PCBS (FISH TISSUE)
WHITE RIVER, WEST FORK	51202020202	OWEN	INW0222_01	WHITE RIVER	NUTRIENTS
WHITE RIVER, WEST FORK	51202020202	OWEN	INW0222_01	WHITE RIVER	PCBS (FISH TISSUE)
WHITE RIVER, WEST FORK	51202020202	OWEN	INW0222_01	WHITE RIVER	TOTAL MERCURY (FISH TISSUE)
WHITE RIVER, WEST FORK	51202020202	OWEN	INW0222_01	WHITE RIVER	IMPAIRED BIOTIC COMMUNITIES

BASIN	HYDROLOGIC UNIT CODE	COUNTY	ASSESSMENT UNIT ID	ASSESSMENT UNIT NAME	CAUSE OF IMPAIRMENT
WHITE RIVER, WEST FORK	5120202020030	OWEN	INW0223_M1010	WHITE RIVER	PCBS (FISH TISSUE)
WHITE RIVER, WEST FORK	5120202020030	OWEN	INW0223_M1010	WHITE RIVER	TOTAL MERCURY (FISH TISSUE)
WHITE RIVER, WEST FORK	51202020203	OWEN	INW0223_T1003	MCCORMICKS CREEK	IMPAIRED BIOTIC COMMUNITIES
WHITE RIVER, WEST FORK	51202020203	OWEN	INW0223_T1003	MCCORMICKS CREEK	DISSOLVED OXYGEN
WHITE RIVER, WEST FORK	51202020205	OWEN	INW0225_01	WHITE RIVER	NUTRIENTS
WHITE RIVER, WEST FORK	51202020205	OWEN	INW0225_01	WHITE RIVER	PCBS (FISH TISSUE)
WHITE RIVER, WEST FORK	51202020205	OWEN	INW0225_01	WHITE RIVER	TOTAL MERCURY (FISH TISSUE)
WHITE RIVER, WEST FORK	51202020209	OWEN	INW0229_02	FISH CREEK	IMPAIRED BIOTIC COMMUNITIES
WHITE RIVER, WEST FORK	51202020210	OWEN	INW022A_01	WHITE RIVER	PCBS (FISH TISSUE)
WHITE RIVER, WEST FORK	51202020210	OWEN	INW022A_01	WHITE RIVER	TOTAL MERCURY (FISH TISSUE)
WHITE RIVER, WEST FORK	5120202020100	OWEN	INW022A_T1060	UNNAMED BRANCH EAST FORK FISH CREEK	IMPAIRED BIOTIC COMMUNITIES
WHITE RIVER, WEST FORK	51202020211	GREENE	INW022B_01	WHITE RIVER	PCBS (FISH TISSUE)
WHITE RIVER, WEST FORK	5120202020150	GREENE	INW022F_M1061	WHITE RIVER	PCBS (FISH TISSUE)
WHITE RIVER, WEST FORK	51202020301	MONROE	INW0231_01	RICHLAND CREEK	DISSOLVED OXYGEN
WHITE RIVER, WEST FORK	51202020301	MONROE	INW0231_01	RICHLAND CREEK	NUTRIENTS
WHITE RIVER, WEST FORK	51202020301	MONROE	INW0231_01	RICHLAND CREEK	PCBS (FISH TISSUE)
WHITE RIVER, WEST FORK	51202020301	GREENE	INW0231_02	RICHLAND CREEK	PCBS (FISH TISSUE)
WHITE RIVER, WEST FORK	51202020301	MONROE	INW0231_T1001	RICHLAND CREEK - UNNAMED TRIBUTARY	E. COLI
WHITE RIVER, WEST FORK	51202020301	MONROE	INW0231_T1001	RICHLAND CREEK - UNNAMED TRIBUTARY	IMPAIRED BIOTIC COMMUNITIES
WHITE RIVER, WEST FORK	51202020301	MONROE	INW0231_T1002	LITTLE RICHLAND CREEK	DISSOLVED OXYGEN
WHITE RIVER, WEST FORK	51202020302	GREENE	INW0232_T1001	RICHLAND CREEK - UNNAMED TRIBUTARY	E. COLI
WHITE RIVER, WEST FORK	51202020302	GREENE	INW0232_T1002	BLAKEMAN HOLLOW	DISSOLVED OXYGEN
WHITE RIVER, WEST FORK	51202020302	GREENE	INW0232_T1002	BLAKEMAN HOLLOW	E. COLI
WHITE RIVER, WEST FORK	51202020303	GREENE	INW0233_01	BRIDGE CREEK	E. COLI
WHITE RIVER, WEST FORK	51202020303	GREENE	INW0233_01	BRIDGE CREEK	IMPAIRED BIOTIC COMMUNITIES
WHITE RIVER, WEST FORK	51202020303	GREENE	INW0233_01	BRIDGE CREEK	DISSOLVED OXYGEN

BASIN	HYDROLOGIC UNIT CODE	COUNTY	ASSESSMENT UNIT ID	ASSESSMENT UNIT NAME	CAUSE OF IMPAIRMENT
WHITE RIVER, WEST FORK	51202020305	GREENE	INW0235_T1002	CAMP CREEK	E. COLI
WHITE RIVER, WEST FORK	51202020305	GREENE	INW0235_T1003	RICHLAND CREEK - UNNAMED TRIBUTARY	E. COLI
WHITE RIVER, WEST FORK	51202020306	GREENE	INW0236_T1001	CLIFTY BRANCH	E. COLI
WHITE RIVER, WEST FORK	51202020306	GREENE	INW0236_T1001	CLIFTY BRANCH	IMPAIRED BIOTIC COMMUNITIES
WHITE RIVER, WEST FORK	51202020306	GREENE	INW0236_T1002	CLIFTY BRANCH	NUTRIENTS
WHITE RIVER, WEST FORK	51202020306	GREENE	INW0236_T1002	CLIFTY BRANCH	DISSOLVED OXYGEN
WHITE RIVER, WEST FORK	51202020306	GREENE	INW0236_T1002	CLIFTY BRANCH	E. COLI
WHITE RIVER, WEST FORK	51202020306	GREENE	INW0236_T1003	STALCUP BRANCH	E. COLI
WHITE RIVER, WEST FORK	51202020307	GREENE	INW0237_01	PLUMMER CREEK	IMPAIRED BIOTIC COMMUNITIES
WHITE RIVER, WEST FORK	51202020307	GREENE	INW0237_02	PLUMMER CREEK	DISSOLVED OXYGEN
WHITE RIVER, WEST FORK	51202020307	GREENE	INW0237_02	PLUMMER CREEK	IMPAIRED BIOTIC COMMUNITIES
WHITE RIVER, WEST FORK	51202020307	GREENE	INW0237_T1003	BLACK ANKLE CREEK - UNNAMED TRIBUTARY	IMPAIRED BIOTIC COMMUNITIES
WHITE RIVER, WEST FORK	51202020308	GREENE	INW0238_T1004	WILDCAT BRANCH	IMPAIRED BIOTIC COMMUNITIES
WHITE RIVER, WEST FORK	51202020308	GREENE	INW0238_T1006	ORE BRANCH	IMPAIRED BIOTIC COMMUNITIES
WHITE RIVER, WEST FORK	51202020309	GREENE	INW0239_T1001	FLYBOW BRANCH	IMPAIRED BIOTIC COMMUNITIES
WHITE RIVER, WEST FORK	5120202040010	GREENE	INW0241_T1164	LITTLE RICHLAND CREEK	IMPAIRED BIOTIC COMMUNITIES
WHITE RIVER, WEST FORK	51202020402	GREENE	INW0242_01	LATTAS CREEK	E. COLI
WHITE RIVER, WEST FORK	51202020402	GREENE	INW0242_T1001	MILLER CREEK	IMPAIRED BIOTIC COMMUNITIES
WHITE RIVER, WEST FORK	51202020402	GREENE	INW0242_T1001	MILLER CREEK	E. COLI
WHITE RIVER, WEST FORK	51202020404	GREENE	INW0244_01	WHITE RIVER	NUTRIENTS
WHITE RIVER, WEST FORK	51202020404	GREENE	INW0244_01	WHITE RIVER	PCBS (FISH TISSUE)
WHITE RIVER, WEST FORK	51202020504	GREENE	INW0254_01	WHITE RIVER	PCBS (FISH TISSUE)
WHITE RIVER, WEST FORK	5120202050040	GREENE	INW0254_M1029	WHITE RIVER-NEWBERRY TRIBS	PCBS (FISH TISSUE)
WHITE RIVER, WEST FORK	51202020505	GREENE	INW0255_01	FOURMILE CREEK	IMPAIRED BIOTIC COMMUNITIES
WHITE RIVER, WEST FORK	51202020505	GREENE	INW0255_01	FOURMILE CREEK	E. COLI
WHITE RIVER, WEST FORK	51202020505	GREENE	INW0255_T1001	HALL BRANCH	E. COLI

BASIN	HYDROLOGIC UNIT CODE	COUNTY	ASSESSMENT UNIT ID	ASSESSMENT UNIT NAME	CAUSE OF IMPAIRMENT
WHITE RIVER, WEST FORK	51202020505	GREENE	INW0255_T1001	HALL BRANCH	IMPAIRED BIOTIC COMMUNITIES
WHITE RIVER, WEST FORK	51202020505	GREENE	INW0255_T1002	TIMMONS DITCH	E. COLI
WHITE RIVER, WEST FORK	51202020505	GREENE	INW0255_T1002	TIMMONS DITCH	IMPAIRED BIOTIC COMMUNITIES
WHITE RIVER, WEST FORK	51202020506	GREENE	INW0256_01	WHITE RIVER	PCBS (FISH TISSUE)
WHITE RIVER, WEST FORK	51202020506	GREENE	INW0256_01	WHITE RIVER	E. COLI
WHITE RIVER, WEST FORK	51202020506	GREENE	INW0256_01	WHITE RIVER	IMPAIRED BIOTIC COMMUNITIES
WHITE RIVER, WEST FORK	51202020508	DAVIESS	INW0258_01	WHITE RIVER	PCBS (FISH TISSUE)
WHITE RIVER, WEST FORK	5120202050080	GREENE	INW0258_M1030	WHITE RIVER, WEST FORK	PCBS (FISH TISSUE)
WHITE RIVER, WEST FORK	51202020602	GREENE	INW0262_01	BUCK CREEK	E. COLI
WHITE RIVER, WEST FORK	51202020603	GREENE	INW0263_01	BLACK CREEK	IMPAIRED BIOTIC COMMUNITIES
WHITE RIVER, WEST FORK	51202020603	SULLIVAN	INW0263_02	SPENCER CREEK	IMPAIRED BIOTIC COMMUNITIES
WHITE RIVER, WEST FORK	51202020604	GREENE	INW0264_01	BLACK CREEK	E. COLI
WHITE RIVER, WEST FORK	51202020605	KNOX	INW0265_01	BLACK CREEK	E. COLI
WHITE RIVER, WEST FORK	51202020605	KNOX	INW0265_T1001	SINGER DITCH	E. COLI
WHITE RIVER, WEST FORK	51202020605	KNOX	INW0265_T1002	HILL DITCH	E. COLI
WHITE RIVER, WEST FORK	51202020701	DAVIESS	INW0271_02	FLAT CREEK	NUTRIENTS
WHITE RIVER, WEST FORK	51202020701	DAVIESS	INW0271_02	FLAT CREEK	DISSOLVED OXYGEN
WHITE RIVER, WEST FORK	51202020701	DAVIESS	INW0271_T1003	FLAT CREEK	DISSOLVED OXYGEN
WHITE RIVER, WEST FORK	51202020701	DAVIESS	INW0271_T1003	FLAT CREEK	NUTRIENTS
WHITE RIVER, WEST FORK	51202020706	DAVIESS	INW0276_01	PRAIRIE CREEK, NORTH FORK	IMPAIRED BIOTIC COMMUNITIES
WHITE RIVER, WEST FORK	51202020706	DAVIESS	INW0276_02	PRAIRIE CREEK, NORTH FORK	IMPAIRED BIOTIC COMMUNITIES
WHITE RIVER, WEST FORK	51202020706	DAVIESS	INW0276_T1001	PRAIRIE CREEK, NORTH FORK - UNNAMED TRIBUTARY	NUTRIENTS
WHITE RIVER, WEST FORK	51202020706	DAVIESS	INW0276_T1001	PRAIRIE CREEK, NORTH FORK - UNNAMED TRIBUTARY	РН
WHITE RIVER, WEST FORK	51202020706	DAVIESS	INW0276_T1002	PRAIRIE CREEK, NORTH FORK - UNNAMED TRIBUTARY	E. COLI
WHITE RIVER, WEST FORK	51202020706	DAVIESS	INW0276_T1003	PRAIRIE CREEK, NORTH FORK - UNNAMED TRIBUTARY	E. COLI
WHITE RIVER, WEST FORK	51202020707	DAVIESS	INW0277_01	PRAIRIE CREEK	IMPAIRED BIOTIC COMMUNITIES

BASIN	HYDROLOGIC UNIT CODE	COUNTY	ASSESSMENT UNIT ID	ASSESSMENT UNIT NAME	CAUSE OF IMPAIRMENT
WHITE RIVER, WEST FORK	51202020803	KNOX	INW0283_01	WHITE RIVER	E. COLI
WHITE RIVER, WEST FORK	51202020803	KNOX	INW0283_01	WHITE RIVER	IMPAIRED BIOTIC COMMUNITIES
WHITE RIVER, WEST FORK	51202020803	KNOX	INW0283_01	WHITE RIVER	PCBS (FISH TISSUE)
WHITE RIVER, WEST FORK	51202020803	KNOX	INW0283_02	WHITE RIVER	E. COLI
WHITE RIVER, WEST FORK	51202020803	KNOX	INW0283_02	WHITE RIVER	PCBS (FISH TISSUE)
WHITE RIVER, WEST FORK	51202020804	KNOX	INW0284_01	WHITE RIVER	E. COLI
WHITE RIVER, WEST FORK	51202020804	KNOX	INW0284_01	WHITE RIVER	IMPAIRED BIOTIC COMMUNITIES
WHITE RIVER, WEST FORK	51202020804	KNOX	INW0284_01	WHITE RIVER	PCBS (FISH TISSUE)
WHITE RIVER, WEST FORK	51202020901	DAVIESS	INW0291_01	VEALE CREEK	E. COLI
WHITE RIVER, WEST FORK	51202020902	DAVIESS	INW0292_01	VEALE CREEK	E. COLI
WHITE RIVER, WEST FORK	51202020903	DAVIESS	INW0293_01	WHITE RIVER	IMPAIRED BIOTIC COMMUNITIES
WHITE RIVER, WEST FORK	51202020903	DAVIESS	INW0293_01	WHITE RIVER	PCBS (FISH TISSUE)
WHITE RIVER, WEST FORK	51202020903	DAVIESS	INW0293_T1001	HAWKINS CREEK	IMPAIRED BIOTIC COMMUNITIES
WHITE RIVER, WEST FORK	51202020905	KNOX	INW0295_T1001	KESSINGER DITCH - UNNAMED TRIBUTARY	PH
WHITE RIVER, WEST FORK	51202020905	KNOX	INW0295_T1001	KESSINGER DITCH - UNNAMED TRIBUTARY	DISSOLVED OXYGEN
WHITE RIVER, WEST FORK	51202020907	KNOX	INW0297_01	WHITE RIVER	IMPAIRED BIOTIC COMMUNITIES
WHITE RIVER, WEST FORK	51202020907	KNOX	INW0297_01	WHITE RIVER	PCBS (FISH TISSUE)
WHITE RIVER, WEST FORK	51202020907	DAVIESS	INW0297_02	WHITE RIVER	IMPAIRED BIOTIC COMMUNITIES
WHITE RIVER, WEST FORK	51202020907	DAVIESS	INW0297_02	WHITE RIVER	PCBS (FISH TISSUE)
WHITE RIVER, WEST FORK	51202021001	PIKE	INW02A1_01	WHITE RIVER	IMPAIRED BIOTIC COMMUNITIES
WHITE RIVER, WEST FORK	51202021001	PIKE	INW02A1_01	WHITE RIVER	E. COLI
WHITE RIVER, WEST FORK	51202021001	PIKE	INW02A1_01	WHITE RIVER	PCBS (FISH TISSUE)
WHITE RIVER, WEST FORK	51202021003	KNOX	INW02A3_01	WHITE RIVER	PCBS (FISH TISSUE)
WHITE RIVER, WEST FORK	51202021003	KNOX	INW02A3_01	WHITE RIVER	IMPAIRED BIOTIC COMMUNITIES
WHITE RIVER, WEST FORK	51202021003	KNOX	INW02A3_01	WHITE RIVER	E. COLI
WHITE RIVER, WEST FORK	51202021004	PIKE	INW02A4_01	HARBIN CREEK	E. COLI

BASIN	HYDROLOGIC UNIT CODE	COUNTY	ASSESSMENT UNIT ID	ASSESSMENT UNIT NAME	CAUSE OF IMPAIRMENT
WHITE RIVER, WEST FORK	51202021004	PIKE	INW02A4_02	CONGER CREEK	E. COLI
WHITE RIVER, WEST FORK	51202021004	PIKE	INW02A4_T1002	CONGER CREEK	E. COLI
WHITE RIVER, WEST FORK	51202021004	PIKE	INW02A4_T1003	HARBIN CREEK - UNNAMED TRIBUTARY	E. COLI
WHITE RIVER, WEST FORK	51202021006	GIBSON	INW02A6_02	WHITE RIVER	PCBS (FISH TISSUE)
WHITE RIVER, WEST FORK	51202021006	GIBSON	INW02A6_02	WHITE RIVER	E. COLI
WHITE RIVER, WEST FORK	51202021006	KNOX	INW02A6_03	WHITE RIVER	E. COLI
WHITE RIVER, WEST FORK	51202021006	KNOX	INW02A6_03	WHITE RIVER	PCBS (FISH TISSUE)
WHITE RIVER, WEST FORK	51202021007	KNOX	INW02A7_01	WHITE RIVER	IMPAIRED BIOTIC COMMUNITIES
WHITE RIVER, WEST FORK	51202021007	KNOX	INW02A7_01	WHITE RIVER	NUTRIENTS
WHITE RIVER, WEST FORK	51202021007	KNOX	INW02A7_01	WHITE RIVER	PCBS (FISH TISSUE)
WHITE RIVER, WEST FORK	5120202080010	DAVIESS	INW02P1045_00	PRAIRIE CREEK RESERVOIR NO. A-4-1 (FISHER DAM)	E. COLI
WHITE RIVER, WEST FORK	5120202010070	MONROE	INW02P1079_00	GRIFFY RESERVOIR	TOTAL MERCURY (FISH TISSUE)
WHITE RIVER, WEST FORK	51202030101	BOONE	INW0311_01	EDLIN DITCH	E. COLI
WHITE RIVER, WEST FORK	51202030101	BOONE	INW0311_T1002	GRASSY BRANCH	E. COLI
WHITE RIVER, WEST FORK	51202030102	HENDRICKS	INW0312_01	BIG WALNUT CREEK, EAST FORK	E. COLI
WHITE RIVER, WEST FORK	51202030104	HENDRICKS	INW0314_01	BIG WALNUT CREEK	E. COLI
WHITE RIVER, WEST FORK	51202030104	BOONE	INW0314_T1001	CUNNINGHAM DITCH	E. COLI
WHITE RIVER, WEST FORK	51202030201	PUTNAM	INW0321_01	OWL CREEK	E. COLI
WHITE RIVER, WEST FORK	51202030201	PUTNAM	INW0321_02	OWL CREEK	E. COLI
WHITE RIVER, WEST FORK	51202030201	PUTNAM	INW0321_T1003	OWL CREEK - UNNAMED TRIBUTARY	E. COLI
WHITE RIVER, WEST FORK	51202030201	PUTNAM	INW0321_T1005	OWL CREEK - UNNAMED TRIBUTARY	E. COLI
WHITE RIVER, WEST FORK	51202030201	PUTNAM	INW0321_T1007	OWL CREEK - UNNAMED TRIBUTARY	E. COLI
WHITE RIVER, WEST FORK	51202030202	PUTNAM	INW0322_01	LITTLE WALNUT CREEK	E. COLI
WHITE RIVER, WEST FORK	51202030202	PUTNAM	INW0322_02	LITTLE WALNUT CREEK	E. COLI
WHITE RIVER, WEST FORK	51202030202	PUTNAM	INW0322_03	JONES CREEK	E. COLI
WHITE RIVER, WEST FORK	51202030202	PUTNAM	INW0322_03	JONES CREEK	IMPAIRED BIOTIC COMMUNITIES

BASIN	HYDROLOGIC UNIT CODE	COUNTY	ASSESSMENT UNIT ID	ASSESSMENT UNIT NAME	CAUSE OF IMPAIRMENT
WHITE RIVER, WEST FORK	51202030202	PUTNAM	INW0322_04	JONES CREEK	E. COLI
WHITE RIVER, WEST FORK	51202030202	PUTNAM	INW0322_05	FALLS BRANCH	E. COLI
WHITE RIVER, WEST FORK	51202030202	PUTNAM	INW0322_T1003	LITTLE WALNUT CREEK - UNNAMED TRIBUTARY	E. COLI
WHITE RIVER, WEST FORK	51202030203	PUTNAM	INW0323_01	LITTLE WALNUT CREEK	E. COLI
WHITE RIVER, WEST FORK	51202030203	PUTNAM	INW0323_02	LONG BRANCH	E. COLI
WHITE RIVER, WEST FORK	51202030203	PUTNAM	INW0323_T1004	LEATHERMAN CREEK	E. COLI
WHITE RIVER, WEST FORK	51202030203	PUTNAM	INW0323_T1009	LONG BRANCH - UNNAMED TRIBUTARY	E. COLI
WHITE RIVER, WEST FORK	51202030301	PUTNAM	INW0331_02	LITTLE DEER CREEK	IMPAIRED BIOTIC COMMUNITIES
WHITE RIVER, WEST FORK	51202030303	PUTNAM	INW0333_01	DEER CREEK	E. COLI
WHITE RIVER, WEST FORK	51202030303	PUTNAM	INW0333_02	DEER CREEK	E. COLI
WHITE RIVER, WEST FORK	51202030303	PUTNAM	INW0333_T1001	MOSQUITO CREEK	E. COLI
WHITE RIVER, WEST FORK	51202030303	PUTNAM	INW0333_T1003	ROCKY CREEK	E. COLI
WHITE RIVER, WEST FORK	51202030303	PUTNAM	INW0333_T1004	DEWEESE CREEK - UNNAMED TRIBUTARY	E. COLI
WHITE RIVER, WEST FORK	51202030303	PUTNAM	INW0333_T1006	LEATHERWOOD CREEK	E. COLI
WHITE RIVER, WEST FORK	51202030401	PUTNAM	INW0341_01	BIG WALNUT CREEK	E. COLI
WHITE RIVER, WEST FORK	51202030401	HENDRICKS	INW0341_T1007	BIG WALNUT CREEK - UNNAMED TRIBUTARY	E. COLI
WHITE RIVER, WEST FORK	51202030402	PUTNAM	INW0342_01	CLEAR CREEK	E. COLI
WHITE RIVER, WEST FORK	51202030402	PUTNAM	INW0342_02	CLEAR CREEK	E. COLI
WHITE RIVER, WEST FORK	51202030402	PUTNAM	INW0342_T1001	CLEAR CREEK	E. COLI
WHITE RIVER, WEST FORK	51202030402	PUTNAM	INW0342_T1003	CLEAR CREEK - UNNAMED TRIBUTARY	E. COLI
WHITE RIVER, WEST FORK	51202030402	PUTNAM	INW0342_T1004	MILLER CREEK	E. COLI
WHITE RIVER, WEST FORK	51202030403	PUTNAM	INW0343_01	BIG WALNUT CREEK	E. COLI
WHITE RIVER, WEST FORK	51202030403	PUTNAM	INW0343_T1001	PLUM CREEK	E. COLI
WHITE RIVER, WEST FORK	51202030403	PUTNAM	INW0343_T1002	BLEDSOE BRANCH	E. COLI
WHITE RIVER, WEST FORK	51202030404	PUTNAM	INW0344_01	BIG WALNUT CREEK	E. COLI
WHITE RIVER, WEST FORK	51202030405	PUTNAM	INW0345_01	BIG WALNUT CREEK	E. COLI

BASIN	HYDROLOGIC UNIT CODE	COUNTY	ASSESSMENT UNIT ID	ASSESSMENT UNIT NAME	CAUSE OF IMPAIRMENT
WHITE RIVER, WEST FORK	51202030405	PUTNAM	INW0345_01	BIG WALNUT CREEK	TOTAL MERCURY (FISH TISSUE)
WHITE RIVER, WEST FORK	51202030405	PUTNAM	INW0345_02	BIG WALNUT CREEK	E. COLI
WHITE RIVER, WEST FORK	51202030405	PUTNAM	INW0345_02	BIG WALNUT CREEK	NUTRIENTS
WHITE RIVER, WEST FORK	51202030405	PUTNAM	INW0345_02	BIG WALNUT CREEK	TOTAL MERCURY (FISH TISSUE)
WHITE RIVER, WEST FORK	51202030405	PUTNAM	INW0345_T1002	MAIDEN RUN	IMPAIRED BIOTIC COMMUNITIES
WHITE RIVER, WEST FORK	51202030405	PUTNAM	INW0345_T1003	JOHNSON BRANCH	E. COLI
WHITE RIVER, WEST FORK	51202030503	HENDRICKS	INW0353_01A	MILL CREEK - UNNAMED TRIBUTARY	E. COLI
WHITE RIVER, WEST FORK	51202030508	PUTNAM	INW0358_01	MILL CREEK	E. COLI
WHITE RIVER, WEST FORK	51202030508	PUTNAM	INW0358_T1001	BELLE UNION BRANCH	E. COLI
WHITE RIVER, WEST FORK	51202030508	PUTNAM	INW0358_T1002	COTTON BRANCH - UNNAMED TRIBUTARY	E. COLI
WHITE RIVER, WEST FORK	51202030509	PUTNAM	INW0359_01	MILL CREEK	E. COLI
WHITE RIVER, WEST FORK	51202030509	PUTNAM	INW0359_T1001	VERMILLION BRANCH	E. COLI
WHITE RIVER, WEST FORK	51202030509	PUTNAM	INW0359_T1003	HIGGINS BRANCH	E. COLI
WHITE RIVER, WEST FORK	51202030509	PUTNAM	INW0359_T1004	HIGGINS BRANCH	E. COLI
WHITE RIVER, WEST FORK	51202030510	PUTNAM	INW035A_01	MILL CREEK	E. COLI
WHITE RIVER, WEST FORK	51202030510	OWEN	INW035A_T1005	MILL CREEK - UNNAMED TRIBUTARY	E. COLI
WHITE RIVER, WEST FORK	51202030512	PUTNAM	INW035C_03	MILL CREEK	E. COLI
WHITE RIVER, WEST FORK	51202030601	CLAY	INW0361_01	BIRCH CREEK	NUTRIENTS
WHITE RIVER, WEST FORK	51202030601	CLAY	INW0361_01	BIRCH CREEK	IMPAIRED BIOTIC COMMUNITIES
WHITE RIVER, WEST FORK	51202030601	CLAY	INW0361_01	BIRCH CREEK	DISSOLVED OXYGEN
WHITE RIVER, WEST FORK	51202030601	CLAY	INW0361_T1001	LITTLE BIRCH CREEK	NUTRIENTS
WHITE RIVER, WEST FORK	51202030601	CLAY	INW0361_T1001	LITTLE BIRCH CREEK	DISSOLVED OXYGEN
WHITE RIVER, WEST FORK	51202030601	CLAY	INW0361_T1001	LITTLE BIRCH CREEK	IMPAIRED BIOTIC COMMUNITIES
WHITE RIVER, WEST FORK	51202030701	CLAY	INW0371_01	CROYS CREEK	E. COLI
WHITE RIVER, WEST FORK	51202030701	CLAY	INW0371_T1001	VAN BUREN CREEK	E. COLI
WHITE RIVER, WEST FORK	51202030702	PUTNAM	INW0372_01	CROYS CREEK	IMPAIRED BIOTIC COMMUNITIES

BASIN	HYDROLOGIC UNIT CODE	COUNTY	ASSESSMENT UNIT ID	ASSESSMENT UNIT NAME	CAUSE OF IMPAIRMENT
WHITE RIVER, WEST FORK	51202030702	PUTNAM	INW0372_01	CROYS CREEK	E. COLI
WHITE RIVER, WEST FORK	51202030702	CLAY	INW0372_T1001	BILLY CREEK	E. COLI
WHITE RIVER, WEST FORK	51202030702	CLAY	INW0372_T1002	GUN CREEK	E. COLI
WHITE RIVER, WEST FORK	51202030702	CLAY	INW0372_T1003	WESLEY DRAIN - UNNAMED TRIBUTARY	E. COLI
WHITE RIVER, WEST FORK	51202030702	PUTNAM	INW0372_T1004	CHURCH CREEK - UNNAMED TRIBUTARY	E. COLI
WHITE RIVER, WEST FORK	51202030703	OWEN	INW0373_01	JORDAN CREEK	E. COLI
WHITE RIVER, WEST FORK	51202030703	CLAY	INW0373_02	JORDAN CREEK	E. COLI
WHITE RIVER, WEST FORK	51202030703	OWEN	INW0373_T1001	JORDAN CREEK, NORTH FORK	E. COLI
WHITE RIVER, WEST FORK	51202030703	OWEN	INW0373_T1003	JORDAN CREEK - UNNAMED TRIBUTARY	E. COLI
WHITE RIVER, WEST FORK	51202030704	CLAY	INW0374_01	EEL RIVER	E. COLI
WHITE RIVER, WEST FORK	51202030704	CLAY	INW0374_T1002	SLATE RUN	E. COLI
WHITE RIVER, WEST FORK	51202030704	CLAY	INW0374_T1003	AHLEMEYER BRANCH	E. COLI
WHITE RIVER, WEST FORK	51202030706	CLAY	INW0376_T1001	HOG CREEK	E. COLI
WHITE RIVER, WEST FORK	51202030706	CLAY	INW0376_T1001	HOG CREEK	IMPAIRED BIOTIC COMMUNITIES
WHITE RIVER, WEST FORK	51202030804	CLAY	INW0384_01	EEL RIVER - UNNAMED TRIBUTARY	IMPAIRED BIOTIC COMMUNITIES
WHITE RIVER, WEST FORK	51202030805	CLAY	INW0385_01	EEL RIVER	IMPAIRED BIOTIC COMMUNITIES
WHITE RIVER, WEST FORK	51202030811	GREENE	INW038B_01	EEL RIVER	NUTRIENTS
WHITE RIVER, EAST FORK	51202040102	HENRY	INW0412_01	BIG BLUE RIVER	IMPAIRED BIOTIC COMMUNITIES
WHITE RIVER, EAST FORK	51202040102	HENRY	INW0412_T1007	LICK BRANCH	E. COLI
WHITE RIVER, EAST FORK	51202040103	HENRY	INW0413_01	BIG BLUE RIVER	PCBS (FISH TISSUE)
WHITE RIVER, EAST FORK	51202040103	HENRY	INW0413_01	BIG BLUE RIVER	IMPAIRED BIOTIC COMMUNITIES
WHITE RIVER, EAST FORK	51202040106	HENRY	INW0416_01	BIG BLUE RIVER	IMPAIRED BIOTIC COMMUNITIES
WHITE RIVER, EAST FORK	51202040106	HENRY	INW0416_01	BIG BLUE RIVER	PCBS (FISH TISSUE)
WHITE RIVER, EAST FORK	51202040106	HENRY	INW0416_02	BIG BLUE RIVER	PCBS (FISH TISSUE)
WHITE RIVER, EAST FORK	51202040108	HENRY	INW0418_01	BIG BLUE RIVER	TOTAL MERCURY (FISH TISSUE)
WHITE RIVER, EAST FORK	51202040108	HENRY	INW0418_01	BIG BLUE RIVER	PCBS (FISH TISSUE)

BASIN	HYDROLOGIC UNIT CODE	COUNTY	ASSESSMENT UNIT ID	ASSESSMENT UNIT NAME	CAUSE OF IMPAIRMENT
WHITE RIVER, EAST FORK	51202040108	RUSH	INW0418_02	BIG BLUE RIVER	PCBS (FISH TISSUE)
WHITE RIVER, EAST FORK	51202040108	RUSH	INW0418_02	BIG BLUE RIVER	TOTAL MERCURY (FISH TISSUE)
WHITE RIVER, WEST FORK	51202040201	RUSH	INW0421_01	LITTLE BLUE RIVER	DISSOLVED OXYGEN
WHITE RIVER, WEST FORK	51202040203	RUSH	INW0423_01	LITTLE BLUE RIVER	IMPAIRED BIOTIC COMMUNITIES
WHITE RIVER, WEST FORK	51202040203	RUSH	INW0423_01	LITTLE BLUE RIVER	DISSOLVED OXYGEN
WHITE RIVER, EAST FORK	51202040205	SHELBY	INW0425_T1002	LITTLE BLUE RIVER - UNNAMED TRIBUTARY	E. COLI
WHITE RIVER, WEST FORK	51202040303	SHELBY	INW0433_01	BRANDYWINE CREEK	E. COLI
WHITE RIVER, EAST FORK	51202040304	SHELBY	INW0434_01	BRANDYWINE CREEK	E. COLI
WHITE RIVER, EAST FORK	51202040304	SHELBY	INW0434_T1003	CLARK DITCH	E. COLI
WHITE RIVER, EAST FORK	51202040401	HANCOCK	INW0441_01	SUGAR CREEK	DISSOLVED OXYGEN
WHITE RIVER, EAST FORK	51202040401	HANCOCK	INW0441_01	SUGAR CREEK	NUTRIENTS
WHITE RIVER, WEST FORK	51202040401	HENRY	INW0441_01	SUGAR CREEK	E. COLI
WHITE RIVER, WEST FORK	51202040401	HENRY	INW0441_T1001	HENDRICKS BROOK	E. COLI
WHITE RIVER, WEST FORK	51202040401	HENRY	INW0441_T1002	GRAIN CREEK	E. COLI
WHITE RIVER, WEST FORK	51202040401	HENRY	INW0441_T1003	PEE DEE DITCH	E. COLI
WHITE RIVER, WEST FORK	51202040402	HANCOCK	INW0442_01	SUGAR CREEK	IMPAIRED BIOTIC COMMUNITIES
WHITE RIVER, EAST FORK	51202040504	MARION	INW0454_01	BUCK CREEK	E. COLI
WHITE RIVER, WEST FORK	51202040504	MARION	INW0454_T1002	DOE CREEK	E. COLI
WHITE RIVER, EAST FORK	51202040504	MARION	INW0454_T1003	BIG RUN	E. COLI
WHITE RIVER, EAST FORK	51202040601	JOHNSON	INW0461_01	YOUNGS CREEK	E. COLI
WHITE RIVER, EAST FORK	51202040601	JOHNSON	INW0461_T1006	MOORES CREEK	E. COLI
WHITE RIVER, EAST FORK	51202040602	JOHNSON	INW0462_01	HURRICANE CREEK	E. COLI
WHITE RIVER, EAST FORK	51202040603	JOHNSON	INW0463_01	YOUNGS CREEK	E. COLI
WHITE RIVER, EAST FORK	51202040603	JOHNSON	INW0463_T1002	CANARY DITCH	E. COLI
WHITE RIVER, EAST FORK	51202040603	JOHNSON	INW0463_T1003	RAY CREEK	E. COLI
WHITE RIVER, EAST FORK	51202040604	JOHNSON	INW0464_01	YOUNGS CREEK	E. COLI

BASIN	HYDROLOGIC UNIT CODE	COUNTY	ASSESSMENT UNIT ID	ASSESSMENT UNIT NAME	CAUSE OF IMPAIRMENT
WHITE RIVER, EAST FORK	51202040604	JOHNSON	INW0464_02	YOUNGS CREEK	E. COLI
WHITE RIVER, EAST FORK	51202040701	SHELBY	INW0471_01	SNAIL CREEK	IMPAIRED BIOTIC COMMUNITIES
WHITE RIVER, WEST FORK	51202040701	SHELBY	INW0471_01	SNAIL CREEK	E. COLI
WHITE RIVER, WEST FORK	51202040701	JOHNSON	INW0471_T1001	SNODGRASS DITCH	E. COLI
WHITE RIVER, WEST FORK	51202040701	SHELBY	INW0471_T1002	SEXTON DITCH	DISSOLVED OXYGEN
WHITE RIVER, WEST FORK	51202040701	SHELBY	INW0471_T1002	SEXTON DITCH	E. COLI
WHITE RIVER, EAST FORK	51202040701	SHELBY	INW0471_T1004	DRY FORK	IMPAIRED BIOTIC COMMUNITIES
WHITE RIVER, EAST FORK	51202040702	JOHNSON	INW0472_T1001	LEATHERWOOD CREEK	DISSOLVED OXYGEN
WHITE RIVER, EAST FORK	51202040702	JOHNSON	INW0472_T1001	LEATHERWOOD CREEK	IMPAIRED BIOTIC COMMUNITIES
WHITE RIVER, EAST FORK	51202040702	JOHNSON	INW0472_T1001	LEATHERWOOD CREEK	E. COLI
WHITE RIVER, EAST FORK	51202040806	SHELBY	INW0486_02	BIG BLUE RIVER	PCBS (FISH TISSUE)
WHITE RIVER, EAST FORK	51202040807	SHELBY	INW0487_01	BIG BLUE RIVER	PCBS (FISH TISSUE)
WHITE RIVER, EAST FORK	5120204090010	JOHNSON	INW0491_01	EAST GRASSY CREEK	E. COLI
WHITE RIVER, EAST FORK	51202040903	BARTHOLOMEW	INW0493_01	DRIFTWOOD RIVER	E. COLI
WHITE RIVER, EAST FORK	5120204090030	JOHNSON	INW0493_T1050	BREWER DITCH	E. COLI
WHITE RIVER, EAST FORK	51202040904	BARTHOLOMEW	INW0494_01	DRIFTWOOD RIVER	E. COLI
WHITE RIVER, EAST FORK	5120204100060	BARTHOLOMEW	INW04A6_M1046	DRIFTWOOD RIVER (NORTH OF CR 400N)	E. COLI
WHITE RIVER, EAST FORK	51202050301	RUSH	INW0531_T1002	HODGE DITCH	NUTRIENTS
WHITE RIVER, EAST FORK	51202050301	RUSH	INW0531_T1002	HODGE DITCH	E. COLI
WHITE RIVER, EAST FORK	51202050301	RUSH	INW0531_T1002	HODGE DITCH	DISSOLVED OXYGEN
WHITE RIVER, EAST FORK	51202050402	RUSH	INW0542_02	FLATROCK RIVER	TOTAL MERCURY (FISH TISSUE)
WHITE RIVER, EAST FORK	51202050403	RUSH	INW0543_01	FLATROCK RIVER	TOTAL MERCURY (FISH TISSUE)
WHITE RIVER, EAST FORK	51202050404	RUSH	INW0544_01	FLATROCK RIVER	TOTAL MERCURY (FISH TISSUE)
WHITE RIVER, EAST FORK	5120205050020	SHELBY	INW0552_T1013	FLATROCK RIVER-WILLOW PARK	PCBS (FISH TISSUE)
WHITE RIVER, EAST FORK	51202060101	RUSH	INW0611_01	CLIFTY CREEK, NORTH BRANCH	E. COLI
WHITE RIVER, EAST FORK	51202060102	DECATUR	INW0612_01	CLIFTY CREEK, MIDDLE FORK	E. COLI

BASIN	HYDROLOGIC UNIT CODE	COUNTY	ASSESSMENT UNIT ID	ASSESSMENT UNIT NAME	CAUSE OF IMPAIRMENT
WHITE RIVER, EAST FORK	51202060102	DECATUR	INW0612_T1005	CLIFTY CREEK, SOUTH BRANCH	E. COLI
WHITE RIVER, EAST FORK	5120206010030	RUSH	INW0613_00	CLIFTY CREEK, NORTH FORK (HEADWATER)	E. COLI
WHITE RIVER, EAST FORK	51202060103	DECATUR	INW0613_03	CLIFTY CREEK	E. COLI
WHITE RIVER, EAST FORK	5120206010030	RUSH	INW0613_T1001	CLIFTY CREEK, NORTH FORK - UNNAMED TRIBUTARY	E. COLI
WHITE RIVER, EAST FORK	51202060104	DECATUR	INW0614_01	CLIFTY CREEK	E. COLI
WHITE RIVER, WEST FORK	51202060105	BARTHOLOMEW	INW0615_02	CLIFTY CREEK, FALL FORK	E. COLI
WHITE RIVER, WEST FORK	51202060105	BARTHOLOMEW	INW0615_03	CLIFTY CREEK, FALL FORK	E. COLI
WHITE RIVER, WEST FORK	51202060105	DECATUR	INW0615_T1002	CLIFTY CREEK, FALL FORK - UNNAMED TRIBUTARY	E. COLI
WHITE RIVER, WEST FORK	51202060105	DECATUR	INW0615_T1003	CLIFTY CREEK, FALL FORK - UNNAMED TRIBUTARY	E. COLI
WHITE RIVER, WEST FORK	51202060105	DECATUR	INW0615_T1004	CLIFTY CREEK, FALL FORK - UNNAMED TRIBUTARY	E. COLI
WHITE RIVER, WEST FORK	51202060105	DECATUR	INW0615_T1005	CLIFTY CREEK, MIDDLE FORK	E. COLI
WHITE RIVER, WEST FORK	51202060105	BARTHOLOMEW	INW0615_T1006	CLIFTY CREEK, MIDDLE FORK	E. COLI
WHITE RIVER, WEST FORK	51202060105	DECATUR	INW0615_T1006A	CLIFTY CREEK, MIDDLE FORK - UNNAMED TRIBUTARY	E. COLI
WHITE RIVER, EAST FORK	51202060107	BARTHOLOMEW	INW0617_01	CLIFTY CREEK	E. COLI
WHITE RIVER, EAST FORK	5120206010130	BARTHOLOMEW	INW061D_01	DUCK CREEK (DOWNSTREAM OF SHAEFER LAKE)	E. COLI
WHITE RIVER, EAST FORK	5120206010140	BARTHOLOMEW	INW061E_00	CLIFTY CREEK	E. COLI
WHITE RIVER, EAST FORK	5120206010150	BARTHOLOMEW	INW061F_00	SLOAN BRANCH CLIFTY CREEK	E. COLI
WHITE RIVER, EAST FORK	51202060205	BARTHOLOMEW	INW0625_01	WHITE RIVER	PCBS (FISH TISSUE)
WHITE RIVER, EAST FORK	51202060205	BARTHOLOMEW	INW0625_01	WHITE RIVER	E. COLI
WHITE RIVER, EAST FORK	51202060301	DECATUR	INW0631_01	SAND CREEK	E. COLI
WHITE RIVER, WEST FORK	51202060302	DECATUR	INW0632_01	MUDDY FORK SAND CREEK	E. COLI
WHITE RIVER, WEST FORK	51202060302	DECATUR	INW0632_02	MUDDY FORK SAND CREEK	IMPAIRED BIOTIC COMMUNITIES
WHITE RIVER, WEST FORK	51202060302	DECATUR	INW0632_02	MUDDY FORK SAND CREEK	E. COLI
WHITE RIVER, WEST FORK	51202060302	DECATUR	INW0632_T1004	MUDDY FORK SAND CREEK - UNNAMED TRIBUTARY	E. COLI
WHITE RIVER, EAST FORK	51202060303	DECATUR	INW0633_02	COBBS FORK	DISSOLVED OXYGEN
WHITE RIVER, EAST FORK	5120206030030	DECATUR	INW0633_T1006	MUDDY FORK (DOWNSTREAM OF GREENSBURG CITY PARK LAKE)	E. COLI

BASIN	HYDROLOGIC UNIT CODE	COUNTY	ASSESSMENT UNIT ID	ASSESSMENT UNIT NAME	CAUSE OF IMPAIRMENT
WHITE RIVER, WEST FORK	51202060304	DECATUR	INW0634_01	SAND CREEK	IMPAIRED BIOTIC COMMUNITIES
WHITE RIVER, WEST FORK	51202060304	DECATUR	INW0634_01	SAND CREEK	E. COLI
WHITE RIVER, EAST FORK	5120206030040	DECATUR	INW0634_T1004	SAND CREEK-GAYNORSVILLE	E. COLI
WHITE RIVER, WEST FORK	51202060304	DECATUR	INW0634_T1006	SAND CREEK - UNNAMED TRIBUTARY	E. COLI
WHITE RIVER, WEST FORK	51202060304	DECATUR	INW0634_T1007	LOST FORK	E. COLI
WHITE RIVER, EAST FORK	51202060305	DECATUR	INW0635_01	SAND CREEK	E. COLI
WHITE RIVER, EAST FORK	51202060308	DECATUR	INW0638_01	WYALOOSING CREEK	IMPAIRED BIOTIC COMMUNITIES
WHITE RIVER, EAST FORK	51202060310	BARTHOLOMEW	INW063A_02	SAND CREEK	E. COLI
WHITE RIVER, EAST FORK	51202060401	BARTHOLOMEW	INW0641_01	WHITE CREEK, EAST FORK	IMPAIRED BIOTIC COMMUNITIES
WHITE RIVER, EAST FORK	51202060401	BARTHOLOMEW	INW0641_02	WHITE CREEK, EAST FORK	IMPAIRED BIOTIC COMMUNITIES
WHITE RIVER, EAST FORK	51202060401	BARTHOLOMEW	INW0641_T1002	WHITE CREEK, EAST FORK - UNNAMED TRIBUTARY	IMPAIRED BIOTIC COMMUNITIES
WHITE RIVER, EAST FORK	5120206040030	JACKSON	INW0643_M1016	EAST FORK WHITE RIVER	PCBS (FISH TISSUE)
WHITE RIVER, EAST FORK	5120206040030	JACKSON	INW0643_M1016	EAST FORK WHITE RIVER	E. COLI
WHITE RIVER, WEST FORK	51202060404	JACKSON	INW0644_02	WHITE CREEK	IMPAIRED BIOTIC COMMUNITIES
WHITE RIVER, WEST FORK	51202060404	JACKSON	INW0644_02	WHITE CREEK	E. COLI
WHITE RIVER, EAST FORK	51202060405	JACKSON	INW0645_T1003	SPRAY CREEK	E. COLI
WHITE RIVER, EAST FORK	51202060501	JACKSON	INW0651_01	WHITE RIVER, EAST FORK	E. COLI
WHITE RIVER, EAST FORK	51202060501	JACKSON	INW0651_01	WHITE RIVER, EAST FORK	PCBS (FISH TISSUE)
WHITE RIVER, WEST FORK	51202060502	JACKSON	INW0652_01	WHITE RIVER, EAST FORK	E. COLI
WHITE RIVER, EAST FORK	51202060503	JACKSON	INW0653_01	WHITE RIVER, EAST FORK	PCBS (FISH TISSUE)
WHITE RIVER, EAST FORK	51202060503	JACKSON	INW0653_01	WHITE RIVER, EAST FORK	E. COLI
WHITE RIVER, EAST FORK	5120206050070	JACKSON	INW0657_00	WHITE CREEK	E. COLI
WHITE RIVER, EAST FORK	5120206050070	JACKSON	INW0657_T1024	WHITE CREEK-UNNAMED TRIBUTARY	E. COLI
WHITE RIVER, EAST FORK	5120206050070	JACKSON	INW0657_T1024	UNNAMED TRIBUTARY	CHLORIDE
WHITE RIVER, EAST FORK	5120206050070	JACKSON	INW0657_T1024	WHITE CREEK-UNNAMED TRIBUTARY	DISSOLVED OXYGEN
WHITE RIVER, EAST FORK	51202060601	JACKSON	INW0661_01	WHITE RIVER, EAST FORK	E. COLI

BASIN	HYDROLOGIC UNIT CODE	COUNTY	ASSESSMENT UNIT ID	ASSESSMENT UNIT NAME	CAUSE OF IMPAIRMENT
WHITE RIVER, EAST FORK	51202060601	JACKSON	INW0661_01	WHITE RIVER, EAST FORK	PCBS (FISH TISSUE)
WHITE RIVER, EAST FORK	51202060602	JACKSON	INW0662_01	WHITE RIVER, EAST FORK	PCBS (FISH TISSUE)
WHITE RIVER, EAST FORK	51202060602	JACKSON	INW0662_01	WHITE RIVER, EAST FORK	E. COLI
WHITE RIVER, EAST FORK	51202060603	JACKSON	INW0663_01	WHITE RIVER, EAST FORK	PCBS (FISH TISSUE)
WHITE RIVER, EAST FORK	5120206060040	JACKSON	INW0664_M1020	EAST FORK WHITE RIVER	E. COLI
WHITE RIVER, EAST FORK	5120206060040	JACKSON	INW0664_M1020	EAST FORK WHITE RIVER	PCBS (FISH TISSUE)
WHITE RIVER, EAST FORK	5120206030030	DECATUR	INW06P1030_00	GREENSBURG RESERVOIR	PCBS (FISH TISSUE)
WHITE RIVER, EAST FORK	51202070101	RIPLEY	INW0711_01	BIG CREEK	IMPAIRED BIOTIC COMMUNITIES
WHITE RIVER, EAST FORK	51202070101	RIPLEY	INW0711_02	BIG CREEK	IMPAIRED BIOTIC COMMUNITIES
WHITE RIVER, EAST FORK	51202070101	RIPLEY	INW0711_T1002	BIG CREEK - UNNAMED TRIBUTARY	IMPAIRED BIOTIC COMMUNITIES
WHITE RIVER, EAST FORK	51202070102	JEFFERSON	INW0712_01	BIG CREEK	IMPAIRED BIOTIC COMMUNITIES
WHITE RIVER, EAST FORK	51202070102	RIPLEY	INW0712_T1001	BIG CREEK - UNNAMED TRIBUTARY	IMPAIRED BIOTIC COMMUNITIES
WHITE RIVER, EAST FORK	51202070102	JEFFERSON	INW0712_T1002	BIG CREEK - UNNAMED TRIBUTARY	IMPAIRED BIOTIC COMMUNITIES
WHITE RIVER, EAST FORK	51202070102	JEFFERSON	INW0712_T1003	MARBLE CREEK	IMPAIRED BIOTIC COMMUNITIES
WHITE RIVER, EAST FORK	51202070103	JEFFERSON	INW0713_01	MIDDLE FORK CREEK	E. COLI
WHITE RIVER, EAST FORK	51202070103	JEFFERSON	INW0713_01	MIDDLE FORK CREEK	IMPAIRED BIOTIC COMMUNITIES
WHITE RIVER, EAST FORK	51202070103	JEFFERSON	INW0713_T1002	MIDDLE FORK CREEK - UNNAMED TRIBUTARY	IMPAIRED BIOTIC COMMUNITIES
WHITE RIVER, EAST FORK	51202070103	JEFFERSON	INW0713_T1002	MIDDLE FORK CREEK - UNNAMED TRIBUTARY	E. COLI
WHITE RIVER, EAST FORK	51202070103	JEFFERSON	INW0713_T1003	TURKEY BRANCH	E. COLI
WHITE RIVER, EAST FORK	51202070103	JEFFERSON	INW0713_T1003	TURKEY BRANCH	IMPAIRED BIOTIC COMMUNITIES
WHITE RIVER, EAST FORK	51202070104	JEFFERSON	INW0714_01	BIG CREEK	IMPAIRED BIOTIC COMMUNITIES
WHITE RIVER, EAST FORK	51202070105	JEFFERSON	INW0715_02	BIG CREEK	E. COLI
WHITE RIVER, EAST FORK	51202070105	JEFFERSON	INW0715_T1002	HARBERTS CREEK	IMPAIRED BIOTIC COMMUNITIES
WHITE RIVER, EAST FORK	51202070201	RIPLEY	INW0721_01	GRAHAM CREEK	DISSOLVED OXYGEN
WHITE RIVER, EAST FORK	51202070201	RIPLEY	INW0721_01	GRAHAM CREEK	NUTRIENTS
WHITE RIVER, EAST FORK	51202070201	RIPLEY	INW0721_T1001	GRAHAM CREEK, NORTH FORK	DISSOLVED OXYGEN

BASIN	HYDROLOGIC UNIT CODE	COUNTY	ASSESSMENT UNIT ID	ASSESSMENT UNIT NAME	CAUSE OF IMPAIRMENT
WHITE RIVER, EAST FORK	51202070202	RIPLEY	INW0722_01	LITTLE GRAHAM CREEK	PH
WHITE RIVER, EAST FORK	51202070202	RIPLEY	INW0722_01	LITTLE GRAHAM CREEK	DISSOLVED OXYGEN
WHITE RIVER, EAST FORK	51202070202	RIPLEY	INW0722_01	LITTLE GRAHAM CREEK	IMPAIRED BIOTIC COMMUNITIES
WHITE RIVER, EAST FORK	51202070202	RIPLEY	INW0722_01	LITTLE GRAHAM CREEK	NUTRIENTS
WHITE RIVER, EAST FORK	51202070202	JENNINGS	INW0722_02	LITTLE GRAHAM CREEK	IMPAIRED BIOTIC COMMUNITIES
WHITE RIVER, EAST FORK	51202070202	JENNINGS	INW0722_02	LITTLE GRAHAM CREEK	PH
WHITE RIVER, EAST FORK	51202070202	JENNINGS	INW0722_02	LITTLE GRAHAM CREEK	NUTRIENTS
WHITE RIVER, WEST FORK	51202070202	JENNINGS	INW0722_02	LITTLE GRAHAM CREEK	E. COLI
WHITE RIVER, EAST FORK	51202070202	JENNINGS	INW0722_02	LITTLE GRAHAM CREEK	DISSOLVED OXYGEN
WHITE RIVER, EAST FORK	51202070203	RIPLEY	INW0723_01	GRAHAM CREEK	DISSOLVED OXYGEN
WHITE RIVER, EAST FORK	51202070203	RIPLEY	INW0723_T1001	HUNGRY HOLLOW	DISSOLVED OXYGEN
WHITE RIVER, EAST FORK	51202070203	JENNINGS	INW0723_T1002	RUSH BRANCH	DISSOLVED OXYGEN
WHITE RIVER, WEST FORK	51202070204	JENNINGS	INW0724_02	GRAHAM CREEK	E. COLI
WHITE RIVER, EAST FORK	51202070301	RIPLEY	INW0731_01	OTTER CREEK	PH
WHITE RIVER, EAST FORK	51202070301	RIPLEY	INW0731_01	OTTER CREEK	NUTRIENTS
WHITE RIVER, EAST FORK	51202070301	RIPLEY	INW0731_01	OTTER CREEK	DISSOLVED OXYGEN
WHITE RIVER, EAST FORK	51202070301	RIPLEY	INW0731_01	OTTER CREEK	IMPAIRED BIOTIC COMMUNITIES
WHITE RIVER, EAST FORK	51202070301	RIPLEY	INW0731_T1001	LONG BRANCH	IMPAIRED BIOTIC COMMUNITIES
WHITE RIVER, EAST FORK	51202070301	RIPLEY	INW0731_T1001	LONG BRANCH	DISSOLVED OXYGEN
WHITE RIVER, EAST FORK	51202070301	RIPLEY	INW0731_T1001	LONG BRANCH	PH
WHITE RIVER, EAST FORK	51202070301	RIPLEY	INW0731_T1001	LONG BRANCH	NUTRIENTS
WHITE RIVER, EAST FORK	51202070301	RIPLEY	INW0731_T1002	LITTLE OTTER CREEK	PH
WHITE RIVER, EAST FORK	51202070301	RIPLEY	INW0731_T1002	LITTLE OTTER CREEK	IMPAIRED BIOTIC COMMUNITIES
WHITE RIVER, EAST FORK	51202070301	RIPLEY	INW0731_T1002	LITTLE OTTER CREEK	DISSOLVED OXYGEN
WHITE RIVER, EAST FORK	51202070302	RIPLEY	INW0732_01	OTTER CREEK	DISSOLVED OXYGEN
WHITE RIVER, EAST FORK	51202070302	RIPLEY	INW0732_01	OTTER CREEK	IMPAIRED BIOTIC COMMUNITIES

BASIN	HYDROLOGIC UNIT CODE	COUNTY	ASSESSMENT UNIT ID	ASSESSMENT UNIT NAME	CAUSE OF IMPAIRMENT
WHITE RIVER, EAST FORK	51202070302	JENNINGS	INW0732_02	OTTER CREEK	IMPAIRED BIOTIC COMMUNITIES
WHITE RIVER, EAST FORK	51202070302	JENNINGS	INW0732_02	OTTER CREEK	DISSOLVED OXYGEN
WHITE RIVER, EAST FORK	51202070302	RIPLEY	INW0732_T1001	FALLING TIMBER BRANCH	DISSOLVED OXYGEN
WHITE RIVER, EAST FORK	51202070302	RIPLEY	INW0732_T1001	FALLING TIMBER BRANCH	IMPAIRED BIOTIC COMMUNITIES
WHITE RIVER, EAST FORK	51202070303	JENNINGS	INW0733_01	OTTER CREEK	IMPAIRED BIOTIC COMMUNITIES
WHITE RIVER, EAST FORK	51202070303	JENNINGS	INW0733_T1005	CROOKED CREEK	IMPAIRED BIOTIC COMMUNITIES
WHITE RIVER, EAST FORK	51202070303	JENNINGS	INW0733_T1006	CROOKED CREEK - UNNAMED TRIBUTARY	IMPAIRED BIOTIC COMMUNITIES
WHITE RIVER, EAST FORK	51202070303	JENNINGS	INW0733_T1007	GOOSE RUN	IMPAIRED BIOTIC COMMUNITIES
WHITE RIVER, EAST FORK	51202070401	DECATUR	INW0741_01	VERNON FORK MUSCATATUCK RIVER	NUTRIENTS
WHITE RIVER, EAST FORK	51202070401	DECATUR	INW0741_01	VERNON FORK MUSCATATUCK RIVER	PH
WHITE RIVER, EAST FORK	51202070401	DECATUR	INW0741_01	VERNON FORK MUSCATATUCK RIVER	IMPAIRED BIOTIC COMMUNITIES
WHITE RIVER, EAST FORK	51202070401	DECATUR	INW0741_01	VERNON FORK MUSCATATUCK RIVER	DISSOLVED OXYGEN
WHITE RIVER, EAST FORK	51202070401	DECATUR	INW0741_02	VERNON FORK MUSCATATUCK RIVER	NUTRIENTS
WHITE RIVER, EAST FORK	51202070401	DECATUR	INW0741_02	VERNON FORK MUSCATATUCK RIVER	PH
WHITE RIVER, EAST FORK	51202070403	JENNINGS	INW0743_T1002	BRUSH CREEK	NUTRIENTS
WHITE RIVER, EAST FORK	51202070404	JENNINGS	INW0744_01	VERNON FORK MUSCATATUCK RIVER	IMPAIRED BIOTIC COMMUNITIES
WHITE RIVER, EAST FORK	51202070404	JENNINGS	INW0744_01	VERNON FORK MUSCATATUCK RIVER	NUTRIENTS
WHITE RIVER, EAST FORK	51202070404	JENNINGS	INW0744_T1002	LONG BRANCH	IMPAIRED BIOTIC COMMUNITIES
WHITE RIVER, EAST FORK	51202070404	JENNINGS	INW0744_T1002	LONG BRANCH	NUTRIENTS
WHITE RIVER, EAST FORK	51202070505	SCOTT	INW0755_02	STUCKER FORK	AMMONIA
WHITE RIVER, EAST FORK	51202070505	SCOTT	INW0755_02	STUCKER FORK	DISSOLVED OXYGEN
WHITE RIVER, EAST FORK	51202070505	SCOTT	INW0755_02	STUCKER FORK	IMPAIRED BIOTIC COMMUNITIES
WHITE RIVER, EAST FORK	51202070601	JEFFERSON	INW0761_01	LITTLE CREEK	E. COLI
WHITE RIVER, EAST FORK	51202070603	JEFFERSON	INW0763_01	BIG CREEK	E. COLI
WHITE RIVER, EAST FORK	51202070603	JEFFERSON	INW0763_T1001	WALTON CREEK	E. COLI
WHITE RIVER, WEST FORK	51202070605	JEFFERSON	INW0765_01	MUSCATATUCK RIVER	E. COLI

BASIN	HYDROLOGIC UNIT CODE	COUNTY	ASSESSMENT UNIT ID	ASSESSMENT UNIT NAME	CAUSE OF IMPAIRMENT
WHITE RIVER, WEST FORK	51202070605	SCOTT	INW0765_02	MUSCATATUCK RIVER	E. COLI
WHITE RIVER, EAST FORK	51202070606	JACKSON	INW0766_01	MUSCATATUCK RIVER	DISSOLVED OXYGEN
WHITE RIVER, EAST FORK	51202070606	SCOTT	INW0766_T1003	MUSCATATUCK RIVER - UNNAMED TRIBUTARY	E. COLI
WHITE RIVER, EAST FORK	51202070606	JACKSON	INW0766_T1004	DENS FORD DITCH	E. COLI
WHITE RIVER, WEST FORK	51202070701	JENNINGS	INW0771_01	VERNON FORK MUSCATATUCK RIVER	E. COLI
WHITE RIVER, EAST FORK	51202070701	JENNINGS	INW0771_01	VERNON FORK MUSCATATUCK RIVER	TOTAL MERCURY (FISH TISSUE)
WHITE RIVER, EAST FORK	51202070702	JENNINGS	INW0772_01	SIXMILE CREEK	IMPAIRED BIOTIC COMMUNITIES
WHITE RIVER, EAST FORK	51202070702	JENNINGS	INW0772_01A	SIXMILE CREEK	DISSOLVED OXYGEN
WHITE RIVER, EAST FORK	51202070702	JENNINGS	INW0772_01A	SIXMILE CREEK	IMPAIRED BIOTIC COMMUNITIES
WHITE RIVER, EAST FORK	51202070703	JENNINGS	INW0773_01	STORM CREEK	DISSOLVED OXYGEN
WHITE RIVER, EAST FORK	51202070703	JENNINGS	INW0773_01	STORM CREEK	IMPAIRED BIOTIC COMMUNITIES
WHITE RIVER, EAST FORK	51202070703	JACKSON	INW0773_02	STORM CREEK	IMPAIRED BIOTIC COMMUNITIES
WHITE RIVER, EAST FORK	51202070703	JACKSON	INW0773_02	STORM CREEK	DISSOLVED OXYGEN
WHITE RIVER, EAST FORK	51202070703	JENNINGS	INW0773_T1002	STORM CREEK - UNNAMED TRIBUTARY	IMPAIRED BIOTIC COMMUNITIES
WHITE RIVER, EAST FORK	51202070703	JENNINGS	INW0773_T1002	STORM CREEK - UNNAMED TRIBUTARY	DISSOLVED OXYGEN
WHITE RIVER, EAST FORK	51202070703	JACKSON	INW0773_T1004	STORM CREEK - UNNAMED TRIBUTARY	IMPAIRED BIOTIC COMMUNITIES
WHITE RIVER, EAST FORK	51202070703	JACKSON	INW0773_T1004	STORM CREEK - UNNAMED TRIBUTARY	DISSOLVED OXYGEN
WHITE RIVER, EAST FORK	51202070703	JENNINGS	INW0773_T1004A	STORM CREEK - UNNAMED TRIBUTARY	IMPAIRED BIOTIC COMMUNITIES
WHITE RIVER, EAST FORK	51202070703	JENNINGS	INW0773_T1004A	STORM CREEK - UNNAMED TRIBUTARY	DISSOLVED OXYGEN
WHITE RIVER, EAST FORK	51202070704	JENNINGS	INW0774_01	MUTTON CREEK	E. COLI
WHITE RIVER, EAST FORK	51202070704	JACKSON	INW0774_02	MUTTON CREEK	DISSOLVED OXYGEN
WHITE RIVER, EAST FORK	51202070704	JACKSON	INW0774_02	MUTTON CREEK	IMPAIRED BIOTIC COMMUNITIES
WHITE RIVER, EAST FORK	51202070704	JACKSON	INW0774_03	MUTTON CREEK	IMPAIRED BIOTIC COMMUNITIES
WHITE RIVER, WEST FORK	51202070704	JACKSON	INW0774_03	MUTTON CREEK	E. COLI
WHITE RIVER, EAST FORK	51202070704	JACKSON	INW0774_T1003	MUTTON CREEK - UNNAMED TRIBUTARY	DISSOLVED OXYGEN
WHITE RIVER, EAST FORK	51202070704	JACKSON	INW0774_T1003	MUTTON CREEK - UNNAMED TRIBUTARY	IMPAIRED BIOTIC COMMUNITIES

BASIN	HYDROLOGIC UNIT CODE	COUNTY	ASSESSMENT UNIT ID	ASSESSMENT UNIT NAME	CAUSE OF IMPAIRMENT
WHITE RIVER, EAST FORK	51202070704	JACKSON	INW0774_T1005	SANDY BRANCH	IMPAIRED BIOTIC COMMUNITIES
WHITE RIVER, EAST FORK	51202070704	JACKSON	INW0774_T1006	LUTHER MCDONALD DITCH	IMPAIRED BIOTIC COMMUNITIES
WHITE RIVER, EAST FORK	51202070705	JENNINGS	INW0775_01	VERNON FORK MUSCATATUCK RIVER	DISSOLVED OXYGEN
WHITE RIVER, EAST FORK	51202070705	JENNINGS	INW0775_01	VERNON FORK MUSCATATUCK RIVER	TOTAL MERCURY (FISH TISSUE)
WHITE RIVER, EAST FORK	51202070705	JENNINGS	INW0775_T1001	POLLY BRANCH	DISSOLVED OXYGEN
WHITE RIVER, EAST FORK	51202070705	JENNINGS	INW0775_T1001	POLLY BRANCH	TOTAL MERCURY (FISH TISSUE)
WHITE RIVER, EAST FORK	51202070705	JENNINGS	INW0775_T1003	TEA CREEK	DISSOLVED OXYGEN
WHITE RIVER, EAST FORK	51202070705	JENNINGS	INW0775_T1003	TEA CREEK	E. COLI
WHITE RIVER, EAST FORK	51202070705	JENNINGS	INW0775_T1003	TEA CREEK	IMPAIRED BIOTIC COMMUNITIES
WHITE RIVER, WEST FORK	51202070706	JACKSON	INW0776_01	VERNON FORK MUSCATATUCK RIVER	DISSOLVED OXYGEN
WHITE RIVER, EAST FORK	51202070802	WASHINGTON	INW0782_01	ELK CREEK	E. COLI
WHITE RIVER, WEST FORK	51202070803	SCOTT	INW0783_01	HONEY RUN	E. COLI
WHITE RIVER, WEST FORK	51202070803	SCOTT	INW0783_01	HONEY RUN	DISSOLVED OXYGEN
WHITE RIVER, WEST FORK	51202070803	SCOTT	INW0783_01	HONEY RUN	IMPAIRED BIOTIC COMMUNITIES
WHITE RIVER, WEST FORK	51202070803	WASHINGTON	INW0783_04	THOMAS DITCH	E. COLI
WHITE RIVER, WEST FORK	51202070803	WASHINGTON	INW0783_04	THOMAS DITCH	IMPAIRED BIOTIC COMMUNITIES
WHITE RIVER, WEST FORK	51202070803	WASHINGTON	INW0783_04	THOMAS DITCH	DISSOLVED OXYGEN
WHITE RIVER, EAST FORK	51202070902	WASHINGTON	INW0792_01	MUSCATATUCK RIVER	E. COLI
WHITE RIVER, EAST FORK	51202070902	JACKSON	INW0792_01	MUSCATATUCK RIVER	TOTAL MERCURY (FISH TISSUE)
WHITE RIVER, EAST FORK	51202070902	JACKSON	INW0792_02	SMART DITCH	E. COLI
WHITE RIVER, EAST FORK	51202070902	JACKSON	INW0792_02	SMART DITCH	DISSOLVED OXYGEN
WHITE RIVER, EAST FORK	51202070902	JACKSON	INW0792_02	SMART DITCH	IMPAIRED BIOTIC COMMUNITIES
WHITE RIVER, EAST FORK	51202070902	WASHINGTON	INW0792_03	MUSCATATUCK RIVER	DISSOLVED OXYGEN
WHITE RIVER, EAST FORK	51202070902	WASHINGTON	INW0792_03	MUSCATATUCK RIVER	E. COLI
WHITE RIVER, EAST FORK	51202070902	WASHINGTON	INW0792_03	MUSCATATUCK RIVER	TOTAL MERCURY (FISH TISSUE)
WHITE RIVER, EAST FORK	51202070904	WASHINGTON	INW0794_01	DELANEY CREEK	E. COLI

BASIN	HYDROLOGIC UNIT CODE	COUNTY	ASSESSMENT UNIT ID	ASSESSMENT UNIT NAME	CAUSE OF IMPAIRMENT
WHITE RIVER, EAST FORK	51202070904	WASHINGTON	INW0794_02	DELANEY CREEK	E. COLI
WHITE RIVER, EAST FORK	51202070904	WASHINGTON	INW0794_T1001	WINSLOW HOLLOW	E. COLI
WHITE RIVER, EAST FORK	51202070904	WASHINGTON	INW0794_T1002	SPURGEON HOLLOW	E. COLI
WHITE RIVER, EAST FORK	51202070904	WASHINGTON	INW0794_T1003	CLAY HILL HOLLOW	E. COLI
WHITE RIVER, EAST FORK	51202070904	WASHINGTON	INW0794_T1004	CLAY HILL HOLLOW	E. COLI
WHITE RIVER, EAST FORK	51202070904	WASHINGTON	INW0794_T1008	DUNCAN BRANCH	E. COLI
WHITE RIVER, EAST FORK	51202070905	JACKSON	INW0795_01	MUSCATATUCK RIVER	IMPAIRED BIOTIC COMMUNITIES
WHITE RIVER, EAST FORK	51202070905	JACKSON	INW0795_01	MUSCATATUCK RIVER	TOTAL MERCURY (FISH TISSUE)
WHITE RIVER, EAST FORK	51202070905	JACKSON	INW0795_01	MUSCATATUCK RIVER	DISSOLVED OXYGEN
WHITE RIVER, EAST FORK	51202070905	WASHINGTON	INW0795_02	MUSCATATUCK RIVER	TOTAL MERCURY (FISH TISSUE)
WHITE RIVER, EAST FORK	51202070905	WASHINGTON	INW0795_02	MUSCATATUCK RIVER	PCBS (FISH TISSUE)
WHITE RIVER, EAST FORK	51202070905	WASHINGTON	INW0795_02	MUSCATATUCK RIVER	DISSOLVED OXYGEN
WHITE RIVER, EAST FORK	51202070905	WASHINGTON	INW0795_02	MUSCATATUCK RIVER	IMPAIRED BIOTIC COMMUNITIES
WHITE RIVER, EAST FORK	5120207030050	SCOTT	INW07P1040_00	HARDY LAKE	PCBS (FISH TISSUE)
WHITE RIVER, WEST FORK	51202080101	WASHINGTON	INW0811_02	RUSH CREEK	DISSOLVED OXYGEN
WHITE RIVER, WEST FORK	51202080101	WASHINGTON	INW0811_02	RUSH CREEK	E. COLI
WHITE RIVER, EAST FORK	51202080102	WASHINGTON	INW0812_01	BUFFALO CREEK	E. COLI
WHITE RIVER, EAST FORK	51202080102	WASHINGTON	INW0812_T1002	BUFFALO CREEK	E. COLI
WHITE RIVER, EAST FORK	51202080103	WASHINGTON	INW0813_02	TWIN CREEK	E. COLI
WHITE RIVER, EAST FORK	51202080104	JACKSON	INW0814_01	EAST FORK WHITE RIVER	PCBS (FISH TISSUE)
WHITE RIVER, EAST FORK	51202080203	LAWRENCE	INW0821_T1004	CRAWFORD CREEK	DISSOLVED OXYGEN
WHITE RIVER, EAST FORK	51202080202	LAWRENCE	INW0822_01	GUTHRIE CREEK	IMPAIRED BIOTIC COMMUNITIES
WHITE RIVER, EAST FORK	51202080202	JACKSON	INW0822_T1001	CLEAR SPRING CREEK	IMPAIRED BIOTIC COMMUNITIES
WHITE RIVER, EAST FORK	51202080202	JACKSON	INW0822_T1002	DRY CREEK	IMPAIRED BIOTIC COMMUNITIES
WHITE RIVER, EAST FORK	51202080203	LAWRENCE	INW0823_01	GUTHRIE CREEK	E. COLI
WHITE RIVER, EAST FORK	51202080203	LAWRENCE	INW0823_01	GUTHRIE CREEK	DISSOLVED OXYGEN

BASIN	HYDROLOGIC UNIT CODE	COUNTY	ASSESSMENT UNIT ID	ASSESSMENT UNIT NAME	CAUSE OF IMPAIRMENT
WHITE RIVER, EAST FORK	51202080203	LAWRENCE	INW0823_02	GUTHRIE CREEK	E. COLI
WHITE RIVER, EAST FORK	51202080203	LAWRENCE	INW0823_T1003A	CRAWFORD CREEK	DISSOLVED OXYGEN
WHITE RIVER, EAST FORK	51202080302	WASHINGTON	INW0832_01	EAST FORK WHITE RIVER	PCBS (FISH TISSUE)
WHITE RIVER, EAST FORK	51202080302	LAWRENCE	INW0832_02	EAST FORK WHITE RIVER	PCBS (FISH TISSUE)
WHITE RIVER, EAST FORK	51202080302	WASHINGTON	INW0832_T1002	CLIFTY CREEK	E. COLI
WHITE RIVER, EAST FORK	51202080302	WASHINGTON	INW0832_T1002	CLIFTY CREEK	PCBS (FISH TISSUE)
WHITE RIVER, EAST FORK	51202080304	LAWRENCE	INW0834_01	EAST FORK WHITE RIVER	PCBS (FISH TISSUE)
WHITE RIVER, EAST FORK	51202080304	LAWRENCE	INW0834_02	EAST FORK WHITE RIVER	PCBS (FISH TISSUE)
WHITE RIVER, WEST FORK	51202080402	JACKSON	INW0842_01	LITTLE SALT CREEK	E. COLI
WHITE RIVER, WEST FORK	51202080402	JACKSON	INW0842_02	LITTLE SALT CREEK	E. COLI
WHITE RIVER, WEST FORK	51202080404	BROWN	INW0844_01	SOUTH FORK SALT CREEK	DISSOLVED OXYGEN
WHITE RIVER, WEST FORK	51202080404	BROWN	INW0844_01	SOUTH FORK SALT CREEK	IMPAIRED BIOTIC COMMUNITIES
WHITE RIVER, EAST FORK	51202080701	BROWN	INW0871_T1004A	CROOKED CREEK	E. COLI
WHITE RIVER, EAST FORK	51202080802	MONROE	INW0882_01	CLEAR CREEK	PCBS (FISH TISSUE)
WHITE RIVER, EAST FORK	51202080803	MONROE	INW0883_01	CLEAR CREEK	E. COLI
WHITE RIVER, EAST FORK	51202080803	MONROE	INW0883_01	CLEAR CREEK	PCBS (FISH TISSUE)
WHITE RIVER, EAST FORK	51202080803	MONROE	INW0883_02	CLEAR CREEK	E. COLI
WHITE RIVER, EAST FORK	51202080803	MONROE	INW0883_02	CLEAR CREEK	PCBS (FISH TISSUE)
WHITE RIVER, EAST FORK	51202080804	LAWRENCE	INW0884_T1002	HENDERSON CREEK	IMPAIRED BIOTIC COMMUNITIES
WHITE RIVER, EAST FORK	51202080806	MONROE	INW0886_01	SALT CREEK	TOTAL MERCURY (FISH TISSUE)
WHITE RIVER, EAST FORK	51202080806	LAWRENCE	INW0886_02	SALT CREEK	TOTAL MERCURY (FISH TISSUE)
WHITE RIVER, EAST FORK	51202080806	LAWRENCE	INW0886_02	SALT CREEK	PCBS (FISH TISSUE)
WHITE RIVER, EAST FORK	51202080806	LAWRENCE	INW0886_03	SALT CREEK	PCBS (FISH TISSUE)
WHITE RIVER, EAST FORK	51202080806	LAWRENCE	INW0886_03	SALT CREEK	TOTAL MERCURY (FISH TISSUE)
WHITE RIVER, EAST FORK	51202080806	LAWRENCE	INW0886_04	SALT CREEK	PCBS (FISH TISSUE)
WHITE RIVER, EAST FORK	51202080806	LAWRENCE	INW0886_04	SALT CREEK	TOTAL MERCURY (FISH TISSUE)

BASIN	HYDROLOGIC UNIT CODE	COUNTY	ASSESSMENT UNIT ID	ASSESSMENT UNIT NAME	CAUSE OF IMPAIRMENT
WHITE RIVER, EAST FORK	51202080806	LAWRENCE	INW0886_T1004	WOLF CREEK	IMPAIRED BIOTIC COMMUNITIES
WHITE RIVER, EAST FORK	51202080806	LAWRENCE	INW0886_T1007	PLEASANT RUN	PCBS (FISH TISSUE)
WHITE RIVER, EAST FORK	51202080806	LAWRENCE	INW0886_T1007	PLEASANT RUN	IMPAIRED BIOTIC COMMUNITIES
WHITE RIVER, EAST FORK	51202080807	LAWRENCE	INW0887_01	SALT CREEK	PCBS (FISH TISSUE)
WHITE RIVER, EAST FORK	51202080807	LAWRENCE	INW0887_01	SALT CREEK	TOTAL MERCURY (FISH TISSUE)
WHITE RIVER, WEST FORK	51202080902	LAWRENCE	INW0892_01	INDIAN CREEK	E. COLI
WHITE RIVER, WEST FORK	51202080902	LAWRENCE	INW0892_T1002	MITCHELL BRANCH	E. COLI
WHITE RIVER, WEST FORK	51202080903	LAWRENCE	INW0893_T1004	SPRING CREEK	E. COLI
WHITE RIVER, EAST FORK	51202080906	MARTIN	INW0896_01	INDIAN CREEK	TOTAL MERCURY (FISH TISSUE)
WHITE RIVER, EAST FORK	51202080906	MARTIN	INW0896_02	INDIAN CREEK	TOTAL MERCURY (FISH TISSUE)
WHITE RIVER, EAST FORK	51202081001	LAWRENCE	INW08A1_01	LEATHERWOOD CREEK	E. COLI
WHITE RIVER, EAST FORK	51202081001	LAWRENCE	INW08A1_02	SOUTH FORK LEATHERWOOD CREEK	E. COLI
WHITE RIVER, EAST FORK	51202081002	LAWRENCE	INW08A2_01	EAST FORK WHITE RIVER	PCBS (FISH TISSUE)
WHITE RIVER, EAST FORK	51202081003	LAWRENCE	INW08A3_01	EAST FORK WHITE RIVER	PCBS (FISH TISSUE)
WHITE RIVER, EAST FORK	51202081003	LAWRENCE	INW08A3_T1001	LEATHERWOOD CREEK	DISSOLVED OXYGEN
WHITE RIVER, EAST FORK	51202081003	LAWRENCE	INW08A3_T1001	LEATHERWOOD CREEK	E. COLI
WHITE RIVER, EAST FORK	51202081003	LAWRENCE	INW08A3_T1003	SPIDER CREEK	DISSOLVED OXYGEN
WHITE RIVER, EAST FORK	51202081003	LAWRENCE	INW08A3_T1003	SPIDER CREEK	E. COLI
WHITE RIVER, EAST FORK	51202081005	LAWRENCE	INW08A5_01	EAST FORK WHITE RIVER	PCBS (FISH TISSUE)
WHITE RIVER, WEST FORK	51202081005	LAWRENCE	INW08A5_01	EAST FORK WHITE RIVER	E. COLI
WHITE RIVER, EAST FORK	51202081006	MARTIN	INW08A6_01	EAST FORK WHITE RIVER	IMPAIRED BIOTIC COMMUNITIES
WHITE RIVER, EAST FORK	51202081006	LAWRENCE	INW08A6_01	EAST FORK WHITE RIVER	PCBS (FISH TISSUE)
WHITE RIVER, WEST FORK	51202081103	MARTIN	INW08B3_01	BOGGS CREEK	E. COLI
WHITE RIVER, EAST FORK	51202081103	MARTIN	INW08B3_02	BOGGS CREEK	E. COLI
WHITE RIVER, EAST FORK	51202081103	MARTIN	INW08B3_03	BOGGS CREEK	E. COLI
WHITE RIVER, EAST FORK	51202081205	ORANGE	INW08C5_01	LOST RIVER	E. COLI

BASIN	HYDROLOGIC UNIT CODE	COUNTY	ASSESSMENT UNIT ID	ASSESSMENT UNIT NAME	CAUSE OF IMPAIRMENT
WHITE RIVER, EAST FORK	51202081303	ORANGE	INW08D3_01	LICK CREEK	E. COLI
WHITE RIVER, EAST FORK	51202081303	ORANGE	INW08D3_02	LICK CREEK	E. COLI
WHITE RIVER, EAST FORK	51202081304	ORANGE	INW08D4_01	FRENCH LICK CREEK	E. COLI
WHITE RIVER, EAST FORK	51202081304	ORANGE	INW08D4_T1010	FRENCH LICK CREEK - UNNAMED TRIBUTARY	E. COLI
WHITE RIVER, EAST FORK	51202081304	ORANGE	INW08D4_T1010	FRENCH LICK CREEK - UNNAMED TRIBUTARY	IMPAIRED BIOTIC COMMUNITIES
WHITE RIVER, WEST FORK	51202081305	ORANGE	INW08D5_01	LOST RIVER	IMPAIRED BIOTIC COMMUNITIES
WHITE RIVER, WEST FORK	51202081305	ORANGE	INW08D5_01	LOST RIVER	E. COLI
WHITE RIVER, EAST FORK	51202081305	ORANGE	INW08D5_02	LOST RIVER	E. COLI
WHITE RIVER, EAST FORK	51202081305	ORANGE	INW08D5_03	LOST RIVER	E. COLI
WHITE RIVER, EAST FORK	51202081307	MARTIN	INW08D7_01	LOST RIVER	E. COLI
WHITE RIVER, EAST FORK	51202081308	MARTIN	INW08D8_01	LOST RIVER	E. COLI
WHITE RIVER, EAST FORK	51202081308	MARTIN	INW08D8_T1003	LOST RIVER - UNNAMED TRIBUTARY (HARNER HOLLOW)	IMPAIRED BIOTIC COMMUNITIES
WHITE RIVER, EAST FORK	51202081308	MARTIN	INW08D8_T1003	LOST RIVER - UNNAMED TRIBUTARY (HARNER HOLLOW)	DISSOLVED OXYGEN
WHITE RIVER, EAST FORK	51202081402	LAWRENCE	INW08E2_01	BEAVER CREEK	IMPAIRED BIOTIC COMMUNITIES
WHITE RIVER, EAST FORK	51202081403	MARTIN	INW08E3_01	BEAVER CREEK	DISSOLVED OXYGEN
WHITE RIVER, EAST FORK	51202081403	MARTIN	INW08E3_T1001	BEAVER CREEK - UNNAMED TRIBUTARY	DISSOLVED OXYGEN
WHITE RIVER, EAST FORK	51202081404	MARTIN	INW08E4_01	EAST FORK WHITE RIVER	PCBS (FISH TISSUE)
WHITE RIVER, EAST FORK	51202081404	MARTIN	INW08E4_02	EAST FORK WHITE RIVER	PCBS (FISH TISSUE)
WHITE RIVER, EAST FORK	51202081404	MARTIN	INW08E4_T1001	INDIAN CREEK	TOTAL MERCURY (FISH TISSUE)
WHITE RIVER, EAST FORK	51202081406	MARTIN	INW08E6_01	EAST FORK WHITE RIVER	PCBS (FISH TISSUE)
WHITE RIVER, EAST FORK	51202081407	MARTIN	INW08E7_01	EAST FORK WHITE RIVER	PCBS (FISH TISSUE)
WHITE RIVER, WEST FORK	51202081502	DUBOIS	INW08F2_01	LOWER EAST FORK WHITE RIVER	E. COLI
WHITE RIVER, EAST FORK	51202081502	MARTIN	INW08F2_01	LOWER EAST FORK WHITE RIVER	IMPAIRED BIOTIC COMMUNITIES
WHITE RIVER, EAST FORK	51202081502	MARTIN	INW08F2_01	LOWER EAST FORK WHITE RIVER	PCBS (FISH TISSUE)
WHITE RIVER, EAST FORK	51202081504	DAVIESS	INW08F4_01	EAST FORK WHITE RIVER	PCBS (FISH TISSUE)
WHITE RIVER, EAST FORK	51202081504	DUBOIS	INW08F4_02	EAST FORK WHITE RIVER	PCBS (FISH TISSUE)

BASIN	HYDROLOGIC UNIT CODE	COUNTY	ASSESSMENT UNIT ID	ASSESSMENT UNIT NAME	CAUSE OF IMPAIRMENT
WHITE RIVER, EAST FORK	51202081504	DAVIESS	INW08F4_T1001	SUGAR CREEK	E. COLI
WHITE RIVER, EAST FORK	51202081504	DAVIESS	INW08F4_T1001	SUGAR CREEK	DISSOLVED OXYGEN
WHITE RIVER, EAST FORK	51202081504	DAVIESS	INW08F4_T1002	EAST FORK WHITE RIVER - UNNAMED TRIBUTARY	DISSOLVED OXYGEN
WHITE RIVER, EAST FORK	51202081504	DAVIESS	INW08F4_T1002	EAST FORK WHITE RIVER - UNNAMED TRIBUTARY	E. COLI
WHITE RIVER, EAST FORK	51202081506	DUBOIS	INW08F6_01	EAST FORK WHITE RIVER	PCBS (FISH TISSUE)
WHITE RIVER, EAST FORK	51202081508	PIKE	INW08F8_01	EAST FORK WHITE RIVER	PCBS (FISH TISSUE)
WHITE RIVER, EAST FORK	51202081509	PIKE	INW08F9_01	EAST FORK WHITE RIVER	PCBS (FISH TISSUE)
WHITE RIVER, EAST FORK	5120208160060	ORANGE	INW08G6_02	LICK CREEK	E. COLI
WHITE RIVER, EAST FORK	5120208170060	MONROE	INW08P1024_00	MONROE RESERVOIR (LOWER)	ALGAE
WHITE RIVER, EAST FORK	5120208170060	MONROE	INW08P1024_00	MONROE RESERVOIR (LOWER)	TASTE AND ODOR
WHITE RIVER, EAST FORK	5120208170060	MONROE	INW08P1024_00	MONROE RESERVOIR (LOWER)	TOTAL MERCURY (FISH TISSUE)
WHITE RIVER, EAST FORK	5120208010050	WASHINGTON	INW08P1051_00	JOHN HAYS LAKE	ALGAE
WHITE RIVER, EAST FORK	5120208010050	WASHINGTON	INW08P1051_00	JOHN HAYS LAKE	TASTE AND ODOR
WHITE RIVER, EAST FORK	5120208090010	MONROE	INW08P1111_00	WEIMER LAKE	TOTAL MERCURY (FISH TISSUE)
WHITE RIVER, EAST FORK	5120208080040	MONROE	INW08P1140_00	MONROE RESERVOIR (UPPER)	TASTE AND ODOR
WHITE RIVER, EAST FORK	5120208080040	MONROE	INW08P1140_00	MONROE RESERVOIR (UPPER)	TOTAL MERCURY (FISH TISSUE)
WHITE RIVER, EAST FORK	5120208080040	MONROE	INW08P1140_00	MONROE RESERVOIR (UPPER)	ALGAE

TMDL KEY	BASIN	HYDROLOGIC UNIT CODE	COUNTY	ASSESSMENT UNIT ID	ASSESSMENT UNIT NAME	CAUSE OF IMPAIRMENT
48	GREAT MIAMI RIVER	50800030502	FRANKLIN	ING0352_01	SALT CREEK	E. COLI
48	GREAT MIAMI RIVER	50800030603	FRANKLIN	ING0363_T1008	JIM RUN	E. COLI
48	GREAT MIAMI RIVER	50800030604	FRANKLIN	ING0364_01	PIPE CREEK	E. COLI
48	GREAT MIAMI RIVER	50800030604	FRANKLIN	ING0364_T1003	WALNUT FORK	E. COLI
48	GREAT MIAMI RIVER	50800030605	FRANKLIN	ING0365_02	WHITEWATER CANAL	E. COLI
48	GREAT MIAMI RIVER	50800030802	FRANKLIN	ING0382_01	BLUE CREEK	E. COLI
48	GREAT MIAMI RIVER	50800030802	FRANKLIN	ING0382_02	WOLF CREEK	E. COLI
48	GREAT MIAMI RIVER	50800030803	FRANKLIN	ING0383_02	BIG CEDAR CREEK	E. COLI
48	GREAT MIAMI RIVER	50800030803	FRANKLIN	ING0383_T1003	SLEEPY HOLLOW	E. COLI
48	GREAT MIAMI RIVER	50800030803	FRANKLIN	ING0383_T1004	BIG CEDAR CREEK-UNNAMED TRIBUTARY	E. COLI
48	GREAT MIAMI RIVER	50800030803	FRANKLIN	ING0383_T1005	POSSUM HOLLOW	E. COLI
48	GREAT MIAMI RIVER	50800030804	FRANKLIN	ING0384_01	WHITEWATER RIVER	E. COLI
48	GREAT MIAMI RIVER	50800030804	FRANKLIN	ING0384_T1003	RICHLAND CREEK	E. COLI
48	GREAT MIAMI RIVER	50800030806	DEARBORN	ING0386_01	WHITEWATER RIVER	E. COLI
48	GREAT MIAMI RIVER	50800030806	FRANKLIN	ING0386_02	JOHNSON FORK	E. COLI
48	GREAT MIAMI RIVER	50800030806	DEARBORN	ING0386_T1001	LOGAN CREEK	E. COLI
48	GREAT MIAMI RIVER	50800030806	FRANKLIN	ING0386_T1006	CRANES RUN	E. COLI
48	GREAT MIAMI RIVER	50800030806	FRANKLIN	ING0386_T1007	JOHNSON FORK - UNNAMED TRIBUTARY	E. COLI
48	GREAT MIAMI RIVER	50800030806	DEARBORN	ING0386_T1008	JOHNSON FORK - UNNAMED TRIBUTARY	E. COLI
48	GREAT MIAMI RIVER	50800030808	FRANKLIN	ING0388_01	SOURS RUN	E. COLI
48	GREAT MIAMI RIVER	50800030808	FRANKLIN	ING0388_T1005	SOURS RUN - UNNAMED TRIBUTARY	E. COLI
48	GREAT MIAMI RIVER	50800030808	FRANKLIN	ING0388_T1007	SATER RUN	E. COLI

TMDL KEY	BASIN	HYDROLOGIC UNIT CODE	COUNTY	ASSESSMENT UNIT ID	ASSESSMENT UNIT NAME	CAUSE OF IMPAIRMENT
48	GREAT MIAMI RIVER	50800030501	DECATUR	ING0351_01	SALT CREEK	E. COLI
48	GREAT MIAMI RIVER	50800030501	DECATUR	ING0351_T1001	SALT CREEK - UNNAMED TRIBUTARY	E. COLI
48	GREAT MIAMI RIVER	50800030501	DECATUR	ING0351_T1002	SALT CREEK - UNNAMED TRIBUTARY	E. COLI
48	GREAT MIAMI RIVER	50800030501	DECATUR	ING0351_T1003	SALT CREEK - UNNAMED TRIBUTARY	E. COLI
48	GREAT MIAMI RIVER	50800030502	DECATUR	ING0352_T1001	SALT CREEK - UNNAMED TRIBUTARY	E. COLI
48	GREAT MIAMI RIVER	50800030502	DECATUR	ING0352_T1002	SALT CREEK - UNNAMED TRIBUTARY	E. COLI
48	GREAT MIAMI RIVER	50800030502	DECATUR	ING0352_T1003	RIGHTHAND FORK SALT CREEK	E. COLI
48	GREAT MIAMI RIVER	50800030502	DECATUR	ING0352_T1004	RIGHTHAND FORK SALT CREEK - UNNAMED TRIBUTARY	E. COLI
48	GREAT MIAMI RIVER	50800030502	DECATUR	ING0352_T1005	RIGHTAND FORK SALT CREEK - UNNAMED TRIBUTARY	E. COLI
48	GREAT MIAMI RIVER	50800030502	FRANKLIN	ING0352_T1006	RIGHTHAND FORK SALT CREEK	E. COLI
48	GREAT MIAMI RIVER	50800030502	FRANKLIN	ING0352_T1006	RIGHTHAND FORK SALT CREEK	IMPAIRED BIOTIC COMMUNITIES
48	GREAT MIAMI RIVER	50800030502	FRANKLIN	ING0352_T1006	RIGHTHAND FORK SALT CREEK	NUTRIENTS
48	GREAT MIAMI RIVER	50800030503	RUSH	ING0353_01	BULL FORK	E. COLI
48	GREAT MIAMI RIVER	50800030503	FRANKLIN	ING0353_02	BULL FORK	E. COLI
48	GREAT MIAMI RIVER	50800030503	FRANKLIN	ING0353_T1001	BULL FORK - UNNAMED TRIBUTARY	E. COLI
48	GREAT MIAMI RIVER	50800030503	RUSH	ING0353_T1002	BULL FORK - UNNAMED TRIBUTARY	E. COLI
48	GREAT MIAMI RIVER	50800030503	DECATUR	ING0353_T1003	BULL FORK - UNNAMED TRIBUTARY	E. COLI
48	GREAT MIAMI RIVER	50800030503	DECATUR	ING0353_T1004	BULL FORK - UNNAMED RIBUTARY	E. COLI
48	GREAT MIAMI RIVER	50800030503	FRANKLIN	ING0353_T1005	BULL FORK - UNNAMED RIBUTARY	E. COLI
48	GREAT MIAMI RIVER	50800030503	FRANKLIN	ING0353_T1007	BULL FORK - UNNAMED TRIBUTARY	E. COLI
48	GREAT MIAMI RIVER	50800030504	FRANKLIN	ING0354_02	LITTLE SALT CREEK	E. COLI
48	GREAT MIAMI RIVER	50800030504	FRANKLIN	ING0354_T1002	LITTLE SALT CREEK, SOUTH FORK	E. COLI
48	GREAT MIAMI RIVER	50800030504	FRANKLIN	ING0354_T1003	LITTLE SALT CREEK, SOUTH FORK	E. COLI
48	GREAT MIAMI RIVER	50800030504	FRANKLIN	ING0354_T1004	LITTLE SALT CREEK, SOUTH FORK - UNNAMED TRIBUTARY	E. COLI
48	GREAT MIAMI RIVER	50800030505	FRANKLIN	ING0355_01	SALT CREEK	E. COLI
48	GREAT MIAMI RIVER	50800030505	FRANKLIN	ING0355_T1001	HARVEY BRANCH	E. COLI
48	GREAT MIAMI RIVER	50800030505	FRANKLIN	ING0355_T1002	HARVEY BRANCH	E. COLI
48	GREAT MIAMI RIVER	50800030505	FRANKLIN	ING0355_T1003	HARVEY BRANCH - UNNAMED TRIBUTARY	E. COLI
48	GREAT MIAMI RIVER	50800030505	FRANKLIN	ING0355_T1004	BACHELORS RUN	E. COLI
48	GREAT MIAMI RIVER	50800030601	DEARBORN	ING0361_02	PIPE CREEK	E. COLI
48	GREAT MIAMI RIVER	50800030601	RIPLEY	ING0361_T1003	PIPE CREEK - UNNAMED TRIBUTARY	E. COLI
48	GREAT MIAMI RIVER	50800030601	RIPLEY	ING0361_T1004	PIPE CREEK - UNNAMED TRIBUTARY	E. COLI
48	GREAT MIAMI RIVER	50800030601	RIPLEY	ING0361_T1005	PIPE CREEK - UNNAMED TRIBUTARY	E. COLI
48	GREAT MIAMI RIVER	50800030601	RIPLEY	ING0361_T1006	PIPE CREEK - UNNAMED TRIBUTARY	E. COLI
48	GREAT MIAMI RIVER	50800030601	RIPLEY	ING0361_T1006A	PIPE CREEK - UNNAMED TRIBUTARY	E. COLI
48	GREAT MIAMI RIVER	50800030601	RIPLEY	ING0361_T1007	PIPE CREEK - UNNAMED TRIBUTARY	E. COLI
48	GREAT MIAMI RIVER	50800030601	RIPLEY	ING0361_T1008	PIPE CREEK - UNNAMED TRIBUTARY	E. COLI
48	GREAT MIAMI RIVER	50800030601	FRANKLIN	ING0361_T1009	PIPE CREEK - UNNAMED TRIBUTARY	E. COLI
48	GREAT MIAMI RIVER	50800030602	FRANKLIN	ING0362_02A	CLEAR CREEK - UNNAMED TRIBUTARY	E. COLI
48	GREAT MIAMI RIVER	50800030602	FRANKLIN	ING0362_T1002	CLEAR CREEK - UNNAMED TRIBUTARY	E. COLI
48	GREAT MIAMI RIVER	50800030602	RIPLEY	ING0362_T1003	CLEAR CREEK - UNNAMED TRIBUTARY	E. COLI
48	GREAT MIAMI RIVER	50800030602	FRANKLIN	ING0362_T1004	CLEAR CREEK - UNNAMED TRIBUTARY	E. COLI
48	GREAT MIAMI RIVER	50800030603	FAYETTE	ING0363_01	DUCK CREEK	E. COLI
48	GREAT MIAMI RIVER	50800030603	FRANKLIN	ING0363_02	DUCK CREEK	E. COLI
48	GREAT MIAMI RIVER	50800030603	FAYETTE	ING0363_T1001	DUCK CREEK - UNNAMED TRIBUTARY	E. COLI
48	GREAT MIAMI RIVER	50800030603	FRANKLIN	ING0363_T1002	DUCK CREEK - UNNAMED TRIBUTARY	E. COLI

TMDL KEY	BASIN	HYDROLOGIC UNIT CODE	COUNTY	ASSESSMENT UNIT ID	ASSESSMENT UNIT NAME	CAUSE OF IMPAIRMENT
48	GREAT MIAMI RIVER	50800030603	FRANKLIN	ING0363_T1003	DUCK CREEK - UNNAMED TRIBUTARY	E. COLI
48	GREAT MIAMI RIVER	50800030603	FRANKLIN	ING0363_T1004	DUCK CREEK - UNNAMED TRIBUTARY	E. COLI
48	GREAT MIAMI RIVER	50800030603	FRANKLIN	ING0363_T1005	DUCK CREEK - UNNAMED TRIBUTARY	E. COLI
48	GREAT MIAMI RIVER	50800030603	FRANKLIN	ING0363_T1006	DUCK CREEK - UNNAMED TRIBUTARY	E. COLI
48	GREAT MIAMI RIVER	50800030603	FRANKLIN	ING0363_T1007	DUCK CREEK - UNNAMED TRIBUTARY	E. COLI
48	GREAT MIAMI RIVER	50800030603	FRANKLIN	ING0363_T1009	DUCK CREEK - UNNAMED TRIBUTARY	E. COLI
48	GREAT MIAMI RIVER	50800030603	FRANKLIN	ING0363_T1010	LITTLE DUCK CREEK	E. COLI
48	GREAT MIAMI RIVER	50800030604	FRANKLIN	ING0364_02	PIPE CREEK	E. COLI
48	GREAT MIAMI RIVER	50800030604	FRANKLIN	ING0364_T1001	PIPE CREEK - UNNAMED TRIBUTARY	E. COLI
48	GREAT MIAMI RIVER	50800030604	FRANKLIN	ING0364_T1002	RUSSELL BRANCH	E. COLI
48	GREAT MIAMI RIVER	50800030605	FRANKLIN	ING0365_01	WHITEWATER RIVER	E. COLI
48	GREAT MIAMI RIVER	50800030605	FRANKLIN	ING0365_T1003	MCCARTY'S RUN	E. COLI
48	GREAT MIAMI RIVER	50800030801	DEARBORN	ING0381_01	BLUE CREEK	E. COLI
48	GREAT MIAMI RIVER	50800030803	FRANKLIN	ING0383_01	BIG CEDAR CREEK	E. COLI
48	GREAT MIAMI RIVER	50800030204	FRANKLIN	ING0384_T1001	LITTLE CEDAR CREEK	E. COLI
48	GREAT MIAMI RIVER	50800030806	DEARBORN	ING0386_T1002	LOGAN CREEK - UNNAMED TRIBUTARY	E. COLI
48	GREAT MIAMI RIVER	50800030806	FRANKLIN	ING0386_T1006A	CRANES RUN - UNNAMED TRIBUTARY	E. COLI
48	GREAT MIAMI RIVER	50800030807	FRANKLIN	ING0387_02	DRY FORK, WHITEWATER RIVER	E. COLI

TMDL Key	Approval Date	TMDL Document Title
1	3/5/2001	Dissolved Oxygen and Ammonia TMDL Development for Kokomo Creek, Indiana: Final
2	3/1/2004	Trail Creek <i>Escherichia Coli</i> TMDL Report
3	3/31/2004	Fall Creek TMDL Study
4	3/31/2004	Pleasant Run and Bean Creek TMDL Study
5		White River TMDL Study
6	4/9/2004	West Fork White River, Muncie to Hamilton-Marion County Line TMDL for <i>E. coli</i> Bacteria: TMDL Report
7	7/21/2004	Total Maximum Daily Load for <i>Escherichia coli</i> (<i>E. coli</i>) for the St. Joseph River, Elkhart and St. Joseph Counties
8		Lake Michigan Shoreline TMDL for <i>E. coli</i> Bacteria
9		Salt Creek E. coli TMDL
10	12/13/2004	Total Maximum Daily Load (TMDL) for Escherichia coli (E. coli) for the Prairie Creek Watershed, Daviess County
11		Little Calumet and Portage Burns Waterway TMDL for <i>E. coli</i> Bacteria
12	3/28/2005	Total Maximum Daily Load for Escherichia coli (E. coli) for the Lower Eel River Watershed Clay, Owen, Greene, Vigo, and Sullivan Counties
13	3/31/2005	Total Maximum Daily Load for Escherichia coli (E. coli) For the Upper Mill Creek Watershed, Hendricks, Putnam, Morgan, and Owen Counties
14	4/5/2005	Total Maximum Daily Load for Escherichia coli (E. coli) for the Kessinger Ditch Watershed, Knox County Total Maximum Daily Load (TMDL) for Escherichia coli (E. coli) for the Kessinger Ditch Watershed, Martin, Daviese, and Croppe Counties
15 16	4/29/2005	Total Maximum Daily Load (TMDL) for Escherichia coli (E. coli) for the First Creek Watershed, Martin, Daviess, and Greene Counties Total Maximum Daily Load for Escherichia coli (E. coli) for the Indian Creek Watershed, Martin, Daviess, and Greene Counties
-	7/19/2005 7/21/2005	Total Maximum Daily Load for <i>Escherichia coli (E. coli)</i> for the Indian Creek Watershed, Morgan and Johnson County Total Maximum Daily Load for <i>Escherichia coli (E. coli)</i> for the Middle West Fork White River Watershed, Morgan, Owen, and Greene Counties
17 18	9/22/2005	Total Maximum Daily Load for Escherichia coli (E. coli) for the Flatrock-Haw Creek Watershed in Henry, Fayette, Rush, Decatur, Shelby, and Bartholomew Counties
19	3/1/2006	Total Maximum Daily Load for Escherichia coli (E. coli) for the Lambs Creek Watershed, Morgan County
20	4/2/2006	Total Maximum Daily Load for Escherichia coli (E. coli) for the Beanblossom Creek Watershed, Brown and Monroe Counties
21	6/8/2006	Total Maximum Daily Load for Escherichia coli (E. coli) For the Plummer Creek Watershed, Greene County
22	7/31/2006	Total Maximum Daily Load for <i>E. coli</i> Impairment Big Blue River Watershed, Henry and Rush Counties
23	8/3/2006	Total Maximum Daily Load for Escherichia coli (E. coli) for the Richland Creek Watershed, Greene, Monroe, and Owen Counties
24	8/21/2006	Total Maximum Daily Load for <i>E. coli</i> Impairment St. Marys River Watershed and Maumee River, Adams and Allen Counties
25	9/22/2006	Total Maximum Daily Load for Impaired Biotic Communities and Nutrients for the Blue Creek/Habegger Ditch and Yellow Creek Watersheds, Adams County
26	9/22/2006	Wabash River Nutrient and Pathogen TMDL Development: Public Review Draft
27	5/14/2007	Total Maximum Daily Load for Escherichia coli (E. coli) for the Sugar Creek Watershed, Hancock, Henry, Johnson, Madison, and Shelby Counties
28	7/16/2007	Limberlost Creek Watershed Sediment and Nutrient TMDL Development: Public Review Draft
29	7/26/2007	Total Maximum Daily Load for Escherichia coli (E. coli) for the East Fork Whitewater River Watershed, Wayne, Union, Fayette, and Franklin Counties
30	8/16/2007	Total Maximum Daily Load for Escherichia coli (E. coli) West Fork White River (WFWR) Owen County Tributary Watershed - Owen, Greene, and Monroe Counties
31	4/23/2008	Duck Creek, Pipe Creek, Killbuck Creek, and Stony Creek TMDLs for <i>E. coli</i> Bacteria: Final TMDL Report
32		South Fork Wildcat Creek Watershed Pathogen, Sediment, and Nutrient TMDL Development
33		Final Total Maximum Daily Load for Escherichia coli (E. coli) For the West Fork Whitewater Watershed, Randolph, Wayne, Fayette, Henry, and Franklin Counties
34	9/29/2009	Total Maximum Daily Load Report for the Kankakee/Iroquois Watershed: Final
35	9/24/2010	Total Maximum Daily Load for Escherichia coli (E. coli) for the Upper Wildcat Creek Watershed, Howard, Tipton, Grant, and Madison Counties
36	9/24/2010	Total Maximum Daily Load for Escherichia coli (E. coli) for the Middle Fork Wildcat Creek Watershed, Clinton, Carroll, Tippecanoe, and Howard Counties
37	9/24/2010	Total Maximum Daily Load for Escherichia coli (E. coli) for the Lower Wildcat Creek Watershed, Carroll, Clinton, Howard, Tippecanoe, and Tipton Counties
38	9/20/2010	Total Maximum Daily Load for Escherichia coli (E. coli) for the Galena River Watershed, La Porte and St. Joseph Counties
39	9/7/2011	Total Maximum Daily Load for Escherichia coli (E. coli) in the Highland-Pigeon Creek Watershed and Total Phosphorous for Hurricane Creek, Gibson, Pike, Vanderburgh, Posey, and Warrick Counties
40	9/30/2011	Total Maximum Daily Load for <i>Escherichia coli (E. coli)</i> in the Cicero Creek Watershed, Hamilton, Tipton, Boone and Clinton Counties Total Maximum Daily Load for <i>Escherichia coli (E. coli)</i> in the Upper White River Headwaters Watershed in Randolph, Delaware, and Henry Counties
41	9/7/2012	Total Maximum Daily Load for Escherichia coli (E. coli) in the Opper White River Headwaters Watershed in Randolph, Delaware, and Henry Counties Total Maximum Daily Load for Escherichia coli (E. coli) and Impaired Biotic Communities (IBC) in the Salt Creek Watershed in Porter County
42		Pigeon River Watershed Total Maximum Daily Load Study for E. Coli and Impaired Biotic Community (IBC) Pigeon River Watershed Total Maximum Daily Load Study for E. Coli and Impaired Biotic Community (IBC)
43		Escherichia coli and Impaired Biotic Community Total Maximum Daily Load Report for the Big Raccoon Creek Watershed
-		
45 46	9/20/2013	Escherichia coli (E. coli) Total Maximum Daily Load Report for the Otter Creek Watershed Escherichia coli (E. coli) Total Maximum Daily Load Report for the Lower Big Blue River Watershed

TMDL Key	Approval Date	TMDL Document Title
47	9/26/2014	Total Maximum Daily Load Report for the Deep River-Portage Burns Watershed
48	9/30/2015	Total Maximum Daily Load for the Southern Whitewater River Watershed

	Hydrologic Unit Code		Assessment Unit ID (Approved TMDL)		Assessment Unit ID (Updated)		Cause of Impairment			INTERNAL NOTES HUC
UPPER WABASH RIVER UPPER WABASH RIVER	51201070108	HOWARD	INB071B_T1007	KOKOMO CREEK - HEADWATERS	INB0718_01	KOKOMO CREEK	AMMONIA DISSOLVED OXYGEN	2006	1	
	51201070108 51201070108	HOWARD	INB071B_T1007 INB071B_T1007	KOKOMO CREEK - HEADWATERS KOKOMO CREEK - HEADWATERS	INB0718_01 INB0718_02	KOKOMO CREEK KOKOMO CREEK	AMMONIA	2002	1	
	51201070108	HOWARD	INB071B_T1007	KOKOMO CREEK - HEADWATERS	INB0718_02	KOKOMO CREEK	DISSOLVED OXYGEN	2002	1	
	40400010103	LAPORTE	INC0172_00		INC0113_01	TRAIL CREEK, WEST BRANCH	E. COLI	2006	2	
	40400010103	LAPORTE	INC0172_T1073		INC0113_02	TRAIL CREEK, WEST BRANCH	E. COLI	2006	2	
	40400010103	LAPORTE	INC0172_00	WEST BRANCH TRAIL CREEK AND OTHER TRIBS	INC0113_T1001	NORRIS DITCH	E. COLI	2006	2	
	40400010103 40400010103	LAPORTE	INC0172_00 INC0172_00	WEST BRANCH TRAIL CREEK AND OTHER TRIBS WEST BRANCH TRAIL CREEK AND OTHER TRIBS	INC0113_T1002 INC0113_T1003	KEIFFER DITCH TRAIL CREEK, WEST BRANCH - UNNAMED TRIBUTARY	E. COLI	2006	2	
	40400010103	LAPORTE	INC0172_00		INC0113_T1003	TRAIL CREEK, WEST BRANCH - UNNAMED TRIBUTARY	E. COLI	2006	2	
	40400010103	LAPORTE	INC0172_T1073		INC0113_T1005	WATERFORD CREEK	E. COLI	2006	2	
	40400010103	LAPORTE	INC0172_00	WEST BRANCH TRAIL CREEK AND OTHER TRIBS	INC0113_T1006	WOLF RUN	E. COLI	2006	2	
	40400010104	LAPORTE	INC0171_T1004		INC0114_01	BERLIEN DITCH	E. COLI	2006	2	
	40400010104	LAPORTE	INC0171_T1011		INC0114_01	TRAIL CREEK, EAST BRANCH	E. COLI	2006	2	
	40400010104 40400010104	LAPORTE	INC0171_T1008 INC0171_T1005		INC0114_01 INC0114_01	TRAIL CREEK, EAST BRANCH TRAIL CREEK, EAST BRANCH	E. COLI	2006	2	
	40400010104	LAPORTE	INC0171_02		INC0114_01	TRAIL CREEK, EAST BRANCH	E. COLI	2006	2	
	40400010104	LAPORTE	INC0171_01		INC0114_01	TRAIL CREEK, EAST BRANCH	E. COLI	2006	2	
	40400010104	LAPORTE	INC0171_T1072		INC0114_01	TRAIL CREEK, EAST BRANCH	E. COLI	2006	2	
	40400010105	LAPORTE	INC0173_T1020		INC0115_01	TRAIL CREEK	E. COLI	2006	2	
WHITE RIVER, WEST FORK WHITE RIVER, WEST FORK	51202010901	HAMILTON HAMILTON	INW01B3_00 INW01B4_00		INW0191_01 INW0193_T1001	MUD CREEK SAND CREEK	E. COLI	2004	3	
WHITE RIVER, WEST FORK		MARION	INW0184_00		INW0193_01	MUD CREEK	E. COLI	2004	3	
WHITE RIVER, WEST FORK		MARION	INW01B2_T1049		INW0194_01	FALL CREEK	E. COLI	2006	3	
WHITE RIVER, WEST FORK		MARION	INW01B5_T1050		INW0194_02	FALL CREEK	E. COLI	2006	3	
WHITE RIVER, WEST FORK		MARION	INW01B6_T1051	FALL CREEK	INW0194_03	FALL CREEK	E. COLI	2006	3	
WHITE RIVER, WEST FORK WHITE RIVER, WEST FORK		MARION MARION	INW01D2_T1058 INW01B2_00		INW0194_03 INW0194_T1001	FALL CREEK LAWRENCE CREEK	E. COLI	2004	3	
WHITE RIVER, WEST FORK		MARION	INW01B2_00		INW0194_T1001	DEVON CREEK	E. COLI	2004	3	
WHITE RIVER, WEST FORK		MARION	INW01D3_T1062	PLEASANT RUN	INW01C2_01	PLEASANT RUN	E. COLI	2006	4	
WHITE RIVER, WEST FORK	51202011202	MARION	INW01D4_T1063	PLEASANT RUN	INW01C2_02	PLEASANT RUN	E. COLI	2006	4	
WHITE RIVER, WEST FORK		MARION	INW01D3_T1062		INW01C2_02	PLEASANT RUN	E. COLI	2006	4	
WHITE RIVER, WEST FORK WHITE RIVER, WEST FORK		MARION MARION	INW0194_M1053 INW0195_M1054		INW01A3_01 INW01A6_01	WHITE RIVER WHITE RIVER	E. COLI	2004	5	
WHITE RIVER, WEST FORK		MARION	INW0195_M1054 INW0198_M1055		INW01A6_01	WHITE RIVER	E. COLI	2004	5	
WHITE RIVER, WEST FORK		MARION	INW0198_M1118		INW01A6_02	WHITE RIVER	E. COLI	2006	5	
WHITE RIVER, WEST FORK		MARION	INW01D2_M1059	WHITE RIVER	INW01C1_01	WHITE RIVER	E. COLI	2006	5	
WHITE RIVER, WEST FORK		MARION	INW01DA_M1077		INW01C5_01	WHITE RIVER	E. COLI	2006	5	
WHITE RIVER, WEST FORK		MARION MARION	INW01D6_M1075		INW01C5_01	WHITE RIVER WHITE RIVER	E. COLI	2006	5	
WHITE RIVER, WEST FORK WHITE RIVER, WEST FORK		MARION	INW01D4_M1060 INW01D8_M1076		INW01C5_01 INW01C5_02	WHITE RIVER	E. COLI	2006	5	
WHITE RIVER, WEST FORK		DELAWARE	INW011D_T1009		INW011B_01	WHITE RIVER	E. COLI	2006	6	
WHITE RIVER, WEST FORK	51202010305	DELAWARE	INW0126_T1010	WHITE RIVER	INW0135_01	WHITE RIVER	E. COLI	2006	6	
WHITE RIVER, WEST FORK		DELAWARE	INW0131_T1013		INW0135_01	WHITE RIVER	E. COLI	2006	6	
WHITE RIVER, WEST FORK		MADISON	INW0132_T1014		INW0136_01	WHITE RIVER	E. COLI	2006	Б с	
WHITE RIVER, WEST FORK WHITE RIVER, WEST FORK		MADISON HAMILTON	INW0133_T1015 INW014A_T1019	White River - Chesterfield to Anderson WHITE RIVER-PERKINSVILLE	INW0138_01 INW013A_02	WHITE RIVER WHITE RIVER	E. COLI	2006	6	
WHITE RIVER, WEST FORK		MADISON	INW0148_T1018		INW013A_01	WHITE RIVER	E. COLI	2006	6	
WHITE RIVER, WEST FORK		HAMILTON	INW0172_T1032		INW0171_02	WHITE RIVER	E. COLI	2006	6	
WHITE RIVER, WEST FORK		HAMILTON	INW0173_T1033		INW0175_01	WHITE RIVER	E. COLI	2006	6	
WHITE RIVER, WEST FORK		HAMILTON	INW0191_M1038		INW0175_02	WHITE RIVER	E. COLI	2006	6	
WHITE RIVER, WEST FORK WHITE RIVER, WEST FORK		HAMILTON HAMILTON	INW0192_M1052		INW01A2_01	WHITE RIVER WHITE RIVER	E. COLI	2006	6	
,	40500012202	ELKHART	INW0171_T1027 INJ01P1_M1007		INW0171_01 INJ01N2_04	ST. JOSEPH RIVER	E. COLI	2006	7	
	40500012202	ST. JOSEPH	INJ01T1_M1006		INJ01N3_01	ST. JOSEPH RIVER	E. COLI	2006	7	
GREAT LAKES	40500012204	ST. JOSEPH	INJ01T2_M1005			ST. JOSEPH RIVER	E. COLI	2006	7	
	40500012205	ST. JOSEPH	INJ01T3_M1004		INJ01N5_01	ST. JOSEPH RIVER	E. COLI	2006	7	
	40500012207	ST. JOSEPH	INJ01T4_M1003		INJ01N7_01	ST. JOSEPH RIVER	E. COLI	2006	7	
	40500012208 40400010102	ST. JOSEPH LAPORTE	INJ01T6_M1001 INC0191G_G1092		INJ01N8_01 INC0112G_G1092	ST. JOSEPH RIVER MICHIGAN, LAKE	E. COLI	2006	/ R	
	40400010102	LAKE	INC0121G_G1074		INC0163G_G1074	MICHIGAN, LAKE	E. COLI	2006	8	
	40400010603	LAKE	INC0121G_G1075		INC0163G_G1075	MICHIGAN, LAKE	E. COLI	2006	8	
	40400010603	PORTER	INC0181G_G1093		INC0163G_G1093	MICHIGAN, LAKE	E. COLI	2006	8	
GREAT LAKES	40400010301	PORTER	INC0151_T1012		INC0131_01	SALT CREEK	E. COLI	2006	9	
GREAT LAKES GREAT LAKES	40400010301 40400010302	PORTER PORTER	INC0151_T1012 INC0152_T1013		INC0131_02 INC0132_01	SALT CREEK SALT CREEK	E. COLI	2006	9	
	40400010302	PORTER	INC0152_T1015		INC0132_01	SALT CREEK	E. COLI	2006	9	
	40400010302	PORTER	INC0152_T1013		INC0132_03	SALT CREEK	E. COLI	2006	9	
GREAT LAKES	40400010303	PORTER	INC0155_T1017	SALT CREEK	INC0133_T1031	SALT CREEK	E. COLI	2006	9	
	40400010303	PORTER	INC0153_T1015		INC0133_T1030	SALT CREEK	E. COLI	2006	9	
GREAT LAKES WHITE RIVER, WEST FORK	40400010303	PORTER DAVIESS	INC0155_T1088		INC0133_T1033	SALT CREEK PRAIRIE CREEK	E. COLI	2006	10	Crosswalks map-verified - NEEDS FINAL RECHECK
WHITE RIVER, WEST FORK		DAVIESS	INW0284_T1049 INW0284_00	PRAIRIE CREEK FLAT CREEK	INW0271_01 INW0271_02	PRAIRIE CREEK FLAT CREEK	E. COLI	2006		Crosswalls map-verified - NEEDS FINAL RECHECK Crosswalls map-verified - NEEDS FINAL RECHECK
WHITE RIVER, WEST FORK		DAVIESS	INW0284_00		INW0271_02 INW0271_T1003	FLAT CREEK	E. COLI	2006		Closswalis map verified - NECO FINAL RECHECK Crosswalis map verified - NECO FINAL RECHECK
WHITE RIVER, WEST FORK	51202020702	DAVIESS	INW0281_T1044	PRAIRIE CREEK	INW0272_02	PRAIRIE CREEK	E. COLI	2006	10	Crosswalks map-verified - NEEDS FINAL RECHECK
WHITE RIVER, WEST FORK		DAVIESS	INW0281_00		INW0272_T1004	PRAIRIE CREEK - UNNAMED TRIBUTARY	E. COLI	2006		Crosswalks map-verified - NEEDS FINAL RECHECK
WHITE RIVER, WEST FORK		DAVIESS DAVIESS	INW0285_T1050		INW0273_01	PRAIRIE CREEK, SOUTH FORK	E. COLI	2006		Crosswalks map-werlfied - NEEDS FINAL RECHECK Crosswalks map-werlfied -
WHITE RIVER, WEST FORK WHITE RIVER, WEST FORK		DAVIESS	INW0285_00 INW0282_T1046		INW0273_02 INW0274_01	DRINKEN CREEK PRAIRIE CREEK, NORTH FORK	E. COLI	2006		Crosswalls map-verified - NEEDS FINAL RECHECK Crosswalls map-verified - NEEDS FINAL RECHECK
WHITE RIVER, WEST FORK		DAVIESS	INW0282_00		INW0274_01	PRAIRIE CREEK, NORTH FORK	E. COLI	2006		Crosswalls map-verified - NEEDS FINAL RECHECK
WHITE RIVER, WEST FORK	51202020704	DAVIESS	INW0282_00	PRAIRIE CREEK - UNNAMED TRIBUTARY	INW0274_T1003	PRAIRIE CREEK - UNNAMED TRIBUTARY	E. COLI	2006	10	Crosswalks map-verified - NEEDS FINAL RECHECK
WHITE RIVER, WEST FORK		DAVIESS	INW0282_00	BARNES BRANCH	INW0274_T1005	BARNES BRANCH	E. COLI	2006		Crosswalks map-verified - NEEDS FINAL RECHECK
WHITE RIVER, WEST FORK WHITE RIVER, WEST FORK		DAVIESS DAVIESS	INW0286_T1051 INW0286_T1051		INW0275_01 INW0275_02	PRAIRIE CREEK, SOUTH FORK PRAIRIE CREEK, SOUTH FORK	E. COLI	2006		Crosswalks map-werlfied - NEEDS FINAL RECHECK Crosswalks map-werlfied -
WHITE RIVER, WEST FORK WHITE RIVER, WEST FORK		DAVIESS	INW0286_T1051 INW0286_T1166		INW0275_02 INW0275_T1001	ANTIOCH CREEK	E. COLI	2006		Crosswalls map-verified - NEEDS FINAL RECHECK Crosswalls map-verified - NEEDS FINAL RECHECK
WHITE RIVER, WEST FORK		DAVIESS	INW0286_T1167		INW0275_T1001	EAGEN DITCH	E. COLI	2006		Closswalis map verified - NECO FINAL RECHECK Crosswalis map verified - NECO FINAL RECHECK
WHITE RIVER, WEST FORK	51202020706	DAVIESS	INW0283_T1047	PRAIRIE CREEK, NORTH FORK	INW0276_01	PRAIRIE CREEK, NORTH FORK	E. COLI	2006	10	Crosswalks map-verified - NEEDS FINAL RECHECK
WHITE RIVER, WEST FORK		DAVIESS	INW0283_00		INW0276_01	PRAIRIE CREEK, NORTH FORK	E. COLI	2006		Crosswalks map-verified - NEEDS FINAL RECHECK
WHITE RIVER, WEST FORK		DAVIESS	INW0283_T1047		INW0276_02	PRAIRIE CREEK, NORTH FORK	E. COLI	2006		Crosswalks map-werlified - NEEDS FINAL RECHECK Crosswalks map-werlified - NEEDS FINAL RECHECK
WHITE RIVER, WEST FORK WHITE RIVER, WEST FORK		DAVIESS DAVIESS	INW0283_00 INW0287_T1063		INW0276_T1001 INW0277_01	PRAIRIE CREEK, NORTH FORK - UNNAMED TRIBUTARY PRAIRIE CREEK	E. COLI	2006		Crosswalls map-verified - NEEDS FINAL RECHECK Crosswalls map-verified - NEEDS FINAL RECHECK
WHITE RIVER, WEST FORK		DAVIESS	INW0287_11063 INW0288_T1064		INW0277_01	PRAIRIE CREEK	E. COLI	2006		UGSWAIRS High-Verilled - NELDS FINAL RECHECK Crosswalls Rep-verified - NEEDS FINAL RECHECK
WHITE RIVER, WEST FORK		DAVIESS	INW0287_00		INW0277_T1001	PRAIRIE CREEK - UNNAMED TRIBUTARY	E. COLI	2006		Crosswalts map-verified - NEEDS FINAL RECHECK
WHITE RIVER, WEST FORK	51202020707	DAVIESS	INW0287_00	PRAIRIE CREEK - UNNAMED TRIBUTARY	INW0277_T1002	PRAIRIE CREEK - UNNAMED TRIBUTARY	E. COLI	2006	10	Crosswalks map-verified - NEEDS FINAL RECHECK
WHITE RIVER, WEST FORK		DAVIESS	INW0287_00		INW0277_T1003	PRAIRIE CREEK - UNNAMED TRIBUTARY	E. COLI	2006		Crosswalks map-verified - NEEDS FINAL RECHECK
	40400010401 40400010401	LAPORTE PORTER	INC0161_T1023 INC0161_T1023		INC0141_01 INC0141_T1002	LITTLE CALUMET RIVER, EAST ARM LITTLE CALUMET RIVER, EAST ARM - UNNAMED TRIBUTARY	E. COLI	2006		
	40400010401	PORTER	INC0161_11023		INC0141_11002 INC0142_01	LITTLE CALUMET RIVER, EAST ARM - UNNAMED TRIBUTARY	E. COLI	2006		
	40400010402	PORTER	INC0162_T1082		INC0142_01	LITTLE CALUMET RIVER, EAST ARM	E. COLI	2006		
GREAT LAKES	40400010402	PORTER	INC0162_T1060	LITTLE CALUMET RIVER	INC0142_01	LITTLE CALUMET RIVER, EAST ARM	E. COLI	2006		
	40400010403	PORTER	INC0163_T1106		INC0143_04	LITTLE CALUMET RIVER, EAST ARM	E. COLI	2006	11	
	40400010403	PORTER	INC0164_T1108		INC0143_04	LITTLE CALUMET RIVER, EAST ARM	E. COLI	2006	11	
	40400010403 40400010403	PORTER PORTER	INC0164_T1086 INC0164_T1018		INC0143_04 INC0143_04	LITTLE CALUMET RIVER, EAST ARM LITTLE CALUMET RIVER, EAST ARM	E. COLI	2006	11	
	40400010403	PORTER	INC0164_11018 INC0163_T1061		INC0143_04	LITTLE CALUMET RIVER, EAST ARM	E. COLI	2006	11	
GREAT LAKES	40400010508	LAKE	INC0142_T1009	Little Calumet River	INC0158_T1005	LITTLE CALUMET RIVER	E. COLI	2006	11	
	40400010509	LAKE	INC0143_T1090		INC0143_02	BURNS DITCH (OSRW)	E. COLI	2006	11	
	40400010509	LAKE	INC0143_T1010		INC0143_03	BURNS DITCH	E. COLI	2006	11	
	40400010509 40400010509	LAKE	INC0143_T1001 INC0143_03		INC0159_01 INC0159_01	LITTLE CALUMET RIVER LITTLE CALUMET RIVER	E. COLI	2006	11	
	40400010509	LAKE	INC0143_03		INC0159_01	LITTLE CALUMET RIVER	E. COLI	2006		
	40400010509	LAKE	INC0143_01		INC0159_01		E. COLI	2006		
					_					

	Hydrologic Unit Code		.,,	Assessment Unit Name (Approved TMDL)	Assessment Unit ID (Updated)		Cause of Impairment			INTERNAL NOTES HUC
	40400010509 71200030305	PORTER LAKE	INC0164_T1108 INK0335_T1004	PORTAGE BURNS WATERWAY LITTLE CALUMET RIVER	INC0159_02 INK0335_01		E. COLI E. COLI	2006 11		
		LAKE	INK0335_T1005	LITTLE CALUMET RIVER	INK0335_02	LITTLE CALUMET RIVER	E. COLI	2006 1		
		LAKE	INK0336_T1002	LITTLE CALUMET RIVER			E. COLI	2006 1:		
,		CLAY	INW0384_00 INW0384_00	BIRCH CREEK-LITTLE BIRCH CREEK BIRCH CREEK-LITTLE BIRCH CREEK			E. COLI	2006 12 2006 12		Crosswalks map-verified - NEEDS FINAL RECHECK Crosswalks map-verified - NEEDS FINAL RECHECK Crosswalks map-verified - NEEDS FINAL RECHECK
WHITE RIVER, WEST FORK 5		CLAY	INW0385_00	EAST FORK BIRCH CREEK			E. COLI	2006 12		Crosswalks map-verified - NEDS FINAL RECHECK
		CLAY	INW0385_00	EAST FORK BIRCH CREEK			E. COLI	2006 12		Crosswalks map-verified - NEEDS FINAL RECHECK
WHITE RIVER, WEST FORK 5		CLAY	INW0386_00	BIRCH CREEK-PRAIRIE CREEK			E. COLI	2006 12		Crosswalks map-verified - NEEDS FINAL RECHECK
WHITE RIVER, WEST FORK 5 WHITE RIVER, WEST FORK 5		CLAY	INW0388_00 INW0386_00	BIRCH CREEK-OUTLET (ZION CHURCH) BIRCH CREEK-PRAIRIE CREEK			E. COLI	2006 12 2006 12		Crosswalls map-verified - NEEDS FINAL RECHECK Crosswalls map-verified - NEEDS FINAL RECHECK
WHITE RIVER, WEST FORK 5		CLAY	INW0387_00	BRUSH CREEK-CROOKED CREEK			E. COLI	2006 12		Cosswalls impressible ALECS FINAL RECHECK
WHITE RIVER, WEST FORK 5	51202030602	CLAY	INW0387_00	BRUSH CREEK-CROOKED CREEK	INW0362_T1003	BRUSH CREEK	E. COLI	2006 12	2	Crosswalks map-verified - NEEDS FINAL RECHECK
WHITE RIVER, WEST FORK 5		CLAY	INW0392_00	SPLUNGE CREEK-CUTOFF/LITTLE SLOUGH			E. COLI	2006 12		Crosswalks map-verified - NEEDS FINAL RECHECK
WHITE RIVER, WEST FORK 5 WHITE RIVER, WEST FORK 5		CLAY	INW0392_00 INW0392_00	SPLUNGE CREEK-CUTOFF/LITTLE SLOUGH SPLUNGE CREEK-CUTOFF/LITTLE SLOUGH			E. COLI	2006 12 2006 12		Crosswalks map-werfiled - NEEDS FINAL RECHECK Crosswalks map-werfiled - NEEDS FINAL RECHECK Crosswalks map-werfiled - NEEDS FINAL RECHECK
WHITE RIVER, WEST FORK 5		CLAY	INW0392_00	SPLUNGE CREEK-CUTOFF/LITTLE SLOUGH			E. COLI	2006 12		Crosswalks prepreted to NECLOS FINAL RECHECK Crosswalks prepreted to NECLOS FINAL RECHECK Crosswalks prepreted to NECLOS FINAL RECHECK
WHITE RIVER, WEST FORK 5	51202030802	CLAY	INW0392_00	SPLUNGE CREEK-CUTOFF/LITTLE SLOUGH		SPLUNGE CREEK - UNNAMED TRIBUTARY	E. COLI	2006 12		Crosswalks map-verified - NEEDS FINAL RECHECK
WHITE RIVER, WEST FORK 5		CLAY	INW0392_00	SPLUNGE CREEK-CUTOFF/LITTLE SLOUGH			E. COLI	2006 12		Crosswalks map-verified - NEEDS FINAL RECHECK
WHITE RIVER, WEST FORK 5 WHITE RIVER, WEST FORK 5		CLAY	INW0393_T1014 INW0395_T1019	EEL RIVER CONNELLY DITCH-HEADWATERS			E. COLI	2006 12 2006 12		Crosswalks map-verified - NEEDS FINAL RECHECK Crosswalks map-verified - NEEDS FINAL RECHECK Crosswalks map-verified - NEEDS FINAL RECHECK
WHITE RIVER, WEST FORK 5		CLAY	INW0395_T1019	CONNELLY DITCH			E. COLI	2006 12		Cosswalks ingreening - NELOS FINAL RECHECK COSSWalks pre-perfield - NEEDS FINAL RECHECK
WHITE RIVER, WEST FORK 5		CLAY	INW0396_00	CLAY CITY TRIB		EEL RIVER - UNNAMED TRIBUTARY	E. COLI	2006 12		Crosswalks map-verified - NEEDS FINAL RECHECK
WHITE RIVER, WEST FORK 5		CLAY	INW0394_T1016	EEL RIVER			E. COLI	2006 12		Crosswalks map-verified - NEEDS FINAL RECHECK
WHITE RIVER, WEST FORK 5 WHITE RIVER, WEST FORK 5		CLAY OWEN	INW0397_T1018 INW039A_T1021	EEL RIVER LICK CREEK			E. COLI	2006 12 2006 12		Crosswalks map-verified - NEEDS FINAL RECHECK Crosswalks map-verified - NEEDS FINAL RECHECK Crosswalks map-verified - NEEDS FINAL RECHECK
WHITE RIVER, WEST FORK 5		OWEN	INW039B_T1022	LICK CREEK			E. COLI	2006 12		Crosswalks map-verified - NEDS FINAL RECHECK
WHITE RIVER, WEST FORK 5		GREENE	INW0399_00	LAGOON CREEK-HOWESVILLE DITCH	INW0388_01	LAGOON CREEK	E. COLI	2006 12	2	Crosswalks map-verified - NEEDS FINAL RECHECK
WHITE RIVER, WEST FORK 5		GREENE	INW0399_00	LAGOON CREEK-HOWESVILLE DITCH			E. COLI	2006 12		Crosswalks map-werfield - NEEDS FINAL RECHECK Crosswalks map-werfield -
WHITE RIVER, WEST FORK 5 WHITE RIVER, WEST FORK 5		GREENE	INW0399_00 INW0398_T1015	LAGOON CREEK-HOWESVILLE DITCH EEL RIVER			E. COLI	2006 12 2006 12		Crosswalks map-verified - NEEDS FINAL RECHECK Crosswalks map-verified - NEEDS FINAL RECHECK Crosswalks map-verified - NEEDS FINAL RECHECK
WHITE RIVER, WEST FORK 5		CLAY	INW0398_T1017	WABASH & ERIE CANAL			E. COLI	2006 12		UOSWAIRS Happ-verified - NEEDS FINAL RECHECK Crosswalls map-verified - NEEDS FINAL RECHECK
WHITE RIVER, WEST FORK 5	51202030810	GREENE	INW039C_T1023	LICK CREEK	INW038A_02	LICK CREEK	E. COLI	2006 12	2	Crosswalks map-verified - NEEDS FINAL RECHECK
WHITE RIVER, WEST FORK 5			INW039C_00	NEED/BRUSH CREEK AND OTHER TRIBUTARYS			E. COLI	2006 12		Crosswalks map-verified - NEEDS FINAL RECHECK
WHITE RIVER, WEST FORK 5 WHITE RIVER, WEST FORK 5			INW039C_00 INW039C_00	NEED/BRUSH CREEK AND OTHER TRIBUTARYS NEED/BRUSH CREEK AND OTHER TRIBUTARYS			E. COLI	2006 12 2006 12		Crosswalks map-verified - NEEDS FINAL RECHECK Crosswalks map-verified - NEEDS FINAL RECHECK Crosswalks map-verified - NEEDS FINAL RECHECK
WHITE RIVER, WEST FORK 5			INW039C_00 INW039C_T1024	EEL RIVER			E. COLI	2006 12		UOSWAIRS Happ-verified - NEEDS FINAL RECHECK Crosswalls map-verified - NEEDS FINAL RECHECK
WHITE RIVER, WEST FORK 5	51202030811	GREENE	INW039D_T1025	EEL RIVER	INW038B_01	EEL RIVER	E. COLI	2006 12	2	Crosswalks map-verified - NEEDS FINAL RECHECK
WHITE RIVER, WEST FORK 5			INW0363_00	EAST FORK MILL CREEK-HEADWATERS			E. COLI	2006 13		Crosswalks map-verified - NEEDS FINAL RECHECK
,	51202030501 51202030502		INW0364_00 INW0361_T1010	EAST FORK MILL CREEK-LOWER MILL CREEK-HEADWATERS (HENDRICKS)			E. COLI E. COLI	2006 13 2006 13		Crosswalks map-verified - NEEDS FINAL RECHECK Crosswalks map-verified - NEEDS FINAL RECHECK Crosswalks map-verified - NEEDS FINAL RECHECK
	51202030502		INW0361_11010 INW0362_T1011	MILL CREEK MILL CREEK			E. COLI	2006 13		L'OSSWAIRS map-verified - NELDS HIALI RELITELX C'OSSWAIRS map-verified - NELDS HIALI RELITELX C'OSSWAIRS map-verified - NELDS HIALI RELITELX
WHITE RIVER, WEST FORK 5	51202030502	HENDRICKS	INW0362_00	CRITTENDEN CREEK	INW0352_T1002	CRITTENDEN CREEK	E. COLI	2006 13	.3	Crosswalks map-verified - NEEDS FINAL RECHECK
	51202030503		INW0365_T1012	MILL CREEK			E. COLI	2006 13		Crosswalks map-verified - NEEDS FINAL RECHECK
WHITE RIVER, WEST FORK 5 WHITE RIVER, WEST FORK 5	51202030503		INW0365_00 INW0365_00	SALLUST BRANCH TRIBUTARYS SALLUST BRANCH TRIBUTARYS			E. COLI E. COLI	2006 13 2006 13		Crosswalks map-verified - NEEDS FINAL RECHECK Crosswalks map-verified - NEEDS FINAL RECHECK Crosswalks map-verified - NEEDS FINAL RECHECK
WHITE RIVER, WEST FORK 5			INW0365_00	SALLUST BRANCH TRIBUTARYS			E. COLI	2006 13		Crosswalks prepreted to NECLOS FINAL RECHECK Crosswalks prepreted to NECLOS FINAL RECHECK Crosswalks prepreted to NECLOS FINAL RECHECK
WHITE RIVER, WEST FORK 5			INW0365_00	SALLUST BRANCH TRIBUTARYS			E. COLI	2006 13		Crosswalks map-verified - NEEDS FINAL RECHECK
WHITE RIVER, WEST FORK 5			INW0365_00	SALLUST BRANCH TRIBUTARYS			E. COLI	2006 13		Crosswalks map-verified - NEEDS FINAL RECHECK
WHITE RIVER, WEST FORK 5 WHITE RIVER, WEST FORK 5			INW0365_00 INW0366_00	SALLUST BRANCH TRIBUTARYS MUD CREEK-HEADWATERS (HENDRICKS)			E. COLI E. COLI	2006 13 2006 13		Crosswalks map-verified - NEEDS FINAL RECHECK Crosswalks map-verified - NEEDS FINAL RECHECK Crosswalks map-verified - NEEDS FINAL RECHECK
WHITE RIVER, WEST FORK 5			INW0366_00	MUD CREEK-HEADWATERS (HENDRICKS)			E. COLI	2006 13		UGSWAIRS High-vernited - NEEDS FINAL RECHECK Crosswalls map-vernited - NEEDS FINAL RECHECK Crosswalls map-vernited - NEEDS FINAL RECHECK
WHITE RIVER, WEST FORK 5			INW036G_00	DOE CREEK-FERGUSON BRANCH			E. COLI	2006 13		Crosswalks map-verified - NEEDS FINAL RECHECK
WHITE RIVER, WEST FORK 5			INW036G_00	DOE CREEK-FERGUSON BRANCH			E. COLI	2006 13		Crosswalks map-verified - NEEDS FINAL RECHECK
WHITE RIVER, WEST FORK 5			INW036G_00	DOE CREEK-FERGUSON BRANCH			E. COLI	2006 13		Crosswalks map-verified - NEEDS FINAL RECHECK
WHITE RIVER, WEST FORK 5 WHITE RIVER, WEST FORK 5			INW036G_00 INW036F_00	DOE CREEK-FERGUSON BRANCH MILL CREEK-UPSTREAM CAGLES MILL LAKE			E. COLI E. COLI	2006 13 2006 13		Crosswalks map-verified - NEEDS FINAL RECHECK Crosswalks map-verified - NEEDS FINAL RECHECK Crosswalks map-verified - NEEDS FINAL RECHECK
WHITE RIVER, WEST FORK 5			INW0295_00	ROBERSON DITCH WITH INDIAN AND FLAT CREEK TRIBUTARIES			E. COLI	2006 14		Crosswalks map-verified - NEEDS FINAL RECHECK
WHITE RIVER, WEST FORK 5			INW0295_00	ROBERSON DITCH WITH INDIAN AND FLAT CREEK TRIBUTARIES			E. COLI	2006 14		Crosswalks map-verified - NEEDS FINAL RECHECK
,	51202020905	KNOX	INW0294_T1041	KESSINGER DITCH			E. COLI	2006 14		Crosswalks map-verified - NEEDS FINAL RECHECK
,	51202020906 51202020906	KNOX	INW0297_T1043 INW0296_00	KESSINGER DITCH OPOSSUM BRANCH/STEEN DT/REEL CR			E. COLI E. COLI	2006 14 2006 14		Crosswalks map-verified - NEEDS FINAL RECHECK Crosswalks map-verified - NEEDS FINAL RECHECK Crosswalks map-verified - NEEDS FINAL RECHECK
	51202020906	KNOX	IWN0296_T1042	KESSINGER DITCH			E. COLI	2006 14		Crosswalks map-verified - NEEDS FINAL RECHECK
,	51202020501	MARTIN	INW0256_T1030	FIRST CREEK			E. COLI	2005 15	.5	Crosswalks map-verified - NEEDS FINAL RECHECK
WHITE RIVER, WEST FORK 5		MARTIN	INW0255_00	FIRST CREEK-LAKE GREENWOOD INLET STREAMS			E. COLI	2005 15		Crosswalks map-verified - NEEDS FINAL RECHECK
WHITE RIVER, WEST FORK 5 WHITE RIVER, WEST FORK 5		MARTIN MARTIN	INW0255_00 INW0256_00	FIRST CREEK-LAKE GREENWOOD INLET STREAMS FIRST CREEK-UNNAMED TRIBUTARY			E. COLI E. COLI	2005 15 2005 15		Crosswalks map-verified - NEEDS FINAL RECHECK Crosswalks map-verified - NEEDS FINAL RECHECK Crosswalks map-verified - NEEDS FINAL RECHECK
WHITE RIVER, WEST FORK 5		DAVIESS	INW0257_T1031	FIRST CREEK			E. COLI	2005 15		Crosswalks map-verified - NEDS FINAL RECHECK
WHITE RIVER, WEST FORK 5		DAVIESS	INW0257_T1030	FIRST CREEK-ROCKY BRANCH AND OTHER TRIBUTARIES	INW0253_02	FIRST CREEK	E. COLI	2005 15	.5	Crosswalks map-verified - NEEDS FINAL RECHECK
WHITE RIVER, WEST FORK 5		DAVIESS	INW0257_T1031	FIRST CREEK			E. COLI	2005 15	.5	Crosswalks map-verified - NEEDS FINAL RECHECK
WHITE RIVER, WEST FORK 5 WHITE RIVER, WEST FORK 5		DAVIESS GREENE	INW0257_00 INW0257_T1030	FIRST CREEK-UNNAMED TRIBUTARYS FIRST CREEK-ROCKY BRANCH AND OTHER TRIBUTARIES			E. COLI E. COLI	2005 15 2005 15		Crosswalks map-verified - NEEDS FINAL RECHECK Crosswalks map-verified - NEEDS FINAL RECHECK
WHITE RIVER, WEST FORK 5			INW0257_T1030	FIRST CREEK-ROCKY BRANCH AND OTHER TRIBUTARIES			E. COLI	2005 15		Crosswalks prepredictive ACCECY PRIVAL RECORDS. Crosswalks prepredictive ACCECY PRIVA
WHITE RIVER, WEST FORK 5			INW0257_T1030	FIRST CREEK-ROCKY BRANCH AND OTHER TRIBUTARIES			E. COLI	2005 15	5	Crosswalks map-verified - NEEDS FINAL RECHECK
WHITE RIVER, WEST FORK 5			INW01H3_T1098	BEAR CREEK			E. COLI	2006 16		
WHITE RIVER, WEST FORK 5 WHITE RIVER, WEST FORK 5			INW01H1_T1098 INW01H1_T1096	INDIAN CREEK - UNNAMED TRIBUTARIES LICK CREEK AND UNNAME TRIBUTARIES TO INDIAN CREE			E. COLI	2006 16 2006 16		
WHITE RIVER, WEST FORK 5			INW01H1_T1097	INDIAN CREEK ABOVE LAMB LAKE			E. COLI	2006 16		
WHITE RIVER, WEST FORK 5		JOHNSON	INW01H1_T1099	INDIAN CREEK BELOW LAMB LAKE	INW01G1_01	INDIAN CREEK	E. COLI	2006 16		
WHITE RIVER, WEST FORK 5			INW01H2_00	GOOSE CREEK RADNES CREEK AND LINNAMED TRIBLITARY TO INDIAN CREEK			E. COLI	2006 16		
WHITE RIVER, WEST FORK 5 WHITE RIVER, WEST FORK 5			INW01H2_T1097 INW01H3_T1099	BARNES CREEK AND UNNAMED TRIBUTARY TO INDIAN CREEK INDIAN CREEK			E. COLI	2006 16 2006 16	.6	
WHITE RIVER, WEST FORK 5			INW01H3_T1096	INDIAN CREEK - UNNAMED TRIBUTARIES			E. COLI	2006 16	.6	
WHITE RIVER, WEST FORK 5	51202011601	MORGAN	INW01H2_T1098	INDIAN CREEK	INW01G1_02	INDIAN CREEK	E. COLI	2006 16	.6	
WHITE RIVER, WEST FORK 5			INW01H3_T1097	LONG RUN CREEK			E. COLI	2006 16	6	
WHITE RIVER, WEST FORK 5 WHITE RIVER, WEST FORK 5			INW01H5_T1101 INW01H4_T1100	INDIAN CREEK INDIAN CREEK			E. COLI	2006 16 2006 16	.o .6	
WHITE RIVER, WEST FORK 5			INW01H4_T1101	CROOKED CREEK			E. COLI	2006 16	.6	
WHITE RIVER, WEST FORK 5	51202011602	MORGAN	INW01H4_T1102	PIKE CREEK	INW01G2_T1003	PIKE CREEK	E. COLI	2006 16	6	
WHITE RIVER, WEST FORK 5			INW01H4_00	OLIVER CREEK AND UNNAMED TRIBUTARY			E. COLI	2006 16	6	
WHITE RIVER, WEST FORK 5 WHITE RIVER, WEST FORK 5			INW01H5_T1103 INW01H5_00	SEDWICK DITCH CAMP CREEK			E. COLI	2006 16 2006 16	.o .6	
WHITE RIVER, WEST FORK 5			INW01H5_00 INW01H6_T1101	ROBERTSON CREEK			E. COLI	2006 16		
WHITE RIVER, WEST FORK 5	51202011603	MORGAN	INW01H6_T1102	INDIAN CREEK	INW01G3_01	INDIAN CREEK	E. COLI	2006 16		
WHITE RIVER, WEST FORK 5			INW01H6_T1103	INDIAN CREEK - UNNAMED TRIBUTARIES			E. COLI	2006 16		
WHITE RIVER, WEST FORK 5 WHITE RIVER, WEST FORK 5			INW01H7_T1101 INW01H7_T1103	INDIAN CREEK - UNNAMED TRIBUTARIES INDIAN CREEK			E. COLI	2006 16 2006 16		
WHITE RIVER, WEST FORK 5			INW01H6_T1103	INDIAN CREEK - UNNAMED TRIBUTARIES			E. COLI	2006 16		
WHITE RIVER, WEST FORK 5	51202011603	MORGAN	INW01H7_00	SAND CREEK AND UNNAMED TRIBUTARY	INW01G3_T1003	SAND CREEK	E. COLI	2006 16		
WHITE RIVER, WEST FORK 5			INW01H7_T1102	SARTOR DITCH			E. COLI	2006 10		Construits was modified. NEEDS SIMAL DECUSERY
WHITE RIVER, WEST FORK 5 WHITE RIVER, WEST FORK 5			INW01E3_M1079 INW01E3_M1079	WHITE RIVER WHITE RIVER			E. COLI	2006 17		Crosswalks map-verified - NEEDS FINAL RECHECK Crosswalks map-verified - NEEDS FINAL RECHECK Crosswalks map-verified - NEEDS FINAL RECHECK
WHITE RIVER, WEST FORK 5			INW01E3_M1079	WHITE RIVER			E. COLI	2006 17		Crosswalls map-verified - NEEDS FINAL RECHECK Crosswalls map-verified - NEEDS FINAL RECHECK
WHITE RIVER, WEST FORK 5			INW01E3_M1079	WHITE RIVER			E. COLI	2006 17		Crosswalks map-verified - NEEDS FINAL RECHECK
WHITE RIVER, WEST FORK 5 WHITE RIVER, WEST FORK 5			INW01EE_00 INW01EE_00	CLEAR CREEK-EAST/WEST/GRASSY FORKS CLEAR CREEK-EAST/WEST/GRASSY FORKS			E. COLI	2006 17		Crosswalks map-verified - NEEDS FINAL RECHECK Crosswalks map-verified - NEEDS FINAL RECHECK
WHITE RIVER, WEST FORK 5			INW01EE_00	CLEAR CREEK-EAST/WEST/GRASSY FORKS CLEAR CREEK-EAST/WEST/GRASSY FORKS			E. COLI	2006 17		Urosswalis map-verified - NELDS HIALA RELITELK Crosswalis map-verified - NEDS FINAL RECHECK
WHITE RIVER, WEST FORK 5	51202011407	MORGAN	INW01E6_M1081	WHITE RIVER	INW01E7_02	WHITE RIVER	E. COLI	2006 17	7	Crosswalks map-verified - NEEDS FINAL RECHECK
WHITE RIVER, WEST FORK 5	51202011407	MORGAN	INW01E4_M1080	WHITE RIVER	INW01E7_02	WHITE RIVER	E. COLI	2006 17	.7	Crosswalks map-verified - NEEDS FINAL RECHECK
WHITE RIVER, WEST FORK 5			INW01ED_M1082	WHITE RIVER-HENDERSON BRIDGE SYCAMORE CREEK			E. COLI	2006 17		Crosswalks map-werfield - NEEDS FINAL RECHECK Crosswalks map-werfield - NEEDS FINAL RECHECK Crosswalks map-werfield - NEEDS FINAL RECHECK
WHITE RIVER, WEST FORK 5 WHITE RIVER, WEST FORK 5			INW01G2_00 INW01G2_00	SYCAMORE CREEK SYCAMORE CREEK			E. COLI	2006 17		Crosswalks map-verified - NEEDS FINAL RECHECK Crosswalks map-verified - NEEDS FINAL RECHECK Crosswalks map-verified - NEEDS FINAL RECHECK
								1		

	lydrologic Unit Code 1202011501		Assessment Unit ID (Approved TMDL) NW01G2_00	Assessment Unit Name (Approved TMDL) SYCAMORE CREEK	Assessment Unit ID (Updated) INW01F1_03		Cause of Impairment E. COLI	2006 17		INTERNAL NOTES Crosswalks map-verified - NEEDS FINAL RECHECK
WHITE RIVER, WEST FORK 5			NW01G2_00	SYCAMORE CREEK	INW01F1_T1002		E. COLI	2006 17		Crosswalks map-verified - NEEDS FINAL RECHECK
,	1202011503		NW01G1_M1092	WHITE RIVER	INW01F3_01		E. COLI	2006 17		Crosswalls map-verified - NEDS FINAL BECHECK
WHITE RIVER, WEST FORK 5 WHITE RIVER, WEST FORK 5			NW01G3_M1093 NW01G6_M1094	WHITE RIVER WHITE RIVER	INW01F3_02 INW01F3_02		E. COLI	2006 17		Crosswalls map-verified - NEEDS FINAL RECHECK Crosswalls map-verified - NEEDS FINAL RECHECK
WHITE RIVER, WEST FORK 5	1202011503	MORGAN I	NW01G6_M1094	WHITE RIVER	INW01F3_03	WHITE RIVER	E. COLI	2006 17	7	Crosswalks map-verified - NEEDS FINAL RECHECK
WHITE RIVER, WEST FORK 5 WHITE RIVER, WEST FORK 5	1202011503		NW01G3_00 NW01J3_M1104	HIGHLAND CREEK WHITE RIVER-PARAGON BRIDGE	INW01F3_T1002 INW01H2_01		E. COLI	2006 17		Crosswalls map-verified - NEEDS FINAL RECHECK Crosswalls map-verified - NEEDS FINAL RECHECK
WHITE RIVER, WEST FORK 5			NW01J6_M1105	WHITE RIVER	INW01H3_01		E. COLI	2006 17		Cosswalis map-verified - NECO FINAL RECHECK Crosswalis map-verified - NECO FINAL RECHECK
WHITE RIVER, WEST FORK 5			NW01J9_M1106	WHITE RIVER	INW01H4_01		E. COLI	2006 17		Crosswalks map-verified - NEEDS FINAL RECHECK
WHITE RIVER, WEST FORK 5 WHITE RIVER, WEST FORK 5			NW0221_M1009 NW0223_M1010	WEST FORK WHITE RIVER WHITE RIVER - FALL CREEK/MCCORMICKS CREEK	INW0222_01 INW0223_01		E. COLI	2006 17		Crosswalls map-verified - NEEDS FINAL RECHECK Crosswalls map-verified - NEEDS FINAL RECHECK
WHITE RIVER, WEST FORK 5	1202020203	OWEN I	NW0223_T1018	MCCORMICKS CREEK	INW0223_T1003	MCCORMICKS CREEK	E. COLI	2006 17	7	Crosswalks map-verified - NEEDS FINAL RECHECK
WHITE RIVER, WEST FORK 5 WHITE RIVER, WEST FORK 5			NW0225_00 NW0225_T1059	RATTLESNAKE CREEK RATTLESNAKE CREEK	INW0224_01 INW0224_02		E. COLI	2006 17		Crosswalls map-verified - NEEDS FINAL RECHECK Crosswalls map-verified - NEEDS FINAL RECHECK
WHITE RIVER, WEST FORK 5			NW0225_00	RATTLESNAKE CREEK	INW0224_02		E. COLI	2006 17		Cosswalis map-verified - NECS FINAL RECHECK Crosswalis map-verified - NECS FINAL RECHECK
WHITE RIVER, WEST FORK 5			NW0224_M1011	WEST FORK WHITE RIVER	INW0225_01		E. COLI	2006 17		Crosswalks map-verified - NEEDS FINAL RECHECK
WHITE RIVER, WEST FORK 5 WHITE RIVER, WEST FORK 5			NW0227_00 NW0227_00	RACCOON CREEK - LITTLE RACCOON CREEK RACCOON CREEK - LITTLE RACCOON CREEK	INW0226_02 INW0226_01		E. COLI	2006 17		Crosswalls map-verified - NEEDS FINAL RECHECK Crosswalls map-verified - NEEDS FINAL RECHECK
WHITE RIVER, WEST FORK 5	1202020207	GREENE I	NW0228_00	RACCOON CREEK - LICK CREEK	INW0227_T1001	LICK CREEK	E. COLI	2006 17		Crosswalks map-verified - NEEDS FINAL RECHECK
WHITE RIVER, WEST FORK 5 WHITE RIVER, WEST FORK 5			NW0228_00 NW0228_00	RACCOON CREEK - LICK CREEK RACCOON CREEK - LICK CREEK	INW0227_01 INW0227_02		E. COLI	2006 17		Crosswalls map-verified - NEEDS FINAL RECHECK Crosswalls map-verified - NEEDS FINAL RECHECK
WHITE RIVER, WEST FORK 5	1202020208	OWEN I	NW022A_T1025	EAST FORK FISH CREEK	INW0228_01	FISH CREEK, EAST FORK	E. COLI	2006 17	7	Crosswalks map-verified - NEEDS FINAL RECHECK
WHITE RIVER, WEST FORK 5 WHITE RIVER, WEST FORK 5			NW022A_00 NW022C_00	EAST FORK FISH CREEK FISH CREEK	INW0228_01 INW0229_01		E. COLI	2006 17		Crosswalls map-verified - NEEDS FINAL RECHECK Crosswalls map-verified - NEEDS FINAL RECHECK
WHITE RIVER, WEST FORK 5			NW022E_00	FISH CREEK	INW0229_02		E. COLI	2006 17		Cosswalis map-verified - NECS FINAL RECHECK Crosswalis map-verified - NECS FINAL RECHECK
WHITE RIVER, WEST FORK 5			NW022D_00	FISH CREEK	INW0229_02		E. COLI	2006 17		Crosswalks map-verified - NEEDS FINAL RECHECK
WHITE RIVER, WEST FORK 5 WHITE RIVER, WEST FORK 5			NW022C_00 NW022D_00	FISH CREEK FISH CREEK	INW0229_T1001 INW0229_T1002		E. COLI	2006 17		Crosswalls map-verified - NEEDS FINAL RECHECK Crosswalls map-verified - NEEDS FINAL RECHECK
WHITE RIVER, WEST FORK 5	1202020209	OWEN I	NW022E_00	FISH CREEK	INW0229_T1004	MACK CREEK	E. COLI	2006 17	7	Crosswalks map-verified - NEEDS FINAL RECHECK
WHITE RIVER, WEST FORK 5 WHITE RIVER, WEST FORK 5	1202020210 1202020210		NW0226_M1012 NW0229_M1013	WHITE RIVER - MILL CREEK/GOOSE CREEK WHITE RIVER - JACK CREEK	INW022A_01 INW022A_01		E. COLI	2006 17		Crosswalls map-verified - NEEDS FINAL RECHECK Crosswalls map-verified - NEEDS FINAL RECHECK
WHITE RIVER, WEST FORK 5	1202020210	GREENE I	NW022F_M1061	WHITE RIVER - BUCKHALL CREEK/GOOSE CREEK	INW022B_01	WHITE RIVER	E. COLI	2006 17	7	Crosswalks map-verified - NEEDS FINAL RECHECK
WHITE RIVER, EAST FORK 5 WHITE RIVER, EAST FORK 5	1202050101 1202050101		NW0512_00 NW0511_00	FLATROCK RIVER-ARMS NO. 1 & 2 FLATROCK RIVER-WILBUR WRIGHT CREEK	INW0511_01 INW0511_01		E. COLI	2006 18 2006 18		Crosswalks map-verified - NEEDS FINAL RECHECK Crosswalks map-verified - NEEDS FINAL RECHECK
	1202050101		NW0511_00 NW0513_00	FLATROCK RIVER-WILBUR WRIGHT CREEK FLATROCK RIVER-MUD RUN	INW0511_01 INW0511_01		E. COLI	2006 18		LOSSWAIKS MAD-VERTIBED - NELLO FINAL RELIFICIK COSSWAIKS MAD - NELLO FINAL RELIFICIK COSSWAICS MAD - NELLO FI
WHITE RIVER, EAST FORK 5	1202050101	HENRY I	NW0513_00	FLATROCK RIVER-MUD RUN	INW0511_T1003	MUD RUN	E. COLI	2006 18	8	Crosswalks map-verified - NEEDS FINAL RECHECK
WHITE RIVER, EAST FORK 5 WHITE RIVER, EAST FORK 5	1202050102 1202050102		NW0514_00 NW0516_T1001	FLATROCK RIVER-ROCK BRANCH FLATROCK RIVER-APPLEBUTTER CREEK	INW0512_01 INW0512_01		E. COLI	2006 18 2006 18		Crosswalls map-verified - NEEDS FINAL RECHECK Crosswalls map-verified - NEEDS FINAL RECHECK
WHITE RIVER, EAST FORK 5	1202050102	HENRY I	NW0515_00	FLATROCK RIVER-ABOVE US40	INW0512_01	FLATROCK RIVER	E. COLI	2006 18	8	Crosswalks map-verified - NEEDS FINAL RECHECK
WHITE RIVER, EAST FORK 5 WHITE RIVER, EAST FORK 5	1202050102 1202050102		NW0514_00 NW0517_00	FLATROCK RIVER-ROCK BRANCH NORTHEAST TRIBUTARY (LEWISVILLE)	INW0512_T1001 INW0512_T1002		E. COLI	2006 18 2006 18		Crosswalks map-verified - NEEDS FINAL RECHECK Crosswalks map-verified - NEEDS FINAL RECHECK
WHITE RIVER, EAST FORK 5	1202050103	RUSH I	NW051C_00	SHAWNEE CREEK-LOWER	INW0513_01	SHAWNEE, NORTH FORK	E. COLI	2006 18	8	Crosswalks map-verified - NEEDS FINAL RECHECK
WHITE RIVER, EAST FORK 5	1202050103 1202050104		NW051C_00 NW0518_T1002	SHAWNEE CREEK-LOWER FLATROCK RIVER	INW0513_T1002		E. COLI	2006 18 2006 18		Crosswalls map-writerie - NEDS FINAL BECHECK Crosswalls map-writerie - NEDS FINAL BECHECK
,	1202050104		NW0518_T1002 NW051D_T1003	FLATROCK RIVER-PLUM CREEK CHURCH	INW0514_02 INW0514_02		E. COLI	2006 18 2006 18		Crosswalls map-verified - NEEDS FINAL RECHECK Crosswalls map-verified - NEEDS FINAL RECHECK
WHITE RIVER, EAST FORK 5	1202050104	RUSH I	NW0518_00	MILLS DITCH AND OTHER TRIBUTARYS	INW0514_T1002	PRINE DITCH	E. COLI	2006 18	8	Crosswalks map-verified - NEEDS FINAL RECHECK
WHITE RIVER, EAST FORK 5 WHITE RIVER, EAST FORK 5	1202050104 1202050104		NW0519_00 NW0518_T1002	WIKOFF DITCH FLATROCK RIVER	INW0514_T1003 INW0514_01		E. COLI	2006 18 2006 18		Crosswalls map-verified - NEEDS FINAL RECHECK Crosswalls map-verified - NEEDS FINAL RECHECK
	1202050303	SHELBY I	NW054E_00	CONNS CREEK-MOUTH (VALLEY CHURCH)	INW0533_01	CONNS CREEK	E. COLI	2006 18		Crosswalks map-verified - NEEDS FINAL RECHECK
,	1202050401 1202050401		NW0524_00 NW0524_00	BEN DAVIS CREEK BEN DAVIS CREEK	INW0541_01 INW0541_T1001		E. COLI	2006 18 2006 18		Crosswalks map-verified - NEEDS FINAL RECHECK Crosswalks map-verified - NEEDS FINAL RECHECK
WHITE RIVER, EAST FORK 5	1202050401		NW0524_00	BEN DAVIS CREEK	INW0541_T1001		E. COLI	2006 18		Closwaits majoretimed - NECD Final recincts Croswaits majoretimed - NECD Final recincts Croswaits majoretimed - NECD Final recincts
WHITE RIVER, EAST FORK 5	1202050402		NW0523_T1005	FLATROCK RIVER-COVERED BRIDGES	INW0542_01		E. COLI	2006 18		Crosswalks map-verified - NEEDS FINAL RECHECK
WHITE RIVER, EAST FORK 5 WHITE RIVER, EAST FORK 5	1202050402		NW0521_T1004 NW0525_T1006	FLATROCK RIVER-GRAVEL PITS FLATROCK RIVER	INW0542_01 INW0542_02		E. COLI	2006 18 2006 18		Crosswalls map-verified - NEEDS FINAL RECHECK Crosswalls map-verified - NEEDS FINAL RECHECK
WHITE RIVER, EAST FORK 5	1202050402	RUSH I	NW0522_00	TURKEY CREEK (RUSH)	INW0542_T1001	TURKEY CREEK	E. COLI	2006 18	8	Crosswalks map-verified - NEEDS FINAL RECHECK
WHITE RIVER, EAST FORK 5 WHITE RIVER, EAST FORK 5	1202050402		NW0525_00 NW0526_T1007	ABOVE USS2 TRIBUTARYS FLATROCK RIVER	INW0542_T1002 INW0542_02		E. COLI	2006 18 2006 18		Crosswalls map-verified - NEEDS FINAL RECHECK Crosswalls map-verified - NEEDS FINAL RECHECK
WHITE RIVER, EAST FORK 5	1202050403	RUSH I	NW0526_T1007	FLATROCK RIVER	INW0543_01	FLATROCK RIVER	E. COLI	2006 18		Crosswalks map-verified - NEEDS FINAL RECHECK
WHITE RIVER, EAST FORK 5 WHITE RIVER, EAST FORK 5	1202050403		NW0526_00 NW0526_00	RUSHVILLE TRIBUTARYS RUSHVILLE TRIBUTARYS	INW0543_T1002 INW0543_T1003		E. COLI	2006 18 2006 18		Crosswalks map-verified - NEEDS FINAL RECHECK Crosswalks map-verified - NEEDS FINAL RECHECK
WHITE RIVER, EAST FORK 5	1202050403		NW0525_00 NW0527_00	EAST TRIBUTARY FLATROCK RIVER	INW0543_T1003		E. COLI	2006 18		UISSWAIS INJPORTING - NELD FINAL RELIECK COSSWAIS INJPORTING - NELD FINAL RELIECK COSSWAIS INJPORTING - NELD FINAL RELIECK
,	1202050404		NW0528_T1008	FLATROCK RIVER-GAS WELLS	INW0544_01		E. COLI	2006 18		Crosswalks map-verified - NEEDS FINAL RECHECK
WHITE RIVER, EAST FORK 5 WHITE RIVER, EAST FORK 5	1202050404 1202050404		NW052A_T1009 NW0529_00	FLATROCK RIVER BOB CREEK	INW0544_01 INW0544_T1001		E. COLI	2006 18 2006 18		Crosswalls map-verified - NEEDS FINAL RECHECK Crosswalls map-verified - NEEDS FINAL RECHECK
WHITE RIVER, EAST FORK 5	1202050405	DECATUR I	NW0543_T1011	FLATROCK RIVER-GERMANTOWN (GAGE)	INW0544_01	FLATROCK RIVER	E. COLI	2006 18	8	Crosswalks map-verified - NEEDS FINAL RECHECK
,	1202050405 1202050503		NW0541_T1010 NW055E_00	FLATROCK RIVER-ST. OMER LEWIS CREEK-AT MOUTH	INW0545_01 INW0553 02		E. COLI	2006 18 2006 18		Crosswalks map-verified - NEEDS FINAL RECHECK Crosswalks map-verified - NEEDS FINAL RECHECK
WHITE RIVER, EAST FORK 5	1202050601	SHELBY I	NW0552_T1013	FLATROCK RIVER-WILLOW PARK	INW0561_01	FLATROCK RIVER	E. COLI	2006 18	8	Crosswalks map-verified - NEEDS FINAL RECHECK
WHITE RIVER, EAST FORK 5 WHITE RIVER, EAST FORK 5	1202050601 1202050602	SHELBY I BARTHOLOMEW I	NW0551_T1012 NW055H_T1016	FLATROCK RIVER-GENEVA FLATROCK RIVER-SEC 9	INW0561_01 INW0562_01		E. COLI	2006 18 2006 18		Crosswalls map-verified - NEDS-FINAL BECHECK Crosswalls map-verified - NEDS-FINAL BECHECK
	1202050602 1202050602	BARTHOLOMEW I		FLATROCK RIVER-SEC 9 SIDNEY BRANCH	INW0562_01 INW0562_T1002		E. COLI	2006 18		Crosswalks map-verified - NEEDS FINAL RECHECK Crosswalks map-verified - NEEDS FINAL RECHECK
WHITE RIVER, EAST FORK 5	1202050602	BARTHOLOMEW I	NW055F_T1014	FLATROCK RIVER-FLATROCK	INW0562_01	FLATROCK RIVER	E. COLI	2006 18	8	Crosswalks map-verified - NEEDS FINAL RECHECK
WHITE RIVER, EAST FORK 5 WHITE RIVER, EAST FORK 5		SHELBY I BARTHOLOMEW I	NW055J_00 NW055M 00	ENSLEY DITCH BIG SLOUGH	INW0562_T1003 INW0563_01		E. COLI	2006 18 2006 18		Crosswalks map-verified - NEEDS FINAL RECHECK Crosswalks map-verified - NEEDS FINAL RECHECK
WHITE RIVER, EAST FORK 5	1202050605	BARTHOLOMEW I	NW0568_00	HAW CREEK-COLUMBUS	INW0565_01	HAW CREEK	E. COLI	2006 18	8	Crosswalks map-verified - NEEDS FINAL RECHECK
WHITE RIVER, EAST FORK 5 WHITE RIVER, EAST FORK 5		BARTHOLOMEW I		FLATROCK RIVER-NORTHCLIFF FLATROCK RIVER	INW0566_01 INW0566_02		E. COLI E. COLI	2006 18 2006 18		Crosswalks map-verified - NEEDS FINAL RECHECK Crosswalks map-verified - NEEDS FINAL RECHECK
WHITE RIVER, EAST FORK 5	1202050606	BARTHOLOMEW I	NW055N_00	FLATROCK RIVER-COLUMBUS TRIBUTARYS	INW0566_02	FLATROCK RIVER	E. COLI	2006 18	8	Crosswalks map-verified - NEEDS FINAL RECHECK
WHITE RIVER, EAST FORK 5		BARTHOLOMEW I		FLATROCK RIVER-COLUMBUS TRIBUTARYS	INW0566_T1001		E. COLI	2006 18		Crosswalks map-verified - NEEOS FINAL RECHECK
WHITE RIVER, WEST FORK 5 WHITE RIVER, WEST FORK 5			NW01G4_T1095 NW01G5_T1096	LAMBS CREEK LAMBS CREEK	INW01F2_01 INW01F2_02		E. COLI	2006 19 2006 19		
WHITE RIVER, WEST FORK 5	1202011502	MORGAN I	NW01G5_00	GOOSE CREEK	INW01F2_T1004	GOOSE CREEK	E. COLI	2006 19	9	
WHITE RIVER, WEST FORK 5 WHITE RIVER, WEST FORK 5			NW0211_T1001 NW0211_T1001	BEANBLOSSOM CREEK BEANBLOSSOM CREEK	INW0211_02 INW0211_T1003		E. COLI	2008 20 2008 20		Crosswalks map-verified - NEEDS FINAL RECHECK Crosswalks map-verified - NEEDS FINAL RECHECK
WHITE RIVER, WEST FORK 5	1202020101	BROWN I	NW0212_00	NORTH BEAR FORK	INW0211_T1005	DUNNAWAY CREEK	E. COLI	2008 20	0	Crosswalks map-verified - NEEDS FINAL RECHECK
WHITE RIVER, WEST FORK 5 WHITE RIVER, WEST FORK 5			NW0212_00 NW0213_00	NORTH BEAR FORK BEANBLOSSUM CREEK	INW0211_03 INW0212_01		E. COLI E. COLI	2008 20 2008 20		Crosswalks map-verified - NEEDS FINAL RECHECK Crosswalks map-verified - NEEDS FINAL RECHECK
WHITE RIVER, WEST FORK 5		BROWN I	NW0213_T1001	LICK CREEK	INW0212_01 INW0212_T1001	LICK CREEK	E. COLI	2008 20	0	Crosswalks map-verified - NEEDS FINAL RECHECK
WHITE RIVER, WEST FORK 5	1202020102	BROWN I	NW0213_T1002	BELL CREEK (UPSTREAM OF EDWARD LEWIS LAKE)	INW0212_T1001	LICK CREEK	E. COLI	2008 20	0	Crosswalks map-verified - NEEDS FINAL RECHECK
WHITE RIVER, WEST FORK 5 WHITE RIVER, WEST FORK 5			NW0213_T1004 NW0214_T1053	BEAR CREEK BEANBLOSSOM CREEK	INW0212_T1003 INW0213_01		E. COLI	2008 20 2008 20		Crosswalks map-verified - NEEDS FINAL RECHECK Crosswalks map-verified - NEEDS FINAL RECHECK
WHITE RIVER, WEST FORK 5	1202020103	MONROE I	NW0214_T1053	BEANBLOSSOM CREEK	INW0213_02	BEANBLOSSOM CREEK	E. COLI	2008 20	0	Crosswalks map-verified - NEEDS FINAL RECHECK
WHITE RIVER, WEST FORK 5 WHITE RIVER, WEST FORK 5			NW0215_T1004 NW0215_00	BEANBLOSSOM CREEK HONEY CREEK	INW0214_01 INW0214_T1001		E. COLI	2008 20 2008 20		Crosswalls map-verified - NEEDS FINAL RECHECK Crosswalls map-verified - NEEDS FINAL RECHECK
WHITE RIVER, WEST FORK 5	1202020104	MONROE I	NW0215_00	HONEY CREEK	INW0214_T1002	HONEY CREEK, EAST FORK	E. COLI	2008 20	0	Crosswalks map-verified - NEEDS FINAL RECHECK
WHITE RIVER, WEST FORK 5 WHITE RIVER, WEST FORK 5			NW0216_T1005 NW0218_T1006	BEANBLOSSOM CREEK BEANBLOSSOM CREEK	INW0215_01 INW0216_01		E. COLI E. COLI	2008 20 2008 20		Crosswalks map-verified - NEEDS FINAL RECHECK Crosswalks map-verified - NEEDS FINAL RECHECK
WHITE RIVER, WEST FORK 5			NW0218_T1006 NW0218_T1006	BEANBLOSSOM CREEK BEANBLOSSOM CREEK	INW0216_01 INW0216_T1006		E. COLI	2008 20		LOSSWAIKS MAP-VERTIBE - NELLO FINAL RELIFICK COSSWAIKS MAP-VERTIBE - NELLO FINAL RELIFICATION COSSWAICH - NELLO FINAL RE
WHITE RIVER, WEST FORK 5	1202020107	MONROE I	NW0219_T1007	BEANBLOSSOM CREEK	INW0217_01	BEANBLOSSOM CREEK	E. COLI	2008 20	0	Crosswalks map-verified - NEEDS FINAL RECHECK
WHITE RIVER, WEST FORK 5 WHITE RIVER, WEST FORK 5			NW0219_00 NW021A_T1008	INDIAN CREEK BEANBLOSSOM CREEK	INW0217_T1001 INW0218_01		E. COLI	2008 20 2008 20		Crosswalls map-verified - NEEDS FINAL RECHECK Crosswalls map-verified - NEEDS FINAL RECHECK
WHITE RIVER, WEST FORK 5	1202020108	MONROE I	NW021A_T1017	JACKS DEFEAT CREEK	INW0218_T1008	JACKS DEFEAT CREEK	E. COLI	2008 20	0	Crosswalks map-verified - NEEDS FINAL RECHECK
WHITE RIVER, WEST FORK 5 WHITE RIVER, WEST FORK 5			NW0221_00 NW0221_00	BIG CREEK/LIMESTONE CREEK TRIBUTARYS BIG CREEK/LIMESTONE CREEK TRIBUTARYS	INW0222_T1001 INW0222_T1002		E. COLI	2008 20 2008 20		Crosswalks map-verified - NEEDS FINAL RECHECK Crosswalks map-verified - NEEDS FINAL RECHECK
WHITE RIVER, WEST FORK 5	1202020307	GREENE I	NW0246_T1023	PLUMMER CREEK	INW0237_01	PLUMMER CREEK	E. COLI	2008 2	1	Crosswalks map-verified - NEEDS FINAL RECHECK
WHITE RIVER, WEST FORK 5			NW0246_T1023	PLUMMER CREEK	INW0237_02		E. COLI	2008 21		Crosswalls map-wrifted - NEDS FINAL BECHECK Crosswalls map-wrifted - NEDS FINAL BECHECK
WHITE RIVER, WEST FORK 5 WHITE RIVER, WEST FORK 5			NW0246_00 NW0246_00	BLACK ANKLE CREEK BLACK ANKLE CREEK	INW0237_T1001 INW0237_T1002		E. COLI	2008 2:		Crosswalks map-verified - NEEDS FINAL RECHECK Crosswalks map-verified - NEEDS FINAL RECHECK
WHITE RIVER, WEST FORK 5	1202020307	GREENE I	NW0246_00	BLACK ANKLE CREEK	INW0237_T1003	BLACK ANKLE CREEK - UNNAMED TRIBUTARY	E. COLI	2008 2	1	Crosswalks map-verified - NEEDS FINAL RECHECK
WHITE RIVER, WEST FORK 5	1202020309	GREENE I	NW0249_T1024	PLUMMER CREEK	INW0239_01	PLUMMER CREEK	E. COLI	2008 2:	1	Crosswalks map-verified - NEEDS FINAL RECHECK

WHITE RIVER, WEST FORK	Hydrologic Unit Code 1202020309	GREENE	Assessment Unit ID (Approved TMDL) INW0249_00	Assessment Unit Name (Approved TMDL) FLYBLOW BR - BURCHAM BR	Assessment Unit ID (Updated) INW0239_T1001		Cause of Impairment E. COLI	2008 2		INTERNAL NOTES Crosswalks map-verified - NEEDS FINAL RECHECK
WHITE RIVER, WEST FORK	1202020309	GREENE	INW0249_00	FLYBLOW BR - BURCHAM BR	INW0239_T1004	LETSINGER BRANCH	E. COLI	2008 2	1	Crosswalks map-verified - NEEDS FINAL RECHECK
	1202020309 1202020309	GREENE GREENE	INW0249_00	FLYBLOW BR - BURCHAM BR FLYBLOW BR - BURCHAM BR	INW0239_T1006		E. COLI E. COLI	2008 2 2008 2		Crosswalls map-verified - NEDS FINAL BECHECK Crosswalls map-verified - NEDS FINAL BECHECK
,	51202020309 51202040101	HENRY	INW0249_00 INW0413_00	LITTLE BLUE RIVER	INW0239_T1007 INW0411_01		E. COLI	2008 2 2008 2		Crosswalls map-verified - NEEDS FINAL RECHECK Crosswalls map-verified - NEEDS FINAL RECHECK
WHITE RIVER, EAST FORK 5	1202040101	HENRY	INW0413_00	LITTLE BLUE RIVER	INW0411_T1004	COLONY CREEK	E. COLI	2008 2	2	Crosswalks map-verified - NEEDS FINAL RECHECK
,	1202040102 1202040102	HENRY	INW0412_T1002 INW0411_T1001	BIG BLUE RIVER BIG BLUE RIVER	INW0412_01 INW0412_T1003		E. COLI	2008 2 2008 2		Crosswalls map-verified - NEEDS FINAL RECHECK Crosswalls map-verified - NEEDS FINAL RECHECK
	1202040102	HENRY	INW0414_T1003	BIG BLUE RIVER	INW0413_01		E. COLI	2008 2		Cosswalis map-verified - NECO FINAL RECHECK Crosswalis map-verified - NECO FINAL RECHECK
,	1202040104	HENRY	INW0417_00	DUCK CREEK-DRY FORK	INW0414_01		E. COLI	2008 2		Crosswalks map-verified - NEEDS FINAL RECHECK
,	61202040104 61202040104	HENRY	INW0417_00 INW0417_00	DUCK CREEK-DRY FORK DUCK CREEK-DRY FORK	INW0414_T1005 INW0414_T1006		E. COLI	2008 2 2008 2		Crosswalls map-verified - NEEDS FINAL RECHECK Crosswalls map-verified - NEEDS FINAL RECHECK
	1202040105	HENRY	INW0419_01	BUCK CREEK (DOWNSTREAM OF BIG BLUE RESERVOIR)1.66	INW0415_01	BUCK CREEK	E. COLI	2008 2	2	Crosswalks map-verified - NEEDS FINAL RECHECK
,	1202040105 1202040106	HENRY	INW0419_01	BUCK CREEK (DOWNSTREAM OF BIG BLUE RESERVOIR)1.66	INW0415_02		E. COLI	2008 2		Crosswalls map-verified - NEEDS FINAL RECHECK Crosswalls map-verified - NEEDS FINAL RECHECK
WHITE RIVER, EAST FORK S WHITE RIVER, EAST FORK	1202040106	HENRY	INW0415_T1004 INW0418_T1005	BIG BLUE RIVER BIG BLUE RIVER	INW0416_01 INW0416_02		E. COLI	2008 2 2008 2		UISSWAIS INJPORTING - NELD FINAL RELIECK COSSWAIS INJPORTING - NELD FINAL RELIECK COSSWAIS INJPORTING - NEED FINAL RELIECK
WHITE RIVER, EAST FORK 5	1202040107	HENRY	INW041B_00	MONTGOMERY CREEK	INW0417_01	MONTGOMERY CREEK	E. COLI	2008 2		Crosswalks map-verified - NEEDS FINAL RECHECK
,	1202040107 1202040108	HENRY	INW041B_00 INW041B_T1006	MONTGOMERY CREEK BIG BLUE RIVER	INW0417_T1001 INW0418_01		E. COLI	2008 2 2008 2		Crosswalls map-verified - NEEDS FINAL RECHECK Crosswalls map-verified - NEEDS FINAL RECHECK
WHITE RIVER, EAST FORK	1202040108	RUSH	INW041D_T1008	BIG BLUE RIVER	INW0418_02		E. COLI	2008 2		Cosswalis map-verified - NECO FINAL RECHECK Crosswalis map-verified - NECO FINAL RECHECK
WHITE RIVER, EAST FORK	1202040108	RUSH	INW041C_T1007	BIG BLUE RIVER	INW0418_02		E. COLI	2008 2		Crosswalks map-verified - NEEDS FINAL RECHECK
WHITE RIVER, EAST FORK S WHITE RIVER, WEST FORK	51202040108 51202020301	RUSH GREENE	INW041E_T1009 INW0241_T1019	BIG BLUE RIVER RICHLAND CREEK	INW0418_02 INW0231_02		E. COLI	2008 2 2008 2		Crosswalls map-verified - NEEDS FINAL RECHECK Crosswalls map-verified - NEEDS FINAL RECHECK
WHITE RIVER, WEST FORK 5	1202020301		INW0241_T1019	RICHLAND CREEK	INW0231_01	RICHLAND CREEK	E. COLI	2008 2	3	Crosswalks map-verified - NEEDS FINAL RECHECK
,	1202020301 1202020302		INW0241_T1164 INW0242_T1020	LITTLE RICHLAND CREEK RICHLAND CREEK	INW0231_T1002 INW0232_01		E. COLI	2008 2 2008 2		Crosswalls map-verified - NEEDS FINAL RECHECK Crosswalls map-verified - NEEDS FINAL RECHECK
	1202020302		INW0242_T1020	RICHLAND CREEK	INW0232_02		E. COLI	2008 2		Cosswalis map-verified - NECO FINAL RECHECK Crosswalis map-verified - NECO FINAL RECHECK
,	1202020304		INW0244_00	BEECH CREEK	INW0234_01		E. COLI	2008 2		Crosswalks map-verified - NEEDS FINAL RECHECK
WHITE RIVER, WEST FORK S WHITE RIVER, WEST FORK		GREENE GREENE	INW0244_00 INW0243_T1021	BEECH CREEK RICHLAND CREEK	INW0234_02 INW0235_01		E. COLI	2008 2 2008 2		Crosswalls map-verified - NEEDS FINAL RECHECK Crosswalls map-verified - NEEDS FINAL RECHECK
WHITE RIVER, WEST FORK 5	1202020308	GREENE	INW0245_T1022	RICHLAND CREEK	INW0238_01	RICHLAND CREEK	E. COLI	2008 2	3	Crosswalks map-verified - NEEDS FINAL RECHECK
WHITE RIVER, WEST FORK S		GREENE	INW0245_01 INW0245_00	RITTER BRANCH	INW0238_T1005		E. COLI	2008 2 2008 2		Crosswalks map-verified - NEEDS FINAL RECHECK Crosswalks map-verified - NEEDS FINAL RECHECK
WHITE RIVER, WEST FORK 5 GREAT LAKES 4	1202020308 1000040304	ADAMS	INW0245_00 INA0434_00	ORE BRANCH ST. MARYS RIVER-WILLSHIRE	INW0238_T1006 INA0435_01		E. COLI	2008 2 2008 2		Crosswalls map-verified - NEEDS FINAL RECHECK Crosswalls map-verified - NEEDS FINAL RECHECK
GREAT LAKES 4	1000040305	ADAMS	INA0434_00	ST. MARYS RIVER-WILLSHIRE	INA0435_T1001	ST. MARYS RIVER - UNNAMED TRIBUTARY	E. COLI	2008 2	4	Crosswalks map-verified - NEEDS FINAL RECHECK
	1000040402 1000040402	ADAMS ADAMS	INA0443_T1014 INA0443_T1020	GATES DITCH WITTMER NO 1 DITCH	INA0442_01 INA0442_T1004		E. COLI	2008 2 2008 2		Crosswalls map-verified - NEEDS FINAL RECHECK Crosswalls map-verified - NEEDS FINAL RECHECK
GREAT LAKES 4	1000040402	ADAMS	INA0443_T1008	HABEGGER DITCH	INA0442_T1004 INA0442_T1004	HABEGGER DITCH	E. COLI	2008 2		Utoswaits map-writted - NECLO FINAL RELIECK Crosswaits map-writted - NECLO FINAL RELIECK Crosswaits map-writted - NECLO FINAL RELIECK
GREAT LAKES 4	11000040402	ADAMS	INA0443_T1019	FARLOW DITCH AND TRIBS	INA0442_T1005	FARLOW DITCH	E. COLI	2008 2	4	Crosswalks map-verified - NEEDS FINAL RECHECK
	1000040402 1000040403	ADAMS ADAMS	INA0443_T1019 INA0442_T1007	FARLOW DITCH AND TRIBS BLUE CREEK	INA0442_T1006 INA0443_01		E. COLI	2008 2 2008 2		Crosswalls map-verified - NEEDS FINAL RECHECK Crosswalls map-verified - NEEDS FINAL RECHECK
GREAT LAKES 4	1000040403	ADAMS	INA0442_00	BLUE CREEK HEADWATERS (ADAMS)	INA0443_01	BLUE CREEK	E. COLI	2008 2	4	Crosswalks map-verified - NEEDS FINAL RECHECK
	1000040403	ADAMS	INA0442_00	BLUE CREEK HEADWATERS (ADAMS)	INA0443_T1001		E. COLI	2008 2		Crosswalks map-verified - NEEDS FINAL RECHECK
	1000040404 1000040404	ADAMS ADAMS	INA0444_00 INA0444_00	LITTLE BLUE CREEK LITTLE BLUE CREEK	INA0444_01 INA0444_02		E. COLI	2008 2 2008 2		Crosswalls map-verified - NEEDS FINAL RECHECK Crosswalls map-verified - NEEDS FINAL RECHECK
	1000040404	ADAMS	INA0444_00	LITTLE BLUE CREEK	INA0444_T1001	LITTLE BLUE CREEK - UNNAMED TRIBUTARY	E. COLI	2008 2		Crosswalks map-verified - NEEDS FINAL RECHECK
	1000040405 1000040405	ADAMS	INA0445_T1006	BLUE CREEK DUER DITCH (ADAMS) AND OTHER TRIBS	INA0445_01		E. COLI	2008 2 2008 2		Crosswalls map-verified - NEDS FINAL RECHECK
	1000040405	ADAMS ADAMS	INA0445_00 INA0445_00	DUER DITCH (ADAMS) AND OTHER TRIBS DUER DITCH (ADAMS) AND OTHER TRIBS	INA0445_01 INA0445_T1001		E. COLI	2008 2		Crosswalls map-verified - NEEDS FINAL RECHECK Crosswalls map-verified - NEEDS FINAL RECHECK
GREAT LAKES 4	1000040405	ADAMS	INA0445_00	DUER DITCH (ADAMS) AND OTHER TRIBS	INA0445_T1002	DUER DITCH	E. COLI	2008 2	4	Crosswalks map-verified - NEEDS FINAL RECHECK
	1000040405 1000040406	ADAMS ADAMS	INA0445_00 INA0447_00	DUER DITCH (ADAMS) AND OTHER TRIBS YELLOW CREEK	INA0445_T1003 INA0446_01		E. COLI	2008 2 2008 2		Crosswalls map-verified - NEEDS FINAL RECHECK Crosswalls map-verified - NEEDS FINAL RECHECK
	1000040406	ADAMS	INA0447_00	YELLOW CREEK	INA0446_02		E. COLI	2008 2		Classwaits majoretimed - NECDS FINAL RECHECK Crosswaits majoretimed - NECDS FINAL RECHECK
	1000040406	ADAMS	INA0447_T1002	MARTZ CREEK-RUPPERT DITCH AND UNNAMED TRIBUTARY	INA0446_T1004		E. COLI	2008 2		Crosswalks map-verified - NEEDS FINAL RECHECK
	1000040406 1000040407	ADAMS ADAMS	INA0447_T1002 INA0448_00	MARTZ CREEK-RUPPERT DITCH AND UNNAMED TRIBUTARY BORUM RUN AND TRIBS	INA0446_T1005 INA0447_01		E. COLI	2008 2 2008 2		Crosswalls map-verified - NEEDS FINAL RECHECK Crosswalls map-verified - NEEDS FINAL RECHECK
	1000040407	ADAMS	INA0448_00	BORUM RUN AND TRIBS	INA0447_T1004		E. COLI	2008 2		Cosswalis map-verified - NECO FINAL RECHECK Crosswalis map-verified - NECO FINAL RECHECK
	1000040407	ADAMS	INA0448_00	BORUM RUN AND TRIBS	INA0447_T1005		E. COLI	2008 2		Crosswalks map-verified - NEEDS FINAL RECHECK
	1000040407 1000040407	ADAMS ADAMS	INA0448_00 INA0448_00	BORUM RUN AND TRIBS BORUM RUN AND TRIBS	INA0447_T1006 INA0447_T1007		E. COLI	2008 2 2008 2		Crosswalls map-verified - NEEDS FINAL RECHECK Crosswalls map-verified - NEEDS FINAL RECHECK
GREAT LAKES 4	1000040408	ADAMS	INA0441_00	ST. MARYS RIVER	INA0448_01	ST. MARYS RIVER	E. COLI	2008 2	4	Crosswalks map-verified - NEEDS FINAL RECHECK
	1000040408 1000040408		INA0446_T1015	ST. MARYS RIVER	INA0448_02		E. COLI	2008 2		Crosswalls map-verified - NEEDS FINAL RECHECK Crosswalls map-verified - NEEDS FINAL RECHECK
	1000040408	ADAMS	INA0448_T1016 INA0449_T1017	ST. MARYS RIVER ST. MARYS RIVER	INA0448_03 INA0448_04		E. COLI	2008 2 2008 2		Lrosswaits map-verine - Nello Final Relheck Crosswaits map-verine - Nello Final Relheck
	1000040408	ADAMS	INA0446_00	PLEASANT MILLS AND TRIBS	INA0448_T1001	ST. MARYS RIVER - UNNAMED TRIBUTARY	E. COLI	2008 2	4	Crosswalks map-verified - NEEDS FINAL RECHECK
	1000040408 1000040408	ADAMS ADAMS	INA0446_00 INA0446_00	PLEASANT MILLS AND TRIBS PLEASANT MILLS AND TRIBS	INA0448_T1002 INA0448_T1003		E. COLI	2008 2 2008 2		Crosswalls map-verified - NEEDS FINAL RECHECK Crosswalls map-verified - NEEDS FINAL RECHECK
	1000040408	ADAMS	INA0446_00	PLEASANT MILLS AND TRIBS	INA0448_T1004		E. COLI	2008 2		Classwaits majoretimed - NECDS FINAL RECHECK Crosswalts majoretimed - NECDS FINAL RECHECK Crosswalts majoretimed - NECDS FINAL RECHECK
	1000040408	ADAMS	INA0446_00	PLEASANT MILLS AND TRIBS	INA0448_T1005		E. COLI	2008 2		Crosswalks map-verified - NEEDS FINAL RECHECK
	1000040408 1000040408	ADAMS ADAMS	INA0448_00 INA0448_00	BORUM RUN AND TRIBS BORUM RUN AND TRIBS	INA0448_T1006 INA0448_T1007		E. COLI	2008 2 2008 2		Crosswalls map-verified - NEEDS FINAL RECHECK Crosswalls map-verified - NEEDS FINAL RECHECK
	1000040408	ADAMS	INA0448_00 INA0449_00	DECATUR TRIBS	INA0448_T1007		E. COLI	2008 2		LIDSWAIRS INSPECTION OF ACCESS FINAL RECIPIECK Crosswallis map-refilled - NECES FINAL RECIPIECK Crosswallis map-refilled - NECES FINAL RECIPIECK
	1000040408	ADAMS	INA0449_00	DECATUR TRIBS	INA0448_T1009		E. COLI	2008 2	4	Crosswalks map-verified - NEEDS FINAL RECHECK
	1000040501 1000040501	ADAMS ADAMS	INA0452_00 INA0452_00	HOLTHOUSE DITCH-KOHNE DITCH HOLTHOUSE DITCH-KOHNE DITCH	INA0451_01 INA0451_T1003		E. COLI	2008 2 2008 2		Crosswalks map-verified - NEEDS FINAL RECHECK Crosswalks map-verified - NEEDS FINAL RECHECK
GREAT LAKES 4	1000040502	ADAMS	INA0453_T1018	ST. MARYS RIVER	INA0452_01	ST. MARYS RIVER	E. COLI	2008 2	4	Crosswalks map-verified - NEEDS FINAL RECHECK
	1000040502 1000040502	ADAMS ADAMS	INA0453_00	GERKE/WEBER DITCH AND TRIBS GERKE/WEBER DITCH AND TRIBS	INA0452_T1001		E. COLI	2008 2 2008 2		Crosswalls map-verified - NEDS FINAL BECHECK Consequence - NEDS FINAL BECHECK
	1000040502	ADAMS ADAMS	INA0453_00 INA0453_00	GERKE/WEBER DITCH AND TRIBS GERKE/WEBER DITCH AND TRIBS	INA0452_T1002 INA0452_T1003		E. COLI	2008 2 2008 2		Crosswalks map-verified - NEEDS FINAL RECHECK Crosswalks map-verified - NEEDS FINAL RECHECK
GREAT LAKES 4	1000040502	ADAMS	INA0453_00	GERKE/WEBER DITCH AND TRIBS	INA0452_T1004	HOLBROCK DITCH	E. COLI	2008 2	4	Crosswalks map-verified - NEEDS FINAL RECHECK
	1000040502		INA0453_00 INA0453_00	GERKE/WEBER DITCH AND TRIBS GERKE/WEBER DITCH AND TRIBS	INA0452_T1005 INA0452_T1006		E. COLI	2008 2 2008 2		Crosswalls map-verified - NEEDS FINAL RECHECK Crosswalls map-verified - NEEDS FINAL RECHECK
GREAT LAKES 4	1000040502	ADAMS	INA0453_00	GERKE/WEBER DITCH AND TRIBS	INA0452_T1000	WEBER DITCH	E. COLI	2008 2		Classwaits majoretimed - NECOS FINAL RECHECK Crosswaits majoretimed - NECOS FINAL RECHECK Crosswaits majoretimed - NECOS FINAL RECHECK
	1000040504	ADAMS	INA0454_T1021	ST. MARYS RIVER	INA0454_01	ST. MARYS RIVER	E. COLI	2008 2	4	Crosswalks map-verified - NEEDS FINAL RECHECK
	1000040504 1000040602		INA0454_T1012 INA0461_T1004	ST. MARYS RIVER TRIB ST. MARYS RIVER	INA0454_T1006 INA0462_01		E. COLI	2008 2 2008 2		Crosswalls map-verified - NEEDS FINAL RECHECK Crosswalls map-verified - NEEDS FINAL RECHECK
GREAT LAKES 4	1000040604	ALLEN	INA0463_T1003	ST. MARYS RIVER	INA0464_01	ST. MARYS RIVER	E. COLI	2008 2	4	Crosswalks map-verified - NEEDS FINAL RECHECK
	1000040604	ALLEN	INA0463_T1003	ST. MARYS RIVER	INA0464_02		E. COLI	2008 2 2008 2		Crosswalls map-werfilled - NEDS FINAL RECHECK Crosswalls map-werfilled - NEDS FINAL RECHECK Crosswalls map-werfilled - NEDS FINAL RECHECK
	11000040604	ALLEN	INA0463_00 INA0463_T1003	SNYDER DITCH AND OTHER TRIBS ST. MARYS RIVER	INA0464_02 INA0464_03		E. COLI	2008 2 2008 2		Crosswalls map-verified - NEEDS FINAL RECHECK Crosswalls map-verified - NEEDS FINAL RECHECK
GREAT LAKES 4	1000040604	ALLEN	INA0463_00	SNYDER DITCH AND OTHER TRIBS	INA0464_T1001	SNYDER DITCH	E. COLI	2008 2	4	Crosswalks map-verified - NEEDS FINAL RECHECK
	1000040604	ALLEN	INA0463_00 INA0463_00	SNYDER DITCH AND OTHER TRIBS SNYDER DITCH AND OTHER TRIBS	INA0464_T1002 INA0464_T1004		E. COLI	2008 2 2008 2		Crosswalks map-verified - NEEDS FINAL RECHECK Crosswalks map-verified - NEEDS FINAL RECHECK
	1000040604	ALLEN	INA0463_00	SNYDER DITCH AND OTHER TRIBS SNYDER DITCH AND OTHER TRIBS	INA0464_T1005		E. COLI	2008 2		Lrosswaits map-verified - NELD-FINAL RELHELK Crosswaits map-verified - NELD-FINAL REL
GREAT LAKES 4	1000040604	ALLEN	INA0463_00	SNYDER DITCH AND OTHER TRIBS	INA0464_T1006	ST. MARYS RIVER - UNNAMED TRIBUTARY	E. COLI	2008 2	4	Crosswalks map-verified - NEEDS FINAL RECHECK
	1000040605		INA0466_T1011 INA0466_T1012	SPY RUN CREEK SPY RUN CREEK-UNNAMED TRIBUTARIES	INA0465_01 INA0465_01		E. COLI	2008 2 2008 2		Crosswalls map-verified - NEEDS FINAL RECHECK Crosswalls map-verified - NEEDS FINAL RECHECK
GREAT LAKES 4	1000040605	ALLEN	INA0466_T1011	SPY RUN CREEK	INA0465_02	SPY RUN CREEK	E. COLI	2008 2		Classwaits majoretimed - NECOS FINAL RECHECK Crosswaits majoretimed - NECOS FINAL RECHECK Crosswaits majoretimed - NECOS FINAL RECHECK
GREAT LAKES 4	1000040605	ALLEN	INA0466_T1013	LOWTHER NEUHAUS DITCH	INA0465_03	SPY RUN CREEK	E. COLI	2008 2	4	Crosswalks map-verified - NEEDS FINAL RECHECK
	1000040605		INA0466_T1011 INA0466_T1012	SPY RUN CREEK SPY RUN CREEK-UNNAMED TRIBUTARIES	INA0465_03 INA0465_T1001		E. COLI	2008 2 2008 2		Crosswalls map-verified - NEEDS FINAL RECHECK Crosswalls map-verified - NEEDS FINAL RECHECK
GREAT LAKES 4	1000040605	ALLEN	INA0466_T1013	LOWTHER NEUHAUS DITCH	INA0465_T1003	LOWTHER NEUHAUS DITCH	E. COLI	2008 2	4	Crosswalks map-verified - NEEDS FINAL RECHECK
	1000040605		INA0466_T1014	LOWTHER NEUHAUS DITCH-UNNAMED TRIBUTARY	INA0465_T1003		E. COLI	2008 2		Crosswalls map-verified - NEDS FINAL BECHECK Consequence - NEDS FINAL BECHECK
	1000040605 1000040606	ALLEN	INA0466_T1022 INA0465_T1002	ST. MARYS RIVER ST. MARYS RIVER	INA0466_08 INA0466_01		E. COLI	2008 2 2008 2		Crosswalls map-verified - NEEDS FINAL RECHECK Crosswalls map-verified - NEEDS FINAL RECHECK
GREAT LAKES 4	1000040606	ALLEN	INA0465_T1002	ST. MARYS RIVER	INA0466_02	ST. MARYS RIVER	E. COLI	2008 2	4	Crosswalks map-verified - NEEDS FINAL RECHECK
	1000040606	ALLEN	INA0465_T1002 INA0465_T1002	ST. MARYS RIVER ST. MARYS RIVER	INA0466_03 INA0466_04		E. COLI	2008 2 2008 2		Crosswalks map-verified - NEEDS FINAL RECHECK Crosswalks map-verified - NEEDS FINAL RECHECK
	1000040606	ALLEN	INA0465_T1002	ST. MARYS RIVER	INA0466_05		E. COLI	2008 2		Lrosswaits map-verified - NELD-FINAL RELHELK Crosswaits map-verified - NELD-FINAL REL
GREAT LAKES 4	1000040606	ALLEN	INA0465_T1002	ST. MARYS RIVER	INA0466_06	ST. MARYS RIVER	E. COLI	2008 2	4	Crosswalks map-verified - NEEDS FINAL RECHECK
	1000040606	ALLEN	INA0465_T1002 INA0465_T1002	ST. MARYS RIVER ST. MARYS RIVER	INA0466_07 INA0466_08		E. COLI	2008 2 2008 2		Crosswalks map-verified - NEEDS FINAL RECHECK Crosswalks map-verified - NEEDS FINAL RECHECK
ONLAT LAKES 4	110000400000	ALLEN	11400403_11002	JI. IVINITI J NIVEN	1140U9UU_U0	JI. WINNI J RIVER	L. COLI	2006 2	7	AUGSMBIRS HIGH-TELLIGO FINAL RECORDER

Martin M	
MITCH MINISTRATE MINISTRA	
SATIONATION AUTONOMINA MANUAL M	
SATION MACHINE MACHI	
MINISTER MINISTER	
MINISTED MINISTED	
SATE MANUAL SATE MANUAL MANUA	
GAPT ALT GAPT G	
MACE MACE	
MATERIANS MATE	
MARTINIS MINORANIC MARTINIS	
SMAT LASS MODINOS ADMS MODES TOOK MODES TOOK MODES	
SAFAT LAMS 400004406 ADAMS INCAMP 0 YELLOW CEREK INCAMP 0 YELLOW C	
SMAT LAKS 100004006 ADAM	
SEAT LAKES 100000406 ALINN INADAS, 1004 TELLOW CEEK INADAS, 1005 ST. MARTS RIVER VER INADAS, 1005 ST. MARTS RIVER RIVER INADAS, 1005 ST. MARTS RIVER RIVE	
SHAT LAKES 1000000000	
UPER WASASH RVIR S 25/0010065 AV R0014, T1023 WASASH RVIR NR0151, Q2 WASASH RVIR C C.Q. 206 26 UPER WASASH RVIR S 25/00100502 ACAMS R0016, T1025 WASASH RVIR R NR0161, Q1 WASASH RVIR R NL0161, Q1	
UPDER WARASH NEW \$200100502 ADAMS MB0016_1025 WARASH RIVER INDRIED WARASH RIVER NUTRIENTS 2008 26 UPDER WARASH RIVER \$200100502 ADAMS HB0016_1025 WARASH RIVER INDRIED WARASH RIVER E. COU 2008 26 UPDER WARASH RIVER \$200100501 ADAMS HB0016_1025 WARASH RIVER INDRIED WARASH RIVER E. COU 2008 26 UPDER WARASH RIVER \$200100501 ADAMS HB0016_0 WARASH RIVER HB0016_0 WARASH RIVER E. COU 2008 26 UPDER WARASH RIVER \$2001005021 ADAMS HB0016_0 WARASH RIVER H. COU 2008 26 UPDER WARASH RIVER \$200100502 ADAMS HB0016_0 WARASH RIVER H. COU 2008 26 UPDER WARASH RIVER \$200100502 ADAMS HB0016_0 WARASH RIVER H. COU 2008 26 UPDER WARASH RIVER \$200100504 WELLS RB0016_1010 WARASH RIVER HR0016_0 WARASH RIVER	
UPPER WARACH RIVER \$20201025002 ADAMS NB01051, TID25 WARACHS RIVER NB01051, 01 WARACHS RIVER COL COL 2008 26	
UPER WARASH RIVER \$1201010502 ADAMS INB016, 170.55 WARASH RIVER ND016, 0.0 WARASH RIVER E.C.U. 208 56 UPER WARASH RIVER \$1201010501 ADAMS INB016, 0.0 WARASH RIVER ND016, 0.0	
UPPER WABASH NURE \$1.2010.00621 ADAMS NB0162_0 WABASH NURE \$1.2010.00622 ADAMS NB0163_0 WABASH NURE \$1.2010.00622 CLOU 205 26 UPPER WABASH NURE \$1.2010.00624 ADAMS NB0163_0 WABASH NURE ATTHEMEL CREEK INB0162_01 WABASH NURE \$1.2010.00622 CLOU 205 26 UPPER WABASH NURE \$1.2010.00644 WELS NB0164_1001 WABASH NURE ATTHEMEL CREEK INB0164_01 WABASH NURE \$1.2010.0064 CLOU 205 26 UPPER WABASH NURE \$1.2010.00644 WELS NB0164_1001 WABASH NURE INB0164_01 WABASH NURE \$1.2010.0064 WELS NB0164_1001 WABASH NURE INB0164_01 WABASH NURE \$1.2010.0064 WELS NB0164_1001 WABASH NURE INB0164_01 WABASH NURE \$1.2010.0064 WELS NB0164_1001 WABASH NURE NB0164_01 WABASH NURE NUTRIENTS 2.008 26 UPPER WABASH NURE \$1.2010.00601 WELS NB0164_1001 WABASH NURE MINER MINER MINER MINER MINER MINER MINER MINER MINER MINER MINER MINER MINER	
UPPER WABASH RVER \$1201010062 ADAMS INB0163_0 WABASH RIVER FEMERIC FEEK ND162_01 WABASH RIVER E. COU 208 26 UPPER WABASH RIVER \$1201010060 WELLS INB0163_00 WABASH RIVER HERBILE FEEK ND162_01 WABASH RIVER E. COU 208 26 UPPER WABASH RIVER \$1201010064 WELLS INB0164_101 WABASH RIVER NND164_01 WABASH RIVER E. COU 208 26 UPPER WABASH RIVER \$1201010064 WELLS INB0164_1101 WABASH RIVER NND164_01 WABASH RIVER E. COU 208 26 UPPER WABASH RIVER \$1201010064 WELLS INB0164_01 WABASH RIVER NND164_01 WABASH RIVER E. COU 208 26 UPPER WABASH RIVER \$1201010064 WELLS INB0164_01 WABASH RIVER NUTRIENTS 200 26 UPPER WABASH RIVER \$1201010061 WELLS INB017_17002 WABASH RIVER INB0164_01 WABASH RIVER NUTRIENTS 200 26 UPPER WABASH RIVER \$	
UPPER WABASH RIVER \$1201010602 ADAMS INB0163_00 WABASH RIVER FLORIDIOR E. COU 208 26 UPPER WABASH RIVER \$1201010604 WELLS INB0164_1001 WABASH RIVER INB0164_01 WABASH RIVER E. COU 208 26 UPPER WABASH RIVER \$1201010604 WELLS INB0164_1001 WABASH RIVER INB0164_01 WABASH RIVER E. COU 208 26 UPPER WABASH RIVER \$1201010604 WELLS INB0164_11001 WABASH RIVER INB0164_01 WABASH RIVER E. COU 208 26 UPPER WABASH RIVER \$1201010604 WELLS INB0164_11001 WABASH RIVER INB0164_01 WABASH RIVER INB0175_11002 WABASH RIVER INB0164_01 WABASH RIVER IND 178_11002 WABASH RIVER IND 178_11002 WABASH RIVER IND 178_11002 WABASH RIVER INB0184_01 WABASH RIVER	
UPPER WABASH RIVER 1201016064 WELLS N80164_T1001 WABASH RIVER N80164_01 WABASH RIVER N80164_D1 WABASH RIVER N	
UPPER WABASH RIVER 51201016004 WELLS NB0164_00 WABASH RIVER NB0164_01 WABASH RIVER NB0164_01 WABASH RIVER 51201016004 WELLS NB017_11002 WABASH RIVER NB018_101 WABASH RIVER NB018_101 WABASH RIVER NUTRIENTS 2008 26	
UPPER WABASH RIVER \$1201010604 WELLS NB0164_00 WABASH RIVER MIDITARY NB0164_01 WABASH RIVER NUTRIENTS 208 26 UPPER WABASH RIVER \$1201010801 WELLS NB017_11003 WABASH RIVER NB0181_01 WABASH RIVER E. COU 2008 26 UPPER WABASH RIVER \$1201010801 WELLS NB017_11002 WABASH RIVER NB0181_01 WABASH RIVER E. COU 2008 26 UPPER WABASH RIVER \$1201010801 WELLS NB017_11002 WABASH RIVER NB0181_01 WABASH RIVER E. COU 2008 26 UPPER WABASH RIVER \$1201010802 WELLS NB017_11002 WABASH RIVER MINISTEM NB0181_01 WABASH RIVER NUTRIENTS 208 26 UPPER WABASH RIVER \$1201010802 WELLS NB017_11004 WABASH RIVER NB0182_01 WABASH RIVER E. COU 2008 26 UPPER WABASH RIVER \$1201010802 WELLS NB017_11005 WABASH RIVER NB0182_01 WABASH RIVER NUTRIENTS 2008 26 <td></td>	
UPPER WABASH RIVER \$1201010801 WELLS INB017_T1003 WABASH RIVER MAINSTEM INB018_01 WABASH RIVER E. COU 2008 26 UPPER WABASH RIVER \$1201010801 WELLS INB017_T1002 WABASH RIVER INB018_01 WABASH RIVER E. COU 2008 26 UPPER WABASH RIVER \$1201010802 WELLS INB017_T1004 WABASH RIVER INB018_01 WABASH RIVER E. COU 2008 26 UPPER WABASH RIVER \$1201010802 WELLS INB017_T1004 WABASH RIVER MINISTEM INB0182_01 WABASH RIVER E. COU 2008 26 UPPER WABASH RIVER \$1201010802 WELLS INB017_T1005 WABASH RIVER MINISTEM INB0182_01 WABASH RIVER NUTRIENTS 2008 26 UPPER WABASH RIVER \$1201010802 WELLS INB017_T1005 WABASH RIVER MINISTEM INB0182_01 WABASH RIVER E. COU 2008 26 UPPER WABASH RIVER \$1201010802 WELLS INB017_T1006 WABASH RIVER MINISTEM INB0183_03 WABASH RIVER NUTRIENTS <td< td=""><td></td></td<>	
UPPER WABASH RIVER \$120010801 WELS N8017_T1002 WABASH RIVER N8018_01 WABASH RIVER C.OU 208 26 UPPER WABASH RIVER \$1201010801 WELS N8017_T1003 WABASH RIVER MAINSTEM N8018_01 WABASH RIVER NUTRIENTS 2008 26 UPPER WABASH RIVER \$1201010802 WELS N8017_T1005 WABASH RIVER MAINSTEM NR0182_01 WABASH RIVER NUTRIENTS 2008 26 UPPER WABASH RIVER \$1201010802 WELS N8017_T1005 WABASH RIVER MAINSTEM NR0182_01 WABASH RIVER NUTRIENTS 2008 26 UPPER WABASH RIVER \$1201010802 WELS N8017_T1005 WABASH RIVER MAINSTEM NR0182_01 WABASH RIVER E. COU 2008 26 UPPER WABASH RIVER \$1201010802 WELS N8017_T1005 WABASH RIVER MAINSTEM NR0182_01 WABASH RIVER NUTRIENTS 2008 26 UPPER WABASH RIVER \$1201010803 WELS NR017_T1006 WABASH RIVER MAINSTEM NR0183_03 WABASH RIVER NUTRIENTS 2008<	
UPPER WABASH RIVER \$1201010801 WELS INB017_T103 WABASH RIVER MAINSTEM INB018_01 WABASH RIVER NUTRIENTS 2008 26 UPPER WABASH RIVER \$1201010802 WELIS INB017_T1004 WABASH RIVER MAINSTEM INB018_01 WABASH RIVER E. COU 2008 26 UPPER WABASH RIVER \$1201010802 WELIS INB017_T1005 WABASH RIVER MAINSTEM INB0182_01 WABASH RIVER E. COU 2008 26 UPPER WABASH RIVER \$1201010802 WELIS INB017_T1005 WABASH RIVER MAINSTEM INB0182_01 WABASH RIVER E. COU 2008 26 UPPER WABASH RIVER \$1201010802 WELIS INB017_T1005 WABASH RIVER MAINSTEM INB0182_01 WABASH RIVER E. COU 2008 26 UPPER WABASH RIVER \$1201010802 WELIS INB017_T1006 WABASH RIVER MAINSTEM INB0183_03 WABASH RIVER NUTRIENTS 208 26 UPPER WABASH RIVER \$1201010803 WELIS INB017_T1006 WABASH RIVER MAINSTEM INB0183_03 WABASH RIVER E. COU<	
UPPER WABASH RIVER \$1201010802 WELLS INB0173_T1004 WABASH RIVER MAINSTEM INB0182_01 WABASH RIVER E. COU 2008 26 UPPER WABASH RIVER ST200100802 WELLS INB0174_T1005 WABASH RIVERMINISTEM INB0182_01 WABASH RIVER NUTRIENTS 2008 26 UPPER WABASH RIVER \$120010802 WELLS INB0173_T1004 WABASH RIVERMINISTEM INB0182_01 WABASH RIVER E. COU 26 6 UPPER WABASH RIVER \$120010802 WELLS INB0173_T1004 WABASH RIVERMINISTEM INB0182_01 WABASH RIVER NUTRIENTS 2008 26 UPPER WABASH RIVER \$120010803 WELLS INB0175_T1006 WABASH RIVERMINISTEM INB0183_03 WABASH RIVER NUTRIENTS 2008 26 UPPER WABASH RIVER \$1201010803 WELLS INB0175_T1006 WABASH RIVERMINISTEM INB0183_03 WABASH RIVER E. COU 2008 26 UPPER WABASH RIVER \$1201010803 WELLS INB0175_T1006 WABASH RIVERMINISTEM INB0184_01 WABASH RIVER E. COU 2008	
UPPER WABASH RIVER \$120010802 WELS INB0174_T105 WABASH RIVER MAINSTEM INB0182_01 WABASH RIVER E. CQU 2008 26 UPPER WABASH RIVER \$1201010802 WELS INB0173_T1004 WABASH RIVER INB0182_01 WABASH RIVER NUTRIENTS 2008 26 UPPER WABASH RIVER \$120010803 WELS INB0175_T1006 WABASH RIVER INB0183_03 WABASH RIVER E. CQU 2008 26 UPPER WABASH RIVER \$1200108003 WELS INB0175_T1006 WABASH RIVER MAINSTEM INB0183_03 WABASH RIVER E. CQU 2008 26 UPPER WABASH RIVER \$1200108004 HUNINGTON NB0175_T1006 WABASH RIVER MAINSTEM INB0183_03 WABASH RIVER E. CQU 2008 26	
UPPER WABASH RIVER 51201010802 WELLS INB0173_T1004 WABASH RIVER MAINSTEM INB0182_01 WABASH RIVER NUTRIENTS 2008 26 UPPER WABASH RIVER 51201010803 WELLS INB0175_T1006 WABASH RIVER MAINSTEM INB0183_03 WABASH RIVER NUTRIENTS 2008 26 UPPER WABASH RIVER 51201010803 WELLS INB0175_T1006 WABASH RIVER MAINSTEM INB0183_03 WABASH RIVER E. COU 2008 26 UPPER WABASH RIVER 51201010804 HUNTINGTON INB0175_T1007 WABASH RIVER INB0184_01 WABASH RIVER NUTRIENTS 2008 26	
UPPER WABASH RIVER \$1201010803 WELLS IN80175_T1006 WABASH RIVER MAINSTEM INB0183_03 WABASH RIVER NUTRIENTS 2008 26 UPPER WABASH RIVER \$1201010803 WELLS INB0175_T1006 WABASH RIVER MAINSTEM INB0183_03 WABASH RIVER E. COLI 2008 26 UPPER WABASH RIVER \$1201010804 HUNTINGTON INB0176_T1007 WABASH RIVER INB0184_D1 WABASH RIVER NUTRIENTS 2008 26	
UPPER WABASH RIVER 51201010804 HUNTINGTON INB0176_T1007 WABASH RIVER MAINSTEM INB0184_01 WABASH RIVER NUTRIENTS 2008 26	
UPPER WABASH RIVER 51201010804 HUNTINGTON INB0176_T1007 WABASH RIVER MAINSTEM INB0184_01 WABASH RIVER E. COLI 2008 26	
UPPER WABASH RIVER 51201011303 HUNTINGTON INB0192_T1009 WABASH RIVER - BELOW HUNTINGTON LAKE DAM INB01D3_01 WABASH RIVER NUTRIENTS 2008 26	
UPPER WABASH RIVER 51201011303 HUNTINGTON INB0192_T1009 WABASH RIVER - BELOW HUNTINGTON LAKE DAM INB0103_01 WABASH RIVER E. COLI 2008 26 UPPER WABASH RIVER 51201011303 HUNTINGTON INB0112_MI010 WABASH RIVER INB0103_02 WABASH RIVER NUTRIENTS 2008 26	
OFFER WARRISH RIVER \$1,00011303 HUNTINGTON NODEL; MIDD WARRISH RIVER NODELS, VERY N	
UPPER WABASH RIVER 51201011303 HUNTINGTON INB01E1_M1010 WABASH RIVER INB01D3_03 WABASH RIVER NUTRIENTS 2008 26	
UPPER WABASH RIVER 51201011303 HUNTINGTON INB01E1_M1010 WABASH RIVER E. COLI 2008 26 UPPER WABASH RIVER 51201011305 WABASH INB01E3_M1011 WABASH RIVER INB01D5_01 WABASH RIVER NUTRIENTS 2008 26	
UPPER WABASH RIVER \$120011305 WABASH INB0125_M1011 WABASH RIVER INB0105_01 WABASH RIVER NUTRIENTS 200 26 UPPER WABASH RIVER \$120011305 WABASH INB0105_01 WABASH RIVER \$1.00011305 \$26	
UPPER WABASH RIVER 51201011305 WABASH INB0183_M1011 WABASH RIVER INB01D5_01 WABASH RIVER E. COU 2008 26	
UPPER WABASH RIVER \$1201011305 WABASH INB01E3_M1029 WABASH RIVER INB01D5_01 WABASH RIVER NUTRIENTS 200 26 UPPER WABASH RIVER \$1201011401 WABASH RIVER INB01E1_01 WABASH RIVER E_COU 208 26	
UPPER WABASH RIVER 51201011401 WABASH INB01F1_M1012 WABASH RIVER INB01F1_M1012 WABASH RIVER E. COLI 2008 26 UPPER WABASH RIVER 51201011401 WABASH INB01F1_M1012 WABASH RIVER INB01E1_01 WABASH RIVER NUTRIENTS 2008 26	
UPPER WABASH RIVER 51201011403 WABASH INB01F2_M1013 WABASH RIVER INB01F3_01 WABASH RIVER E. COU 2008 26	
UPPER WABASH RIVER \$1220011403 WABASH INB01F2_M103 WABASH RIVER INB01E3_01 WABASH RIVER NUTRIENTS 208 26 UPPER WABASH RIVER \$1220011405 WABASH RIVER \$1220011405 \$1220011405 \$26	
UPPER WABASH RIVER \$1201011405 WABASH INB01F5_M1014 WABASH RIVER INB01F5_01 WABASH RIVER E. COLI 2008 26 UPPER WABASH RIVER \$1201011405 WABASH INB01F5_M1014 WABASH RIVER INB01E5_01 WABASH RIVER NUTRIENTS 2008 26	
UPPER WABASH RIVER 51201011405 WABASH INB01F8_M1015 WABASH RIVER INB01ES_01 WABASH RIVER E. COU 2008 26	
UPPER WABASH RIVER \$12201011405 WABASH INBOITE_MIDIS WABASH RIVER INBOITE_SIZE INBOITE_MIDIS WABASH RIVER NOBIES_01 WABASH RIVER NUTRIENTS 200 26 UPPER WABASH RIVER \$12201011405 MIAMI INBOITE_MIDIS WABASH RIVER NOBIES_01 WABASH RIVER E_COL 208 26	
UPPER WABASH RIVER 51201011406 MIAMI INB01F8_M1015 WABASH RIVER INB01E6_01 WABASH RIVER E. COLI 2008 26 UPPER WABASH RIVER 51201011406 MIAMI INB01F8_M1015 WABASH RIVER INB01E6_01 WABASH RIVER NUTRIENTS 2008 26	
UPPER WABASH RIVER 51201011407 MIAMI INB01F9_M1016 WABASH RIVER INB01E7_01 WABASH RIVER NUTRIENTS 2008 26	
UPPER WABASH RIVER 51201011407 MIAMI INB01Fa_M1017 WABASH RIVER INB01F2_01 WABASH RIVER NUTRIENTS 2008 26 UPPER WABASH RIVER 51201011407 MIAMI INB01F9_M1016 WABASH RIVER INB01F7_01 WABASH RIVER E. COLI 2008 26	
OFFER WARRAST NOVER 31.2010.11407 MIANI MODIFY_W1020 WARRAST NOVER MODIFY_01 WARRAST NOVER E. COU 2008 26 UPPER WARRAST NOVER 5. COU 2008 26 UPPER WARRAST NOVER 5. COU 2008 26	
UPPER WABASH RIVER 51201011602 MIAMI INB01G1_M1018 WABASH RIVER INB01G2_02 WABASH RIVER E. COLI 2008 26	
UPPER WABASH RIVER 51201011602 MIAMI INB01G1_M1018 WABASH RIVER INB01G2_02 WABASH RIVER NUTRIENTS 2008 26 UPPER WABASH RIVER 51201011602 MIAMI INB01G3_M1019 WABASH RIVER INB01G2_03 WABASH RIVER NUTRIENTS 2008 26	
UPPER WARRASH RIVER 51.2010.11602 MIAMI INDIGG.3, M1019 WARRASH RIVER INBUTG.2, 03 WARRASH RIVER NU RIVER	
UPPER WABASH RIVER 51201011603 CASS INB01G4_M1020 WABASH RIVER INB01G3_01 WABASH RIVER NUTRIENTS 2008 26	
UPPER WABASH RIVER 51201011603 CASS INB01G4_M1020 WABASH RIVER INB01G3_01 WABASH RIVER E. COLI 2008 26 UPPER WABASH RIVER 51201011603 CASS INB01J2_M1021 WABASH RIVER INB01G3_02 WABASH RIVER E. COLI 2008 26	
UPPER WABASH RIVER 51201011603 CASS INB0112_M1021 WABASH RIVER INB0163_02 WABASH RIVER E. COLI 2008 26 UPPER WABASH RIVER 51201011603 CASS INB0112_M1021 WABASH RIVER INB0163_02 WABASH RIVER NUTRIENTS 20.08 26	
UPPER WABASH RIVER 51201011603 CASS INB0114_M1022 WABASH RIVER INB01G3_03 WABASH RIVER E. COLI 2008 26	
UPPER WABASH RIVER 51201011603 CASS INB014_M1022 WABASH RIVER INB0163_03 WABASH RIVER NUTRIENTS 2008 26 UPPER WABASH RIVER 51201050104 CASS INB0511_M1001 WABASH RIVER INB0514_02 WABASH RIVER E. COLI 2008 26	
OFFICE WARDSTRIVES 51.201.0501.04 CASS INDUST_MILOU WARDSTRIVES 11.001.0501.04 CASS INDUST_MILOU WARDSTRIVES 51.201.0501.04 CASS INDUST_MILOU WARDSTRIVES 51.201.04 CASS INDUST_MILOU WARDSTRIVES 51.201.04 CASS INDUST_MILOU WARDSTRIVES 51.201.04 CASS INDUST_MILOU WARDSTRIVES 51.201.04 CASS IN	
UPPER WABASH RIVER 51201050206 CARROLL INB0521_M1002 WABASH RIVER INB0526_01 WABASH RIVER NUTRIENTS 2008 26	
UPPER WABASH RIVER \$1201050206 CARROLL INB0521_M1002 WABASH RIVER INB0526_01 WABASH RIVER E. COLI 2008 26 UPPER WABASH RIVER \$1201050303 CARROLL INB0532_M1003 WABASH RIVER E. COLI 2008 26	
OPPER WARRASH RIVER \$1,201050035 CARROLL INB0532_M1003 WARRASH RIVER E. CUU Z/D Z/D UPPER WARRASH RIVER \$1,201050030 CARROLL INB0532_M1003 WARRASH RIVER NUTRIENTS 2,005 2,6	
UPPER WABASH RIVER 51201050303 CARROLL INB0533_M1004 WABASH RIVER INB0533_01 WABASH RIVER E. COLI 2008 26	
UPPER WABASH RIVER \$1201050303 CARROLL INB0533_M1004 WABASH RIVER INB0533_01 WABASH RIVER NUTRIENTS 2008 26 UPPER WABASH RIVER \$1201050303 CARROLL INB0534_M1005 WABASH RIVER INB0533_01 WABASH RIVER NUTRIENTS 2008 26	
UPPER WARBASH RIVER 512/010503/3 CARROLL INB0534_M1005 WARBASH RIVER 108053_01 WARBASH RIVER 1.00 208 26 CARROLL INB0534_M1005 WARBASH RIVER 1.00 1.00 26 CARROLL INB0534_M1005 WARBASH RIVER 1.00 1.00 26 CARROLL INB0534_M1005 WARBASH RIVER 1.00 1.00 26 CARROLL INB0534_M1005 WARBASH RIVER 1.00 1.00 26 CARROLL INB0534_M1005 WARBASH RIVER 1.00 1.00 26 CARROLL INB0534_M1005 WARBASH RIVER 1.00 1.00 26 CARROLL INB0534_M1005 WARBASH RIVER 1.00 1.00 26 CARROLL INB0534_M1005 WARBASH RIVER 1.00 1.00 26 CARROLL INB0534_M1005 WARBASH RIVER 1.00 1.00 26 CARROLL INB0534_M1005 WARBASH RIVER 1.00 26 CARR	
UPPER WABASH RIVER 51201050602 TIPPECANOE INB0562_M1011 WABASH RIVER MAINSTEM INB0562_01 WABASH RIVER E. COLI 2008 26	
UPPER WABASH RIVER \$1201050602 TIPPECANOE INB0561_M1010 WABASH RIVER NUTRIENTS 2008 26 UPPER WABASH RIVER \$1201050602 TIPPECANOE INB0562_M101 WABASH RIVER NUTRIENTS 2008 26	
UPPER WARASH RIVE \$120,005002 IIPPECANUE INBOSE_UIL MIRASH RIVER MIRINS EM MINOSE_UI WARASH RIVER MIRINS 2006 26	
UPPER WABASH RIVER 51201050602 TIPPECANOE INB0573_M1012 WABASH RIVER INB0563_01 WABASH RIVER NUTRIENTS 2008 26	
UPPER WABASH RIVER 51201050602 TIPPECANOE INB0573_M1012 WABASH RIVER E. COLI 2008 26 LOWER WABASH RIVER 51201080203 TIPPECANOE INB0814_M1002 WABASH RIVER INB0823_01 WABASH RIVER NUTRIENTS 2008 26	
LOWER WARRASH RIVER 512/01892/03 IMPECANOLE INBUSTA_MILOZ WARRASH RIVER INBUSTA_MILOZ WARRASH RIVER INDUSTA_MILOZ WARRASH RIVER WARRASH RIVER WARRASH RIVER WARRASH RIVER WARRASH RIVER WARRASH RIVER	
LOWER WABASH RIVER 51201080203 TIPPECANOE INB0813_M1001 WABASH RIVER INB0823_01 WABASH RIVER NUTRIENTS 2008 26	
LOWER WABASH RIVER 51201080203 TIPPECANDE INB0813_M1001 WABASH RIVER INB0823_01 WABASH RIVER E. COLI 2008 26 LOWER WABASH RIVER 51201080203 TIPPECANDE INB0813 M1001 WABASH RIVER INB0823_01 WABASH RIVER IMPAIRED BIOTIC COMMUNITIES 2008 26	
LOWER WABASH RIVER 51201080203 TIPPECANOE INB0813_M1001 WABASH RIVER INB0823_01 WABASH RIVER IMPAIRED BIOTIC COMMUNITIES 2008 26 LOWER WABASH RIVER 51201080502 TIPPECANOE INB0831_M1003 WABASH RIVER INB0852_01 WABASH RIVER E. COLI 2008 26	
LOWER WABASH RIVER 51201080502 TIPPECANOE INB0831_M1003 WABASH RIVER D/S OF WEA CREEK INB0852_01 WABASH RIVER NUTRIENTS 2008 26	
LOWER WABASH RIVER 51201080503 TIPPECANOE INB0833_M1004 WABASH RIVER 6TANIVLE BROCK TO FLINT CREEK INB0833_01 WABASH RIVER E. COLU 2008 26	
LOWER WABASH RIVER 51201080503 TIPPECANOE INB0833_M1004 WABASH RIVER - GRANVILLE BRDG TO FLINT CREEK INB0853_01 WABASH RIVER NUTRIENTS 2008 26 LOWER WABASH RIVER 51201080507 FOUNTAIN INB0835_M1005 WABASH RIVER - COUNTY LINE TO LITTLE PINE CREEK INB0857_01 WABASH RIVER E. COLI 2008 26	
LOWER WABASH RIVER 51201080507 FOUNTAIN INB0835_M1005 WABASH RIVER - COUNTY LINE TO LITTLE PINE CREEK INB0857_01 WABASH RIVER NUTRIENTS 2008 26	
LOWER WABASH RIVER 51201080510 FOUNTAIN INB0838_M1007 WABASH RIVER 1000858_01 WABASH RIVER NUTRINTS 208 26	
LOWER WABASH RIVER 51201080510 FOUNTAIN INB0839_M1006 WABASH RIVER INB0854_01 WABASH RIVER E. COLI 2008 26 LOWER WABASH RIVER 51201080510 FOUNTAIN INB0839_M1006 WABASH RIVER INB0854_01 WABASH RIVER NUTRIENTS 2008 26	
LOWER WABASH RIVER 51201080510 FOUNTAIN INB0838_M1007 WABASH RIVER - BELOW INDEPENDENCE INB085A_01 WABASH RIVER E. COLI 2008 26	
LOWER WABASH RIVER	

BASIN LOWER WABASH RIVER	Hydrologic Unit Code	e COUNTY WARREN	Assessment Unit ID (Approved TMDL) INB0871 M1014	Assessment Unit Name (Approved TMDL) WABASH RIVER - ATTICA	Assessment Unit ID (Updated) INB0863 01	Assessment Unit Name (Updated) WABASH RIVER	Cause of Impairment NUTRIENTS	2008		INTERNAL NOTES HUC
LOWER WABASH RIVER	51201080603	WARREN	INB0871_M1014 INB0871_M1014	WABASH RIVER - ATTICA	INB0863_01	WABASH RIVER	DISSOLVED OXYGEN	2008	26 26	
LOWER WABASH RIVER	51201080603	WARREN	INB0871_M1014	WABASH RIVER - ATTICA	INB0863_01	WABASH RIVER	PH	2008	26	
LOWER WABASH RIVER	51201080604	WARREN	INB0881_M1015	WABASH RIVER	INB0864_01	WABASH RIVER	DISSOLVED OXYGEN	2008	26	
LOWER WABASH RIVER LOWER WABASH RIVER	51201080604 51201080604	WARREN WARREN	INB0881_M1015 INB0881_M1015	WABASH RIVER WABASH RIVER	INB0864_01 INB0864_01	WABASH RIVER WABASH RIVER	E. COLI NUTRIENTS	2008	26 26	
LOWER WABASH RIVER	51201080604	WARREN	INB0881_M1015	WABASH RIVER	INB0864_01	WABASH RIVER	PH	2008	26	
LOWER WABASH RIVER	51201080607	FOUNTAIN	INB0884_M1017	WABASH RIVER	INB0867_01	WABASH RIVER	NUTRIENTS	2008	26	
LOWER WABASH RIVER LOWER WABASH RIVER	51201080607 51201080607	FOUNTAIN FOUNTAIN	INB0884_M1017 INB0882_M1016	WABASH RIVER WABASH RIVER	INB0867_01 INB0867_01	WABASH RIVER WABASH RIVER	PH E. COLI	2008	26	
LOWER WABASH RIVER	51201080607	FOUNTAIN	INB0882_M1016 INB0884_M1017		INB0867_01	WABASH RIVER	E. COLI	2008	26 26	
LOWER WABASH RIVER	51201080607	FOUNTAIN	INB0882_M1016		INB0867_01	WABASH RIVER	NUTRIENTS	2008	26	
LOWER WABASH RIVER	51201080608	FOUNTAIN	INB0886_M1018		INB0868_01	WABASH RIVER	PH	2008	26	
LOWER WABASH RIVER LOWER WABASH RIVER	51201080608 51201080608	FOUNTAIN FOUNTAIN	INB0886_M1018		INB0868_01	WABASH RIVER WABASH RIVER	NUTRIENTS	2008	26	
LOWER WABASH RIVER	51201080808		INB0886_M1018 INB0894_M1020		INB0868_01 INB0883_01	WABASH RIVER	E. COLI E. COLI	2008	26 26	
LOWER WABASH RIVER	51201080803		INB0891_M1019		INB0883_01	WABASH RIVER	NUTRIENTS	2008	26	
LOWER WABASH RIVER	51201080803		INB0891_M1019		INB0883_01	WABASH RIVER	E. COLI	2008	26	
LOWER WABASH RIVER LOWER WABASH RIVER	51201080803 51201080803		INB0894_M1020 INB0891_M1019		INB0883_01 INB0883_01	WABASH RIVER WABASH RIVER	NUTRIENTS PH	2008	26 26	
LOWER WABASH RIVER	51201080803		INB08E1_M1050	WABASH RIVER - CAYUGA GEN STA TO MILL CR	INB08G2_01	WABASH RIVER	E. COLI	2008	26	
LOWER WABASH RIVER	51201081602		INB08E1_M1021	WABASH RIVER - VERMILION R TO CAYUGA GEN STA	INB08G2_01	WABASH RIVER	NUTRIENTS	2008	26	
LOWER WABASH RIVER	51201081602		INB08E1_M1050	WABASH RIVER - CAYUGA GEN STA TO MILL CR	INB08G2_01	WABASH RIVER	NUTRIENTS	2008	26	
LOWER WABASH RIVER LOWER WABASH RIVER	51201081602 51201081603		INB08E1_M1021 INB08E6_M1022	WABASH RIVER - VERMILION R TO CAYUGA GEN STA WABASH RIVER - MILL CR TO BELOW LTL VERMILION R	INB08G2_01 INB08G3_01	WABASH RIVER WABASH RIVER	E. COLI E. COLI	2008	26 26	
LOWER WABASH RIVER	51201081603		INB08E6_M1051	WABASH RIVER - LTL VERMILION R TO SUGAR CR	INB08G3_01	WABASH RIVER	E. COLI	2008	26	
LOWER WABASH RIVER	51201081603		INB08E6_M1051	WABASH RIVER - LTL VERMILION R TO SUGAR CR	INB08G3_01	WABASH RIVER	NUTRIENTS	2008	26	
LOWER WABASH RIVER	51201081603		INB08E6_M1022	WABASH RIVER - MILL CR TO BELOW LTL VERMILION R	INB08G3_01	WABASH RIVER	NUTRIENTS	2008	26	
LOWER WABASH RIVER LOWER WABASH RIVER	51201081605 51201081605		INB08F1_M1023 INB08F1_M1023	WABASH RIVER - SUGAR CR TO LTL RACCOON CR (VERMILLION) WABASH RIVER - SUGAR CR TO LTL RACCOON CR (VERMILLION)	INB08G5_03 INB08G5_03	WABASH RIVER WABASH RIVER	NUTRIENTS E. COLI	2008	26	
LOWER WABASH RIVER	51201081607		INB08M3_M1032		INB08G7_01	WABASH RIVER	NUTRIENTS	2008	26	
LOWER WABASH RIVER	51201081607	VERMILLION	INB08M4_M1033		INB08G7_01	WABASH RIVER	NUTRIENTS	2008	26	
LOWER WABASH RIVER LOWER WABASH RIVER	51201081607 51201081607		INB08M4_M1033		INB08G7_01	WABASH RIVER WABASH RIVER	E. COLI	2008	26 26	
LOWER WABASH RIVER	51201081607 51201081607		INB08M1_M1031 INB08M3_M1032		INB08G7_01 INB08G7_01	WABASH RIVER WABASH RIVER	E. COLI E. COLI	2008	26	
LOWER WABASH RIVER	51201081607		INB08M1_M1031		INB08G7_01	WABASH RIVER	NUTRIENTS	2008	26	
LOWER WABASH RIVER	51201081607	VERMILLION	INB08F2_M1024	WABASH RIVER	INB08G7_01	WABASH RIVER	E. COLI	2008	26	
LOWER WARASH RIVER	51201081607		INB08F2_M1024		INB08G7_01	WABASH RIVER	NUTRIENTS	2008	26	
LOWER WABASH RIVER LOWER WABASH RIVER	51201110406 51201110604	VIGO VIGO	INB1138_M1001 INB1142_M1002		INB1164_01 INB1164_02	WABASH RIVER WABASH RIVER	E. COLI E. COLI	2008	26	
LOWER WABASH RIVER	51201110604	VIGO	INB1142_M1002		INB1164_02	WABASH RIVER	E. COLI	2008	26	
LOWER WABASH RIVER	51201110605	VIGO	INB1145_M1003	WABASH RIVER	INB1165_03	WABASH RIVER	E. COLI	2008	26	
LOWER WARASH RIVER	51201110605 51201110904	VIGO	INB1156_M1004		INB1165_03	WABASH RIVER	E. COLI	2008	26	
LOWER WABASH RIVER LOWER WABASH RIVER	51201110904 51201110904	VIGO VIGO	INB1176_M1006 INB1174_M1005	WABASH RIVER-ASHMORE CREEK (ILL) WABASH RIVER	INB1194_01 INB1194_01	WABASH RIVER WABASH RIVER	E. COLI E. COLI	2008	26 26	
LOWER WABASH RIVER	512011110304	SULLIVAN	INB1194_M1007		INB11B3_01	WABASH RIVER	E. COLI	2008	26	
LOWER WABASH RIVER	51201111106	SULLIVAN	INB11A5_M1008	WABASH RIVER-RIVERVIEW	INB11B6_01	WABASH RIVER	E. COLI	2008	26	
LOWER WABASH RIVER	51201111303	SULLIVAN	INB11C4_M1009		INB11D3_01	WABASH RIVER	E. COLI	2008	26	
LOWER WABASH RIVER LOWER WABASH RIVER	51201111602 51201111602	SULLIVAN SULLIVAN	INB11F3_M1011 INB11F1_M1010		INB11G2_05 INB11G2_05	WABASH RIVER WABASH RIVER	E. COLI E. COLI	2008	26 26	
LOWER WABASH RIVER	51201111602	SULLIVAN	INB11F4_M1012		INB11G3_07	WABASH RIVER	E. COLI	2008	26	
LOWER WABASH RIVER	51201111701	KNOX	INB11H1_M1014		INB11H1_01	WABASH RIVER	E. COLI	2008	26	
LOWER WABASH RIVER	51201111701	KNOX	INB11H2_M1015		INB11H1_01	WABASH RIVER	E. COLI	2008	26	
LOWER WABASH RIVER LOWER WABASH RIVER	51201111703 51201111901	KNOX	INB11J1_M1017 INB11M1_M1019		INB11H3_01 INB11K1_03	WABASH RIVER WABASH RIVER	E. COLI E. COLI	2008	26 26	
LOWER WABASH RIVER	51201111901	KNOX	INB11K4_M1018		INB11K1_03	WABASH RIVER	E. COLI	2008	26	
LOWER WABASH RIVER	51201111903	KNOX	INB11M3_M1020		INB11K3_01	WABASH RIVER	E. COLI	2008	26	
LOWER WABASH RIVER	51201130201	KNOX	INB1311_M1001		INB1321_01	WABASH RIVER	E. COLI	2008	26	
LOWER WABASH RIVER LOWER WABASH RIVER	51201130204 51201130204	KNOX	INB1316_M1003 INB1315_M1002		INB1324_01 INB1324_01	WABASH RIVER WABASH RIVER	E. COLI E. COLI	2008	26 26	
LOWER WABASH RIVER	51201130206	KNOX	INB1333_M1005		INB1326_01	WABASH RIVER	E. COLI	2008	26	
LOWER WABASH RIVER	51201130206	KNOX	INB1331_M1004	WABASH RIVER	INB1326_01	WABASH RIVER	E. COLI	2008	26	
LOWER WABASH RIVER	51201130304	GIBSON	INB1341_M1006		INB1334_01	WABASH RIVER	E. COLI	2008	26	
LOWER WABASH RIVER LOWER WABASH RIVER	51201130305 51201130601	GIBSON GIBSON	INB1354_M1007 INB1361_M1008	WABASH RIVER WABASH RIVER	INB1335_03 INB1361_01	WABASH RIVER WABASH RIVER	E. COLI E. COLI	2008	26 26	
LOWER WABASH RIVER	51201130602	POSEY	INB1381_M1009		INB1362_01	WABASH RIVER	E. COLI	2008	26	
LOWER WABASH RIVER	51201130603	POSEY	INB1382_M1010		INB1363_02	WABASH RIVER	E. COLI	2008	26	
LOWER WABASH RIVER LOWER WABASH RIVER	51201130801 51201130803	POSEY POSEY	INB13A1_M1011		INB1381_01 INB1383 01	WABASH RIVER WABASH RIVER	E. COLI	2008	26	
LOWER WABASH RIVER	51201130803	POSEY	INB13A3_M1012 INB13A4_M1013		INB1383_U1 INB1384_01	WABASH RIVER	E. COLI E. COLI	2008	26 26	
LOWER WABASH RIVER	51201130805	POSEY	INB13A5_M1014		INB1385_01	WABASH RIVER	E. COLI	2008	26	
LOWER WABASH RIVER	51201130901	POSEY	INB13C1_M1015		INB1391_01	WABASH RIVER	E. COLI	2008	26	
LOWER WABASH RIVER LOWER WABASH RIVER	51201130902 51201130903	POSEY POSEY	INB13C2_M1016		INB1392_01 INB1393_01	WABASH RIVER WABASH RIVER	E. COLI	2008	26 26	
	51201130903 51201130904	POSEY	INB13D1_M1017 INB13D2_M1018		INB1393_01 INB1394_01	WABASH RIVER WABASH RIVER	E. COLI	2008		
WHITE RIVER, EAST FORK	51202040402	HANCOCK	INW0461_T1029	SUGAR CREEK (DOWNSTREAM OF GRAIN DITCH)	INW0442_01	SUGAR CREEK	E. COLI	2008	27	Crosswalks map-verified - NEEDS FINAL RECHECK
WHITE RIVER, EAST FORK		HANCOCK	INW0463_T1030		INW0443_01	SUGAR CREEK	E. COLI	2008		Crosswalks map-verified - NEEDS FINAL RECHECK
WHITE RIVER, EAST FORK WHITE RIVER, EAST FORK		HANCOCK HANCOCK	INW0464_T1003 INW0465_T1032		INW0445_01 INW0445_02	SUGAR CREEK SUGAR CREEK	E. COLI	2008		Crosswalls map-werfied - NEEDS FINAL RECHECK Crosswalls map-werfied - NEEDS FINAL RECHECK Crosswalls map-werfied - NEEDS FINAL RECHECK
WHITE RIVER, EAST FORK		HANCOCK	INW0463_T1032	SUGAR CREEK	INW0445_T1003	KIRKHOFF DITCH	E. COLI	2008		Cosswalis Impretinies - NELOS FINAL RECHECK Cosswalis map verified - NEEDS FINAL RECHECK
WHITE RIVER, EAST FORK	51202040702	JOHNSON	INW0488_00		INW0472_01	LITTLE SUGAR CREEK	E. COLI	2008	27	Crosswalks map-verified - NEEDS FINAL RECHECK
WHITE RIVER, EAST FORK		JOHNSON	INW0488_00	LITTLE SUGAR CREEK-CUTSINGER DITCH	INW0472_T1004	CUTSINGER DITCH	E. COLI	2008		Crosswalls map-verified - NEEDS FINAL RECHECK
WHITE RIVER, EAST FORK WHITE RIVER, EAST FORK		JOHNSON SHELBY	INW0481_T1034 INW0485_T1035	SUGAR CREEK-BROAD RIPPLE CAMP SUGAR CREEK-NEEDHAM	INW0473_01 INW0473_01	SUGAR CREEK SUGAR CREEK	E. COLI	2008		Crosswalls map-werfied - NEEDS FINAL RECHECK Crosswalls map-werfied - NEEDS FINAL RECHECK Crosswalls map-werfied - NEEDS FINAL RECHECK
WHITE RIVER, EAST FORK		JOHNSON	INW0489_T1036	SUGAR CREEK	INW0473_01 INW0474_01	SUGAR CREEK	E. COLI	2008		Crosswalis map-verified - NECED FINAL RECHECK Crosswalis map-verified - NECED FINAL RECHECK Crosswalis map-verified - NECED FINAL RECHECK
WHITE RIVER, EAST FORK	51202040704	SHELBY	INW048A_T1037	SUGAR CREEK	INW0474_01	SUGAR CREEK	E. COLI	2008	27	Crosswalks map-verified - NEEDS FINAL RECHECK
WHITE RIVER, EAST FORK		JOHNSON	INW0498_T1038	SUGAR CREEK	INW0475_01	SUGAR CREEK	E. COLI	2008	27	Crosswalls map-verified - NEEDS FINAL RECHECK
WHITE RIVER, EAST FORK WHITE RIVER, EAST FORK		JOHNSON JOHNSON	INW0498_00 INW0498_00		INW0475_01 INW0475_T1005	SUGAR CREEK SUGAR CREEK	E. COLI	2008	27	Crosswalls map-werfied - NEEDS FINAL RECHECK Crosswalls map-werfied - NEEDS FINAL RECHECK Crosswalls map-werfied - NEEDS FINAL RECHECK
UPPER WABASH RIVER	51201010401	JAY	INB0155_01		INB0141_01	LIMBERLOST CREEK	IMPAIRED BIOTIC COMMUNITIES			
UPPER WABASH RIVER	51201010401	JAY	INB0155_00	LIMBERLOST CREEK (FLOWING INTO OH)	INB0141_T1006	LIMBERLOST CREEK	IMPAIRED BIOTIC COMMUNITIES	2008	28	
UPPER WABASH RIVER	51201010401	JAY	INB0155_T1002		INB0141_T1007	WILSON CREEK	IMPAIRED BIOTIC COMMUNITIES			
UPPER WABASH RIVER UPPER WABASH RIVER	51201010401 51201010401	JAY JAY	INB0155_T1003 INB0155_T1008		INB0141_T1007 INB0141_T1008	WILSON CREEK FRANKS DRAIN	IMPAIRED BIOTIC COMMUNITIES IMPAIRED BIOTIC COMMUNITIES			
UPPER WABASH RIVER	51201010401	JAY	INB0155_T1008		INB0141_T1008	FRANKS DRAIN FRANKS DRAIN	IMPAIRED BIOTIC COMMUNITIES			
UPPER WABASH RIVER	51201010401	JAY	INB0155_T1009	YOUNG DITCH	INB0141_T1008	FRANKS DRAIN	IMPAIRED BIOTIC COMMUNITIES	2008	28	
UPPER WABASH RIVER	51201010401	JAY	INB0155_T1010		INB0141_T1008	FRANKS DRAIN	IMPAIRED BIOTIC COMMUNITIES			
UPPER WABASH RIVER UPPER WABASH RIVER	51201010401 51201010401	JAY JAY	INB0155_T1011 INB0155_T1012	EAST PRONG FRANKS DRAIN	INB0141_T1008 INB0141_T1008	FRANKS DRAIN FRANKS DRAIN	IMPAIRED BIOTIC COMMUNITIES IMPAIRED BIOTIC COMMUNITIES			
UPPER WABASH RIVER	51201010401	JAY	INB0155_T1005	WEST PRONG	INB0141_T1008	FRANKS DRAIN FRANKS DRAIN	IMPAIRED BIOTIC COMMUNITIES			
UPPER WABASH RIVER	51201010404	JAY	INB0156_01	LIMBERLOST CREEK (DOWNSTREAM OF PERRY DITCH)	INB0144_01	LIMBERLOST CREEK	IMPAIRED BIOTIC COMMUNITIES	2008	28	
UPPER WABASH RIVER	51201010404	JAY	INB0156_00	LIMBERLOST CREEK (UPSTREAM OF PERRY DITCH)	INB0144_01	LIMBERLOST CREEK	IMPAIRED BIOTIC COMMUNITIES	2008	28	
UPPER WABASH RIVER UPPER WABASH RIVER	51201010404 51201010404	JAY	INB0156_T1005 INB0156_T1002	MONTGOMERY DITCH HAFFNER DITCH-UNNAMED TRIBUTARY	INB0144_01 INB0144_T1001	LIMBERLOST CREEK HAFFNER DITCH	IMPAIRED BIOTIC COMMUNITIES IMPAIRED BIOTIC COMMUNITIES			
UPPER WABASH RIVER	51201010404	JAY	INB0156_T1002	HAFFNER DITCH HAFFNER DITCH	INB0144_T1001	HAFFNER DITCH	IMPAIRED BIOTIC COMMUNITIES			
UPPER WABASH RIVER	51201010404	JAY	INB0156_T1004	DAVISON DITCH-GLENZTER DITCH	INB0144_T1002	DAVIDSON DITCH	IMPAIRED BIOTIC COMMUNITIES	2008	28	
UPPER WABASH RIVER	51201010404	JAY	INB0156_T1008	WHEELER DITCH	INB0144_T1003	PERRY DITCH	IMPAIRED BIOTIC COMMUNITIES			
UPPER WABASH RIVER UPPER WABASH RIVER	51201010404 51201010404	JAY JAY	INB0156_T1007		INB0144_T1003	PERRY DITCH PERRY DITCH	IMPAIRED BIOTIC COMMUNITIES IMPAIRED BIOTIC COMMUNITIES			
UPPER WABASH RIVER GREAT MIAMI RIVER	51201010404 50800030703	JAY WAYNE	INB0156_T1009 ING0374_00		INB0144_T1003 ING0373_01	PERRY DITCH WHITEWATER RIVER, MIDDLE FORK OF EAST FORK	E. COLI	2008		
GREAT MIAMI RIVER	50800030703	WAYNE	ING0374_00		ING0373_01	WHITEWATER RIVER, MIDDLE FORK OF EAST FORK WHITEWATER RIVER, MIDDLE FORK OF EAST FORK	E. COLI	2008		
GREAT MIAMI RIVER	50800030705	WAYNE	ING0375_00		ING0375_02	WHITEWATER RIVER, WEST FORK OF EAST FORK	E. COLI	2008		

	Hydrologic Unit Code			Assessment Unit Name (Approved TMDL)			Cause of Impairment		IDL Key INTERNAL NOTES HUG
GREAT MIAMI RIVER	50800030708	WAYNE	ING0378_01	ELKHORN CREEK	ING0378_03		E. COLI	2008 29	
	50800030709 50800030712		ING0379_T1001	WHITE RIVER, EAST FORK-UNNAMED TRIBUTARIES (HUNT ROAD) SILVER CREEK - WHITEWATER LAKE	ING0379_T1015		E. COLI	2008 29	
	50800030712 50800030712	UNION	ING037D_00 ING037D_00	SILVER CREEK - WHITEWATER LAKE SILVER CREEK - WHITEWATER LAKE	ING037C_02 ING037C_03		E. COLI	2008 29 2008 29	
	50800030712	UNION	ING037D_00	SILVER CREEK - WHITEWATER LAKE	ING037C_03		E. COLI	2008 29	
	50800030712	UNION	ING037D_00	SILVER CREEK - WHITEWATER LAKE	ING037C_T1011		E. COLI	2008 29	
GREAT MIAMI RIVER	50800030712	UNION	ING037D_00	SILVER CREEK - WHITEWATER LAKE	ING037C_T1012	SILVER CREEK - UNNAMED TRIBUTARY	E. COLI	2008 29	
	50800030712	UNION	ING037D_00	SILVER CREEK - WHITEWATER LAKE	ING037C_T1013		E. COLI	2008 29	
	50800030714	UNION	ING037F_00	HANNA CREEK - DUBOIS CREEK	ING037E_06		E. COLI	2008 29	
	51202020201 51202020201	OWEN	INW0222_00	MILL CREEK-LITTLE MILL CREEK	INW0221_01		E. COLI	2006 30	
,	51202020201	OWEN OWEN	INW0222_00 INW0222_00	MILL CREEK-LITTLE MILL CREEK MILL CREEK-LITTLE MILL CREEK	INW0221_T1001 INW0221_T1002		E. COLI	2006 30 2006 30	
WHITE RIVER, WEST FORK			INW0221_00	BIG CREEK/LIMESTONE CREEK TRIBUTARIES	INW0222_T1001		E. COLI	2006 30	
WHITE RIVER, WEST FORK		OWEN	INW0221_00	BIG CREEK/LIMESTONE CREEK TRIBUTARIES	INW0222_T1002		E. COLI	2006 30	
WHITE RIVER, WEST FORK			INW0223_00	FALL CREEK AND OTHER TRIBUTARYS	INW0223_T1002		E. COLI	2006 30	
WHITE RIVER, WEST FORK	51202020203	OWEN	INW0223_T1018	MCCORMICKS CREEK	INW0223_T1003	MCCORMICKS CREEK	E. COLI	2006 30	Crosswalks map-verified - NEEDS FINAL RECHECK
WHITE RIVER, WEST FORK			INW0225_T1059	RATTLESNAKE CREEK	INW0224_02		E. COLI	2006 30	
WHITE RIVER, WEST FORK			INW0224_00	SPENCER TRIBUTARYS	INW0225_T1001		E. COLI	2006 30	
WHITE RIVER, WEST FORK			INW0225_00	RATTLESNAKE CREEK	INW0225_T1003		E. COLI	2006 30 2006 30	
WHITE RIVER, WEST FORK WHITE RIVER, WEST FORK			INW0227_00 INW0227_00	RACCOON CREEK-LITTLE RACCOON CREEK RACCOON CREEK-LITTLE RACCOON CREEK	INW0226_01 INW0226_02		E. COLI	2006 30 2006 30	
WHITE RIVER, WEST FORK			INW0228_00	RACCOON CREEK-LICK CREEK	INW0227_T1001		E. COLI	2006 30	
WHITE RIVER, WEST FORK		OWEN	INW0228_00	RACCOON CREEK-LICK CREEK	INW0227_01		E. COLI	2006 30	
WHITE RIVER, WEST FORK	51202020207	OWEN	INW0228_00	RACCOON CREEK-LICK CREEK	INW0227_02	RACCOON CREEK	E. COLI	2006 30	Crosswalks map-verified - NEEDS FINAL RECHECK
WHITE RIVER, WEST FORK		OWEN	INW022A_T1025	EAST FORK FISH CREEK	INW0228_01		E. COLI	2006 30	Crosswalks map-verified - NEEDS FINAL RECHECK
WHITE RIVER, WEST FORK		OWEN	INW022A_00	EAST FORK FISH CREEK	INW0228_01		E. COLI	2006 30	Crosswalks map-verified - NEEDS FINAL RECHECK
WHITE RIVER, WEST FORK WHITE RIVER, WEST FORK		OWEN	INW022B_00 INW022C_00	WEST FORK FISH CREEK FISH CREEK	INW0228_T1002 INW0229_01		E. COLI	2006 30 2006 30	Crosswalks map-verified - NEEDS FINAL RECHECK Crosswalks map-verified - NEEDS FINAL RECHECK
WHITE RIVER, WEST FORK		OWEN	INW022E_00	FISH CREEK	INW0229_02		E. COLI	2006 30	
WHITE RIVER, WEST FORK		OWEN	INW022E_00	FISH CREEK	INW0229_02		E. COLI	2006 30	
WHITE RIVER, WEST FORK		OWEN	INW022C_T1001	SAND LICK CREEK	INW0229_T1001		E. COLI	2006 30	
WHITE RIVER, WEST FORK	51202020209	OWEN	INW022D_T1002	FISH CREEK-UNNAMED TRIBUTARY	INW0229_T1002	FISH CREEK - UNNAMED TRIBUTARY	E. COLI	2006 30	Crosswalks map-verified - NEEDS FINAL RECHECK
WHITE RIVER, WEST FORK			INW022D_T1001	WEST FORK CREEK	INW0229_T1003		E. COLI	2006 30	
WHITE RIVER, WEST FORK			INW022E_T1001	MACK CREEK	INW0229_T1004		E. COLI	2006 30	
WHITE RIVER, WEST FORK			INW0229_00	JACK CREEK	INW022A_T1004		E. COLI	2006 30	
WHITE RIVER, WEST FORK WHITE RIVER, WEST FORK			INW0226_00 INW0226_00	MILLS CREEK/GOOSE CREEK TRIBUTARYS MILLS CREEK/GOOSE CREEK TRIBUTARYS	INW022A_T1001 INW022A_T1003		E. COLI	2006 30 2006 30	
WHITE RIVER, WEST FORK			INW0226_00 INW022F_00	BUCKHALL CREEK/GOOSE CREEK TRIBUTARYS	INW022A_11003 INW022B_T1003		E. COLI	2006 30	
WHITE RIVER, WEST FORK			INW022F_00	BUCKHALL CREEK/GOOSE CREEK TRIBUTARYS	INW022B_T1004		E. COLI	2006 30	
	51202020211		INW022F_00	BUCKHALL CREEK/GOOSE CREEK TRIBUTARYS	INW022B_T1002		E. COLI	2006 30	
UPPER WABASH RIVER	51201010703	HAMILTON	INW0175_T1039	Stony Creek	INW0173_01	STONY CREEK	E. COLI	2010 31	
WHITE RIVER, WEST FORK			INW0141_00	Killbuck Creek	INW0131_01		E. COLI	2010 31	
	51202010302		INW0143_00	Jakes Creek - Eagle Branch	INW0132_01		E. COLI	2010 31	
	51202010303		INW0142_00	Killbuck Creek - Thurston Ditch	INW0133_01		E. COLI	2010 31	
WHITE RIVER, WEST FORK WHITE RIVER, WEST FORK			INW0144_00 INW0146_00	Killbuck Creek - Pleasant Run Creek Little Killbuck Creek - Nelson Brook	INW0133_T1001 INW0134_01		E. COLI	2010 31 2010 31	
WHITE RIVER, WEST FORK			INW0145_00	Killbuck Creek	INW0137_01		E. COLI	2010 31	
WHITE RIVER, WEST FORK			INW0145_T1016	Killbuck Creek	INW0137_01		E. COLI	2010 31	
WHITE RIVER, WEST FORK			INW0147_T1017	Killbuck Creek - to mouth	INW0137_02		E. COLI	2010 31	
WHITE RIVER, WEST FORK	51202010309	MADISON	INW0149_00	Indian Creek (Madison)	INW0139_01		E. COLI	2010 31	
WHITE RIVER, WEST FORK			INW0151_00	Pipe Creek - Yeager Finley Menard Ditch	INW0141_01		E. COLI	2010 31	
WHITE RIVER, WEST FORK			INW0152_T1020	Pipe Creek	INW0142_01		E. COLI	2010 31	
WHITE RIVER, WEST FORK			INW0152_00	Pipe Creek	INW0142_01		E. COLI	2010 31	
WHITE RIVER, WEST FORK WHITE RIVER, WEST FORK			INW0153_T1021 INW0154_T1022	Pipe Creek Pipe Creek	INW0144_01 INW0144_02		E. COLI	2010 31 2010 31	
WHITE RIVER, WEST FORK			INW0154_T1022 INW0156_T1023	Pipe Creek	INW0145_01		E. COLI	2010 31	
WHITE RIVER, WEST FORK			INW0157_T1024	Pipe Creek	INW0145_01		E. COLI	2010 31	
WHITE RIVER, WEST FORK			INW0158_T1025	Pipe Creek	INW0146_01		E. COLI	2010 31	
WHITE RIVER, WEST FORK	51202010407	MADISON	INW0159_00	Pipe Creek - Hamilton County	INW0147_01		E. COLI	2010 31	
WHITE RIVER, WEST FORK			INW0159_T1026	Pipe Creek - Swanfelt Ditch to County Line	INW0147_01		E. COLI	2010 31	
WHITE RIVER, WEST FORK			INW0161_00	Duck Creek - Todd Ditch	INW0151_01		E. COLI	2010 31	
WHITE RIVER, WEST FORK WHITE RIVER, WEST FORK			INW0162_T1228 INW0162_T1028	Big Duck Creek Duck Creek - Elwood to Little Duck Creek	INW0152_01 INW0152_01		E. COLI	2010 31 2010 31	
WHITE RIVER, WEST FORK			INW0162_11028 INW0162_00	Little Duck Creek Basin	INW0152_01		E. COLI	2010 31	
WHITE RIVER, WEST FORK			INW0163_T1029	Duck Creek - Little Duck Creek to Polywog Creek	INW0153_01		E. COLI	2010 31	
WHITE RIVER, WEST FORK		TIPTON	INW0163_00	Polywog Creek	INW0153_T1001		E. COLI	2010 31	
WHITE RIVER, WEST FORK	51202010504	HAMILTON	INW0165_00	Bear Creek - West Fork Bear Creek	INW0154_01	BEAR CREEK	E. COLI	2010 31	
WHITE RIVER, WEST FORK			INW0166_T1031	Duck Creek	INW0155_01		E. COLI	2010 31	
WHITE RIVER, WEST FORK		HAMILTON	INW0164_T1030	Duck Creek	INW0155_01		E. COLI	2010 31	
WHITE RIVER, WEST FORK			INW0166_00	Duck Creek	INW0155_01		E. COLI	2010 31	
WHITE RIVER, WEST FORK WHITE RIVER, WEST FORK			INW0166_T1227 INW0172_00	Long Branch Sugar Run and other Tributaries	INW0155_T1002 INW0171_T1002		E. COLI	2010 31 2010 31	
WHITE RIVER, WEST FORK			INW0172_00 INW0174_00	Stony Creek - Headwaters	INW0171_11002 INW0172_01		E. COLI	2010 31	
WHITE RIVER, WEST FORK			INW0174_00 INW0175_00	Stony Creek - William Lock Ditch Tributaries	INW0172_01 INW0173_T1001		E. COLI	2010 31	
WHITE RIVER, WEST FORK			INW0176_00	William Lehr Ditch and other tributaries	INW0174_T1001	LEHR DITCH	E. COLI	2010 31	
WHITE RIVER, WEST FORK	51202010704	HAMILTON	INW0177_00	North Trib - Noblesville	INW0174_T1002	STONY CREEK - UNNAMED TRIBUTARY	E. COLI	2010 31	
WHITE RIVER, WEST FORK			INW0176_T1040	Stony Creek	INW0174_01		E. COLI	2010 31	
WHITE RIVER, WEST FORK			INW0177_T1041	Stony Creek	INW0174_01		E. COLI	2010 31	
	51201070301 51201070301		INB0746_01 INB0746_T1001	SWAMP CREEK-MOTT DITCH	INB0731_01		IMPAIRED BIOTIC COMMUNITIES		
	51201070301 51201070302		INB0746_T1001 INB0745_T1001A	FLOYD DITCH-PARIS DITCH CARTER DITCH	INB0731_T1001 INB0732_01		IMPAIRED BIOTIC COMMUNITIES IMPAIRED BIOTIC COMMUNITIES		
	51201070302	CLINTON	INB0745_T1001A INB0745_T1001	COLLIER DITCH	INB0732_01		IMPAIRED BIOTIC COMMUNITIES		
	51201070302	CLINTON	INB0745_03	KILMORE CREEK	INB0732_01	KILMORE CREEK	IMPAIRED BIOTIC COMMUNITIES		
UPPER WABASH RIVER	51201070302	CLINTON	INB0745_02	SHANTY CREEK	INB0732_01	KILMORE CREEK	IMPAIRED BIOTIC COMMUNITIES	2010 32	
	51201070302	TIPTON	INB0745_T1002	LYDY-FILLERWORTH DITCH	INB0732_T1002	LYDY-FILLERWORTH DITCH	IMPAIRED BIOTIC COMMUNITIES		
	51201070303	CLINTON	INB0747_T1001	DAVIS DITCH	INB0733_T1002	DAVIS DITCH	IMPAIRED BIOTIC COMMUNITIES		
	51201070303 51201070304		INB0747_T1002 INB0741_T1002	STUMP DITCH DUNN DITCH-CRIPE-DITCH	INB0733_T1003 INB0734_03		IMPAIRED BIOTIC COMMUNITIES IMPAIRED BIOTIC COMMUNITIES		
	51201070304		INB0741_T1002 INB0741_T1004	SOUTH FORK WILDCAT CREEK	INB0734_03		IMPAIRED BIOTIC COMMUNITIES		
	51201070304		INB0741_11004 INB0743_T1002	MANN DITCH	INB0735_T1002		IMPAIRED BIOTIC COMMUNITIES		
	51201070305		INB0743_00	PRAIRIE CREEK (HEADWATER)	INB0735_T1003		IMPAIRED BIOTIC COMMUNITIES		
UPPER WABASH RIVER	51201070306	CLINTON	INB0749_00	KILMORE CREEK	INB0736_04	KILMORE CREEK	E. COLI	2010 32	
	51201070306		INB0749_T1002	BOYLES DITCH	INB0736_T1005		IMPAIRED BIOTIC COMMUNITIES		
	51201070306		INB0749_T1002	BOYLES DITCH	INB0736_T1005		E. COLI	2010 32	
	51201070306		INB0749_T1001	BOYLES DITCH-UNNAMED TRIBUTARY	INB0736_T1005		E. COLI	2010 32	
	51201070306 51201070307		INB0749_T1001 INB074A_T1048	BOYLES DITCH-UNNAMED TRIBUTARY Heavilon Ditch - headwater	INB0736_T1005 INB0737_T1003		IMPAIRED BIOTIC COMMUNITIES E. COLI	2010 32 2010 32	
	51201070307		INB074A_T1048	Heavilon Ditch - headwater Heavilon Ditch - headwater	INB0737_T1003		DISSOLVED OXYGEN	2010 32	
	51201070307		INB0744_T1048	SOUTH FORK WILDCAT CREEK - MAINSTEM	INB0738_02		E. COLI	2010 32	
	51201070308	CLINTON	INB074A_T1020	South Fork Wildcat Creek - mainstem	INB0738_03	WILDCAT CREEK, SOUTH FORK - UNNAMED TRIBUTARY	E. COLI	2010 32	
UPPER WABASH RIVER	51201070308	CLINTON	INB0742_T1047	WILDCAT CREEK, SOUTH FORK-UNNAMED TRIBUTARY	INB0738_T1002	WILDCAT CREEK, SOUTH FORK - UNNAMED TRIBUTARY	IMPAIRED BIOTIC COMMUNITIES	2010 32	
	51201070309	CLINTON	INB074C_00	LAURAMIE CREEK (CLINTON CO)	INB0739_01		E. COLI	2010 32	
	51201070309	CLINTON	INB074C_01	LAURAMIE CREEK (TIPPECANOE CO)	INB0739_01		E. COLI	2010 32	
	51201070309 51201070309	CLINTON	INB074C_00	LAURAMIE CREEK (CLINTON CO) MCCLELLEN FICKLE DITCH	INB0739_01		IMPAIRED BIOTIC COMMUNITIES		
UPPER WABASH RIVER		CLINTON	INB074C_T1001 INB074C_T1001	MCCLELLEN FICKLE DITCH MCCLELLEN FICKLE DITCH	INB0739_T1001 INB0739_T1001		IMPAIRED BIOTIC COMMUNITIES E. COLI	2010 32	
UPPER WABASH RIVER UPPER WABASH RIVER							E. COLI	2010 32	
UPPER WABASH RIVER UPPER WABASH RIVER UPPER WABASH RIVER	51201070309 51201070309	CLINTON TIPPECANOE	INB074C T1002	HENTZ DITCH	INB0739 T1002				
UPPER WABASH RIVER UPPER WABASH RIVER UPPER WABASH RIVER UPPER WABASH RIVER	51201070309	TIPPECANOE	INB074C_T1002 INB074C_T1003	HENTZ DITCH ANDERSON DITCH	INB0739_T1002 INB0739_T1003		E. COLI	2010 32	
UPPER WABASH RIVER UPPER WABASH RIVER UPPER WABASH RIVER UPPER WABASH RIVER UPPER WABASH RIVER	51201070309 51201070309	TIPPECANOE TIPPECANOE				ANDERSON DITCH WILDCAT CREEK, SOUTH FORK	E. COLI	2010 32 2010 32	
UPPER WABASH RIVER UPPER WABASH RIVER UPPER WABASH RIVER UPPER WABASH RIVER UPPER WABASH RIVER UPPER WABASH RIVER UPPER WABASH RIVER UPPER WABASH RIVER	51201070309 51201070309 51201070309 51201070311 51201070311	TIPPECANOE TIPPECANOE TIPPECANOE TIPPECANOE	INB074C_T1003 INB074D_T1022 INB074E_00	ANDERSON DITCH SOUTH FORK WILDCAT CREEK SOUTH FORK WILDCAT CREEK - CARY CAMP	INB0739_T1003 INB073B_01 INB073B_02	ANDERSON DITCH WILDCAT CREEK, SOUTH FORK WILDCAT CREEK, SOUTH FORK	E. COLI E. COLI	2010 32 2010 32 2010 32	
UPPER WABASH RIVER UPPER WABASH RIVER UPPER WABASH RIVER UPPER WABASH RIVER UPPER WABASH RIVER UPPER WABASH RIVER UPPER WABASH RIVER UPPER WABASH RIVER UPPER WABASH RIVER	51201070309 51201070309 51201070309 51201070311	TIPPECANOE TIPPECANOE TIPPECANOE TIPPECANOE TIPPECANOE	INB074C_T1003 INB074D_T1022	ANDERSON DITCH SOUTH FORK WILDCAT CREEK	INB0739_T1003 INB073B_01	ANDERSON DITCH WILDCAT CREEK, SOUTH FORK WILDCAT CREEK, SOUTH FORK WILDCAT CREEK, SOUTH FORK	E. COLI	2010 32 2010 32 2010 32 2010 32	

GREAT MIAMI RIVER	Hydrologic Unit Code 50800030103	E COUNTY FAYETTE	Assessment Unit ID (Approved TMDL) ING0335_00*	Assessment Unit Name (Approved TMDL) DEETZ DITCH	Assessment Unit ID (Updated) ING0335_01	Assessment Unit Name (Updated) DEETZ DITCH	Cause of Impairment E. COLI	IR Cycle TI 2010 33	MDL Key	INTERNAL NOTES HUC
GREAT MIAMI RIVER	50800030103	RANDOLPH	ING0335_00*	NETTLE CREEK	ING0335_01 ING0313_06	NETTLE CREEK	E. COLI	2010 33	3	
GREAT MIAMI RIVER	50800030104	RANDOLPH	ING0312_T1002*	Whitewater River, West Fork	ING0314_04	WHITEWATER RIVER	E. COLI	2010 33	3	
GREAT MIAMI RIVER GREAT MIAMI RIVER	50800030104 50800030106	RANDOLPH FAYETTE	ING0311_T1001* ING0318_00*	Whitewater River, WF SIMON CREEK - ROY RUN	ING0314_04 ING0316_T1006	WHITEWATER RIVER ROY RUN	E. COLI E. COLI	2010 33 2010 33		
GREAT MIAMI RIVER	50800030108	HENRY	ING0314_00*	WHITEWATER RIVER - PRONGHORN RUN	ING0318_T1003	BEAR CREEK	E. COLI	2010 33		
GREAT MIAMI RIVER	50800030108	WAYNE	ING0314_T1003*	Whitewater River, West Fork	ING0318_01	WHITEWATER RIVER	E. COLI	2010 33		
GREAT MIAMI RIVER GREAT MIAMI RIVER	50800030108 50800030108	WAYNE WAYNE	ING031E_T1005* ING0316_T1004*	WHITEWATER RIVER - MILTON Whitewater River, West Fork	ING0318_02 ING0318_02	WHITEWATER RIVER WHITEWATER RIVER	E. COLI E. COLI	2010 33 2010 33		
GREAT MIAMI RIVER	50800030108	WAYNE	ING0314_00*	WHITEWATER RIVER - PRONGHORN RUN	ING0318_T1002	NETTLE CREEK	E. COLI	2010 33		
GREAT MIAMI RIVER	50800030108	WAYNE	ING0316_00*	WHITEWATER RIVER - CRIETZ CREEK	ING0318_T1007	CRIETZ CREEK	E. COLI	2010 33		
GREAT MIAMI RIVER GREAT MIAMI RIVER	50800030201 50800030202	FAYETTE RANDOLPH	ING0347_00* ING0323_00*	MUD CREEK - UNNAMED TRIBUTARY GREENS FORK CREEK MORGAN CREEK	ING0343_02 ING0322_01	MUD CREEK - UNNAMED TRIBUTARY GREENS FORK	E. COLI E. COLI	2010 33 2010 33		
GREAT MIAMI RIVER	50800030202	RANDOLPH	ING0323_00*	MUD CREEK	ING0322_01	MUD CREEK	E. COLI	2010 33		
GREAT MIAMI RIVER	50800030202	RANDOLPH	ING0323_T1001*	BLOOMINGPORT CREEK AND UNNAMED TRIBUTARIES	ING0322_T1012	BLOOMINGPORT CREEK	E. COLI	2010 33		
GREAT MIAMI RIVER GREAT MIAMI RIVER	50800030203 50800030204	WAYNE WAYNE	ING0324_00* ING0326_00*	PIGEON CREEK PIGEON CREEK - UNNAMED TRIBUTARY	ING0323_01 ING0324_01	PIGEON CREEK PIGEON CREEK - UNNAMED TRIBUTARY	E. COLI E. COLI	2010 33 2010 33		
GREAT MIAMI RIVER	50800030204	WAYNE	ING0325_00*	PIGEON CREEK - UNNAMED TRIBUTARY	ING0324_01	PIGEON CREEK - UNNAMED TRIBUTARY	E. COLI	2010 33		
GREAT MIAMI RIVER	50800030301	RANDOLPH	ING0331_00*	JOHNSON DITCH	ING0331_01	NOLANDS FORK	E. COLI	2010 33		
GREAT MIAMI RIVER GREAT MIAMI RIVER	50800030301 50800030301	RANDOLPH RANDOLPH	ING0331_00* ING0331_00*	JOHNSON DITCH JOHNSON DITCH	ING0331_T1010 ING0331_T1011	BOWEN DITCH CRETE DRAIN	E. COLI E. COLI	2010 33 2010 33		
GREAT MIAMI RIVER	50800030301	RANDOLPH	ING0331_00*	JOHNSON DITCH	ING0331_T1012	KELLY DITCH	E. COLI	2010 33		
GREAT MIAMI RIVER GREAT MIAMI RIVER	50800030301 50800030301	RANDOLPH WAYNE	ING0331_00* ING0331_00*	JOHNSON DITCH JOHNSON DITCH	ING0331_T1013 ING0331_T1014	NOLANDS FORK - UNNAMED TRIBUTARY POLE CREEK	E. COLI E. COLI	2010 33 2010 33		
GREAT MIAMI RIVER	50800030301	WAYNE	ING0331_00*	JOHNSON DITCH	ING0331_T1015	SLOW RUN	E. COLI	2010 33		
GREAT MIAMI RIVER	50800030301	WAYNE	ING0331_00*	JOHNSON DITCH	ING0331_T1016	YOUNGS BRANCH	E. COLI	2010 33		
GREAT MIAMI RIVER GREAT MIAMI RIVER	50800030302 50800030303	WAYNE WAYNE	ING0332_01* ING0333_00*	JOHNSON DITCH - UNNAMED TRIBUTARY TURKEY CREEK	ING0332_02 ING0333_01	JOHNSON DITCH - UNNAMED TRIBUTARY TURKEY CREEK	E. COLI E. COLI	2010 33 2010 33		
GREAT MIAMI RIVER	50800030303	WAYNE	ING0334_00*	TURKEY CREEK - UNNAMED TRIBUTARY	ING0334_01	TURKEY CREEK - UNNAMED TRIBUTARY	E. COLI	2010 33		
GREAT MIAMI RIVER	50800030403	FAYETTE	ING0347_01*	MUD CREEK	ING0343_01	MUD CREEK	E. COLI	2010 33		
GREAT MIAMI RIVER GREAT MIAMI RIVER	50800030403 50800030408	FAYETTE FAYETTE	ING0346_00* ING0349_00*	TURKEY CREEK INLET TO GOLDEN LAKE	ING0343_01 ING0348_T1003	TURKEY CREEK INLET TO GOLDEN LAKE	E. COLI E. COLI	2010 33 2010 33		
UPPER ILLINOIS RIVER	71200010102	ST. JOSEPH	INK0123_00	YELLOW BANK CREEK - JORDAN CREEK	INK0112_01	JORDANS CREEK	E. COLI	2010 34		Crosswalks map-verified
UPPER ILLINOIS RIVER	71200010102	ST. JOSEPH	INK0123_00	YELLOW BANK CREEK - JORDAN CREEK	INK0112_02	YELLOW BANK CREEK	E. COLI	2010 34	4	Crosswalks map-verified
UPPER ILLINOIS RIVER UPPER ILLINOIS RIVER	71200010102 71200010103	ST. JOSEPH LAPORTE	NA INK0122_00	NA - New reach indexed at high resolution PINE CREEK - PETER SARBER DITCH	INK0112_02A INK0113_T1002	YELLOW BANK CREEK PINE CREEK - UNNAMED TRIBUTARY	E. COLI E. COLI	2010 34 2010 34		Crosswalls map-verified Crosswalls map-verified
UPPER ILLINOIS RIVER	71200010103	MARSHALL	INK0122_00	PINE CREEK - PETER SARBER DITCH	INK0113_T1001	LEMERT DITCH	E. COLI	2010 34	4	Crosswalks map-verified
UPPER ILLINOIS RIVER	71200010103	ST. JOSEPH	INK0122_00	PINE CREEK - PETER SARBER DITCH	INK0113_01	PINE CREEK	E. COLI	2010 34		Crosswalks map-verified
UPPER ILLINOIS RIVER UPPER ILLINOIS RIVER	71200010105 71200010105	ST. JOSEPH ST. JOSEPH	INK0125_00 INK0125_00	KARLOFFEL CREEK KARLOFFEL CREEK	INK0115_01 INK0115_T1001	POTATO CREEK KANE DITCH	E. COLI E. COLI	2010 34 2010 34		Crosswalls map-verified Crosswalls map-verified
UPPER ILLINOIS RIVER	71200010105	ST. JOSEPH	INK0125_00	KARLOFFEL CREEK	INK0115_T1002	KARLOFFEL CREEK (UPSTREAM OF RUPET LAKE)	E. COLI	2010 34	4	Crosswalks map-verified
UPPER ILLINOIS RIVER UPPER ILLINOIS RIVER	71200010105 71200010105	ST. JOSEPH	INK0125_00	KARLOFFEL CREEK	INK0115_T1003	RUPEL LAKE - UNNAMED TRIBUTARY DITCH	E. COLI	2010 34 2010 34		Crosswalks map-verified Crosswalks map-verified
UPPER ILLINOIS RIVER UPPER ILLINOIS RIVER	71200010105 71200010106	ST. JOSEPH LAPORTE	INK0125_00 INK0126_00	KARLOFFEL CREEK PINE CREEK-HORACE MILLER DITCH	INK0115_T1004 INK0116_01	KARLOFFEL CREEK (NORTH LIBERTY) CANAL DITCH - UNNAMED TRIBUTARY	E. COLI	2010 34 2010 34		Crosswalis map-verified Crosswalis map-verified
UPPER ILLINOIS RIVER	71200010106	LAPORTE	NA	NA - New reach indexed at high resolution	INK0116_01A	CANAL DITCH - UNNAMED TRIBUTARY	E. COLI	2010 34		Crosswalks map-verified
UPPER ILLINOIS RIVER UPPER ILLINOIS RIVER	71200010106 71200010106	LAPORTE	INK0126_00 INK0126_00	PINE CREEK-HORACE MILLER DITCH PINE CREEK-HORACE MILLER DITCH	INK0116_T1001 INK0116_T1002	CANAL DITCH - UNNAMED TRIBUTARY CANAL DITCH - UNNAMED TRIBUTARY	E. COLI E. COLI	2010 34 2010 34		Crosswalls map-verified Crosswalls map-verified
UPPER ILLINOIS RIVER	71200010106	LAPORTE	INK0126_00	PINE CREEK-HORACE MILLER DITCH	INK0116_T1002	CANAL DITCH - UNNAMED TRIBUTARY	E. COLI	2010 34		Luswans napremied Crosswalts mapremied
UPPER ILLINOIS RIVER	71200010106	ST. JOSEPH	NA	NA - New reach indexed at high resolution	INK0116_T1002A	CANAL DITCH - UNNAMED TRIBUTARY	E. COLI	2010 34		Crosswalks map-verified
UPPER ILLINOIS RIVER UPPER ILLINOIS RIVER	71200010106 71200010203	ST. JOSEPH ST. JOSEPH	INK0126_00 INK0116_00	PINE CREEK-HORACE MILLER DITCH GEYER DITCH - GORDON AIRPORT/ CRUMSTOWN	INK0116_T1003 INK0123_01	CANAL DITCH - UNNAMED TRIBUTARY GEYER DITCH	E. COLI E. COLI	2010 34 2010 34		Crosswalls map-verified Crosswalls map-verified
UPPER ILLINOIS RIVER	71200010203	ST. JOSEPH	NA	NA - New reach indexed at high resolution	INK0123_01A	GEYER DITCH - UNNAMED TRIBUTARY	E. COLI	2010 34		Crosswalks map-verified
UPPER ILLINOIS RIVER	71200010203	ST. JOSEPH	NA	NA - New reach indexed at high resolution	INK0123_01B	GEYER DITCH - UNNAMED TRIBUTARY	E. COLI	2010 34		Crosswalks map-verified
UPPER ILLINOIS RIVER UPPER ILLINOIS RIVER	71200010203 71200010203	ST. JOSEPH ST. JOSEPH	NA INK0116_00	NA - New reach indexed at high resolution GEYER DITCH - GORDON AIRPORT/ CRUMSTOWN	INK0123_01C INK0123_T1001	GEYER DITCH - UNNAMED TRIBUTARY GEYER DITCH - UNNAMED TRIBUTARY	E. COLI E. COLI	2010 34 2010 34		Crosswalls map-verified Crosswalls map-verified
UPPER ILLINOIS RIVER	71200010203	ST. JOSEPH	INK0116_00	GEYER DITCH - GORDON AIRPORT/ CRUMSTOWN	INK0123_T1002	GEYER DITCH - UNNAMED TRIBUTARY	E. COLI	2010 34	4	Crosswalks map-verified
UPPER ILLINOIS RIVER	71200010203 71200010203	ST. JOSEPH ST. JOSEPH	INK0116_00	GEYER DITCH - GORDON AIRPORT/ CRUMSTOWN	INK0123_T1003 INK0123_T1004	GEYER DITCH - UNNAMED TRIBUTARY GEYER DITCH - UNNAMED TRIBUTARY	E. COLI E. COLI	2010 34 2010 34		Crosswalls map-verified
UPPER ILLINOIS RIVER UPPER ILLINOIS RIVER	71200010203	ST. JOSEPH	INK0116_00 INK0117_00	GEYER DITCH - GORDON AIRPORT/ CRUMSTOWN LASKOWSKI/NIESPODZIANY DITCHES	INK0123_11004 INK0124_03	NIESPODZIANY DITCH	E. COLI	2010 34		Crosswalls map-verified Crosswalls map-verified
UPPER ILLINOIS RIVER	71200010204	ST. JOSEPH	NA	NA - New reach indexed at high resolution	INK0124_03A	NIESPODZIANY DITCH - UNNAMED TRIBUTARY	E. COLI	2010 34		Crosswalks map-verified
UPPER ILLINOIS RIVER UPPER ILLINOIS RIVER	71200010204 71200010204	ST. JOSEPH ST. JOSEPH	NA INK0117_00	NA - New reach indexed at high resolution LASKOWSKI/NIESPODZIANY DITCHES	INK0124_03B INK0124_03C	NIESPODZIANY DITCH - UNNAMED TRIBUTARY NIESPODZIANY DITCH - UNNAMED TRIBUTARY	E. COLI E. COLI	2010 34 2010 34		Crosswalis map-verified Crosswalis map-verified
UPPER ILLINOIS RIVER	71200010204	ST. JOSEPH	NA	NA - New reach indexed at high resolution	INK0124_03D	NIESPODZIANY DITCH - UNNAMED TRIBUTARY	E. COLI	2010 34		Luswans napremied Crosswalts mapremied
UPPER ILLINOIS RIVER	71200010204	ST. JOSEPH	NA	NA - New reach indexed at high resolution	INK0124_03E	NIESPODZIANY DITCH - UNNAMED TRIBUTARY	E. COLI	2010 34		Crosswalks map-verified
UPPER ILLINOIS RIVER UPPER ILLINOIS RIVER	71200010204 71200010206	ST. JOSEPH ST. JOSEPH	INK0117_00 INK0112_00	LASKOWSKI/NIESPODZIANY DITCHES ALDRICH DITCH - SCHANG DITCH	INK0124_T1005 INK0126_01	NIESPODZIANY DITCH - UNNAMED TRIBUTARY KANKAKEE RIVER CANAL	E. COLI E. COLI	2010 34 2010 34		Crosswalks map-verified Crosswalks map-verified
UPPER ILLINOIS RIVER	71200010206	ST. JOSEPH	INK0112_00	ALDRICH DITCH - SCHANG DITCH	INK0126_02	KANKAKEE RIVER - UNNAMED TRIBUTARY	E. COLI	2010 34		Crosswalks map-verified
UPPER ILLINOIS RIVER	71200010206	ST. JOSEPH	INK0112_00	ALDRICH DITCH - SCHANG DITCH	INK0126_02A	KANKAKEE RIVER - UNNAMED TRIBUTARY LITTLE KANKAKEE RIVER	E. COLI	2010 34		Crosswalks map-verified
UPPER ILLINOIS RIVER UPPER ILLINOIS RIVER	71200010208 71200010208	LAPORTE LAPORTE	INK011B_00 NA	COLLINS DITCH NA - New reach indexed at high resolution	INK0128_01 INK0128_01A	LITTLE KANKAKEE RIVER	E. COLI	2010 34 2010 34		Crosswalls map-verified Crosswalls map-verified
UPPER ILLINOIS RIVER	71200010208	LAPORTE	INK011C_00	LITTLE KANKAKEE RIVER-BYRON	INK0128_02	LITTLE KANKAKEE RIVER	E. COLI	2010 34	4	Crosswalks map-verified
UPPER ILLINOIS RIVER	71200010208	LAPORTE	INK011C_00	LITTLE KANKAKEE RIVER-BYRON	INK0128_02A	LITTLE KANKAKEE RIVER - UNNAMED TRIBUTARY	E. COLI	2010 34		Crosswalls map-verified
UPPER ILLINOIS RIVER UPPER ILLINOIS RIVER	71200010208 71200010208	LAPORTE	INK011D_00 INK011C_00	LITTLE KANKAKEE RIVER-MILL CREEK-FISH LAKES LITTLE KANKAKEE RIVER-BYRON	INK0128_02B INK0128_T1001	MILL CREEK COLLINS DITCH	E. COLI	2010 34 2010 34		Crosswalls map-verified Crosswalls map-verified
UPPER ILLINOIS RIVER	71200010208	LAPORTE	INK011C_00	LITTLE KANKAKEE RIVER-BYRON	INK0128_T1002	LITTLE KANKAKEE RIVER - UNNAMED TRIBUTARY	E. COLI	2010 34	4	Crosswalks map-verified
UPPER ILLINOIS RIVER UPPER ILLINOIS RIVER	71200010209 71200010209	LAPORTE LAPORTE	INK011D_T1002	KANKAKEE RIVER KANKAKEE RIVER-MAINSTEM	INK0129_M1001 INK0129_M1001	KANKAKEE RIVER KANKAKEE RIVER	E. COLI	2010 34 2010 34		Crosswalls map-verified
UPPER ILLINOIS RIVER	71200010209	LAPORTE	INK011A_T1001 NA	NA - New reach indexed at high resolution	INK0129_M1001 INK0129_M1001C	KANKAKEE RIVER - UNNAMED TRIBUTARY	E. COLI	2010 34		Crosswalks map-verified Crosswalks map-verified
UPPER ILLINOIS RIVER	71200010209	LAPORTE	NA	NA - New reach indexed at high resolution	INK0129_M1001D	KANKAKEE RIVER - UNNAMED TRIBUTARY	E. COLI	2010 34	4	Crosswalks map-verified
UPPER ILLINOIS RIVER UPPER ILLINOIS RIVER	71200010209 71200010209	LAPORTE	NA NA	NA - New reach indexed at high resolution NA - New reach indexed at high resolution	INK0129_M1001E INK0129_M1001F	KANKAKEE RIVER - UNNAMED TRIBUTARY KANKAKEE RIVER - UNNAMED TRIBUTARY	E. COLI	2010 34 2010 34		Crosswalks map-verified Crosswalks map-verified
UPPER ILLINOIS RIVER	71200010209	LAPORTE	NA NA	NA - New reach indexed at high resolution NA - New reach indexed at high resolution	INK0129_M1001G	KANKAKEE RIVER - UNNAMED TRIBUTARY	E. COLI	2010 34		Ltoswais nap-verified Crosswais nap-verified
UPPER ILLINOIS RIVER	71200010209	LAPORTE	NA	NA - New reach indexed at high resolution	INK0129_M1001H	KANKAKEE RIVER - UNNAMED TRIBUTARY	E. COLI	2010 34	4	Crosswalks map-verified
UPPER ILLINOIS RIVER UPPER ILLINOIS RIVER	71200010209 71200010209	LAPORTE	NA INK0119_00	NA - New reach indexed at high resolution COUNTY LINE DITCH	INK0129_M1001I INK0129_T1001	KANKAKEE RIVER - UNNAMED TRIBUTARY RHODA DITCH	E. COLI	2010 34 2010 34		Crosswalls map-verified Crosswalls map-verified
UPPER ILLINOIS RIVER	71200010209	LAPORTE	NA	NA - New reach indexed at high resolution	INK0129_T1001A	RHODA DITCH - UNNAMED TRIBUTARY	E. COLI	2010 34		Ltoswais nap-verified Crosswais nap-verified
UPPER ILLINOIS RIVER	71200010209	LAPORTE	INK011D_00	LITTLE KANKAKEE RIVER-MILL CREEK-FISH LAKES	INK0129_T1002	BARRINGER DITCH	E. COLI	2010 34	4	Crosswalks map-verified
UPPER ILLINOIS RIVER UPPER ILLINOIS RIVER	71200010209 71200010209	ST. JOSEPH ST. JOSEPH	INK011A_00 INK011A_00	KANKAKEE RIVER-SOUSLEY LAKE-TASCHER DT KANKAKEE RIVER-SOUSLEY LAKE-TASCHER DT	INK0129_M1001A INK0129_M1001B	KANKAKEE RIVER CANAL - UNNAMED DITCH KANKAKEE RIVER - UNNAMED TRIBUTARY	E. COLI	2010 34 2010 34		Crosswalls map-verified Crosswalls map-verified
UPPER ILLINOIS RIVER	71200010209	ST. JOSEPH	NA	NA - New reach indexed at high resolution	INK0129_T1003	KALE LAKE INLET	E. COLI	2010 34	4	Crosswalks map-verified
UPPER ILLINOIS RIVER	71200010302 71200010302	MARSHALL	INK0152_00	YELLOW RIVER - NEWCOMER/ HERSCHBERGER DITCHES	INK0132_01	YELLOW RIVER	E. COLI	2010 34 2010 34		Crosswalls map-ver-infled
UPPER ILLINOIS RIVER UPPER ILLINOIS RIVER	71200010302 71200010302	MARSHALL ST. JOSEPH	INK0152_00 INK0152_00	YELLOW RIVER - NEWCOMER/ HERSCHBERGER DITCHES YELLOW RIVER - NEWCOMER/ HERSCHBERGER DITCHES	INK0132_T1001 INK0132_T1002	SARAH HERSHBERGER DITCH YELLOW RIVER - UNNAMED TRIBUTARY	E. COLI	2010 34 2010 34		Crosswalls map-verified Crosswalls map-verified
UPPER ILLINOIS RIVER	71200010303	KOSCIUSKO	INK0154_00	ARMEY DITCH	INK0133_01	ARMEY DITCH	E. COLI	2010 34	4	Crosswalks map-verified
UPPER ILLINOIS RIVER	71200010303 71200010305	KOSCIUSKO	INK0155_00	ARMEY DITCH	INK0133_T1001	ZEIGER DITCH	E. COLI	2010 34 2010 34		Crosswalls map-verified
UPPER ILLINOIS RIVER UPPER ILLINOIS RIVER	71200010305 71200010305	ST. JOSEPH ST. JOSEPH	INK0157_T1114 NA	BUNCH DITCH, WEST BRANCH NA - New reach indexed at high resolution	INK0135_01 INK0135_01A	BUNCH DITCH, WEST BRANCH BUNCH DITCH, WEST BRANCH - UNNAMED TRIBUTARY	E. COLI	2010 34 2010 34		Crosswalls map-verified Crosswalls map-verified
UPPER ILLINOIS RIVER	71200010305	ST. JOSEPH	INK0157_00	STOCK DITCH	INK0135_02	BUNCH DITCH, EAST BRANCH	E. COLI	2010 34	4	Crosswalks map-verified
UPPER ILLINOIS RIVER UPPER ILLINOIS RIVER	71200010305 71200010307	ST. JOSEPH KOSCIUSKO	INK0157_T1114 INK015B_00	BUNCH DITCH, WEST BRANCH DAUSMAN DITCH - LEMLER DITCH	INK0135_T1001 INK0137_01	MATTINGLY DITCH KINNEY DITCH	E. COLI	2010 34 2010 34		Crosswalks map-verified Crosswalks map-verified
UPPER ILLINOIS RIVER	71200010307	KOSCIUSKO	INK015B_00	DAUSMAN DITCH - LEMLER DITCH DAUSMAN DITCH - LEMLER DITCH	INK0137_U1 INK0137_T1001	SECHRIST DITCH	E. COLI	2010 34		Lrosswaits map-verified Crosswaits map-verified
UPPER ILLINOIS RIVER	71200010309	MARSHALL	INK0155_00	ARMEY DITCH	INK0139_01	YELLOW RIVER	E. COLI	2010 34	4	Crosswalks map-verified
UPPER ILLINOIS RIVER UPPER ILLINOIS RIVER	71200010309 71200010309	MARSHALL MARSHALL	INK0158_00 INK0159_00	YELLOW RIVER SELLS DITCH	INK0139_02 INK0139_T1002	YELLOW RIVER SELLS DITCH	E. COLI	2010 34 2010 34		Crosswalls map-verified Crosswalls map-verified
UPPER ILLINOIS RIVER	71200010303	JASPER	INK015G_00	YELLOW RIVER - ELMER SELTENRIGHT DITCH	INK0133_T1002	BROWN LEVEE DITCH	E. COLI	2010 34		Closwaits map-renired Croswaits map-renired Croswaits map-renired
UPPER ILLINOIS RIVER	71200010311	MARSHALL	INK015G_00	YELLOW RIVER - ELMER SELTENRIGHT DITCH	INK013B_04	SELLENRIGHT DITCH	E. COLI	2010 34	4	Crosswalks map-verified
UPPER ILLINOIS RIVER UPPER ILLINOIS RIVER	71200010311 71200010311	MARSHALL NEWTON	INK015G_T1101 INK015G_00	ELMER-SELLENRIGHT DITCH HEADWATERS YELLOW RIVER - ELMER SELTENRIGHT DITCH	INK013B_04 INK01B3_T1004	SELLENRIGHT DITCH BROWN LEVEE DITCH - UNNAMED TRIBUTARY	E. COLI	2010 34 2010 34		Crosswalls map-verified Crosswalls map-verified
UPPER ILLINOIS RIVER	71200010312	MARSHALL	INK015F_00	YELLOW RIVER	INK013C_01	YELLOW RIVER	E. COLI	2010 34	4	Crosswalks map-verified
UPPER ILLINOIS RIVER	71200010312	MARSHALL	INK015F_00	YELLOW RIVER	INK013C_T1001	DANIELS DITCH	E. COLI	2010 34		Crosswalks map-verified
UPPER ILLINOIS RIVER UPPER ILLINOIS RIVER	71200010312 71200010312	MARSHALL MARSHALL	INK015F_00 INK015F_00	YELLOW RIVER YELLOW RIVER	INK013C_T1002 INK013C_T1003	YELLOW RIVER - UNNAMED TRIBUTARY SELTENRIGHT DITCH	E. COLI	2010 34 2010 34		Crosswalls map-verified Crosswalls map-verified

HASIN				I					I-	
UPPER ILLINOIS RIVER	71200010312	Code COUNTY MARSHALL	Assessment Unit ID (Approved TMDL) INK015F_00	Assessment Unit Name (Approved TMDL) YELLOW RIVER	Assessment Unit ID (Updated) INK013C_T1004	Assessment Unit Name (Updated) GREER DITCH	Cause of Impairment E. COLI	2010 34		INTERNAL NOTES HU Crosswalls map verified
UPPER ILLINOIS RIVER	71200010312	MARSHALL	INK015F_00	YELLOW RIVER YELLOW RIVER	INK013C_T1004	ZIMMER DITCH	E. COLI	2010 34		Crosswals map-verified
UPPER ILLINOIS RIVER	71200010405	LAPORTE	INK0131_T1003	KANKAKEE RIVER-MAINSTEM	INK0145_M1002	KANKAKEE RIVER	E. COLI	2010 34		Crosswalks map-verified
UPPER ILLINOIS RIVER	71200010405	LAPORTE	INK0133_T1004	KANKAKEE RIVER-MAINSTEM	INK0145_M1002	KANKAKEE RIVER	E. COLI	2010 34		Crosswalks map-verified
UPPER ILLINOIS RIVER UPPER ILLINOIS RIVER	71200010405 71200010405	LAPORTE LAPORTE	INK0134_T1005 INK0138_T1006	KANKAKEE RIVER-MAINSTEM KANKAKEE RIVER-MAINSTEM	INK0145_M1002 INK0145_M1002	KANKAKEE RIVER KANKAKEE RIVER	E. COLI E. COLI	2010 34 2010 34		Crosswalls map-verified Crosswalls map-verified
UPPER ILLINOIS RIVER	71200010405	LAPORTE	NA	NA - New reach indexed at high resolution	INK0145_M1002A	KANKAKEE RIVER - UNNAMED TRIBUTARY	E. COLI	2010 34		Crosswals inspire indu
UPPER ILLINOIS RIVER	71200010405	LAPORTE	NA	NA - New reach indexed at high resolution	INK0145_M1002B	KANKAKEE RIVER - UNNAMED TRIBUTARY	E. COLI	2010 34		Crosswalks map-verified
UPPER ILLINOIS RIVER	71200010405	LAPORTE	NA	NA - New reach indexed at high resolution	INK0145_M1002C	KANKAKEE RIVER - UNNAMED TRIBUTARY	E. COLI	2010 34		Crosswalks map-verified
UPPER ILLINOIS RIVER UPPER ILLINOIS RIVER	71200010405 71200010405	LAPORTE LAPORTE	INK0131_00 INK0133_00	DEWAELE DITCH KANKAKEE RIVER-JOHNANI/WINCHELL DITCHES	INK0145_T1001 INK0145_T1002	KANKAKEE RIVER - UNNAMED TRIBUTARY KANKAKEE RIVER - UNNAMED TRIBUTARY	E. COLI	2010 34 2010 34		Crosswalls map-verified Crosswalls map-verified
UPPER ILLINOIS RIVER	71200010405	LAPORTE	NA	NA - New reach indexed at high resolution	INK0145_T1002	KANKAKEE RIVER - UNNAMED TRIBUTARY	E. COLI	2010 34		Crosswals inspire indu
UPPER ILLINOIS RIVER	71200010405	LAPORTE	INK0133_00	KANKAKEE RIVER-JOHNANI/WINCHELL DITCHES	INK0145_T1003	KANKAKEE RIVER - UNNAMED TRIBUTARY	E. COLI	2010 34		Crosswalks map-verified
UPPER ILLINOIS RIVER	71200010405	LAPORTE	NA	NA - New reach indexed at high resolution	INK0145_T1003A	KANKAKEE RIVER - UNNAMED TRIBUTARY	E. COLI	2010 34		Crosswalks map-verified
UPPER ILLINOIS RIVER	71200010405	LAPORTE	INK0133_00	KANKAKEE RIVER-JOHNANI/WINCHELL DITCHES	INK0145_T1004	KANKAKEE RIVER - UNNAMED TRIBUTARY	E. COLI	2010 34		Crosswalks map-verified
UPPER ILLINOIS RIVER UPPER ILLINOIS RIVER	71200010405 71200010405	LAPORTE LAPORTE	NA INK0134_00	NA - New reach indexed at high resolution JENSEN/PLACE DITCHES AND OTHER TRIBS	INK0145_T1004A INK0145_T1005	KANKAKEE RIVER - UNNAMED TRIBUTARY JENSEN DITCH	E. COLI E. COLI	2010 34 2010 34		Crosswalls map-verified Crosswalls map-verified
UPPER ILLINOIS RIVER	71200010405	LAPORTE	INK0134_00	JENSEN/PLACE DITCHES AND OTHER TRIBS	INK0145_T1006	KYLE DITCH	E. COLI	2010 34		Crosswalls may revified
UPPER ILLINOIS RIVER	71200010405	LAPORTE	INK0134_00	JENSEN/PLACE DITCHES AND OTHER TRIBS	INK0145_T1007	KANKAKEE RIVER - UNNAMED TRIBUTARY	E. COLI	2010 34		Crosswalks map-verified
UPPER ILLINOIS RIVER	71200010405	LAPORTE	INK0138_00	KANKAKEE RIVER-LONG DITCH	INK0145_T1009	LONG DITCH	E. COLI	2010 34		Crosswalks map-verified
UPPER ILLINOIS RIVER	71200010405	LAPORTE	INK0138_00	KANKAKEE RIVER-LONG DITCH	INK0145_T1010	KANKAKEE RIVER - UNNAMED TRIBUTARY	E. COLI	2010 34		Crosswalks map-verified
UPPER ILLINOIS RIVER UPPER ILLINOIS RIVER	71200010405 71200010405	LAPORTE STARKE	INK0138_00 INK0134_00	KANKAKEE RIVER-LONG DITCH JENSEN/PLACE DITCHES AND OTHER TRIBS	INK0145_T1011 INK0145_T1008	KANKAKEE RIVER - UNNAMED TRIBUTARY KANKAKEE RIVER - UNNAMED TRIBUTARY	E. COLI E. COLI	2010 34 2010 34		Crosswalls map-verified Crosswalls map-verified
UPPER ILLINOIS RIVER	71200010408	STARKE	INK013C_T1007	KANKAKEE RIVER-MAINSTEM	INK0148_M1003	KANKAKEE RIVER	E. COLI	2010 34		Crosswalks map-verified
UPPER ILLINOIS RIVER	71200010501	MARSHALL	INK0164_00	WOLF CREEK (MARSHALL)	INK0151_01	WOLF CREEK	E. COLI	2010 34		Crosswalks map-verified
UPPER ILLINOIS RIVER	71200010501	MARSHALL	NA	NA - New reach indexed at high resolution	INK0151_01A	WOLF CREEK - UNNAMED TRIBUTARY	E. COLI	2010 34		Crosswalks map-verified
UPPER ILLINOIS RIVER	71200010501 71200010501	MARSHALL MARSHALL	INK0164_00	WOLF CREEK (MARSHALL)	INK0151_T1001	WOLF CREEK - UNNAMED TRIBUTARY MYERS DITCH	E. COLI	2010 34 2010 34		Crosswalls map-verified
UPPER ILLINOIS RIVER UPPER ILLINOIS RIVER	71200010501	MARSHALL	INK0164_T1102 INK0164_00	MEYERS DITCH BASIN WOLF CREEK (MARSHALL)	INK0151_T1002 INK0151_T1003	LEFFERT DITCH	E. COLI E. COLI	2010 34 2010 34		Crosswalls map-verified Crosswalls map-verified
UPPER ILLINOIS RIVER	71200010501	MARSHALL	INK0164_00	WOLF CREEK (MARSHALL)	INK0151_T1004	WOLF CREEK - UNNAMED TRIBUTARY	E. COLI	2010 34		Crosswalks may everified
UPPER ILLINOIS RIVER	71200010501	MARSHALL	INK0164_00	WOLF CREEK (MARSHALL)	INK0151_T1005	HARTMAN DITCH	E. COLI	2010 34		Crosswalks map-verified
UPPER ILLINOIS RIVER	71200010503	MARSHALL	INK0165_00	YELLOW RIVER - LISTENBERGER/CLIFFTON DITCHES	INK0153_01	YELLOW RIVER	E. COLI	2010 34		Crosswalks map-verrified
UPPER ILLINOIS RIVER UPPER ILLINOIS RIVER	71200010503 71200010503	MARSHALL MARSHALL	INK0165_00 INK0165_00	YELLOW RIVER - LISTENBERGER/CLIFFTON DITCHES YELLOW RIVER - LISTENBERGER/CLIFFTON DITCHES	INK0153_T1001 INK0153_T1002	CLIFTON BRANCH LOWRY DITCH	E. COLI E. COLI	2010 34 2010 34		Crosswalls map-verified Crosswalls map-verified
UPPER ILLINOIS RIVER	71200010503	MARSHALL	INK0165_00 INK0167_00	GUNARD ANDERSON - CARL GJEMRE DITCHES	INK0153_11002 INK0154_01	EAGLE CREEK	E. COLI	2010 34		Lrosswals map-verified Crosswalls map-verified
UPPER ILLINOIS RIVER	71200010504	MARSHALL	INK0168_00	EAGLE LAKE - HARRY COOL CREEK	INK0154_T1001	COOL DITCH - UNNAMED TRIBUTARY	E. COLI	2010 34		Crosswalks map-verified
UPPER ILLINOIS RIVER	71200010504	MARSHALL	INK0167_00	GUNARD ANDERSON - CARL GJEMRE DITCHES	INK0154_T1002	EAGLE CREEK - UNNAMED TRIBUTARY	E. COLI	2010 34		Crosswalks map-verified
UPPER ILLINOIS RIVER	71200010504	STARKE	INK0169_00	EAGLE CREEK	INK0154_02	EAGLE CREEK (DOWNSTREAM OF CRABB DITCH)	E. COLI	2010 34		Crosswalls may verified
UPPER ILLINOIS RIVER UPPER ILLINOIS RIVER	71200010504 71200010504	STARKE STARKE	INK0169_00 INK0169_00	EAGLE CREEK EAGLE CREEK	INK0154_T1003 INK0154_T1004	ANDERSON DITCH CRABB DITCH	E. COLI E. COLI	2010 34 2010 34		Crosswalls map-verified Crosswalls map-verified
UPPER ILLINOIS RIVER	71200010504	STARKE	INK0169_00	EAGLE CREEK	INK0154_T1004	EAGLE CREEK - UNNAMED TRIBUTARY	E. COLI	2010 34		Crosswals map-verified Crosswalls map-verified
UPPER ILLINOIS RIVER	71200010504	STARKE	INK0169_00	EAGLE CREEK	INK0154_T1006	HOWARD DITCH	E. COLI	2010 34		Crosswalks map-verified
UPPER ILLINOIS RIVER	71200010505	STARKE	INK0166_00	YELLOW RIVER	INK0155_03	YELLOW RIVER	E. COLI	2010 34		Crosswalks map-verified
UPPER ILLINOIS RIVER	71200010505	STARKE	INK0166_00	YELLOW RIVER	INK0155_03A	YELLOW RIVER - UNNAMED DITCH (OAK GROVE, IN)	E. COLI	2010 34		Crosswalks map-verrified
UPPER ILLINOIS RIVER UPPER ILLINOIS RIVER	71200010505 71200010505	STARKE STARKE	INK0166_00 INK0166_00	YELLOW RIVER YELLOW RIVER	INK0155_T1004 INK0155_T1005	YELLOW RIVER - UNNAMED TRIBUTARY DITCH BOLEN DITCH	E. COLI E. COLI	2010 34 2010 34		Crosswalls map-verified Crosswalls map-verified
UPPER ILLINOIS RIVER	71200010505	STARKE	INK0166_00	YELLOW RIVER YELLOW RIVER	INK0155_T1005	YELLOW RIVER - UNNAMED TRIBUTARY	E. COLI	2010 34		Crosswals inspire indu
UPPER ILLINOIS RIVER	71200010506	STARKE	INK016A_00	YELLOW RIVER-KNOX	INK0156_01	YELLOW RIVER	E. COLI	2010 34		Crosswalks map-verified
UPPER ILLINOIS RIVER	71200010506	STARKE	INK016A_00	YELLOW RIVER-KNOX	INK0156_T1001	YELLOW RIVER - UNNAMED TRIBUTARY	E. COLI	2010 34		Crosswalks map-verified
UPPER ILLINOIS RIVER	71200010506	STARKE	INK016A_00	YELLOW RIVER-KNOX	INK0156_T1002	CANNON DITCH	E. COLI	2010 34		Crosswalks map-verified
UPPER ILLINOIS RIVER UPPER ILLINOIS RIVER	71200010506 71200010506	STARKE STARKE	INK016A_00 INK0143_00	YELLOW RIVER-KNOX JAIN DITCH	INK0156_T1003 INK0171_T1001	CAVANAUGH DITCH BOOTS DITCH	E. COLI E. COLI	2010 34 2010 34		Crosswalls map-verified Crosswalls map-verified
UPPER ILLINOIS RIVER	71200010506	STARKE	INK0143_00	JAIN DITCH	INK0171_T1001	ROBBINS DITCH - UNNAMED TRIBUTARY	E. COLI	2010 34		Crosswals inspire indu
UPPER ILLINOIS RIVER	71200010601	PULASKI	INK0174_00	BOGUS RUN-HOOK DITCH	INK0161_01	BOGUS RUN	E. COLI	2010 34		Crosswalks map-verified
UPPER ILLINOIS RIVER	71200010601	PULASKI	INK0174_00	BOGUS RUN-HOOK DITCH	INK0161_T1001	LOUGIS DITCH	E. COLI	2010 34		Crosswalks map-verified
UPPER ILLINOIS RIVER	71200010601	PULASKI	INK0174_00	BOGUS RUN-HOOK DITCH	INK0161_T1002	JAMES DITCH	E. COLI	2010 34		Crosswalks map-verified
UPPER ILLINOIS RIVER UPPER ILLINOIS RIVER	71200010601 71200010601	PULASKI PULASKI	NA INK0174_00	NA - New reach indexed at high resolution BOGUS RUN-HOOK DITCH	INK0161_T1002A INK0161_T1003	BOGUS RUN - UNNAMED TRIBUTARY BEEBE DITCH	E. COLI E. COLI	2010 34 2010 34		Crosswalls map-verified Crosswalls map-verified
UPPER ILLINOIS RIVER	71200010601	PULASKI	INK0174_00	BOGUS RUN-HOOK DITCH	INK0161_T1004	BOGUS RUN - UNNAMED TRIBUTARY	E. COLI	2010 34		Crosswalls may revified
UPPER ILLINOIS RIVER	71200010603	STARKE	INK0172_00	CRAIGMILE DITCH-WILLIAMS DITCH	INK0163_01	KANKAKEE RIVER - UNNAMED TRIBUTARY	E. COLI	2010 34		Crosswalks map-verified
UPPER ILLINOIS RIVER	71200010603	STARKE	INK0173_00	KLINE ARM-CRAIGMILE DITCH	INK0163_02	KANKAKEE RIVER - UNNAMED DITCH	E. COLI	2010 34		Crosswalks map-verified
UPPER ILLINOIS RIVER UPPER ILLINOIS RIVER	71200010603 71200010603	STARKE STARKE	INK0172_00	CRAIGMILE DITCH-WILLIAMS DITCH CRAIGMILE DITCH-WILLIAMS DITCH	INK0163_T1001	KANKAKEE RIVER - UNNAMED TRIBUTARY COTTONWOOD DITCH	E. COLI	2010 34 2010 34		Crosswalls map-verified
UPPER ILLINOIS RIVER	71200010603	STARKE	INK0172_00 INK0172_00	CRAIGMILE DITCH-WILLIAMS DITCH CRAIGMILE DITCH-WILLIAMS DITCH	INK0163_T1002 INK0163_T1003	KANKAKEE RIVER - UNNAMED TRIBUTARY	E. COLI E. COLI	2010 34 2010 34		Crosswalls map-verified Crosswalls map-verified
UPPER ILLINOIS RIVER	71200010603	STARKE	INK0173_00	KLINE ARM-CRAIGMILE DITCH	INK0163_T1004	PRETTYMAN DITCH	E. COLI	2010 34		Crosswalls map-verified
UPPER ILLINOIS RIVER	71200010603	STARKE	INK0173_00	KLINE ARM-CRAIGMILE DITCH	INK0163_T1005	KANKAKEE RIVER - UNNAMED DITCH	E. COLI	2010 34		Crosswalks map-verified
UPPER ILLINOIS RIVER	71200010604	STARKE	INK0175_00	BOGUS RUN	INK0164_01	BOGUS RUN	E. COLI	2010 34		Crosswalks map-verified
UPPER ILLINOIS RIVER UPPER ILLINOIS RIVER	71200010604 71200010604	STARKE STARKE	INK0175_T1010	PINE CREEK (STARKE) NA - New reach indexed at high resolution	INK0164_T1001 INK0164_T1001A	PINE CREEK PINE CREEK - UNNAMED TRIBUTARY	E. COLI E. COLI	2010 34 2010 34		Crosswalls map-verified Crosswalls map-verified
UPPER ILLINOIS RIVER	71200010604	STARKE	NA INK0175_00	NA - New reach indexed at high resolution BOGUS RUN	INK0164_T1001A INK0164_T1002	PINE CREEK - UNNAMED TRIBUTARY PINE CREEK - UNNAMED TRIBUTARY	E. COLI	2010 34		Crosswals map-verified Crosswalls map-verified
UPPER ILLINOIS RIVER	71200010004	MARSHALL	INK0143_00	JAIN DITCH	INK0171_01	MORSE DITCH	E. COLI	2010 34		Crosswalts map-verified Crosswalts map-verified
UPPER ILLINOIS RIVER	71200010701	STARKE	INK0143_00	JAIN DITCH	INK0171_T1001	BOOTS DITCH	E. COLI	2010 34		Crosswalks map-verified
UPPER ILLINOIS RIVER	71200010701	STARKE	INK0143_00	JAIN DITCH	INK0171_T1002	ROBBINS DITCH - UNNAMED TRIBUTARY	E. COLI	2010 34		Crosswalks map-verified
UPPER ILLINOIS RIVER UPPER ILLINOIS RIVER	71200010702 71200010702	LAPORTE	INK0141_00 INK0142_00	ROBBINS DITCH - KOONTZ LAKE ROBBINS DITCH - AMY KELLY DITCH	INK0172_01 INK0172_01	ROBBINS DITCH - UNNAMED TRIBUTARY ROBBINS DITCH - UNNAMED TRIBUTARY	E. COLI E. COLI	2010 34 2010 34		Crosswalls map-verified Crosswalls map-verified
UPPER ILLINOIS RIVER	71200010702	LAPORTE	INK0142_00 INK0142_00	ROBBINS DITCH - AMY KELLY DITCH ROBBINS DITCH - AMY KELLY DITCH	INK0172_01 INK0172_T1001	CARLSON DITCH	E. COLI	2010 34		Crosswals map-verified Crosswalls map-verified
UPPER ILLINOIS RIVER	71200010702	LAPORTE	INK0141_00	ROBBINS DITCH - KOONTZ LAKE	INK0172_T1001	CARLSON DITCH	E. COLI	2010 34		Crosswalks map-verified
UPPER ILLINOIS RIVER	71200010702	LAPORTE	INK0142_00	ROBBINS DITCH - AMY KELLY DITCH	INK0172_T1003	ROBBINS BRANCH - UNNAMED TRIBUTARY	E. COLI	2010 34		Crosswalks map-verified
UPPER ILLINOIS RIVER	71200010702 71200010702	STARKE STARKE	INK0142_00	ROBBINS DITCH - AMY KELLY DITCH ROBBINS DITCH - AMY KELLY DITCH	INK0172_T1004	ROBBINS BRANCH - UNNAMED TRIBUTARY AMY KELLY DITCH	E. COLI	2010 34 2010 34		Crosswalls map-verified Crosswalls map-verified
UPPER ILLINOIS RIVER UPPER ILLINOIS RIVER	71200010702 71200010703	STARKE	INK0142_00 INK0145_00	ROBBINS DITCH - AMY KELLY DITCH ROBBINS DITCH - SHEARIN DITCH	INK0172_T1005 INK0173_01	AMY KELLY DITCH ROBBINS DITCH	E. COLI E. COLI	2010 34 2010 34		Crosswalls map-verified Crosswalls map-verified
UPPER ILLINOIS RIVER	71200010703	STARKE	INK0145_00	KANKAKEE RIVER - BAILEY DITCH	INK0173_01	ROBBINS DITCH	E. COLI	2010 34		Cusswais inspire indu
UPPER ILLINOIS RIVER	71200010703	STARKE	INK0145_00	ROBBINS DITCH - SHEARIN DITCH	INK0173_T1001	BENNINGHOFF DITCH	E. COLI	2010 34		Crosswalks map-verified
UPPER ILLINOIS RIVER	71200010703	STARKE	INK0145_00	ROBBINS DITCH - SHEARIN DITCH	INK0173_T1002	GROSHANS DITCH	E. COLI	2010 34		Crosswalks map-verrified
UPPER ILLINOIS RIVER UPPER ILLINOIS RIVER	71200010703 71200010703	STARKE STARKE	INK0145_00 INK0145_00	ROBBINS DITCH - SHEARIN DITCH ROBBINS DITCH - SHEARIN DITCH	INK0173_T1003 INK0173_T1004	ROBBINS DITCH - UNNAMED TRIBUTARY DANIELSON DITCH	E. COLI E. COLI	2010 34 2010 34		Crosswalls map-verified Crosswalls map-verified
UPPER ILLINOIS RIVER	71200010703	STARKE	INK0145_00 INK0146_00	KANKAKEE RIVER - BAILEY DITCH	INK01/3_T1004 INK0173_T1005	KANKAKEE RIVER - UNNAMED TRIBUTARY	E. COLI	2010 34		Crosswals map-verified Crosswalls map-verified
UPPER ILLINOIS RIVER	71200010703	STARKE	INK0146_00	KANKAKEE RIVER - BAILEY DITCH	INK0173_T1006	SHEARIN DITCH	E. COLI	2010 34		Crosswalks map-verified
UPPER ILLINOIS RIVER	71200010704	STARKE	INK0146_00	KANKAKEE RIVER - BAILEY DITCH	INK0174_01	NEWTSON DITCH	E. COLI	2010 34		Crosswalks map-verified
UPPER ILLINOIS RIVER	71200010704	STARKE	INK0146_00	KANKAKEE RIVER - BAILEY DITCH	INK0174_T1001	COX DITCH	E. COLI	2010 34		Crosswalks map-verrified
UPPER ILLINOIS RIVER UPPER ILLINOIS RIVER	71200010704 71200010704	STARKE STARKE	INK0146_00 INK0146_00	KANKAKEE RIVER - BAILEY DITCH KANKAKEE RIVER - BAILEY DITCH	INK0174_T1002 INK0174_T1003	BAILY DITCH KANKAKEE RIVER - UNNAMED TRIBUTARY	E. COLI E. COLI	2010 34 2010 34		Crosswalls map-verified Crosswalls map-verified
UPPER ILLINOIS RIVER	71200010704	LAPORTE	NA	NA - New reach indexed at high resolution	INK0174_11003 INK0175_M1005A	KANKAKEE RIVER - UNNAMED TRIBUTARY	E. COLI	2010 34		Crosswals map-verified Crosswalls map-verified
UPPER ILLINOIS RIVER	71200010705	STARKE	INK0146_T1008	KANKAKEE RIVER	INK0174_M1004	KANKAKEE RIVER	E. COLI	2010 34		Crosswalks map-verified
UPPER ILLINOIS RIVER	71200010705	STARKE	INK0147_T1009	KANKAKEE RIVER	INK0175_M1005	KANKAKEE RIVER	E. COLI	2010 34		Crosswalks map-verified
UPPER ILLINOIS RIVER UPPER ILLINOIS RIVER	71200010705 71200010705	STARKE STARKE	INK0146_00 INK0147_00	KANKAKEE RIVER - BAILEY DITCH	INK0175_T1001 INK0175_T1001	KANKAKEE RIVER - UNNAMED TRIBUTARY KANKAKEE RIVER - UNNAMED TRIBUTARY	E. COLI E. COLI	2010 34 2010 34		Crosswalls map-verified Crosswalls map-verified
UPPER ILLINOIS RIVER UPPER ILLINOIS RIVER	71200010705 71200010802	LAPORTE	INK0147_00 INK0182_00	KANKAKEE RIVER - LARAMORE DITCH TUESBURG DITCH HANNA ARM-WILLIAMS ARM	INK0175_T1001 INK0182_01	KANKAKEE RIVER - UNNAMED TRIBUTARY HANNA ARM OF TUESBURG DITCH	E. COLI	2010 34 2010 34		Crosswalls map-verified Crosswalls map-verified
UPPER ILLINOIS RIVER	71200010802	LAPORTE	INK0182_00	TUESBURG DITCH HANNA ARM-WILLIAMS ARM	INK0182_02	KANKAKEE RIVER - UNNAMED TRIBUTARY	E. COLI	2010 34		Cusswais inspire indu
UPPER ILLINOIS RIVER	71200010802	LAPORTE	INK0182_00	TUESBURG DITCH HANNA ARM-WILLIAMS ARM	INK0182_T1001	DAVIDSON DRAIN	E. COLI	2010 34		Crosswalks map-verified
UPPER ILLINOIS RIVER	71200010802	LAPORTE	INK0182_00	TUESBURG DITCH HANNA ARM-WILLIAMS ARM	INK0182_T1002	HANNA ARM OF TUESBURG DITCH	E. COLI	2010 34		Crosswalks map-verified
UPPER ILLINOIS RIVER UPPER ILLINOIS RIVER	71200010802 71200010806	LAPORTE LAPORTE	INK0182_00 INK0183_M1011	TUESBURG DITCH HANNA ARM-WILLIAMS ARM KANKAKEE RIVER-ENGLISH LAKE	INK0182_T1003 INK0186_M1006	WILLIAM ARM OF TUESBURG DITCH KANKAKEE RIVER	E. COLI E. COLI	2010 34 2010 34		Crosswalls map-verified Crosswalls map-verified
UPPER ILLINOIS RIVER	71200010806	LAPORTE	INK0183_M1011 INK0183_00	KANKAKEE RIVER-ENGLISH LAKE KANKAKEE RIVER-ORIGER DITCH	INK0186_M1006 INK0186_T1003	KANKAKEE RIVER - UNNAMED TRIBUTARY	E. COLI	2010 34		Crosswals map-verified Crosswalls map-verified
UPPER ILLINOIS RIVER	71200010806	LAPORTE	INK0183_00	KANKAKEE RIVER-ORIGER DITCH	INK0186_T1004	KANKAKEE RIVER - UNNAMED TRIBUTARY	E. COLI	2010 34		Crosswalks map-verified
UPPER ILLINOIS RIVER	71200010806	LAPORTE	INK0183_00	KANKAKEE RIVER-ORIGER DITCH	INK0186_T1007	KANKAKEE RIVER - UNNAMED TRIBUTARY	E. COLI	2010 34		Crosswalks map-verified
UPPER ILLINOIS RIVER	71200010806	STARKE	INK0183_00	KANKAKEE RIVER-ORIGER DITCH	INK0186_T1001	GREEN DITCH	E. COLI	2010 34		Crosswalls map-verified
UPPER ILLINOIS RIVER	71200010806 71200010806	STARKE STARKE	INK0183_00 INK0183_00	KANKAKEE RIVER-ORIGER DITCH KANKAKEE RIVER-ORIGER DITCH	INK0186_T1002 INK0186_T1005	ORIGER DITCH KANKAKEE RIVER - UNNAMED TRIBUTARY	E. COLI E. COLI	2010 34 2010 34		Crosswalls map-verified Crosswalls map-verified
			INK0183_00	KANKAKEE RIVER-ORIGER DITCH	INK0186_T1005	KANKAKEE RIVER - UNNAMED TRIBUTARY	E. COLI	2010 34		Cusswais inspire indu
UPPER ILLINOIS RIVER UPPER ILLINOIS RIVER UPPER ILLINOIS RIVER	71200010806	STARKE	IIAK0192 ⁰ 00							
UPPER ILLINOIS RIVER	71200010806 71200010806 71200010806	STARKE STARKE STARKE	INK0183_00 INK0183_00 NA	KANKAKEE RIVER-ORIGER DITCH NA - New reach indexed at high resolution	INK0186_T1008 INK0186_T1009	KANKAKEE RIVER - UNNAMED TRIBUTARY KANKAKEE RIVER - UNNAMED TRIBUTARY	E. COLI E. COLI	2010 34 2010 34		Crosswalls map-verified Crosswalls map-verified

March Marc											
March Marc	UPPER ILLINOIS RIVER			Assessment Unit ID (Approved TMDL) INK0187 M1012	Assessment Unit Name (Approved TMDL) KANKAKFF RIVFR	Assessment Unit ID (Updated)		Cause of Impairment			
March Marc											·
Column											
Manual M											
March Marc											
Manual M	UPPER ILLINOIS RIVER			INK0187_00	KANKAKEE RIVER-PAYNE DITCH/RASMUSSEN DITCH	INK0187_T1006	KANKAKEE RIVER - UNNAMED DITCH	E. COLI	2010 34	. (Crosswalks map-verified
March Marc											
March Marc											
March Marc											
March Marc											
March Marc											
Mary Mary											
March Marc											
Mathematical Math											
March Marc											
Control											
				NA NA							
				INK019E_00							
Section Sect	UPPER ILLINOIS RIVER		JASPER	INK01B1_00	DEHAAN DITCH	INK01B1_01	TYLER DITCH	E. COLI	2010 34	. (Crosswalks map-verified
Property Property	UPPER ILLINOIS RIVER			INK01C3_00	BOGUS ISLAND DITCH	INK01C3_05	LAWLER DITCH	E. COLI	2010 34	. (Crosswalks map-verified
Manufact Manufact											
March Marc	UPPER ILLINOIS RIVER	71200011205	NEWTON	INK01C4_00	BOGUS ISLAND DITCH	INK01C5_T1003	BOGUS ISLAND DITCH	E. COLI	2010 34	. (Crosswalks map-verified
Windows Marie Ma											
Windows											
Marie Mari		71200011304	LAKE		GREISEL DITCH		GRIESEL DITCH	E. COLI	2010 34		
Ministry Ministry											
West											
Ministry Ministry											
March Marc		71200011306		NA			CEDAR LAKE - UNNAMED INLET STREAM	E. COLI	2010 34		
March Marc											
Manual M				NA NA							
Marie Mari				INK01D6 T1023							
Math		71200011306	LAKE								
March Marc				1001							
Mart Mart											
Marie No. 1985 Mari											
Mile Mile	UPPER ILLINOIS RIVER	71200011306	LAKE	INK01D7_00			MCCONNELL DITCH	E. COLI	2010 34		
Marie Mari											
Marticus Marticus											
Marie Mari											
Section Process Section Sect		71200011308	LAKE				WEST CREEK - UNNAMED TRIBUTARY	E. COLI	2010 34		
MINISTRATION MINI											
WITH WITT WITH											
West 1,000											
	UPPER ILLINOIS RIVER	71200011310	LAKE	INK01E3_00	WEST CREEK	INK01DA_T1001	WEST CREEK - UNNAMED TRIBUTARY	E. COLI	2010 34		
WEST NUMBER 1985 1985											
APPE MACRIS MAC											
PARE NUMBER 100 12 12 13 13 14 16 16 16 16 16 16 16											
Part 1,700,0000 1,90 1	UPPER ILLINOIS RIVER	71200011311	LAKE	INK01D8_00	BRUCE DITCH	INK01DB_T1002	BRUCE DITCH - UNNAMED TRIBUTARY	E. COLI	2010 34	. (Crosswalks map-verified
PRESIDENT 1700000000000000000000000000000000000											
MITHER LINES METAL TAXODOCTION MATERIAL NO.											
MORTE NATION STORY TOXONOR TOX											
	UPPER ILLINOIS RIVER	71200020103	JASPER	INK0213_00	OLIVER DITCH-GRIGGS/CALLAHAN/FOLGER DITCHES	INK0213_T1004	SLOUGH LATERAL	E. COLI	2010 34	. (Crosswalks map-verified
SPEEL LINGON BYCE 1700000006 SPECT 17000000006 SPECT 1700000006 SPECT 170000006 SPECT 1700000006 SPECT 170000006 SPECT 17000006 SPECT 17000006 SPECT 170000006 SPECT 170000006 SPECT 17000006 SPECT											
UPPE ALLINOS SYNT 71,2000.0000 SOLITO NO.0003, 110.00											
WIFFE LLINGS NOVE 7120002004 SPOTTO NECO2E, TROOD CAPPINTE CREE CA											
UPPER LINCOS NOTE 71,200/2010 JASPE INCOSE_ 10 SOPE IN	UPPER ILLINOIS RIVER	71200020204	BENTON	INK0236_T1002	CARPENTER CREEK - UNNAMED HEADWATER TRIBUTARY	INK0224_T1001	CARPENTER CREEK	E. COLI	2010 34	. (Crosswalks map-verified
UPPER LINIOS NOVE 7120002006 ASPER 180236, 1705 CAPAPITE (REEE (REIMINGTON, IN) NOVE24, 01											
UPPE ALLINOS NIVE 7120002005 M-9FR NR0235_0 G											
UPPER LINOS NIVER 71,2000,2005											
UPPER ILLNOS NEVER 71,000020205 JASPER NR0237, 17002 CAPPENTER CEREC. LUNAMED TRIBUTARY NR0225, 02 CARPENTER CEREC. LUNAMED TRIBUTARY E. COU 2010 34 COSSAMBIS map-verified	UPPER ILLINOIS RIVER	71200020204	JASPER	INK0236_T1005	MAY DITCH	INK0224_T1002	MAY DITCH	E. COLI	2010 34	. (Crosswalks map-verified
UPPER ILLINO'S NUTR 1200002005 JASPE NIX023E 00 SJOUGH CREEK-CARPENTER CREEK UNAMED TRIBUTARY E. COU 2010 34 Crosswalls map-wrifted											
DOPE NUMBON NOT 1,00000000000000000000000000000000000											
UPPER ILLINO'S RIVER 71,2000/2005 ASPR NA NA NA NA NA NA NA NA NA NA NA NA NA											
UPPER ILLINOIS RIVER 1/2000/20205 ASPER NR.0237, T1,1004 CAPPENTER CREEK - UNNAMED TRIBUTARY INK0225, T1,1014 CAPPENTER CREEK - UNNAMED TRIBUTARY E. COLI 20.10 34 Crosswalls map-verified	UPPER ILLINOIS RIVER	71200020205	JASPER	INK0237_T1003	MAY DITCH	INK0225_T1011	MAY DITCH	E. COLI	2010 34	. (Crosswalks map-verified
UPPER ILLINOS RIVER 7120002005 ASPER NR0237, T1005 CARPENTE CREEK - UNNAMED TRIBUTARY E. COL 2010 34 Crosswalls map-verified											
UPPER ILLINOIS RIVER 7120002205 JASPER INK0237_T1096 CARPENTER CREEK - UNNAMED TRIBUTARY INK0225_T1016 CARPENTER CREEK - UNNAMED TRIBUTARY E. COU 201 34 Crosswalls map-verified											
UPPER ILLINOIS RIVER 7120002205 ASPER NK0238_00 SLOUGH CREEK-CARPENTER CREEK (LOWER) NK0225_T1016 CARPENTER CREEK -UNNAMED TRIBUTARY E. COU 210 34 Crosswalks map-verified											
UPER ILLINOIS RIVER 7120002205 JASPER INK0238_00 SLOUGH CREEK-CARPENTER CREEK (LOWER) INX025_T1019 CARPENTER CREEK (LOWER) LOU 210 34 Crosswalks map-verified UPER ILLINOIS RIVER 7120002205 JASPER INK0235_00 SLOUGH CREEK INK0226_T1001 SLOUGH CREEK E. COU 210 34 Crosswalks map-verified UPER ILLINOIS RIVER 7120002205 JASPER INK0235_00 BICE DITCH (LOWER) - OTHER TRIBUTARIES INK0226_T1002 BICE DITCH (LOWER) - OTHER TRIBUTARIES INK0226_T1003 BICE DITCH (LOWER) - OTHER TRIBUTARIES INK0235_00 BICE DITCH (LOWER) - OTHER TRIBUTARIES SLOUGH CREEK - UNNAMED TRIBUTARY E. COU 210 34 Crosswalks map-verified UPER ILLINOIS RIVER 71200022056 JASPER INK0235_00 BICE DITCH (LOWER) - OTHER TRIBUTARIES NK0226_T1003 SLOUGH CREEK - UNNAMED TRIBUTARY E. COU 210 34 Crosswalks map-verified UPER ILLINOIS RIVER 71200022056 JASPER INK0235_00 BICE DITCH (LOWER) - OTHER TRIBUTARIES NK0226_T1004 SLOUGH CREEK - UNNAMED TRIBUTARY E. COU 210 34 Crosswalks map-verifie	UPPER ILLINOIS RIVER	71200020205	JASPER	INK0238_00	SLOUGH CREEK-CARPENTER CREEK (LOWER)	INK0225_T1016	CARPENTER CREEK - UNNAMED TRIBUTARY	E. COLI	2010 34	. (Crosswalks map-verified
UPPER ILLINOIS RIVER 7120002026 JASPER INK0235_1019 SLOUGH CREEK INK0226_05 SLOUGH CREEK SLOUGH CREEK E. COL 2010 34 Crosswalls map-verified UPPER ILLINOIS RIVER 71200020206 JASPER INK0235_00 BICE DITCH (LOWER) - OTHER TRIBUTARIES MX0226_1002 BICE DITCH E. COL 201 34 Crosswalls map-verified UPPER ILLINOIS RIVER 7120002026 JASPER INK0235_00 BICE DITCH (LOWER) - OTHER TRIBUTARIES MX0226_11003 BICE DITCH E. COL 201 34 Crosswalls map-verified UPPER ILLINOIS RIVER 7120002026 JASPER INK0235_00 BICE DITCH (LOWER) - OTHER TRIBUTARIES MX0226_11003 SLOUGH CREEK - UNAMED TRIBUTARY E. COL 201 34 Crosswalls map-verified UPPER ILLINOIS RIVER 7120002026 JASPER INK0235_00 BICE DITCH (LOWER) - OTHER TRIBUTARIES MX0226_11003 SLOUGH CREEK - UNAMED TRIBUTARY E. COL 201 34 Crosswalls map-verified UPPER ILLINOIS RIVER 7120002026 JASPER INK0235_00 BICE DITCH (LOWER) - OTHER TRIBUTARIES NX0226_1003 <td></td> <td></td> <td></td> <td></td> <td></td> <td></td> <td></td> <td></td> <td></td> <td></td> <td></td>											
UPPER ILLINOIS RIVER 71 200002206 JASPER INK0235_0 BICE DITCH (LOWER) - OTHER TRIBUTABLES INK0226_T1001 SUGH CREEK - UNAMED TRIBUTARY E. COU 201 34 Crosswalls map-verified UPPER ILLINOIS RIVER 71 200002206 JASPER INK0235_0 BICE DITCH (LOWER) - OTHER TRIBUTARIES INK0226_T1003 SLOUGH CREEK - UNAMED TRIBUTARY E. COU 201 34 Crosswalls map-verified UPPER ILLINOIS RIVER 71 200002206 JASPER INK0235_0 BICE DITCH (LOWER) - OTHER TRIBUTARIES INK0226_T1003 SLOUGH CREEK - UNAMED TRIBUTARY E. COU 201 34 Crosswalls map-verified UPPER ILLINOIS RIVER 71 200002206 JASPER INK0235_0 BICE DITCH (LOWER) - OTHER TRIBUTARIES NK0226_T1004 SLOUGH CREEK - UNAMED TRIBUTARY E. COU 201 34 Crosswalls map-verified UPPER ILLINOIS RIVER 71 200002206 JASPER INK0235_0 BICE DITCH (LOWER) - OTHER TRIBUTARIES NK0226_T1004 SLOUGH CREEK - UNAMED TRIBUTARY E. COU 201 34 Crosswalls map-verified UPPER ILLINOIS RIVER 71 2000002206 JASPER INK0235_0 BICE DI											
UPPER ILLINOS RIVER 7120002206 JAS PER INK0235_00 BICE DITCH (LOWER) - OTHER TRIBUTABLES INK0226_T1003 BICE DITCH (LOWER) - OTHER TRIBUTABLES INK0226_T1003 SLOUGH CREEK - UNNAMED TRIBUTARY E. COU 201 34 Crosswalls map-verified UPPER ILLINOS RIVER 7120002206 JAS PER INK0235_00 BICE DITCH (LOWER) - OTHER TRIBUTARIES INK0226_T1003 SLOUGH CREEK - UNNAMED TRIBUTARY E. COU 201 34 Crosswalls map-verified UPPER ILLINOS RIVER 7120002206 JAS PER INK0235_00 BICE DITCH (LOWER) - OTHER TRIBUTARIES INK0226_T1003 SLOUGH CREEK - UNNAMED TRIBUTARY E. COU 201 34 Crosswalls map-verified UPPER ILLINOS RIVER 7120002206 JAS PER INK0235_00 BICE DITCH (LOWER) - OTHER TRIBUTARIES INK0226_T1003 SLOUGH CREEK - UNNAMED TRIBUTARY E. COU 201 34 Crosswalls map-verified UPPER ILLINOS RIVER 71200022006 JAS PER INK0223_T003 BICE DITCH (LOWER) - OTHER TRIBUTARIES INK0226_T1005 SLOUGH CREEK - UNNAMED TRIBUTARY E. COU 201 34 Crosswalls map-verified UPPER ILLINOS RIVER											
UPPER ILLINOIS RIVER 71200020206 JASPER INK0235_00 BICE DITCH (LOWER) - OTHER TRIBUTABLES INX026_T1004 SLOUGH CREEK - UNNAMED TRIBUTABY E. COU 2010 34 Crosswalls map-verified UPPER ILLINOIS RIVER 71200020206 JASPER INK0235_00 BICE DITCH (LOWER) - OTHER TRIBUTABLES INX026_T1005 SLOUGH CREEK - UNNAMED TRIBUTABY E. COU 2010 34 Crosswalls map-verified UPPER ILLINOIS RIVER 71200020303 JASPER INK0233_T1003 IROQUOS RIVER IROQUOS RIVER E. COU 2010 34 Crosswalls map-verified	UPPER ILLINOIS RIVER	71200020206	JASPER	INK0235_00	BICE DITCH (LOWER) - OTHER TRIBUTARIES	INK0226_T1002	BICE DITCH	E. COLI	2010 34	. (Crosswalks map-verified
UPPER ILLINOIS RIVER 71200020206 JASPER INK0235_00 BICE DITCH (LOWER) - OTHER TRIBUTARIES INK0226_T1005 SLOUGH CREEK - UNNAMED TRIBUTARY E. COLI 2010 34 Crosswallis map-verified UPPER ILLINOIS RIVER 71200020303 JASPER INK0223_T1003 IROQUOIS RIVER INK0223_02 IROQUOIS RIVER E. COLI 2010 34 Crosswallis map-verified											
UPPER ILLINOIS RIVER 71200020303 JASPER INK0223_T1003 IROQUOIS RIVER INK0223_T003 IROQUOIS RIVER INK0233_02 IROQUOIS RIVER E. COLI 2010 34 Crosswallis map-verified											
name - modern to the second of		71200020303	JASPER	INK0222_T1002	IROQUOIS RIVER	INK0233_02		E. COLI			Cosswalks map-verified

BASIN UPPER ILLINOIS RIVER	71200020304	JASPER	Assessment Unit ID (Approved TMDL) INK0225_00	Assessment Unit Name (Approved TMDL) RYAN DITCH	Assessment Unit ID (Updated) INK0234_01	Assessment Unit Name (Updated) RYAN DITCH	Cause of Impairment E. COLI	2010 34		INTERNAL NOTES Crosswalls may everified
UPPER ILLINOIS RIVER	71200020304	JASPER	INK0225_00	RYAN DITCH	INK0234_T1001	RYAN DITCH - UNNAMED TRIBUTARY	E. COLI	2010 34	. (Crosswalks map-verified
UPPER ILLINOIS RIVER	71200020304	JASPER	INK0225_00	RYAN DITCH	INK0234_T1002	MAKEEVER HUFF DITCH	E. COLI	2010 34	. (Crosswalks map-verified
UPPER ILLINOIS RIVER UPPER ILLINOIS RIVER	71200020304 71200020304	JASPER JASPER	INK0225_00 INK0225_00	RYAN DITCH RYAN DITCH	INK0234_T1003 INK0234_T1004		E. COLI E. COLI	2010 34 2010 34		Crosswalls map-verified Crosswalls map-verified
UPPER ILLINOIS RIVER	71200020304	JASPER	INK0225_00	RYAN DITCH	INK0234_T1005		E. COLI	2010 34		Crosswalks map-verified
UPPER ILLINOIS RIVER	71200020305	JASPER	INK0226_T1004	IROQUOIS RIVER	INK0235_01		E. COLI	2010 34		Crosswalks map-verified
UPPER ILLINOIS RIVER UPPER ILLINOIS RIVER	71200020305 71200020305	JASPER JASPER	INK0226_T1004 INK0226_00	IROQUOIS RIVER MOORE DITCH	INK0235_02 INK0235_T1001		E. COLI E. COLI	2010 34 2010 34		Crosswalls map-verified Crosswalls map-verified
UPPER ILLINOIS RIVER	71200020401	JASPER	INK0242_00	CURTIS CREEK-LONG DITCH (MOUNT AYR)	INK0241_01		E. COLI	2010 34		Crosswalks map-verified
UPPER ILLINOIS RIVER	71200020401	JASPER	INK0241_00	CURTIS CREEK-HEADWATERS	INK0241_01		E. COLI	2010 34		Crosswalks map-verified
UPPER ILLINOIS RIVER UPPER ILLINOIS RIVER	71200020401 71200020401	JASPER NEWTON	INK0243_00 INK2042_00	CURTIS CREEK-YEOMAN DITCH CURTIS CREEK-LONG DITCH (MOUNT AYR)	INK0241_T1004 INK0241_T1001		E. COLI E. COLI	2010 34 2010 34		Crosswalls map-verified Crosswalls map-verified
UPPER ILLINOIS RIVER	71200020401	NEWTON	INK2042_00	CURTIS CREEK-LONG DITCH (MOUNT AYR)	INK0241_T1002	ELIJAH DITCH	E. COLI	2010 34		Crosswalks map-verified
UPPER ILLINOIS RIVER	71200020401 71200020403	NEWTON	INK2042_00	CURTIS CREEK-LONG DITCH (MOUNT AYR)	INK0241_T1003		E. COLI	2010 34 2010 34		Crosswalls map-verified
UPPER ILLINOIS RIVER UPPER ILLINOIS RIVER	71200020403	JASPER JASPER	INK0245_00 INK0245_00	GUSHWA DITCH-HUNTER DITCH GUSHWA DITCH-HUNTER DITCH	INK0243_02 INK0243_T1004		E. COLI E. COLI	2010 34 2010 34		Crosswalls map-verified Crosswalls map-verified
UPPER ILLINOIS RIVER	71200020403	NEWTON	INK0249_00	NETTLE CREEK	INK0243_01	HUNTER DITCH	E. COLI	2010 34	. (Crosswalks map-verified
UPPER ILLINOIS RIVER UPPER ILLINOIS RIVER	71200020403 71200020403	NEWTON NEWTON	NA INK0249_00	NA - New reach indexed at high resolution HUNTER DITCH	INK0243_01A INK0243_T1001		E. COLI E. COLI	2010 34 2010 34		Crosswalls map-verified Crosswalls map-verified
UPPER ILLINOIS RIVER	71200020403	NEWTON	INK0249_00	HUNTER DITCH	INK0243_T1001		E. COLI	2010 34		Closswins ingreented
UPPER ILLINOIS RIVER	71200020403	NEWTON	INK0249_00	HUNTER DITCH	INK0243_T1003		E. COLI	2010 34		Crosswalks map-verified
UPPER ILLINOIS RIVER UPPER ILLINOIS RIVER	71200020404 71200020404	NEWTON NEWTON	INK024A_00 INK024A_00	DARROCH DITCH-BOWER DITCH DARROCH DITCH-BOWER DITCH	INK0244_01 INK0244_T1001		E. COLI E. COLI	2010 34 2010 34		Crosswalls map-verified Crosswalls map-verified
UPPER ILLINOIS RIVER	71200020405	JASPER	INK0246_00	MOSQUITO CREEK-SIMONIN DITCH	INK0245_T1002		E. COLI	2010 34		Crosswalks map-verified
UPPER ILLINOIS RIVER	71200020405	NEWTON	INK0247_T1008	IROQUOIS RIVER	INK0245_01		E. COLI	2010 34		Crosswalks map-verified
UPPER ILLINOIS RIVER UPPER ILLINOIS RIVER	71200020405 71200020405	NEWTON NEWTON	INK0246_T1007 INK0248_T1009	IROQUOIS RIVER IROQUOIS RIVER	INK0245_01 INK0245_01		E. COLI E. COLI	2010 34 2010 34		Crosswalls map-verified Crosswalls map-verified
UPPER ILLINOIS RIVER	71200020405	NEWTON	INK0246_00	MOSQUITO CREEK-SIMONIN DITCH	INK0245_T1001		E. COLI	2010 34		Crosswalks map-verified
UPPER ILLINOIS RIVER	71200020405	NEWTON	INK0247_00	HICKORY BRANCH BASIN AND OTHER TRIB	INK0245_T1003		E. COLI	2010 34		Crosswalks map-verified
UPPER ILLINOIS RIVER UPPER ILLINOIS RIVER	71200020405 71200020405	NEWTON NEWTON	INK0247_00 INK0248_00	HICKORY BRANCH BASIN AND OTHER TRIB BARTEN DITCH-JONES DITCH	INK0245_T1004 INK0245_T1005		E. COLI E. COLI	2010 34 2010 34		Crosswalls map-verified Crosswalls map-verified
UPPER ILLINOIS RIVER	71200020405	NEWTON	INK0248_00	BARTEN DITCH-JONES DITCH	INK0245_T1006	BARTEN DITCH	E. COLI	2010 34	. (Crosswalks map-verified
UPPER ILLINOIS RIVER	71200020502	NEWTON	INK0253_00	THOMPSON DITCH-HAMBRIDGE DITCH	INK0252_03		E. COLI	2010 34		Crosswalls map-verified Crosswalls map-verified
UPPER ILLINOIS RIVER UPPER ILLINOIS RIVER	71200020502 71200020503	NEWTON NEWTON	INK0254_00 INK0251_T1010	WHALEY DITCH-WHALEY DITCH IROQUOIS RIVER	INK0252_04 INK0253_01		E. COLI E. COLI	2010 34 2010 34		Crosswalls map-verified Crosswalls map-verified
UPPER ILLINOIS RIVER	71200020505	NEWTON	INK0257_00	MONTGOMERY DITCH	INK0255_04	MONTGOMERY DITCH	E. COLI	2010 34	. (Crosswalks map-verified
UPPER ILLINOIS RIVER	71200020505 71200020505	NEWTON NEWTON	INK0256_00	MONTGOMERY DITCH KENT DITCH	INK0255_T1005		E. COLI	2010 34 2010 34		Crosswalls map-verified
UPPER ILLINOIS RIVER UPPER ILLINOIS RIVER	71200020505	NEWTON	INK0256_T1021 INK0257_T1016	MONTGOMERY DITCH	INK0255_T1006 INK0255_T1007		E. COLI	2010 34 2010 34		Crosswalks map-verified Crosswalks map-verified
UPPER ILLINOIS RIVER	71200020505	NEWTON	INK0257_00	MONTGOMERY DITCH - UNNAMED TRIBUTARY (KENTLAND, IN)	INK0255_T1007	MONTGOMERY DITCH	E. COLI	2010 34	. (Crosswalks map-verified
UPPER ILLINOIS RIVER UPPER ILLINOIS RIVER	71200020505 71200020506	NEWTON NEWTON	INK0257_00 INK0258_00	MONTGOMERY DITCH - UNNAMED TRIBUTARY (KENTLAND, IN) BONHAM DITCH	INK0255_T1008 INK0256_01		E. COLI E. COLI	2010 34 2010 34		Crosswalks map-verified Crosswalks map-verified
UPPER ILLINOIS RIVER	71200020506	NEWTON	INK0259_00	MONTGOMERY DITCH-SHELDON NO. 1 DITCH	INK0256_01		E. COLI	2010 34		Closswais map-verified Crosswalis map-verified
UPPER ILLINOIS RIVER	71200020506	NEWTON	INK0258_00	BONHAM DITCH	INK0256_T1003		E. COLI	2010 34		Crosswalks map-verified
UPPER ILLINOIS RIVER UPPER ILLINOIS RIVER	71200020506 71200020702	NEWTON BENTON	INK0259_00 INK0274_00	MONTGOMERY DITCH-SHELDON NO. 1 DITCH MUD CREEK-COON CREEK/GRETENCORD DITCH	INK0256_T1004 INK0272_03		E. COLI E. COLI	2010 34 2010 34		Crosswalls map-verified Crosswalls map-verified
UPPER ILLINOIS RIVER	71200020702	BENTON	NA	NA - New reach indexed at high resolution	INK0272_03A		E. COLI	2010 34		Crosswalks map-verified
UPPER ILLINOIS RIVER	71200020702	BENTON	INK0273_00	MUD CREEK-HEADWATERS (BENTON)	INK0272_T1007		E. COLI	2010 34		Crosswalks map-verified
UPPER ILLINOIS RIVER UPPER ILLINOIS RIVER	71200020702 71200020702	BENTON BENTON	INK0273_00 INK0273_00	MUD CREEK-HEADWATERS (BENTON) MUD CREEK-HEADWATERS (BENTON)	INK0272_T1008 INK0272_T1009		E. COLI E. COLI	2010 34 2010 34		Crosswalls map-verified Crosswalls map-verified
UPPER ILLINOIS RIVER	71200020702	BENTON	INK0274_00	MUD CREEK-COON CREEK/GRETENCORD DITCH	INK0272_T1010		E. COLI	2010 34		Crosswalks map-verified
UPPER ILLINOIS RIVER	71200020702	BENTON	INK0274_00	MUD CREEK-COON CREEK/GRETENCORD DITCH	INK0272_T1011		E. COLI	2010 34		Crosswalls map-verified
UPPER ILLINOIS RIVER UPPER ILLINOIS RIVER	71200020703 71200020703	BENTON BENTON	INK0276_00 INK0276_00	FINIGAN DITCH-KULT DITCH FINIGAN DITCH-KULT DITCH	INK0273_01 INK0273_02		E. COLI E. COLI	2010 34 2010 34		Crosswalls map-verified Crosswalls map-verified
UPPER ILLINOIS RIVER	71200020705	BENTON	INK0275_00	SUGAR CREEK-INDIANA/ILLINOIS	INK0275_01	SUGAR CREEK	E. COLI	2010 34	. (Crosswalks map-verified
UPPER ILLINOIS RIVER UPPER ILLINOIS RIVER	71200020705 71200020705	BENTON BENTON	INK0272_00 INK0272_00	SUGAR CREEK SUGAR CREEK	INK0275_01 INK0275_T1001		E. COLI E. COLI	2010 34 2010 34		Crosswalls map-verified Crosswalls map-verified
UPPER ILLINOIS RIVER	71200020705	BENTON	INK0272_00 INK0272_00	SUGAR CREEK	INK0275_T1001 INK0275_T1002		E. COLI	2010 34		Closswaits map-verified Crosswalts map-verified
UPPER ILLINOIS RIVER	71200020705	BENTON	INK0272_00	SUGAR CREEK	INK0275_T1003	SUGAR CREEK - UNNAMED TRIBUTARY	E. COLI	2010 34	. (Crosswalks map-verified
UPPER ILLINOIS RIVER UPPER ILLINOIS RIVER	71200020705 71200020705	BENTON BENTON	INK0272_00 INK0272_00	SUGAR CREEK SUGAR CREEK	INK0275_T1004 INK0275_T1005		E. COLI E. COLI	2010 34 2010 34		Crosswalls map-verified Crosswalls map-verified
UPPER ILLINOIS RIVER	71200020705	BENTON	INK0272_00	SUGAR CREEK	INK0275_T1005		E. COLI	2010 34		Closswins ingreented
UPPER ILLINOIS RIVER	71200021302	NEWTON	INK02F3_T1014	BEAVER CREEK	INK02D2_01		E. COLI	2010 34		Crosswalks map-verified
UPPER ILLINOIS RIVER UPPER ILLINOIS RIVER	71200021302 71200021302	NEWTON NEWTON	NA INK02F3_00	NA - New reach indexed at high resolution DEARDURFF DITCH AND OTHER TRIBUTARYS	INK02D2_01A INK02D2_T1001		E. COLI E. COLI	2010 34 2010 34		Crosswalls map-verified Crosswalls map-verified
UPPER ILLINOIS RIVER	71200021302	NEWTON	INK02F3_00	DEARDURFF DITCH AND OTHER TRIBUTARYS	INK02D2_T1002		E. COLI	2010 34		Crosswalks map-verified
UPPER ILLINOIS RIVER	71200021302	NEWTON	INK02F3_00	DEARDURFF DITCH AND OTHER TRIBUTARYS	INK02D2_T1003		E. COLI	2010 34		Crosswalks map-verified
UPPER ILLINOIS RIVER UPPER ILLINOIS RIVER	71200021302 71200021302	NEWTON NEWTON	INK02F3_00 NA	DEARDURFF DITCH AND OTHER TRIBUTARYS NA - New reach indexed at high resolution	INK02D2_T1004 INK02D2_T1005		E. COLI E. COLI	2010 34 2010 34		Crosswalls map-verified Crosswalls map-verified
UPPER ILLINOIS RIVER	71200021302	NEWTON	NA NA	NA - New reach indexed at high resolution	INK02D2_T1006	BEAVER CREEK - UNNAMED TRIBUTARY	E. COLI	2010 34	. (Crosswalks map-verified
UPPER ILLINOIS RIVER	71200021303	NEWTON	INK02F4_T1015	BEAVER CREEK	INK02D3_01	BEAVER CREEK	E. COLI	2010 34		Crosswalls may verified
UPPER ILLINOIS RIVER UPPER ILLINOIS RIVER	71200021303 71200021303	NEWTON NEWTON	INK02F4_00 INK02F4_00	SALISBURY DITCH SALISBURY DITCH	INK02D3_T1001 INK02D3_T1002		E. COLI	2010 34 2010 34		Crosswalls map-verified Crosswalls map-verified
UPPER WABASH RIVER	51201070101	TIPTON	INB0715_00	TURKEY CREEK (TIPTON)	INB0711_02	TURKEY CREEK	E. COLI	2012 35		·
UPPER WABASH RIVER UPPER WABASH RIVER	51201070102 51201070102	TIPTON	INB0714_00 INB0713_00	MUD CREEK MUD CREEK - HEADWATERS (TIPTON)	INB0712_02 INB0712_02		E. COLI E. COLI	2012 35 2012 35		
UPPER WABASH RIVER	51201070102	TIPTON	INB0714_T1004	POLE DITCH	INB0712_02 INB0712_T1001		E. COLI	2012 35		
UPPER WABASH RIVER	51201070102	TIPTON	INB0714_T1002	NORTH CREEK	INB0712_T1001	NORTH CREEK	E. COLI	2012 35		
UPPER WABASH RIVER UPPER WABASH RIVER	51201070102 51201070102	TIPTON	INB0714_T1003 INB0714_T1001	OFF DITCH ROSS DITCH	INB0712_T1001 INB0712_T1002		E. COLI E. COLI	2012 35 2012 35		
UPPER WABASH RIVER	51201070102	TIPTON	INB0714_11001 INB0716_T1030	TURKEY CREEK	INB0713_01		E. COLI	2012 35		
UPPER WABASH RIVER	51201070103	TIPTON	INB0716_T1030	TURKEY CREEK	INB0713_T1004	TURKEY CREEK - UNNAMED TRIBUTARY	E. COLI	2012 35		
UPPER WABASH RIVER UPPER WABASH RIVER	51201070104 51201070104	GRANT	INB0712_00 INB0712_00	MIDDLE FORK DITCH MIDDLE FORK DITCH	INB0714_01 INB0714_T1006		E. COLI E. COLI	2012 35 2012 35		
UPPER WABASH RIVER	51201070104	GRANT	INB0711_00	GRASSY FORK DITCH - HARPER DITCH	INB0715_02	GRASSY FORK	E. COLI	2012 35		
UPPER WABASH RIVER	51201070105	GRANT	INB0711_00D	PRAIRIE RUN - UNNAMED TRIBUTARY	INB0715_02	GRASSY FORK	E. COLI	2012 35		
UPPER WABASH RIVER UPPER WABASH RIVER	51201070105 51201070106	GRANT HOWARD	INB0711_01 INB0717_00	PRAIRIE RUN MUD CREEK	INB0715_T1002 INB0716_04		E. COLI E. COLI	2012 35 2012 35		
UPPER WABASH RIVER	51201070106	HOWARD	INB0717_T1032	WILDCAT CREEK - UNNAMED TRIBUTARY	INB0716_04	MUD CREEK	E. COLI	2012 35		
UPPER WABASH RIVER	51201070106 51201070107	HOWARD	INB0717_T1031	MUD CREEK - IRWIN CREEK	INB0716_T1001		E. COLI	2012 35 2012 35		
UPPER WABASH RIVER UPPER WABASH RIVER	51201070107 51201070107	HOWARD HOWARD	INB0718_T1002 INB0717_T1001	WILDCAT CREEK - JEROME WILDCAT CREEK	INB0717_01 INB0717_01		E. COLI E. COLI	2012 35 2012 35		
UPPER WABASH RIVER	51201070108	HOWARD	INB071B_T1007	KOKOMO CREEK - HEADWATERS	INB0718_01	KOKOMO CREEK	E. COLI	2012 35		
UPPER WABASH RIVER UPPER WABASH RIVER	51201070108 51201070108	HOWARD HOWARD	INB071B_00 INB071C_T1026	FINN DTICH AND OTHER TRIBUTARIES KOKOMO CREEK	INB0718_01 INB0718_02		E. COLI E. COLI	2012 35 2012 35		
UPPER WABASH RIVER	51201070108	HOWARD	INB071E_11026	FINN DTICH AND OTHER TRIBUTARIES	INB0718_02 INB0718_T1005		E. COLI	2012 35		
UPPER WABASH RIVER	51201070108	HOWARD	INB071B_00	FINN DTICH AND OTHER TRIBUTARIES	INB0718_T1007	KOKOMO CREEK - UNNAMED TRIBUTARY	E. COLI	2012 35		
UPPER WABASH RIVER UPPER WABASH RIVER	51201070108 51201070109	HOWARD	INB071C_01 INB071A_T1034	MARTIN-YOUNGMAN DITCH WILDCAT CREEK - MAINSTEM	INB0718_T1008 INB0719_01		E. COLI E. COLI	2012 35 2012 35		
UPPER WABASH RIVER	51201070109	HOWARD	INB071A_T1034 INB071A_T1025	WILDCAT CREEK - WAINSTEM WILDCAT CREEK - UPSTREAM OF WATER INTAKE	INB0719_01		E. COLI	2012 35		
UPPER WABASH RIVER	51201070109	HOWARD	INB071A_T1006	WILDCAT CREEK - MAINSTEM	INB0719_01	WILDCAT CREEK	E. COLI	2012 35		
UPPER WABASH RIVER UPPER WABASH RIVER	51201070109 51201070109	HOWARD HOWARD	INB071A_00 INB071A_T1032	STAHL DITCH PRAIRIE CREEK DITCH - LOWER	INB0719_T1001 INB0719_T1002		E. COLI E. COLI	2012 35 2012 35		
UPPER WABASH RIVER	51201070109	HOWARD	INB071A_T1005	PRAIRIE CREEK DITCH - UPPER	INB0719_T1002	WILDCAT CREEK - UNNAMED TRIBUTARY	E. COLI	2012 35		
UPPER WABASH RIVER	51201070109	HOWARD	INB071A_T1033	CANNON-GOYER DITCH	INB0719_T1003	WILDCAT CREEK - UNNAMED TRIBUTARY	E. COLI	2012 35		
UPPER WABASH RIVER UPPER WABASH RIVER	51201070201 51201070201	CLINTON	INB0731_T1041 INB0731_T1041	WILDCAT CREEK, MIDDLE FORK HEADWATERS WILDCAT CREEK, MIDDLE FORK HEADWATERS	INB0721_01 INB0721_T1012		E. COLI E. COLI	2012 36 2012 36		
UPPER WABASH RIVER	51201070201	CLINTON	INB0731_00	WILDCAT CREEK, MIDDLE FORK	INB0721_T1013	WHITEMAN DITCH	E. COLI	2012 36		
UPPER WABASH RIVER	51201070201	CLINTON	INB0731_00	WILDCAT CREEK, MIDDLE FORK	INB0721_T1013		E. COLI	2012 36		
UPPER WABASH RIVER UPPER WABASH RIVER	51201070201 51201070202	CLINTON	INB0731_00 INB0732_00	WILDCAT CREEK, MIDDLE FORK WILDCAT CREEK, MIDDLE FORK	INB0721_T1014 INB0722_01		E. COLI	2012 36 2012 36		
								30		

March Marc										
## Part		Hydrologic Unit Code								TMUL Key INTERNAL NOTES HUC
March Marc		51201070202								36 36
March Marc										36
March Marc	UPPER WABASH RIVER	51201070202	CARROLL	INB0732_T1043	MIDDLE FORK BRANCH-SCOFIELD DITCH	INB0722_T1011	WILDCAT CREEK, MIDDLE FORK - UNNAMED TRIBUTARY	E. COLI	2012	36
Manual M										36
March Marc										50 36
Manual										36
March Marc	UPPER WABASH RIVER		CLINTON	INB0732_T1044	ROBERTSON BRANCH	INB0722_T1014	ROBINSON BRANCH	E. COLI	2012	36
March Marc										36
Windows Wind										50 36
March Marc	UPPER WABASH RIVER	51201070203	CLINTON	INB0735_00	CRIPE RUN	INB0723_02	CAMPBELLS RUN	E. COLI	2012	36
March Marc			CLINTON	INB0735_T1045		INB0723_T1012	CRIPE RUN	E. COLI	2012	36
March Marc										36
March Marc										36
March Marc	UPPER WABASH RIVER	51201070204	CLINTON	INB0733_T1027	SILVERTHORN BRANCH DOWNSTREAM OF ROSSVILLE STP	INB0724_T1002	WILDCAT CREEK, MIDDLE FORK - UNNAMED TRIBUTARY	E. COLI	2012	36
March Marc										36
March Marc										36
Marchaeles Mar										36
	UPPER WABASH RIVER		CARROLL	INB0736_00		INB0725_T1012	WILDCAT CREEK - UNNAMED TRIBUTARY	E. COLI	2012	36
Mary Mary										36
										36
	UPPER WABASH RIVER	51201070401	HOWARD	INB0722_00	LITTLE WILDCAT CREEK - EAST FORK	INB0741_03	WILDCAT CREEK, LITTLE, EAST FORK	E. COLI	2012	37
										37
Professor Prof										57 37
										37
March Marc	UPPER WABASH RIVER	51201070403	HOWARD	INB0721_T1008	WILDCAT CREEK (UPSTREAM OF SPRING RUN)	INB0743_04	WILDCAT CREEK	E. COLI	2012	37
										37
March Marc										37 37
					HONEY CREEK				2012	37
March Marc				INB0725_T1011	WILDCAT CREEK - MAINSTEM	INB0745_04	WILDCAT CREEK	E. COLI	2012	37
Control										37
										27 37
										37
	UPPER WABASH RIVER			INB0727_T1013	WILDCAT CREEK	INB0746_03	WILDCAT CREEK	E. COLI	2012	37
Profession 1965										37
Ministry Ministry										37
Marke	UPPER WABASH RIVER	51201070408	CARROLL	INB0729_T1015	WILDCAT CREEK (UPSTREAM OF PRINCE WILLIAM ROAD)	INB0748_01	WILDCAT CREEK	E. COLI	2012	37
Marked M	UPPER WABASH RIVER		CARROLL	INB0729_T1016	WILDCAT CREEK (D/S OF UNNAMED TRIBUTARY AT PRINCE WM RD)	INB0748_01	WILDCAT CREEK	E. COLI	2012	37
Mark Mark										37 27
March Marc										37
Marche M	UPPER WABASH RIVER	51201070409	TIPPECANOE	INB072A_T1016	WILDCAT CREEK - MAINSTEM	INB0749_01	WILDCAT CREEK	E. COLI	2012	37
March Marc										37
Martin M										57 37
March Marc										37
March Marc			LAPORTE	INC0124_T1002	SPRING CREEK - UNNAMED TRIBUTARY	INC0124_T1002	SPRING CREEK - UNNAMED TRIBUTARY	E. COLI	2012	38
March Marc										35 3g
March Marc										38
Mathematical Math	GREAT LAKES	40400010205	LAPORTE	INC0125_02	GALENA RIVER	INC0125_02	GALENA RIVER	E. COLI	2012	38
March Marc										38
Section of Section										55 3g
Marche March Mar										39
Second Second	OHIO RIVER TRIBUTARIES	51402020101	GIBSON	INE0211_02	HURRICANE CREEK	INE0211_02	HURRICANE CREEK	NUTRIENTS	2012	39
										39
Marganity Marg										39
Month Marked Ma	OHIO RIVER TRIBUTARIES				HURRICANE CREEK - UNNAMED TRIBUTARY	INE0211_T1003	HURRICANE CREEK - UNNAMED TRIBUTARY	E. COLI	2012	39
Second Second				INE0211_T1003	HURRICANE CREEK - UNNAMED TRIBUTARY	INE0211_T1003	HURRICANE CREEK - UNNAMED TRIBUTARY	NUTRIENTS	2012	39
Management Man										39 3q
Second S		51402020102								39
Second Performance Second	OHIO RIVER TRIBUTARIES		GIBSON	INE0212_02A	WABASH AND ERIE CANAL - UNNAMED TRIBUTARY	INE0212_02A	WABASH AND ERIE CANAL - UNNAMED TRIBUTARY	E. COLI	2012	39
Second Confess Seco										39
Second Second										39 39
	OHIO RIVER TRIBUTARIES	51402020103			PIGEON CREEK, WEST FORK		PIGEON CREEK, WEST FORK	E. COLI	2012	39
MICHAN PRINTAFFANTE MICHAN PRINTAFFANTE										39
MINISTRATION MINI										55 39
OND ON THE TREATMENT SAMESON CALLED CALLED SAMESON CALLED CALLE										39
OHIO HOVER TREAT/ARTS \$34000000000000000000000000000000000000	OHIO RIVER TRIBUTARIES	51402020103	GIBSON	INE0213_T1004	SANDY CREEK	INE0213_T1004	SANDY CREEK	E. COLI	2012	39
Second State Second										39
Second Print Print Print Second Print Print Print Second Print Print Second Print Print Print Second Print Print Print Second Print Print Print Second Print Print Print Second Print Print Print Second Print Print Print Second Print Print Print Second Print Print Print Second Print Print Print Second Print Print Print Second Print Print Print Second Print Print Print Print Second Print Print Print Second Print Print Print Print Print Print Print Print Print Print Second Print										39 39
SHO NIVER TREATMENT SHADOWING GRESON MICEST TOOL MILMOON CREEK MINARED TREATMENT MICEST MILM	OHIO RIVER TRIBUTARIES	51402020107			SMITH FORK		SMITH FORK	E. COLI	2012	39
UND DIVER TRIBUTIANES 54800000079 (0850M NED217_1002 MALPADOM CREEK - UNINAMED TRIBUTARY NED22_TRIBUTARY NED22	OHIO RIVER TRIBUTARIES	51402020107	GIBSON	INE0217_02		INE0217_02	SMITH FORK	E. COLI	2012	39
WHITE TRIBUTANES SA00200207 GIBSON NE027_T005 SMITH FORK - UNINAMED TRIBUTARY E. C. C. C. 2012 39										39 3q
HOR PURE TRIBUTARIS \$400000000 GIBON H00222, 100 BIG CREK - LIMANAD TRIBUTARY LO 2012 39										39
MICHAIN PRINTENTIALES MARRICUM NECULAL MARRICUM NECUL	OHIO RIVER TRIBUTARIES	51402020201							2012	39
HOR OWER TRIBUTANES \$1,00020000 VANDERUNCH INEQ224, TIOO2 WHITTAKER DITCH INCO21, Q2 BUEGRASS CREEK - UNIAMBED TRIBUTARY INCO21, Q2 BUEGRASS CREEK - UNIAMBED TRIBUTAR										
HORD MER TRIBUTARIES S.1400200301 WANDERBURGHN MICC321, TOO! BLUGRASS CEEF. VINAMED TRIBUTARY MICC321, TOO! BLUGRASS CEEF. VINAMED TRIBUTARY E. COU 2012 39 HORD MER TRIBUTARIES S.14002003024 VANDERBURGHN MICC322, 01 BLUGRASS CEEF. WINAMED TRIBUTARY E. COU 2012 39 HORD MER TRIBUTARIES S.14002003024 VANDERBURGHN MICC324, DIO LOCUST CREEF. WINAMED TRIBUTARY MICC324, DIO LOCUST CREEF. WINAMED TRIBUTARY E. COU 2012 39 HORD MER TRIBUTARIES S.1400200304 VANDERBURGHN MICC324, DIO LOCUST CREEF. WINAMED TRIBUTARY MICC324, DIO LOCUST CREEF. WINAMED TRIBUTARY E. COU 2012 39 HORD MER TRIBUTARIES S.1400200304 VANDERBURGHN MICC324, TOO! LOCUST CREEF. WINAMED TRIBUTARY										
HOR ONEN TRIBUTARIES \$1400203032										
OHIO RIVER TRIBUTANES \$1,402020304 VANDERBURGH INE0234_101 LOCUST CREEK NE0234_101 LOCUST CREEK E. COU 2012 39	OHIO RIVER TRIBUTARIES	51402020301	WARRICK	INE0231_T1001	BLUEGRASS CREEK - UNNAMED TRIBUTARY	INE0231_T1001	BLUEGRASS CREEK - UNNAMED TRIBUTARY	E. COLI	2012	
HOHO RIVER TRIBUTANES \$140020304										
HORIVER TRIBUTARIES 51402020304 VANDERBURGH INE0234_T1002 LOCUST CREEK - UNNAMED TRIBUTARY NE0234_T1003 LOCUST CREEK - UNNAMED TRIBUTARY E. COL 2012 39										59 3 Q
DHO RIVER TRIBUTARIES \$1402020304										39
OHIO RIVER TRIBUTARIES \$1402020304 VANDERBURGH NE0234_T1005 LOCUST CREEK - UNNAMED TRIBUTARY NE0234_T1005 LOCUST CREEK - UNNAMED TRIBUTARY E. COU 2012 39	OHIO RIVER TRIBUTARIES	51402020304	VANDERBURGH	INE0234_T1003	LOCUST CREEK - UNNAMED TRIBUTARY	INE0234_T1003	LOCUST CREEK - UNNAMED TRIBUTARY	E. COLI	2012	39
OHIO RIVER TRIBUTARIES 51402020304 VANDERBURGH INE0234_T1006 LOCUST CREEK - UNNAMED TRIBUTARY INE0234_T1007 LOCUST CREEK - UNNAMED TRIBUTARY E. COI 2012 39 OHIO RIVER TRIBUTARIES 51402020305 VANDERBURGH INE0234_T1007 LOCUST CREEK - UNNAMED TRIBUTARY E. COI 2012 39 OHIO RIVER TRIBUTARIES 51402020305 VANDERBURGH INE0234_T1007 LOCUST CREEK - UNNAMED TRIBUTARY E. COI 2012 39 OHIO RIVER TRIBUTARIES 51402020401 VANDERBURGH INE0234_T1003 CARPENTIER CREEK - UNNAMED TRIBUTARY INE024_T1003 CARPENTIER CREEK - UNNAMED TRIBUTARY E. COI 2012 39 OHIO RIVER TRIBUTARIES 51402020401 VANDERBURGH INE0234_T1003 CARPENTIER CREEK - UNNAMED TRIBUTARY INE024_T1003 CARPENTIER CREEK - UNNAMED TRIBUTARY E. COI 2012 39 OHIO RIVER TRIBUTARIES 51402020601 VANDERBURGH INE0234_T1003 BAYOU CREEK - UNNAMED TRIBUTARY INE024_T1003 EAVOU CREEK - UNNAMED TRIBUTARY E. COI 2012 39 OHIO RIVER TRIBUTARIES 51402020601 VANDERBURGH INE0234_T1003 BAYOU CREEK - UNNAMED TRIBUTARY INE026_T1003 BAYOU CREEK - UNNAMED TRIBUTARY E. COI 2012 39 OHIO RIVER TRIBUTARIES 51402020601 VANDERBURGH INE026_T1003 BAYOU CREEK - UNNAMED TRIBUTARY INE026_T1003 BAYOU CREEK - UNNAMED TRIBUTARY E. COI 2012 39 OHIO RIVER TRIBUTARIES 51402020601 VANDERBURGH INE026_T1003 BAYOU CREEK - UNNAMED TRIBUTARY E. COI 2012 39										39
0HIO RIVER TRIBUTARIES 51402020305 VANDERBURGH 1007 LOCUST CREEK - UNNAMED TRIBUTARY 1007 LOCUST CREEK - UNN										39 39
OHIO RIVER TRIBUTARIES 51402020305 VANDERBURGH INC025_01 LOCUST CREEK INC025_01 LOCUST CREEK E. C.U. 201 39 OHIO RIVER TRIBUTARIES 51402020401 VANDERBURGH INC041_T1003 CAPENTIRE CREEK - UNNAMED TRIBUTARY INC041_T1003 CAPENTIRE CREEK - UNNAMED TRIBUTARY E. C.U. 201 39 OHIO RIVER TRIBUTARIES 51402020401 VANDERBURGH INC041_T1004 CARPENTIRE CREEK - UNNAMED TRIBUTARY INC041_T1004 CARPENTIRE CREEK - UNNAMED TRIBUTARY E. C.U. 201 39 OHIO RIVER TRIBUTARIES 51402020601 VANDERBURGH INC041_T1004 CARPENTIRE CREEK - UNNAMED TRIBUTARY E. C.U. 201 39 OHIO RIVER TRIBUTARIES 51402020601 VANDERBURGH INC041_T1004 CREEK - UNNAMED TRIBUTARY E. C.U. 201 39 OHIO RIVER TRIBUTARIES 51402020601 VANDERBURGH INC041_T1004 CREEK - UNNAMED TRIBUTARY E. C.U. 201 39										39
OHIO RIVER TRIBUTARIES 514020204011 VANDERBURGH INC024_1_11004 CAPENTIER CREEK - UNNAMED TRIBUTARY 1R024_1_11004 CAPENTIER CREEK - UNNAMED TRIBUTARY 5. COU 2012 39 OHIO RIVER TRIBUTARIES 514020206011 VANDERBURGH INC026_1_01 BAYOU CREEK - UNNAMED TRIBUTARY 1R026_1_01 BAYOU CREEK - UNNAMED TRIBUTARY 5. COU 2012 39 OHIO RIVER TRIBUTARIES 514020206011 VANDERBURGH INC026_1_1003 BAYOU CREEK - UNNAMED TRIBUTARY 1R026_1_1003 BAYOU CREEK - UNNAMED TRIBUTARY 5. COU 2012 39	OHIO RIVER TRIBUTARIES	51402020305	VANDERBURGH	INE0235_01	LOCUST CREEK	INE0235_01	LOCUST CREEK	E. COLI	2012	39
OHIO RIVER TRIBUTARIES \$1,402020601 VANDERBURGH INE0261_01 BAYOU CREEK INE0261_01 BAYOU CREEK E. COU 2012 39 OHIO RIVER TRIBUTARIES \$1,402020601 VANDERBURGH INE0261_T1003 BAYOU CREEK - UNNAMED TRIBUTARY INE0261_T1003 BAYOU CREEK - UNNAMED TRIBUTARY E. COU 2012 39										39
OHIO RIVER TRIBUTARIES 51402020601 VANDERBURGH INE0251_T1003 BAYOU CREEK - UNNAMED TRIBUTARY INE0251_T1003 BAYOU CREEK - UNNAMED TRIBUTARY E. COLI 2012 39										39 39
										39
										39

		Hydrologic Unit Code								TMDL Key INTERNAL NOTES HUC
		51402020603								39
	OHIO RIVER TRIBUTARIES		POSEY	INE0263_T1002	DIXON DITCH	INE0263_T1002	DIXON DITCH	E. COLI	2012	39
State Column										39
Manual Content										39
Manual M										40
March Marc										40
March Marc										40
March Marc										
March Marc										
March Marc										
Section Sect										
Section Sect										
Property Property										
Part Part	WHITE RIVER, WEST FORK	51202010606	HAMILTON	INW0166_01	CICERO CREEK	INW0166_01	CICERO CREEK	E. COLI	2012	
Marchan Marc										
Marchan Marc										
March Marc	WHITE RIVER, WEST FORK	51202010607	HAMILTON	INW0167_T1001	TETER BRANCH	INW0167_T1001	TETER BRANCH	E. COLI	2012	40
March Marc										
March Marc										40
Control	WHITE RIVER, WEST FORK	51202010609	HAMILTON		HINKLE CREEK	INW0169_01	HINKLE CREEK	E. COLI	2012	40
Control										40
Control										
Section Sect	WHITE RIVER, WEST FORK	51202010610	HAMILTON	INW016A_T1002	MORSE RESERVOIR INLET	INW016A_T1002	MORSE RESERVOIR INLET	E. COLI	2012	40
Section Sect										
Section Sect										
March Marc	WHITE RIVER, WEST FORK	51202010102	RANDOLPH	INW0112_01	WHITE RIVER	INW0112_01	WHITE RIVER	E. COLI	2012	41
Control Cont										
Control										
Control	WHITE RIVER, WEST FORK	51202010102	RANDOLPH		SUGAR CREEK	INW0112_T1006	SUGAR CREEK	E. COLI	2012	
Control Cont	WHITE RIVER, WEST FORK	51202010103	RANDOLPH	INW0113_01	WHITE RIVER	INW0113_01	WHITE RIVER	E. COLI	2012	
Min										
MICHINE 1901	WHITE RIVER, WEST FORK	51202010105	RANDOLPH		SPARROW CREEK	INW0115_T1006	LAMB DITCH	E. COLI	2012	
Ministry Ministry	WHITE RIVER, WEST FORK	51202010106	RANDOLPH	INW0116_01	LITTLE WHITE RIVER	INW0116_01	LITTLE WHITE RIVER	E. COLI	2012	
Work Work										
Co. Co. 1 Co. 10										
March Marc										
March Marc										
Martin M										
March Marc										42
Marie Mari										42
Maria Mari										42
Marke Mark										
Marked M										42
Martin										42
Mathematical Math										42
Martin M										42
Controlled Con										
Martin M			PORTER	INC0133_T1023		INC0133_T1023	SWANSON LAMPORTE DITCH	E. COLI	2012	42
Section Sect										42 42
SATE SATE										
SACTION SACT	GREAT LAKES	40400010303	PORTER	INC0133_T1026	SQUIRREL CREEK	INC0133_T1026	SQUIRREL CREEK	IMPAIRED BIOTIC COMMUNITIES	2012	42
SMETH SMET										
SACTION SACCISION POTTS NCCISIA Table SACCISION POTTS NCCISIA Table SACCISION POTTS NCCISIA Table SACCISION POTTS NCCISIA Table SACCISION POTTS NCCISIA Table SACCISION POTTS NCCISIA Table SACCISION POTTS NCCISIA Table SACCISION POTTS NCCISIA Table SACCISION POTTS										
GAIN LANS MADERINA MADERI	GREAT LAKES	40400010303	PORTER	INC0133_T1028	GUSTAFSON DITCH	INC0133_T1028	GUSTAFSON DITCH	IMPAIRED BIOTIC COMMUNITIES	2012	42
SACH MINOR STULING MINOR STULING MINOR M										
SACH MAN SOUTH STEEPEN MORAL STEEPEN										
SECT MASS SCOOLING STUREN NO.54, 23 SECRET NO.54, 23 SECRET NO.54, 23 SECRET NO.54, 24 SEC	GREAT LAKES	40500011001	STEUBEN	INJ01A1_01	PIGEON CREEK	INJ01A1_01	PIGEON CREEK	E. COLI	2012	43
SEAT LAMES MODITION STUBER NUILA_ 1001 MCROTTE MCROT										·
SECTION STURRE MODIA_TODIS STURRE MODIA_TODIS PRECIN CREEK - MANAGED TRIBUTARY MODIA_TODIS MECH CREEK - MANAGED STURRE										·
GREAT LAMES MOSPO 1000 STURN MIDOLA_TIDON MUD CREEK MUD CR	GREAT LAKES	40500011002	STEUBEN	INJ01A2_T1001	JACK DITCH	INJ01A2_T1001	JACK DITCH	E. COLI	2012	43
SMEAT LAMES MS00011002 STUBEN MIDURES										·
SMATI LAKIS SMOODLINGS STUREN NOIDAR, 20 PRICON NEVER PRICON N										·
SEAT LAXES 4050001103 STUBEN NIDLA 3 TIO13 PIGEON CREEX - UNNAMED TRIBUTARY NIDLA 4 TIO13 PIGE	GREAT LAKES	40500011003	LAGRANGE	INJ01B3_03	PIGEON RIVER	INJ01B3_03	PIGEON RIVER	E. COLI	2012	43
SEAT LAKES MSSOULLOWS STUBEN MUDIAS, 1.003 PIGEON CREEK - UNINAMED TRIBUTARY MODIAS, 1.004 MODIS MODIT MODIAS, 1.004 MODIS MODIT MODIAS, 1.004 MODIS MODIT MODIS MODIT MODIAS, 1.004 MODIS MODIT MODIS MODIT MODIS MODIT MODIT MODIS MODIT MODIS MODIT MODIS MODIT MODIS MODIT MODIT MODIS MODIT MODIS MODIT MODIS MODIT MODIS MODIT MODIT MODIS MODIT MODIS MODIT MODIS MODIT MODIS MODIT MOD										·
SACIAL LAKES 4050001103 STUBR INIOLAS 1004 JOHNSON DTCH - UNMANED TRIBUTARY INIOLAS JOHNSON DTCH - UNMANED TRIBUTARY E. CUI 2012 43 SACIAL LAKES 4050001104 STUBR INIOLAS US UNIOLAS US UNIOLAS US UNIOLAS US UNIOLAS US UNIOLAS US UNIOLAS US US US US US US US										·
GREAT LAKES 4050011004 STUBEN NUIDAA 102 TURKEY CREEK INNAMED TRIBUTARY NUIDAA 11003 TURKEY CREEK INNAMED TRIBUTARY E. C. OL 2012 43 GREAT LAKES 4050011004 STUBEN NUIDAA 11003 TURKEY CREEK INNAMED TRIBUTARY E. C. OL 2012 43 GREAT LAKES 4050011005 LARANGE NUIDAA 11005 DEETZ DITCH NUIDAA 11005 DEETZ DITCH NUIDAA 11005 DEETZ DITCH NUIDAA 11005 DEETZ DITCH E. C. OL 2012 43 GREAT LAKES 4050011005 STUBEN NUIDAA 1100 MU CREEK NUIDAA 11001 MU CREEK E. C. OL 2012 43 GREAT LAKES 4050011005 STUBEN NUIDAA 1100 MU CREEK	GREAT LAKES	40500011003	STEUBEN	INJ01A3_T1004	JOHNSON DITCH	INJ01A3_T1004	JOHNSON DITCH	E. COLI	2012	43
GREAT LAKES 40500011004 STEUBEN INDIAA_T1003 TURKY CREK -UNNAMED TRIBUTARY INDIAA_T1003 TURKY CREK -UNNAMED TRIBUTARY E. COU 2012 43 GREAT LAKES 40500011005 STEUBEN INDIAA_T1001 MUD CREK INDIAA_T1001 MUD CREK E. COU 2012 43 GREAT LAKES 40500011005 STEUBEN INDIAA_T1001 MUD CREK INDIAA_T1001 MUD CREK E. COU 2012 43 GREAT LAKES 40500011005 STEUBEN INDIAA_T1002 MUD CREK INDIAA_T1002 MUD CREK E. COU 2012 43 GREAT LAKES 40500011005 STEUBEN INDIAA_T1002 MUD CREK INDIAA_T1002 MUD CREK UNNAMED TRIBUTARY INDIAA_T1002 MUD CREK UNNAMED TRIBUTARY E. COU 2012 43 GREAT LAKES 40500011005 STEUBEN INDIAA_T1002 MUD CREK INDIAA_T1002 MUD CREK UNNAMED TRIBUTARY E. COU 2012 43 GREAT LAKES 40500011005 STEUBEN INDIAA_T1002 MUD CREK UNNAMED TRIBUTARY E. COU 2012 43 GREAT LAKES 40500011005 STEUBEN INDIAA_T1001 MUD AUGUST E. COU 2012 43 GREAT LAKES 40500011007 STEUBEN INDIAA_T1001 MILIT TO GOLDEN LAKE E. COU 2012 43 GREAT LAKES 40500011007 STEUBEN INDIAA_T1001 MALMEE DITCH INDIAA_T1001 MALMEE DITCH INDIAA_T1001 MALMEE DITCH INDIAA_T1001 MALMEE DITCH INDIAA_T1001 MALMEE DITCH INDIAA_T1002 MALMEE										·
GREAT LAKES 4050011005 LGRANGE NUDLAS_T1005 DETLOTH NUDLAS_T1001 MUD CRECK NUDLAS_T1001 MUD CRECK E.C.U 2012 43 GREAT LAKES 4050011005 STEUBEN NUDLAS_T1002 MUD CRECK NUDLAS_T1001 MUD CRECK NUDLAS_T1001 MUD CRECK NUDLAS_T1002 MUD CRECK NUDLAS NUDLAS_T1002 MUD CRECK NUDLAS_T1002 MUD CRECK NUDLAS_T1002 MUD CRECK NUDLAS_T1002 MUD CRECK NUDLAS_T1002 MUD CRECK NUDLAS_T10										·
GREAT LAKES 4050011005 STUBEN INDIAS_11022 TURKEY CREEK INDIAS_11022 MUD CREEK - UNAMED TRIBUTARY INDIAS_11022 MUD	GREAT LAKES	40500011004	STEUBEN	INJ01A4_T1005	DEETZ DITCH	INJ01A4_T1005	DEETZ DITCH	E. COLI	2012	43
GREAT LAKES 40500011005 STUBEN INJOIA_5_11002 MUD CREEK - UNNAMED TRIBUTARY INJOIA_5_11002 MUD CREEK - UNNAMED TRIBUTARY E. COU 2012 43 GREAT LAKES 40500011007 STUBEN INJOIA_7_1102 INLET TO GOLDEN LAKE INJOIA_7_01 PIGEON CREEK INJOIA_7_01 PIGEON CREEK INJOIA_7_01 PIGEON CREEK INJOIA_7_01 PIGEON CREEK E. COU 2012 43 GREAT LAKES 40500011007 STUBEN INJOIA_7_11001 INLET TO GTIER LAKE INJOIA_7_11001 INLET TO GOLD INLET TO										
GREAT LAKES 40500011007 STUBEN INJOIA_5 11002 INLET TO GOLDEN LAKE INJOIA_5 11002 INLET TO GOLDEN LAKE E.COLI 2012 43 GREAT LAKES 40500011007 STUBEN INJOIA_7 1101 INLET TO OTTER LAKE INJOIA_7 11001 INLET TO OTTER LAKE INJOIA_7 11001 INLET TO OTTER LAKE E.COLI 2012 43 GREAT LAKES 40500011008 LAGRANGE INJOIA_8 11001 MAUME DITCH INJOIA_8 11001 MAUME DITCH INJOIA_8 11002 INLET TO OTTER LAKE INJOIA_8 11002 INLET TO MUD LAKE INJOIA_8 11002 INLET TO MUD LAKE INJOIA_8 11002 INLET TO TAYLOR LAKE INJOIA_8 11002 INLET TO TAYLOR LAKE INJOIA_8 11002 INLET TO TAYLOR LAKE INJOIA_8 11002 INLET TO TAYLOR LAKE INJOIA_8 11002 INLET TO TAYLOR LAKE INJOIA_8 11002 INLET TO TAYLOR LAKE INJOIA_8 11002 INLET TO TAYLOR LAKE INJOIA_8 11002 INLET TO TAYLOR LAKE INJOIA_8 INLET TO LITTLE TURKEY LAKE INJOIA_9 1 PIGEON CREEK INJOIA_9 10 PIGE										
GREAT LAKES 40500011007 STUBEN INJOIA_7 11001 INLET TO OTTER LAKE INJOIA_7 11001 INLET TO OTTER LAKE INJOIA_7 11001 INLET O OTTER LAKE INJOIA_7	GREAT LAKES	40500011006	STEUBEN	INJ01A6_T1002	INLET TO GOLDEN LAKE	INJ01A6_T1002	INLET TO GOLDEN LAKE	E. COLI	2012	43
GREAT LAKES 40500011.008 LAGRANGE INJO18_\$11.001 MAUME DITCH INJO18_\$11.001 MAUME DITCH INJO18_\$11.002										
GREAT LAKES 40500011008 LAGRANGE INJO1A8_T1002 INLET TO MUD LAKE INJO1A8_T1002 INLET TO MUD LAKE INJO1A8_T1002 INLET TO MUD LAKE INJO1A8_T1002 INLET TO TAYLOR LAKE INJO1A8_T1002A INLET TO TAYLOR LAKE INJO1A8_T1002A INLET TO TAYLOR LAKE INJO1A8_T1002A INLET TO TAYLOR LAKE INJO1A8_T1002A INLET TO TAYLOR LAKE INJO1A8_T1002A INLET TO TAYLOR LAKE INJO1A8_T1002A INLET TO TAYLOR LAKE INJO1A8_T1002A INLET TO MUD LAKE INJO1A8_T1002A INLET TO TAYLOR LAKE INJO1A8_T1002A INLET TO TAYLOR LAKE INJO1A8_T1002A INLET TO MUD LAKE INJO1A8_T1002A INLET TO TAYLOR LAKE INJO1A8_T1002A INLET TO MUD LAKE INJO1A8_T1002A INLET TO TAYLOR LAKE INJO1A8_T1002A INLET TO TAYLOR LAKE INJO1A8_T1002A INLET TO MUD LAKE INJO1A8_T1002A INLET TO TAYLOR LAKE INJO1A8_T1002A INLET TO TAYLOR LAKE INJO1A8_T1002A INLET TO MUD LAKE INJO1A8_T1002A INLET TO TAYLOR LAKE INJO1A8_T1002A INLET TO T										
GREAT LAKES 40500011008 LAGRANGE INJ01A8_T1008 INLET TO LITTLE TURKEY LAKE INJ01A8_T1008 INLET TO LITTLE TURKEY LAKE E. COLI 2012 43 GREAT LAKES 40500011009 LAGRANGE INJ01A9_01 PIGEON CREEK INJ01A9_01 PIGEON CREEK E. COLI 2012 43	GREAT LAKES	40500011008	LAGRANGE	INJ01A8_T1002	INLET TO MUD LAKE	INJ01A8_T1002	INLET TO MUD LAKE	E. COLI	2012	43
GREAT LAKES 40500011009 LAGRANGE INJ01A9_01 PIGEON CREEK INJ01A9_01 PIGEON CREEK INJ01A9_01 PIGEON CREEK E. COLI 2012 43										

GREAT LAKES	Hydrologic Unit Code			Assessment Unit Name (Approved TMDL)		Assessment Unit Name (Updated)	Cause of Impairment			y INTERNAL NOTES HUC
GREAT LAKES GREAT LAKES	40500011010 40500011101		INJ01AA_03 INJ01B1_02	TURKEY CREEK FLY CREEK, EAST	INJ01AA_03 INJ01B1_02	TURKEY CREEK FLY CREEK, EAST	E. COLI	2012		
GREAT LAKES	40500011101	LAGRANGE	INJ01B1_T1004	STONER DITCH	INJ01B1_T1004	STONER DITCH	E. COLI	2012	13	
GREAT LAKES	40500011102			FLY CREEK	INJ01B2_01		E. COLI	2012	13	
GREAT LAKES GREAT LAKES	40500011102 40500011103		INJ01B2_02 INJ01B3_01	FLY CREEK PIGEON RIVER	INJ01B2_02 INJ01B3_01		E. COLI	2012	13	
GREAT LAKES	40500011103		INJ01B3_02	PIGEON RIVER	INJ01B3_02	PIGEON RIVER	E. COLI	2012	13	
GREAT LAKES GREAT LAKES	40500011103 40500011103		INJ01B3_T1002	PIGEON RIVER - UNNAMED TRIBUTARY ONTARIO MILLPOND INLET	INJ01B3_T1002		E. COLI	2012	13	
GREAT LAKES	40500011103		INJ01B3_T1005 INJ01B4_01	BUCK CREEK	INJ01B3_T1005 INJ01B4_01		E. COLI	2012	13	
GREAT LAKES	40500011104		INJ01B4_T1002	BUCK CREEK DITCH, EAST	INJ01B4_T1002		E. COLI	2012	13	
GREAT LAKES	40500011104		INJ01B4_T1003	BUCK CREEK DITCH, EAST	INJ01B4_T1003		E. COLI	2012	13	
GREAT LAKES GREAT LAKES	40500011105 40500011105		INJ01B5_01 INJ01B5_T1002	PAGE DITCH PAGE DITCH - UNNAMED TRIBUTARY	INJ01B5_01 INJ01B5_T1002		E. COLI	2012	13	
GREAT LAKES	40500011105		INJ01B5_T1003	TRUSDALE DITCH	INJ01B5_T1003		E. COLI	2012	13	
GREAT LAKES	40500011106		INJ01B6_01	PIGEON RIVER	INJ01B6_01		E. COLI	2012	13	
GREAT LAKES GREAT LAKES	40500011106 40500011106		INJ01B6_02 INJ01B6_T1002	PIGEON RIVER VAN NATTA DITCH	INJ01B6_02 INJ01B6_T1002		E. COLI	2012	13	
GREAT LAKES	40500011107		INJ01B7_T1001	FETCH DITCH	INJ01B7_T1001		E. COLI	2012	13	
LOWER WABASH RIVER	51201081201		INB08G1_T1034	BIG RACCOON CREEK	INB08C1_01		E. COLI	2014	14	Crosswalks map-verified; NEEDS FINAL RECHECK
LOWER WABASH RIVER LOWER WABASH RIVER	51201081201 51201081201		INB08G1_T1001 INB08G1_01A	BIG RACCOON CREEK-UNNAMED TRIBUTARY BIG RACCOON CREEK-UNNAMED TRIBUTARY	INB08C1_T1001 INB08C1_T1002		E. COLI	2014	14	Crosswalis map-verifiet, NEEDS FINAL RECHECK Crosswalis map-verifiet, NEEDS FINAL RECHECK Crosswalis map-verifiet, NEEDS FINAL RECHECK
LOWER WABASH RIVER	51201081201		NA	NA	INB08C1_T1003		E. COLI	2014	14	Crosswalls map-verified, NEEDS FINAL RECHECK Crosswalls map-verified, NEEDS FINAL RECHECK
LOWER WABASH RIVER	51201081201		INB08G1_00	RACCOON CREEK TRIBUTARIES	INB08C1_T1004		IMPAIRED BIOTIC COMMUNITIES		14	Crosswalks map-verified; NEEDS FINAL RECHECK
LOWER WABASH RIVER LOWER WABASH RIVER	51201081201 51201081202		INB08G1_00 NA	RACCOON CREEK TRIBUTARIES	INB08C1_T1004 INB08C2_T1011		E. COLI	2014	14	Crosswalis map-verifiet, NEEDS FINAL RECHECK Crosswalis map-verifiet, NEEDS FINAL RECHECK Crosswalis map-verifiet, NEEDS FINAL RECHECK
LOWER WABASH RIVER	51201081202	MONTGOMERY		BIG RACCOON CREEK-NEW ROSS	INB08C2_02		E. COLI	2014	14	Crosswalis map-verified, NEEDS FINAL RECHECK
LOWER WABASH RIVER	51201081202	MONTGOMERY		NA	INB08C2_T1012		E. COLI	2014	14	Crosswalks map-verified; NEEDS FINAL RECHECK
LOWER WABASH RIVER LOWER WABASH RIVER	51201081202 51201081203	MONTGOMERY MONTGOMERY		NA HAW CREEK-LICK CREEK-MUDDY RUN	INB08C2_T1013 INB08C3_01		E. COLI	2014	14 14	Crosswalis map-verifiet, NEEDS FINAL RECHECK Crosswalis map-verifiet, NEEDS FINAL RECHECK Crosswalis map-verifiet, NEEDS FINAL RECHECK
LOWER WABASH RIVER	51201081203	MONTGOMERY		NA	INB08C3_T1001		E. COLI	2014	14	Crosswalts map-verified, NECOS FINAL RECHECK Crosswalts map-verified, NECOS FINAL RECHECK
LOWER WABASH RIVER	51201081203	MONTGOMERY	NA	NA	INB08C3_T1002	HAW CREEK - UNNAMED TRIBUTARY	E. COLI	2014	14	Crosswalls map-verified; NEEDS FINAL RECHECK
LOWER WABASH RIVER LOWER WABASH RIVER	51201081203 51201081203	MONTGOMERY MONTGOMERY		NA NA	INB08C3_T1003 INB08C3_T1004		E. COLI	2014	14 14	Crosswalis map-verifiet, NEEDS FINAL RECHECK Crosswalis map-verifiet, NEEDS FINAL RECHECK Crosswalis map-verifiet, NEEDS FINAL RECHECK
LOWER WABASH RIVER	51201081203		INB08G4_00	HAW CREEK-LICK CREEK-MUDDY RUN	INB08C3_02	LICK CREEK	E. COLI	2014	14	Crosswalts map-verified, NECOS FINAL RECHECK Crosswalts map-verified, NECOS FINAL RECHECK
LOWER WABASH RIVER	51201081203		NA INDOSCE 03	NA CODUCTAL & CREEK (DOMINICTES 111 OF CO. 500 5"	INB08C3_T1005		E. COLI	2014	14	Crosswalks map-verified, NEEDS FINAL RECHECK
LOWER WABASH RIVER LOWER WABASH RIVER	51201081204 51201081204	MONTGOMERY MONTGOMERY		CORNSTALK CREEK (DOWNSTREAM OF CR 500 E) CORNSTALK CREEK (UPSTREAM OF CR 500 E)	INB08C4_01 INB08C4_01		E. COLI	2014	14 14	Crosswalis map-verifiet, NEEDS FINAL RECHECK Crosswalis map-verifiet, NEEDS FINAL RECHECK Crosswalis map-verifiet, NEEDS FINAL RECHECK
LOWER WABASH RIVER	51201081204	MONTGOMERY	NA	NA	INB08C4_T1001	CORNSTALK CREEK - UNNAMED TRIBUTARY	E. COLI	2014		Crosswalls map-verified; NEEDS FINAL RECHECK
LOWER WABASH RIVER	51201081204	MONTGOMERY		NA NA	INB08C4_T1002		E. COLI	2014		Crosswalks map-verified, NEEDS FINAL RECHECK
LOWER WABASH RIVER LOWER WABASH RIVER	51201081204 51201081204	MONTGOMERY MONTGOMERY		NA NA	INB08C4_T1003 INB08C4_T1004		E. COLI	2014		Crosswalis map-verifiet, NEEDS FINAL RECHECK Crosswalis map-verifiet, NEEDS FINAL RECHECK Crosswalis map-verifiet, NEEDS FINAL RECHECK
LOWER WABASH RIVER	51201081204		INB08G8_T1041	NORTH RAMP CREEK	INB08C5_01		E. COLI	2014	14	Crosswalts map-verified, NECOS FINAL RECHECK Crosswalts map-verified, NECOS FINAL RECHECK
LOWER WABASH RIVER	51201081205		INB08G9_01	RAMP CREEK (UPSTREAM OF PETERS CREEK)	INB08C5_02		E. COLI	2014	14	Crosswalks map-verified, NEEDS FINAL RECHECK
LOWER WABASH RIVER LOWER WABASH RIVER	51201081205 51201081205		NA NA	NA NA	INB08C5_T1001 INB08C5_T1002		E. COLI	2014	14 14	Crosswalis map-verifiet, NEEDS FINAL RECHECK Crosswalis map-verifiet, NEEDS FINAL RECHECK Crosswalis map-verifiet, NEEDS FINAL RECHECK
LOWER WABASH RIVER	51201081205		NA NA	NA NA	INB08C5_T1002		E. COLI	2014	14	Crosswalts map-verified, NECOS FINAL RECHECK Crosswalts map-verified, NECOS FINAL RECHECK
LOWER WABASH RIVER	51201081205		NA	NA	INB08C5_T1004	RAMP CREEK, NORTH - UNNAMED TRIBUTARY	E. COLI	2014	14	Crosswalls map-verified; NEEDS FINAL RECHECK
LOWER WABASH RIVER LOWER WABASH RIVER	51201081205 51201081205		NA NA	NA NA	INB08C5_T1005 INB08C5_T1006		E. COLI	2014	14 14	Crosswalis map-verifiet, NEEDS FINAL RECHECK Crosswalis map-verifiet, NEEDS FINAL RECHECK Crosswalis map-verifiet, NEEDS FINAL RECHECK
LOWER WABASH RIVER	51201081205		NA NA	NA	INB08C5_T1007		E. COLI	2014	14	Crosswalts map-verified, NECOS FINAL RECHECK Crosswalts map-verified, NECOS FINAL RECHECK
LOWER WABASH RIVER	51201081205		INB08G9_T1042	SOUTH RAMP CREEK	INB08C5_T1008	RAMP CREEK, SOUTH	E. COLI	2014	14	Crosswalls map-verified; NEEDS FINAL RECHECK
LOWER WABASH RIVER LOWER WABASH RIVER	51201081205 51201081205		INB08G9_T1001 NA	PETERS CREEK NA	INB08C5_T1009 INB08C5_T1010		E. COLI	2014	14 14	Crosswalis map-verifiet, NEEDS FINAL RECHECK Crosswalis map-verifiet, NEEDS FINAL RECHECK Crosswalis map-verifiet, NEEDS FINAL RECHECK
LOWER WABASH RIVER	51201081205	MONTGOMERY		BIG RACCOON CREEK	INB08C6_01		E. COLI	2014	14	Crosswalls map-verifier, NEEDS FINAL RECHECK Crosswalls map-verifier, NEEDS FINAL RECHECK
LOWER WABASH RIVER	51201081206	MONTGOMERY	INB08G3_00	LITTLE RACCOON CREEK (MONTGOMERY)	INB08C6_T1001	LITTLE RACCOON CREEK	E. COLI	2014	14	Crosswalls map-verified; NEEDS FINAL RECHECK
LOWER WABASH RIVER LOWER WABASH RIVER	51201081206 51201081206	MONTGOMERY MONTGOMERY		BIG RACCOON CREEK - UNNAMED TRIBUTARY BIG RACCOON CREEK - UNNAMED TRIBUTARY	INB08C6_T1003 INB08C6_T1003		IMPAIRED BIOTIC COMMUNITIES E. COLI		14 14	Crosswalis map-verifiet, NEEDS FINAL RECHECK Crosswalis map-verifiet, NEEDS FINAL RECHECK Crosswalis map-verifiet, NEEDS FINAL RECHECK
LOWER WABASH RIVER	51201081206		INB08G6_01	BIG RACCOON CREEK	INB08C6_02		E. COLI	2014		Crosswalks map-verified, NEEDS FINAL RECHECK
LOWER WABASH RIVER	51201081206		INB08G6_01	BIG RACCOON CREEK	INB08C6_03		E. COLI	2014		Crosswalks map-verified, NEEDS FINAL RECHECK
LOWER WABASH RIVER LOWER WABASH RIVER	51201081206 51201081206		INB08G7_T1040 INB08G6_T1001	BIG RACCOON CREEK CLINE CREEK	INB08C6_03 INB08C6_T1002		E. COLI	2014	14	Crosswalis map-verifiet, NEEDS FINAL RECHECK Crosswalis map-verifiet, NEEDS FINAL RECHECK Crosswalis map-verifiet, NEEDS FINAL RECHECK
LOWER WABASH RIVER	51201081206		NA	NA NA	INB08C6_T1004		E. COLI	2014	14	Crosswalks map-verified, NEEDS FINAL RECHECK
LOWER WABASH RIVER	51201081206		NA	NA	INB08C6_T1005		E. COLI	2014	14	Crosswalks map-verified, NEEDS FINAL RECHECK
LOWER WABASH RIVER LOWER WABASH RIVER	51201081206 51201081206		NA NA	NA NA	INB08C6_T1006 INB08C6_T1007		E. COLI	2014	14	Crosswalis map-verifiet, NEEDS FINAL RECHECK Crosswalis map-verifiet, NEEDS FINAL RECHECK Crosswalis map-verifiet, NEEDS FINAL RECHECK
LOWER WABASH RIVER	51201081200		INB08GA_00	BYRK BRANCH AND UNNAMED TRIBUTARIES	INB08C7_01		E. COLI	2014	14	Crosswalis map-verified, NEEDS FINAL RECHECK
LOWER WABASH RIVER	51201081207		INB08GA_T1043	BIG RACCOON CREEK	INB08C7_01		E. COLI	2014	14	Crosswalks map-verified, NEEDS FINAL RECHECK
LOWER WABASH RIVER LOWER WABASH RIVER	51201081207 51201081207	PUTNAM PUTNAM	NA NA	NA NA	INB08C7_02 INB08C7_T1001		E. COLI	2014	14	Crosswalls map-verifiet, NEEDS FINAL RECHECK Crosswalls map-verifiet, NEEDS FINAL RECHECK Crosswalls map-verifiet, NEEDS FINAL RECHECK
LOWER WABASH RIVER	51201081207		NA NA	NA NA	INB08C7_T1002	BIG RACCOON CREEK - UNNAMED TRIBUTARY	E. COLI	2014	14	Crosswalls map-verified, NECOS FINAL RECHECK Crosswalls map-verified, NECOS FINAL RECHECK
	51201081207	PUTNAM	NA NA	NA NA	INB08C7_T1003		E. COLI	2014	14	Crosswalks map-verified, NEEDS FINAL RECHECK
LOWER WABASH RIVER LOWER WABASH RIVER	51201081207 51201081207		NA NA	NA NA	INB08C7_T1004 INB08C7_T1005		E. COLI	2014	14 14	Crosswalls map-verifiet, NEEDS FINAL RECHECK Crosswalls map-verifiet, NEEDS FINAL RECHECK Crosswalls map-verifiet, NEEDS FINAL RECHECK
LOWER WABASH RIVER	51201081207		NA NA	NA NA	INB08C7_T1006	BIG RACCOON CREEK - UNNAMED TRIBUTARY	E. COLI	2014		Crosswalls map-verified, NECOS FINAL RECHECK Crosswalls map-verified, NECOS FINAL RECHECK
LOWER WABASH RIVER	51201081207		NA NA	NA NA	INB08C7_T1007		E. COLI	2014		Crosswalks map-verified, NEEDS FINAL RECHECK
LOWER WABASH RIVER LOWER WABASH RIVER	51201081207 51201110401		NA INB1132_T1021	NA OTTER CREEK	INB08C7_T1008 INB1141_01		E. COLI	2014		Crosswalls map-verifiet, NEEDS FINAL RECHECK Crosswalls map-verifiet, NEEDS FINAL RECHECK Crosswalls map-verifiet, NEEDS FINAL RECHECK
LOWER WABASH RIVER	51201110402	CLAY	INB1134_02	OTTER CREEK, NORTH BRANCH (DOWNSTREAM OF SMOCKVILLE, IN)	INB1142_01	OTTER CREEK	E. COLI	2014	15	Crosswalks map-verified; NEEDS FINAL RECHECK
LOWER WABASH RIVER	51201110402		NA IND1124 02	NA	INB1142_01A		E. COLI	2014		Crosswalks map-verifield, NEEDS FINAL RECHECK Crosswalks map-verifield, NEEDS FINAL RECHECK Crosswalks map-verifield, NEEDS FINAL RECHECK
LOWER WABASH RIVER LOWER WABASH RIVER	51201110402 51201110402		INB1134_02 INB1134_T1006		INB1142_T1003 INB1142_T1004		E. COLI	2014		Crosswalls map-verifiet, NEEDS FINAL RECHECK Crosswalls map-verifiet, NEEDS FINAL RECHECK Crosswalls map-verifiet, NEEDS FINAL RECHECK
LOWER WABASH RIVER	51201110402	PARKE	NA	NA	INB1142_01B	OTTER CREEK - UNNAMED TRIBUTARY	E. COLI	2014	15	Crosswalks map-verified; NEEDS FINAL RECHECK
LOWER WARASH RIVER	51201110402 51201110402			NA OTTER CREEK, NORTH BRANCH - UNNAMED TRIBUTARY	INB1142_01C INB1142_T1001		E. COLI	2014		Crosswalls: map-verifiet, NEEDS FINAL RECHECK Crosswalls: map-verifiet, NEEDS FINAL RECHECK Crosswalls: map-verifiet, NEEDS FINAL RECHECK
LOWER WABASH RIVER LOWER WABASH RIVER	51201110402		INB1134_T1002 INB1134_02		INB1142_T1001 INB1142_T1005		E. COLI	2014		Crosswalks map-verified; NEEDS FINAL RECHECK Crosswalks map-verified; NEEDS FINAL RECHECK
LOWER WABASH RIVER	51201110403	CLAY	NA	NA	INB1143_T1001A	LITTLE CREEK - UNNAMED TRIBUTARY	E. COLI	2014	15	Crosswalks map-verified; NEEDS FINAL RECHECK
LOWER WABASH RIVER LOWER WABASH RIVER	51201110403 51201110403		INB1135_T1032 INB1135_T1001	OTTER CREEK, NORTH BRANCH (UPSTREAM OF BARNETT, IN) LITTLE CREEK	INB1143_01 INB1143_T1001		E. COLI	2014		Crosswalks map-verified; NEEDS FINAL RECHECK Crosswalks map-verified; NEEDS FINAL RECHECK
LOWER WABASH RIVER	51201110403		INB1135_T1001 INB1135_T1003	OTTER CREEK, NORTH BRANCH - UNNAMED TRIBUTARY	INB1143_T1001 INB1143_T1002		E. COLI	2014		Crosswaits map-verfier, NEEDS HINAL RECHECK Crosswalts map-verfier, NEEDS HINAL RECHECK
LOWER WABASH RIVER	51201110404	CLAY	INB1136_T1033	SULPHER CREEK UNNAMED TRIBUATRY BASIN 2	INB1144_T1001	SULPHUR CREEK - UNNAMED TRIBUTARY	E. COLI	2014	15	Crosswalks map-verified; NEEDS FINAL RECHECK
LOWER WABASH RIVER LOWER WABASH RIVER	51201110404 51201110404		NA INB1136_00	NA SULPHER CREEK-SOUTH TRIBUTARY (STAUTON)	INB1144_T1001A INB1144_01		E. COLI	2014		Crosswalks map-verified; NEEDS FINAL RECHECK Crosswalks map-verified; NEEDS FINAL RECHECK
LOWER WABASH RIVER	51201110404		INB1137_00	GUNDY CREEK	INB1144_01 INB1145_01		E. COLI	2014		Crosswaits map-verfier, NEEDS HINAL RECHECK Crosswalts map-verfier, NEEDS HINAL RECHECK
LOWER WABASH RIVER	51201110405	VIGO	INB1137_00	GUNDY CREEK	INB1145_T1001	SWOPE DITCH	E. COLI	2014		Crosswalks map-verified; NEEDS FINAL RECHECK
LOWER WABASH RIVER LOWER WABASH RIVER	51201110405 51201110406		INB1137_00 NA		INB1145_T1002 INB1146_T1001		E. COLI	2014		Crosswalls map-verifielt, NEEDS FINAL RECHECK Crosswalls map-verifie
LOWER WABASH RIVER	51201110406 51201110406		NA INB1133_T1002		INB1146_T1001 INB1146_01		E. COLI	2014		Crosswalks map-verified; NEEDS FINAL RECHECK Crosswalks map-verified; NEEDS FINAL RECHECK
LOWER WABASH RIVER	51201110406	VIGO	INB1138_T1023	OTTER CREEK	INB1146_02	OTTER CREEK	E. COLI	2014	15	Crosswalks map-verified; NEEDS FINAL RECHECK
LOWER WABASH RIVER	51201110406		INB1138_T1023	OTTER CREEK LITTLE BLUE RIVER-HEADWATERS	INB1146_03		E. COLI	2014		Crosswalls: map-verified; NEEDS FINAL RECHECK Crosswalls: map-verified; NEEDS FINAL RECHECK
WHITE RIVER, EAST FORK WHITE RIVER, EAST FORK			INW0431_00 INW0434_00	BEAVER MEADOW CREEK-LINN CREEK	INW0421_01 INW0422_01		E. COLI	2014	16	Crosswalks map-verified Crosswalks map-verified
WHITE RIVER, EAST FORK	51202040202	RUSH	INW0434_00	BEAVER MEADOW CREEK-LINN CREEK	INW0422_T1001	LINN CREEK	E. COLI	2014	16	Crosswalks map-verified
WHITE RIVER, EAST FORK WHITE RIVER, EAST FORK			INW0433_00 INW0432_00	LITTLE BLUE RIVER-FARMERS STREAM LITTLE BLUE RIVER-GILSON CREEK	INW0423_01 INW0423_01		E. COLI	2014	16 16	Crosswalks map-verified Crosswalks map-verified
WHITE RIVER, EAST FORK			INW0432_00 INW0433_T1001	FARMERS STREAM	INW0423_01		E. COLI	2014	16	Crosswaits map-verified
WHITE RIVER, EAST FORK	51202040203	RUSH	NA	NA	INW0423_T1001A	GILSON CREEK - UNNAMED TRIBUTARY	E. COLI	2014	16	Crosswalks map-verified - Not shown as assessed during TMDL reassessment. TMDL and TMDL reassessment notes for INW0485_T1001 suggest that this reach is impaired. Need to see final approval letter to verify that this is a Cat4A impairment.
WHITE RIVER, EAST FORK WHITE RIVER, EAST FORK			INW0432_00 INW0436_T1015	LITTLE BLUE RIVER-GILSON CREEK LITTLE BLUE RIVER	INW0423_T1002 INW0425_01		E. COLI	2014	16 16	Crosswalks map-verified Crosswalks map-verified
WHITE RIVER, EAST FORK			INW0436_00	RAYS CROSSING TRIBUTARYS	INW0425_01 INW0425_T1001		E. COLI	2014	16	Uisswais map-verined Crosswalis map-verined
			INW0423_00	SIXMILE CREEK	INW0482_01 INW0482_T1001	SIXMILE CREEK	E. COLI	2014	16	Crosswalks map-verified Crosswalks map-verified
WHITE RIVER, EAST FORK WHITE RIVER, EAST FORK		HANCOCK	INW0422 00	SIX MILE CREEK-ANTHONY CREEK			E. COLI			

	Hydrologic Unit Code			Assessment Unit Name (Approved TMDL)	Assessment Unit ID (Updated)	Assessment Unit Name (Updated)				y INTERNAL NOTES HUC
WHITE RIVER, EAST FORK	51202040802	HANCOCK	INW0423_T1001	DILLY CREEK	INW0482_T1002	DILLLY CREEK		2014 4	46	Crosswalks map-verified
,	51202040802 51202040802	RUSH RUSH	INW0422_00 NA		INW0482_01 INW0482_01A	SIXMILE CREEK RIDGE RUN		2014 4	46 46	Crosswalls map-verified Crosswalls map-verified
	51202040802	HANCOCK	INW0424_00		INW0483_01	NAMELESS CREEK		2014 4	+0 16	Crosswalis map-verified
	51202040803	HANCOCK	INW0423_T1010		INW0484_01	BIG BLUE RIVER		2014 4	46	Crosswals map-verified
	51202040804	HANCOCK	INW0425_T1011	BIG BLUE RIVER	INW0484_01	BIG BLUE RIVER		2014 4	46	Crosswalks map-verified
WHITE RIVER, EAST FORK	51202040804	HANCOCK	NA	NA	INW0484_T1001	BIG BLUE RIVER - UNNAMED TRIBUTARY	E. COLI	2014 4	46	Crosswalks map-verified
,	51202040804	HANCOCK	INW0425_00	PRAIRIE BRANCH (HANCOCK) TIBUTARYS	INW0484_T1003	PRAIRIE BRANCH		2014 4	46	Crosswalks map-verified
,	51202040804	SHELBY	INW0425_00	PRAIRIE BRANCH (HANCOCK) TIBUTARYS	INW0484_T1002	BIG BLUE RIVER - UNNAMED TRIBUTARY		2014 4	46	Crosswalks map-verified
,	51202040805	SHELBY	INW0426_T1012	BIG BLUE RIVER-PRAIRE BRANCH (SHELBY)	INW0485_01	BIG BLUE RIVER		2014 4	46	Crosswalks map-verified
,	51202040805 51202040805	SHELBY SHELBY	INW0427_T1013 INW0427_T1013	BIG BLUE RIVER-BASS DITCH BIG BLUE RIVER-BASS DITCH	INW0485_01 INW0485_02	BIG BLUE RIVER BIG BLUE RIVER		2014 4	46 16	Crosswalls map-verified Crosswalls map-verified
	51202040805	SHELBY	NA		INW0485_02 INW0485_T1001	BIG BLUE RIVER - UNNAMED TRIBUTARY		2014 4	+0 16	Crosswalis map-verified
	51202040806	SHELBY	INW0437_T1017		INW0486_01	BIG BLUE RIVER		2014 4	46	Crosswalls map-verified
	51202040806	SHELBY	INW0451_T1018		INW0486_02	BIG BLUE RIVER		2014 4	46	Crosswalks map-verified
WHITE RIVER, EAST FORK	51202040806	SHELBY	INW0437_00	DUPREZ DITCH AND OTHER TRIBUTARYS	INW0486_T1001	BIG BLUE RIVER - UNNAMED TRIBUTARY	E. COLI	2014 4	46	Crosswalks map-verified
WHITE RIVER, EAST FORK	51202040806	SHELBY	NA		INW0486_T1002	BIG BLUE RIVER - UNNAMED TRIBUTARY	E. COLI	2014 4	46	Crosswalks map-verified
WHITE RIVER, EAST FORK		SHELBY	INW0452_00		INW0486_T1003	HOWELL DITCH		2014 4	46	Crosswalks map-verified - Shown as impaired in TMDL reassessment notes but not shown in TMDL. Suspect that this impairment was included in TDML. Need to see final approval letter to verify that this is a Cat4A impairment
,	51202040807	SHELBY	NA		INW0485_T1001A	SHAW DITCH - UNNAMED TRIBUTARY		2014 4	46	Crosswalks map-verified
GREAT LAKES	40400010501	LAKE	INC0133_00		INC0151_01	MAIN BEAVER DAM DITCH		2014 4	47	Crosswalls map-verified, NEEDS FINAL RECHECK
	40400010501 40400010501	LAKE	INC0133_00 INC0133_00		INC0151_01 INC0151_01	MAIN BEAVER DAM DITCH MAIN BEAVER DAM DITCH	IMPAIRED BIOTIC COMMUNITIES E. COLI	2014 4	47	Crosswalls map-verified, YEEDS FINAL RECHECK Crosswalls map-verified, YEEDS FINAL RECHECK Crosswalls map-verified, YEEDS FINAL RECHECK
	40400010501	LAKE	INC0133_00		INC0151_01	MAIN BEAVER DAM DITCH		2014 4	47	Crosswalls map-verified; NECO HIAL RECHECK
	40400010501	LAKE	INC0133_00		INC0151_T1001	MAIN BEAVER DAM DITCH - UNNAMED TRIBUTARY		2014 4	47	Crosswalks map-verified; NEEDS FINAL RECHECK
GREAT LAKES	40400010501	LAKE	INC0133_00	MAIN BEAVER DAM DT - TRIBUTARIES	INC0151_T1001	MAIN BEAVER DAM DITCH - UNNAMED TRIBUTARY		2014 4	47	Crosswalks map-verified; NEEDS FINAL RECHECK
GREAT LAKES	40400010501	LAKE	INC0133_00		INC0151_T1001	MAIN BEAVER DAM DITCH - UNNAMED TRIBUTARY	IMPAIRED BIOTIC COMMUNITIES		47	Crosswalks map-verified; NEEDS FINAL RECHECK
GREAT LAKES	40400010501	LAKE	INC0133		INC0151_T1003	MAIN BEAVER DAM DITCH - UNNAMED TRIBUTARY		2014 4	47	Crosswalks map-verified; NEEDS FINAL RECHECK
GREAT LAKES	40400010501	LAKE	INC0133	NA - New reach indexed at high resolution	INC0151_T1003	MAIN BEAVER DAM DITCH - UNNAMED TRIBUTARY		2014 4	47	Crosswalls map-verified, NEEDS FINAL RECHECK
GREAT LAKES GREAT LAKES	40400010501 40400010501	LAKE	INC0133	NA - New reach indexed at high resolution	INC0151_T1003	MAIN BEAVER DAM DITCH - UNNAMED TRIBUTARY MAIN BEAVER DAM DITCH - UNNAMED TRIBUTARY	IMPAIRED BIOTIC COMMUNITIES		4/	Crosswalls map-verifielt, NEEDS FINAL RECHECK Crosswalls map-verifielt, NEEDS FINAL RECHECK Crosswalls map-verifielt, NEEDS FINAL RECHECK
	40400010501 40400010501	LAKE	INC0133 INC0133_T1005	NA - New reach indexed at high resolution MAIN BEAVER DAM DT - ABOVE CROWN POINT WWTP	INC0151_T1003 INC0151_01	MAIN BEAVER DAM DITCH - UNNAMED TRIBUTARY MAIN BEAVER DAM DITCH		2014 4		Crosswalls map-verified, YEEDS FINAL RECHECK Crosswalls map-verified, YEEDS FINAL RECHECK Crosswalls map-verified, YEEDS FINAL RECHECK
	40400010501	LAKE	INC0133_11005 INC0133_T1005		INC0151_01	MAIN BEAVER DAM DITCH	IMPAIRED BIOTIC COMMUNITIES			Crosswalis map-verified; NEEDS FINAL RECHECK Crosswalis map-verified; NEEDS FINAL RECHECK
	40400010501	LAKE	INC0133_T1005		INC0151_01	MAIN BEAVER DAM DITCH		2014 4		Crosswalks map-verified; NEEDS FINAL RECHECK
	40400010501	LAKE	INC0133_T1005		INC0151_01	MAIN BEAVER DAM DITCH	NUTRIENTS	2014 4		Crosswalks map-verified; NEEDS FINAL RECHECK
	40400010502	LAKE	INC0134_T1006		INC0152_04	MAIN BEAVER DAM DITCH		2014 4	47	Crosswalks map-verified; NEEDS FINAL RECHECK
	40400010502	LAKE	INC0134_00		INC0152_04	MAIN BEAVER DAM DITCH		2014 4	47	Crosswalks map-verified; NEEDS FINAL RECHECK
	40400010502	LAKE	INC0134_T1006		INC0152_04	MAIN BEAVER DAM DITCH		2014 4	47	Crosswalls map-verified, NEEDS FINAL RECHECK
	40400010502	LAKE	INC0134_00		INC0152_04	MAIN BEAVER DAM DITCH		2014 4	4/	Crosswalls map-verifielt, NEEDS FINAL RECHECK Crosswalls map-verifielt, NEEDS FINAL RECHECK Crosswalls map-verifielt, NEEDS FINAL RECHECK
	40400010502 40400010502	LAKE	INC0134_T1006 INC0134_00		INC0152_04 INC0152_04	MAIN BEAVER DAM DITCH MAIN BEAVER DAM DITCH	IMPAIRED BIOTIC COMMUNITIES IMPAIRED BIOTIC COMMUNITIES		47	Crosswalls map-verified, YEEDS FINAL RECHECK Crosswalls map-verified, YEEDS FINAL RECHECK Crosswalls map-verified, YEEDS FINAL RECHECK
	40400010502	LAKE	INC0134_00		INC0152_04 INC0152_T1008	LITTLE CALUMET RIVER		2014 4	47	Crosswalis map-verified; NEEDS FINAL RECHECK Crosswalis map-verified; NEEDS FINAL RECHECK
	40400010502	LAKE	INC0134_00		INC0152_T1008	LITTLE CALUMET RIVER		2014 4	47	Crosswalls map-verified; NECO HIAL RECHECK
GREAT LAKES	40400010502	LAKE	INC0134_00		INC0152_T1009	NILES DITCH		2014 4	47	Crosswalks map-verified; NEEDS FINAL RECHECK
GREAT LAKES	40400010502	LAKE	INC0134_T1068	NILES DITCH	INC0152_T1009	NILES DITCH	DISSOLVED OXYGEN	2014 4	47	Crosswalks map-verified; NEEDS FINAL RECHECK
GREAT LAKES	40400010502	LAKE	INC0134_00		INC0152_T1009	NILES DITCH		2014 4	47	Crosswalks map-verified; NEEDS FINAL RECHECK
GREAT LAKES	40400010502	LAKE	INC0134_00		INC0152_T1009	NILES DITCH		2014 4	47	Crosswalks map-verified; NEEDS FINAL RECHECK
GREAT LAKES	40400010502	LAKE	INC0134_T1068		INC0152_T1009	NILES DITCH	IMPAIRED BIOTIC COMMUNITIES			Crosswalks map-verified, NEEDS FINAL RECHECK
GREAT LAKES GREAT LAKES	40400010502 40400010502	LAKE	INC0134_00		INC0152_T1009	NILES DITCH	IMPAIRED BIOTIC COMMUNITIES			Crosswalls map-verified, NEEDS FINAL RECHECK
	40400010502	LAKE	INC0134_T1068 INC0134_T1068		INC0152_T1009 INC0152_T1009	NILES DITCH NILES DITCH		2014 4		Crosswalls map-verified, YEEDS FINAL RECHECK Crosswalls map-verified, YEEDS FINAL RECHECK Crosswalls map-verified, YEEDS FINAL RECHECK
	40400010502	LAKE	INC0131_00		INC0153_01	TURKEY CREEK		2014 4	47	Crosswalls map-verified; NEEDS FINAL RECHECK
GREAT LAKES	40400010503	LAKE	INC0131_00		INC0153_01	TURKEY CREEK	IMPAIRED BIOTIC COMMUNITIES		47	Crosswalks map-verified; NEEDS FINAL RECHECK
GREAT LAKES	40400010503	LAKE	INC0131_T1003		INC0153_01	TURKEY CREEK		2014 4	47	Crosswalks map-verified; NEEDS FINAL RECHECK
	40400010503	LAKE	INC0131_T1003		INC0153_01	TURKEY CREEK	IMPAIRED BIOTIC COMMUNITIES		47	Crosswalks map-verified; NEEDS FINAL RECHECK
	40400010503	LAKE	INC0131_00		INC0153_T1001	TURKEY CREEK - UNNAMED TRIBUTARY	IMPAIRED BIOTIC COMMUNITIES			Crosswalks map-verified; NEEDS FINAL RECHECK
	40400010503	LAKE	INC0131_00		INC0153_T1001	TURKEY CREEK - UNNAMED TRIBUTARY		2014 4	47	Crosswalls map-verified, NEEDS FINAL RECHECK
	40400010503 40400010503	LAKE	INC0131_00 INC0131_00		INC0153_T1001 INC0153_T1003	TURKEY CREEK - UNNAMED TRIBUTARY TURKEY CREEK - UNNAMED TRIBUTARY		2014 4	47	Crosswalls map-verified, YEEDS FINAL RECHECK Crosswalls map-verified, YEEDS FINAL RECHECK Crosswalls map-verified, YEEDS FINAL RECHECK
	40400010503	LAKE	INC0131_00		INC0153_T1003	TURKEY CREEK - UNNAMED TRIBUTARY		2014 4	+/ 17	Crosswalls map-verified; NEEDS FINAL RECHECK
	40400010503	LAKE	INC0131_00		INC0153_T1003	TURKEY CREEK - UNNAMED TRIBUTARY	IMPAIRED BIOTIC COMMUNITIES		47	Crosswalls map-verified; NEEDS FINAL RECHECK
	40400010503	LAKE	INC0131_00		INC0153_T1004	TURKEY CREEK - UNNAMED TRIBUTARY	IMPAIRED BIOTIC COMMUNITIES		47	Crosswalks map-verified; NEEDS FINAL RECHECK
GREAT LAKES	40400010503	LAKE	INC0131_00	TURKEY CREEK HEADWATER TRIBUTARIES	INC0153_T1005	TURKEY CREEK - UNNAMED TRIBUTARY	IMPAIRED BIOTIC COMMUNITIES	2014 4	47	Crosswalks map-verified; NEEDS FINAL RECHECK
GREAT LAKES	40400010503	LAKE	INC0131_00		INC0153_T1005	TURKEY CREEK - UNNAMED TRIBUTARY		2014 4	47	Crosswalks map-verified; NEEDS FINAL RECHECK
GREAT LAKES	40400010504	LAKE	INC0131_00	TURKEY CREEK HEADWATER TRIBUTARIES	INC0153_T1005	TURKEY CREEK - UNNAMED TRIBUTARY		2014 4	47	Crosswalks map-verified; NEEDS FINAL RECHECK
GREAT LAKES	40400010504	LAKE	INC0135_00	DEER CREEK AND OTHER TRIBUTARIES	INC0154_01	DEEP RIVER	IMPAIRED BIOTIC COMMUNITIES		47	Crosswalls map-verified, NEEDS FINAL RECHECK
GREAT LAKES GREAT LAKES	40400010504 40400010504	LAKE	INC0135_T1069 INC0135_T1069		INC0154_01 INC0154_01	DEEP RIVER DEEP RIVER	E. COLI IMPAIRED BIOTIC COMMUNITIES	2014 4		Crosswalls map-verified, YEEDS FINAL RECHECK Crosswalls map-verified, YEEDS FINAL RECHECK Crosswalls map-verified, YEEDS FINAL RECHECK
GREAT LAKES	40400010504	LAKE	INC0135_11069		INC0154_01	DEEP RIVER		2014 4		Crosswalls map-verified; NEEDS FINAL RECHECK
GREAT LAKES	40400010304	LAKE	INC0135_00	DEER CREEK AND OTHER TRIBUTARIES DEER CREEK AND OTHER TRIBUTARIES	INC0154_01 INC0154_T1001	DEER CREEK		2014 4	47	Crosswalis map-verified; NEEDS FINAL RECHECK
GREAT LAKES	40400010504	LAKE	INC0135_00		INC0154_T1001	DEER CREEK		2014 4	47	Crosswalks map-verified; NEEDS FINAL RECHECK
GREAT LAKES	40400010504	LAKE	INC0135_00	DEER CREEK AND OTHER TRIBUTARIES	INC0154_T1001	DEER CREEK	DISSOLVED OXYGEN	2014 4	47	Crosswalks map-verified; NEEDS FINAL RECHECK
GREAT LAKES	40400010504	LAKE	INC0135_00		INC0154_T1001	DEER CREEK	IMPAIRED BIOTIC COMMUNITIES		47	Crosswalks map-verified; NEEDS FINAL RECHECK
GREAT LAKES	40400010504	LAKE	INC0135_00	DEER CREEK AND OTHER TRIBUTARIES	INC0154_T1003	DEEP RIVER TRIBUTARY MERRILLVILLE		2014 4	47	Crosswalks map-verified; NEEDS FINAL RECHECK
	40400010504 40400010504	LAKE	INC0135_00	DEER CREEK AND OTHER TRIBUTARIES	INC0154_T1003	DEEP RIVER TRIBUTARY MERRILLVILLE DEEP RIVER TRIBUTARY MERRILLVILLE	IMPAIRED BIOTIC COMMUNITIES IMPAIRED BIOTIC COMMUNITIES			Crosswalls map-verifielt, NEEDS FINAL RECHECK Crosswalls map-verifielt, NEEDS FINAL RECHECK Crosswalls map-verifielt, NEEDS FINAL RECHECK
	40400010504 40400010504	LAKE	INC0135_T1094 INC0135_T1094		INC0154_T1003 INC0154_T1003	DEEP RIVER TRIBUTARY MERRILLVILLE DEEP RIVER TRIBUTARY MERRILLVILLE		2014 4		Crosswalls map-verified; NEEDS FINAL RECHECK Crosswalls map-verified; NEEDS FINAL RECHECK Crosswalls map-verified; NEEDS FINAL RECHECK
	40400010504	LAKE	INC0135_T1094 INC0135_T1094		INC0154_T1003	DEEP RIVER TRIBUTARY MERRILLVILLE		2014 4		Crosswalis map-verified; NEEDS FINAL RECHECK Crosswalis map-verified; NEEDS FINAL RECHECK
	40400010504	LAKE	INC0135_11054		INC0154_T1003	DEEP RIVER TRIBUTARY MERRILLVILLE		2014 4	47	Crosswalls map-verifiel; NECO HALA RECHECK
GREAT LAKES	40400010504	LAKE	INC0135_00		INC0154_T1004	DEEP RIVER - UNNAMED TRIBUTARY		2014 4	47	Crosswalks map-verified; NEEDS FINAL RECHECK
	40400010504	LAKE	INC0135_00		INC0154_T1004	DEEP RIVER - UNNAMED TRIBUTARY	IMPAIRED BIOTIC COMMUNITIES		47	Crosswalks map-verified; NEEDS FINAL RECHECK
	40400010504	LAKE	INC0135_00		INC0154_T1005	DEEP RIVER - UNNAMED TRIBUTARY	IMPAIRED BIOTIC COMMUNITIES		47	Crosswalks map-verified; NEEDS FINAL RECHECK
	40400010504	LAKE	INC0135_00	DEER CREEK AND OTHER TRIBUTARIES	INC0154_T1005	DEEP RIVER - UNNAMED TRIBUTARY		2014 4	47	Crosswalls map-verifield, NEEDS FINAL RECHECK Crosswalls map-verifield, NEEDS FINAL RECHECK Crosswalls map-verifield, NEEDS FINAL RECHECK
	40400010505 40400010505	LAKE	INC0132_00 INC0132_00	TURKEY CREEK TRIBUTARIES - MERRILLVILLE TURKEY CREEK TRIBUTARIES - MERRILLVILLE	INC0155_T1002 INC0155_T1002	TURKEY CREEK - UNNAMED TRIBUTARY TURKEY CREEK - UNNAMED TRIBUTARY	IMPAIRED BIOTIC COMMUNITIES E. COLI	2014 4	47	Crosswalls map-verified, NEEDS FINAL RECHECK Crosswalls map-verified, NEEDS FINAL RECHECK Crosswalls map-verified, NEEDS FINAL RECHECK
	40400010505 40400010505	LAKE	INC0132_00	TURKEY CREEK TRIBUTARIES - MERRILLVILLE TURKEY CREEK TRIBUTARIES - MERRILLVILLE	INC0155_T1002	TURKEY CREEK - UNNAMED TRIBUTARY TURKEY CREEK - UNNAMED TRIBUTARY		2014 4	47	Crosswaiks map-verified; NEEDS HINAL RECHELK Crosswalks map-verified; NEEDS HINAL RECHECK
	40400010303	LAKE	INC0132_00	TURKEY CREEK TRIBUTARIES - MERRILLVILLE	INC0155_T1003	TURKEY CREEK - UNNAMED TRIBUTARY	IMPAIRED BIOTIC COMMUNITIES		47	Crosswalis map-verified; NEEDS FINAL RECHECK
	40400010505	LAKE	INC0132_00	TURKEY CREEK TRIBUTARIES - MERRILLVILLE	INC0155_T1003	TURKEY CREEK - UNNAMED TRIBUTARY		2014 4	47	Crosswalks map-verified; NEEDS FINAL RECHECK
GREAT LAKES	40400010505	LAKE	INC0132_00	TURKEY CREEK TRIBUTARIES - MERRILLVILLE	INC0155_T1003	TURKEY CREEK - UNNAMED TRIBUTARY	E. COLI	2014 4		Crosswalks map-verified; NEEDS FINAL RECHECK
	40400010505	LAKE	INC0132_T1004		INC0155_01	TURKEY CREEK		2014 4		Crosswalks map-verified; NEEDS FINAL RECHECK
	40400010505	LAKE	INC0132		INC0155_01	TURKEY CREEK	IMPAIRED BIOTIC COMMUNITIES			Crosswalls map-verified, NEEDS FINAL RECHECK
	40400010505	LAKE	INC0132		INC0155_01	TURKEY CREEK		2014 4	4/	Crosswalls map-verifielt, NEEDS FINAL RECHECK Crosswalls map-verifielt, NEEDS FINAL RECHECK Crosswalls map-verifielt, NEEDS FINAL RECHECK
	40400010505 40400010505	LAKE	INC0132_T1004 INC0132		INC0155_01 INC0155_01	TURKEY CREEK TURKEY CREEK		2014 4	47	Crosswalls map-verified, NEEDS FINAL RECHECK Crosswalls map-verified, NEEDS FINAL RECHECK Crosswalls map-verified, NEEDS FINAL RECHECK
	40400010505	LAKE	INC0132 INC0132_T1004		INC0155_01	TURKEY CREEK	IMPAIRED BIOTIC COMMUNITIES			Crosswalis map-verified; NEEDS FINAL RECHECK Crosswalis map-verified; NEEDS FINAL RECHECK
	40400010505	LAKE	INC0141_00		INC0156_01	DUCK CREEK	IMPAIRED BIOTIC COMMUNITIES			Crosswalls map-verifiel; NECO HALA RECHECK
GREAT LAKES	40400010506	LAKE	INC0141_00		INC0156_01	DUCK CREEK		2014 4		Crosswalks map-verified; NEEDS FINAL RECHECK
GREAT LAKES	40400010506	LAKE	INC0141_00	DUCK CREEK AND TRIBUTARIES	INC0156_01	DUCK CREEK	NUTRIENTS	2014 4	47	Crosswalks map-verified; NEEDS FINAL RECHECK
	40400010506	LAKE	INC0141_00		INC0156_01	DUCK CREEK		2014 4	47	Crosswalks map-verified; NEEDS FINAL RECHECK
	40400010506	LAKE	INC0141_00		INC0156_T1003	DUCK CREEK - UNNAMED TRIBUTARY		2014 4	47	Crosswalls map-verified, NEEDS FINAL RECHECK
	40400010506 40400010507	LAKE	INC0141_00		INC0156_T1003	DUCK CREEK - UNNAMED TRIBUTARY DEEP RIVER	IMPAIRED BIOTIC COMMUNITIES		4/	Crosswalls map-verifielt, NEEDS FINAL RECHECK Crosswalls map-verifielt, NEEDS FINAL RECHECK Crosswalls map-verifielt, NEEDS FINAL RECHECK
	40400010507 40400010507	LAKE	INC0136_P1070 INC0136_00		INC0157_01 INC0157_01	DEEP RIVER DEEP RIVER	IMPAIRED BIOTIC COMMUNITIES E. COLI	2014 4		Crosswalls map-verified, NEEDS FINAL RECHECK Crosswalls map-verified, NEEDS FINAL RECHECK Crosswalls map-verified, NEEDS FINAL RECHECK
	40400010307	LAKE	INC0136_00	DEER CREEK AND OTHER TRIBUTARIES DEER CREEK AND OTHER TRIBUTARIES	INC0157_01	DEEP RIVER	IMPAIRED BIOTIC COMMUNITIES			Crosswalis map-verified; NEEDS FINAL RECHECK
	40400010507	LAKE	INC0136_P1070		INC0157_01	DEEP RIVER		2014 4		Crosswalks map-verified; NEEDS FINAL RECHECK
GREAT LAKES	40400010507	LAKE	INC0136_P1007	LAKE GEORGE	INC0157_P1001	GEORGE, LAKE	DISSOLVED OXYGEN	2014 4		This will need to be revised for 2016 when the correct extent of the artififical path can be determined.
	40400010507	LAKE	INC0136_P1007		INC0157_P1001	GEORGE, LAKE		2014 4		This will need to be revised for 2016 when the correct extent of the artififical path can be determined.
	40400010507	LAKE	INC0136_P1007		INC0157_P1001	GEORGE, LAKE	IMPAIRED BIOTIC COMMUNITIES			This will need to be revised for 2016 when the correct extent of the artififical path can be determined.
	40400010507	LAKE	INC0136_00		INC0157_T1002	SPROUT DITCH		2014 4		Crosswalls map-verified, NEEDS FINAL RECHECK
	40400010507 40400010508	LAKE	INC0136_00 INC0142_T1008		INC0157_T1002 INC0158_01	SPROUT DITCH DEEP RIVER	IMPAIRED BIOTIC COMMUNITIES IMPAIRED BIOTIC COMMUNITIES		47	Crosswalls map-verified, NEEDS FINAL RECHECK Crosswalls map-verified, NEEDS FINAL RECHECK Crosswalls map-verified, NEEDS FINAL RECHECK
	40400010508	LAKE	INC0142_11008		INC0158_01 INC0158_T1002	DEEP RIVER - UNNAMED TRIBUTARY		2014 4	47	Crosswaiks map-verified; NEEDS HINAL RECHELK Crosswalks map-verified; NEEDS HINAL RECHECK
	40400010508	LAKE	INC0142_00		INC0158_T1002	DEEP RIVER - UNNAMED TRIBUTARY	IMPAIRED BIOTIC COMMUNITIES			Crosswalis map-verified; NEEDS FINAL RECHECK

BASIN	Hydrologic Unit Code			Assessment Unit Name (Approved TMDL)	Assessment Unit ID (Updated)	Assessment Unit Name (Updated)			IDLKey INTERNAL NOTES HUC
GREAT LAKES	40400010508	LAKE	INC0142_T1009	LITTLE CALUMET RIVER	INC0158_T1005	LITTLE CALUMET RIVER	IMPAIRED BIOTIC COMMUNITIES		
GREAT LAKES	40400010509	LAKE	INC0143_02	BURNS DITCH (OSRW)	INC0159_01	LITTLE CALUMET RIVER		2014 47	dostrono map remed, necos mine necical
GREAT LAKES GREAT LAKES	40400010509 40400010509	LAKE	INC0143_03 INC0143_01	BURNS DITCH BURNS DITCH	INC0159_01 INC0159_01		E. COLI IMPAIRED BIOTIC COMMUNITIES	2014 47 2014 47	
GREAT LAKES	40400010509	LAKE	INC0143_01	BURNS DITCH	INC0159_01			2014 47	Crosswains map-premier, needs fines accrets. Crosswains map-premier, needs fines accrets.
GREAT LAKES	40400010509	LAKE	INC0143_01	BURNS DITCH	INC0159_01			2014 47	Crosswalks map-verified, NEEDS FINAL RECHECK
GREAT LAKES	40400010509	LAKE	INC0143_02	BURNS DITCH (OSRW)	INC0159_01	LITTLE CALUMET RIVER	IMPAIRED BIOTIC COMMUNITIES		Crosswalks map-verified; NEEDS FINAL RECHECK
GREAT LAKES	40400010509	LAKE	INC0143_02	BURNS DITCH (OSRW)	INC0159_01			2014 47	Crosswalks map-verified; NEEDS FINAL RECHECK
GREAT LAKES	40400010509	LAKE	INC0143_03	BURNS DITCH	INC0159_01	LITTLE CALUMET RIVER	IMPAIRED BIOTIC COMMUNITIES		Crosswalks map-verified; NEEDS FINAL RECHECK
GREAT LAKES	40400010509	LAKE	INC0143_T1001	BURNS DITCH - UNNAMED TRIBUTARY	INC0159_01	LITTLE CALUMET RIVER		2014 47	Crosswalks map-verified, NEEDS FINAL RECHECK Crosswalks map-verified, NEEDS FINAL RECHECK
GREAT LAKES GREAT LAKES	40400010509 40400010509	LAKE	INC0143_03 INC0143_T1001	BURNS DITCH BURNS DITCH - UNNAMED TRIBUTARY	INC0159_01 INC0159_01	LITTLE CALUMET RIVER LITTLE CALUMET RIVER	DISSOLVED OXYGEN IMPAIRED BIOTIC COMMUNITIES	2014 47	Crosswalks map-verified, NEEDS FINAL RECHECK Crosswalks map-verified, NEEDS FINAL RECHECK
GREAT LAKES	40400010509	LAKE	INC0143_T1001	BURNS DITCH - UNNAMED TRIBUTARY	INC0159_01			2014 47	Crosswand map remied, NEDS FINAL RECHECK Crosswand map remied, NEDS FINAL RECHECK
GREAT LAKES	40400010509	PORTER	INC0164_T1108	PORTAGE BURNS WATERWAY	INC0159_02			2014 47	
GREAT LAKES	40400010509	PORTER	INC0164_T1108	PORTAGE BURNS WATERWAY	INC0159_02	LITTLE CALUMET RIVER	IMPAIRED BIOTIC COMMUNITIES :	2014 47	Listed in both Cat 4A and Cat 4C.
GREAT LAKES	40400010509	PORTER	INC0143_00	WILLOW CREEK BASIN	INC0159_T1001			2014 47	Costinio map Termes, record
GREAT LAKES	40400010509	PORTER	INC0143_00	WILLOW CREEK BASIN	INC0159_T1001	WILLOW CREEK	IMPAIRED BIOTIC COMMUNITIES		Crosswalks map-verified; NEEDS FINAL RECHECK
GREAT MIAMI RIVER GREAT MIAMI RIVER	50800030502	FRANKLIN	ING0352_01	SALT CREEK	ING0352_01	SALT CREEK		2016 48	
GREAT MIAMI RIVER	50800030603 50800030604	FRANKLIN FRANKLIN	ING0363_T1008 ING0364_01	JIM RUN PIPE CREEK	ING0363_T1008 ING0364_01	JIM RUN PIPE CREEK		2016 48 2016 48	
GREAT MIAMI RIVER	50800030604	FRANKLIN	ING0364_T1003	WALNUT FORK	ING0364_T1003	WALNUT FORK		2016 48	
GREAT MIAMI RIVER	50800030605	FRANKLIN	ING0365_02	WHITEWATER CANAL	ING0365_02	WHITEWATER CANAL		2016 48	
GREAT MIAMI RIVER	50800030802	FRANKLIN	ING0382_01	BLUE CREEK	ING0382_01	BLUE CREEK		2016 48	
GREAT MIAMI RIVER	50800030802	FRANKLIN	ING0382_02	WOLF CREEK	ING0382_02	WOLF CREEK		2016 48	
GREAT MIAMI RIVER	50800030803	FRANKLIN	ING0383_02	BIG CEDAR CREEK	ING0383_02	BIG CEDAR CREEK		2016 48	
GREAT MIAMI RIVER GREAT MIAMI RIVER	50800030803 50800030803	FRANKLIN FRANKLIN	ING0383_T1003	SLEEPY HOLLOW	ING0383_T1003	SLEEPY HOLLOW		2016 48	
GREAT MIAMI RIVER	50800030803	FRANKLIN	ING0383_T1004 ING0383_T1005	BIG CEDAR CREEK-UNNAMED TRIBUTARY POSSUM HOLLOW	ING0383_T1004 ING0383_T1005	BIG CEDAR CREEK-UNNAMED TRIBUTARY POSSUM HOLLOW		2016 48 2016 48	
GREAT MIAMI RIVER	50800030804	FRANKLIN	ING0384_01	WHITEWATER RIVER	ING0384_01	WHITEWATER RIVER		2016 48	
GREAT MIAMI RIVER	50800030804	FRANKLIN	ING0384_T1003	RICHLAND CREEK	ING0384_T1003	RICHLAND CREEK		2016 48	
GREAT MIAMI RIVER	50800030806	DEARBORN	ING0386_01	WHITEWATER RIVER	ING0386_01	WHITEWATER RIVER	E. COLI	2016 48	
GREAT MIAMI RIVER	50800030806	FRANKLIN	ING0386_02	JOHNSON FORK	ING0386_02	JOHNSON FORK		2016 48	
GREAT MIAMI RIVER	50800030806	DEARBORN	ING0386_T1001	LOGAN CREEK	ING0386_T1001	LOGAN CREEK		2016 48	
GREAT MIAMI RIVER GREAT MIAMI RIVER	50800030806 50800030806	FRANKLIN	ING0386_T1006 ING0386_T1007	CRANES RUN JOHNSON FORK - UNNAMED TRIBUTARY	ING0386_T1006 ING0386_T1007	JOHNSON FORK - UNNAMED TRIBUTARY		2016 48	
GREAT MIAMI RIVER	50800030806	DEARBORN	ING0386_11007 ING0386_T1008	JOHNSON FORK - UNNAMED TRIBUTARY	ING0386_T1007	JOHNSON FORK - UNNAMED TRIBUTARY		2016 48 2016 48	
GREAT MIAMI RIVER	50800030808	FRANKLIN	ING0388_01	SOURS RUN	ING0388_01	SOURS RUN		2016 48	
GREAT MIAMI RIVER	50800030808	FRANKLIN	ING0388_T1005	SOURS RUN - UNNAMED TRIBUTARY	ING0388_T1005	SOURS RUN - UNNAMED TRIBUTARY		2016 48	
GREAT MIAMI RIVER	50800030808	FRANKLIN	ING0388_T1007	SATER RUN	ING0388_T1007	SATER RUN		2016 48	
GREAT MIAMI RIVER	50800030501	DECATUR	ING0351_01	SALT CREEK	ING0351_01	SALT CREEK		2016 48	
GREAT MIAMI RIVER	50800030501	DECATUR	ING0351_T1001	SALT CREEK - UNNAMED TRIBUTARY	ING0351_T1001			2016 48	
GREAT MIAMI RIVER GREAT MIAMI RIVER	50800030501 50800030501	DECATUR DECATUR	ING0351_T1002 ING0351_T1003	SALT CREEK - UNNAMED TRIBUTARY SALT CREEK - UNNAMED TRIBUTARY	ING0351_T1002 ING0351_T1003			2016 48 2016 48	
GREAT MIAMI RIVER	50800030502	DECATUR	ING0352_T1003	SALT CREEK - UNNAMED TRIBUTARY	ING0352_T1001			2016 48	
GREAT MIAMI RIVER	50800030502	DECATUR	ING0352_T1002	SALT CREEK - UNNAMED TRIBUTARY	ING0352_T1002			2016 48	
GREAT MIAMI RIVER	50800030502	DECATUR	ING0352_T1003	RIGHTHAND FORK SALT CREEK	ING0352_T1003	RIGHTHAND FORK SALT CREEK		2016 48	
GREAT MIAMI RIVER	50800030502	DECATUR	ING0352_T1004	RIGHTHAND FORK SALT CREEK - UNNAMED TRIBUTARY	ING0352_T1004	RIGHTHAND FORK SALT CREEK - UNNAMED TRIBUTARY		2016 48	
GREAT MIAMI RIVER	50800030502	DECATUR	ING0352_T1005	RIGHTAND FORK SALT CREEK - UNNAMED TRIBUTARY	ING0352_T1005	RIGHTAND FORK SALT CREEK - UNNAMED TRIBUTARY		2016 48	
GREAT MIAMI RIVER GREAT MIAMI RIVER	50800030502 50800030502	FRANKLIN FRANKLIN	ING0352_T1006 ING0352_T1006	RIGHTHAND FORK SALT CREEK RIGHTHAND FORK SALT CREEK	ING0352_T1006 ING0352_T1006	RIGHTHAND FORK SALT CREEK RIGHTHAND FORK SALT CREEK	E. COLI IMPAIRED BIOTIC COMMUNITIES	2016 48	
GREAT MIAMI RIVER	50800030502	FRANKLIN	ING0352_T1006	RIGHTHAND FORK SALT CREEK	ING0352_T1006			2016 48	
GREAT MIAMI RIVER		RUSH	ING0353_01	BULL FORK	ING0353_01	BULL FORK		2016 48	
GREAT MIAMI RIVER	50800030503	FRANKLIN	ING0353_02	BULL FORK	ING0353_02	BULL FORK	E. COLI	2016 48	
GREAT MIAMI RIVER	50800030503		ING0353_T1001	BULL FORK - UNNAMED TRIBUTARY	ING0353_T1001			2016 48	
GREAT MIAMI RIVER		RUSH	ING0353_T1002	BULL FORK - UNNAMED TRIBUTARY	ING0353_T1002			2016 48	
GREAT MIAMI RIVER GREAT MIAMI RIVER	50800030503	DECATUR	ING0353_T1003	BULL FORK - UNNAMED TRIBUTARY	ING0353_T1003			2016 48	
GREAT MIAMI RIVER	50800030503 50800030503		ING0353_T1004 ING0353_T1005	BULL FORK - UNNAMED TRIBUTARY BULL FORK - UNNAMED TRIBUTARY	ING0353_T1004 ING0353_T1005			2016 48 2016 48	
GREAT MIAMI RIVER	50800030503	FRANKLIN	ING0353_T1007	BULL FORK - UNNAMED TRIBUTARY	ING0353_T1007		E. COLI	2016 48	
GREAT MIAMI RIVER	50800030504	FRANKLIN	ING0354_02	LITTLE SALT CREEK	ING0354_02		E. COLI	2016 48	
GREAT MIAMI RIVER	50800030504	FRANKLIN	ING0354_T1002	LITTLE SALT CREEK, SOUTH FORK	ING0354_T1002		E. COLI	2016 48	
GREAT MIAMI RIVER	50800030504	FRANKLIN	ING0354_T1003	LITTLE SALT CREEK, SOUTH FORK	ING0354_T1003	LITTLE SALT CREEK, SOUTH FORK		2016 48	
GREAT MIAMI RIVER GREAT MIAMI RIVER	50800030504 50800030505	FRANKLIN FRANKLIN	ING0354_T1004	LITTLE SALT CREEK, SOUTH FORK - UNNAMED TRIBUTARY SALT CREEK	ING0354_T1004	LITTLE SALT CREEK, SOUTH FORK - UNNAMED TRIBUTARY SALT CREEK		2016 48	
GREAT MIAMI RIVER	50800030505	FRANKLIN	ING0355_01 ING0355_T1001	HARVEY BRANCH	ING0355_01 ING0355_T1001			2016 48 2016 48	
GREAT MIAMI RIVER	50800030505	FRANKLIN	ING0355_T1001	HARVEY BRANCH	ING0355_T1002			2016 48	
GREAT MIAMI RIVER	50800030505	FRANKLIN	ING0355_T1003	HARVEY BRANCH - UNNAMED TRIBUTARY	ING0355_T1003			2016 48	
GREAT MIAMI RIVER	50800030505	FRANKLIN	ING0355_T1004	BACHELORS RUN	ING0355_T1004	BACHELORS RUN	E. COLI	2016 48	
GREAT MIAMI RIVER	50800030601	DEARBORN	ING0361_02	PIPE CREEK	ING0361_02			2016 48	
GREAT MIAMI RIVER	50800030601	RIPLEY	ING0361_T1003	PIPE CREEK - UNNAMED TRIBUTARY	ING0361_T1003			2016 48	
GREAT MIAMI RIVER GREAT MIAMI RIVER	50800030601 50800030601	RIPLEY	ING0361_T1004 ING0361_T1005	PIPE CREEK - UNNAMED TRIBUTARY PIPE CREEK - UNNAMED TRIBUTARY	ING0361_T1004 ING0361_T1005	PIPE CREEK - UNNAMED TRIBUTARY PIPE CREEK - UNNAMED TRIBUTARY		2016 48 2016 48	
GREAT MIAMI RIVER		RIPLEY	ING0361_T1005	PIPE CREEK - UNNAMED TRIBUTARY PIPE CREEK - UNNAMED TRIBUTARY	ING0361_T1005			2016 48	
GREAT MIAMI RIVER		RIPLEY	ING0361_T1006A	PIPE CREEK - UNNAMED TRIBUTARY	ING0361_T1006A	PIPE CREEK - UNNAMED TRIBUTARY		2016 48	
GREAT MIAMI RIVER		RIPLEY	ING0361_T1007	PIPE CREEK - UNNAMED TRIBUTARY	ING0361_T1007	PIPE CREEK - UNNAMED TRIBUTARY	E. COLI	2016 48	
GREAT MIAMI RIVER	50800030601	RIPLEY	ING0361_T1008	PIPE CREEK - UNNAMED TRIBUTARY	ING0361_T1008		E. COLI	2016 48	
GREAT MIAMI RIVER	50800030601	FRANKLIN	ING0361_T1009	PIPE CREEK - UNNAMED TRIBUTARY	ING0361_T1009			2016 48	
GREAT MIAMI RIVER GREAT MIAMI RIVER	50800030602 50800030602	FRANKLIN FRANKLIN	ING0362_02A ING0362_T1002	CLEAR CREEK - UNNAMED TRIBUTARY CLEAR CREEK - UNNAMED TRIBUTARY	ING0362_02A			2016 48	
GREAT MIAMI RIVER	50800030602	RIPLEY	ING0362_T1002 ING0362_T1003	CLEAR CREEK - UNNAMED TRIBUTARY CLEAR CREEK - UNNAMED TRIBUTARY	ING0362_T1002 ING0362_T1003	CELTAT CHEEK OTHERWISE TRADOTTAL		2016 48 2016 48	
GREAT MIAMI RIVER	50800030602	FRANKLIN	ING0362_T1003	CLEAR CREEK - UNNAMED TRIBUTARY CLEAR CREEK - UNNAMED TRIBUTARY	ING0362_T1003			2016 48	
GREAT MIAMI RIVER	50800030603	FAYETTE	ING0363_01	DUCK CREEK	ING0363_01			2016 48	
GREAT MIAMI RIVER	50800030603	FRANKLIN	ING0363_02	DUCK CREEK	ING0363_02	DUCK CREEK	E. COLI	2016 48	
GREAT MIAMI RIVER	50800030603	FAYETTE	ING0363_T1001	DUCK CREEK - UNNAMED TRIBUTARY	ING0363_T1001			2016 48	
GREAT MIAMI RIVER	50800030603	FRANKLIN	ING0363_T1002	DUCK CREEK - UNNAMED TRIBUTARY	ING0363_T1002			2016 48	
GREAT MIAMI RIVER GREAT MIAMI RIVER	50800030603 50800030603	FRANKLIN FRANKLIN	ING0363_T1003	DUCK CREEK - UNNAMED TRIBUTARY DUCK CREEK - UNNAMED TRIBUTARY	ING0363_T1003			2016 48	
GREAT MIAMI RIVER	50800030603	FRANKLIN	ING0363_T1004 ING0363_T1005	DUCK CREEK - UNNAMED TRIBUTARY DUCK CREEK - UNNAMED TRIBUTARY	ING0363_T1004 ING0363_T1005			2016 48 2016 48	
GREAT MIAMI RIVER	50800030603	FRANKLIN	ING0363_T1005	DUCK CREEK - UNNAMED TRIBUTARY	ING0363_T1005			2016 48	
GREAT MIAMI RIVER	50800030603	FRANKLIN	ING0363_T1007	DUCK CREEK - UNNAMED TRIBUTARY	ING0363_T1007	DUCK CREEK - UNNAMED TRIBUTARY		2016 48	
GREAT MIAMI RIVER	50800030603	FRANKLIN	ING0363_T1009	DUCK CREEK - UNNAMED TRIBUTARY	ING0363_T1009		E. COLI	2016 48	
GREAT MIAMI RIVER	50800030603	FRANKLIN	ING0363_T1010	LITTLE DUCK CREEK	ING0363_T1010			2016 48	
GREAT MIAMI RIVER	50800030604 50800030604	FRANKLIN	ING0364_02	PIPE CREEK	ING0364_02			2016 48	
		FRANKLIN FRANKLIN	ING0364_T1001 ING0364_T1002	PIPE CREEK - UNNAMED TRIBUTARY RUSSELL BRANCH	ING0364_T1001 ING0364_T1002			2016 48	
GREAT MIAMI RIVER		FRANKLIN		WHITEWATER RIVER	ING0364_11002 ING0365_01			2016 48 2016 48	
GREAT MIAMI RIVER GREAT MIAMI RIVER	50800030604							1-010 *O	
GREAT MIAMI RIVER		FRANKLIN FRANKLIN	ING0365_01 ING0365_T1003	MCCARTY'S RUN	ING0365_T1003	MCCARTY'S RUN	E. COLI	2016 48	
GREAT MIAMI RIVER GREAT MIAMI RIVER GREAT MIAMI RIVER	50800030604 50800030605	FRANKLIN							
GREAT MIAMI RIVER GREAT MIAMI RIVER GREAT MIAMI RIVER GREAT MIAMI RIVER GREAT MIAMI RIVER GREAT MIAMI RIVER GREAT MIAMI RIVER	50800030604 50800030605 50800030605 50800030801 50800030803	FRANKLIN FRANKLIN DEARBORN FRANKLIN	ING0365_T1003 ING0381_01 ING0383_01	MCCARTY'S RUN BLUE CREEK BIG CEDAR CREEK	ING0365_T1003 ING0381_01 ING0383_01	BLUE CREEK BIG CEDAR CREEK	E. COLI	2016 48 2016 48 2016 48	
GREAT MIAMI RIVER GREAT MIAMI RIVER GREAT MIAMI RIVER GREAT MIAMI RIVER GREAT MIAMI RIVER GREAT MIAMI RIVER GREAT MIAMI RIVER GREAT MIAMI RIVER	50800030604 50800030605 50800030605 50800030801 50800030803 50800030204	FRANKLIN FRANKLIN DEARBORN FRANKLIN FRANKLIN	ING0365_T1003 ING0381_01 ING0383_01 ING0384_T1001	MCCARTY'S RUN BLUE CREEK BIG CEDAR CREEK LITTLE CEDAR CREEK	ING0365_T1003 ING0381_01 ING0383_01 ING0384_T1001	BLUE CREEK BIG CEDAR CREEK LITTLE CEDAR CREEK	E. COLI E. COLI	2016 48 2016 48 2016 48 2016 48	
GREAT MIAMI RIVER GREAT MIAMI RIVER GREAT MIAMI RIVER GREAT MIAMI RIVER GREAT MIAMI RIVER GREAT MIAMI RIVER GREAT MIAMI RIVER GREAT MIAMI RIVER GREAT MIAMI RIVER	50800030604 50800030605 50800030605 50800030801 50800030803 50800030204 50800030806	FRANKLIN FRANKLIN DEARBORN FRANKLIN FRANKLIN DEARBORN	ING0365_T1003 ING0381_01 ING0383_01 ING0384_T1001 ING0384_T1002	MCCARTY'S RUN BLUE CREEK BIG CEDAR CREEK LITTIE CEDAR CREEK LICAGAN CREEK - UNNAMED TRIBUTARY	ING0365_T1003 ING0381_01 ING0383_01 ING0384_T1001 ING0386_T1002	BLUE CREEK BIG CEDAR CREEK LUTTLE CEDAR CREEK LOGAN CREEK - UNNAMED TRIBUTARY	E. COLI E. COLI E. COLI	2016 48 2016 48 2016 48 2016 48 2016 48	
GREAT MIAMI RIVER GREAT MIAMI RIVER GREAT MIAMI RIVER GREAT MIAMI RIVER GREAT MIAMI RIVER GREAT MIAMI RIVER GREAT MIAMI RIVER	50800030604 50800030605 50800030605 50800030801 50800030803 50800030204	FRANKLIN FRANKLIN DEARBORN FRANKLIN FRANKLIN	ING0365_T1003 ING0381_01 ING0383_01 ING0384_T1001	MCCARTY'S RUN BLUE CREEK BIG CEDAR CREEK LITTLE CEDAR CREEK	ING0365_T1003 ING0381_01 ING0383_01 ING0384_T1001	BLUE CREEK BIG CEDAR CREEK LITTLE CEDAR CREEK LOGAN CREEK - UNNAMED TRIBUTARY CRANES RUN - UNNAMED TRIBUTARY	E. COU E. COU E. COU E. COU E. COU	2016 48 2016 48 2016 48 2016 48	

BASIN	HYDROLOGIC UNIT CODE	COUNTY	ASSESSMENT UNIT ID	ASSESSMENT UNIT NAME	CAUSE OF IMPAIRMENT
GREAT MIAMI RIVER	50800030503	FRANKLIN	ING0353_02	BULL FORK	DISSOLVED OXYGEN
GREAT MIAMI RIVER	50800030802	FRANKLIN	ING0382_02	WOLF CREEK	DISSOLVED OXYGEN
GREAT MIAMI RIVER	50800030804	FRANKLIN	ING0384_01	WHITEWATER RIVER	DISSOLVED OXYGEN
GREAT MIAMI RIVER	50800030806	FRANKLIN	ING0386_02	JOHNSON FORK	DISSOLVED OXYGEN
PATOKA RIVER	51202090102	ORANGE	INP0912_T1001	HOGS DEFEAT CREEK	E. COLI
PATOKA RIVER	51202090202	DUBOIS	INP0922_T1003	FLAT CREEK	E. COLI
PATOKA RIVER	51202090502	PIKE	INP0952_T1005	FLAT CREEK - UNNAMED TRIBUTARY	E. COLI
PATOKA RIVER	51202090701	PIKE	INP0971_01	PATOKA RIVER, SOUTH FORK	PH
PATOKA RIVER	51202090701	PIKE	INP0971_01	PATOKA RIVER, SOUTH FORK	DISSOLVED OXYGEN
PATOKA RIVER	51202090806	GIBSON	INP0986_03	PATOKA RIVER	E. COLI
PATOKA RIVER	51202090807	GIBSON	INP0987_01	PATOKA RIVER	E. COLI
PATOKA RIVER	51202090807	GIBSON	INP0987_02	PATOKA RIVER	E. COLI
WHITE RIVER, EAST FORK	51202040106	HENRY	INW0416_01	BIG BLUE RIVER	NUTRIENTS
WHITE RIVER, EAST FORK	51202040604	JOHNSON	INW0464_T1008	AMITY DITCH	E. COLI
WHITE RIVER, EAST FORK	51202050202	RUSH	INW0522_01	LITTLE FLATROCK RIVER	E. COLI
WHITE RIVER, EAST FORK	51202060105	DECATUR	INW0615_02	CLIFTY CREEK, FALL FORK	IMPAIRED BIOTIC COMMUNITIES
WHITE RIVER, EAST FORK	51202060310	BARTHOLOMEW	INW063A_02	SAND CREEK	DISSOLVED OXYGEN
WHITE RIVER, EAST FORK	51202070606	SCOTT	INW0766_01	MUSCATATUCK RIVER	E. COLI
WHITE RIVER, EAST FORK	51202070701	JENNINGS	INW0771_01	VERNON FORK MUSCATATUCK RIVER	PH
WHITE RIVER, EAST FORK	51202070701	JENNINGS	INW0771_01	VERNON FORK MUSCATATUCK RIVER	DISSOLVED OXYGEN
WHITE RIVER, EAST FORK	51202070701	JENNINGS	INW0771_01	VERNON FORK MUSCATATUCK RIVER	NUTRIENTS
WHITE RIVER, EAST FORK	51202070701	JENNINGS	INW0771_01	VERNON FORK MUSCATATUCK RIVER	IMPAIRED BIOTIC COMMUNITIES
WHITE RIVER, EAST FORK	51202070902	WASHINGTON	INW0792_01	MUSCATATUCK RIVER	DISSOLVED OXYGEN

BASIN	HYDROLOGIC UNIT CODE	COUNTY	ASSESSMENT UNIT ID	ASSESSMENT UNIT NAME	CAUSE OF IMPAIRMENT
LOWER WABASH RIVER	51201111505	SULLIVAN	INB11F5_T1003	SULPHUR CREEK	NICKEL (DISSOLVED)
LOWER WABASH RIVER	51201111505	SULLIVAN	INB11F5_T1003	SULPHUR CREEK	COPPER (DISSOLVED)
LOWER WABASH RIVER	51201111505	SULLIVAN	INB11F5_T1003	SULPHUR CREEK	ZINC (DISSOLVED)
LOWER WABASH RIVER	51201111505	SULLIVAN	INB11F5_T1005	SULPHUR CREEK	CADMIUM (DISSOLVED)
LOWER WABASH RIVER	51201111505	SULLIVAN	INB11F5_T1005	SULPHUR CREEK	ZINC (DISSOLVED)
GREAT MIAMI RIVER	50800030502	FRANKLIN	ING0352_01	SALT CREEK	IMPAIRED BIOTIC COMMUNITIES
GREAT MIAMI RIVER	50800030502	FRANKLIN	ING0352_01	SALT CREEK	NUTRIENTS
GREAT MIAMI RIVER	50800030502	DECATUR	ING0352_T1003	RIGHTHAND FORK SALT CREEK	IMPAIRED BIOTIC COMMUNITIES
GREAT MIAMI RIVER	50800030505	FRANKLIN	ING0355_T1002	HARVEY BRANCH	IMPAIRED BIOTIC COMMUNITIES
GREAT MIAMI RIVER	50800030601	RIPLEY	ING0361_02	PIPE CREEK	DISSOLVED OXYGEN
GREAT MIAMI RIVER	50800030601	RIPLEY	ING0361_T1005	PIPE CREEK - UNNAMED TRIBUTARY	DISSOLVED OXYGEN
GREAT MIAMI RIVER	50800030602	FRANKLIN	ING0362_01	WHITEWATER CANAL	E. COLI
GREAT MIAMI RIVER	50800030602	FRANKLIN	ING0362_01	WHITEWATER CANAL	IMPAIRED BIOTIC COMMUNITIES
GREAT MIAMI RIVER	50800030605	FRANKLIN	ING0365_02	WHITEWATER CANAL	IMPAIRED BIOTIC COMMUNITIES
GREAT MIAMI RIVER	50800030605	FRANKLIN	ING0365_T1003	MCCARTY'S RUN	IMPAIRED BIOTIC COMMUNITIES
GREAT MIAMI RIVER	50800030801	DEARBORN	ING0381_01	BLUE CREEK	IMPAIRED BIOTIC COMMUNITIES
GREAT MIAMI RIVER	50800030801	DEARBORN	ING0381_01	BLUE CREEK	DISSOLVED OXYGEN
GREAT MIAMI RIVER	50800030802	FRANKLIN	ING0382_01	BLUE CREEK	IMPAIRED BIOTIC COMMUNITIES
GREAT MIAMI RIVER	50800030806	DEARBORN	ING0386_T1001	LOGAN CREEK	DISSOLVED OXYGEN
GREAT MIAMI RIVER	50800030806	FRANKLIN	ING0386_T1006A	CRANES RUN - UNNAMED TRIBUTARY	DISSOLVED OXYGEN
GREAT MIAMI RIVER	50800030807	FRANKLIN	ING0387_02	DRY FORK, WHITEWATER RIVER	IMPAIRED BIOTIC COMMUNITIES
UPPER ILLINOIS RIVER	71200011308	LAKE	INK01D8_T1008	WEST CREEK - UNNAMED TRIBUTARY	IMPAIRED BIOTIC COMMUNITIES
OHIO RIVER TRIBUTARIES	51401040805	CRAWFORD	INN0485_10	BLUE RIVER	IMPAIRED BIOTIC COMMUNITIES
OHIO RIVER TRIBUTARIES	51401040905	HARRISON	INN0495_01	BLUE RIVER	IMPAIRED BIOTIC COMMUNITIES
OHIO RIVER TRIBUTARIES	51401040905	HARRISON	INN0495_03	BLUE RIVER	IMPAIRED BIOTIC COMMUNITIES
PATOKA RIVER	51202090101	ORANGE	INP0911_01	PATOKA RIVER	E. COLI
PATOKA RIVER	51202090201	DUBOIS	INP0921_T1004	GRASSY FORK	E. COLI
PATOKA RIVER	51202090201	DUBOIS	INP0921_T1004	GRASSY FORK	NUTRIENTS
PATOKA RIVER	51202090201	DUBOIS	INP0921_T1004	GRASSY FORK	DISSOLVED OXYGEN
PATOKA RIVER	51202090202	DUBOIS	INP0922_T1001	FLAT CREEK	E. COLI
PATOKA RIVER	51202090302	DUBOIS	INP0932_01	BRUNER CREEK	E. COLI
PATOKA RIVER	51202090302	DUBOIS	INP0932_02	BRUNER CREEK	E. COLI
PATOKA RIVER	51202090302	DUBOIS	INP0932_T1001	SHORT CREEK	E. COLI
PATOKA RIVER	51202090303	DUBOIS	INP0933_T1001	INDIAN CREEK	E. COLI
PATOKA RIVER	51202090403	DUBOIS	INP0943_T1006	TEDER CREEK	E. COLI
PATOKA RIVER	51202090404	DUBOIS	INP0944_T1004	BUFFALO STREAM	E. COLI
PATOKA RIVER	51202090405	DUBOIS	INP0945_01	ELL CREEK	E. COLI
PATOKA RIVER	51202090404	DUBOIS	INP0945_01A	ELL CREEK - UNNAMED TRIBUTARY	E. COLI
PATOKA RIVER	51202090404	DUBOIS	INP0945_01B	ELL CREEK - UNNAMED TRIBUTARY	E. COLI
PATOKA RIVER	51202090406	DUBOIS	INP0946_T1003	ALTAR CREEK	E. COLI

BASIN	HYDROLOGIC UNIT CODE	COUNTY	ASSESSMENT UNIT ID	ASSESSMENT UNIT NAME	CAUSE OF IMPAIRMENT
PATOKA RIVER	51202090702	PIKE	INP0972_T1004	HONEY CREEK	IMPAIRED BIOTIC COMMUNITIES
PATOKA RIVER	51202090703	GIBSON	INP0973_01	PATOKA RIVER, SOUTH FORK	E. COLI
PATOKA RIVER	51202090703	PIKE	INP0973_T1005	TURKEY CREEK	IMPAIRED BIOTIC COMMUNITIES
OHIO RIVER TRIBUTARIES	50902030304	DEARBORN	INV0334_03	TANNERS CREEK	IMPAIRED BIOTIC COMMUNITIES
OHIO RIVER TRIBUTARIES	50902030402	DEARBORN	INV0342_01	SOUTH HOGAN CREEK	IMPAIRED BIOTIC COMMUNITIES
OHIO RIVER TRIBUTARIES	50902030403	DEARBORN	INV0343_01	SOUTH HOGAN CREEK	IMPAIRED BIOTIC COMMUNITIES
WHITE RIVER, WEST FORK	51202040201	RUSH	INW0421_01	LITTLE BLUE RIVER	DISSOLVED OXYGEN
WHITE RIVER, WEST FORK	51202040203	RUSH	INW0423_01	LITTLE BLUE RIVER	IMPAIRED BIOTIC COMMUNITIES
WHITE RIVER, WEST FORK	51202040203	RUSH	INW0423_01	LITTLE BLUE RIVER	DISSOLVED OXYGEN
WHITE RIVER, WEST FORK	51202040303	SHELBY	INW0433_01	BRANDYWINE CREEK	E. COLI
WHITE RIVER, WEST FORK	51202040401	HENRY	INW0441_01	SUGAR CREEK	E. COLI
WHITE RIVER, WEST FORK	51202040401	HENRY	INW0441_T1001	HENDRICKS BROOK	E. COLI
WHITE RIVER, WEST FORK	51202040401	HENRY	INW0441_T1002	GRAIN CREEK	E. COLI
WHITE RIVER, WEST FORK	51202040401	HENRY	INW0441_T1003	PEE DEE DITCH	E. COLI
WHITE RIVER, WEST FORK	51202040402	HANCOCK	INW0442_01	SUGAR CREEK	IMPAIRED BIOTIC COMMUNITIES
WHITE RIVER, WEST FORK	51202040504	MARION	INW0454_T1002	DOE CREEK	E. COLI
WHITE RIVER, WEST FORK	51202040701	SHELBY	INW0471_01	SNAIL CREEK	E. COLI
WHITE RIVER, WEST FORK	51202040701	JOHNSON	INW0471_T1001	SNODGRASS DITCH	E. COLI
WHITE RIVER, WEST FORK	51202040701	SHELBY	INW0471_T1002	SEXTON DITCH	DISSOLVED OXYGEN
WHITE RIVER, WEST FORK	51202040701	SHELBY	INW0471_T1002	SEXTON DITCH	E. COLI
WHITE RIVER, WEST FORK	51202060105	BARTHOLOMEW	INW0615_02	CLIFTY CREEK, FALL FORK	E. COLI
WHITE RIVER, WEST FORK	51202060105	BARTHOLOMEW	INW0615_03	CLIFTY CREEK, FALL FORK	E. COLI
WHITE RIVER, WEST FORK	51202060105	DECATUR	INW0615_T1002	CLIFTY CREEK, FALL FORK - UNNAMED TRIBUTARY	E. COLI
WHITE RIVER, WEST FORK	51202060105	DECATUR	INW0615_T1003	CLIFTY CREEK, FALL FORK - UNNAMED TRIBUTARY	E. COLI
WHITE RIVER, WEST FORK	51202060105	DECATUR	INW0615_T1004	CLIFTY CREEK, FALL FORK - UNNAMED TRIBUTARY	E. COLI
WHITE RIVER, WEST FORK	51202060105	DECATUR	INW0615_T1005	CLIFTY CREEK, MIDDLE FORK	E. COLI
WHITE RIVER, WEST FORK	51202060105	BARTHOLOMEW	INW0615 T1006	CLIFTY CREEK, MIDDLE FORK	E. COLI
WHITE RIVER, WEST FORK	51202060105	DECATUR	INW0615_T1006A	CLIFTY CREEK, MIDDLE FORK - UNNAMED TRIBUTARY	E. COLI
WHITE RIVER, WEST FORK	51202060302		INW0632_01	MUDDY FORK SAND CREEK	E. COLI
WHITE RIVER, WEST FORK	51202060302	DECATUR	INW0632_02	MUDDY FORK SAND CREEK	IMPAIRED BIOTIC COMMUNITIES
WHITE RIVER, WEST FORK	51202060302	DECATUR	INW0632_02	MUDDY FORK SAND CREEK	E. COLI
WHITE RIVER, WEST FORK	51202060302	DECATUR	INW0632_T1004	MUDDY FORK SAND CREEK - UNNAMED TRIBUTARY	E. COLI
WHITE RIVER, WEST FORK	51202060304	DECATUR	INW0634_01	SAND CREEK	IMPAIRED BIOTIC COMMUNITIES
WHITE RIVER, WEST FORK	51202060304	DECATUR	INW0634_01	SAND CREEK	E. COLI
WHITE RIVER, WEST FORK	51202060304	DECATUR	INW0634_T1006	SAND CREEK - UNNAMED TRIBUTARY	E. COLI
WHITE RIVER, WEST FORK	51202060304	DECATUR	INW0634_T1007	LOST FORK	E. COLI
WHITE RIVER, WEST FORK	51202060404	JACKSON	INW0644_02	WHITE CREEK	IMPAIRED BIOTIC COMMUNITIES
WHITE RIVER, WEST FORK	51202060404	JACKSON	INW0644_02	WHITE CREEK	E. COLI
WHITE RIVER, WEST FORK	51202060502	JACKSON	INW0652_01	WHITE RIVER, EAST FORK	E. COLI
WHITE RIVER, WEST FORK	51202070202	JENNINGS	INW0722_02	LITTLE GRAHAM CREEK	E. COLI
WHITE RIVER, WEST FORK	51202070204	JENNINGS	INW0724_02	GRAHAM CREEK	E. COLI

BASIN	HYDROLOGIC UNIT CODE	COUNTY	ASSESSMENT UNIT ID	ASSESSMENT UNIT NAME	CAUSE OF IMPAIRMENT
WHITE RIVER, WEST FORK	51202070605	JEFFERSON	INW0765_01	MUSCATATUCK RIVER	E. COLI
WHITE RIVER, WEST FORK	51202070605	SCOTT	INW0765_02	MUSCATATUCK RIVER	E. COLI
WHITE RIVER, WEST FORK	51202070701	JENNINGS	INW0771_01	VERNON FORK MUSCATATUCK RIVER	E. COLI
WHITE RIVER, WEST FORK	51202070704	JACKSON	INW0774_03	MUTTON CREEK	E. COLI
WHITE RIVER, WEST FORK	51202070706	JACKSON	INW0776_01	VERNON FORK MUSCATATUCK RIVER	DISSOLVED OXYGEN
WHITE RIVER, WEST FORK	51202070803	SCOTT	INW0783_01	HONEY RUN	E. COLI
WHITE RIVER, WEST FORK	51202070803	SCOTT	INW0783_01	HONEY RUN	DISSOLVED OXYGEN
WHITE RIVER, WEST FORK	51202070803	SCOTT	INW0783_01	HONEY RUN	IMPAIRED BIOTIC COMMUNITIES
WHITE RIVER, WEST FORK	51202070803	WASHINGTON	INW0783_04	THOMAS DITCH	E. COLI
WHITE RIVER, WEST FORK	51202070803	WASHINGTON	INW0783_04	THOMAS DITCH	IMPAIRED BIOTIC COMMUNITIES
WHITE RIVER, WEST FORK	51202070803	WASHINGTON	INW0783_04	THOMAS DITCH	DISSOLVED OXYGEN
WHITE RIVER, WEST FORK	51202080101	WASHINGTON	INW0811_02	RUSH CREEK	DISSOLVED OXYGEN
WHITE RIVER, WEST FORK	51202080101	WASHINGTON	INW0811_02	RUSH CREEK	E. COLI
WHITE RIVER, WEST FORK	51202080402	JACKSON	INW0842_01	LITTLE SALT CREEK	E. COLI
WHITE RIVER, WEST FORK	51202080402	JACKSON	INW0842_02	LITTLE SALT CREEK	E. COLI
WHITE RIVER, WEST FORK	51202080404	BROWN	INW0844_01	SOUTH FORK SALT CREEK	DISSOLVED OXYGEN
WHITE RIVER, WEST FORK	51202080404	BROWN	INW0844_01	SOUTH FORK SALT CREEK	IMPAIRED BIOTIC COMMUNITIES
WHITE RIVER, WEST FORK	51202080902	LAWRENCE	INW0892_01	INDIAN CREEK	E. COLI
WHITE RIVER, WEST FORK	51202080902	LAWRENCE	INW0892_T1002	MITCHELL BRANCH	E. COLI
WHITE RIVER, WEST FORK	51202080903	LAWRENCE	INW0893_T1004	SPRING CREEK	E. COLI
WHITE RIVER, WEST FORK	51202081005	LAWRENCE	INW08A5_01	EAST FORK WHITE RIVER	E. COLI
WHITE RIVER, WEST FORK	51202081103	MARTIN	INW08B3_01	BOGGS CREEK	E. COLI
WHITE RIVER, WEST FORK	51202081305	ORANGE	INW08D5_01	LOST RIVER	IMPAIRED BIOTIC COMMUNITIES
WHITE RIVER, WEST FORK	51202081305	ORANGE	INW08D5_01	LOST RIVER	E. COLI
WHITE RIVER, WEST FORK	51202081502	DUBOIS	INW08F2_01	LOWER EAST FORK WHITE RIVER	E. COLI

BASIN HY	YDROLOGIC UNIT CODE	COUNTY	ASSESSMENT UNIT ID	ASSESSMENT UNIT NAME	CAUSE OF IMPAIRMENT
GREAT LAKES 41	000030401	STEUBEN	INA0341_01	WEST BRANCH FISH CREEK	E. COLI
GREAT LAKES 41	000030401	STEUBEN	INA0341_01	WEST BRANCH FISH CREEK	IMPAIRED BIOTIC COMMUNITIES
GREAT LAKES 41	000030401	STEUBEN	INA0341_02	WEST BRANCH FISH CREEK	IMPAIRED BIOTIC COMMUNITIES
GREAT LAKES 41	000030401	STEUBEN	INA0341_02	WEST BRANCH FISH CREEK	E. COLI
GREAT LAKES 41	000030402	STEUBEN	INA0342_01	FISH CREEK	E. COLI
GREAT LAKES 41	000030402	STEUBEN	INA0342_T1003	FISH CREEK - UNNAMED TRIBUTARY	E. COLI
GREAT LAKES 41	000030402	STEUBEN	INA0342_T1004	FISH CREEK - UNNAMED TRIBUTARY	E. COLI
GREAT LAKES 41	000030404	DEKALB	INA0344_03	HIRAM SWEET DITCH	E. COLI
GREAT LAKES 41	000030405	STEUBEN	INA0345_01	FISH CREEK	DISSOLVED OXYGEN
GREAT LAKES 41	000030405	STEUBEN	INA0345_01	FISH CREEK	IMPAIRED BIOTIC COMMUNITIES
GREAT LAKES 41	000030405	STEUBEN	INA0345_01	FISH CREEK	E. COLI
GREAT LAKES 41	000030406	DEKALB	INA0346_01	FISH CREEK	E. COLI
GREAT LAKES 41	000030406	DEKALB	INA0346_01	FISH CREEK	IMPAIRED BIOTIC COMMUNITIES
GREAT LAKES 41	000030406	DEKALB	INA0346_02	FISH CREEK	E. COLI
GREAT LAKES 41	000030406	DEKALB	INA0346_T1003	FISH CREEK - UNNAMED TRIBUTARY	IMPAIRED BIOTIC COMMUNITIES
GREAT LAKES 41	000030502	DEKALB	INA0352_03	BIG RUN	E. COLI
GREAT LAKES 41	000030502	DEKALB	INA0352_04	BIG RUN	E. COLI
GREAT LAKES 41	000030502	DEKALB	INA0352_04	BIG RUN	IMPAIRED BIOTIC COMMUNITIES
GREAT LAKES 41	000030502	DEKALB	INA0352_05	BIG RUN	IMPAIRED BIOTIC COMMUNITIES
GREAT LAKES 41	000030505	DEKALB	INA0355_01	ST. JOSEPH RIVER	PCBS (FISH TISSUE)
GREAT LAKES 41	000030506	DEKALB	INA0356_03	ST. JOSEPH RIVER	PCBS (FISH TISSUE)
GREAT LAKES 41	000030601	DEKALB	INA0361_01	MCCULLOUGH DITCH	E. COLI
GREAT LAKES 41	000030601	DEKALB	INA0361_01A	MCCULLOUGH DITCH - UPSTREAM INDIAN LAKE	E. COLI
GREAT LAKES 41	000030601	DEKALB	INA0361_02	LEINS DITCH	E. COLI
GREAT LAKES 41	000030601	DEKALB	INA0361_03	CEDAR CREEK	NUTRIENTS
GREAT LAKES 41	000030601	DEKALB	INA0361_03	CEDAR CREEK	E. COLI
GREAT LAKES 41	000030601	DEKALB	INA0361_04	CEDAR CREEK	E. COLI
GREAT LAKES 41	000030601	DEKALB	INA0361_04	CEDAR CREEK	NUTRIENTS
GREAT LAKES 41	000030601	DEKALB	INA0361_T1001	MCCULOUGH DITCH - UNNAMED TRIBUTARY	E. COLI
GREAT LAKES 41	000030601	DEKALB	INA0361_T1002	MCCULOUGH DITCH - UNNAMED TRIBUTARY	E. COLI
GREAT LAKES 41	000030602	DEKALB	INA0362_02	CEDAR CREEK	NUTRIENTS
GREAT LAKES 41	000030602	DEKALB	INA0362_02	CEDAR CREEK	E. COLI
GREAT LAKES 41	000030602	DEKALB	INA0362_03	CEDAR CREEK	NUTRIENTS
GREAT LAKES 41	000030602	DEKALB	INA0362_03	CEDAR CREEK	E. COLI
GREAT LAKES 41	000030602	DEKALB	INA0362_04	CEDAR CREEK	E. COLI
GREAT LAKES 41	000030602	DEKALB	INA0362_04	CEDAR CREEK	NUTRIENTS
GREAT LAKES 41	000030602	DEKALB	INA0362_T1004	SWARTZ DITCH	E. COLI
			INA0363_03	CEDAR CREEK	NUTRIENTS
		DEKALB	INA0363_03	CEDAR CREEK	E. COLI
		DEKALB	INA0363_T1001	MATSON DITCH - UNNAMED TRIBUTARY	E. COLI
		DEKALB	INA0363_T1001	MATSON DITCH - UNNAMED TRIBUTARY	IMPAIRED BIOTIC COMMUNITIES
		DEKALB	INA0364_01	CEDAR CREEK	E. COLI
			INA0364_01	CEDAR CREEK	PCBS (FISH TISSUE)
		DEKALB	INA0364_02	CEDAR CREEK	PCBS (FISH TISSUE)
		DEKALB	INA0364_02	CEDAR CREEK	E. COLI
		DEKALB	INA0364_03	CEDAR CREEK	E. COLI

BASIN I	HYDROLOGIC UNIT CODE	COUNTY	ASSESSMENT UNIT ID	ASSESSMENT UNIT NAME	CAUSE OF IMPAIRMENT
GREAT LAKES	41000030604	DEKALB	INA0364_03	CEDAR CREEK	PCBS (FISH TISSUE)
GREAT LAKES	41000030604	DEKALB	INA0364_04	CEDAR CREEK	PCBS (FISH TISSUE)
GREAT LAKES	41000030604	DEKALB	INA0364_04	CEDAR CREEK	E. COLI
GREAT LAKES	41000030604	DEKALB	INA0364_05	CEDAR CREEK	E. COLI
GREAT LAKES	41000030604	DEKALB	INA0364_05	CEDAR CREEK	PCBS (FISH TISSUE)
GREAT LAKES	41000030604	DEKALB	INA0364_06	CEDAR CREEK	E. COLI
GREAT LAKES	41000030604	DEKALB	INA0364_06	CEDAR CREEK	PCBS (FISH TISSUE)
GREAT LAKES	41000030604	DEKALB	INA0364_T1001	SMITH DITCH	E. COLI
GREAT LAKES	41000030604	DEKALB	INA0364_T1001	SMITH DITCH	IMPAIRED BIOTIC COMMUNITIES
GREAT LAKES	41000030604	DEKALB	INA0364_T1002	SMITH DITCH	E. COLI
GREAT LAKES	41000030702	DEKALB	INA0372_01	PECKHART DITCH	DISSOLVED OXYGEN
GREAT LAKES	41000030702	DEKALB	INA0372_01	PECKHART DITCH	E. COLI
GREAT LAKES	41000030702	DEKALB	INA0372_01	PECKHART DITCH	IMPAIRED BIOTIC COMMUNITIES
GREAT LAKES	41000030702	DEKALB	INA0372_02	DIEHL DITCH	E. COLI
GREAT LAKES	41000030702	DEKALB	INA0372_T1002	OBER DITCH	E. COLI
GREAT LAKES	41000030702	DEKALB	INA0372_T1002A	OBER DITCH	E. COLI
GREAT LAKES	41000030702	DEKALB	INA0372_T1003	OBER DITCH - UNNAMED TRIBUTARY	E. COLI
GREAT LAKES	41000030704	NOBLE	INA0374_03	BLACK CREEK	E. COLI
GREAT LAKES	41000030704	NOBLE	INA0374_04	BLACK CREEK	E. COLI
GREAT LAKES	41000030704	DEKALB	INA0374_05	BLACK CREEK	E. COLI
GREAT LAKES	41000030704	DEKALB	INA0374_05	BLACK CREEK	IMPAIRED BIOTIC COMMUNITIES
GREAT LAKES	41000030704	NOBLE	INA0374_T1008	BILGER DITCH	E. COLI
GREAT LAKES	41000030704	NOBLE	INA0374_T1009	WAHN DITCH	E. COLI
GREAT LAKES	41000030704	NOBLE	INA0374_T1010	BLACK CREEK - UNNAMED TRIBUTARY	E. COLI
GREAT LAKES	41000030705	DEKALB	INA0375_01	LITTLE CEDAR CREEK	E. COLI
GREAT LAKES	41000030705	DEKALB	INA0375_02	LITTLE CEDAR CREEK	E. COLI
GREAT LAKES	41000030705	DEKALB	INA0375_03	LITTLE CEDAR CREEK	E. COLI
GREAT LAKES	41000030705	DEKALB	INA0375_04	LITTLE CEDAR CREEK	E. COLI
GREAT LAKES	41000030705	DEKALB	INA0375_05	LITTLE CEDAR CREEK	E. COLI
GREAT LAKES	41000030705	DEKALB	INA0375_05	LITTLE CEDAR CREEK	IMPAIRED BIOTIC COMMUNITIES
GREAT LAKES	41000030705	ALLEN	INA0375_06	LITTLE CEDAR CREEK	E. COLI
GREAT LAKES	41000030705	ALLEN	INA0375_06	LITTLE CEDAR CREEK	IMPAIRED BIOTIC COMMUNITIES
GREAT LAKES	41000030705	DEKALB	INA0375_T1007	LITTLE CEDAR CREEK - UNNAMED TRIBUTARY	IMPAIRED BIOTIC COMMUNITIES
GREAT LAKES	41000030706	ALLEN	INA0376_02	WILLOW CREEK	E. COLI
GREAT LAKES	41000030706	ALLEN	INA0376_03	WILLOW CREEK	E. COLI
GREAT LAKES	41000030706	ALLEN	INA0376_T1004	KRUMLAUF BRANCH	E. COLI
GREAT LAKES	41000030707	DEKALB	INA0377_01	CEDAR CREEK	PCBS (FISH TISSUE)
GREAT LAKES	41000030707	DEKALB	INA0377_01	CEDAR CREEK	E. COLI
GREAT LAKES	41000030707	DEKALB	INA0377_02	CEDAR CREEK	E. COLI
GREAT LAKES	41000030707	DEKALB	INA0377_02	CEDAR CREEK	PCBS (FISH TISSUE)
GREAT LAKES	41000030707	DEKALB	INA0377_03	CEDAR CREEK	E. COLI
GREAT LAKES	41000030707	DEKALB	INA0377_03	CEDAR CREEK	IMPAIRED BIOTIC COMMUNITIES
GREAT LAKES	41000030707	DEKALB	INA0377_03	CEDAR CREEK	PCBS (FISH TISSUE)
GREAT LAKES	41000030707	ALLEN	INA0377_04	CEDAR CREEK	E. COLI
GREAT LAKES	41000030707	ALLEN	INA0377_04	CEDAR CREEK	IMPAIRED BIOTIC COMMUNITIES
GREAT LAKES	41000030707	ALLEN	INA0377_04	CEDAR CREEK	PCBS (FISH TISSUE)

BASIN	HYDROLOGIC UNIT CODE	COUNTY	ASSESSMENT UNIT ID	ASSESSMENT UNIT NAME	CAUSE OF IMPAIRMENT
GREAT LAKES	41000030707	DEKALB	INA0377_T1001	GARRETT CITY DITCH	E. COLI
GREAT LAKES	41000030707	DEKALB	INA0377_T1002	DOSCH DITCH	IMPAIRED BIOTIC COMMUNITIES
GREAT LAKES	41000030707	DEKALB	INA0377_T1002	DOSCH DITCH	NUTRIENTS
GREAT LAKES	41000030802	DEKALB	INA0382_01	ST. JOSEPH RIVER	E. COLI
GREAT LAKES	41000030802	DEKALB	INA0382_01	ST. JOSEPH RIVER	PCBS (FISH TISSUE)
GREAT LAKES	41000030802	DEKALB	INA0382_T1001	DAVIS DITCH	PCBS (FISH TISSUE)
GREAT LAKES	41000030803	ALLEN	INA0383_01	ST. JOSEPH RIVER	E. COLI
GREAT LAKES	41000030803	ALLEN	INA0383_T1003	BOGER DITCH	E. COLI
GREAT LAKES	41000030806	ALLEN	INA0386_01	ST. JOSEPH RIVER	IMPAIRED BIOTIC COMMUNITIES
GREAT LAKES	41000030806	ALLEN	INA0386_01	ST. JOSEPH RIVER	PCBS (FISH TISSUE)
GREAT LAKES	41000030806	ALLEN	INA0386_02	ST. JOSEPH RIVER	PCBS (FISH TISSUE)
GREAT LAKES	41000030806	ALLEN	INA0386_03	ST. JOSEPH RIVER	PCBS (FISH TISSUE)
GREAT LAKES	4100003090020	DEKALB	INA0392_01	PECKHART DITCH (HEADWATERS)	DISSOLVED OXYGEN
GREAT LAKES	4100003090020	DEKALB	INA0392_01	PECKHART DITCH (HEADWATERS)	IMPAIRED BIOTIC COMMUNITIES
GREAT LAKES	4100003020010	STEUBEN	INA03P1002_00	CLEAR LAKE	TOTAL MERCURY (FISH TISSUE)
GREAT LAKES	4100003020010	STEUBEN	INA03P1002_00	CLEAR LAKE	PCBS (FISH TISSUE)
GREAT LAKES	4100003050040	STEUBEN	INA03P1011_00	HAMILTON LAKE	PCBS (FISH TISSUE)
GREAT LAKES	4100003050040	STEUBEN	INA03P1011_00	HAMILTON LAKE	PHOSPHORUS
GREAT LAKES	4100003070050	ALLEN	INA03P1024_00	CEDARVILLE RESERVOIR	E. COLI
GREAT LAKES	4100003070050	ALLEN	INA03P1024_00	CEDARVILLE RESERVOIR	ALGAE
GREAT LAKES	4100003070050	ALLEN	INA03P1024 00	CEDARVILLE RESERVOIR	TASTE AND ODOR
GREAT LAKES	4100003070050	ALLEN	INA03P1024_00	CEDARVILLE RESERVOIR	PCBS (FISH TISSUE)
GREAT LAKES	4100003100040	ALLEN	INA03P1044_00	ST. JOSEPH RESERVOIR	E. COLI
GREAT LAKES	4100003100040	ALLEN	INA03P1044_00	ST. JOSEPH RESERVOIR	PCBS (FISH TISSUE)
GREAT LAKES	41000040305	ADAMS	INA0435_01	ST. MARY'S RIVER	IMPAIRED BIOTIC COMMUNITIES
GREAT LAKES	41000040305	ADAMS	INA0435 T1001	ST. MARY'S RIVER - UNNAMED TRIBUTARY	IMPAIRED BIOTIC COMMUNITIES
GREAT LAKES	41000040402	ADAMS	INA0442_01	GATES DITCH	NUTRIENTS
GREAT LAKES	41000040403	ADAMS	INA0443_T1001	FUCH DITCH	IMPAIRED BIOTIC COMMUNITIES
GREAT LAKES	41000040403	ADAMS	INA0443_T1001	FUCH DITCH	NUTRIENTS
GREAT LAKES	41000040406	ADAMS	INA0446 T1004	MARTZ CREEK	NUTRIENTS
GREAT LAKES	41000040406	ADAMS	INA0446_T1005	RUPPERT DITCH	NUTRIENTS
GREAT LAKES	41000040407	ADAMS	INA0447_01	BORUM RUN	IMPAIRED BIOTIC COMMUNITIES
GREAT LAKES	41000040407	ADAMS	INA0447 T1004	BLUHM DITCH	IMPAIRED BIOTIC COMMUNITIES
GREAT LAKES	41000040407	ADAMS	INA0447_T1005	HAHNERT DITCH	IMPAIRED BIOTIC COMMUNITIES
GREAT LAKES	41000040407	ADAMS	INA0447_T1006	HESSLER DITCH	IMPAIRED BIOTIC COMMUNITIES
GREAT LAKES	41000040407	ADAMS	INA0447_T1007	MILLER DITCH	IMPAIRED BIOTIC COMMUNITIES
GREAT LAKES	41000040408	ADAMS	INA0448_01	ST. MARYS RIVER	NUTRIENTS
GREAT LAKES	41000040408	ADAMS	INA0448_02	ST. MARYS RIVER	NUTRIENTS
GREAT LAKES	41000040408	ADAMS	INA0448_T1006	AYERS DITCH	IMPAIRED BIOTIC COMMUNITIES
GREAT LAKES	41000040408	ADAMS	INA0448 T1007	BROWN DITCH	IMPAIRED BIOTIC COMMUNITIES
GREAT LAKES	41000040408	ADAMS	INA0448_T1008	KOOS DITCH	DISSOLVED OXYGEN
GREAT LAKES	41000040504	ADAMS	INA0454_01	ST. MARYS RIVER	IMPAIRED BIOTIC COMMUNITIES
GREAT LAKES	41000040504	ADAMS	INA0454_01	ST. MARYS RIVER	NUTRIENTS
GREAT LAKES	41000040604	ALLEN	INA0464_01	ST. MARYS RIVER	NUTRIENTS
GREAT LAKES	41000040604	ALLEN	INA0464_02	ST. MARYS RIVER	NUTRIENTS
L' !! \LO	110000-000-				

BASIN	HYDROLOGIC UNIT CODE	COUNTY	ASSESSMENT UNIT ID	ASSESSMENT UNIT NAME	CAUSE OF IMPAIRMENT
GREAT LAKES	41000040605	ALLEN	INA0465_03	SPY RUN CREEK	IMPAIRED BIOTIC COMMUNITIES
GREAT LAKES	41000040605	ALLEN	INA0465_T1003	LOWTHER NEUHAUS DITCH	IMPAIRED BIOTIC COMMUNITIES
GREAT LAKES	41000040606	ALLEN	INA0466_01	ST. MARYS RIVER	NUTRIENTS
GREAT LAKES	41000040606	ALLEN	INA0466_02	ST. MARYS RIVER	NUTRIENTS
GREAT LAKES	41000040606	ALLEN	INA0466_02	ST. MARYS RIVER	PCBS (FISH TISSUE)
GREAT LAKES	41000040606	ALLEN	INA0466_03	ST. MARYS RIVER	NUTRIENTS
GREAT LAKES	41000040606	ALLEN	INA0466_03	ST. MARYS RIVER	PCBS (FISH TISSUE)
GREAT LAKES	41000040606	ALLEN	INA0466_04	ST. MARYS RIVER	NUTRIENTS
GREAT LAKES	41000040606	ALLEN	INA0466_04	ST. MARYS RIVER	PCBS (FISH TISSUE)
GREAT LAKES	41000040606	ALLEN	INA0466_05	ST. MARYS RIVER	NUTRIENTS
GREAT LAKES	41000040606	ALLEN	INA0466_05	ST. MARYS RIVER	PCBS (FISH TISSUE)
GREAT LAKES	41000040606	ALLEN	INA0466_06	ST. MARYS RIVER	NUTRIENTS
GREAT LAKES	41000040606	ALLEN	INA0466_06	ST. MARYS RIVER	PCBS (FISH TISSUE)
GREAT LAKES	41000040606	ALLEN	INA0466_07	ST. MARYS RIVER	PCBS (FISH TISSUE)
GREAT LAKES	41000040606	ALLEN	INA0466_07	ST. MARYS RIVER	NUTRIENTS
GREAT LAKES	41000040606	ALLEN	INA0466_08	ST. MARYS RIVER	PCBS (FISH TISSUE)
GREAT LAKES	41000040606	ALLEN	INA0466_08	ST. MARYS RIVER	NUTRIENTS
GREAT LAKES	41000040606	RIPLEY	INA0466_T1001	JUNK DITCH	PCBS (FISH TISSUE)
GREAT LAKES	41000040606	RIPLEY	INA0466_T1003	JUNK DITCH	PCBS (FISH TISSUE)
GREAT LAKES	41000050102	JEFFERSON	INA0512_01	MAUMEE RIVER	PCBS (FISH TISSUE)
GREAT LAKES	41000050102	RIPLEY	INA0512_01	MAUMEE RIVER	NUTRIENTS
GREAT LAKES	41000050102	RIPLEY	INA0512_01	MAUMEE RIVER	IMPAIRED BIOTIC COMMUNITIES
GREAT LAKES	41000050102	JEFFERSON	INA0512_02	MAUMEE RIVER	IMPAIRED BIOTIC COMMUNITIES
GREAT LAKES	41000050102	RIPLEY	INA0512_02	MAUMEE RIVER	NUTRIENTS
GREAT LAKES	41000050102	RIPLEY	INA0512_02	MAUMEE RIVER	PCBS (FISH TISSUE)
GREAT LAKES	41000050102	JEFFERSON	INA0512_03	MAUMEE RIVER	PCBS (FISH TISSUE)
GREAT LAKES	41000050102	JEFFERSON	INA0512_03	MAUMEE RIVER	NUTRIENTS
GREAT LAKES	41000050102	JEFFERSON	INA0512_04	MAUMEE RIVER	NUTRIENTS
GREAT LAKES	41000050102	JEFFERSON	INA0512_04	MAUMEE RIVER	PCBS (FISH TISSUE)
GREAT LAKES	41000050102	CLARK	INA0512_05	MAUMEE RIVER	PCBS (FISH TISSUE)
GREAT LAKES	41000050102	CLARK	INA0512_05	MAUMEE RIVER	NUTRIENTS
GREAT LAKES	41000050103	CLARK	INA0513_01	MAUMEE RIVER	PCBS (FISH TISSUE)
GREAT LAKES	41000050103	CLARK	INA0513_01	MAUMEE RIVER	IMPAIRED BIOTIC COMMUNITIES
GREAT LAKES	41000050104	CLARK	INA0514_01	BLACK CREEK	E. COLI
GREAT LAKES	41000050104	CLARK	INA0514_01	BLACK CREEK	IMPAIRED BIOTIC COMMUNITIES
GREAT LAKES	41000050104	CLARK	INA0514_01	BLACK CREEK	NUTRIENTS
GREAT LAKES	41000050104	CLARK	INA0514_T1001	BLACK CREEK	E. COLI
GREAT LAKES	41000050104	CLARK	INA0514_T1002	BLACK CREEK - UNNAMED TRIBUTARY	E. COLI
GREAT LAKES	41000050105	CLARK	INA0515_01	MAUMEE RIVER	PCBS (FISH TISSUE)
GREAT LAKES	41000050105	CLARK	INA0515_02	MAUMEE RIVER	NUTRIENTS
GREAT LAKES	41000050105	CLARK	INA0515_02	MAUMEE RIVER	PCBS (FISH TISSUE)
GREAT LAKES	41000050106	CLARK	INA0516_01	MAUMEE RIVER	NUTRIENTS
GREAT LAKES	41000050106	CLARK	INA0516_01	MAUMEE RIVER	PCBS (FISH TISSUE)
GREAT LAKES	41000050202	WASHINGTON	INA0522_01	MAUMEE RIVER	NUTRIENTS
GREAT LAKES	41000050202	WASHINGTON	INA0522_01	MAUMEE RIVER	PCBS (FISH TISSUE)
GREAT LAKES	41000050202	WASHINGTON	INA0522_T1002	HAMM INTERCEPTOR DITCH	NUTRIENTS

BASIN HYD	DROLOGIC UNIT CODE	COUNTY	ASSESSMENT UNIT ID	ASSESSMENT UNIT NAME	CAUSE OF IMPAIRMENT
GREAT LAKES 4100	00050202	WASHINGTON	INA0522_T1002	HAMM INTERCEPTOR DITCH	IMPAIRED BIOTIC COMMUNITIES
GREAT LAKES 4100	00050203	CRAWFORD	INA0523_01	HAMM INTERCEPTOR DITCH	IMPAIRED BIOTIC COMMUNITIES
GREAT LAKES 4100	00050203	CRAWFORD	INA0523_01	HAMM INTERCEPTOR DITCH	NUTRIENTS
GREAT LAKES 4100	00050203	PIKE	INA0523_T1001	SOWERS DITCH	IMPAIRED BIOTIC COMMUNITIES
GREAT LAKES 4100	00050203	CRAWFORD	INA0523_T1001	SOWERS DITCH	NUTRIENTS
GREAT LAKES 4100	00050203	PIKE	INA0523_T1002	JACKSON NUMBER TWO DITCH	IMPAIRED BIOTIC COMMUNITIES
GREAT LAKES 4100	00050203	DEARBORN	INA0523_T1002	JACKSON NUMBER TWO DITCH	NUTRIENTS
GREAT LAKES 4100	00050203	DEARBORN	INA0523_T1003	JACKSON DITCH	IMPAIRED BIOTIC COMMUNITIES
GREAT LAKES 4100	00050203	DEARBORN	INA0523_T1003	JACKSON DITCH	NUTRIENTS
GREAT LAKES 4100	00050203	DEARBORN	INA0523_T1004	HAMM DITCH	E. COLI
GREAT LAKES 4100	00050203	DEARBORN	INA0523_T1005	KNAPP DITCH	NUTRIENTS
GREAT LAKES 4100	00050203	DEARBORN	INA0523_T1005	KNAPP DITCH	IMPAIRED BIOTIC COMMUNITIES
GREAT LAKES 4100	00071203	ALLEN	INA07C3_T1006	GROMEAUX DITCH	IMPAIRED BIOTIC COMMUNITIES
GREAT LAKES 4100	00071204	ALLEN	INA07C4_01	FLATROCK CREEK	IMPAIRED BIOTIC COMMUNITIES
GREAT LAKES 4100	00071204	ALLEN	INA07C4_03	FLATROCK CREEK	DISSOLVED OXYGEN
GREAT LAKES 4100	00071204	ALLEN	INA07C4_03	FLATROCK CREEK	IMPAIRED BIOTIC COMMUNITIES
GREAT LAKES 4100	00071204	ALLEN	INA07C4_T1003	BROWN DITCH	IMPAIRED BIOTIC COMMUNITIES
GREAT LAKES 4100	00071204	BROWN	INA07C4_T1004	BROWN DITCH	IMPAIRED BIOTIC COMMUNITIES
UPPER WABASH RIVER 5120	01010403	OWEN	INB0143_01	BEAR CREEK	E. COLI
UPPER WABASH RIVER 5120	01010501	HENDRICKS	INB0151_02	WABASH RIVER	IMPAIRED BIOTIC COMMUNITIES
UPPER WABASH RIVER 5120	01010502	HENDRICKS	INB0152_03	WABASH RIVER	PCBS (FISH TISSUE)
UPPER WABASH RIVER 5120	01010502	HENDRICKS	INB0152_03	WABASH RIVER	NUTRIENTS
UPPER WABASH RIVER 5120	01010502	HENDRICKS	INB0152_03	WABASH RIVER	E. COLI
UPPER WABASH RIVER 5120	01010502	HENDRICKS	INB0152_T1004	WABASH RIVER - UNNAMED TRIBUTARY	E. COLI
UPPER WABASH RIVER 5120	01010502	PUTNAM	INB0152_T1004	WABASH RIVER - UNNAMED TRIBUTARY	NUTRIENTS
UPPER WABASH RIVER 5120	01010502	CLAY	INB0152_T1005	SWITZER DITCH	E. COLI
UPPER WABASH RIVER 5120	01010502	CLAY	INB0152_T1005	SWITZER DITCH	NUTRIENTS
UPPER WABASH RIVER 5120	01010502	CLAY	INB0152_T1006	BREWSTER DITCH	NUTRIENTS
UPPER WABASH RIVER 5120	01010502	CLAY	INB0152_T1006	BREWSTER DITCH	E. COLI
UPPER WABASH RIVER 5120	01010601	RUSH	INB0161_02	WABASH RIVER	PCBS (FISH TISSUE)
UPPER WABASH RIVER 5120	01010602	RUSH	INB0162_01	WABASH RIVER	PCBS (FISH TISSUE)
UPPER WABASH RIVER 5120	01010602	SHELBY	INB0162_T1008	THREEMILE CREEK	PCBS (FISH TISSUE)
UPPER WABASH RIVER 5120	01010603	RUSH	INB0163_01	SIXMILE CREEK	E. COLI
UPPER WABASH RIVER 5120	01010604	HANCOCK	INB0164_01	WABASH RIVER	PCBS (FISH TISSUE)
UPPER WABASH RIVER 5120	01010604	HANCOCK	INB0164_T1006	MEYER LAKE OUTLET	PCBS (FISH TISSUE)
UPPER WABASH RIVER 5120	01010701	SHELBY	INB0171_01	ROCK CREEK	E. COLI
UPPER WABASH RIVER 5120	01010701	HANCOCK	_	ROCK CREEK	IMPAIRED BIOTIC COMMUNITIES
UPPER WABASH RIVER 5120	201010704	SHELBY	_	ROCK CREEK	E. COLI
UPPER WABASH RIVER 5120	01010704	SHELBY	INB0174_01	ROCK CREEK	PCBS (FISH TISSUE)
UPPER WABASH RIVER 5120	01010704	SHELBY	_	ROCK CREEK	PCBS (FISH TISSUE)
+		SHELBY	INB0174_T1006	WHITELOCK DITCH	PCBS (FISH TISSUE)
		WELLS	INB0174_T1007	REDDING DITCH	PCBS (FISH TISSUE)
			_	ROCK CREEK - UNNAMED TRIBUTARY	PCBS (FISH TISSUE)
			_	ELKENBERRY DITCH	PCBS (FISH TISSUE)
		WELLS	_	WABASH RIVER	PCBS (FISH TISSUE)
		WELLS	INB0192_01	EIGHTMILE CREEK	E. COLI

BASIN HY	YDROLOGIC UNIT CODE	COUNTY	ASSESSMENT UNIT ID	ASSESSMENT UNIT NAME	CAUSE OF IMPAIRMENT
UPPER WABASH RIVER 51	1201010902	WELLS	INB0192_01	EIGHTMILE CREEK	IMPAIRED BIOTIC COMMUNITIES
UPPER WABASH RIVER 51	1201010904	HUNTINGTON	INB0194_01	EIGHTMILE CREEK	IMPAIRED BIOTIC COMMUNITIES
UPPER WABASH RIVER 51	1201011001	ALLEN	INB01A1_01	SEEGAR DITCH	DISSOLVED OXYGEN
UPPER WABASH RIVER 51	1201011001	ALLEN	INB01A1_01	SEEGAR DITCH	E. COLI
UPPER WABASH RIVER 51	1201011001	ALLEN	INB01A1_T1001	SEEGAR DITCH - UNNAMED TRIBUTARY	E. COLI
UPPER WABASH RIVER 51	1201011001	ALLEN	INB01A1_T1002	SEEGAR DITCH - UNNAMED TRIBUTARY	E. COLI
UPPER WABASH RIVER 51	1201011005	ALLEN	INB01A5_03	ABOITE CREEK	E. COLI
UPPER WABASH RIVER 51	1201011005	WHITLEY	INB01A5_T1007	BIG INDIAN CREEK	E. COLI
UPPER WABASH RIVER 51	1201011005	WHITLEY	INB01A5_T1007	BIG INDIAN CREEK	IMPAIRED BIOTIC COMMUNITIES
UPPER WABASH RIVER 51	1201011006	HUNTINGTON	INB01A6_T1002	CALF CREEK	IMPAIRED BIOTIC COMMUNITIES
UPPER WABASH RIVER 51	1201011006	HUNTINGTON	INB01A6_T1002	CALF CREEK	E. COLI
UPPER WABASH RIVER 51	1201011006	HUNTINGTON	INB01A6_T1005	ABOITE CREEK - UNNAMED TRIBUTARY	E. COLI
UPPER WABASH RIVER 51	1201011103	HUNTINGTON	INB01B3_01	LITTLE RIVER	E. COLI
UPPER WABASH RIVER 51	1201011103	HUNTINGTON	INB01B3_01	LITTLE RIVER	NUTRIENTS
UPPER WABASH RIVER 51	1201011103	HUNTINGTON	INB01B3_T1001	MUD CREEK	E. COLI
UPPER WABASH RIVER 51	1201011103	HUNTINGTON	INB01B3_T1001	MUD CREEK	IMPAIRED BIOTIC COMMUNITIES
UPPER WABASH RIVER 51	1201011201	HUNTINGTON	INB01C1_01	WEST BRANCH CLEAR CREEK	E. COLI
UPPER WABASH RIVER 51	1201011201	HUNTINGTON	INB01C1_01	WEST BRANCH CLEAR CREEK	NUTRIENTS
UPPER WABASH RIVER 51	1201011302	WABASH	INB01D2_02	SILVER CREEK	E. COLI
UPPER WABASH RIVER 51	1201011302	HUNTINGTON	INB01D2_T1008	NIEMAN CREEK	E. COLI
UPPER WABASH RIVER 51	1201011303	HUNTINGTON	INB01D3_01	WABASH RIVER	IMPAIRED BIOTIC COMMUNITIES
UPPER WABASH RIVER 51	1201011303	HUNTINGTON	INB01D3_01	WABASH RIVER	PCBS (FISH TISSUE)
UPPER WABASH RIVER 51	1201011303	HUNTINGTON	INB01D3_02	WABASH RIVER	PCBS (FISH TISSUE)
UPPER WABASH RIVER 51	1201011303	HUNTINGTON	INB01D3_03	WABASH RIVER	PCBS (FISH TISSUE)
UPPER WABASH RIVER 51	1201011305	WABASH	INB01D5_01	WABASH RIVER	PCBS (FISH TISSUE)
UPPER WABASH RIVER 51	1201011401	WABASH	INB01E1_01	WABASH RIVER	PCBS (FISH TISSUE)
UPPER WABASH RIVER 51	1201011403	WABASH	INB01E3_01	WABASH RIVER	PCBS (FISH TISSUE)
UPPER WABASH RIVER 51	1201011405	WABASH	INB01E5_01	WABASH RIVER	PCBS (FISH TISSUE)
UPPER WABASH RIVER 51	1201011406	MIAMI	INB01E6_01	WABASH RIVER	PCBS (FISH TISSUE)
UPPER WABASH RIVER 51	1201011407	MIAMI	INB01E7_01	WABASH RIVER	PCBS (FISH TISSUE)
UPPER WABASH RIVER 51	1201011502	GRANT	INB01F2_01	PIPE CREEK	IMPAIRED BIOTIC COMMUNITIES
UPPER WABASH RIVER 51	1201011504	MIAMI	INB01F4_01	HONEY CREEK	IMPAIRED BIOTIC COMMUNITIES
UPPER WABASH RIVER 51	1201011504	MIAMI	INB01F4_01	HONEY CREEK	E. COLI
UPPER WABASH RIVER 51	1201011505	MIAMI	INB01F5_02	PIPE CREEK	E. COLI
UPPER WABASH RIVER 51	1201011506	MIAMI	INB01F6_01	PIPE CREEK	E. COLI
UPPER WABASH RIVER 51	1201011506	MIAMI	INB01F6_T1001	GRAFF DITCH	E. COLI
UPPER WABASH RIVER 51	1201011506	MIAMI	INB01F6_T1002	LESHER DITCH	E. COLI
UPPER WABASH RIVER 51	1201011506	MIAMI	INB01F6_T1003	PIPE CREEK - UNNAMED TRIBUTARY	E. COLI
UPPER WABASH RIVER 51	1201011507	MIAMI	INB01F7_01	PIPE CREEK	PCBS (FISH TISSUE)
UPPER WABASH RIVER 51	1201011507	MIAMI	INB01F7_01	PIPE CREEK	E. COLI
UPPER WABASH RIVER 51	1201011507	CASS	INB01F7_02	PIPE CREEK	PCBS (FISH TISSUE)
UPPER WABASH RIVER 51	1201011507	CASS	INB01F7_T1005	BEAR CREEK	PCBS (FISH TISSUE)
UPPER WABASH RIVER 51	1201011601	MIAMI	INB01G1_01	LITTLE PIPE CREEK	IMPAIRED BIOTIC COMMUNITIES
UPPER WABASH RIVER 51	1201011602	MIAMI	INB01G2_02	WABASH RIVER	PCBS (FISH TISSUE)
UPPER WABASH RIVER 51	1201011602	MIAMI	INB01G2_03	WABASH RIVER	PCBS (FISH TISSUE)
UPPER WABASH RIVER 51	1201011603	CASS	INB01G3_01	WABASH RIVER	PCBS (FISH TISSUE)

BASIN HYE	DROLOGIC UNIT CODE	COUNTY	ASSESSMENT UNIT ID	ASSESSMENT UNIT NAME	CAUSE OF IMPAIRMENT
UPPER WABASH RIVER 512	201011603	CASS	INB01G3_02	WABASH RIVER	PCBS (FISH TISSUE)
UPPER WABASH RIVER 512	201011603	CASS	INB01G3_03	WABASH RIVER	PCBS (FISH TISSUE)
UPPER WABASH RIVER 512	20101090010	HUNTINGTON	INB01P1008_00	HUNTINGTON LAKE	PCBS (FISH TISSUE)
UPPER WABASH RIVER 512	201020102	JAY	INB0212_02	LITTLE SALAMONIE RIVER	IMPAIRED BIOTIC COMMUNITIES
UPPER WABASH RIVER 512	201020105	JAY	INB0215_02	SALAMONIE RIVER	NUTRIENTS
UPPER WABASH RIVER 512	201020105	JAY	INB0215_02	SALAMONIE RIVER	E. COLI
UPPER WABASH RIVER 512	201020105	JAY	INB0215_02	SALAMONIE RIVER	CHLORIDE
UPPER WABASH RIVER 512	201020105	JAY	INB0215_02	SALAMONIE RIVER	PCBS (FISH TISSUE)
UPPER WABASH RIVER 512	201020108	JAY	INB0218_02	SALAMONIE RIVER	PCBS (FISH TISSUE)
UPPER WABASH RIVER 512	201020201	JAY	INB0221_04	SALAMONIE RIVER	PCBS (FISH TISSUE)
UPPER WABASH RIVER 512	201020202	JAY	INB0222_03	SALAMONIE RIVER	PCBS (FISH TISSUE)
UPPER WABASH RIVER 512	201020203	BLACKFORD	INB0223_01	SALAMONIE RIVER	E. COLI
UPPER WABASH RIVER 512	201020203	BLACKFORD	INB0223_01	SALAMONIE RIVER	PCBS (FISH TISSUE)
UPPER WABASH RIVER 512	201020301	WELLS	INB0231_01	SALAMONIE RIVER	E. COLI
UPPER WABASH RIVER 512	201020301	WELLS	INB0231_01	SALAMONIE RIVER	PCBS (FISH TISSUE)
UPPER WABASH RIVER 512	201020303	WELLS	INB0233_01	SALAMONIE RIVER	E. COLI
UPPER WABASH RIVER 512	201020303	WELLS	INB0233_01	SALAMONIE RIVER	PCBS (FISH TISSUE)
UPPER WABASH RIVER 512	201020306	WELLS	INB0236_01	SALAMONIE RIVER	PCBS (FISH TISSUE)
UPPER WABASH RIVER 512	201020401	HUNTINGTON	INB0241_03	SALAMONIE RIVER	PCBS (FISH TISSUE)
UPPER WABASH RIVER 512	201020401	HUNTINGTON	INB0241_T1014	SALAMONIE RIVER - UNNAMED TRIBUTARY	IMPAIRED BIOTIC COMMUNITIES
UPPER WABASH RIVER 512	201020403	HUNTINGTON	INB0243_02	MAJENCIA CREEK	NUTRIENTS
UPPER WABASH RIVER 512	201020403	HUNTINGTON	INB0243_02	MAJENCIA CREEK	IMPAIRED BIOTIC COMMUNITIES
UPPER WABASH RIVER 512	201020405	HUNTINGTON	INB0245_04	SALAMONIE RIVER	E. COLI
UPPER WABASH RIVER 512	201020405	HUNTINGTON	INB0245_04	SALAMONIE RIVER	PCBS (FISH TISSUE)
UPPER WABASH RIVER 512	201020406	WABASH	INB0246_01	SALAMONIE RIVER (BELOW DAM)	PCBS (FISH TISSUE)
UPPER WABASH RIVER 512	20102040080	HUNTINGTON	INB02P1007_00	SALAMONIE RESERVOIR	PCBS (FISH TISSUE)
UPPER WABASH RIVER 512	20102040080	WABASH	INB02P1009_00	HOMINY RIDGE LAKE	TOTAL MERCURY (FISH TISSUE)
UPPER WABASH RIVER 512	201030101	RANDOLPH	INB0311_02	LITTLE MISSISSINEWA RIVER	PCBS (FISH TISSUE)
UPPER WABASH RIVER 512	201030101	RANDOLPH	INB0311_02	LITTLE MISSISSINEWA RIVER	E. COLI
UPPER WABASH RIVER 512	201030101	RANDOLPH	INB0311_T1002	SHELLEY DITCH	E. COLI
UPPER WABASH RIVER 512	201030101	RANDOLPH	INB0311_T1002	SHELLEY DITCH	PCBS (FISH TISSUE)
UPPER WABASH RIVER 512	201030101	RANDOLPH	INB0311_T1003	GETTINGER DITCH	PCBS (FISH TISSUE)
UPPER WABASH RIVER 512	201030102	RANDOLPH	INB0312_01	MISSISSINEWA RIVER	PCBS (FISH TISSUE)
UPPER WABASH RIVER 512	201030102	RANDOLPH	INB0312_T1003	MISSISSINEWA RIVER - UNNAMED TRIBUTARY	E. COLI
UPPER WABASH RIVER 512	201030102	RANDOLPH	INB0312_T1004	MITCHELL DITCH	E. COLI
UPPER WABASH RIVER 512	201030102	RANDOLPH	INB0312_T1005	MISSISSINEWA RIVER - UNNAMED TRIBUTARY	E. COLI
UPPER WABASH RIVER 512	201030102	RANDOLPH	INB0312_T1006	MISSISSINEWA RIVER - UNNAMED TRIBUTARY	E. COLI
UPPER WABASH RIVER 512	201030102	RANDOLPH	INB0312_T1007	MISSISSINEWA RIVER - UNNAMED TRIBUTARY	E. COLI
UPPER WABASH RIVER 512	201030103	RANDOLPH	INB0313_01	MISSISSINEWA RIVER	PCBS (FISH TISSUE)
UPPER WABASH RIVER 512	201030103	RANDOLPH	INB0313_T1005	HARSHMAN CREEK	IMPAIRED BIOTIC COMMUNITIES
UPPER WABASH RIVER 512	201030103	RANDOLPH	INB0313_T1005	HARSHMAN CREEK	E. COLI
UPPER WABASH RIVER 512	201030103	RANDOLPH	INB0313_T1006	LOWS BRANCH	E. COLI
UPPER WABASH RIVER 512	201030104	RANDOLPH	INB0314_02	MISSISSINEWA RIVER	PCBS (FISH TISSUE)
UPPER WABASH RIVER 512	201030105	RANDOLPH	INB0315_01	MISSISSINEWA RIVER	PCBS (FISH TISSUE)
UPPER WABASH RIVER 512	201030105	RANDOLPH	INB0315_T1005	MISSISSINEWA RIVER - UNNAMED TRIBUTARY	E. COLI
UPPER WABASH RIVER 512	201030203	RANDOLPH	INB0323_01	MISSISSINEWA RIVER	E. COLI

BASIN	HYDROLOGIC UNIT CODE	COUNTY	ASSESSMENT UNIT ID	ASSESSMENT UNIT NAME	CAUSE OF IMPAIRMENT
UPPER WABASH RIVER	51201030203	RANDOLPH	INB0323_01	MISSISSINEWA RIVER	PCBS (FISH TISSUE)
UPPER WABASH RIVER	51201030203	RANDOLPH	INB0323_02	MISSISSINEWA RIVER	PCBS (FISH TISSUE)
UPPER WABASH RIVER	51201030204	RANDOLPH	INB0324_T1002	ELKHORN CREEK	IMPAIRED BIOTIC COMMUNITIES
UPPER WABASH RIVER	51201030204	RANDOLPH	INB0324_T1002	ELKHORN CREEK	E. COLI
UPPER WABASH RIVER	51201030206	RANDOLPH	INB0326_01	MISSISSINEWA RIVER	PCBS (FISH TISSUE)
UPPER WABASH RIVER	51201030301	BLACKFORD	INB0331_T1001	LITTLE LICK CREEK	E. COLI
UPPER WABASH RIVER	51201030302	BLACKFORD	INB0332_01	BIG LICK CREEK	E. COLI
UPPER WABASH RIVER	51201030302	BLACKFORD	INB0332_02	BIG LICK CREEK	E. COLI
UPPER WABASH RIVER	51201030302	BLACKFORD	INB0332_T1003	TOWNSAND LUCAS DITCH	E. COLI
UPPER WABASH RIVER	51201030402	DELAWARE	INB0342_01	MISSISSINEWA RIVER	E. COLI
UPPER WABASH RIVER	51201030402	DELAWARE	INB0342_01	MISSISSINEWA RIVER	PCBS (FISH TISSUE)
UPPER WABASH RIVER	51201030404	DELAWARE	INB0344_01	MISSISSINEWA RIVER	E. COLI
UPPER WABASH RIVER	51201030404	DELAWARE	INB0344_01	MISSISSINEWA RIVER	PCBS (FISH TISSUE)
UPPER WABASH RIVER	51201030404	DELAWARE	INB0344_02	MISSISSINEWA RIVER	PCBS (FISH TISSUE)
UPPER WABASH RIVER	51201030501	DELAWARE	INB0351_01	MISSISSINEWA RIVER	PCBS (FISH TISSUE)
UPPER WABASH RIVER	51201030501	DELAWARE	INB0351_01	MISSISSINEWA RIVER	IMPAIRED BIOTIC COMMUNITIES
UPPER WABASH RIVER	51201030501	DELAWARE	INB0351_01	MISSISSINEWA RIVER	E. COLI
UPPER WABASH RIVER	51201030502	GRANT	INB0352_01	MISSISSINEWA RIVER	E. COLI
UPPER WABASH RIVER	51201030502	GRANT	INB0352_01	MISSISSINEWA RIVER	PCBS (FISH TISSUE)
UPPER WABASH RIVER	51201030508	GRANT	INB0358_01	DEER CREEK	E. COLI
UPPER WABASH RIVER	51201030508	GRANT	INB0358_02	DEER CREEK	E. COLI
UPPER WABASH RIVER	51201030510	GRANT	INB035A_02	MISSISSINEWA RIVER	E. COLI
UPPER WABASH RIVER	51201030510	GRANT	INB035A_02	MISSISSINEWA RIVER	PCBS (FISH TISSUE)
UPPER WABASH RIVER	51201030510	GRANT	INB035A_03	MISSISSINEWA RIVER	E. COLI
UPPER WABASH RIVER	51201030510	GRANT	INB035A_03	MISSISSINEWA RIVER	PCBS (FISH TISSUE)
UPPER WABASH RIVER	51201030511	GRANT	INB035B_01	MISSISSINEWA RIVER	E. COLI
UPPER WABASH RIVER	51201030511	GRANT	INB035B_01	MISSISSINEWA RIVER	PCBS (FISH TISSUE)
UPPER WABASH RIVER	51201030511	GRANT	INB035B_T1003	BOOTS CREEK	IMPAIRED BIOTIC COMMUNITIES
UPPER WABASH RIVER	51201030511	GRANT	INB035B_T1004	MASSEY CREEK	IMPAIRED BIOTIC COMMUNITIES
UPPER WABASH RIVER	51201030601	GRANT	INB0361_01	MISSISSINEWA RIVER	PCBS (FISH TISSUE)
UPPER WABASH RIVER	51201030601	GRANT	INB0361_01	MISSISSINEWA RIVER	E. COLI
UPPER WABASH RIVER	51201030601	GRANT	INB0361_02	MISSISSINEWA RIVER	E. COLI
UPPER WABASH RIVER	51201030601	GRANT	INB0361_02	MISSISSINEWA RIVER	PCBS (FISH TISSUE)
UPPER WABASH RIVER	51201030602	GRANT	INB0362_01	METOCINAH CREEK	E. COLI
UPPER WABASH RIVER	51201030606	MIAMI	INB0366_01	MISSISSINEWA RIVER	PCBS (FISH TISSUE)
UPPER WABASH RIVER	51201030606	MIAMI	INB0366_01	MISSISSINEWA RIVER	IMPAIRED BIOTIC COMMUNITIES
UPPER WABASH RIVER	5120103060090	WABASH	INB03P1022_00	MISSISSINEWA RESERVOIR	PCBS (FISH TISSUE)
UPPER WABASH RIVER	51201040101	NOBLE	INB0411_03	BLUE RIVER	IMPAIRED BIOTIC COMMUNITIES
UPPER WABASH RIVER	51201040101	NOBLE	INB0411_T1003	HOSLER DITCH	DISSOLVED OXYGEN
	51201040101	NOBLE	INB0411_T1003	HOSLER DITCH	IMPAIRED BIOTIC COMMUNITIES
	51201040101	WHITLEY	INB0411_T1004	GROWCOCK BRANCH	IMPAIRED BIOTIC COMMUNITIES
	51201040101	WHITLEY	INB0411_T1004	GROWCOCK BRANCH	DISSOLVED OXYGEN
	51201040101	NOBLE	INB0411_T1005	BLUE RIVER - UNNAMED TRIBUTARY	IMPAIRED BIOTIC COMMUNITIES
	51201040101	WHITLEY	INB0411_T1006	BLUE RIVER - UNNAMED TRIBUTARY	IMPAIRED BIOTIC COMMUNITIES
	51201040102	WHITLEY	INB0412_04	BLUE RIVER	IMPAIRED BIOTIC COMMUNITIES
	51201040102	WHITLEY	INB0412_T1006	MALONEY DITCH	NUTRIENTS

BASIN I	HYDROLOGIC UNIT CODE	COUNTY	ASSESSMENT UNIT ID	ASSESSMENT UNIT NAME	CAUSE OF IMPAIRMENT
UPPER WABASH RIVER	51201040102	WHITLEY	INB0412_T1006	MALONEY DITCH	DISSOLVED OXYGEN
UPPER WABASH RIVER	51201040102	WHITLEY	INB0412_T1006	MALONEY DITCH	IMPAIRED BIOTIC COMMUNITIES
UPPER WABASH RIVER	51201040102	WHITLEY	INB0412_T1008	EMERICK DITCH	IMPAIRED BIOTIC COMMUNITIES
UPPER WABASH RIVER	51201040103	WHITLEY	INB0413_T1008	THORN CREEK	DISSOLVED OXYGEN
UPPER WABASH RIVER	51201040103	WHITLEY	INB0413_T1008	THORN CREEK	IMPAIRED BIOTIC COMMUNITIES
UPPER WABASH RIVER	51201040103	WHITLEY	INB0413_T1009	COLE DITCH	IMPAIRED BIOTIC COMMUNITIES
UPPER WABASH RIVER	51201040104	WHITLEY	INB0414_04	BLUE RIVER	IMPAIRED BIOTIC COMMUNITIES
UPPER WABASH RIVER	51201040104	WHITLEY	INB0414_04	BLUE RIVER	E. COLI
UPPER WABASH RIVER	51201040104	WHITLEY	INB0414_05	BLUE RIVER	E. COLI
UPPER WABASH RIVER	51201040104	WHITLEY	INB0414_T1003	BLUE BABE BRANCH	IMPAIRED BIOTIC COMMUNITIES
UPPER WABASH RIVER	51201040104	WHITLEY	INB0414_T1004	PHILLIPS DITCH	IMPAIRED BIOTIC COMMUNITIES
UPPER WABASH RIVER	51201040201	ALLEN	INB0421_01	EEL RIVER	IMPAIRED BIOTIC COMMUNITIES
UPPER WABASH RIVER	51201040201	ALLEN	INB0421_T1001	BENWARD DITCH	AMMONIA
UPPER WABASH RIVER	51201040201	ALLEN	INB0421_T1001	BENWARD DITCH	DISSOLVED OXYGEN
UPPER WABASH RIVER	51201040201	ALLEN	INB0421_T1001	BENWARD DITCH	IMPAIRED BIOTIC COMMUNITIES
UPPER WABASH RIVER	51201040201	ALLEN	INB0421_T1001	BENWARD DITCH	NUTRIENTS
UPPER WABASH RIVER	51201040201	ALLEN	INB0421_T1002	SHOAFF DAWSON DITCH	IMPAIRED BIOTIC COMMUNITIES
UPPER WABASH RIVER	51201040202	ALLEN	INB0422_02	EEL RIVER	IMPAIRED BIOTIC COMMUNITIES
UPPER WABASH RIVER	51201040202	ALLEN	INB0422_02	EEL RIVER	PCBS (FISH TISSUE)
UPPER WABASH RIVER	51201040202	ALLEN	INB0422_T1002	JOHNSON DITCH	DISSOLVED OXYGEN
UPPER WABASH RIVER	51201040202	ALLEN	INB0422_T1002	JOHNSON DITCH	IMPAIRED BIOTIC COMMUNITIES
UPPER WABASH RIVER	51201040202	ALLEN	INB0422_T1003	JOHNSON DITCH	NUTRIENTS
UPPER WABASH RIVER	51201040202	ALLEN	INB0422_T1003	JOHNSON DITCH	DISSOLVED OXYGEN
UPPER WABASH RIVER	51201040202	ALLEN	INB0422_T1003	JOHNSON DITCH	IMPAIRED BIOTIC COMMUNITIES
UPPER WABASH RIVER	51201040202	ALLEN	INB0422_T1004	JOHNSON DITCH - UNNAMED TRIBUTARY	DISSOLVED OXYGEN
UPPER WABASH RIVER	51201040202	ALLEN	INB0422_T1005	JOHNSON DRAIN	IMPAIRED BIOTIC COMMUNITIES
UPPER WABASH RIVER	51201040202	ALLEN	INB0422_T1005	JOHNSON DRAIN	NUTRIENTS
UPPER WABASH RIVER	51201040202	ALLEN	INB0422_T1005	JOHNSON DRAIN	DISSOLVED OXYGEN
UPPER WABASH RIVER	51201040203	WHITLEY	INB0423_01	EEL RIVER	E. COLI
UPPER WABASH RIVER	51201040203	WHITLEY	INB0423_01	EEL RIVER	PCBS (FISH TISSUE)
UPPER WABASH RIVER	51201040203	WHITLEY	INB0423_T1010	SMITH DITCH	IMPAIRED BIOTIC COMMUNITIES
UPPER WABASH RIVER	51201040203	WHITLEY	INB0423_T1012	KRIDER DITCH	IMPAIRED BIOTIC COMMUNITIES
UPPER WABASH RIVER	51201040203	WHITLEY	INB0423_T1013	EEL RIVER - UNNAMED TRIBUTARY	IMPAIRED BIOTIC COMMUNITIES
UPPER WABASH RIVER	51201040204	WHITLEY	INB0424_04	EEL RIVER	E. COLI
UPPER WABASH RIVER	51201040204	WHITLEY	INB0424_04	EEL RIVER	IMPAIRED BIOTIC COMMUNITIES
UPPER WABASH RIVER	51201040204	WHITLEY	INB0424_04	EEL RIVER	PCBS (FISH TISSUE)
UPPER WABASH RIVER 5	51201040204	WHITLEY	INB0424_T1001	SOLON DITCH	IMPAIRED BIOTIC COMMUNITIES
UPPER WABASH RIVER	51201040205	WHITLEY	INB0425_01	GANGWER DITCH	DISSOLVED OXYGEN
UPPER WABASH RIVER	51201040205	WHITLEY	INB0425 01	GANGWER DITCH	IMPAIRED BIOTIC COMMUNITIES
	51201040205	WHITLEY	INB0425_01	GANGWER DITCH	NUTRIENTS
	51201040205	WHITLEY	INB0425_02	GANGWER DITCH	IMPAIRED BIOTIC COMMUNITIES
	51201040205	ALLEN	INB0425_T1001	REHLING DITCH	DISSOLVED OXYGEN
	51201040205	WHITLEY	INB0425_T1002	KERCH DITCH	IMPAIRED BIOTIC COMMUNITIES
	51201040301	WHITLEY	INB0431_03	SPRING CREEK	IMPAIRED BIOTIC COMMUNITIES
	51201040301	WHITLEY	INB0431_T1004	JONES BRANCH	IMPAIRED BIOTIC COMMUNITIES
	51201040301	WHITLEY	INB0431_T1005	SPRING CREEK - UNNAMED TRIBUTARY	IMPAIRED BIOTIC COMMUNITIES

BASIN	HYDROLOGIC UNIT CODE	COUNTY	ASSESSMENT UNIT ID	ASSESSMENT UNIT NAME	CAUSE OF IMPAIRMENT
UPPER WABASH RIVER	51201040301	WHITLEY	INB0431_T1007	SCHUMAN DITCH	IMPAIRED BIOTIC COMMUNITIES
UPPER WABASH RIVER	51201040301	WHITLEY	INB0431_T1009	ELON MAYNARD DITCH	DISSOLVED OXYGEN
	51201040302	WHITLEY	INB0432_06	SPRING CREEK	E. COLI
UPPER WABASH RIVER	51201040302	WHITLEY	INB0432_06	SPRING CREEK	IMPAIRED BIOTIC COMMUNITIES
	51201040302	WHITLEY	INB0432_07	SPRING CREEK	E. COLI
	51201040302	WHITLEY	INB0432_07	SPRING CREEK	IMPAIRED BIOTIC COMMUNITIES
UPPER WABASH RIVER	51201040302	WHITLEY	INB0432_T1007	KALER BRANCH	IMPAIRED BIOTIC COMMUNITIES
UPPER WABASH RIVER	51201040302	WHITLEY	INB0432_T1010	KING BRANCH	IMPAIRED BIOTIC COMMUNITIES
UPPER WABASH RIVER	51201040302	WHITLEY	INB0432_T1011	COMPTON DITCH	IMPAIRED BIOTIC COMMUNITIES
UPPER WABASH RIVER	51201040302	WHITLEY	INB0432_T1012	SCHOENAUER DITCH	IMPAIRED BIOTIC COMMUNITIES
UPPER WABASH RIVER	51201040302	WHITLEY	INB0432_T1013	CLEAR CREEK	E. COLI
UPPER WABASH RIVER	51201040302	WHITLEY	INB0432_T1013	CLEAR CREEK	IMPAIRED BIOTIC COMMUNITIES
UPPER WABASH RIVER	51201040303	WHITLEY	INB0433_03	SUGAR CREEK	IMPAIRED BIOTIC COMMUNITIES
UPPER WABASH RIVER	51201040303	WHITLEY	INB0433_04	SUGAR CREEK	E. COLI
UPPER WABASH RIVER	51201040303	WHITLEY	INB0433_T1011	HUFFMAN BRANCH	E. COLI
UPPER WABASH RIVER	51201040303	WHITLEY	INB0433_T1011	HUFFMAN BRANCH	IMPAIRED BIOTIC COMMUNITIES
UPPER WABASH RIVER	51201040303	WHITLEY	INB0433_T1012	GABLE DITCH	E. COLI
UPPER WABASH RIVER	51201040303	WHITLEY	INB0433_T1013	SUGAR CREEK - UNNAMED TRIBUTARY	E. COLI
UPPER WABASH RIVER	51201040303	WHITLEY	INB0433_T1014	SUGAR CREEK - UNNAMED TRIBUTARY	IMPAIRED BIOTIC COMMUNITIES
UPPER WABASH RIVER	51201040303	WHITLEY	INB0433_T1014	SUGAR CREEK - UNNAMED TRIBUTARY	E. COLI
UPPER WABASH RIVER	51201040304	WHITLEY	INB0434_04	EEL RIVER	IMPAIRED BIOTIC COMMUNITIES
UPPER WABASH RIVER	51201040304	WHITLEY	INB0434_04	EEL RIVER	PCBS (FISH TISSUE)
UPPER WABASH RIVER	51201040304	WHITLEY	INB0434_05	EEL RIVER	PCBS (FISH TISSUE)
UPPER WABASH RIVER	51201040304	WHITLEY	INB0434_06	EEL RIVER	PCBS (FISH TISSUE)
UPPER WABASH RIVER	51201040304	WHITLEY	INB0434_T1008	COUNTY FARM DITCH	IMPAIRED BIOTIC COMMUNITIES
UPPER WABASH RIVER	51201040304	WHITLEY	INB0434_T1009	EEL RIVER - UNNAMED TRIBUTARY	IMPAIRED BIOTIC COMMUNITIES
UPPER WABASH RIVER	51201040304	WHITLEY	INB0434_T1011	STONY CREEK	E. COLI
UPPER WABASH RIVER	51201040304	WHITLEY	INB0434_T1011	STONY CREEK	IMPAIRED BIOTIC COMMUNITIES
UPPER WABASH RIVER	51201040304	WHITLEY	INB0434_T1012	EEL RIVER-UNNAMED TRIBUTARY	E. COLI
UPPER WABASH RIVER	51201040401	WHITLEY	INB0441_01	EEL RIVER	E. COLI
UPPER WABASH RIVER	51201040401	WHITLEY	INB0441_01	EEL RIVER	PCBS (FISH TISSUE)
UPPER WABASH RIVER	51201040402	KOSCIUSKO	INB0442_01	EEL RIVER	PCBS (FISH TISSUE)
UPPER WABASH RIVER	51201040403	KOSCIUSKO	INB0443_01	EEL RIVER	PCBS (FISH TISSUE)
UPPER WABASH RIVER	51201040403	WHITLEY	INB0443_T1011	WHEELER CREEK	E. COLI
UPPER WABASH RIVER	51201040403	WHITLEY	INB0443_T1011	WHEELER CREEK	IMPAIRED BIOTIC COMMUNITIES
UPPER WABASH RIVER	51201040404	WABASH	INB0444_01	EEL RIVER	PCBS (FISH TISSUE)
UPPER WABASH RIVER	51201040407	WABASH	INB0447_01	EEL RIVER	E. COLI
UPPER WABASH RIVER	51201040407	WABASH	INB0447_01	EEL RIVER	PCBS (FISH TISSUE)
UPPER WABASH RIVER	51201040407	WABASH	INB0447_02	EEL RIVER	E. COLI
UPPER WABASH RIVER	51201040407	WABASH	INB0447_02	EEL RIVER	IMPAIRED BIOTIC COMMUNITIES
UPPER WABASH RIVER	51201040407	WABASH	INB0447_02	EEL RIVER	PCBS (FISH TISSUE)
UPPER WABASH RIVER	51201040407	KOSCIUSKO	INB0447_T1001	SWANK CREEK	E. COLI
UPPER WABASH RIVER	51201040407	KOSCIUSKO	INB0447_T1002	SWANK CREEK - UNNAMED TRIBUTARY	E. COLI
UPPER WABASH RIVER	51201040501	WABASH	INB0451_02	SILVER CREEK	E. COLI
UPPER WABASH RIVER	51201040501	WABASH	INB0451_T1003	SILVER CREEK - UNNAMED TRIBUTARY	E. COLI
UPPER WABASH RIVER	51201040501	WABASH	INB0451_T1004	SILVER CREEK - UNNAMED TRIBUTARY	E. COLI

BASIN H	HYDROLOGIC UNIT CODE	COUNTY	ASSESSMENT UNIT ID	ASSESSMENT UNIT NAME	CAUSE OF IMPAIRMENT
UPPER WABASH RIVER 5	51201040501	MIAMI	INB0451_T1005	SILVER CREEK - UNNAMED TRIBUTARY	E. COLI
UPPER WABASH RIVER 5	51201040501	WABASH	INB0451_T1006	NORDMAN DITCH	E. COLI
UPPER WABASH RIVER 5	51201040502	WABASH	_	EEL RIVER	E. COLI
UPPER WABASH RIVER 5	51201040502	WABASH	INB0452_01	EEL RIVER	PCBS (FISH TISSUE)
UPPER WABASH RIVER 5	51201040503	WABASH	INB0453_01	BEARGRASS CREEK	E. COLI
UPPER WABASH RIVER 5	51201040503	WABASH		BEARGRASS CREEK	E. COLI
UPPER WABASH RIVER 5	51201040505	WABASH	INB0455_02	SQUIRREL CREEK	E. COLI
UPPER WABASH RIVER 5	51201040505	MIAMI	INB0455_T1002	SQUIRREL CREEK - UNNAMED TRIBUTARY	E. COLI
UPPER WABASH RIVER 5	51201040505	MIAMI	INB0455 T1003	SQUIRREL CREEK - UNNAMED TRIBUTARY	E. COLI
UPPER WABASH RIVER 5	51201040506	MIAMI	INB0458_01	PAW PAW CREEK	E. COLI
UPPER WABASH RIVER 5	51201040506	MIAMI	INB0458_02	PAW PAW CREEK	E. COLI
UPPER WABASH RIVER 5	51201040509	WABASH	INB0459_01	EEL RIVER	E. COLI
UPPER WABASH RIVER 5	51201040509	WABASH	INB0459_01	EEL RIVER	PCBS (FISH TISSUE)
UPPER WABASH RIVER 5	51201040509	WABASH	INB0459_02	EEL RIVER	E. COLI
UPPER WABASH RIVER 5	51201040509	WABASH	INB0459_02	EEL RIVER	PCBS (FISH TISSUE)
UPPER WABASH RIVER 5	51201040509	MIAMI		EEL RIVER	PCBS (FISH TISSUE)
UPPER WABASH RIVER 5	51201040509	MIAMI	INB0459_03	EEL RIVER	E. COLI
UPPER WABASH RIVER 5	51201040601	MIAMI	INB0461_01	EEL RIVER	PCBS (FISH TISSUE)
UPPER WABASH RIVER 5	51201040601	MIAMI	INB0461_T1005	FLOWERS CREEK	DISSOLVED OXYGEN
UPPER WABASH RIVER 5	51201040601	MIAMI	INB0461_T1005	FLOWERS CREEK	IMPAIRED BIOTIC COMMUNITIES
UPPER WABASH RIVER 5	51201040601	MIAMI	INB0461_T1005	FLOWERS CREEK	NUTRIENTS
UPPER WABASH RIVER 5	51201040603	MIAMI	INB0463_01	EEL RIVER	PCBS (FISH TISSUE)
UPPER WABASH RIVER 5	51201040603	MIAMI	INB0463_01	EEL RIVER	E. COLI
UPPER WABASH RIVER 5	51201040603	MIAMI	INB0463_02	EEL RIVER	E. COLI
UPPER WABASH RIVER 5	51201040603	MIAMI	INB0463_02	EEL RIVER	PCBS (FISH TISSUE)
UPPER WABASH RIVER 5	51201040603	MIAMI	INB0463_T1001	WASHONIS CREEK	E. COLI
UPPER WABASH RIVER 5	51201040603	MIAMI	INB0463_T1002	EEL RIVER - UNNAMED TRIBUTARY	E. COLI
UPPER WABASH RIVER 5	1201040603	MIAMI	INB0463_T1003	EEL RIVER - UNNAMED TRIBUTARY	E. COLI
UPPER WABASH RIVER 5	51201040701	CASS	INB0471_01	TWELVE MILE CREEK, EAST BRANCH	E. COLI
UPPER WABASH RIVER 5	51201040704	CASS	INB0474_02	EEL RIVER	PCBS (FISH TISSUE)
UPPER WABASH RIVER 5	51201040704	MIAMI	INB0474_T1008	EEL RIVER - UNNAMED TRIBUTARY	IMPAIRED BIOTIC COMMUNITIES
UPPER WABASH RIVER 5	51201040705	CASS	INB0475_01	EEL RIVER	PCBS (FISH TISSUE)
UPPER WABASH RIVER 5	51201040705	CASS	INB0475_01	EEL RIVER	FREE CYANIDE
UPPER WABASH RIVER 5	51201040705	CASS	INB0475_01	EEL RIVER	E. COLI
UPPER WABASH RIVER 5	51201040705	CASS	INB0475_02	EEL RIVER	PCBS (FISH TISSUE)
UPPER WABASH RIVER 5	51201040705	CASS	INB0475_T1001	MUD BRANCH	E. COLI
UPPER WABASH RIVER 5	51201040705	CASS	INB0475_T1002	EEL RIVER - UNNAMED TRIBUTARY	E. COLI
UPPER WABASH RIVER 5	51201040705	CASS	INB0475_T1003	SPRING CREEK	E. COLI
UPPER WABASH RIVER 5	5120104020020	WHITLEY	INB04P1032_00	BLUE LAKE	PHOSPHORUS
UPPER WABASH RIVER 5	5120104020030	WHITLEY	INB04P1033_00	LITTLE CEDAR LAKE	PHOSPHORUS
UPPER WABASH RIVER 5	5120104020030	WHITLEY	INB04P1035_00	SHRINER LAKE	IMPAIRED BIOTIC COMMUNITIES
UPPER WABASH RIVER 5	5120104030040	WHITLEY	INB04P1037_00	LARWILL LAKE	PHOSPHORUS
UPPER WABASH RIVER 5	5120104050020	KOSCIUSKO	INB04P1040_00	NORTH LITTLE LAKE	PHOSPHORUS
UPPER WABASH RIVER 5	5120104050020	KOSCIUSKO	INB04P1050_00	SILVER LAKE	PHOSPHORUS
UPPER WABASH RIVER 5	51201050103	CASS	INB0513_T1002	GALBREATH DITCH	IMPAIRED BIOTIC COMMUNITIES
UPPER WABASH RIVER 5	1201050104	CASS	INB0514_02	WABASH RIVER	PCBS (FISH TISSUE)

BASIN	HYDROLOGIC UNIT CODE	COUNTY	ASSESSMENT UNIT ID	ASSESSMENT UNIT NAME	CAUSE OF IMPAIRMENT
UPPER WABASH RIVER	51201050104	CASS	INB0514_T1007	GOOSE CREEK	E. COLI
UPPER WABASH RIVER	51201050104	CASS	INB0514_T1008	WABASH RIVER - UNNAMED TRIBUTARY	E. COLI
UPPER WABASH RIVER	51201050104	CASS	INB0514_T1009	WABASH RIVER - UNNAMED TRIBUTARY	E. COLI
UPPER WABASH RIVER	51201050104	CASS	INB0514_T1010	WABASH RIVER - UNNAMED TRIBUTARY	E. COLI
UPPER WABASH RIVER	51201050104	CASS	INB0514_T1011	WABASH RIVER - UNNAMED TRIBUTARY	E. COLI
UPPER WABASH RIVER	51201050104	CASS	INB0514_T1012	WABASH RIVER - UNNAMED TRIBUTARY	E. COLI
UPPER WABASH RIVER	51201050104	CASS	INB0514_T1013	WABASH RIVER - UNNAMED TRIBUTARY	E. COLI
UPPER WABASH RIVER	51201050104	CASS	INB0514_T1014	WABASH RIVER - UNNAMED TRIBUTARY	E. COLI
UPPER WABASH RIVER	51201050104	CASS	INB0514_T1015	GRANTS RUN	E. COLI
UPPER WABASH RIVER	51201050205	CARROLL	INB0525_01	ROCK CREEK	E. COLI
UPPER WABASH RIVER	51201050205	CARROLL	INB0525_T1004	ROCK CREEK - UNNAMED TRIBUTARY	E. COLI
UPPER WABASH RIVER	51201050206	CARROLL	INB0526_01	WABASH RIVER	PCBS (FISH TISSUE)
UPPER WABASH RIVER	51201050303	CARROLL	INB0533_01	WABASH RIVER	PCBS (FISH TISSUE)
UPPER WABASH RIVER	51201050303	CARROLL	INB0533_T1002	PLEASANT RUN	E. COLI
UPPER WABASH RIVER	51201050303	CARROLL	INB0533_T1003	TANNERY BRANCH	E. COLI
UPPER WABASH RIVER	51201050401	HOWARD	INB0541_01	DEER CREEK	NUTRIENTS
UPPER WABASH RIVER	51201050401	HOWARD	INB0541_01	DEER CREEK	E. COLI
UPPER WABASH RIVER	51201050401	HOWARD	INB0541_01	DEER CREEK	IMPAIRED BIOTIC COMMUNITIES
UPPER WABASH RIVER	51201050501	HOWARD	INB0551_01	LITTLE DEER CREEK	NUTRIENTS
UPPER WABASH RIVER	51201050501	HOWARD	INB0551_01	LITTLE DEER CREEK	E. COLI
UPPER WABASH RIVER	51201050501	HOWARD	INB0551_01	LITTLE DEER CREEK	IMPAIRED BIOTIC COMMUNITIES
UPPER WABASH RIVER	51201050503	CARROLL	INB0553_01	LITTLE DEER CREEK	E. COLI
UPPER WABASH RIVER	51201050504	CARROLL	INB0554_01	PAINT CREEK	E. COLI
UPPER WABASH RIVER	51201050504	CARROLL	INB0554_T1001	PRICE PLANK DITCH	E. COLI
UPPER WABASH RIVER	51201050504	CARROLL	INB0554_T1002	COHEE DITCH	E. COLI
UPPER WABASH RIVER	51201050506	CARROLL	INB0556_01	BACHELOR RUN	E. COLI
UPPER WABASH RIVER	51201050506	CARROLL	INB0556_T1001	KUNS DITCH	E. COLI
UPPER WABASH RIVER	51201050506	CARROLL	INB0556_T1002	SHIRAR DITCH	E. COLI
UPPER WABASH RIVER	51201050506	CARROLL	INB0556_T1003	BACHELOR RUN - UNNAMED TRIBUTARY	E. COLI
UPPER WABASH RIVER	51201050507	CASS	INB0557_01	DEER CREEK	E. COLI
UPPER WABASH RIVER	51201050507	CARROLL	INB0557_03	DEER CREEK	E. COLI
UPPER WABASH RIVER	51201050507	CARROLL	INB0557_03	DEER CREEK	PCBS (FISH TISSUE)
UPPER WABASH RIVER	51201050507	CARROLL	INB0557_T1005	DEER CREEK - UNNAMED TRIBUTARY	E. COLI
UPPER WABASH RIVER	51201050508	CARROLL	INB0558_01	DEER CREEK	E. COLI
UPPER WABASH RIVER	51201050508	CARROLL	INB0558_01	DEER CREEK	PCBS (FISH TISSUE)
UPPER WABASH RIVER	51201050508	CARROLL	INB0558_02	DEER CREEK	PCBS (FISH TISSUE)
UPPER WABASH RIVER	5120105050080	CARROLL	INB0558_T1008	DEER CREEK (AT CAMDEN)	E. COLI
UPPER WABASH RIVER	51201050601	CARROLL	INB0561_01	SUGAR CREEK	E. COLI
UPPER WABASH RIVER	51201050601	TIPPECANOE	INB0561_02	SUGAR CREEK	E. COLI
UPPER WABASH RIVER	51201050601	CARROLL	INB0561_T1001	SUGAR CREEK, BRANCH ONE	E. COLI
	51201050601	CARROLL	INB0561_T1002	HUGHES DITCH	E. COLI
UPPER WABASH RIVER	51201050601	CARROLL	INB0561_T1003	LITTLE SUGAR CREEK	E. COLI
	51201050601	TIPPECANOE	INB0561_T1004	SUGAR CREEK - UNNAMED TRIBUTARY	E. COLI
	51201050602	TIPPECANOE	INB0562_01	WABASH RIVER	PCBS (FISH TISSUE)
	51201050603	TIPPECANOE	INB0563_01	WABASH RIVER	IMPAIRED BIOTIC COMMUNITIES
	51201050603	TIPPECANOE	INB0563_01	WABASH RIVER	PCBS (FISH TISSUE)

BASIN HY	/DROLOGIC UNIT CODE	COUNTY	ASSESSMENT UNIT ID	ASSESSMENT UNIT NAME	CAUSE OF IMPAIRMENT
UPPER WABASH RIVER 512	201050603	CARROLL	INB0563_T1001	BUCK CREEK DITCH	IMPAIRED BIOTIC COMMUNITIES
UPPER WABASH RIVER 512	201050603	CARROLL	INB0563_T1001	BUCK CREEK DITCH	E. COLI
UPPER WABASH RIVER 512	201050603	TIPPECANOE	INB0563_T1002	BUCK CREEK	IMPAIRED BIOTIC COMMUNITIES
UPPER WABASH RIVER 512	201050603	TIPPECANOE	INB0563_T1002	BUCK CREEK	E. COLI
UPPER WABASH RIVER 512	201050603	TIPPECANOE	INB0563_T1003	BUCK CREEK - UNNAMED TRIBUTARY	E. COLI
UPPER WABASH RIVER 512	201050603	TIPPECANOE	INB0563_T1003	BUCK CREEK - UNNAMED TRIBUTARY	IMPAIRED BIOTIC COMMUNITIES
UPPER WABASH RIVER 512	201060103	NOBLE	INB0613_03	TIPPECANOE RIVER	NUTRIENTS
UPPER WABASH RIVER 512	201060103	NOBLE	INB0613_03	TIPPECANOE RIVER	E. COLI
UPPER WABASH RIVER 512	201060103	NOBLE	INB0613_03	TIPPECANOE RIVER	DISSOLVED OXYGEN
UPPER WABASH RIVER 512	201060104	KOSCIUSKO	INB0614_01	GRASSY CREEK	IMPAIRED BIOTIC COMMUNITIES
UPPER WABASH RIVER 512	201060105	WHITLEY	INB0615_T1001	GAFF DITCH	E. COLI
UPPER WABASH RIVER 512	201060105	WHITLEY	INB0615_T1001	GAFF DITCH	IMPAIRED BIOTIC COMMUNITIES
UPPER WABASH RIVER 512	201060202	KOSCIUSKO	INB0622_01	DEEDS CREEK	E. COLI
UPPER WABASH RIVER 512	201060205	KOSCIUSKO	INB0625_01	TIPPECANOE RIVER	PCBS (FISH TISSUE)
UPPER WABASH RIVER 512	201060205	KOSCIUSKO	INB0625_02	TIPPECANOE RIVER	PCBS (FISH TISSUE)
UPPER WABASH RIVER 512	201060301	KOSCIUSKO	INB0631_T1001	SLOAN DITCH	E. COLI
UPPER WABASH RIVER 512	201060302	KOSCIUSKO	INB0632_01	TIPPECANOE RIVER	E. COLI
UPPER WABASH RIVER 512	201060302	KOSCIUSKO	INB0632_01	TIPPECANOE RIVER	PCBS (FISH TISSUE)
UPPER WABASH RIVER 512	201060305	MARSHALL	INB0635_01	TIPPECANOE RIVER	E. COLI
UPPER WABASH RIVER 512	201060305	MARSHALL	INB0635_01	TIPPECANOE RIVER	PCBS (FISH TISSUE)
UPPER WABASH RIVER 512	201060305	MARSHALL	INB0635_02	TIPPECANOE RIVER	PCBS (FISH TISSUE)
UPPER WABASH RIVER 512	201060305	KOSCIUSKO	INB0635_T1003	EASTERDAY DITCH	E. COLI
UPPER WABASH RIVER 512	201060401	MARSHALL	INB0641_01	TIPPECANOE RIVER	PCBS (FISH TISSUE)
UPPER WABASH RIVER 512	201060402	MARSHALL	INB0642_01	OUTLET CREEK	E. COLI
UPPER WABASH RIVER 512	201060402	MARSHALL	INB0642_T1004	DEER CREEK	E. COLI
UPPER WABASH RIVER 512	20106040030	MARSHALL	INB0643_T1006	OUTLET CREEK-UNNAMED TRIBUTARY	E. COLI
UPPER WABASH RIVER 512	201060405	MARSHALL	INB0645_01	TIPPECANOE RIVER	E. COLI
UPPER WABASH RIVER 512	201060405	MARSHALL	INB0645_01	TIPPECANOE RIVER	PCBS (FISH TISSUE)
UPPER WABASH RIVER 512	201060405	MARSHALL	INB0645_T1002	CRAUDER DITCH	PCBS (FISH TISSUE)
UPPER WABASH RIVER 512	201060405	MARSHALL	INB0645_T1002	CRAUDER DITCH	E. COLI
UPPER WABASH RIVER 512	201060406	FULTON	INB0646_01	TIPPECANOE RIVER	PCBS (FISH TISSUE)
UPPER WABASH RIVER 512	201060409	FULTON	INB0649_01	TIPPECANOE RIVER	PCBS (FISH TISSUE)
UPPER WABASH RIVER 512	201060409	FULTON	INB0649_01	TIPPECANOE RIVER	E. COLI
UPPER WABASH RIVER 512	201060501	FULTON	INB0651_T1001	ROBBINS DITCH	E. COLI
UPPER WABASH RIVER 512	201060501	FULTON	INB0651_T1001	ROBBINS DITCH	IMPAIRED BIOTIC COMMUNITIES
UPPER WABASH RIVER 512	201060502	FULTON	INB0652_02	MILL CREEK	IMPAIRED BIOTIC COMMUNITIES
UPPER WABASH RIVER 512	201060503	FULTON	INB0653_T1004	SMITH DITCH	IMPAIRED BIOTIC COMMUNITIES
UPPER WABASH RIVER 512	201060504	FULTON	INB0654_01	MUD CREEK	IMPAIRED BIOTIC COMMUNITIES
UPPER WABASH RIVER 512	201060504	FULTON	INB0654_T1001	NEFF DITCH	IMPAIRED BIOTIC COMMUNITIES
UPPER WABASH RIVER 512	201060504	FULTON	INB0654_T1001A	NEFF DITCH- UNNAMED TRIBUTARY	IMPAIRED BIOTIC COMMUNITIES
UPPER WABASH RIVER 512	201060504	FULTON	INB0654_T1002	BAKER DITCH	IMPAIRED BIOTIC COMMUNITIES
UPPER WABASH RIVER 512	201060504	FULTON	INB0654_T1003	WALTERS DITCH	IMPAIRED BIOTIC COMMUNITIES
UPPER WABASH RIVER 512	201060505	FULTON	INB0655_01	GRUBE DITCH	E. COLI
UPPER WABASH RIVER 512	201060505	FULTON	INB0655_02	WILSON DITCH	E. COLI
UPPER WABASH RIVER 512	201060505	FULTON	INB0655_T1001	STEINKE DITCH	E. COLI
UPPER WABASH RIVER 512	201060505	FULTON	INB0655_T1002	ARM NO 2	E. COLI

BASIN	HYDROLOGIC UNIT CODE	COUNTY	ASSESSMENT UNIT ID	ASSESSMENT UNIT NAME	CAUSE OF IMPAIRMENT
	51201060505	FULTON		KERSEY DITCH	E. COLI
	51201060506	FULTON	_	COLLINS DITCH	E. COLI
	51201060507		_	MUD CREEK - CESSNA DITCH	E. COLI
	51201060507	FULTON	INB0657_T1013	TILDEN DITCH	IMPAIRED BIOTIC COMMUNITIES
	51201060509	FULTON	INB0659_01	TIPPECANOE RIVER	E. COLI
	51201060509	FULTON	INB0659_02	TIPPECANOE RIVER	PCBS (FISH TISSUE)
	51201060509	FULTON	INB0659_02	TIPPECANOE RIVER	E. COLI
UPPER WABASH RIVER	51201060509			MCMAHAN DITCH	E. COLI
	51201060509	FULTON	_	BLAIR DITCH	E. COLI
UPPER WABASH RIVER	51201060601	FULTON	_	WILSON DITCH	E. COLI
UPPER WABASH RIVER	51201060601	FULTON	INB0661_T1004	COLLINS DITCH	E. COLI
UPPER WABASH RIVER	51201060602	STARKE	INB0662_01	HOUSE DITCH	DISSOLVED OXYGEN
UPPER WABASH RIVER	51201060602	STARKE	INB0662_01	HOUSE DITCH	E. COLI
UPPER WABASH RIVER	51201060602	STARKE	INB0662_01	HOUSE DITCH	IMPAIRED BIOTIC COMMUNITIES
UPPER WABASH RIVER	51201060602	STARKE	INB0662_T1001	MCGAFFEY BRANCH	IMPAIRED BIOTIC COMMUNITIES
UPPER WABASH RIVER	51201060602	STARKE	INB0662_T1002	CHAPMAN ARM	IMPAIRED BIOTIC COMMUNITIES
UPPER WABASH RIVER	51201060602	STARKE	INB0662_T1004	JAMES DITCH	IMPAIRED BIOTIC COMMUNITIES
UPPER WABASH RIVER	51201060603	FULTON	INB0663_01	TIPPECANOE RIVER	PCBS (FISH TISSUE)
UPPER WABASH RIVER	51201060603	FULTON	INB0663_01	TIPPECANOE RIVER	E. COLI
UPPER WABASH RIVER	51201060603	PULASKI	INB0663_02	TIPPECANOE RIVER	PCBS (FISH TISSUE)
UPPER WABASH RIVER	51201060604	PULASKI	INB0664_01	TIPPECANOE RIVER	PCBS (FISH TISSUE)
UPPER WABASH RIVER	51201060604	PULASKI	INB0664_01	TIPPECANOE RIVER	E. COLI
UPPER WABASH RIVER	51201060604	PULASKI	INB0664_T1001	SCHEUER DITCH	E. COLI
UPPER WABASH RIVER	51201060604	STARKE	INB0664_T1002	BARTEE DITCH	DISSOLVED OXYGEN
UPPER WABASH RIVER	51201060604	STARKE	INB0664_T1002	BARTEE DITCH	E. COLI
UPPER WABASH RIVER	51201060604	STARKE	INB0664_T1002	BARTEE DITCH	IMPAIRED BIOTIC COMMUNITIES
UPPER WABASH RIVER	51201060604	STARKE	INB0664_T1003	TAYLOR DITCH	E. COLI
UPPER WABASH RIVER	51201060606	PULASKI	INB0666_01	TIPPECANOE RIVER	PCBS (FISH TISSUE)
	51201060607		INB0667_01	MARSH DITCH	E. COLI
UPPER WABASH RIVER	51201060608	PULASKI	INB0668_01	TIPPECANOE RIVER	PCBS (FISH TISSUE)
UPPER WABASH RIVER	51201060608	PULASKI	INB0668_01	TIPPECANOE RIVER	E. COLI
UPPER WABASH RIVER	51201060608	PULASKI	INB0668_02	TIPPECANOE RIVER	E. COLI
	51201060608	PULASKI	INB0668_02	TIPPECANOE RIVER	PCBS (FISH TISSUE)
	51201060702		_	MILL CREEK	E. COLI
	51201060702	FULTON	_	OLMSTEAD DITCH	E. COLI
	51201060702		_	CALLAHAN DITCH	E. COLI
	51201060704	PULASKI	INB0675_01	MILL CREEK	E. COLI
	51201060705	PULASKI	INB0675_T1005	MILL CREEK - UNNAMED TRIBUTARY	E. COLI
	51201060705	PULASKI	_	GRAFFIS DITCH	E. COLI
	51201060705	PULASKI	_	PRATHER DITCH	E. COLI
	51201060801	FULTON	INB0681_T1002		E. COLI
	51201060801	FULTON	INB0681_T1002	TRAVERS DITCH	IMPAIRED BIOTIC COMMUNITIES
	51201060803	CASS	INB0683_01	LITTLE INDIAN CREEK	E. COLI
	51201060803	CASS	INB0683_01	LITTLE INDIAN CREEK	IMPAIRED BIOTIC COMMUNITIES
	51201060901	PULASKI	_	AGNEW DITCH	E. COLI
UPPER WABASH RIVER	51201060901	PULASKI	INB0691_T1003	MOSS DITCH	E. COLI

BASIN HY	DROLOGIC UNIT CODE	COUNTY	ASSESSMENT UNIT ID	ASSESSMENT UNIT NAME	CAUSE OF IMPAIRMENT
UPPER WABASH RIVER 512	201060901	PULASKI	INB0691_T1004	SMITH DITCH	E. COLI
UPPER WABASH RIVER 512	201060902	PULASKI	INB0692_01	MUD CREEK	IMPAIRED BIOTIC COMMUNITIES
UPPER WABASH RIVER 512	201060902	PULASKI	INB0692_T1004	HOFFMAN DITCH	IMPAIRED BIOTIC COMMUNITIES
UPPER WABASH RIVER 512	201060903	PULASKI	INB0693_01	TIPPECANOE RIVER	PCBS (FISH TISSUE)
UPPER WABASH RIVER 512	201060903	PULASKI	INB0693_02	TIPPECANOE RIVER	IMPAIRED BIOTIC COMMUNITIES
UPPER WABASH RIVER 512	201060903	PULASKI	INB0693_02	TIPPECANOE RIVER	PCBS (FISH TISSUE)
UPPER WABASH RIVER 512	201060903	PULASKI	INB0693_T1001	GISE DITCH	E. COLI
UPPER WABASH RIVER 512	201060904	PULASKI	INB0694_01	TIPPECANOE RIVER	PCBS (FISH TISSUE)
UPPER WABASH RIVER 512	201061001	STARKE	INB06A1_01	SCHOLTZ DITCH	E. COLI
UPPER WABASH RIVER 512	201061001	STARKE	INB06A1_T1001	WEST ARM	E. COLI
UPPER WABASH RIVER 512	201061001	PULASKI	INB06A1_T1002	SCHOLTZ DITCH - UNNAMED TRIBUTARY	E. COLI
UPPER WABASH RIVER 512	201061001	PULASKI	INB06A1_T1003	ECKERT DITCH	E. COLI
UPPER WABASH RIVER 512	201061001	PULASKI	INB06A1_T1004	SELMER DITCH	E. COLI
UPPER WABASH RIVER 512	201061001	PULASKI	INB06A1_T1006	STROMBERG-TETZLOFF DITCH	E. COLI
UPPER WABASH RIVER 512	201061001	PULASKI	INB06A1_T1007	MCCAULIFF DITCH	E. COLI
UPPER WABASH RIVER 512	201061001	PULASKI	INB06A1_T1008	STEFFEL DITCH	IMPAIRED BIOTIC COMMUNITIES
UPPER WABASH RIVER 512	201061001	PULASKI	INB06A1_T1008	STEFFEL DITCH	E. COLI
UPPER WABASH RIVER 512	201061002	PULASKI	INB06A2_03	BIG MONON DITCH	E. COLI
UPPER WABASH RIVER 512	201061002	STARKE	INB06A2_T1005	SHARP DITCH	E. COLI
UPPER WABASH RIVER 512	201061002	PULASKI	INB06A2_T1006	BIG MONON DITCH - UNNAMED TRIBUTARY	E. COLI
UPPER WABASH RIVER 512	201061002	PULASKI	INB06A2_T1007	BIG MONON DITCH - UNNAMED TRIBUTARY	E. COLI
UPPER WABASH RIVER 512	201061002	PULASKI	INB06A2_T1009	EMMETT DITCH	E. COLI
UPPER WABASH RIVER 512	201061002	PULASKI	INB06A2_T1010	DRESSLER DITCH	E. COLI
UPPER WABASH RIVER 512	201061002	PULASKI	INB06A2_T1011	BIG MONON DITCH - UNNAMED TRIBUTARY	E. COLI
UPPER WABASH RIVER 512	201061003	PULASKI	INB06A3_01	BIG MONON DITCH	E. COLI
UPPER WABASH RIVER 512	201061003	PULASKI	INB06A3_T1001	THOMPSON DITCH	E. COLI
UPPER WABASH RIVER 512	201061003	PULASKI	INB06A3_T1002	THOMPSON DITCH - UNNAMED TRIBUTARY	E. COLI
UPPER WABASH RIVER 512	201061003	PULASKI	INB06A3_T1003	HUNTER BRANCH	E. COLI
UPPER WABASH RIVER 512	201061003	PULASKI	INB06A3_T1004	THOMPSON DITCH - UNNAMED TRIBUTARY	E. COLI
UPPER WABASH RIVER 512	201061003	STARKE	INB06A3_T1005	THOMPSON BRANCH	E. COLI
UPPER WABASH RIVER 512	201061003	PULASKI	INB06A3_T1006	STELTER DITCH	E. COLI
UPPER WABASH RIVER 512	201061003	PULASKI	INB06A3_T1007	KOEPKE DITCH	E. COLI
UPPER WABASH RIVER 512	201061004	PULASKI	INB06A4_01	BIG MONON DITCH	E. COLI
UPPER WABASH RIVER 512	201061004	PULASKI	INB06A4_T1001	LIZENRY DITCH	E. COLI
UPPER WABASH RIVER 512	201061005	PULASKI	INB06A5_01	ANTRIM DITCH	E. COLI
UPPER WABASH RIVER 512	201061005	PULASKI	INB06A5_T1001	ANTRIM DITCH - UNNAMED TRIBUTARY	E. COLI
UPPER WABASH RIVER 512	201061005	JASPER	INB06A5_T1002	ANTRIM DITCH - UNNAMED TRIBUTARY	E. COLI
UPPER WABASH RIVER 512	201061005	PULASKI	INB06A5_T1003	ANTRIM DITCH - UNNAMED TRIBUTARY	E. COLI
UPPER WABASH RIVER 512	201061005	PULASKI	INB06A5_T1004	ANTHONY DITCH	E. COLI
UPPER WABASH RIVER 512	201061005	PULASKI	INB06A5_T1005	MADAUS DITCH	E. COLI
UPPER WABASH RIVER 512	201061005	PULASKI	INB06A5_T1006	COX DITCH	E. COLI
UPPER WABASH RIVER 512	201061005	PULASKI	INB06A5_T1007	DUNKER DITCH	E. COLI
UPPER WABASH RIVER 512	201061006	PULASKI	INB06A6_01	MOSLEY DITCH	E. COLI
UPPER WABASH RIVER 512	201061006	PULASKI	INB06A6_T1001	HANSELL DITCH	E. COLI
UPPER WABASH RIVER 512	201061006	PULASKI	INB06A6_T1002	MOSLEY BRANCH	E. COLI
UPPER WABASH RIVER 512	201061007	PULASKI	INB06A7_01	BIG MONON DITCH	E. COLI

BASIN	HYDROLOGIC UNIT CODE	COUNTY	ASSESSMENT UNIT ID	ASSESSMENT UNIT NAME	CAUSE OF IMPAIRMENT
UPPER WABASH RIVER	51201061007	PULASKI	INB06A7_T1001	TIEDE DITCH	E. COLI
UPPER WABASH RIVER	51201061007	PULASKI	INB06A7_T1002	BIG MONON DITCH - UNNAMED TRIBUTARY	E. COLI
UPPER WABASH RIVER	51201061007	PULASKI	INB06A7_T1003	STEIN DITCH	E. COLI
UPPER WABASH RIVER	51201061007	PULASKI	INB06A7_T1004	MALCHOW DITCH	E. COLI
UPPER WABASH RIVER	51201061007	PULASKI	INB06A7_T1005	HUBBELL DITCH	E. COLI
UPPER WABASH RIVER	51201061007	PULASKI	INB06A7_T1007	BIG MONON DITCH - UNNAMED TRIBUTARY	E. COLI
UPPER WABASH RIVER	51201061008	WHITE	INB06A9_01	BIG MONON DITCH	E. COLI
UPPER WABASH RIVER	51201061008	WHITE	INB06A9_01	BIG MONON DITCH	IMPAIRED BIOTIC COMMUNITIES
UPPER WABASH RIVER	51201061008	PULASKI	INB06A9_T1001	BIG MONON DITCH - UNNAMED TRIBUTARY	E. COLI
UPPER WABASH RIVER	51201061008	PULASKI	INB06A9_T1001	BIG MONON DITCH - UNNAMED TRIBUTARY	IMPAIRED BIOTIC COMMUNITIES
UPPER WABASH RIVER	51201061008	PULASKI	INB06A9_T1002	BIG MONON DITCH - UNNAMED TRIBUTARY	IMPAIRED BIOTIC COMMUNITIES
UPPER WABASH RIVER	51201061008	PULASKI	INB06A9_T1002	BIG MONON DITCH - UNNAMED TRIBUTARY	E. COLI
UPPER WABASH RIVER	51201061008	PULASKI	INB06A9_T1003	BIG MONON DITCH - UNNAMED TRIBUTARY	E. COLI
UPPER WABASH RIVER	51201061008	PULASKI	INB06A9_T1003	BIG MONON DITCH - UNNAMED TRIBUTARY	IMPAIRED BIOTIC COMMUNITIES
UPPER WABASH RIVER	51201061101	WHITE	INB06B1_01	MCKILLIP DITCH	DISSOLVED OXYGEN
UPPER WABASH RIVER	51201061101	WHITE	INB06B1_01	MCKILLIP DITCH	E. COLI
UPPER WABASH RIVER	51201061101	WHITE	INB06B1_01	MCKILLIP DITCH	IMPAIRED BIOTIC COMMUNITIES
UPPER WABASH RIVER	51201061101	WHITE	INB06B1_01	MCKILLIP DITCH	NUTRIENTS
UPPER WABASH RIVER	51201061201	PULASKI	INB06C1_01	TIPPECANOE RIVER	PCBS (FISH TISSUE)
UPPER WABASH RIVER	51201061201	PULASKI	INB06C1_T1001	SWINGLE DITCH	E. COLI
UPPER WABASH RIVER	51201061201	WHITE	INB06C1_T1002	WELTZIN DITCH	IMPAIRED BIOTIC COMMUNITIES
UPPER WABASH RIVER	51201061201	WHITE	INB06C1_T1003	ACKERMAN-HEADLEE DITCH	IMPAIRED BIOTIC COMMUNITIES
UPPER WABASH RIVER	51201061202	WHITE	INB06C2_01	TIPPECANOE RIVER	PCBS (FISH TISSUE)
UPPER WABASH RIVER	51201061202	WHITE	INB06C2_T1001	HARP DITCH	E. COLI
UPPER WABASH RIVER	51201061202	PULASKI	INB06C2_T1002	HARP DITCH - UNNAMED TRIBUTARY	E. COLI
UPPER WABASH RIVER	51201061202	WHITE	INB06C2_T1003	TIPPECANOE RIVER - UNNAMED TRIBUARY	E. COLI
UPPER WABASH RIVER	51201061202	WHITE	INB06C2_T1004	TIPPECANOE RIVER - UNNAMED TRIBUARY	E. COLI
UPPER WABASH RIVER	51201061207	WHITE	INB06C7_01	HONEY CREEK	IMPAIRED BIOTIC COMMUNITIES
UPPER WABASH RIVER	51201061207	WHITE	INB06C7_01	HONEY CREEK	TOTAL MERCURY (FISH TISSUE)
UPPER WABASH RIVER	51201061208	WHITE	INB06C8_01	TIPPECANOE RIVER	NUTRIENTS
UPPER WABASH RIVER	51201061208	WHITE	INB06C8_01	TIPPECANOE RIVER	PCBS (FISH TISSUE)
	51201061301	WHITE	INB06D1 02	PIKE CREEK	PCBS (FISH TISSUE)
	51201061301	WHITE	INB06D1_T1009	HOUSTON DITCH	PCBS (FISH TISSUE)
	51201061301	WHITE	INB06D1_T1010	PIKE CREEK - UNNAMED TRIBUTARY	PCBS (FISH TISSUE)
UPPER WABASH RIVER	51201061301	WHITE	INB06D1_T1011	SUITS DITCH	PCBS (FISH TISSUE)
	51201061304	WHITE	INB06D4_01	TIPPECANOE RIVER	PCBS (FISH TISSUE)
	51201061305	WHITE	INB06D5_01	BIG CREEK	E. COLI
	51201061305	WHITE	INB06D6_01	SPRING CREEK	E. COLI
	51201061306	WHITE	INB06D6_T1001	EMERGE DITCH	E. COLI
	51201061306	WHITE	INB06D6_T1001A	EMERGE DITCH - UNNAMED TRIBUTARY	E. COLI
	51201061307	WHITE	INB06D7_T1001	MYERS DITCH	DISSOLVED OXYGEN
	51201061307	WHITE	INB06D7_T1001	MYERS DITCH	IMPAIRED BIOTIC COMMUNITIES
	51201061309	TIPPECANOE	INB06D9_01	TIPPECANOE RIVER	PCBS (FISH TISSUE)
	5120106010010	WHITLEY	INB06P1001_00	CROOKED LAKE	IMPAIRED BIOTIC COMMUNITIES
	5120106010080	KOSCIUSKO	INB06P1002 00	TIPPECANOE LAKE	PCBS (FISH TISSUE)
5 2		KOSCIUSKO			IMPAIRED BIOTIC COMMUNITIES

BASIN H	IYDROLOGIC UNIT CODE	COUNTY	ASSESSMENT UNIT ID	ASSESSMENT UNIT NAME	CAUSE OF IMPAIRMENT
UPPER WABASH RIVER 5	120106020040	KOSCIUSKO	INB06P1005_00	PIKE LAKE	PCBS (FISH TISSUE)
UPPER WABASH RIVER 5	120106020040	KOSCIUSKO	INB06P1005_00	PIKE LAKE	PHOSPHORUS
UPPER WABASH RIVER 5	120106020060	KOSCIUSKO	INB06P1007_00	WINONA LAKE	PCBS (FISH TISSUE)
UPPER WABASH RIVER 5	120106020080	KOSCIUSKO	INB06P1008_00	CENTER LAKE	PHOSPHORUS
UPPER WABASH RIVER 5	120106050020	FULTON	INB06P1016_00	LAKE MANITOU	PHOSPHORUS
UPPER WABASH RIVER 5	120106060010	MARSHALL	INB06P1019_00	MAXINKUCKEE, LAKE	PCBS (FISH TISSUE)
UPPER WABASH RIVER 5	120106060010	MARSHALL	INB06P1019_00	MAXINKUCKEE, LAKE	TOTAL MERCURY (FISH TISSUE)
UPPER WABASH RIVER 5	120106120110	WHITE	INB06P1033_00	LAKE SHAFER	E. COLI
UPPER WABASH RIVER 5	120106010070	KOSCIUSKO	INB06P1035_00	LITTLE BARBEE LAKE	TOTAL MERCURY (FISH TISSUE)
UPPER WABASH RIVER 5	120106010040	KOSCIUSKO	INB06P1046_00	THE BACKWATERS	PHOSPHORUS
UPPER WABASH RIVER 5	120106010030	NOBLE	INB06P1048_00	BAUGHER LAKE	PHOSPHORUS
UPPER WABASH RIVER 5	120106010010	NOBLE	INB06P1049_00	BIG LAKE	PHOSPHORUS
UPPER WABASH RIVER 5	120106010070	KOSCIUSKO	INB06P1050_00	BIG BARBEE LAKE	PHOSPHORUS
UPPER WABASH RIVER 5	120106010020	WHITLEY	INB06P1053_00	GOOSE LAKE	PHOSPHORUS
UPPER WABASH RIVER 5	120106010080	KOSCIUSKO	INB06P1056_00	JAMES LAKE	IMPAIRED BIOTIC COMMUNITIES
UPPER WABASH RIVER 5	120106010010	WHITLEY	INB06P1059_00	LITTLE CROOKED LAKE	PHOSPHORUS
UPPER WABASH RIVER 5	120106010020	WHITLEY	INB06P1060_00	LOON LAKE	PHOSPHORUS
UPPER WABASH RIVER 5	120106010080	KOSCIUSKO	INB06P1063_00	OSWEGO LAKE	IMPAIRED BIOTIC COMMUNITIES
UPPER WABASH RIVER 5	120106010070	KOSCIUSKO	INB06P1067_00	SECHRIST LAKE	IMPAIRED BIOTIC COMMUNITIES
UPPER WABASH RIVER 5	120106010050	WHITLEY	INB06P1069_00	TROY CEDAR LAKE	PHOSPHORUS
UPPER WABASH RIVER 5	120106020030	KOSCIUSKO	INB06P1071_00	LITTLE CHAPMAN LAKE	PHOSPHORUS
UPPER WABASH RIVER 5	120106020040	KOSCIUSKO	INB06P1072_00	LITTLE PIKE LAKE	PHOSPHORUS
UPPER WABASH RIVER 5	120106030030	KOSCIUSKO	INB06P1073_00	CALDWELL LAKE	PHOSPHORUS
UPPER WABASH RIVER 5	120106030040	KOSCIUSKO	INB06P1077_00	PALESTINE LAKE	PCBS (FISH TISSUE)
UPPER WABASH RIVER 5	120106030040	KOSCIUSKO	INB06P1077_00	PALESTINE LAKE	PHOSPHORUS
UPPER WABASH RIVER 5	120106040050	KOSCIUSKO	INB06P1078_00	BEAVER DAM LAKE	PHOSPHORUS
UPPER WABASH RIVER 5	120106050050	FULTON	INB06P1086_00	SOUTH MUD LAKE	PHOSPHORUS
UPPER WABASH RIVER 5	120106060080	FULTON	INB06P1090_00	BRUCE LAKE	PHOSPHORUS
UPPER WABASH RIVER 5	120106140020	CARROLL	INB06P1092_00	FREEMAN, LAKE	PCBS (FISH TISSUE)
UPPER WABASH RIVER 5	120106010010	NOBLE	INB06P1100_00	CRANE LAKE	PHOSPHORUS
UPPER WABASH RIVER 5	1201070103	TIPTON	INB0713_01	TURKEY CREEK	NUTRIENTS
UPPER WABASH RIVER 5	1201070103	TIPTON	INB0713_01	TURKEY CREEK	DISSOLVED OXYGEN
UPPER WABASH RIVER 5	1201070103	TIPTON	INB0713_T1001	TURKEY CREEK - UNNAMED TRIBUTARY	E. COLI
UPPER WABASH RIVER 5	1201070103	TIPTON	INB0713_T1002	TURKEY CREEK - UNNAMED TRIBUTARY	E. COLI
UPPER WABASH RIVER 5	1201070103	TIPTON	INB0713_T1003	TURKEY CREEK - UNNAMED TRIBUTARY	E. COLI
UPPER WABASH RIVER 5	1201070104	GRANT	INB0714_T1005	WILDCAT CREEK - UNNAMED TRIBUTARY	E. COLI
UPPER WABASH RIVER 5	1201070104	TIPTON	INB0714_T1007	WILDCAT CREEK - UNNAMED TRIBUTARY	E. COLI
UPPER WABASH RIVER 5	1201070106	HOWARD	INB0716_T1002	WILDCAT CREEK - UNNAMED TRIBUTARY	E. COLI
UPPER WABASH RIVER 5	1201070106	HOWARD	INB0716_T1003	WILDCAT CREEK - UNNAMED TRIBUTARY	E. COLI
UPPER WABASH RIVER 5	1201070106	TIPTON	INB0716_T1004	WILDCAT CREEK - UNNAMED TRIBUTARY	E. COLI
UPPER WABASH RIVER 5	1201070107	HOWARD	INB0717_01	WILDCAT CREEK	PCBS (FISH TISSUE)
UPPER WABASH RIVER 5	1201070107	HOWARD	INB0717_T1009	WILDCAT CREEK - UNNAMED TRIBUTARY	E. COLI
UPPER WABASH RIVER 5	1201070107	HOWARD	INB0717_T1010	WILDCAT CREEK - UNNAMED TRIBUTARY	E. COLI
UPPER WABASH RIVER 5	1201070107	HOWARD	INB0717_T1011	WILDCAT CREEK - UNNAMED TRIBUTARY	E. COLI
UPPER WABASH RIVER 5	1201070108	HOWARD	INB0718_02	KOKOMO CREEK	PCBS (FISH TISSUE)
UPPER WABASH RIVER 5	1201070108	HOWARD	INB0718_T1006	KOKOMO CREEK - UNNAMED TRIBUTARY	E. COLI

BASIN	HYDROLOGIC UNIT CODE	COUNTY	ASSESSMENT UNIT ID	ASSESSMENT UNIT NAME	CAUSE OF IMPAIRMENT
UPPER WABASH RIVER	51201070109	HOWARD	INB0719_01	WILDCAT CREEK	PCBS (FISH TISSUE)
UPPER WABASH RIVER	51201070202	CARROLL	INB0722_T1013	MIDDLE FORK BRANCH - SCOFIELD DITCH	DISSOLVED OXYGEN
UPPER WABASH RIVER	51201070204	CARROLL	INB0724_T1001	WILDCAT CREEK, MIDDLE FORK - UNNAMED TRIBUTARY	E. COLI
UPPER WABASH RIVER	51201070205	TIPPECANOE	INB0725_02	WILDCAT CREEK, MIDDLE FORK	PCBS (FISH TISSUE)
UPPER WABASH RIVER	51201070205	TIPPECANOE	INB0725_02A	WILDCAT CREEK, MIDDLE FORK - UNNAMED TRIBUTARY	PCBS (FISH TISSUE)
UPPER WABASH RIVER	51201070103	TIPTON	INB0731_01	TURKEY CREEK	AMMONIA
UPPER WABASH RIVER	51201070103	TIPTON	INB0731_01	TURKEY CREEK	CHLORIDE
UPPER WABASH RIVER	51201070103	TIPTON	INB0731_01	TURKEY CREEK	DISSOLVED OXYGEN
UPPER WABASH RIVER	51201070302	CLINTON	INB0732_01	KILMORE CREEK	DISSOLVED OXYGEN
UPPER WABASH RIVER	51201070302	CLINTON	INB0732_01	KILMORE CREEK	NUTRIENTS
UPPER WABASH RIVER	51201070302	TIPTON	INB0732_T1001	SHANTY CREEK	IMPAIRED BIOTIC COMMUNITIES
UPPER WABASH RIVER	51201070304	CLINTON	INB0734_03	WILDCAT CREEK, SOUTH FORK	DISSOLVED OXYGEN
UPPER WABASH RIVER	51201070304	CLINTON	INB0734_03	WILDCAT CREEK, SOUTH FORK	PCBS (FISH TISSUE)
UPPER WABASH RIVER	51201070304	CLINTON	INB0734_04	TALBERT DITCH	DISSOLVED OXYGEN
UPPER WABASH RIVER	51201070307	CLINTON	INB0737_T1004	LICK RUN	DISSOLVED OXYGEN
UPPER WABASH RIVER	51201070307	CLINTON	INB0737_T1004	LICK RUN	IMPAIRED BIOTIC COMMUNITIES
UPPER WABASH RIVER	51201070308	CLINTON	INB0738_01	WILDCAT CREEK, SOUTH FORK	E. COLI
UPPER WABASH RIVER	51201070308	CLINTON	INB0738_01	WILDCAT CREEK, SOUTH FORK	PCBS (FISH TISSUE)
UPPER WABASH RIVER	51201070308	CLINTON	INB0738_02	WILDCAT CREEK, SOUTH FORK	PCBS (FISH TISSUE)
UPPER WABASH RIVER	51201070308	CLINTON	INB0738_03	WILDCAT CREEK, SOUTH FORK - UNNAMED TRIBUTARY	PCBS (FISH TISSUE)
UPPER WABASH RIVER	51201070310	TIPPECANOE	INB073A_01	WILDCAT CREEK, SOUTH FORK	PCBS (FISH TISSUE)
UPPER WABASH RIVER	51201070311	TIPPECANOE	INB073B_01	WILDCAT CREEK, SOUTH FORK	PCBS (FISH TISSUE)
UPPER WABASH RIVER	51201070311	TIPPECANOE	INB073B_02	WILDCAT CREEK, SOUTH FORK	PCBS (FISH TISSUE)
UPPER WABASH RIVER	51201070401	HOWARD	INB0741_03	WILDCAT CREEK, LITTLE, EAST FORK	PCBS (FISH TISSUE)
UPPER WABASH RIVER	51201070401	HOWARD	INB0741_04	WILDCAT CREEK, LITTLE, WEST FORK	PCBS (FISH TISSUE)
UPPER WABASH RIVER	51201070401	TIPTON	INB0741_T1006	KELLY DITCH	DISSOLVED OXYGEN
UPPER WABASH RIVER	51201070401	TIPTON	INB0741_T1006	KELLY DITCH	NUTRIENTS
UPPER WABASH RIVER	51201070401	TIPTON	INB0741_T1006	KELLY DITCH	PCBS (FISH TISSUE)
UPPER WABASH RIVER	51201070402	HOWARD	INB0742_04	LITTLE WILDCAT CREEK	NUTRIENTS
UPPER WABASH RIVER	51201070403	HOWARD	INB0743_04	WILDCAT CREEK	PCBS (FISH TISSUE)
UPPER WABASH RIVER	51201070405	HOWARD	INB0745_04	WILDCAT CREEK	PCBS (FISH TISSUE)
UPPER WABASH RIVER	51201070405	HOWARD	INB0745_04	WILDCAT CREEK	IMPAIRED BIOTIC COMMUNITIES
UPPER WABASH RIVER	51201070405	HOWARD	INB0745_T1008	WILDCAT CREEK - UNNAMED TRIBUTARY	IMPAIRED BIOTIC COMMUNITIES
UPPER WABASH RIVER	51201070406	HOWARD	INB0746_03	WILDCAT CREEK	PCBS (FISH TISSUE)
UPPER WABASH RIVER	51201070406	CARROLL	INB0746_03A	WILDCAT CREEK - UNNAMED TRIBUTARY	E. COLI
UPPER WABASH RIVER	51201070406	CARROLL	INB0746_03B	WILDCAT CREEK - UNNAMED TRIBUTARY	E. COLI
UPPER WABASH RIVER	51201070406	CARROLL	INB0746_03C	WILDCAT CREEK - UNNAMED TRIBUTARY	E. COLI
UPPER WABASH RIVER	51201070407	CARROLL	INB0747_01	WILDCAT CREEK	PCBS (FISH TISSUE)
UPPER WABASH RIVER	51201070407	CARROLL	INB0747_T1005	WILDCAT CREEK - UNNAMED TRIBUTARY	PCBS (FISH TISSUE)
UPPER WABASH RIVER	51201070408	CARROLL	INB0748_01	WILDCAT CREEK	PCBS (FISH TISSUE)
UPPER WABASH RIVER	51201070409	TIPPECANOE	INB0749_01	WILDCAT CREEK	PCBS (FISH TISSUE)
UPPER WABASH RIVER	51201070409	TIPPECANOE	INB0749_02	WILDCAT CREEK	PCBS (FISH TISSUE)
UPPER WABASH RIVER	51201070409	TIPPECANOE	INB0749_03	WILDCAT CREEK	PCBS (FISH TISSUE)
UPPER WABASH RIVER	5120107010090	HOWARD	INB07P1003_00	KOKOMO RESERVOIR 2	ALGAE
UPPER WABASH RIVER	5120107010090	HOWARD	INB07P1003_00	KOKOMO RESERVOIR 2	E. COLI
UPPER WABASH RIVER	5120107010090	HOWARD	INB07P1003_00	KOKOMO RESERVOIR 2	TASTE AND ODOR

BASIN HY	YDROLOGIC UNIT CODE	COUNTY	ASSESSMENT UNIT ID	ASSESSMENT UNIT NAME	CAUSE OF IMPAIRMENT
LOWER WABASH RIVER 51	201080104	TIPPECANOE	INB0814_01	ELLIOT DITCH	IMPAIRED BIOTIC COMMUNITIES
LOWER WABASH RIVER 51	201080104	TIPPECANOE	INB0814_01	ELLIOT DITCH	PCBS (FISH TISSUE)
LOWER WABASH RIVER 51	201080106	TIPPECANOE	INB0816_01	WEA CREEK	E. COLI
LOWER WABASH RIVER 51	201080106	TIPPECANOE	INB0816_01	WEA CREEK	PCBS (FISH TISSUE)
LOWER WABASH RIVER 51	201080106	TIPPECANOE	INB0816_02	WEA CREEK	E. COLI
LOWER WABASH RIVER 51	201080106	TIPPECANOE	INB0816_02	WEA CREEK	PCBS (FISH TISSUE)
LOWER WABASH RIVER 51	201080106	TIPPECANOE	INB0816_06A	WEA CREEK - UNNAMED TRIBUTARY	E. COLI
LOWER WABASH RIVER 51	201080106	TIPPECANOE	INB0816_06A	WEA CREEK - UNNAMED TRIBUTARY	PCBS (FISH TISSUE)
LOWER WABASH RIVER 51	201080202	TIPPECANOE	INB0822_01	BURNETTE CREEK	E. COLI
LOWER WABASH RIVER 51	201080202	TIPPECANOE	INB0822_02	BURNETTE CREEK (DOWNSTREAM OF BATTLE GROUND, IN)	IMPAIRED BIOTIC COMMUNITIES
LOWER WABASH RIVER 51	201080202	TIPPECANOE	INB0822_02	BURNETTE CREEK (DOWNSTREAM OF BATTLE GROUND, IN)	E. COLI
LOWER WABASH RIVER 51	201080203	TIPPECANOE	INB0823_01	WABASH RIVER	PCBS (FISH TISSUE)
LOWER WABASH RIVER 51	201080304	WARREN	INB0834_02	MUD PINE CREEK	PCBS (FISH TISSUE)
LOWER WABASH RIVER 51	201080304	WARREN	INB0834_03	MUD PINE CREEK	PCBS (FISH TISSUE)
LOWER WABASH RIVER 51	201080304	WARREN	INB0834_04	MUD PINE CREEK	PCBS (FISH TISSUE)
LOWER WABASH RIVER 51	201080304	WARREN	INB0834_T1006	MUD PINE CREEK - UNNAMED TRIBUTARY	PCBS (FISH TISSUE)
LOWER WABASH RIVER 51	201080304	WARREN	INB0834_T1007	MUD PINE CREEK - UNNAMED TRIBUTARY	PCBS (FISH TISSUE)
LOWER WABASH RIVER 51	201080304	WARREN	INB0834_T1008	MUD PINE CREEK - UNNAMED TRIBUTARY	PCBS (FISH TISSUE)
LOWER WABASH RIVER 51	201080304	WARREN	INB0834_T1009	MUD PINE CREEK - UNNAMED TRIBUTARY	PCBS (FISH TISSUE)
LOWER WABASH RIVER 51	201080304	WARREN	INB0834_T1010	MUD PINE CREEK - UNNAMED TRIBUTARY	PCBS (FISH TISSUE)
LOWER WABASH RIVER 51	201080304	WARREN	INB0834_T1011	MUD PINE CREEK - UNNAMED TRIBUTARY	PCBS (FISH TISSUE)
LOWER WABASH RIVER 51	201080304	WARREN	INB0834_T1012	MUD PINE CREEK - UNNAMED TRIBUTARY	PCBS (FISH TISSUE)
LOWER WABASH RIVER 51	201080304	WARREN	INB0834_T1013	SPRING BRANCH	PCBS (FISH TISSUE)
LOWER WABASH RIVER 51	201080401	WHITE	INB0841_02	BIG PINE CREEK (HEADWATER)	NUTRIENTS
LOWER WABASH RIVER 51	201080401	WHITE	INB0841_02	BIG PINE CREEK (HEADWATER)	DISSOLVED OXYGEN
LOWER WABASH RIVER 51	201080401	WHITE	INB0841_02	BIG PINE CREEK (HEADWATER)	IMPAIRED BIOTIC COMMUNITIES
LOWER WABASH RIVER 51	201080401	WHITE	INB0841_T1004	BIG PINE CREEK - UNNAMED TRIBUTARY	DISSOLVED OXYGEN
LOWER WABASH RIVER 51	201080401	WHITE	INB0841_T1004	BIG PINE CREEK - UNNAMED TRIBUTARY	NUTRIENTS
LOWER WABASH RIVER 51	201080401	WHITE	INB0841_T1005	VANATTA-O'CONNER DITCH	IMPAIRED BIOTIC COMMUNITIES
LOWER WABASH RIVER 51	201080401	WHITE	INB0841_T1005	VANATTA-O'CONNER DITCH	NUTRIENTS
LOWER WABASH RIVER 51	201080401	WHITE	INB0841_T1005	VANATTA-O'CONNER DITCH	DISSOLVED OXYGEN
LOWER WABASH RIVER 51	201080401	WHITE	INB0841_T1006	ROUDEBUSH DITCH	NUTRIENTS
LOWER WABASH RIVER 51	201080401	WHITE	INB0841_T1006	ROUDEBUSH DITCH	DISSOLVED OXYGEN
LOWER WABASH RIVER 51	201080402	BENTON	INB0842_02	BIG PINE CREEK	IMPAIRED BIOTIC COMMUNITIES
LOWER WABASH RIVER 51	201080402	BENTON	INB0842_T1003	MILLER DITCH	IMPAIRED BIOTIC COMMUNITIES
LOWER WABASH RIVER 51	201080403	BENTON	INB0843_01	LITTLE PINE CREEK	E. COLI
LOWER WABASH RIVER 51	201080403	BENTON	INB0843_02	LITTLE PINE CREEK	E. COLI
LOWER WABASH RIVER 51	201080403	BENTON	INB0843_T1001	LITTLE PINE CREEK - UNNAMED TRIBUTARY	E. COLI
		BENTON	INB0844_T1004	OWENS DITCH	IMPAIRED BIOTIC COMMUNITIES
			INB0845_T1003	BRUMM DITCH	IMPAIRED BIOTIC COMMUNITIES
		BENTON	INB0846_T1002	DARBY DITCH	IMPAIRED BIOTIC COMMUNITIES
		BENTON	INB0847_T1005	BIG PINE CREEK - UNNAMED TRIBUTARY	NUTRIENTS
			INB0849_01	BIG PINE CREEK	E. COLI
		WARREN	INB0849_T1007	BIG PINE CREEK - UNNAMED TRIBUTARY	E. COLI
			INB084A_01	BIG PINE CREEK	PCBS (FISH TISSUE)
		WARREN	INB084A_01	BIG PINE CREEK	E. COLI

BASIN	HYDROLOGIC UNIT CODE	COUNTY	ASSESSMENT UNIT ID	ASSESSMENT UNIT NAME	CAUSE OF IMPAIRMENT
	51201080410		INB084A_02	BIG PINE CREEK	PCBS (FISH TISSUE)
	51201080410	WARREN	INB084A_02	BIG PINE CREEK	E. COLI
	51201080410		INB084A_03	BIG PINE CREEK	PCBS (FISH TISSUE)
	51201080410	WARREN	INB084A 04	BIG PINE CREEK	PCBS (FISH TISSUE)
	51201080410	WARREN	INB084A_05	BIG PINE CREEK	PCBS (FISH TISSUE)
	51201080502		INB0852_01	WABASH RIVER	PCBS (FISH TISSUE)
	51201080503		INB0853_01	WABASH RIVER	PCBS (FISH TISSUE)
	51201080504		INB0854 01	FLINT CREEK	DISSOLVED OXYGEN
	51201080504		INB0854_01	FLINT CREEK	NUTRIENTS
	51201080507		INB0857_01	WABASH RIVER	PCBS (FISH TISSUE)
	51201080507	FOUNTAIN	INB0857_T1004	WABASH RIVER - UNNAMED TRIBUTARY	E. COLI
	51201080507	FOUNTAIN	INB0857_T1004	WABASH RIVER - UNNAMED TRIBUTARY	IMPAIRED BIOTIC COMMUNITIES
	51201080510		INB085A_01	WABASH RIVER	PCBS (FISH TISSUE)
	51201080601		INB0861 01	BIG SHAWNEE CREEK	E. COLI
	51201080601		INB0861_02	BIG SHAWNEE CREEK	E. COLI
	51201080601	FOUNTAIN	INB0861_T1001	SLUSH RUN	E. COLI
	51201080602	FOUNTAIN	INB0862_01	BIG SHAWNEE CREEK	E. COLI
	51201080602	FOUNTAIN	INB0862_T1001	KELL DITCH	E. COLI
	51201080602	FOUNTAIN	INB0862_T1002	LITTLE SHAWNEE CREEK	E. COLI
LOWER WABASH RIVER	51201080602	FOUNTAIN	INB0862_T1003	BODLEY BRANCH	E. COLI
LOWER WABASH RIVER	51201080603	WARREN	INB0863_01	WABASH RIVER	PCBS (FISH TISSUE)
LOWER WABASH RIVER	51201080604	WARREN	INB0864_01	WABASH RIVER	PCBS (FISH TISSUE)
LOWER WABASH RIVER	51201080606	WARREN	INB0866_02	OPOSSUM RUN	E. COLI
LOWER WABASH RIVER	51201080607		INB0867_01	WABASH RIVER	PCBS (FISH TISSUE)
LOWER WABASH RIVER	51201080607	FOUNTAIN	INB0867_T1001	BEAR CREEK	E. COLI
LOWER WABASH RIVER	51201080608	FOUNTAIN	INB0868_01	WABASH RIVER	PCBS (FISH TISSUE)
LOWER WABASH RIVER	51201080703	MONTGOMERY	INB0873_01	COAL CREEK, NORTH FORK	E. COLI
LOWER WABASH RIVER	51201080703	MONTGOMERY	INB0873_01	COAL CREEK, NORTH FORK	IMPAIRED BIOTIC COMMUNITIES
LOWER WABASH RIVER	51201080703	MONTGOMERY	INB0873_01	COAL CREEK, NORTH FORK	NUTRIENTS
LOWER WABASH RIVER	51201080704	FOUNTAIN	INB0874_01	COAL CREEK	E. COLI
LOWER WABASH RIVER	51201080704	FOUNTAIN	INB0874_T1001	COAL CREEK - UNNAMED TRIBUTARY	E. COLI
LOWER WABASH RIVER	51201080704	FOUNTAIN	INB0874_T1002	COAL CREEK - UNNAMED TRIBUTARY	E. COLI
LOWER WABASH RIVER	51201080708	FOUNTAIN	INB0878_01	DRY RUN	E. COLI
LOWER WABASH RIVER	51201080708	FOUNTAIN	INB0878_02	DRY RUN	E. COLI
LOWER WABASH RIVER	51201080708	FOUNTAIN	INB0878_03	COAL CREEK	E. COLI
LOWER WABASH RIVER	51201080708	FOUNTAIN	INB0878_T1001	DRY RUN - UNNAMED TRIBUTARY	E. COLI
LOWER WABASH RIVER	51201080708	FOUNTAIN	INB0878_T1002	DRY RUN - UNNAMED TRIBUTARY	E. COLI
LOWER WABASH RIVER	51201080708	FOUNTAIN	INB0878_T1003	DRY RUN - UNNAMED TRIBUTARY	E. COLI
LOWER WABASH RIVER	51201080708	FOUNTAIN	INB0878_T1004	DRY RUN - UNNAMED TRIBUTARY	E. COLI
LOWER WABASH RIVER	51201080708	FOUNTAIN	INB0878_T1005	DRY RUN - UNNAMED TRIBUTARY	E. COLI
LOWER WABASH RIVER	51201080708	FOUNTAIN	INB0878_T1006	COAL CREEK - UNNAMED TRIBUTARY	E. COLI
LOWER WABASH RIVER	51201080803	FOUNTAIN	INB0883_01	WABASH RIVER	PCBS (FISH TISSUE)
LOWER WABASH RIVER	51201080902	FOUNTAIN	INB0892_01	PRAIRIE CREEK	E. COLI
LOWER WABASH RIVER	51201080903	FOUNTAIN	INB0893_02	COAL CREEK	E. COLI
LOWER WABASH RIVER	51201080903	FOUNTAIN	INB0893_T1001	COAL CREEK - UNNAMED TRIBUTARY	E. COLI
LOWER WABASH RIVER	51201080903	FOUNTAIN	INB0893_T1002	COAL CREEK - UNNAMED TRIBUTARY	E. COLI

BASIN HYD	DROLOGIC UNIT CODE	COUNTY	ASSESSMENT UNIT ID	ASSESSMENT UNIT NAME	CAUSE OF IMPAIRMENT
LOWER WABASH RIVER 5120	01080903	FOUNTAIN	INB0893_T1003	COAL CREEK - UNNAMED TRIBUTARY	E. COLI
LOWER WABASH RIVER 5120	01080903	FOUNTAIN	INB0893_T1004	COAL CREEK - UNNAMED TRIBUTARY	E. COLI
LOWER WABASH RIVER 5120	01080903	FOUNTAIN	INB0893_T1005	COAL CREEK - UNNAMED TRIBUTARY	E. COLI
LOWER WABASH RIVER 5120	01081103	VERMILLION	INB08B3_03	LITTLE VERMILLION RIVER	E. COLI
LOWER WABASH RIVER 5120	01081103	VERMILLION	INB08B3_03	LITTLE VERMILLION RIVER	IMPAIRED BIOTIC COMMUNITIES
LOWER WABASH RIVER 5120	01081104	VERMILLION	INB08B4_01	LITTLE VERMILLION RIVER	E. COLI
LOWER WABASH RIVER 5120	01081201 I	BOONE	INB08C1_01	BIG RACCOON CREEK	IMPAIRED BIOTIC COMMUNITIES
LOWER WABASH RIVER 5120	01081204 I	MONTGOMERY	INB08C4_01	CORNSTALK CREEK	IMPAIRED BIOTIC COMMUNITIES
LOWER WABASH RIVER 5120	01081205	PUTNAM	INB08C5_01	RAMP CREEK, NORTH	IMPAIRED BIOTIC COMMUNITIES
LOWER WABASH RIVER 5120	01081205	PUTNAM	INB08C5_T1008	RAMP CREEK	IMPAIRED BIOTIC COMMUNITIES
LOWER WABASH RIVER 5120	01081206	PUTNAM	INB08C6_03	BIG RACCOON CREEK	IMPAIRED BIOTIC COMMUNITIES
LOWER WABASH RIVER 5120	01081301	PARKE	INB08D1_02	RACCOON CREEK, SOUTH FORK	IMPAIRED BIOTIC COMMUNITIES
LOWER WABASH RIVER 5120	01081301	PARKE	INB08D1_02	RACCOON CREEK, SOUTH FORK	E. COLI
LOWER WABASH RIVER 5120				1	E. COLI
				1	E. COLI
					pH
					pH
					pH
					E. COLI
					E. COLI
			_		E. COLI
			_		E. COLI
				ROCK RUN	IMPAIRED BIOTIC COMMUNITIES
					PCBS (FISH TISSUE)
				BIG RACCOON CREEK - UNNAMED TRIBUTARY	PCBS (FISH TISSUE)
				BIG RACCOON CREEK - UNNAMED TRIBUTARY	PCBS (FISH TISSUE)
				BIG RACCOON CREEK - UNNAMED TRIBUTARY	PCBS (FISH TISSUE)
				BIG RACCOON CREEK - UNNAMED TRIBUTARY	PCBS (FISH TISSUE)
			_		PCBS (FISH TISSUE)
				BIG RACCOON CREEK - UNNAMED TRIBUTARY	PCBS (FISH TISSUE)
				BIG RACCOON CREEK - UNNAMED TRIBUTARY	PCBS (FISH TISSUE)
			_	BIG RACCOON CREEK - UNNAMED TRIBUTARY	PCBS (FISH TISSUE)
				BIG RACCOON CREEK - UNNAMED TRIBUTARY	PCBS (FISH TISSUE)
			INB08F4_F1009	JIM BRANCH	E. COLI
				JIM BRANCH	DISSOLVED OXYGEN
			INB08G1_T1006		PCBS (FISH TISSUE)
			INB08G3_01	WABASH RIVER	PCBS (FISH TISSUE)
				WABASH RIVER	PCBS (FISH TISSUE)
			INB08G6_02		E. COLI
			_	NORTON CREEK - UNNAMED TRIBUTARY	DISSOLVED OXYGEN
			INB08G6_T1006		E. COLI
			INB08G6_T1006	NORTON CREEK - UNNAMED TRIBUTARY	IMPAIRED BIOTIC COMMUNITIES
			_	WABASH RIVER	PCBS (FISH TISSUE)
			INB08P1067_00	CECIL M. HARDEN RESERVOIR	PCBS (FISH TISSUE)
				SUGAR CREEK	IMPAIRED BIOTIC COMMUNITIES
LOWER WABASH RIVER 5120	01100101	CLINTON	INB1011_05	MALLOT DITCH	IMPAIRED BIOTIC COMMUNITIES

BASIN HYD	DROLOGIC UNIT CODE	COUNTY	ASSESSMENT UNIT ID	ASSESSMENT UNIT NAME	CAUSE OF IMPAIRMENT
LOWER WABASH RIVER 512	201100102	CLINTON	INB1012_T1005	STOWERS DITCH	IMPAIRED BIOTIC COMMUNITIES
LOWER WABASH RIVER 512	201100102	CLINTON	INB1012_T1007	SCOTT WINCOOP DITCH	IMPAIRED BIOTIC COMMUNITIES
LOWER WABASH RIVER 512	201100103	BOONE	INB1013_T1004	MUD CREEK	IMPAIRED BIOTIC COMMUNITIES
LOWER WABASH RIVER 512	201100103	BOONE	INB1013_T1007	MUD CREEK - UNNAMED TRIBUTARY	IMPAIRED BIOTIC COMMUNITIES
LOWER WABASH RIVER 512	201100104	BOONE	INB1014_03	BROWNS WONDER CREEK	IMPAIRED BIOTIC COMMUNITIES
LOWER WABASH RIVER 512	201100104	BOONE	INB1014_T1003	HOSKINS DITCH	IMPAIRED BIOTIC COMMUNITIES
LOWER WABASH RIVER 512	201100104	BOONE	INB1014_T1004	ROSS DITCH	IMPAIRED BIOTIC COMMUNITIES
LOWER WABASH RIVER 512	201100105	BOONE	INB1015_03	SUGAR CREEK	E. COLI
LOWER WABASH RIVER 512	201100105	BOONE	INB1015_03	SUGAR CREEK	IMPAIRED BIOTIC COMMUNITIES
LOWER WABASH RIVER 512	201100105	CLINTON	INB1015_T1005	DAVIS DITCH	E. COLI
LOWER WABASH RIVER 512	201100105	CLINTON	INB1015_T1005	DAVIS DITCH	IMPAIRED BIOTIC COMMUNITIES
LOWER WABASH RIVER 512	201100105	BOONE	INB1015_T1006	BARNES DITCH	E. COLI
LOWER WABASH RIVER 512	201100105	BOONE	INB1015_T1006	BARNES DITCH	IMPAIRED BIOTIC COMMUNITIES
LOWER WABASH RIVER 512	201100106	CLINTON	INB1016_03	REAGAN RUN	E. COLI
LOWER WABASH RIVER 512	201100107	BOONE	INB1017_T1004	SPRING CREEK	E. COLI
LOWER WABASH RIVER 512	201100201	CLINTON	INB1021_01	LITTLE POTATO CREEK	E. COLI
LOWER WABASH RIVER 512	201100201	CLINTON	INB1021_01	LITTLE POTATO CREEK	IMPAIRED BIOTIC COMMUNITIES
LOWER WABASH RIVER 512	201100201	CLINTON	INB1021_01	LITTLE POTATO CREEK	NUTRIENTS
LOWER WABASH RIVER 512	201100201	CLINTON	INB1021_01	LITTLE POTATO CREEK	рН
LOWER WABASH RIVER 512	201100204	MONTGOMERY	INB1024_01	LYE CREEK	E. COLI
LOWER WABASH RIVER 512	201100302	MONTGOMERY	INB1032_01	LITTLE SUGAR CREEK	PCBS (FISH TISSUE)
LOWER WABASH RIVER 512	201100303	MONTGOMERY	INB1033_01	SUGAR CREEK, WALNUT FORK	E. COLI
LOWER WABASH RIVER 512	201100303	MONTGOMERY	INB1033_01	SUGAR CREEK, WALNUT FORK	PCBS (FISH TISSUE)
LOWER WABASH RIVER 512	201100303	MONTGOMERY	INB1033_01A	SUGAR CREEK, WALNUT FORK - UNNAMED TRIBUTARY	PCBS (FISH TISSUE)
LOWER WABASH RIVER 512	201100303	MONTGOMERY	INB1033_T1002	SUGAR CREEK, WALNUT FORK - UNNAMED TRIBUTARY	PCBS (FISH TISSUE)
LOWER WABASH RIVER 512	201100404	BOONE	INB1044_01	GOLDSBERRY CREEK	E. COLI
LOWER WABASH RIVER 512	201100405	MONTGOMERY	INB1045_01	SUGAR CREEK	E. COLI
LOWER WABASH RIVER 512	201100405	MONTGOMERY	INB1045_01	SUGAR CREEK	NUTRIENTS
LOWER WABASH RIVER 512	201100406	MONTGOMERY	INB1046_01	SUGAR CREEK	E. COLI
LOWER WABASH RIVER 512	201100407	MONTGOMERY	INB1047_01	SUGAR CREEK	E. COLI
LOWER WABASH RIVER 512	201100407	MONTGOMERY	INB1047_01	SUGAR CREEK	PCBS (FISH TISSUE)
LOWER WABASH RIVER 512	201100407	MONTGOMERY	INB1047_T1003	SUGAR CREEK - UNNAMED TRIBUTARY	PCBS (FISH TISSUE)
LOWER WABASH RIVER 512	201100407	MONTGOMERY	INB1047_T1004	SUGAR CREEK - UNNAMED TRIBUTARY	PCBS (FISH TISSUE)
LOWER WABASH RIVER 512	201100501	FOUNTAIN	INB1051_T1011	SUGAR MILL CREEK - UNNAMED TRIBUTARY	E. COLI
LOWER WABASH RIVER 512	201100502	FOUNTAIN	INB1052_01	SUGAR MILL CREEK	E. COLI
LOWER WABASH RIVER 512	201100503	FOUNTAIN	INB1053_01	SUGAR MILL CREEK	E. COLI
LOWER WABASH RIVER 512	201100503	PARKE	INB1053_T1002	GREEN CREEK	E. COLI
LOWER WABASH RIVER 512	201100503	PARKE	INB1053_T1002	GREEN CREEK	IMPAIRED BIOTIC COMMUNITIES
LOWER WABASH RIVER 512	201100604	MONTGOMERY	INB1064_01	SUGAR CREEK	NUTRIENTS
LOWER WABASH RIVER 512			_	SUGAR CREEK	PCBS (FISH TISSUE)
			INB1064_01	SUGAR CREEK	E. COLI
			INB1064_02	SUGAR CREEK	PCBS (FISH TISSUE)
			_	SUGAR CREEK	NUTRIENTS
			INB1064_T1003	SUGAR CREEK - UNNAMED TRIBUTARY	E. COLI
				SUGAR CREEK	PCBS (FISH TISSUE)
			INB1067_01	SUGAR CREEK	E. COLI

BASIN	HYDROLOGIC UNIT CODE	COUNTY	ASSESSMENT UNIT ID	ASSESSMENT UNIT NAME	CAUSE OF IMPAIRMENT
LOWER WABASH RIVER	51201100607	PARKE	INB1067_01	SUGAR CREEK	PCBS (FISH TISSUE)
LOWER WABASH RIVER	51201100607	PARKE	INB1067_01	SUGAR CREEK	NUTRIENTS
LOWER WABASH RIVER	51201100607	PARKE	INB1067_02	SUGAR CREEK	E. COLI
LOWER WABASH RIVER	51201100607	PARKE	INB1067_02	SUGAR CREEK	PCBS (FISH TISSUE)
LOWER WABASH RIVER	51201100609	PARKE	INB1069_01	SUGAR CREEK	PCBS (FISH TISSUE)
LOWER WABASH RIVER	51201100609	PARKE	INB1069_01	SUGAR CREEK	NUTRIENTS
LOWER WABASH RIVER	51201110302	VERMILLION	INB1132_01	BROUILLETS CREEK	E. COLI
LOWER WABASH RIVER	51201110406	VIGO	INB1146_03	OTTER CREEK	рН
LOWER WABASH RIVER	51201110503	VIGO	INB1153_01	SUGAR CREEK	IMPAIRED BIOTIC COMMUNITIES
LOWER WABASH RIVER	51201110504	VIGO	INB1154_03	SUGAR CREEK	IMPAIRED BIOTIC COMMUNITIES
LOWER WABASH RIVER	51201110604	VIGO	INB1164_01	WABASH RIVER	NUTRIENTS
LOWER WABASH RIVER	51201110604	VIGO	INB1164_01	WABASH RIVER	PCBS (FISH TISSUE)
LOWER WABASH RIVER	51201110604	VIGO	INB1164_02	WABASH RIVER	NUTRIENTS
LOWER WABASH RIVER	51201110604	VIGO	INB1164_02	WABASH RIVER	PCBS (FISH TISSUE)
LOWER WABASH RIVER	51201110605	VIGO	INB1165_03	WABASH RIVER	PCBS (FISH TISSUE)
LOWER WABASH RIVER	51201110605	VIGO	INB1165_03	WABASH RIVER	NUTRIENTS
LOWER WABASH RIVER	51201110704	VIGO	INB1174_02	HONEY CREEK	E. COLI
LOWER WABASH RIVER	51201110904	VIGO	INB1194_01	WABASH RIVER	PCBS (FISH TISSUE)
LOWER WABASH RIVER	51201111103	VIGO	INB11B3_01	WABASH RIVER	PCBS (FISH TISSUE)
LOWER WABASH RIVER	51201111106	SULLIVAN	INB11B6_01	WABASH RIVER	PCBS (FISH TISSUE)
LOWER WABASH RIVER	51201111201	SULLIVAN	INB11C1_02	TURMAN CREEK	E. COLI
LOWER WABASH RIVER	51201111201	SULLIVAN	INB11C1_02	TURMAN CREEK	IMPAIRED BIOTIC COMMUNITIES
LOWER WABASH RIVER	51201111201	SULLIVAN	INB11C1_T1001	TURMAN CREEK - UNNAMED TRIBUTARY	E. COLI
LOWER WABASH RIVER	51201111201	SULLIVAN	INB11C1_T1002	TURMAN CREEK - UNNAMED TRIBUTARY	E. COLI
LOWER WABASH RIVER	51201111201	SULLIVAN	INB11C1_T1003	TURMAN CREEK - UNNAMED TRIBUTARY	E. COLI
LOWER WABASH RIVER	51201111203	SULLIVAN	INB11C3_01	TURMAN CREEK	E. COLI
LOWER WABASH RIVER	51201111203	SULLIVAN	INB11C3_01	TURMAN CREEK	IMPAIRED BIOTIC COMMUNITIES
LOWER WABASH RIVER	51201111303	SULLIVAN	INB11D3_01	WABASH RIVER	PCBS (FISH TISSUE)
LOWER WABASH RIVER	51201111501	SULLIVAN	INB11F1_01	BUSSERON CREEK	IMPAIRED BIOTIC COMMUNITIES
LOWER WABASH RIVER	51201111502	SULLIVAN	INB11F2_02	BUSSERON, WEST FORK	E. COLI
LOWER WABASH RIVER	51201111503	SULLIVAN	INB11F3_01	BIG BRANCH	IMPAIRED BIOTIC COMMUNITIES
LOWER WABASH RIVER	51201111503	GREENE	INB11F3_T1003	POSSOM HOLLOW	IMPAIRED BIOTIC COMMUNITIES
LOWER WABASH RIVER	51201111504	SULLIVAN	INB11F4_01	BIG BRANCH	IMPAIRED BIOTIC COMMUNITIES
LOWER WABASH RIVER	51201111504	GREENE	INB11F4_T1001	MUD CREEK	IMPAIRED BIOTIC COMMUNITIES
LOWER WABASH RIVER	51201111504	GREENE	INB11F4_T1001	MUD CREEK	NUTRIENTS
LOWER WABASH RIVER	51201111504	SULLIVAN	INB11F4_T1003	MUD CREEK	NUTRIENTS
LOWER WABASH RIVER	51201111504	SULLIVAN	INB11F4_T1003	MUD CREEK	IMPAIRED BIOTIC COMMUNITIES
LOWER WABASH RIVER	51201111504	SULLIVAN	_	MUD CREEK - UNNAMED TRIBUTARY	IMPAIRED BIOTIC COMMUNITIES
LOWER WABASH RIVER	51201111504	SULLIVAN	INB11F4_T1003A	MUD CREEK - UNNAMED TRIBUTARY	NUTRIENTS
LOWER WABASH RIVER	51201111504	SULLIVAN	INB11F4_T1003B	MUD CREEK - UNNAMED TRIBUTARY	IMPAIRED BIOTIC COMMUNITIES
LOWER WABASH RIVER	51201111504	SULLIVAN	INB11F4_T1003B	MUD CREEK - UNNAMED TRIBUTARY	NUTRIENTS
LOWER WABASH RIVER	51201111505	SULLIVAN	INB11F5_01	BUSSERON CREEK	DISSOLVED OXYGEN
LOWER WABASH RIVER	51201111505	SULLIVAN	INB11F5 01	BUSSERON CREEK	IMPAIRED BIOTIC COMMUNITIES
LOWER WABASH RIVER	51201111505	SULLIVAN	INB11F5_01	BUSSERON CREEK	TOTAL MERCURY (FISH TISSUE)
LOWER WABASH RIVER	51201111505	SULLIVAN	INB11F5_T1002	KETTLE CREEK	DISSOLVED OXYGEN
LOWER WABASH RIVER	51201111505	SULLIVAN	INB11F5_T1003	SULPHUR CREEK	IMPAIRED BIOTIC COMMUNITIES

BASIN HYD	DROLOGIC UNIT CODE	COUNTY	ASSESSMENT UNIT ID	ASSESSMENT UNIT NAME	CAUSE OF IMPAIRMENT
LOWER WABASH RIVER 5120	01111505	SULLIVAN	INB11F5_T1003	SULPHUR CREEK	NUTRIENTS
LOWER WABASH RIVER 5120	01111505	SULLIVAN	INB11F5_T1003	SULPHUR CREEK	рН
LOWER WABASH RIVER 5120	01111505	SULLIVAN	INB11F5_T1003	SULPHUR CREEK	NICKEL (DISSOLVED)
LOWER WABASH RIVER 5120	01111505	SULLIVAN	INB11F5_T1003	SULPHUR CREEK	COPPER (DISSOLVED)
LOWER WABASH RIVER 5120	01111505	SULLIVAN	INB11F5_T1003	SULPHUR CREEK	ZINC (DISSOLVED)
LOWER WABASH RIVER 5120	01111505	SULLIVAN	INB11F5_T1005	SULPHUR CREEK	рН
LOWER WABASH RIVER 5120	01111505	SULLIVAN	INB11F5_T1005	SULPHUR CREEK	NUTRIENTS
LOWER WABASH RIVER 5120	01111505	SULLIVAN	INB11F5_T1005	SULPHUR CREEK	IMPAIRED BIOTIC COMMUNITIES
LOWER WABASH RIVER 5120	01111505	SULLIVAN	INB11F5_T1005	SULPHUR CREEK	CADMIUM (DISSOLVED)
LOWER WABASH RIVER 5120	01111505	SULLIVAN	INB11F5_T1005	SULPHUR CREEK	ZINC (DISSOLVED)
LOWER WABASH RIVER 5120	01111506	SULLIVAN	INB11F6_01	BUSSERON CREEK	IMPAIRED BIOTIC COMMUNITIES
LOWER WABASH RIVER 5120	01111506	SULLIVAN	INB11F6_02	KETTLE CREEK	DISSOLVED OXYGEN
LOWER WABASH RIVER 5120	01111506	SULLIVAN	INB11F6_T1001	KETTLE CREEK	IMPAIRED BIOTIC COMMUNITIES
LOWER WABASH RIVER 5120	01111506	SULLIVAN	INB11F6_T1001	KETTLE CREEK	NUTRIENTS
LOWER WABASH RIVER 5120	01111507	SULLIVAN	INB11F7_01	BUTTERMILK CREEK	IMPAIRED BIOTIC COMMUNITIES
LOWER WABASH RIVER 5120	01111508	SULLIVAN	INB11F8_01	BUSSERON CREEK	IMPAIRED BIOTIC COMMUNITIES
LOWER WABASH RIVER 5120	01111509	SULLIVAN	INB11F9_01	BUSSERON CREEK	IMPAIRED BIOTIC COMMUNITIES
LOWER WABASH RIVER 5120	01111509	SULLIVAN	INB11F9_T1001	ROBBINS BRANCH	NUTRIENTS
LOWER WABASH RIVER 5120	01111509	SULLIVAN	INB11F9_T1001	ROBBINS BRANCH	IMPAIRED BIOTIC COMMUNITIES
LOWER WABASH RIVER 5120	01111509	SULLIVAN	INB11F9_T1003	BUCK CREEK	IMPAIRED BIOTIC COMMUNITIES
LOWER WABASH RIVER 5120	01111509	SULLIVAN	INB11F9_T1003	BUCK CREEK	NUTRIENTS
LOWER WABASH RIVER 5120	01111509	SULLIVAN	INB11F9_T1004	BUCK CREEK - UNNAMED TRIBUTARY	IMPAIRED BIOTIC COMMUNITIES
LOWER WABASH RIVER 5120	01111509	SULLIVAN	INB11F9_T1004	BUCK CREEK - UNNAMED TRIBUTARY	NUTRIENTS
LOWER WABASH RIVER 5120	01111512	SULLIVAN	INB11FC_01	BUSSERON CREEK	IMPAIRED BIOTIC COMMUNITIES
LOWER WABASH RIVER 5120	01111602	SULLIVAN	INB11G2_05	WABASH RIVER	PCBS (FISH TISSUE)
LOWER WABASH RIVER 5120	01111502	SULLIVAN	INB11G3_05	BUSSERON CREEK, WEST FORK	E. COLI
LOWER WABASH RIVER 5120	01111502	SULLIVAN	INB11G3_06	BUSSERON CREEK, WEST FORK	E. COLI
LOWER WABASH RIVER 5120	01111603	SULLIVAN	INB11G3_07	WABASH RIVER	NUTRIENTS
LOWER WABASH RIVER 5120	01111603	SULLIVAN	INB11G3_07	WABASH RIVER	PCBS (FISH TISSUE)
LOWER WABASH RIVER 5120	01111701	KNOX	INB11H1_01	WABASH RIVER	PCBS (FISH TISSUE)
LOWER WABASH RIVER 5120	01111703	KNOX	INB11H3_01	WABASH RIVER	PCBS (FISH TISSUE)
LOWER WABASH RIVER 5120	01111801	SULLIVAN	INB11J1_01	MARIA CREEK	IMPAIRED BIOTIC COMMUNITIES
LOWER WABASH RIVER 5120	01111801	KNOX	INB11J1_01	MARIA CREEK	E. COLI
LOWER WABASH RIVER 5120	01111801	KNOX	INB11J1_01A	MARIA CREEK	E. COLI
LOWER WABASH RIVER 5120	01111801	SULLIVAN	INB11J1_T1001	MARIA CREEK	IMPAIRED BIOTIC COMMUNITIES
LOWER WABASH RIVER 5120	01111801	SULLIVAN	INB11J1_T1001	MARIA CREEK	E. COLI
LOWER WABASH RIVER 5120	01111801	SULLIVAN	INB11J1_T1001	MARIA CREEK	DISSOLVED OXYGEN
LOWER WABASH RIVER 5120	01111801	SULLIVAN	INB11J1_T1002	MARIA CREEK - UNNAMED TRIBUTARY	E. COLI
LOWER WABASH RIVER 5120	01111801	SULLIVAN	INB11J1_T1003	MARIA CREEK - UNNAMED TRIBUTARY	E. COLI
LOWER WABASH RIVER 5120	01111801		_	MARIA CREEK - UNNAMED TRIBUTARY	E. COLI
			INB11J1_T1005	MARIA CREEK - UNNAMED TRIBUTARY	E. COLI
			 INB11J2_01	MARIA CREEK	E. COLI
			_	WABASH RIVER	PCBS (FISH TISSUE)
			INB11K2_01	SNAPP CREEK	IMPAIRED BIOTIC COMMUNITIES
			_	SNAPP CREEK	IMPAIRED BIOTIC COMMUNITIES
			INB11K2_T1001	SNAPP CREEK	E. COLI

BASIN H	YDROLOGIC UNIT CODE	COUNTY	ASSESSMENT UNIT ID	ASSESSMENT UNIT NAME	CAUSE OF IMPAIRMENT
LOWER WABASH RIVER 5	1201111902	KNOX	INB11K2_T1001	SNAPP CREEK	DISSOLVED OXYGEN
LOWER WABASH RIVER 5	1201111902	KNOX	INB11K2_T1002	KELSO CREEK	IMPAIRED BIOTIC COMMUNITIES
LOWER WABASH RIVER 5	1201111903	KNOX	INB11K3_01	WABASH RIVER	PCBS (FISH TISSUE)
LOWER WABASH RIVER 5	1201111903	KNOX	INB11K3_01	WABASH RIVER	IMPAIRED BIOTIC COMMUNITIES
LOWER WABASH RIVER 5	1201111903	KNOX	INB11K3_01	WABASH RIVER	NUTRIENTS
LOWER WABASH RIVER 5	120111150020	SULLIVAN	INB11P1028_00	TURTLE CREEK RESERVOIR	PCBS (FISH TISSUE)
LOWER WABASH RIVER 5	1201130201	KNOX	INB1321_01	WABASH RIVER	PCBS (FISH TISSUE)
LOWER WABASH RIVER 5	1201130202	KNOX	INB1322_03	SWAN POND DITCH	E. COLI
LOWER WABASH RIVER 5	1201130202	KNOX	INB1322_03	SWAN POND DITCH	IMPAIRED BIOTIC COMMUNITIES
LOWER WABASH RIVER 5	1201130204	KNOX	INB1324_01	WABASH RIVER	PCBS (FISH TISSUE)
LOWER WABASH RIVER 5	1201130206	KNOX	INB1326_01	WABASH RIVER	PCBS (FISH TISSUE)
LOWER WABASH RIVER 5	1201130301	GIBSON	INB1331_01	BROWN DITCH	IMPAIRED BIOTIC COMMUNITIES
LOWER WABASH RIVER 5	1201130301	GIBSON	INB1331_01	BROWN DITCH	E. COLI
LOWER WABASH RIVER 5	1201130301	GIBSON	INB1331_T1003	BROWN DITCH - UNNAMED TRIBUTARY	E. COLI
LOWER WABASH RIVER 5	1201130301	GIBSON	INB1331_T1003	BROWN DITCH - UNNAMED TRIBUTARY	IMPAIRED BIOTIC COMMUNITIES
LOWER WABASH RIVER 5	1201130304	GIBSON	INB1334_01	WABASH RIVER	PCBS (FISH TISSUE)
LOWER WABASH RIVER 5	1201130305	GIBSON	INB1335_03	WABASH RIVER	PCBS (FISH TISSUE)
LOWER WABASH RIVER 5	1201130501	GIBSON	INB1351_01	HIGGINBOTHAM DITCH	IMPAIRED BIOTIC COMMUNITIES
LOWER WABASH RIVER 5	1201130501	GIBSON	INB1351_01	HIGGINBOTHAM DITCH	E. COLI
LOWER WABASH RIVER 5	1201130501	GIBSON	INB1351_T1001	SKELTON BRANCH	IMPAIRED BIOTIC COMMUNITIES
LOWER WABASH RIVER 5	1201130501	GIBSON	INB1351_T1001	SKELTON BRANCH	E. COLI
LOWER WABASH RIVER 5	1201130501	GIBSON	INB1351_T1002	HIGGINBOTHAM DITCH	E. COLI
LOWER WABASH RIVER 5	1201130501	GIBSON	INB1351_T1002	HIGGINBOTHAM DITCH	IMPAIRED BIOTIC COMMUNITIES
LOWER WABASH RIVER 5	1201130501	GIBSON	INB1351_T1003	JOHNSON DRAIN	IMPAIRED BIOTIC COMMUNITIES
LOWER WABASH RIVER 5	1201130501	GIBSON	INB1351_T1003	JOHNSON DRAIN	E. COLI
LOWER WABASH RIVER 5	1201130503	POSEY	INB1353_T1002	BLACK RIVER, SOUTHEAST TRIBUTARY	E. COLI
LOWER WABASH RIVER 5	1201130503	POSEY	INB1353_T1002	BLACK RIVER, SOUTHEAST TRIBUTARY	IMPAIRED BIOTIC COMMUNITIES
LOWER WABASH RIVER 5	1201130601	GIBSON	INB1361_01	WABASH RIVER	PCBS (FISH TISSUE)
LOWER WABASH RIVER 5	1201130602	POSEY	INB1362_01	WABASH RIVER	PCBS (FISH TISSUE)
LOWER WABASH RIVER 5	1201130603	POSEY	INB1363_02	WABASH RIVER	PCBS (FISH TISSUE)
LOWER WABASH RIVER 5	1201130703	POSEY	INB1373_T1009	CLEAR CREEK	E. COLI
LOWER WABASH RIVER 5	1201130706	VANDERBURGH	INB1376_01	LITTLE CREEK	E. COLI
LOWER WABASH RIVER 5	1201130706	VANDERBURGH	INB1376_01	LITTLE CREEK	IMPAIRED BIOTIC COMMUNITIES
LOWER WABASH RIVER 5	1201130706	VANDERBURGH	INB1376_T1001	LITTLE CREEK - UNNAMED TRIBUTARY	E. COLI
LOWER WABASH RIVER 5	1201130706	VANDERBURGH	INB1376_T1002	LITTLE CREEK - UNNAMED TRIBUTARY	E. COLI
LOWER WABASH RIVER 5	1201130706	VANDERBURGH	INB1376_T1003	LITTLE CREEK - UNNAMED TRIBUTARY	E. COLI
LOWER WABASH RIVER 5	1201130706	POSEY	INB1376_T1004	WOLF CREEK	IMPAIRED BIOTIC COMMUNITIES
LOWER WABASH RIVER 5	1201130707	POSEY	_	LITTLE CREEK	pH
LOWER WABASH RIVER 5	1201130707	POSEY	INB1377 01	LITTLE CREEK	NUTRIENTS
		POSEY	_	LITTLE CREEK - UNNAMED TRIBUTARY	pH
		POSEY	INB1377_T1003	LITTLE CREEK - UNNAMED TRIBUTARY	NUTRIENTS
		POSEY	INB1379_01	BIG CREEK	IMPAIRED BIOTIC COMMUNITIES
		POSEY	_	ALEXANDER CREEK	IMPAIRED BIOTIC COMMUNITIES
		POSEY	INB1379_T1009	LARGE DRAIN	IMPAIRED BIOTIC COMMUNITIES
		POSEY	_	WABASH RIVER - UNNAMED TRIBUTARY	IMPAIRED BIOTIC COMMUNITIES
		POSEY	INB1381_01	WABASH RIVER	PCBS (FISH TISSUE)

BASIN HY	YDROLOGIC UNIT CODE	COUNTY	ASSESSMENT UNIT ID	ASSESSMENT UNIT NAME	CAUSE OF IMPAIRMENT
LOWER WABASH RIVER 51	1201130803	POSEY	INB1383_01	WABASH RIVER	PCBS (FISH TISSUE)
LOWER WABASH RIVER 51	1201130803	POSEY	INB1383_T1005	HAWTHORNE CREEK	E. COLI
LOWER WABASH RIVER 51	1201130804	POSEY	INB1384_01	WABASH RIVER	PCBS (FISH TISSUE)
LOWER WABASH RIVER 51	1201130805	POSEY	INB1385_01	WABASH RIVER	PCBS (FISH TISSUE)
LOWER WABASH RIVER 51	1201130901	POSEY	INB1391_01	WABASH RIVER	PCBS (FISH TISSUE)
LOWER WABASH RIVER 51	1201130902	POSEY	INB1392_01	WABASH RIVER	PCBS (FISH TISSUE)
LOWER WABASH RIVER 51	1201130902	POSEY	INB1392_01	WABASH RIVER	IMPAIRED BIOTIC COMMUNITIES
LOWER WABASH RIVER 51	1201130903	POSEY	INB1393_01	WABASH RIVER	PCBS (FISH TISSUE)
LOWER WABASH RIVER 51	1201130903	POSEY	INB1394_01	WABASH RIVER	PCBS (FISH TISSUE)
GREAT LAKES 40	0400010102	LAPORTE	INC0112G_G1092	LAKE MICHIGAN SHORELINE-LAPORTE	PCBS (FISH TISSUE)
GREAT LAKES 40	0400010102	LAPORTE	INC0112G_G1092	LAKE MICHIGAN SHORELINE-LAPORTE	TOTAL MERCURY (FISH TISSUE)
GREAT LAKES 40	0400010104	LAPORTE	INC0114_T1006	DINGLER LAKE INLET	E. COLI
GREAT LAKES 40	0400010105	LAPORTE	INC0115_01	TRAIL CREEK	PCBS (FISH TISSUE)
GREAT LAKES 40	0400010105	LAPORTE	INC0115_01	TRAIL CREEK	TOTAL MERCURY (FISH TISSUE)
GREAT LAKES 40	0400010204	LAPORTE	INC0124_T1001	SPRING CREEK - UNNAMED TRIBUTARY	E. COLI
GREAT LAKES 40	0400010204	LAPORTE	INC0124_T1001A	SPRING CREEK - UNNAMED TRIBUTARY	E. COLI
GREAT LAKES 40	0400010204	LAPORTE	INC0124_T1001B	SPRING CREEK - UNNAMED TRIBUTARY	E. COLI
GREAT LAKES 40	0400010204	LAPORTE	INC0124_T1001B1	SPRING CREEK - UNNAMED TRIBUTARY	E. COLI
GREAT LAKES 40	0400010204	LAPORTE	INC0124_T1001B2	SPRING CREEK - UNNAMED TRIBUTARY	E. COLI
GREAT LAKES 40	0400010204	LA PORTE	INC0124_T1002	SPRING CREEK - UNNAMED TRIBUTARY	IMPAIRED BIOTIC COMMUNITIES
GREAT LAKES 40	0400010204	LAPORTE	INC0124_T1002A	SPRING CREEK - UNNAMED TRIBUTARY	E. COLI
GREAT LAKES 40	0400010204	LAPORTE	INC0124_T1002B	SPRING CREEK - UNNAMED TRIBUTARY	E. COLI
GREAT LAKES 40	0400010204	LAPORTE	INC0124_T1003	SPRING CREEK - UNNAMED TRIBUTARY	E. COLI
GREAT LAKES 40	0400010205	LAPORTE	INC0125_02A	GALENA RIVER - UNNAMED TRIBUTARY	E. COLI
GREAT LAKES 40	0400010205	LAPORTE	INC0125_02B	GALENA RIVER - UNNAMED TRIBUTARY	E. COLI
GREAT LAKES 40	0400010205	LAPORTE	INC0125_02B1	GALENA RIVER - UNNAMED TRIBUTARY	E. COLI
GREAT LAKES 40	0400010205	LAPORTE	INC0125_02C	GALENA RIVER - UNNAMED TRIBUTARY	E. COLI
GREAT LAKES 40	0400010205	LAPORTE	INC0125_02D	GALENA RIVER - UNNAMED TRIBUTARY	E. COLI
GREAT LAKES 40	0400010205	LAPORTE	INC0125_02E	GALENA RIVER - UNNAMED TRIBUTARY	E. COLI
GREAT LAKES 40	0400010205	LAPORTE	INC0125_T1001A	GALENA RIVER - UNNAMED TRIBUTARY	E. COLI
GREAT LAKES 40	0400010205	LAPORTE	INC0125_T1001A1	GALENA RIVER - UNNAMED TRIBUTARY	E. COLI
GREAT LAKES 40	0400010205	LAPORTE	INC0125_T1001A2	GALENA RIVER - UNNAMED TRIBUTARY	E. COLI
GREAT LAKES 40	0400010205	LAPORTE	INC0125_T1001B	GALENA RIVER - UNNAMED TRIBUTARY	E. COLI
GREAT LAKES 40	0400010205	LAPORTE	INC0125_T1002A	GALENA RIVER - UNNAMED TRIBUTARY	E. COLI
GREAT LAKES 40	0400010205	LAPORTE	INC0125_T1002A1	GALENA RIVER - UNNAMED TRIBUTARY	E. COLI
GREAT LAKES 40	0400010205	LAPORTE	INC0125_T1002B	GALENA RIVER - UNNAMED TRIBUTARY	E. COLI
GREAT LAKES 40		LAPORTE	INC0125_T1002C		E. COLI
GREAT LAKES 40	0400010205	LAPORTE	INC0125_T1003	GALENA RIVER - UNNAMED TRIBUTARY	E. COLI
	0400010205	LAPORTE	INC0125_T1004		E. COLI
	0400010205		INC0125_T1005		E. COLI
	0400010205	LAPORTE	INC0125_T1007		E. COLI
	0400010205	LAPORTE	INC0125_T1008		E. COLI
GREAT LAKES 40	0400010205	LAPORTE	INC0125_T1008C	GALENA RIVER - UNNAMED TRIBUTARY	E. COLI
		LAPORTE	INC0125_T1009		E. COLI
			INC0125_T1010		E. COLI
GREAT LAKES 40	0400010301	PORTER	INC0131_T1001	SALT CREEK - UNNAMED TRIBUTARY	E. COLI

BASIN	HYDROLOGIC UNIT CODE	COUNTY	ASSESSMENT UNIT I	ASSESSMENT UNIT NAME	CAUSE OF IMPAIRMENT
GREAT LAKES	40400010301	PORTER	INC0131_T1002	SALT CREEK - UNNAMED TRIBUTARY	E. COLI
GREAT LAKES	40400010302	PORTER	INC0132_T1007	BEAUTY CREEK	E. COLI
GREAT LAKES	40400010302	PORTER	INC0132_T1008	SALT CREEK - UNNAMED TRIBUTARY	E. COLI
GREAT LAKES	40400010302	PORTER	INC0132_T1008	SALT CREEK - UNNAMED TRIBUTARY	IMPAIRED BIOTIC COMMUNITIES
GREAT LAKES	40400010303	PORTER	INC0133_T1031	SALT CREEK	IMPAIRED BIOTIC COMMUNITIES
GREAT LAKES	40400010401	LAPORTE	INC0141_01	LITTLE CALUMET RIVER, EAST ARM	DISSOLVED OXYGEN
GREAT LAKES	40400010401	LAPORTE	INC0141_01	LITTLE CALUMET RIVER, EAST ARM	IMPAIRED BIOTIC COMMUNITIES
GREAT LAKES	40400010401	LAPORTE	INC0141_T1001	LITTLE CALUMET RIVER, EAST ARM - UNNAMED TRIBUTARY	DISSOLVED OXYGEN
GREAT LAKES	40400010401	PORTER	INC0141_T1002	LITTLE CALUMET RIVER, EAST ARM - UNNAMED TRIBUTARY	IMPAIRED BIOTIC COMMUNITIES
GREAT LAKES	40400010401	LAPORTE	INC0141_T1003	REYNOLDS CREEK	IMPAIRED BIOTIC COMMUNITIES
GREAT LAKES	40400010401	LAPORTE	INC0141_T1004	LITTLE CALUMET RIVER, EAST ARM - UNNAMED TRIBUTARY	E. COLI
GREAT LAKES	40400010401	LAPORTE	INC0141_T1004	LITTLE CALUMET RIVER, EAST ARM - UNNAMED TRIBUTARY	IMPAIRED BIOTIC COMMUNITIES
GREAT LAKES	40400010303	PORTER	INC0142_01	LITTLE CALUMET RIVER, EAST ARM	IMPAIRED BIOTIC COMMUNITIES
GREAT LAKES	40400010303	PORTER	INC0142_01	LITTLE CALUMET RIVER, EAST ARM	DISSOLVED OXYGEN
GREAT LAKES	40400010303	PORTER	INC0142_01	LITTLE CALUMET RIVER, EAST ARM	NUTRIENTS
GREAT LAKES	40400010303	PORTER	INC0142_T1001	LITTLE CALUMET RIVER, EAST ARM - UNNAMED TRIBUTARY	DISSOLVED OXYGEN
GREAT LAKES	40400010303	PORTER	INC0142_T1001	LITTLE CALUMET RIVER, EAST ARM - UNNAMED TRIBUTARY	IMPAIRED BIOTIC COMMUNITIES
GREAT LAKES	40400010303	PORTER	INC0142_T1001	LITTLE CALUMET RIVER, EAST ARM - UNNAMED TRIBUTARY	NUTRIENTS
GREAT LAKES	40400010303	PORTER	INC0142_T1001	LITTLE CALUMET RIVER, EAST ARM - UNNAMED TRIBUTARY	E. COLI
GREAT LAKES	40400010303	PORTER	INC0142_T1002	LITTLE CALUMET RIVER, EAST ARM - UNNAMED TRIBUTARY	E. COLI
GREAT LAKES	40400010303	PORTER	INC0142_T1002	LITTLE CALUMET RIVER, EAST ARM - UNNAMED TRIBUTARY	IMPAIRED BIOTIC COMMUNITIES
GREAT LAKES	40400010402	PORTER	INC0142_T1003	LITTLE CALUMET RIVER, EAST ARM - UNNAMED TRIBUTARY	E. COLI
GREAT LAKES	40400010402	PORTER	INC0142_T1003	LITTLE CALUMET RIVER, EAST ARM - UNNAMED TRIBUTARY	IMPAIRED BIOTIC COMMUNITIES
GREAT LAKES	40400010402	PORTER	INC0142_T1004	LITTLE CALUMET RIVER, EAST ARM - UNNAMED TRIBUTARY	IMPAIRED BIOTIC COMMUNITIES
GREAT LAKES	40400010402	PORTER	INC0142_T1004	LITTLE CALUMET RIVER, EAST ARM - UNNAMED TRIBUTARY	NUTRIENTS
GREAT LAKES	40400010402	PORTER	INC0142_T1004	LITTLE CALUMET RIVER, EAST ARM - UNNAMED TRIBUTARY	DISSOLVED OXYGEN
GREAT LAKES	40400010402	PORTER	INC0142_T1004	LITTLE CALUMET RIVER, EAST ARM - UNNAMED TRIBUTARY	E. COLI
GREAT LAKES	40400010403	PORTER	INC0143_04	LITTLE CALUMET RIVER, EAST ARM	PCBS (FISH TISSUE)
GREAT LAKES	40400010403	PORTER	INC0143_04	LITTLE CALUMET RIVER, EAST ARM	IMPAIRED BIOTIC COMMUNITIES
GREAT LAKES	40400010403	PORTER	INC0143_T1002	WILLOW CREEK (UPSTREAM F CHRISMAN DITCH)	DISSOLVED OXYGEN
GREAT LAKES	40400010403	PORTER	INC0143_T1005	LITTLE CALUMET RIVER, EAST ARM - UNNAMED TRIBUTARY	IMPAIRED BIOTIC COMMUNITIES
GREAT LAKES	40400010403	PORTER	INC0143_T1005	LITTLE CALUMET RIVER, EAST ARM - UNNAMED TRIBUTARY	NUTRIENTS
GREAT LAKES	40400010403	PORTER	INC0143_T1005	LITTLE CALUMET RIVER, EAST ARM - UNNAMED TRIBUTARY	DISSOLVED OXYGEN
GREAT LAKES	40400010403	PORTER	INC0143_T1005	LITTLE CALUMET RIVER, EAST ARM - UNNAMED TRIBUTARY	CHLORIDE
GREAT LAKES	40400010403	PORTER	INC0143_T1005	LITTLE CALUMET RIVER, EAST ARM - UNNAMED TRIBUTARY	E. COLI
GREAT LAKES	40400010403	PORTER	INC0143_T1006	COFFEE CREEK	DISSOLVED OXYGEN
GREAT LAKES	40400010403	PORTER	INC0143_T1006	COFFEE CREEK	IMPAIRED BIOTIC COMMUNITIES
GREAT LAKES	40400010403	PORTER	INC0143_T1006	COFFEE CREEK	E. COLI
GREAT LAKES	40400010403	PORTER	INC0143_T1007	COFFEE CREEK - UNNAMED TRIBUTARY	NUTRIENTS
GREAT LAKES	40400010403	PORTER	INC0143_T1007	COFFEE CREEK - UNNAMED TRIBUTARY	DISSOLVED OXYGEN
GREAT LAKES	40400010403	PORTER	INC0143_T1007	COFFEE CREEK - UNNAMED TRIBUTARY	IMPAIRED BIOTIC COMMUNITIES
GREAT LAKES	40400010403	PORTER	INC0143_T1008	PETERSON DITCH	DISSOLVED OXYGEN
GREAT LAKES	40400010403	PORTER	INC0143_T1008	PETERSON DITCH	E. COLI
GREAT LAKES	40400010403	PORTER	INC0143_T1008	PETERSON DITCH	IMPAIRED BIOTIC COMMUNITIES
GREAT LAKES	40400010508	LAKE	INC0158_T1005	LITTLE CALUMET RIVER	PCBS (FISH TISSUE)
GREAT LAKES	40400010509	PORTER	INC0159_01	LITTLE CALUMET RIVER	PCBS (FISH TISSUE)

BASIN	HYDROLOGIC UNIT CODE	COUNTY	ASSESSMENT UNIT ID	ASSESSMENT UNIT NAME	CAUSE OF IMPAIRMENT
GREAT LAKES	40400010509	PORTER	INC0159_02	LITTLE CALUMET RIVER	PCBS (FISH TISSUE)
GREAT LAKES	40400010509	PORTER	INC0159_T1001	WILLOW CREEK	DISSOLVED OXYGEN
GREAT LAKES	40400010509	PORTER	INC0159_T1001	WILLOW CREEK	PCBS (FISH TISSUE)
GREAT LAKES	40400010601	PORTER	INC0161_01	BROWN DITCH	E. COLI
GREAT LAKES	40400010601	PORTER	INC0161_02	BROWN DITCH	E. COLI
GREAT LAKES	40400010601	LAPORTE	INC0161_T1001	KINTZELE DITCH	E. COLI
GREAT LAKES	40400010602	PORTER	INC0162_03	DUNES CREEK	E. COLI
GREAT LAKES	40400010602	PORTER	INC0162_03	DUNES CREEK	IMPAIRED BIOTIC COMMUNITIES
GREAT LAKES	40400010603	LAKE	INC0163_T1001	INDIANA HARBOR CANAL	PCBS (FISH TISSUE)
GREAT LAKES	40400010603	LAKE	INC0163_T1001	INDIANA HARBOR CANAL	IMPAIRED BIOTIC COMMUNITIES
GREAT LAKES	40400010603	LAKE	INC0163_T1001	INDIANA HARBOR CANAL	OIL AND GREASE
GREAT LAKES	40400010603	LAKE	INC0163_T1001	INDIANA HARBOR CANAL	E. COLI
GREAT LAKES	40400010603	LAKE	INC0163_T1002	MICHIGAN, LAKE - UNNAMED TRIBUTARY	IMPAIRED BIOTIC COMMUNITIES
GREAT LAKES	40400010603	LAKE	INC0163G_G1074	MICHIGAN, LAKE	TOTAL MERCURY (FISH TISSUE)
GREAT LAKES	40400010603	LAKE	INC0163G_G1074	MICHIGAN, LAKE	PCBS (FISH TISSUE)
GREAT LAKES	40400010603	LAKE	INC0163G_G1075	MICHIGAN, LAKE	PCBS (FISH TISSUE)
GREAT LAKES	40400010603	LAKE	INC0163G_G1075	MICHIGAN, LAKE	TOTAL MERCURY (FISH TISSUE)
GREAT LAKES	40400010603	LAKE	INC0163G_G1078	MICHIGAN, LAKE	PCBS (FISH TISSUE)
GREAT LAKES	40400010603	LAKE	INC0163G_G1078	MICHIGAN, LAKE (SHORELINE)	FREE CYANIDE
GREAT LAKES	40400010603	LAKE	INC0163G_G1078	MICHIGAN, LAKE	TOTAL MERCURY (FISH TISSUE)
GREAT LAKES	40400010602	PORTER	INC0163G_G1093	MICHIGAN, LAKE	PCBS (FISH TISSUE)
GREAT LAKES	40400010602	PORTER	INC0163G_G1093	MICHIGAN, LAKE	TOTAL MERCURY (FISH TISSUE)
GREAT LAKES	4040001020020	LAKE	INC01P1002_00	MARQUETTE PARK LAGOONS (WEST)	PCBS (FISH TISSUE)
GREAT LAKES	4040001020010	LAKE	INC01P1019_00	WOLF LAKE	PHOSPHORUS
GREAT LAKES	4040001020020	LAKE	INC01P1083_00	MARQUETTE PARK LAGOONS (EAST)	PCBS (FISH TISSUE)
OHIO RIVER TRIBUTARIES	51402010102	PERRY	INE0112_T1007	NEGLIE CREEK - UNNAMED TRIBUTARY	IMPAIRED BIOTIC COMMUNITIES
OHIO RIVER TRIBUTARIES	51402010102	PERRY	INE0112_T1007	NEGLIE CREEK - UNNAMED TRIBUTARY	DISSOLVED OXYGEN
OHIO RIVER TRIBUTARIES	51402010103	PERRY	INE0113_01	DEER CREEK	DISSOLVED OXYGEN
OHIO RIVER TRIBUTARIES	51402010103	PERRY	INE0113_02	DEER CREEK	DISSOLVED OXYGEN
OHIO RIVER TRIBUTARIES	51402010301	PERRY	INE0131_T1003	TIGE CREEK (UPSTREAM OF I-64)	IMPAIRED BIOTIC COMMUNITIES
OHIO RIVER TRIBUTARIES	51402010301	PERRY	INE0131_T1008	WINDING BRANCH (DOWNSTREAM OF CELINA LAKE)	IMPAIRED BIOTIC COMMUNITIES
OHIO RIVER TRIBUTARIES	51402010302	PERRY	INE0132_T1004A	LITTLE SULPHUR CREEK	IMPAIRED BIOTIC COMMUNITIES
OHIO RIVER TRIBUTARIES	51402010302	PERRY	INE0132_T1007A	WHEATLEY CREEK	IMPAIRED BIOTIC COMMUNITIES
OHIO RIVER TRIBUTARIES	51402010303	PERRY	INE0133_01	MIDDLE FORK ANDERSON RIVER	DISSOLVED OXYGEN
OHIO RIVER TRIBUTARIES	51402010303	PERRY	INE0133_01	MIDDLE FORK ANDERSON RIVER	E. COLI
OHIO RIVER TRIBUTARIES	51402010303	PERRY	INE0133_02	MIDDLE FORK ANDERSON RIVER	DISSOLVED OXYGEN
OHIO RIVER TRIBUTARIES	51402010303	PERRY	INE0133_02	MIDDLE FORK ANDERSON RIVER	E. COLI
OHIO RIVER TRIBUTARIES	51402010303	PERRY	INE0133_03	MIDDLE FORK ANDERSON RIVER	DISSOLVED OXYGEN
OHIO RIVER TRIBUTARIES	51402010303	PERRY	INE0133_03	MIDDLE FORK ANDERSON RIVER	E. COLI
OHIO RIVER TRIBUTARIES	51402010303	PERRY	INE0133_04	MIDDLE FORK ANDERSON RIVER	DISSOLVED OXYGEN
OHIO RIVER TRIBUTARIES	51402010303	PERRY	INE0133_04	MIDDLE FORK ANDERSON RIVER	E. COLI
OHIO RIVER TRIBUTARIES	51402010304	PERRY	INE0134_01	MIDDLE FORK ANDERSON CREEK	IMPAIRED BIOTIC COMMUNITIES
OHIO RIVER TRIBUTARIES	51402010304	PERRY	INE0134_03	MIDDLE FORK ANDERSON RIVER	IMPAIRED BIOTIC COMMUNITIES
OHIO RIVER TRIBUTARIES	51402010304	PERRY	INE0134_T1001A	THEIS CREEK	IMPAIRED BIOTIC COMMUNITIES
OHIO RIVER TRIBUTARIES	51402010304	PERRY	INE0134_T1007	KRAUS CREEK	IMPAIRED BIOTIC COMMUNITIES
OHIO RIVER TRIBUTARIES	51402010401	CRAWFORD	INE0141_01	ANDERSON RIVER	IMPAIRED BIOTIC COMMUNITIES

BASIN	HYDROLOGIC UNIT CODE	COUNTY	ASSESSMENT UNIT ID	ASSESSMENT UNIT NAME	CAUSE OF IMPAIRMENT
OHIO RIVER TRIBUTARIES	51402010401	DUBOIS	INE0141_02	ANDERSON RIVER	IMPAIRED BIOTIC COMMUNITIES
OHIO RIVER TRIBUTARIES	51402010401	CRAWFORD	INE0141_T1001	MITCHELL CREEK	IMPAIRED BIOTIC COMMUNITIES
OHIO RIVER TRIBUTARIES	51402010402	DUBOIS	INE0142_01	HURRICANE CREEK	DISSOLVED OXYGEN
OHIO RIVER TRIBUTARIES	51402010402	DUBOIS	INE0142_01	HURRICANE CREEK	IMPAIRED BIOTIC COMMUNITIES
OHIO RIVER TRIBUTARIES	51402010402	DUBOIS	INE0142_01	HURRICANE CREEK	E. COLI
OHIO RIVER TRIBUTARIES	51402010402	PERRY	INE0142_02	HURRICANE CREEK	DISSOLVED OXYGEN
OHIO RIVER TRIBUTARIES	51402010402	PERRY	INE0142_02	HURRICANE CREEK	E. COLI
OHIO RIVER TRIBUTARIES	51402010402	PERRY	INE0142_02	HURRICANE CREEK	IMPAIRED BIOTIC COMMUNITIES
OHIO RIVER TRIBUTARIES	51402010402	PERRY	INE0142_03	HURRICANE CREEK	E. COLI
OHIO RIVER TRIBUTARIES	51402010402	PERRY	INE0142_03	HURRICANE CREEK	DISSOLVED OXYGEN
OHIO RIVER TRIBUTARIES	51402010402	PERRY	INE0142_03	HURRICANE CREEK	IMPAIRED BIOTIC COMMUNITIES
OHIO RIVER TRIBUTARIES	51402010403	PERRY	INE0143_T1008	ROCKHOUSE BRANCH	IMPAIRED BIOTIC COMMUNITIES
OHIO RIVER TRIBUTARIES	51402010404	PERRY	INE0144_T1007	CROOKS HOLLOW CREEK	IMPAIRED BIOTIC COMMUNITIES
OHIO RIVER TRIBUTARIES	51402010404	PERRY	INE0144_T1008	CROOKS HOLLOW CREEK	IMPAIRED BIOTIC COMMUNITIES
OHIO RIVER TRIBUTARIES	51402010404	SPENCER	INE0144_T1011	SWINGING CREEK - UNNAMED TRIBUTARY (MEINARD HOLLOW)	IMPAIRED BIOTIC COMMUNITIES
OHIO RIVER TRIBUTARIES	51402010404	PERRY	INE0144_T1015	LANMAN RUN	IMPAIRED BIOTIC COMMUNITIES
OHIO RIVER TRIBUTARIES	51402010405	PERRY	INE0145_01	ANDERSON RIVER	E. COLI
OHIO RIVER TRIBUTARIES	51402010405	PERRY	INE0145_01	ANDERSON RIVER	DISSOLVED OXYGEN
OHIO RIVER TRIBUTARIES	51402010404	SPENCER	INE0145_02	ANDERSON RIVER	IMPAIRED BIOTIC COMMUNITIES
OHIO RIVER TRIBUTARIES	51402010405	SPENCER	INE0145_02	ANDERSON RIVER	E. COLI
OHIO RIVER TRIBUTARIES	51402010405	SPENCER	INE0145_02	ANDERSON RIVER	DISSOLVED OXYGEN
OHIO RIVER TRIBUTARIES	51402010405	SPENCER	INE0145_03	ANDERSON RIVER	E. COLI
OHIO RIVER TRIBUTARIES	51402010405	SPENCER	INE0145_03	ANDERSON RIVER	DISSOLVED OXYGEN
OHIO RIVER TRIBUTARIES	51402010405	PERRY	INE0145_04	ANDERSON RIVER	IMPAIRED BIOTIC COMMUNITIES
	51402010405	PERRY	INE0145_04	ANDERSON RIVER	E. COLI
OHIO RIVER TRIBUTARIES	51402010405	PERRY	INE0145_04	ANDERSON RIVER	DISSOLVED OXYGEN
	51402010405	SPENCER	INE0145_05	ANDERSON RIVER	TOTAL MERCURY (FISH TISSUE)
OHIO RIVER TRIBUTARIES	51402010405	SPENCER	INE0145_06	ANDERSON RIVER	IMPAIRED BIOTIC COMMUNITIES
	51402010405	SPENCER	INE0145_06	ANDERSON RIVER	TOTAL MERCURY (FISH TISSUE)
	51402010405		INE0145_06	ANDERSON RIVER	PCBS (FISH TISSUE)
	51402010405	SPENCER	INE0145_07	ANDERSON RIVER	PCBS (FISH TISSUE)
	51402010405	SPENCER	INE0145_07	ANDERSON RIVER	TOTAL MERCURY (FISH TISSUE)
	51402010405	SPENCER	INE0145_07	ANDERSON RIVER	IMPAIRED BIOTIC COMMUNITIES
	51402010405	SPENCER	INE0145_T1001	ANDERSON RIVER	IMPAIRED BIOTIC COMMUNITIES
	51402010501	SPENCER	INE0151_02	CROOKED CREEK	CHLORIDE
OHIO RIVER TRIBUTARIES			INE0151_02	CROOKED CREEK	DISSOLVED OXYGEN
	51402010501	SPENCER	INE0151_02	CROOKED CREEK	E. COLI
	51402010501	SPENCER	INE0151_03	CROOKED CREEK	E. COLI
	51402010501	SPENCER	INE0151_04	CROOKED CREEK	E. COLI
	51402010503	SPENCER	INE0153_01	CROOKED CREEK	DISSOLVED OXYGEN
	51402010503	SPENCER	INE0153_01	CROOKED CREEK	E. COLI
	51402010503	SPENCER	INE0153_02	CROOKED CREEK	DISSOLVED OXYGEN
OHIO RIVER TRIBUTARIES		SPENCER	INE0153_02	CROOKED CREEK	E. COLI
	51402010503	SPENCER	INE0153_03	CROOKED CREEK	DISSOLVED OXYGEN
	51402010503	SPENCER	INE0153_03	CROOKED CREEK	E. COLI
OHIO RIVER TRIBUTARIES	51402010503	SPENCER	INE0153_04	CROOKED CREEK	E. COLI

BASIN	HYDROLOGIC UNIT CODE	COUNTY	ASSESSMENT UNIT ID	ASSESSMENT UNIT NAME	CAUSE OF IMPAIRMENT
OHIO RIVER TRIBUTARIES	51402010503	SPENCER	INE0153_04	CROOKED CREEK	DISSOLVED OXYGEN
OHIO RIVER TRIBUTARIES	51402010503	SPENCER	INE0153_05	CROOKED CREEK	E. COLI
OHIO RIVER TRIBUTARIES	51402010503	SPENCER	INE0153_05	CROOKED CREEK	DISSOLVED OXYGEN
OHIO RIVER TRIBUTARIES	51402010503	SPENCER	INE0153_06	CROOKED CREEK	E. COLI
OHIO RIVER TRIBUTARIES	51402010503	SPENCER	INE0153_06	CROOKED CREEK	DISSOLVED OXYGEN
OHIO RIVER TRIBUTARIES	51402010503	SPENCER	INE0153_07	CROOKED CREEK	E. COLI
OHIO RIVER TRIBUTARIES	51402010503	SPENCER	INE0153_07	CROOKED CREEK	DISSOLVED OXYGEN
OHIO RIVER TRIBUTARIES	51402010503	SPENCER	INE0153_08	CROOKED CREEK	E. COLI
OHIO RIVER TRIBUTARIES	51402010503	SPENCER	INE0153_08	CROOKED CREEK	DISSOLVED OXYGEN
OHIO RIVER TRIBUTARIES	51402010503	SPENCER	INE0153_09	CROOKED CREEK	DISSOLVED OXYGEN
OHIO RIVER TRIBUTARIES	51402010503	SPENCER	INE0153_09	CROOKED CREEK	E. COLI
OHIO RIVER TRIBUTARIES	51402010503	SPENCER	INE0153_10	CROOKED CREEK	DISSOLVED OXYGEN
OHIO RIVER TRIBUTARIES	51402010503	SPENCER	INE0153_10	CROOKED CREEK	E. COLI
OHIO RIVER TRIBUTARIES	51402010503	SPENCER	INE0153_T1016	CROOKED CREEK - UNNAMED TRIBUTARY	IMPAIRED BIOTIC COMMUNITIES
OHIO RIVER TRIBUTARIES	51402010503	SPENCER	INE0153_T1017	CROOKED CREEK - UNNAMED TRIBUTARY	IMPAIRED BIOTIC COMMUNITIES
OHIO RIVER TRIBUTARIES	51402010503	SPENCER	INE0153_T1021	CROOKED CREEK - UNNAMED TRIBUTARY	E. COLI
OHIO RIVER TRIBUTARIES	51402010503	SPENCER	INE0153_T1021	CROOKED CREEK - UNNAMED TRIBUTARY	DISSOLVED OXYGEN
OHIO RIVER TRIBUTARIES	51402010703	SPENCER	INE0173_08	LITTLE SANDY CREEK	IMPAIRED BIOTIC COMMUNITIES
OHIO RIVER TRIBUTARIES	51402010703	SPENCER	INE0173_08	LITTLE SANDY CREEK	DISSOLVED OXYGEN
OHIO RIVER TRIBUTARIES	51402010703	SPENCER	INE0173_09	LITTLE SANDY CREEK	DISSOLVED OXYGEN
OHIO RIVER TRIBUTARIES	51402010703	SPENCER	INE0173_09	LITTLE SANDY CREEK	IMPAIRED BIOTIC COMMUNITIES
OHIO RIVER TRIBUTARIES	51402010703	SPENCER	INE0173_10	LITTLE SANDY CREEK	DISSOLVED OXYGEN
OHIO RIVER TRIBUTARIES	51402010703	SPENCER	INE0173_10	LITTLE SANDY CREEK	IMPAIRED BIOTIC COMMUNITIES
OHIO RIVER TRIBUTARIES	51402010703	SPENCER	INE0173_11	LITTLE SANDY CREEK	IMPAIRED BIOTIC COMMUNITIES
OHIO RIVER TRIBUTARIES	51402010703	SPENCER	INE0173_11	LITTLE SANDY CREEK	DISSOLVED OXYGEN
OHIO RIVER TRIBUTARIES	51402010703	SPENCER	INE0173_12	LITTLE SANDY CREEK	DISSOLVED OXYGEN
OHIO RIVER TRIBUTARIES	51402010703	SPENCER	INE0173_12	LITTLE SANDY CREEK	IMPAIRED BIOTIC COMMUNITIES
OHIO RIVER TRIBUTARIES	51402010703	SPENCER	INE0173_13	LITTLE SANDY CREEK	IMPAIRED BIOTIC COMMUNITIES
OHIO RIVER TRIBUTARIES	51402010703	SPENCER	INE0173_13	LITTLE SANDY CREEK	DISSOLVED OXYGEN
OHIO RIVER TRIBUTARIES	5140201070040	PERRY	INE0174_T1003A	ROCK RUN	IMPAIRED BIOTIC COMMUNITIES
OHIO RIVER TRIBUTARIES	5140201070070	SPENCER	INE0177_T1001A	NEST RUN	IMPAIRED BIOTIC COMMUNITIES
OHIO RIVER TRIBUTARIES	51402010801	SPENCER	INE0181_01	HONEY CREEK	E. COLI
OHIO RIVER TRIBUTARIES	51402010801	SPENCER	INE0181_02	HONEY CREEK	IMPAIRED BIOTIC COMMUNITIES
OHIO RIVER TRIBUTARIES	51402010801	SPENCER	INE0181_02	HONEY CREEK	DISSOLVED OXYGEN
OHIO RIVER TRIBUTARIES	51402010801	SPENCER	INE0181_T1001	HONEY CREEK - UNNAMED TRIBUTARY	E. COLI
OHIO RIVER TRIBUTARIES	51402010801	SPENCER	INE0181_T1002	HONEY CREEK - UNNAMED TRIBUTARY	E. COLI
OHIO RIVER TRIBUTARIES	51402010801	SPENCER	INE0181_T1003	HONEY CREEK - UNNAMED TRIBUTARY	E. COLI
OHIO RIVER TRIBUTARIES	51402010901	DUBOIS	INE0191_01	NORTH FORK LITTLE PIGEON CREEK	IMPAIRED BIOTIC COMMUNITIES
OHIO RIVER TRIBUTARIES	51402010901	DUBOIS	INE0191_02	NORTH FORK LITTLE PIGEON CREEK	IMPAIRED BIOTIC COMMUNITIES
OHIO RIVER TRIBUTARIES	51402010901	DUBOIS	INE0191_03	NORTH FORK LITTLE PIGEON CREEK	IMPAIRED BIOTIC COMMUNITIES
OHIO RIVER TRIBUTARIES	51402010901	DUBOIS	INE0191_T1002	NORTH FORK LITTLE PIGEON CREEK - UNNAMED TRIBUTARY	IMPAIRED BIOTIC COMMUNITIES
OHIO RIVER TRIBUTARIES	51402010905	WARRICK	INE0195_01	LITTLE PIGEON CREEK	DISSOLVED OXYGEN
OHIO RIVER TRIBUTARIES	51402010905	WARRICK	INE0195_01	LITTLE PIGEON CREEK	IMPAIRED BIOTIC COMMUNITIES
OHIO RIVER TRIBUTARIES	51402010905	WARRICK	INE0195_02	LITTLE PIGEON CREEK	IMPAIRED BIOTIC COMMUNITIES
OHIO RIVER TRIBUTARIES	51402010905	WARRICK	INE0195_02	LITTLE PIGEON CREEK	DISSOLVED OXYGEN
OHIO RIVER TRIBUTARIES	51402010905	WARRICK	INE0195_02	LITTLE PIGEON CREEK	E. COLI

BASIN	HYDROLOGIC UNIT CODE	COUNTY	ASSESSMENT UNIT ID	ASSESSMENT UNIT NAME	CAUSE OF IMPAIRMENT
OHIO RIVER TRIBUTARIES	51402010908	SPENCER	INE0198 01	LITTLE PIGEON CREEK	E. COLI
OHIO RIVER TRIBUTARIES	51402010908	SPENCER	INE0198_01	LITTLE PIGEON CREEK	DISSOLVED OXYGEN
	51402010908	SPENCER	INE0198_01	LITTLE PIGEON CREEK	IMPAIRED BIOTIC COMMUNITIES
OHIO RIVER TRIBUTARIES	51402010908	WARRICK	INE0198_02	LITTLE PIGEON CREEK	IMPAIRED BIOTIC COMMUNITIES
OHIO RIVER TRIBUTARIES	51402010908	WARRICK	INE0198_02	LITTLE PIGEON CREEK	E. COLI
OHIO RIVER TRIBUTARIES	51402010908	WARRICK	INE0198_02	LITTLE PIGEON CREEK	DISSOLVED OXYGEN
OHIO RIVER TRIBUTARIES	51402010908	WARRICK	INE0198_03	LITTLE PIGEON CREEK	DISSOLVED OXYGEN
OHIO RIVER TRIBUTARIES	51402010908	WARRICK	INE0198_03	LITTLE PIGEON CREEK	E. COLI
OHIO RIVER TRIBUTARIES	51402010908	WARRICK	INE0198_03	LITTLE PIGEON CREEK	IMPAIRED BIOTIC COMMUNITIES
OHIO RIVER TRIBUTARIES	51402010908	WARRICK	INE0198_04	LITTLE PIGEON CREEK	DISSOLVED OXYGEN
OHIO RIVER TRIBUTARIES	51402010908	WARRICK	INE0198_04	LITTLE PIGEON CREEK	IMPAIRED BIOTIC COMMUNITIES
OHIO RIVER TRIBUTARIES	51402010908	WARRICK	INE0198_04	LITTLE PIGEON CREEK	E. COLI
OHIO RIVER TRIBUTARIES	51402010908	WARRICK	INE0198_05	LITTLE PIGEON CREEK	E. COLI
OHIO RIVER TRIBUTARIES	51402010908	WARRICK	INE0198_05	LITTLE PIGEON CREEK	DISSOLVED OXYGEN
OHIO RIVER TRIBUTARIES	51402010908	SPENCER	INE0198_06	LITTLE PIGEON CREEK	DISSOLVED OXYGEN
OHIO RIVER TRIBUTARIES	51402010908	SPENCER	INE0198_06	LITTLE PIGEON CREEK	E. COLI
OHIO RIVER TRIBUTARIES	51402010908	SPENCER	INE0198_T1018	EAST FORK LITTLE PIGEON CREEK	DISSOLVED OXYGEN
OHIO RIVER TRIBUTARIES	51402010908	SPENCER	INE0198_T1018	EAST FORK LITTLE PIGEON CREEK	NUTRIENTS
OHIO RIVER TRIBUTARIES	51402010908	SPENCER	INE0198_T1022	EAST FORK LITTLE PIGEON RIVER - UNNAMED TRIBUTARY	DISSOLVED OXYGEN
OHIO RIVER TRIBUTARIES	51402010908	SPENCER	INE0198_T1022	EAST FORK LITTLE PIGEON RIVER - UNNAMED TRIBUTARY	NUTRIENTS
OHIO RIVER TRIBUTARIES	51402010908	SPENCER	INE0198_T1023	EAST FORK LITTLE PIGEON RIVER - UNNAMED TRIBUTARY	NUTRIENTS
OHIO RIVER TRIBUTARIES	51402010908	SPENCER	INE0198_T1023	EAST FORK LITTLE PIGEON RIVER - UNNAMED TRIBUTARY	DISSOLVED OXYGEN
OHIO RIVER TRIBUTARIES	51402011003	WARRICK	INE01A3_01	LITTLE PIGEON CREEK	E. COLI
OHIO RIVER TRIBUTARIES	51402011003	WARRICK	INE01A3_02	LITTLE PIGEON CREEK	E. COLI
OHIO RIVER TRIBUTARIES	51402011003	WARRICK	INE01A3_03	LITTLE PIGEON CREEK	E. COLI
OHIO RIVER TRIBUTARIES	51402011003	WARRICK	INE01A3_05	LITLLE PIGEON CREEK	E. COLI
OHIO RIVER TRIBUTARIES	51402011003	SPENCER	INE01A3_06	LITTLE PIGEON CREEK	E. COLI
OHIO RIVER TRIBUTARIES	51402011003	SPENCER	INE01A3_07	LITTLE PIGEON CREEK	E. COLI
OHIO RIVER TRIBUTARIES	51402011004	SPENCER	INE01A4_01	LITTLE PIGEON CREEK	IMPAIRED BIOTIC COMMUNITIES
OHIO RIVER TRIBUTARIES	51402011004	WARRICK	INE01A4_02	LITTLE PIGEON CREEK	IMPAIRED BIOTIC COMMUNITIES
OHIO RIVER TRIBUTARIES	51402011004	SPENCER	INE01A4_03	LITTLE PIGEON CREEK	IMPAIRED BIOTIC COMMUNITIES
OHIO RIVER TRIBUTARIES	51402011004	SPENCER	INE01A4_T1041	HOOPPOLE DITCH - UNNAMED TRIBUTARY	DISSOLVED OXYGEN
OHIO RIVER TRIBUTARIES	51402011004	SPENCER	INE01A4_T1041	HOOPPOLE DITCH - UNNAMED TRIBUTARY	IMPAIRED BIOTIC COMMUNITIES
	51402011006	SPENCER	INE01A6_01	LITTLE PIGEON CREEK	DISSOLVED OXYGEN
	51402011006	SPENCER	INE01A6_01	LITTLE PIGEON CREEK	PCBS (FISH TISSUE)
OHIO RIVER TRIBUTARIES	51402011006	WARRICK	INE01A6_02	LITTLE PIGEON CREEK	PCBS (FISH TISSUE)
OHIO RIVER TRIBUTARIES	51402011006	WARRICK	INE01A6_02	LITTLE PIGEON CREEK	NUTRIENTS
OHIO RIVER TRIBUTARIES	51402011006	WARRICK	INE01A6_02	LITTLE PIGEON CREEK	E. COLI
OHIO RIVER TRIBUTARIES		WARRICK	INE01A6_03	LITTLE PIGEON CREEK	PCBS (FISH TISSUE)
OHIO RIVER TRIBUTARIES	51402011006	WARRICK	INE01A6_03	LITTLE PIGEON CREEK	E. COLI
	51402011006	WARRICK	INE01A6_03	LITTLE PIGEON CREEK	NUTRIENTS
	51402011006	WARRICK	INE01A6_04	LITTLE PIGEON CREEK	PCBS (FISH TISSUE)
OHIO RIVER TRIBUTARIES	51402011006	WARRICK	INE01A6_04	LITTLE PIGEON CREEK	E. COLI
	51402011101	WARRICK	INE01B1_03	CYPRESS CREEK	E. COLI
OHIO RIVER TRIBUTARIES	51402011101	WARRICK	INE01B1_04	CYPRESS CREEK	E. COLI
OHIO RIVER TRIBUTARIES	51402011101	WARRICK	INE01B1_05	CYPRESS CREEK	E. COLI

BASIN	HYDROLOGIC UNIT CODE	COUNTY	ASSESSMENT UNIT ID	ASSESSMENT UNIT NAME	CAUSE OF IMPAIRMENT
OHIO RIVER TRIBUTARIES	51402011101	WARRICK	INE01B1_06	CYPRESS CREEK	E. COLI
OHIO RIVER TRIBUTARIES	51402011101	WARRICK	INE01B1_07	CYPRESS CREEK	E. COLI
OHIO RIVER TRIBUTARIES	51402011101	WARRICK	INE01B1_08	CYPRESS CREEK	E. COLI
OHIO RIVER TRIBUTARIES	51402011102	WARRICK	INE01B2_01	CYPRESS CREEK	PESTICIDES
OHIO RIVER TRIBUTARIES	51402011102	WARRICK	INE01B2_01	CYPRESS CREEK	E. COLI
OHIO RIVER TRIBUTARIES	51402011102	WARRICK	INE01B2_02	CYPRESS CREEK	E. COLI
OHIO RIVER TRIBUTARIES	51402011102	WARRICK	INE01B2_02	CYPRESS CREEK	PESTICIDES
OHIO RIVER TRIBUTARIES	51402011102	WARRICK	INE01B2_03	CYPRESS CREEK	PESTICIDES
OHIO RIVER TRIBUTARIES	51402011102	WARRICK	INE01B2_03	CYPRESS CREEK	E. COLI
OHIO RIVER TRIBUTARIES	5140201140110	WARRICK	INE01EB_T1051	UNNAMED TRIB BARREN FORK	AMMONIA
OHIO RIVER TRIBUTARIES	5140201140110	WARRICK	INE01EB_T1051	UNNAMED TRIB BARREN FORK	рН
OHIO RIVER TRIBUTARIES	5140201140040	DUBOIS	INE01P1021_00	HOLLAND LAKE 1	TASTE AND ODOR
OHIO RIVER TRIBUTARIES	5140201140040	DUBOIS	INE01P1021_00	HOLLAND LAKE 1	ALGAE
OHIO RIVER TRIBUTARIES	5140201140040	DUBOIS	INE01P1054_00	HOLLAND LAKE 2	TASTE AND ODOR
OHIO RIVER TRIBUTARIES	5140201140040	DUBOIS	INE01P1054_00	HOLLAND LAKE 2	ALGAE
OHIO RIVER TRIBUTARIES	51402020101	GIBSON	INE0211_02	HURRICANE CREEK	pH
OHIO RIVER TRIBUTARIES	51402020101	GIBSON	INE0211_T1002	HURRICANE CREEK - UNNAMED TRIBUTARY	E. COLI
OHIO RIVER TRIBUTARIES	51402020104	GIBSON	INE0214_01	PIGEON CREEK	E. COLI
OHIO RIVER TRIBUTARIES	51402020104	GIBSON	INE0214_T1001	PIGEON CREEK - UNNAMED TRIBUTARY	E. COLI
OHIO RIVER TRIBUTARIES	51402020104	GIBSON	INE0214_T1002	PIGEON CREEK - UNNAMED TRIBUTARY	IMPAIRED BIOTIC COMMUNITIES
OHIO RIVER TRIBUTARIES	51402020104	GIBSON	INE0214_T1002	PIGEON CREEK - UNNAMED TRIBUTARY	E. COLI
OHIO RIVER TRIBUTARIES	51402020104	GIBSON	INE0214_T1002	PIGEON CREEK - UNNAMED TRIBUTARY	DISSOLVED OXYGEN
OHIO RIVER TRIBUTARIES	51402020104	GIBSON	INE0214_T1002	PIGEON CREEK - UNNAMED TRIBUTARY	NUTRIENTS
OHIO RIVER TRIBUTARIES	51402020106	GIBSON	INE0216_01	PIGEON CREEK	IMPAIRED BIOTIC COMMUNITIES
OHIO RIVER TRIBUTARIES	51402020106	GIBSON	INE0216_02	WABASH AND ERIE CANAL	E. COLI
OHIO RIVER TRIBUTARIES	51402020106	GIBSON	INE0216_T1002	SNAKE RUN	E. COLI
OHIO RIVER TRIBUTARIES	51402020106	GIBSON	INE0216_T1004	PIGEON CREEK - UNNAMED TRIBUTARY	E. COLI
OHIO RIVER TRIBUTARIES	51402020106	GIBSON	INE0216_T1005	PIGEON CREEK - UNNAMED TRIBUTARY	E. COLI
OHIO RIVER TRIBUTARIES	51402020106	GIBSON	INE0216_T1006	PIGEON CREEK - UNNAMED TRIBUTARY	E. COLI
OHIO RIVER TRIBUTARIES	51402020107	GIBSON	INE0217_03	PIGEON CREEK	E. COLI
OHIO RIVER TRIBUTARIES	51402020107	GIBSON	INE0217_04	WABASH AND ERIE CANAL	E. COLI
OHIO RIVER TRIBUTARIES	51402020107	GIBSON	INE0217_05	PIGEON CREEK - UNNAMED TRIBUTARY	E. COLI
OHIO RIVER TRIBUTARIES	51402020107	GIBSON	INE0217_T1003	SMITH FORK - UNNAMED TRIBUTARY	E. COLI
OHIO RIVER TRIBUTARIES	51402020107	GIBSON	INE0217_T1004	SMITH FORK - UNNAMED TRIBUTARY	E. COLI
OHIO RIVER TRIBUTARIES	51402020202	WARRICK	INE0222_01	BIG CREEK	E. COLI
OHIO RIVER TRIBUTARIES	51402020202	GIBSON	INE0222_T1003	BIG CREEK - UNNAMED TRIBUTARY	E. COLI
OHIO RIVER TRIBUTARIES	51402020202	WARRICK	INE0222_T1004	BIG CREEK - UNNAMED TRIBUTARY	E. COLI
OHIO RIVER TRIBUTARIES	51402020202	WARRICK	INE0222_T1005	BIG CREEK - UNNAMED TRIBUTARY	E. COLI
OHIO RIVER TRIBUTARIES	51402020203	GIBSON	INE0223_T1003	PIGEON CREEK - UNNAMED TRIBUTARY	E. COLI
OHIO RIVER TRIBUTARIES	51402020203	WARRICK	INE0223_T1004	PIGEON CREEK - UNNAMED TRIBUTARY	E. COLI
	51402020203	WARRICK	INE0223_T1007	CLEAR BRANCH	E. COLI
	51402020203	WARRICK	INE0223_T1008	PIGEON CREEK - UNNAMED TRIBUTARY	E. COLI
	51402020203	WARRICK	INE0223_T1009	PIGEON CREEK - UNNAMED TRIBUTARY	E. COLI
	51402020203	WARRICK	INE0223_T1010	SQUAW CREEK	E. COLI
	51402020204	WARRICK	INE0224_01	PIGEON CREEK	IMPAIRED BIOTIC COMMUNITIES
			INE0224_01		

BASIN	HYDROLOGIC UNIT CODE	COUNTY	ASSESSMENT UNIT ID	ASSESSMENT UNIT NAME	CAUSE OF IMPAIRMENT
OHIO RIVER TRIBUTARIES	51402020204	WARRICK	INE0224_01	PIGEON CREEK	NUTRIENTS
OHIO RIVER TRIBUTARIES	51402020204	WARRICK	INE0224_T1001	PIGEON CREEK - UNNAMED TRIBUTARY	E. COLI
OHIO RIVER TRIBUTARIES	51402020204	WARRICK	INE0224_T1008	PIGEON CREEK - UNNAMED TRIBUTARY	E. COLI
OHIO RIVER TRIBUTARIES	51402020301	WARRICK	INE0231_01	BLUEGRASS CREEK	E. COLI
OHIO RIVER TRIBUTARIES	51402020301	VANDERBURGH	INE0231_02	BLUEGRASS CREEK - UNNAMED TRIBUTARY	DISSOLVED OXYGEN
OHIO RIVER TRIBUTARIES	51402020301	VANDERBURGH	INE0231_02	BLUEGRASS CREEK - UNNAMED TRIBUTARY	IMPAIRED BIOTIC COMMUNITIES
OHIO RIVER TRIBUTARIES	51402020305	VANDERBURGH	INE0235_T1002	LOCUST CREEK - UNNAMED TRIBUTARY	E. COLI
OHIO RIVER TRIBUTARIES	51402020306	VANDERBURGH	INE0236_01	PIGEON CREEK	NUTRIENTS
OHIO RIVER TRIBUTARIES	51402020306	VANDERBURGH	INE0236_01	PIGEON CREEK	DISSOLVED OXYGEN
OHIO RIVER TRIBUTARIES	51402020306	VANDERBURGH	INE0236_02	PIGEON CREEK	PCBS (FISH TISSUE)
OHIO RIVER TRIBUTARIES	51402020401	VANDERBURGH	INE0241_02	CARPENTIER CREEK	E. COLI
OHIO RIVER TRIBUTARIES	5140202040120	VANDERBURGH	INE024C_T1004	PIGEON CREEK	PCBS (FISH TISSUE)
OHIO RIVER TRIBUTARIES	51402020601	VANDERBURGH	INE0261_01	BAYOU CREEK	DISSOLVED OXYGEN
OHIO RIVER TRIBUTARIES	51402020601	VANDERBURGH	INE0261_T1004	CYPRESS DALE DITCH	DISSOLVED OXYGEN
OHIO RIVER TRIBUTARIES	51402020601	VANDERBURGH	INE0261_T1005	EDMOND DITCH	DISSOLVED OXYGEN
OHIO RIVER TRIBUTARIES	51402020603	POSEY	INE0263_T1003	PERSIMMON POND DITCH	E. COLI
OHIO RIVER TRIBUTARIES	51402020604	POSEY	INE0264_T1001	MCFADDEN DITCH - UNNAMED TRIBUTARY	E. COLI
OHIO RIVER TRIBUTARIES	5140202070080	POSEY	INE02P1017_00	HOVEY LAKE	PCBS (FISH TISSUE)
GREAT MIAMI RIVER	50800011004	RANDOLPH	ING01A4_01	GREENVILLE CREEK	DISSOLVED OXYGEN
GREAT MIAMI RIVER	50800011004	RANDOLPH	ING01A4_01	GREENVILLE CREEK	E. COLI
GREAT MIAMI RIVER	50800011004	RANDOLPH	ING01A4 01	GREENVILLE CREEK	NUTRIENTS
	50800011004	RANDOLPH	ING01A4_T1001	MORMAN DITCH	E. COLI
GREAT MIAMI RIVER	50800011004	RANDOLPH	ING01A4_T1001	MORMAN DITCH	NUTRIENTS
GREAT MIAMI RIVER	50800011004	RANDOLPH	ING01A4_T1001	MORMAN DITCH	DISSOLVED OXYGEN
GREAT MIAMI RIVER	50800011004	RANDOLPH	ING01A4_T1002	SPARTANBURG CREEK	E. COLI
	50800011004	RANDOLPH	ING01A4_T1002	SPARTANBURG CREEK	DISSOLVED OXYGEN
GREAT MIAMI RIVER	50800011004	RANDOLPH	ING01A4_T1002	SPARTANBURG CREEK	NUTRIENTS
	50800011004	RANDOLPH	ING01A4_T1004	HARSHMAN DITCH	DISSOLVED OXYGEN
GREAT MIAMI RIVER	50800011004	RANDOLPH	ING01A4_T1004	HARSHMAN DITCH	E. COLI
GREAT MIAMI RIVER	50800011004	RANDOLPH	ING01A4_T1004	HARSHMAN DITCH	NUTRIENTS
GREAT MIAMI RIVER	50800011004	RANDOLPH	ING01A4_T1005	ELSON DITCH	E. COLI
GREAT MIAMI RIVER	50800011004	RANDOLPH	ING01A4_T1005	ELSON DITCH	NUTRIENTS
	50800011004	RANDOLPH	ING01A4 T1005	ELSON DITCH	DISSOLVED OXYGEN
	50800020602	UNION	ING0262_01	LITTLE FOUR MILE CREEK	DISSOLVED OXYGEN
GREAT MIAMI RIVER	50800020602	UNION	ING0262 01	LITTLE FOUR MILE CREEK	E. COLI
GREAT MIAMI RIVER	50800020602	UNION	ING0262_01	LITTLE FOUR MILE CREEK	NUTRIENTS
	50800020602	WAYNE	ING0262_01A	LITTLE FOUR MILE CREEK	NUTRIENTS
	50800020602	WAYNE	ING0262_01A	LITTLE FOUR MILE CREEK	E. COLI
	50800020602	WAYNE	ING0262 01A	LITTLE FOUR MILE CREEK	DISSOLVED OXYGEN
	50800020602	UNION	ING0262_02	LITTLE FOUR MILE CREEK	DISSOLVED OXYGEN
GREAT MIAMI RIVER	50800020602	UNION	ING0262_02	LITTLE FOUR MILE CREEK	E. COLI
	50800020602	UNION	ING0262 02	LITTLE FOUR MILE CREEK	NUTRIENTS
	50800020602	UNION	ING0262_03	LITTLE FOUR MILE CREEK	NUTRIENTS
	50800020602	UNION	ING0262_03	LITTLE FOUR MILE CREEK	DISSOLVED OXYGEN
	50800020602	UNION	ING0262_03	LITTLE FOUR MILE CREEK	E. COLI
	50800020602	UNION	ING0262_T1002	CHURCH CREEK	E. COLI

BASIN	HYDROLOGIC UNIT CODE	COUNTY	ASSESSMENT UNIT ID	ASSESSMENT UNIT NAME	CAUSE OF IMPAIRMENT
GREAT MIAMI RIVER	50800020602	UNION	ING0262_T1002	CHURCH CREEK	DISSOLVED OXYGEN
GREAT MIAMI RIVER	50800020602	UNION	ING0262_T1002	CHURCH CREEK	NUTRIENTS
GREAT MIAMI RIVER	50800020602	UNION	ING0262_T1003	FLEISCH RUN	NUTRIENTS
GREAT MIAMI RIVER	50800020602	UNION	ING0262_T1003	FLEISCH RUN	DISSOLVED OXYGEN
GREAT MIAMI RIVER	50800020602	UNION	ING0262_T1003	FLEISCH RUN	E. COLI
GREAT MIAMI RIVER	50800020802	UNION	ING0282_01	INDIAN CREEK	NUTRIENTS
GREAT MIAMI RIVER	50800020802	UNION	ING0282_01	INDIAN CREEK	DISSOLVED OXYGEN
GREAT MIAMI RIVER	50800020802	UNION	ING0282_01	INDIAN CREEK	E. COLI
GREAT MIAMI RIVER	50800020802	UNION	ING0282_02	INDIAN CREEK	DISSOLVED OXYGEN
GREAT MIAMI RIVER	50800020802	UNION	ING0282_02	INDIAN CREEK	E. COLI
GREAT MIAMI RIVER	50800020802	UNION	ING0282_02	INDIAN CREEK	NUTRIENTS
GREAT MIAMI RIVER	50800020802	UNION	ING0282_T1001	WEST FORK FOUR MILE RUN	DISSOLVED OXYGEN
GREAT MIAMI RIVER	50800020802	UNION	ING0282_T1001	WEST FORK FOUR MILE RUN	E. COLI
GREAT MIAMI RIVER	50800020802	UNION	ING0282_T1001	WEST FORK FOUR MILE RUN	NUTRIENTS
GREAT MIAMI RIVER	50800020802	UNION	ING0282_T1002	INDIAN CREEK - UNNAMED TRIBUTARY	E. COLI
GREAT MIAMI RIVER	50800020802	UNION	ING0282_T1002	INDIAN CREEK - UNNAMED TRIBUTARY	NUTRIENTS
GREAT MIAMI RIVER	50800020802	UNION	ING0282_T1002	INDIAN CREEK - UNNAMED TRIBUTARY	DISSOLVED OXYGEN
GREAT MIAMI RIVER	50800020802	UNION	ING0282_T1003	CHARLOTTESVILLE CREEK	E. COLI
GREAT MIAMI RIVER	50800020802	UNION	ING0282_T1003	CHARLOTTESVILLE CREEK	NUTRIENTS
GREAT MIAMI RIVER	50800020802	UNION	ING0282_T1003	CHARLOTTESVILLE CREEK	DISSOLVED OXYGEN
GREAT MIAMI RIVER	50800020802	FRANKLIN	ING0282_T1004	BRANDYWINE CREEK	DISSOLVED OXYGEN
GREAT MIAMI RIVER	50800020802	FRANKLIN	ING0282_T1004	BRANDYWINE CREEK	E. COLI
GREAT MIAMI RIVER	50800020802	FRANKLIN	ING0282_T1004	BRANDYWINE CREEK	NUTRIENTS
GREAT MIAMI RIVER	50800030101	WAYNE	ING0311_01	MORGAN CREEK	E. COLI
GREAT MIAMI RIVER	50800030101	WAYNE	ING0311_T1002	WEST BROOK	E. COLI
GREAT MIAMI RIVER	50800030102	WAYNE	ING0312_01	MARTINDALE CREEK	E. COLI
GREAT MIAMI RIVER	50800030102	WAYNE	ING0312_T1007	PRICE CREEK	E. COLI
GREAT MIAMI RIVER	50800030103	HENRY	ING0313_T1007	WHITE BRANCH	E. COLI
GREAT MIAMI RIVER	50800030106	HENRY	ING0316_01	SUMMONS CREEK	E. COLI
GREAT MIAMI RIVER	50800030107	WAYNE	ING0317_01	MARTINDALE CREEK	E. COLI
GREAT MIAMI RIVER	50800030107	WAYNE	ING0317_T1001	OSER CREEK	E. COLI
GREAT MIAMI RIVER	50800030107	WAYNE	ING0317_T1002	BEARD RUN	E. COLI
GREAT MIAMI RIVER	50800030108	WAYNE	ING0318_01	WHITEWATER RIVER	PCBS (FISH TISSUE)
GREAT MIAMI RIVER	50800030108	WAYNE	ING0318_02	WHITEWATER RIVER	IMPAIRED BIOTIC COMMUNITIES
GREAT MIAMI RIVER	50800030108	WAYNE	ING0318_T1002	NETTLE CREEK	PCBS (FISH TISSUE)
GREAT MIAMI RIVER	50800030108	WAYNE	ING0318_T1003	BEAR CREEK	PCBS (FISH TISSUE)
GREAT MIAMI RIVER	50800030108	WAYNE	ING0318_T1004	PRONGHORN RUN	PCBS (FISH TISSUE)
GREAT MIAMI RIVER	50800030201	RANDOLPH	ING0321_01	MUD CREEK	E. COLI
GREAT MIAMI RIVER	50800030201	RANDOLPH	ING0321_T1001	LITTLE MUD CREEK	E. COLI
GREAT MIAMI RIVER	50800030202	RANDOLPH	ING0322_T1012	BLOOMINGPORT CREEK	DISSOLVED OXYGEN
GREAT MIAMI RIVER	50800030203	WAYNE	ING0323_01	GREENS FORK	TOTAL MERCURY (FISH TISSUE)
GREAT MIAMI RIVER	50800030203	WAYNE	ING0323_T1019	GREENS FORK - UNNAMED TRIBUTARY	E. COLI
GREAT MIAMI RIVER	50800030203	WAYNE	ING0323_T1020	WILLIAMSBURG CREEK	E. COLI
GREAT MIAMI RIVER	50800030204	WAYNE	ING0324_T1005	FRANKLIN CREEK	E. COLI
GREAT MIAMI RIVER	50800030205	WAYNE	ING0325_01	WHITEWATER RIVER, WEST FORK	TOTAL MERCURY (FISH TISSUE)
GREAT MIAMI RIVER	50800030205	WAYNE	ING0325_T1005	MIXED CREEK	E. COLI

BASIN	HYDROLOGIC UNIT CODE	COUNTY	ASSESSMENT UNIT ID	ASSESSMENT UNIT NAME	CAUSE OF IMPAIRMENT
GREAT MIAMI RIVER	50800030301	WAYNE	ING0331_01	NOLANDS FORK	DISSOLVED OXYGEN
GREAT MIAMI RIVER	50800030301	WAYNE	ING0331_01	NOLANDS FORK	IMPAIRED BIOTIC COMMUNITIES
GREAT MIAMI RIVER	50800030303	WAYNE	ING0333_01	NOLANDS FORK	IMPAIRED BIOTIC COMMUNITIES
GREAT MIAMI RIVER	50800030303	WAYNE	ING0333_T1012	WEBSTER CREEK	IMPAIRED BIOTIC COMMUNITIES
GREAT MIAMI RIVER	50800030303	WAYNE	ING0333_T1013	WEB BRANCH	IMPAIRED BIOTIC COMMUNITIES
GREAT MIAMI RIVER	50800030303	WAYNE	ING0333_T1014	SINGLE CREEK	IMPAIRED BIOTIC COMMUNITIES
GREAT MIAMI RIVER	50800030303	WAYNE	ING0333_T1015	LONG CREEK	IMPAIRED BIOTIC COMMUNITIES
GREAT MIAMI RIVER	50800030303	WAYNE	ING0333_T1016	CAIN DITCH	IMPAIRED BIOTIC COMMUNITIES
GREAT MIAMI RIVER	50800030303	WAYNE	ING0333_T1017	RICH CREEK	IMPAIRED BIOTIC COMMUNITIES
GREAT MIAMI RIVER	50800030303	WAYNE	ING0333_T1018	FORK CREEK	IMPAIRED BIOTIC COMMUNITIES
GREAT MIAMI RIVER	50800030303	WAYNE	ING0333_T1019	NOLANDS FORK - UNNAMED TRIBUTARY	IMPAIRED BIOTIC COMMUNITIES
GREAT MIAMI RIVER	50800030303	WAYNE	ING0333_T1020	GEPHART DITCH	IMPAIRED BIOTIC COMMUNITIES
GREAT MIAMI RIVER	50800030303	WAYNE	ING0333_T1021	ROCK RUN CREEK	IMPAIRED BIOTIC COMMUNITIES
GREAT MIAMI RIVER	50800030401	FAYETTE	ING0341_01	KILLBUCK CREEK	TOTAL MERCURY (FISH TISSUE)
GREAT MIAMI RIVER	50800030404	FAYETTE	ING0344_01	KILLBUCK CREEK	TOTAL MERCURY (FISH TISSUE)
GREAT MIAMI RIVER	50800030405	FAYETTE	ING0345_01	WHITEWATER RIVER	PCBS (FISH TISSUE)
GREAT MIAMI RIVER	50800030408	FAYETTE	ING0348_01	WHITEWATER RIVER	PCBS (FISH TISSUE)
GREAT MIAMI RIVER	50800030408	FRANKLIN	ING0348_02	WHITEWATER RIVER	PCBS (FISH TISSUE)
GREAT MIAMI RIVER	50800030408	FRANKLIN	ING0348_03	WHITEWATER RIVER	PCBS (FISH TISSUE)
GREAT MIAMI RIVER	50800030408	FRANKLIN	ING0348_04	WHITEWATER CANAL	E. COLI
GREAT MIAMI RIVER	50800030502	FRANKLIN	ING0352_01	SALT CREEK	DISSOLVED OXYGEN
GREAT MIAMI RIVER	50800030502	FRANKLIN	ING0352_01	SALT CREEK	IMPAIRED BIOTIC COMMUNITIES
GREAT MIAMI RIVER	50800030502	FRANKLIN	ING0352_01	SALT CREEK	NUTRIENTS
GREAT MIAMI RIVER	50800030502	DECATUR	ING0352_T1003	RIGHTHAND FORK SALT CREEK	IMPAIRED BIOTIC COMMUNITIES
GREAT MIAMI RIVER	50800030503	RUSH	ING0353_01	BULL FORK	DISSOLVED OXYGEN
GREAT MIAMI RIVER	50800030503	FRANKLIN	ING0353_T1006	LONG BRANCH	DISSOLVED OXYGEN
GREAT MIAMI RIVER	50800030505	FRANKLIN	ING0355_T1002	HARVEY BRANCH	IMPAIRED BIOTIC COMMUNITIES
GREAT MIAMI RIVER	50800030601	RIPLEY	ING0361_02	PIPE CREEK	DISSOLVED OXYGEN
GREAT MIAMI RIVER	50800030601	RIPLEY	ING0361_T1005	PIPE CREEK - UNNAMED TRIBUTARY	DISSOLVED OXYGEN
GREAT MIAMI RIVER	50800030602	FRANKLIN	ING0362_01	WHITEWATER CANAL	E. COLI
GREAT MIAMI RIVER	50800030602	FRANKLIN	ING0362_01	WHITEWATER CANAL	PCBS (FISH TISSUE)
GREAT MIAMI RIVER	50800030602	FRANKLIN	ING0362_01	WHITEWATER CANAL	IMPAIRED BIOTIC COMMUNITIES
GREAT MIAMI RIVER	50800030605	FRANKLIN	ING0365_01	WHITEWATER RIVER	PCBS (FISH TISSUE)
GREAT MIAMI RIVER	50800030605	FRANKLIN	ING0365_02	WHITEWATER CANAL	PCBS (FISH TISSUE)
GREAT MIAMI RIVER	50800030605	FRANKLIN	ING0365_02	WHITEWATER CANAL	IMPAIRED BIOTIC COMMUNITIES
GREAT MIAMI RIVER	50800030605	FRANKLIN	ING0365_T1003	MCCARTY'S RUN	IMPAIRED BIOTIC COMMUNITIES
GREAT MIAMI RIVER	50800030707	WAYNE	ING0377_02	WHITEWATER RIVER, EAST FORK	PCBS (FISH TISSUE)
GREAT MIAMI RIVER	50800030707	WAYNE	ING0377_03	WHITEWATER RIVER, EAST FORK	PCBS (FISH TISSUE)
GREAT MIAMI RIVER	50800030707	WAYNE	ING0377 03	WHITEWATER RIVER, EAST FORK	E. COLI
GREAT MIAMI RIVER	50800030707	WAYNE	ING0377_T1006	WHITEWATER RIVER, WEST FORK - UNNAMED TRIBUTARY	PCBS (FISH TISSUE)
GREAT MIAMI RIVER	50800030707	WAYNE	ING0377_T1006A	WHITEWATER RIVER, WEST FORK - UNNAMED TRIBUTARY	PCBS (FISH TISSUE)
GREAT MIAMI RIVER	50800030707	WAYNE	ING0377_T1007	SHORT CREEK	PCBS (FISH TISSUE)
GREAT MIAMI RIVER	50800030711	UNION	ING037B_01	WHITEWATER RIVER, EAST FORK	PCBS (FISH TISSUE)
GREAT MIAMI RIVER	50800030712	UNION	ING037C 02	SILVER CREEK	NUTRIENTS
GREAT MIAMI RIVER	50800030712	UNION	ING037C_03	SILVER CREEK	NUTRIENTS
GREAT MIAMI RIVER	50800030713	UNION	ING037D_02	RICHLAND CREEK	E. COLI

BASIN	HYDROLOGIC UNIT CODE	COUNTY	ASSESSMENT UNIT ID	ASSESSMENT UNIT NAME	CAUSE OF IMPAIRMENT
GREAT MIAMI RIVER	50800030713	UNION	ING037D_03	WHITEWATER RIVER, EAST FORK	PCBS (FISH TISSUE)
GREAT MIAMI RIVER	50800030714	UNION	ING037E_05	HANNA CREEK	DISSOLVED OXYGEN
GREAT MIAMI RIVER	50800030714	UNION	ING037E_06	HANNA CREEK	DISSOLVED OXYGEN
GREAT MIAMI RIVER	50800030714	UNION	ING037E_T1001	DUBOIS CREEK	E. COLI
GREAT MIAMI RIVER	50800030716	UNION	ING037G_01	TEMPLETON CREEK	E. COLI
GREAT MIAMI RIVER	50800030716	UNION	ING037G_01	TEMPLETON CREEK	DISSOLVED OXYGEN
GREAT MIAMI RIVER	50800030716	FRANKLIN	ING037G_T1001	WHITEWATER RIVER, EAST FORK - UNNAMED TRIBUTARY	DISSOLVED OXYGEN
GREAT MIAMI RIVER	50800030716	FRANKLIN	ING037G_T1001	WHITEWATER RIVER, EAST FORK - UNNAMED TRIBUTARY	E. COLI
GREAT MIAMI RIVER	50800030716	FRANKLIN	ING037G_T1002	WHITEWATER RIVER, EAST FORK - UNNAMED TRIBUTARY	DISSOLVED OXYGEN
GREAT MIAMI RIVER	50800030716	FRANKLIN	ING037G_T1002	WHITEWATER RIVER, EAST FORK - UNNAMED TRIBUTARY	E. COLI
GREAT MIAMI RIVER	50800030717	UNION	ING037H_T1001	WHITEWATER RIVER, EAST FORK - UNNAMED TRIBUTARY	NUTRIENTS
GREAT MIAMI RIVER	50800030717	UNION	ING037H_T1003	WHITEWATER RIVER, EAST FORK - UNNAMED TRIBUTARY	NUTRIENTS
GREAT MIAMI RIVER	50800030717	FRANKLIN	ING037H_T1006	WHITEWATER RIVER, EAST FORK - UNNAMED TRIBUTARY	NUTRIENTS
GREAT MIAMI RIVER	50800030717	FRANKLIN	ING037H_T1007	WHITEWATER RIVER, EAST FORK - UNNAMED TRIBUTARY	NUTRIENTS
GREAT MIAMI RIVER	50800030801	DEARBORN	ING0381_01	BLUE CREEK	IMPAIRED BIOTIC COMMUNITIES
GREAT MIAMI RIVER	50800030801	DEARBORN	ING0381_01	BLUE CREEK	DISSOLVED OXYGEN
GREAT MIAMI RIVER	50800030802	FRANKLIN	ING0382_01	BLUE CREEK	IMPAIRED BIOTIC COMMUNITIES
GREAT MIAMI RIVER	50800030804	FRANKLIN	ING0384_T1003	RICHLAND CREEK	DISSOLVED OXYGEN
GREAT MIAMI RIVER	50800030804	FRANLKIN	ING0384_T1005	LITTLE CEDAR CREEK	DISSOLVED OXYGEN
GREAT MIAMI RIVER	50800030804	FRANLKIN	ING0384_T1005	LITTLE CEDAR CREEK	E. COLI
GREAT MIAMI RIVER	50800030805	FRANKLIN	ING0385_01	WHITEWATER RIVER	PCBS (FISH TISSUE)
GREAT MIAMI RIVER	50800030806	DEARBORN	ING0386_T1001	LOGAN CREEK	DISSOLVED OXYGEN
GREAT MIAMI RIVER	50800030806	DEARBORN	ING0386_T1001	LOGAN CREEK	PCBS (FISH TISSUE)
GREAT MIAMI RIVER	50800030806	DEARBORN	ING0386_T1001	LOGAN CREEK	TOTAL MERCURY (FISH TISSUE)
GREAT MIAMI RIVER	50800030806	FRANKLIN	ING0386_T1006	CRANES RUN	DISSOLVED OXYGEN
GREAT MIAMI RIVER	50800030806	FRANKLIN	ING0386_T1006A	CRANES RUN - UNNAMED TRIBUTARY	DISSOLVED OXYGEN
GREAT MIAMI RIVER	50800030806	FRANKLIN	ING0386_T1007	JOHNSON FORK - UNNAMED TRIBUTARY	DISSOLVED OXYGEN
GREAT MIAMI RIVER	50800030807	FRANKLIN	ING0387_02	DRY FORK, WHITEWATER RIVER	IMPAIRED BIOTIC COMMUNITIES
GREAT MIAMI RIVER	5080003070040	WAYNE	ING03P1012_00	MIDDLE FORK RESERVOIR	ALGAE
GREAT MIAMI RIVER	5080003070040	WAYNE	ING03P1012_00	MIDDLE FORK RESERVOIR	TASTE AND ODOR
GREAT MIAMI RIVER	5080003070180	FRANKLIN	ING03P1019_00	BROOKVILLE RESERVOIR	PCBS (FISH TISSUE)
OHIO RIVER	5090203	DEARBORN	INH1_01	OHIO RIVER - STATE LINE TO WOOLPER CREEK (KY)	DIOXIN (WATER)
OHIO RIVER	5090203	DEARBORN	INH1_01	OHIO RIVER - STATE LINE TO WOOLPER CREEK (KY)	PCBS (WATER)
OHIO RIVER	5090203	ОНЮ	INH1_02	OHIO RIVER - WOOLPER CREEK (KY) TO MIDDLE CREEK (KY)	DIOXIN (WATER)
OHIO RIVER	5090203	ОНЮ	INH1_02	OHIO RIVER - WOOLPER CREEK (KY) TO MIDDLE CREEK (KY)	PCBS (WATER)
OHIO RIVER	5090203	OHIO	INH1_03	OHIO RIVER - MIDDLE CREEK (KY) TO GRANTS CREEK (IN)	PCBS (WATER)
OHIO RIVER	5090203	OHIO	INH1_03	OHIO RIVER - MIDDLE CREEK (KY) TO GRANTS CREEK (IN)	DIOXIN (WATER)
OHIO RIVER	5090203	SWITZERLAND	INH1_04	OHIO RIVER - GRANTS CREEK (IN) TO HAMILTON, KY	DIOXIN (WATER)
OHIO RIVER	5090203	SWITZERLAND	INH1 04	OHIO RIVER - GRANTS CREEK (IN) TO HAMILTON, KY	PCBS (WATER)
OHIO RIVER	5090203	SWITZERLAND	INH1 05	OHIO RIVER - HAMILTON, KY TO WADE CREEK (IN)	DIOXIN (WATER)
OHIO RIVER	5090203	SWITZERLAND	INH1_05	OHIO RIVER - HAMILTON, KY TO WADE CREEK (IN)	PCBS (WATER)
OHIO RIVER	5090203	SWITZERLAND	INH1_06	OHIO RIVER - WADE CREEK (IN) TO BIG SUGAR CREEK (KY)	DIOXIN (WATER)
OHIO RIVER	5090203	SWITZERLAND	INH1_06	OHIO RIVER - WADE CREEK (IN) TO BIG SUGAR CREEK (KY)	PCBS (WATER)
OHIO RIVER	5090203	SWITZERLAND	INH1_07	OHIO RIVER - BIG SUGAR CREEK (KY) TO BRYANT CREEK (IN)	DIOXIN (WATER)
OHIO RIVER	5090203	SWITZERLAND	INH1 07	OHIO RIVER - BIG SUGAR CREEK (KY) TO BRYANT CREEK (IN)	PCBS (WATER)
OHIO RIVER	5090203	SWITZERLAND	INH1_08	OHIO RIVER - BRYANT CREEK (IN) TO MARKLAND LOCKS AND DAM	DIOXIN (WATER)

BASIN HYE	DROLOGIC UNIT CODE	COUNTY	ASSESSMENT UNIT ID	ASSESSMENT UNIT NAME	CAUSE OF IMPAIRMENT
OHIO RIVER 509	90203	SWITZERLAND	INH1_08	OHIO RIVER - BRYANT CREEK (IN) TO MARKLAND LOCKS AND DAM	PCBS (WATER)
OHIO RIVER 509	90203	SWITZERLAND	INH2_01	OHIO RIVER - MARKLAND LOCKS AND DAM TO BLACK ROCK CREEK (KY)	DIOXIN (WATER)
OHIO RIVER 509	90203	SWITZERLAND	INH2_01	OHIO RIVER - MARKLAND LOCKS AND DAM TO BLACK ROCK CREEK (KY)	PCBS (WATER)
OHIO RIVER 514	10101	SWITZERLAND	INH2_01	OHIO RIVER - MARKLAND LOCKS AND DAM TO BLACK ROCK CREEK (KY)	TOTAL MERCURY (WATER)
OHIO RIVER 509	90203	SWITZERLAND	INH2_02	OHIO RIVER - BLACK ROCK CREEK (KY) TO 2 MILES DS OF INDIAN C	DIOXIN (WATER)
OHIO RIVER 509	90203	SWITZERLAND	INH2_02	OHIO RIVER - BLACK ROCK CREEK (KY) TO 2 MILES DS OF INDIAN C	PCBS (WATER)
OHIO RIVER 514	10101	SWITZERLAND	INH2_02	OHIO RIVER - BLACK ROCK CREEK (KY) TO 2 MILES DS OF INDIAN CREEK (IN)	TOTAL MERCURY (WATER)
OHIO RIVER 509	90203	SWITZERLAND	INH2_03	OHIO RIVER - 2 MILES DS OF INDIAN CREEK (IN) TO KENTUCKY RIV	DIOXIN (WATER)
OHIO RIVER 509	90203	SWITZERLAND	INH2_03	OHIO RIVER - 2 MILES DS OF INDIAN CREEK (IN) TO KENTUCKY RIV	PCBS (WATER)
OHIO RIVER 514	10101	SWITZERLAND	INH2_03	OHIO RIVER - 2 MILES DS OF INDIAN CREEK (IN) TO KENTUCKY RIVER (KY)	TOTAL MERCURY (WATER)
			INH3_01	OHIO RIVER - KENTYCKY RIVER (KY) TO INDIAN KENTUCK CREEK (IN	DIOXIN (WATER)
			INH3 01	OHIO RIVER - KENTYCKY RIVER (KY) TO INDIAN KENTUCK CREEK (IN	PCBS (WATER)
			INH3_01	OHIO RIVER - KENTYCKY RIVER (KY) TO INDIAN KENTUCK CREEK (IN)	TOTAL MERCURY (WATER)
			INH3_02	OHIO RIVER - INDIAN KENTUCK CREEK (IN) TO TO EAGLE HOLLOW, I	DIOXIN (WATER)
			INH3 02	OHIO RIVER - INDIAN KENTUCK CREEK (IN) TO TO EAGLE HOLLOW, I	PCBS (WATER)
			INH3_02	OHIO RIVER - INDIAN KENTUCK CREEK (IN) TO TO EAGLE HOLLOW, IN	TOTAL MERCURY (WATER)
			INH3_02	OHIO RIVER - INDIAN RENTOCK CREEK (IN) TO TO EAGLE HOLLOW, IN	TOTAL MERCURY (WATER)
			INH3_03	OHIO RIVER - EAGLE HOLLOW, IN TO CLIFTY CREEK (IN) OHIO RIVER - EAGLE HOLLOW, IN TO CLIFTY CREEK (IN)	DIOXIN (WATER)
			_		, ,
			INH3_03	OHIO RIVER - EAGLE HOLLOW, IN TO CLIFTY CREEK (IN)	PCBS (WATER)
			INH3_04	OHIO RIVER - CLIFTY CREEK (IN) TO HARTE FALLS CREEK (IN)	TOTAL MERCURY (WATER)
			INH3_04	OHIO RIVER - CLIFTY CREEK (IN) TO HARTE FALLS CREEK (IN)	PCBS (WATER)
	10101		INH3_04	OHIO RIVER - CLIFTY CREEK (IN) TO HARTE FALLS CREEK (IN)	DIOXIN (WATER)
			INH3_05	OHIO RIVER - HARTE FALLS (IN) TO MARBLE HILL, IN	DIOXIN (WATER)
			INH3_05	OHIO RIVER - HARTE FALLS (IN) TO MARBLE HILL, IN	PCBS (WATER)
			INH3_05	OHIO RIVER - HARTE FALLS (IN) TO MARBLE HILL, IN	TOTAL MERCURY (WATER)
			INH3_06	OHIO RIVER - MARBLE HILL, IN TO PATTONS CREEK (KY)	DIOXIN (WATER)
OHIO RIVER 514	10101	CLARK	INH3_06	OHIO RIVER - MARBLE HILL, IN TO PATTONS CREEK (KY)	PCBS (WATER)
OHIO RIVER 514	10101	CLARK	INH3_06	OHIO RIVER - MARBLE HILL, IN TO PATTONS CREEK (KY)	TOTAL MERCURY (WATER)
OHIO RIVER 514	10101	CLARK	INH3_07	OHIO RIVER - PATTONS CREEK (KY) TO WESTPORT, KY	DIOXIN (WATER)
OHIO RIVER 514	10101	CLARK	INH3_07	OHIO RIVER - PATTONS CREEK (KY) TO WESTPORT, KY	PCBS (WATER)
OHIO RIVER 514	10101	CLARK	INH3_07	OHIO RIVER - PATTONS CREEK (KY) TO WESTPORT, KY	TOTAL MERCURY (WATER)
OHIO RIVER 514	10101	CLARK	INH3_08	OHIO RIVER - WESTPORT, KY TO OWEN CREEK (IN)	PCBS (WATER)
OHIO RIVER 514	10101	CLARK	INH3_08	OHIO RIVER - WESTPORT, KY TO OWEN CREEK (IN)	TOTAL MERCURY (WATER)
OHIO RIVER 514	10101	CLARK	INH3_08	OHIO RIVER - WESTPORT, KY TO OWEN CREEK (IN)	DIOXIN (WATER)
OHIO RIVER 514	10101	CLARK	INH3_09	OHIO RIVER - OWN CREEK (IN) TO JENNY LIND RUN (IN)	PCBS (WATER)
OHIO RIVER 514	10101	CLARK	INH3_09	OHIO RIVER - OWN CREEK (IN) TO JENNY LIND RUN (IN)	DIOXIN (WATER)
OHIO RIVER 514	10101	CLARK	INH3_09	OHIO RIVER - OWN CREEK (IN) TO JENNY LIND RUN (IN)	TOTAL MERCURY (WATER)
			INH3_10	OHIO RIVER - JENNY LIND RUN (IN) TO UTICA, IN	DIOXIN (WATER)
		CLARK	INH3_10	OHIO RIVER - JENNY LIND RUN (IN) TO UTICA, IN	E. COLI
		CLARK	INH3_10	OHIO RIVER - JENNY LIND RUN (IN) TO UTICA, IN	PCBS (WATER)
		CLARK	INH3_10	OHIO RIVER - JENNY LIND RUN (IN) TO UTICA, IN	TOTAL MERCURY (WATER)
		CLARK	INH3_11	OHIO RIVER - UTICA, IN TO JEFFERSONVILLE, IN	DIOXIN (WATER)
			INH3_11	OHIO RIVER - UTICA, IN TO JEFFERSONVILLE, IN	PCBS (WATER)
		CLARK	INH3_11	OHIO RIVER - UTICA, IN TO JEFFERSONVILLE, IN	TOTAL MERCURY (WATER)
			INH3_11	OHIO RIVER - UTICA, IN TO JEFFERSONVILLE, IN OHIO RIVER - JEFFERSONVILLE, IN TO MCALPINE LOCKS AND DAM	DIOXIN (WATER)
				1	, ,
OHIO RIVER 514	10101	CLARK	INH3_12	OHIO RIVER - JEFFERSONVILLE, IN TO MCALPINE LOCKS AND DAM	PCBS (WATER)

BASIN HY	YDROLOGIC UNIT CODE	COUNTY	ASSESSMENT UNIT ID	ASSESSMENT UNIT NAME	CAUSE OF IMPAIRMENT
OHIO RIVER 51	40101	CLARK	INH3_12	OHIO RIVER - JEFFERSONVILLE, IN TO MCALPINE LOCKS AND DAM	TOTAL MERCURY (WATER)
OHIO RIVER 51	40101	CLARK	INH3_12	OHIO RIVER - JEFFERSONVILLE, IN TO MCALPINE LOCKS AND DAM	E. COLI
OHIO RIVER 51	40101	FLOYD	INH3_13	OHIO RIVER - MCALPINE LOCKS AND DAM TO NEW ALBANY, IN	DIOXIN (WATER)
OHIO RIVER 51	40101	FLOYD	INH3_13	OHIO RIVER - MCALPINE LOCKS AND DAM TO NEW ALBANY, IN	TOTAL MERCURY (WATER)
OHIO RIVER 51	40101	FLOYD	INH3_13	OHIO RIVER - MCALPINE LOCKS AND DAM TO NEW ALBANY, IN	E. COLI
OHIO RIVER 51	40101	FLOYD	INH3_13	OHIO RIVER - MCALPINE LOCKS AND DAM TO NEW ALBANY, IN	PCBS (WATER)
OHIO RIVER 51	40101	FLOYD	INH4_01	OHIO RIVER - NEW ALBANY, IN TO MILL CREEK CUTOFF (KY)	E. COLI
OHIO RIVER 51	40101	FLOYD	INH4_01	OHIO RIVER - NEW ALBANY, IN TO MILL CREEK CUTOFF (KY)	PCBS (WATER)
OHIO RIVER 51	40101	FLOYD	INH4_01	OHIO RIVER - NEW ALBANY, IN TO MILL CREEK CUTOFF (KY)	DIOXIN (WATER)
OHIO RIVER 51	40101	FLOYD	INH4_01	OHIO RIVER - NEW ALBANY, IN TO MILL CREEK CUTOFF (KY)	TOTAL MERCURY (WATER)
OHIO RIVER 51	40101	HARRISON	INH4_02	OHIO RIVER - MILL CREEK CUTOFF (KY) TO SUGAR GROVE, IN	TOTAL MERCURY (WATER)
OHIO RIVER 51	40101	HARRISON	INH4_02	OHIO RIVER - MILL CREEK CUTOFF (KY) TO SUGAR GROVE, IN	DIOXIN (WATER)
OHIO RIVER 51	40101	HARRISON	INH4_02	OHIO RIVER - MILL CREEK CUTOFF (KY) TO SUGAR GROVE, IN	E. COLI
OHIO RIVER 51	40101	HARRISON	INH4_02	OHIO RIVER - MILL CREEK CUTOFF (KY) TO SUGAR GROVE, IN	PCBS (WATER)
OHIO RIVER 51	40101	HARRISON	INH4_03	OHIO RIVER - SUGAR GROVE, IN TO MEADOW LAWN, KY	DIOXIN (WATER)
OHIO RIVER 51	40101	HARRISON	INH4_03	OHIO RIVER - SUGAR GROVE, IN TO MEADOW LAWN, KY	E. COLI
OHIO RIVER 51	40101	HARRISON	INH4_03	OHIO RIVER - SUGAR GROVE, IN TO MEADOW LAWN, KY	TOTAL MERCURY (WATER)
OHIO RIVER 51	40101	HARRISON	INH4_03	OHIO RIVER - SUGAR GROVE, IN TO MEADOW LAWN, KY	PCBS (WATER)
OHIO RIVER 51	40101	HARRISON	INH4_04	OHIO RIVER - MEADOW LAWN, KY TO SALT RIVER (KY)	DIOXIN (WATER)
OHIO RIVER 51	40101	HARRISON	INH4_04	OHIO RIVER - MEADOW LAWN, KY TO SALT RIVER (KY)	E. COLI
OHIO RIVER 51	40101	HARRISON	INH4_04	OHIO RIVER - MEADOW LAWN, KY TO SALT RIVER (KY)	PCBS (WATER)
OHIO RIVER 51	40101	HARRISON	INH4_04	OHIO RIVER - MEADOW LAWN, KY TO SALT RIVER (KY)	TOTAL MERCURY (WATER)
OHIO RIVER 51	40101	HARRISON	INH4_05	OHIO RIVER - SALT RIVER (KY) TO MOSQUITO CREEK (IN)	DIOXIN (WATER)
OHIO RIVER 51	40101	HARRISON	INH4_05	OHIO RIVER - SALT RIVER (KY) TO MOSQUITO CREEK (IN)	E. COLI
OHIO RIVER 51	40101	HARRISON	INH4_05	OHIO RIVER - SALT RIVER (KY) TO MOSQUITO CREEK (IN)	PCBS (WATER)
OHIO RIVER 51	40101	HARRISON	INH4_05	OHIO RIVER - SALT RIVER (KY) TO MOSQUITO CREEK (IN)	TOTAL MERCURY (WATER)
OHIO RIVER 51	40201	HARRISON	INH5_01	OHIO RIVER - MOSQITO CREEK (IN) TO DOE RUN (KY)	TOTAL MERCURY (WATER)
OHIO RIVER 51	40201	HARRISON	INH5_01	OHIO RIVER - MOSQITO CREEK (IN) TO DOE RUN (KY)	DIOXIN (WATER)
OHIO RIVER 51	40201	HARRISON	INH5_01	OHIO RIVER - MOSQITO CREEK (IN) TO DOE RUN (KY)	PCBS (WATER)
OHIO RIVER 51	40201	HARRISON	INH5_01	OHIO RIVER - MOSQITO CREEK (IN) TO DOE RUN (KY)	E. COLI
OHIO RIVER 51	40201	HARRISON	INH5_02	OHIO RIVER - DOE RUN (KY) TO BUCK CREEK (KY)	DIOXIN (WATER)
OHIO RIVER 51	40201	HARRISON	INH5_02	OHIO RIVER - DOE RUN (KY) TO BUCK CREEK (KY)	E. COLI
OHIO RIVER 51	40201	HARRISON	INH5_02	OHIO RIVER - DOE RUN (KY) TO BUCK CREEK (KY)	PCBS (WATER)
OHIO RIVER 51	40201	HARRISON	INH5_02	OHIO RIVER - DOE RUN (KY) TO BUCK CREEK (KY)	TOTAL MERCURY (WATER)
OHIO RIVER 51	40201	HARRISON	INH5_03	OHIO RIVER - BUCK CREEK (KY) TO FRENCH CREEK (KY)	E. COLI
OHIO RIVER 51	40201	HARRISON	INH5_03	OHIO RIVER - BUCK CREEK (KY) TO FRENCH CREEK (KY)	PCBS (WATER)
OHIO RIVER 51	40201		_	OHIO RIVER - BUCK CREEK (KY) TO FRENCH CREEK (KY)	DIOXIN (WATER)
OHIO RIVER 51	40201		_	OHIO RIVER - BUCK CREEK (KY) TO FRENCH CREEK (KY)	TOTAL MERCURY (WATER)
				OHIO RIVER - FRENCH CREEK (KY) TO NEW AMSTERDAM, IN	E. COLI
			_	OHIO RIVER - FRENCH CREEK (KY) TO NEW AMSTERDAM, IN	DIOXIN (WATER)
			INH5_04	OHIO RIVER - FRENCH CREEK (KY) TO NEW AMSTERDAM, IN	TOTAL MERCURY (WATER)
				OHIO RIVER - FRENCH CREEK (KY) TO NEW AMSTERDAM, IN	PCBS (WATER)
				OHIO RIVER - NEW AMSTERDAM, IN TO BLUE RIVER (IN)	TOTAL MERCURY (WATER)
			INH5_05	OHIO RIVER - NEW AMSTERDAM, IN TO BLUE RIVER (IN)	PCBS (WATER)
			_	OHIO RIVER - NEW AMSTERDAM, IN TO BLUE RIVER (IN)	DIOXIN (WATER)
		HARRISON	INH5_05	OHIO RIVER - NEW AMSTERDAM, IN TO BLUE RIVER (IN)	E. COLI

BASIN HYI	DROLOGIC UNIT CODE	COUNTY	ASSESSMENT UNIT ID	ASSESSMENT UNIT NAME	CAUSE OF IMPAIRMENT
OHIO RIVER 514	10201	CRAWFORD	INH5_06	OHIO RIVER - BLUE RIVER (IN) TO WOLF CREEK (KY)	E. COLI
OHIO RIVER 514	10201	CRAWFORD	INH5_06	OHIO RIVER - BLUE RIVER (IN) TO WOLF CREEK (KY)	PCBS (WATER)
OHIO RIVER 514	10201	CRAWFORD	INH5_06	OHIO RIVER - BLUE RIVER (IN) TO WOLF CREEK (KY)	DIOXIN (WATER)
OHIO RIVER 514	10201	CRAWFORD	INH5_06	OHIO RIVER - BLUE RIVER (IN) TO WOLF CREEK (KY)	TOTAL MERCURY (WATER)
OHIO RIVER 514	10201	CRAWFORD	INH5_07	OHIO RIVER - WOLF CREEK (KY) TO LITTLE BLUE RIVER (IN)	TOTAL MERCURY (WATER)
OHIO RIVER 514	10201	CRAWFORD	INH5_07	OHIO RIVER - WOLF CREEK (KY) TO LITTLE BLUE RIVER (IN)	DIOXIN (WATER)
OHIO RIVER 514	10201	CRAWFORD	INH5_07	OHIO RIVER - WOLF CREEK (KY) TO LITTLE BLUE RIVER (IN)	E. COLI
OHIO RIVER 514	10201	CRAWFORD	INH5 07	OHIO RIVER - WOLF CREEK (KY) TO LITTLE BLUE RIVER (IN)	PCBS (WATER)
OHIO RIVER 514	10201	PERRY	INH5_08	OHIO RIVER - LITTLE BLUE RIVER (IN) TO SPRING CREEK (KY)	TOTAL MERCURY (WATER)
OHIO RIVER 514	10201			OHIO RIVER - LITTLE BLUE RIVER (IN) TO SPRING CREEK (KY)	DIOXIN (WATER)
OHIO RIVER 514	10201		_	OHIO RIVER - LITTLE BLUE RIVER (IN) TO SPRING CREEK (KY)	E. COLI
OHIO RIVER 514	10201		_	OHIO RIVER - LITTLE BLUE RIVER (IN) TO SPRING CREEK (KY)	PCBS (WATER)
OHIO RIVER 514	10201		_		DIOXIN (WATER)
					E. COLI
			INH5 09		PCBS (WATER)
				OHIO RIVER - SPRING CREEK (KY) TO OIL CREEK (IN)	TOTAL MERCURY (WATER)
			_	OHIO RIVER - OIL CREEK (IN) TO YELLOW BANK CREEK (KY)	TOTAL MERCURY (WATER)
					E. COLI
					PCBS (WATER)
			_		DIOXIN (WATER)
			_		PCBS (WATER)
			_		E. COLI
			_		DIOXIN (WATER)
				OHIO RIVER - YELLOW BANK CREEK (KY) TO SINKING CREEK (KY) OHIO RIVER - YELLOW BANK CREEK (KY) TO SINKING CREEK (KY)	TOTAL MERCURY (WATER)
					, ,
				OHIO RIVER - SINKING CREEK (KY) TO BEAR CREEK (IN)	TOTAL MERCURY (WATER) PCBS (WATER)
					,
			INH5_12	, , , , , , , , , , , , , , , , , , , ,	DIOXIN (WATER)
			_		E. COLI
					DIOXIN (WATER)
					E. COLI
					PCBS (WATER)
			_	OHIO RIVER - BEAR CREEK (IN) TO CLOVER CREEK (KY)	TOTAL MERCURY (WATER)
			_		E. COLI
OHIO RIVER 514	10201	PERRY	INH5_14	OHIO RIVER - CLOVER CREEK (KY) TO DEER CREEK (IN)	PCBS (WATER)
OHIO RIVER 514	10201	PERRY	INH5_14	OHIO RIVER - CLOVER CREEK (KY) TO DEER CREEK (IN)	DIOXIN (WATER)
OHIO RIVER 514	10201	PERRY	INH5_14	OHIO RIVER - CLOVER CREEK (KY) TO DEER CREEK (IN)	TOTAL MERCURY (WATER)
OHIO RIVER 514	10201	PERRY	INH5_15	OHIO RIVER - DEER CREEK (IN) TO CANNELTON LOCKS AND DAM	TOTAL MERCURY (WATER)
OHIO RIVER 514	10201	PERRY	INH5_15	OHIO RIVER - DEER CREEK (IN) TO CANNELTON LOCKS AND DAM	DIOXIN (WATER)
HIO RIVER 514	10201	PERRY	INH5_15	OHIO RIVER - DEER CREEK (IN) TO CANNELTON LOCKS AND DAM	E. COLI
HIO RIVER 514	10201	PERRY	INH5_15	OHIO RIVER - DEER CREEK (IN) TO CANNELTON LOCKS AND DAM	PCBS (WATER)
OHIO RIVER 514	10201	PERRY	INH5_16	OHIO RIVER - CANNELTON LOCKS AND DAM TO TELL CITY, IN	DIOXIN (WATER)
OHIO RIVER 514	10201	PERRY	INH5_16	OHIO RIVER - CANNELTON LOCKS AND DAM TO TELL CITY, IN	E. COLI
OHIO RIVER 514	10201	PERRY	INH5_16	OHIO RIVER - CANNELTON LOCKS AND DAM TO TELL CITY, IN	PCBS (WATER)
OHIO RIVER 514	10201	PERRY	INH5_16	OHIO RIVER - CANNELTON LOCKS AND DAM TO TELL CITY, IN	TOTAL MERCURY (WATER)
OHIO RIVER 514	10201	PERRY	INH6_01	OHIO RIVER - TELL CITY, IN TO ANDERSON RIVER (IN)	DIOXIN (WATER)
OHIO RIVER 514	10201	PERRY	INH6_01	OHIO RIVER - TELL CITY, IN TO ANDERSON RIVER (IN)	TOTAL MERCURY (WATER)

BASIN HYI	DROLOGIC UNIT CODE	COUNTY	ASSESSMENT UNIT ID	ASSESSMENT UNIT NAME	CAUSE OF IMPAIRMENT
OHIO RIVER 514	40201	PERRY	INH6_01	OHIO RIVER - TELL CITY, IN TO ANDERSON RIVER (IN)	E. COLI
OHIO RIVER 514	40201	PERRY	INH6_01	OHIO RIVER - TELL CITY, IN TO ANDERSON RIVER (IN)	PCBS (WATER)
OHIO RIVER 514	40201	SPENCER	INH6_02	OHIO RIVER - ANDERSON RIVER (IN) TO CROOKED CREEK (IN)	TOTAL MERCURY (WATER)
OHIO RIVER 514	40201	SPENCER	INH6_02	OHIO RIVER - ANDERSON RIVER (IN) TO CROOKED CREEK (IN)	DIOXIN (WATER)
OHIO RIVER 514	40201	SPENCER	INH6_02	OHIO RIVER - ANDERSON RIVER (IN) TO CROOKED CREEK (IN)	E. COLI
OHIO RIVER 514	40201	SPENCER	INH6_02	OHIO RIVER - ANDERSON RIVER (IN) TO CROOKED CREEK (IN)	PCBS (WATER)
OHIO RIVER 514	40201	SPENCER	INH6_03	OHIO RIVER - CROOKED CREEK (IN) TO YELLOW CREEK (KY) NEAR LE	PCBS (WATER)
OHIO RIVER 514	40201	SPENCER	INH6_03	OHIO RIVER - CROOKED CREEK (IN) TO YELLOW CREEK (KY) NEAR LE	DIOXIN (WATER)
OHIO RIVER 514	40201	SPENCER	INH6_03	OHIO RIVER - CROOKED CREEK (IN) TO YELLOW CREEK (KY) NEAR LE	TOTAL MERCURY (WATER)
OHIO RIVER 514	40201	SPENCER	INH6_03	OHIO RIVER - CROOKED CREEK (IN) TO YELLOW CREEK (KY) NEAR LE	E. COLI
OHIO RIVER 514	40201	SPENCER	INH6_04	OHIO RIVER - YELLOW CREEK (KY) NEAR LEWISPORT, KY TO GRANDVI	TOTAL MERCURY (WATER)
OHIO RIVER 514	40201	SPENCER	INH6_04	OHIO RIVER - YELLOW CREEK (KY) NEAR LEWISPORT, KY TO GRANDVI	DIOXIN (WATER)
OHIO RIVER 514	40201	SPENCER	INH6_04	OHIO RIVER - YELLOW CREEK (KY) NEAR LEWISPORT, KY TO GRANDVI	E. COLI
OHIO RIVER 514	40201	SPENCER	_	OHIO RIVER - YELLOW CREEK (KY) NEAR LEWISPORT, KY TO GRANDVI	PCBS (WATER)
<u> </u>			INH6_05	OHIO RIVER - GRANDVIEW, IN TO ROCKPORT, IN	TOTAL MERCURY (WATER)
OHIO RIVER 514	40201	SPENCER	_	OHIO RIVER - GRANDVIEW, IN TO ROCKPORT, IN	PCBS (WATER)
OHIO RIVER 514	40201	SPENCER		OHIO RIVER - GRANDVIEW, IN TO ROCKPORT, IN	DIOXIN (WATER)
OHIO RIVER 514			_	OHIO RIVER - GRANDVIEW, IN TO ROCKPORT, IN	E. COLI
OHIO RIVER 514	40201			OHIO RIVER - ROCKPORT, IN TO YELLOW CREEK (KY) NEAR OWNESBOR	PCBS (WATER)
OHIO RIVER 514	40201			OHIO RIVER - ROCKPORT, IN TO YELLOW CREEK (KY) NEAR OWNESBOR	E. COLI
OHIO RIVER 514	40201		_	OHIO RIVER - ROCKPORT, IN TO YELLOW CREEK (KY) NEAR OWNESBOR	DIOXIN (WATER)
			_	OHIO RIVER - ROCKPORT, IN TO YELLOW CREEK (KY) NEAR OWNESBOR	TOTAL MERCURY (WATER)
				OHIO RIVER - YELLOW CREEK (KY) TO CANEY CREEK (IN)	TOTAL MERCURY (WATER)
OHIO RIVER 514	40201			OHIO RIVER - YELLOW CREEK (KY) TO CANEY CREEK (IN)	DIOXIN (WATER)
OHIO RIVER 514				OHIO RIVER - YELLOW CREEK (KY) TO CANEY CREEK (IN)	E. COLI
			_	OHIO RIVER - YELLOW CREEK (KY) TO CANEY CREEK (IN)	PCBS (WATER)
OHIO RIVER 514			 INH6_08	OHIO RIVER - CANEY CREEK (IN) TO LITTLE PIGEON CREEK (IN)	TOTAL MERCURY (WATER)
				OHIO RIVER - CANEY CREEK (IN) TO LITTLE PIGEON CREEK (IN)	DIOXIN (WATER)
		SPENCER		OHIO RIVER - CANEY CREEK (IN) TO LITTLE PIGEON CREEK (IN)	PCBS (WATER)
			_	OHIO RIVER - CANEY CREEK (IN) TO LITTLE PIGEON CREEK (IN)	E. COLI
				OHIO RIVER - LITTLE PIGEON CREEK (IN) TO FRENCH ISLANDS NOS	TOTAL MERCURY (WATER)
		SPENCER		OHIO RIVER - LITTLE PIGEON CREEK (IN) TO FRENCH ISLANDS NOS	DIOXIN (WATER)
				OHIO RIVER - LITTLE PIGEON CREEK (IN) TO FRENCH ISLANDS NOS	E. COLI
		SPENCER	INH6_09	OHIO RIVER - LITTLE PIGEON CREEK (IN) TO FRENCH ISLANDS NOS	PCBS (WATER)
		WARRICK		OHIO RIVER - FRENCH ISLANDS, NOS 1 AND 2 TO NEWBURGH LOCKS A	TOTAL MERCURY (WATER)
				OHIO RIVER - FRENCH ISLANDS, NOS 1 AND 2 TO NEWBURGH LOCKS A	PCBS (WATER)
		WARRICK	INH6_10	OHIO RIVER - FRENCH ISLANDS, NOS 1 AND 2 TO NEWBURGH LOCKS A	DIOXIN (WATER)
			INH6_10	OHIO RIVER - FRENCH ISLANDS, NOS 1 AND 2 TO NEWBURGH LOCKS A	E. COLI
		WARRICK	INH7 01	OHIO RIVER - NEWBURGH LOCKS AND DAM TO GREEN RIVER (KY)	E. COLI
				OHIO RIVER - NEWBURGH LOCKS AND DAM TO GREEN RIVER (KY)	PCBS (WATER)
		WARRICK	INH7_01 INH7_01	OHIO RIVER - NEWBURGH LOCKS AND DAM TO GREEN RIVER (KY)	DIOXIN (WATER)
		WARRICK		OHIO RIVER - NEWBURGH LOCKS AND DAM TO GREEN RIVER (KY)	TOTAL MERCURY (WATER)
					, ,
				OHIO RIVER - EVANSVILLE, IN (UPSTREAM) TO EVANSVILLE, IN (DOWNSTREAM)	E. COLI
		VANDERBURGH	_	OHIO RIVER - EVANSVILLE, IN (UPSTREAM) TO EVANSVILLE, IN (D	DIOXIN (WATER)
				OHIO RIVER - EVANSVILLE, IN (UPSTREAM) TO EVANSVILLE, IN (D	PCBS (WATER)
OHIO RIVER 514	40202	VANDERBURGH	INH8_01	OHIO RIVER - EVANSVILLE, IN (UPSTREAM) TO EVANSVILLE, IN (D	TOTAL MERCURY (WATER)

BASIN	HYDROLOGIC UNIT CODE	COUNTY	ASSESSMENT UNIT ID	ASSESSMENT UNIT NAME	CAUSE OF IMPAIRMENT
OHIO RIVER	5140202	VANDERBURGH	INH8_02	OHIO RIVER - EVANSVILLE, IN (DOWNSTREAM) TO HENDERSON, KY	DIOXIN (WATER)
OHIO RIVER	5140202	VANDERBURGH	INH8_02	OHIO RIVER - EVANSVILLE, IN (DOWNSTREAM) TO HENDERSON, KY	PCBS (WATER)
OHIO RIVER	5140202	VANDERBURGH	INH8_02	OHIO RIVER - EVANSVILLE, IN (DOWNSTREAM) TO HENDERSON, KY	TOTAL MERCURY (WATER)
OHIO RIVER	5140202	VANDERBURGH	INH8_02	OHIO RIVER - EVANSVILLE, IN (DOWNSTREAM) TO HENDERSON, KY	E. COLI
OHIO RIVER	5140202	VANDERBURGH	INH8_03	OHIO RIVER - HENDERSON, KY TO CANOE CREEK (KY)	DIOXIN (WATER)
OHIO RIVER	5140202	VANDERBURGH	INH8_03	OHIO RIVER - HENDERSON, KY TO CANOE CREEK (KY)	TOTAL MERCURY (WATER)
OHIO RIVER	5140202	VANDERBURGH	INH8_03	OHIO RIVER - HENDERSON, KY TO CANOE CREEK (KY)	PCBS (WATER)
OHIO RIVER	5140202	VANDERBURGH	INH8_03	OHIO RIVER - HENDERSON, KY TO CANOE CREEK (KY)	E. COLI
OHIO RIVER	5140202	VANDERBURGH	INH8_04	OHIO RIVER - CANOE CREEK (KY) TO BAYOU CREEK (IN)	E. COLI
OHIO RIVER	5140202	VANDERBURGH	INH8_04	OHIO RIVER - CANOE CREEK (KY) TO BAYOU CREEK (IN)	PCBS (WATER)
OHIO RIVER	5140202	VANDERBURGH	INH8_04	OHIO RIVER - CANOE CREEK (KY) TO BAYOU CREEK (IN)	DIOXIN (WATER)
OHIO RIVER	5140202	VANDERBURGH	INH8 04	OHIO RIVER - CANOE CREEK (KY) TO BAYOU CREEK (IN)	TOTAL MERCURY (WATER)
OHIO RIVER	5140202	POSEY	INH8_05	OHIO RIVER - BAYOU CREEK (IN) TO DS END OF OHIO RIVER CHANNE	TOTAL MERCURY (WATER)
OHIO RIVER	5140202	POSEY	INH8 05	OHIO RIVER - BAYOU CREEK (IN) TO DS END OF OHIO RIVER CHANNE	DIOXIN (WATER)
OHIO RIVER	5140202	POSEY	INH8 05	OHIO RIVER - BAYOU CREEK (IN) TO DS END OF OHIO RIVER CHANNE	E. COLI
OHIO RIVER	5140202	POSEY	INH8 05	OHIO RIVER - BAYOU CREEK (IN) TO DS END OF OHIO RIVER CHANNE	PCBS (WATER)
OHIO RIVER	5140202	POSEY	INH8 06	OHIO RIVER - OHIO RIVER CHANNEL SOUTH OF DIAMOND ISLAND	TOTAL MERCURY (WATER)
OHIO RIVER	5140202	POSEY	INH8 06	OHIO RIVER - OHIO RIVER CHANNEL SOUTH OF DIAMOND ISLAND	DIOXIN (WATER)
OHIO RIVER	5140202	POSEY	INH8_06	OHIO RIVER - OHIO RIVER CHANNEL SOUTH OF DIAMOND ISLAND	PCBS (WATER)
OHIO RIVER	5140202	POSEY	INH8 06	OHIO RIVER - OHIO RIVER CHANNEL SOUTH OF DIAMOND ISLAND	E. COLI
OHIO RIVER	5140202	POSEY	INH8 07	OHIO RIVER - DS END OF DIAMOND ISLAND TO MOUNT VERNON, IN	DIOXIN (WATER)
OHIO RIVER	5140202	POSEY	INH8 07	OHIO RIVER - DS END OF DIAMOND ISLAND TO MOUNT VERNON, IN	E. COLI
OHIO RIVER	5140202	POSEY	INH8 07	OHIO RIVER - DS END OF DIAMOND ISLAND TO MOUNT VERNON, IN	PCBS (WATER)
OHIO RIVER	5140202	POSEY	INH8_07	OHIO RIVER - DS END OF DIAMOND ISLAND TO MOUNT VERNON, IN	TOTAL MERCURY (WATER)
OHIO RIVER	5140202	POSEY	INH8_08	OHIO RIVER - MOUNT VERNON, IN TO DS END OF OHIO RIVER CHANNE	DIOXIN (WATER)
OHIO RIVER	5140202	POSEY	INH8 08	OHIO RIVER - MOUNT VERNON, IN TO DS END OF OHIO RIVER CHANNE	E. COLI
OHIO RIVER	5140202	POSEY	INH8 08	OHIO RIVER - MOUNT VERNON, IN TO DS END OF OHIO RIVER CHANNE	PCBS (WATER)
OHIO RIVER	5140202	POSEY	_	OHIO RIVER - MOUNT VERNON, IN TO DS END OF OHIO RIVER CHANNE	TOTAL MERCURY (WATER)
		POSEY	INH8_08	OHIO RIVER CHANNEL EAST OF SLIM ISLAND	` '
OHIO RIVER	5140202		INH8_09		PCBS (WATER)
OHIO RIVER	5140202	POSEY	INH8_09	OHIO RIVER CHANNEL EAST OF SLIM ISLAND	E. COLI
OHIO RIVER	5140202	POSEY	INH8_09	OHIO RIVER CHANNEL EAST OF SLIM ISLAND	DIOXIN (WATER)
OHIO RIVER	5140202	POSEY	INH8_09	OHIO RIVER CHANNEL EAST OF SLIM ISLAND	TOTAL MERCURY (WATER)
OHIO RIVER	5140202	POSEY	INH8_10	OHIO RIVER - DS END OF SLIM ISLAND TO HOVEY LAKE DRAIN (IN)	E. COLI
OHIO RIVER	5140202	POSEY	INH8_10	OHIO RIVER - DS END OF SLIM ISLAND TO HOVEY LAKE DRAIN (IN)	PCBS (WATER)
OHIO RIVER	5140202	POSEY	INH8_10	OHIO RIVER - DS END OF SLIM ISLAND TO HOVEY LAKE DRAIN (IN)	TOTAL MERCURY (WATER)
OHIO RIVER	5140202	POSEY	INH8_10	OHIO RIVER - DS END OF SLIM ISLAND TO HOVEY LAKE DRAIN (IN)	DIOXIN (WATER)
OHIO RIVER	5120202	POSEY	INH8_11	OHIO RIVER - HOVEY LAKE DRAIN (IN) TO LOST CREEK (KY)	E. COLI
OHIO RIVER	5140202	POSEY	INH8_11	OHIO RIVER - HOVEY LAKE DRAIN (IN) TO LOST CREEK (JOHN T. MY	DIOXIN (WATER)
OHIO RIVER	5140202	POSEY	INH8_11	OHIO RIVER - HOVEY LAKE DRAIN (IN) TO LOST CREEK (JOHN T. MY	PCBS (WATER)
OHIO RIVER	5140202	POSEY	INH8_11	OHIO RIVER - HOVEY LAKE DRAIN (IN) TO LOST CREEK (JOHN T. MY	TOTAL MERCURY (WATER)
OHIO RIVER	5140202	POSEY	INH8_12	OHIO RIVER - LOST CREEK (KY) TO UNIONTOWN (JOHN T. MYERS) LO	PCBS (WATER)
OHIO RIVER	5140202	POSEY	INH8_12	OHIO RIVER - LOST CREEK (KY) TO UNIONTOWN (JOHN T. MYERS) LO	TOTAL MERCURY (WATER)
OHIO RIVER	5140202	POSEY	INH8_12	OHIO RIVER - LOST CREEK (KY) TO UNIONTOWN (JOHN T. MYERS) LO	DIOXIN (WATER)
OHIO RIVER	5120202	POSEY	INH9_01	OHIO RIVER - UNIONTOWN (JOHN T. MYERS) LOCKS AND DAM TO WABASH RIVER	E. COLI
OHIO RIVER	5140202	POSEY	INH9_01	OHIO RIVER - UNIONTOWN (JOHN T. MYERS) LOCKS AND DAM TO WABA	PCBS (WATER)
OHIO RIVER	5140202	POSEY	INH9_01	OHIO RIVER - UNIONTOWN (JOHN T. MYERS) LOCKS AND DAM TO WABA	DIOXIN (WATER)

BASIN HY	/DROLOGIC UNIT CODE	COUNTY	ASSESSMENT UNIT ID	ASSESSMENT UNIT NAME	CAUSE OF IMPAIRMENT
OHIO RIVER 51	40202	POSEY	INH9_01	OHIO RIVER - UNIONTOWN (JOHN T. MYERS) LOCKS AND DAM TO WABA	TOTAL MERCURY (WATER)
GREAT LAKES 40	500010801	STEUBEN	INJ0181_T1001	BIG OTTER LAKE INLET	IMPAIRED BIOTIC COMMUNITIES
GREAT LAKES 409	500010801	STEUBEN	INJ0181_T1002	FOLLETTE CREEK	IMPAIRED BIOTIC COMMUNITIES
GREAT LAKES 409	500010801	STEUBEN	INJ0181_T1004	WALTERS LAKE INLET	IMPAIRED BIOTIC COMMUNITIES
GREAT LAKES 40	500010801	STEUBEN	INJ0181_T1007	MARSH LAKE OUTLET	IMPAIRED BIOTIC COMMUNITIES
GREAT LAKES 40	500010801	STEUBEN	INJ0181_T1008	GREEN LAKE OUTLET	IMPAIRED BIOTIC COMMUNITIES
GREAT LAKES 40	500010804	STEUBEN	INJ0184_01	CROOKED CREEK	E. COLI
GREAT LAKES 40	500011001	STEUBEN	INJ01A1_T1003	COLE DITCH	E. COLI
GREAT LAKES 40	500011002	STEUBEN	INJ01A2_01	PIGEON CREEK	IMPAIRED BIOTIC COMMUNITIES
GREAT LAKES 40	500011002	STEUBEN	INJ01A2_T1002	JOHNSON DITCH	E. COLI
GREAT LAKES 40	500011002	STEUBEN	INJ01A2_T1004	MUD CREEK	CHLORIDE
GREAT LAKES 40	500011003	STEUBEN	INJ01A3_01	PIGEON CREEK	IMPAIRED BIOTIC COMMUNITIES
GREAT LAKES 40	500011003	STEUBEN	INJ01A3_T1002	PIGEON CREEK - UNNAMED TRIBUTARY	IMPAIRED BIOTIC COMMUNITIES
GREAT LAKES 40	500011003	STEUBEN	INJ01A3_T1002	PIGEON CREEK - UNNAMED TRIBUTARY	E. COLI
GREAT LAKES 40	500011003	STEUBEN	INJ01A3_T1003	PIGEON CREEK - UNNAMED TRIBUTARY	IMPAIRED BIOTIC COMMUNITIES
GREAT LAKES 40	500011003	STEUBEN	INJ01A3_T1004	JOHNSON DITCH	IMPAIRED BIOTIC COMMUNITIES
GREAT LAKES 409	500011003	STEUBEN	INJ01A3_T1005	JOHNSON DITCH - UNNAMED TRIBUTARY	IMPAIRED BIOTIC COMMUNITIES
GREAT LAKES 409	500011004	STEUBEN	INJ01A4_01	SMATHERS DITCH	DISSOLVED OXYGEN
GREAT LAKES 409	500011004	STEUBEN	INJ01A4_01	SMATHERS DITCH	E. COLI
GREAT LAKES 409	500011004	STEUBEN	INJ01A4_01	SMATHERS DITCH	IMPAIRED BIOTIC COMMUNITIES
GREAT LAKES 409	500011004	STEUBEN	INJ01A4_02	TURKEY CREEK	DISSOLVED OXYGEN
GREAT LAKES 409	500011004	STEUBEN	INJ01A4_02	TURKEY CREEK	IMPAIRED BIOTIC COMMUNITIES
GREAT LAKES 409	500011004	STEUBEN	INJ01A4_T1001	CONRAD DITCH	E. COLI
GREAT LAKES 40	500011004	STEUBEN	INJ01A4_T1001	CONRAD DITCH	IMPAIRED BIOTIC COMMUNITIES
GREAT LAKES 40	500011004	STEUBEN	INJ01A4_T1001	CONRAD DITCH	DISSOLVED OXYGEN
GREAT LAKES 409	500011004	STEUBEN	INJ01A4_T1002	INLET TO LITTLE TURKEY LAKE	IMPAIRED BIOTIC COMMUNITIES
GREAT LAKES 40	500011004	STEUBEN	INJ01A4_T1002	INLET TO LITTLE TURKEY LAKE	DISSOLVED OXYGEN
GREAT LAKES 40	500011004	STEUBEN	INJ01A4_T1002	INLET TO LITTLE TURKEY LAKE	E. COLI
GREAT LAKES 40	500011004	STEUBEN	INJ01A4_T1003	TURKEY CREEK - UNNAMED TRIBUTARY	DISSOLVED OXYGEN
GREAT LAKES 40	500011004	STEUBEN	INJ01A4_T1003	TURKEY CREEK - UNNAMED TRIBUTARY	IMPAIRED BIOTIC COMMUNITIES
GREAT LAKES 40	500011004	STEUBEN	INJ01A4_T1005	DEETZ DITCH	DISSOLVED OXYGEN
GREAT LAKES 40	500011004	STEUBEN	INJ01A4_T1005	DEETZ DITCH	IMPAIRED BIOTIC COMMUNITIES
GREAT LAKES 40	500011007	STEUBEN	INJ01A7_T1001	INLET TO OTTER LAKE	IMPAIRED BIOTIC COMMUNITIES
GREAT LAKES 40	500011008	LAGRANGE	INJ01A8_T1002	INLET TO MUD LAKE	IMPAIRED BIOTIC COMMUNITIES
GREAT LAKES 40	500011008	LAGRANGE	INJ01A8_T1003	MUD LAKE INLET - UNNAMED TRIBUTARY	DISSOLVED OXYGEN
GREAT LAKES 40	500011008	LAGRANGE	INJ01A8_T1008	INLET TO LITTLE TURKEY LAKE	DISSOLVED OXYGEN
	500011008		INJ01A8 T1008	INLET TO LITTLE TURKEY LAKE	IMPAIRED BIOTIC COMMUNITIES
GREAT LAKES 40	500011009	LAGRANGE	INJ01A9_01	PIGEON CREEK	IMPAIRED BIOTIC COMMUNITIES
	500011009		INJ01A9 T1001	PIGEON CREEK - UNNAMED TRIBUTARY	E. COLI
	500011009		INJ01A9_T1001A	PIGEON CREEK - UNNAMED TRIBUTARY	E. COLI
			INJ01AA_01	PIGEON CREEK	E. COLI
	500011101		INJ01B1_01	FLY CREEK, EAST	DISSOLVED OXYGEN
			INJ01B1_01	FLY CREEK, EAST	IMPAIRED BIOTIC COMMUNITIES
			INJ01B1_01	FLY CREEK, EAST	E. COLI
			INJ01B1_02	FLY CREEK, EAST	DISSOLVED OXYGEN
	500011101	LAGRANGE	INJ01B1_02	FLY CREEK, EAST	IMPAIRED BIOTIC COMMUNITIES

BASIN H'	YDROLOGIC UNIT CODE	COUNTY	ASSESSMENT UNIT ID	ASSESSMENT UNIT NAME	CAUSE OF IMPAIRMENT
GREAT LAKES 40	0500011101	LAGRANGE	INJ01B1_T1001	ROYER LAKE INLET	DISSOLVED OXYGEN
GREAT LAKES 40	0500011101	LAGRANGE	INJ01B1_T1001	ROYER LAKE INLET	E. COLI
GREAT LAKES 40	0500011101	LAGRANGE	INJ01B1_T1001	ROYER LAKE INLET	IMPAIRED BIOTIC COMMUNITIES
GREAT LAKES 40	0500011101	LAGRANGE	INJ01B1_T1002	ROYER LAKE INLET	DISSOLVED OXYGEN
GREAT LAKES 40	0500011101	LAGRANGE	INJ01B1_T1002	ROYER LAKE INLET	E. COLI
GREAT LAKES 40	0500011101	LAGRANGE	INJ01B1_T1002	ROYER LAKE INLET	IMPAIRED BIOTIC COMMUNITIES
GREAT LAKES 40	0500011101	LAGRANGE	INJ01B1_T1003	FISH LAKE INLET	DISSOLVED OXYGEN
GREAT LAKES 40	0500011101	LAGRANGE	INJ01B1_T1003	FISH LAKE INLET	E. COLI
GREAT LAKES 40	0500011101	LAGRANGE	INJ01B1_T1003	FISH LAKE INLET	IMPAIRED BIOTIC COMMUNITIES
GREAT LAKES 40	0500011101	LAGRANGE	INJ01B1_T1004	STONER DITCH	DISSOLVED OXYGEN
GREAT LAKES 40	0500011101	LAGRANGE	INJ01B1_T1004	STONER DITCH	IMPAIRED BIOTIC COMMUNITIES
GREAT LAKES 40	0500011102	LAGRANGE	INJ01B2_01	FLY CREEK	DISSOLVED OXYGEN
GREAT LAKES 40	0500011103	LAGRANGE	INJ01B3_01	PIGEON RIVER	IMPAIRED BIOTIC COMMUNITIES
GREAT LAKES 40	0500011103	LAGRANGE	INJ01B3_03	PIGEON RIVER	IMPAIRED BIOTIC COMMUNITIES
GREAT LAKES 40	0500011103	LAGRANGE	INJ01B3_T1001	CLINE LAKE INLET	E. COLI
GREAT LAKES 40	0500011105	LAGRANGE	INJ01B5_01	PAGE DITCH	IMPAIRED BIOTIC COMMUNITIES
GREAT LAKES 40	0500011105	LAGRANGE	INJ01B5_T1001	COTTON LAKE DITCH	E. COLI
GREAT LAKES 40	0500011105	LAGRANGE	INJ01B5_T1001	COTTON LAKE DITCH	IMPAIRED BIOTIC COMMUNITIES
GREAT LAKES 40	0500011105	LAGRANGE	INJ01B5_T1002	PAGE DITCH - UNNAMED TRIBUTARY	IMPAIRED BIOTIC COMMUNITIES
GREAT LAKES 40	0500011105	LAGRANGE	INJ01B5_T1003	TRUSDALE DITCH	IMPAIRED BIOTIC COMMUNITIES
GREAT LAKES 40	0500011106	LAGRANGE	INJ01B6_02	PIGEON RIVER	PCBS (FISH TISSUE)
GREAT LAKES 40	0500011106	LAGRANGE	INJ01B6_T1002	VAN NATTA DITCH	PCBS (FISH TISSUE)
GREAT LAKES 40	0500011107	LAGRANGE	INJ01B7_01	PIGEON RIVER	IMPAIRED BIOTIC COMMUNITIES
GREAT LAKES 40	0500011107	LAGRANGE	INJ01B7_01	PIGEON RIVER	E. COLI
GREAT LAKES 40	0500011107	LAGRANGE	INJ01B7_T1001	FETCH DITCH	IMPAIRED BIOTIC COMMUNITIES
GREAT LAKES 40	0500011107	ELKHART	INJ01B7_T1001A	FETCH DITCH - UNNAMED TRIBUTARY	E. COLI
GREAT LAKES 40	0500011107	ELKHART	INJ01B7_T1001A	FETCH DITCH - UNNAMED TRIBUTARY	IMPAIRED BIOTIC COMMUNITIES
GREAT LAKES 40	0500011107	LAGRANGE	INJ01B7_T1001B	FETCH DITCH	IMPAIRED BIOTIC COMMUNITIES
GREAT LAKES 40	0500011107	LAGRANGE	INJ01B7_T1001B	FETCH DITCH	E. COLI
GREAT LAKES 40	0500011201	LAGRANGE	INJ01C1_T1005	EMMA LAKE INLET	AMMONIA
GREAT LAKES 40	0500011201	LAGRANGE	INJ01C1_T1005	EMMA LAKE INLET	IMPAIRED BIOTIC COMMUNITIES
GREAT LAKES 40	0500011201	LAGRANGE	INJ01C2_T1001	LITTLE ELKHART RIVER - UNNAMED TRIBUTARY	DISSOLVED OXYGEN
GREAT LAKES 40	0500011201	LAGRANGE	INJ01C2_T1001	LITTLE ELKHART RIVER - UNNAMED TRIBUTARY	E. COLI
GREAT LAKES 40	0500011201	LAGRANGE	INJ01C2_T1001	LITTLE ELKHART RIVER - UNNAMED TRIBUTARY	IMPAIRED BIOTIC COMMUNITIES
GREAT LAKES 40	0500011204	LAGRANGE	INJ01C4_03	LITTLE ELKHART RIVER	E. COLI
GREAT LAKES 40	0500011204	ELKHART	INJ01C4_04	LITTLE ELKHART RIVER	E. COLI
GREAT LAKES 40	0500011205		INJ01C5 02	LITTLE ELKHART RIVER	IMPAIRED BIOTIC COMMUNITIES
			INJ01C5_02	LITTLE ELKHART RIVER	E. COLI
		ELKHART	INJ01D5_01	ST. JOSEPH RIVER	IMPAIRED BIOTIC COMMUNITIES
			INJ01D5_01	ST. JOSEPH RIVER	PCBS (FISH TISSUE)
			INJ01E3_01	CHRISTINA CREEK	PCBS (FISH TISSUE)
		NOBLE	INJ01F5_01	ELKHART RIVER, MIDDLE BRANCH	DISSOLVED OXYGEN
			INJ01F5_01	ELKHART RIVER, MIDDLE BRANCH	E. COLI
		NOBLE	INJ01F5_01	ELKHART RIVER, MIDDLE BRANCH	IMPAIRED BIOTIC COMMUNITIES
			INJ01F7_01	ELKHART RIVER, NORTH BRANCH	E. COLI
		NOBLE	INJ01F7_T1001	ELKHART RIVER, NORTH BRANCH - UNNAMED TRIBUTARY	E. COLI

BASIN	HYDROLOGIC UNIT CODE	COUNTY	ASSESSMENT UNIT ID	ASSESSMENT UNIT NAME	CAUSE OF IMPAIRMENT
GREAT LAKES	40500011507	NOBLE	INJ01F7_T1002	BOYD DITCH	E. COLI
GREAT LAKES	40500011602	NOBLE	INJ01G2_01	CARROL CREEK	E. COLI
GREAT LAKES	40500011602	NOBLE	INJ01G2_01	CARROL CREEK	IMPAIRED BIOTIC COMMUNITIES
GREAT LAKES	40500011603	NOBLE	INJ01G3_01	CROFT DITCH	E. COLI
GREAT LAKES	40500011603	NOBLE	INJ01G3_T1001	RIMMEL BRANCH	E. COLI
GREAT LAKES	40500011603	NOBLE	INJ01G3_T1001	RIMMEL BRANCH	IMPAIRED BIOTIC COMMUNITIES
GREAT LAKES	40500011604	NOBLE	INJ01G4_01	ELKHART RIVER, SOUTH BRANCH	IMPAIRED BIOTIC COMMUNITIES
GREAT LAKES	40500011604	NOBLE	INJ01G4_01	ELKHART RIVER, SOUTH BRANCH	E. COLI
GREAT LAKES	40500011605	NOBLE	INJ01G5_01	ELKHART RIVER, SOUTH BRANCH	E. COLI
GREAT LAKES	40500011704	KOSCIUSKO	INJ01H2_T1003	HOOPINGARNER DITCH	E. COLI
GREAT LAKES	40500011704	KOSCIUSKO	INJ01H4_01	TURKEY CREEK	E. COLI
GREAT LAKES	40500011704	KOSCIUSKO	INJ01H4_T1001	SKINNER DITCH	E. COLI
GREAT LAKES	40500011704	ELKHART	INJ01H4_T1002	TURKEY CREEK - UNNAMED TRIBUTARY	E. COLI
GREAT LAKES	40500011705	KOSCIUSKO	INJ01H5_01	TURKEY CREEK	E. COLI
GREAT LAKES	40500011705	KOSCIUSKO	INJ01H5_01	TURKEY CREEK	IMPAIRED BIOTIC COMMUNITIES
GREAT LAKES	40500011706	ELKHART	INJ01H6_01	BERLIN COURT DITCH	DISSOLVED OXYGEN
GREAT LAKES	40500011706	ELKHART	INJ01H6_01	BERLIN COURT DITCH	E. COLI
GREAT LAKES	40500011706	ELKHART	INJ01H6_01	BERLIN COURT DITCH	NUTRIENTS
GREAT LAKES	40500011707	KOSCIUSKO	INJ01H7_04	TURKEY CREEK	E. COLI
GREAT LAKES	40500011707	KOSCIUSKO	INJ01H7_T1005	OMAR-NEFF DITCH	IMPAIRED BIOTIC COMMUNITIES
GREAT LAKES	40500011707	KOSCIUSKO	INJ01H7_T1005	OMAR-NEFF DITCH	E. COLI
GREAT LAKES	40500011708	ELKHART	INJ01H8_01	TURKEY CREEK	E. COLI
GREAT LAKES	40500011708	ELKHART	INJ01H8_T1003	DAUSMAN DITCH	IMPAIRED BIOTIC COMMUNITIES
GREAT LAKES	40500011709	ELKHART	INJ01H9_01	TURKEY CREEK	E. COLI
GREAT LAKES	40500011506	NOBLE	INJ01HF6_T1005	GRETZINGER DITCH	E. COLI
GREAT LAKES	40500011506	NOBLE	INJ01HF6_T1005	GRETZINGER DITCH	IMPAIRED BIOTIC COMMUNITIES
GREAT LAKES	40500011801	ELKHART	INJ01J1_03	STONY CREEK	E. COLI
GREAT LAKES	40500011802	NOBLE	INJ01J2_03	ELKHART RIVER	E. COLI
GREAT LAKES	40500011802	NOBLE	INJ01J2_04	ELKHART RIVER	E. COLI
GREAT LAKES	40500011803	NOBLE	INJ01J3_01	SOLOMON CREEK	IMPAIRED BIOTIC COMMUNITIES
GREAT LAKES	40500011803	NOBLE	INJ01J3_01	SOLOMON CREEK	E. COLI
GREAT LAKES	40500011803	NOBLE	INJ01J3_T1001	IDEN BRANCH	E. COLI
GREAT LAKES	40500011804	ELKHART	INJ01J4_01	SOLOMON CREEK	E. COLI
GREAT LAKES	40500011804	KOSCIUSKO	INJ01J4_T1001	CROMWELL DITCH	NUTRIENTS
GREAT LAKES	40500011804	KOSCIUSKO	INJ01J4_T1001	CROMWELL DITCH	IMPAIRED BIOTIC COMMUNITIES
GREAT LAKES	40500011804	KOSCIUSKO	INJ01J4_T1001	CROMWELL DITCH	CHLORIDE
GREAT LAKES	40500011804	KOSCIUSKO	INJ01J4_T1001	CROMWELL DITCH	DISSOLVED OXYGEN
GREAT LAKES	40500011804	KOSCIUSKO	INJ01J4_T1001	CROMWELL DITCH	E. COLI
GREAT LAKES	40500011805	ELKHART	INJ01J5_01	ELKHART RIVER	E. COLI
GREAT LAKES	40500011805	ELKHART	INJ01J5_02	ELKHART RIVER	E. COLI
GREAT LAKES	40500011901	ELKHART	INJ01K1_01	ROCK RUN CREEK	E. COLI
GREAT LAKES	40500011902	ELKHART	INJ01K2_02	ROCK RUN CREEK	E. COLI
GREAT LAKES	40500011904	ELKHART	INJ01K4_01	ELKHART RIVER	E. COLI
GREAT LAKES	40500011904	ELKHART	INJ01K4_03	ELKHART RIVER	E. COLI
GREAT LAKES	40500011904	ELKHART	INJ01K4_03	ELKHART RIVER	PCBS (FISH TISSUE)
GREAT LAKES	40500012001	ELKHART	INJ01L1_01	SAINT JOSEPH RIVER	PCBS (FISH TISSUE)

BASIN H'	YDROLOGIC UNIT CODE	COUNTY	ASSESSMENT UNIT ID	ASSESSMENT UNIT NAME	CAUSE OF IMPAIRMENT
GREAT LAKES 40	0500012002	ELKHART	INJ01L2_01	PINE CREEK	E. COLI
GREAT LAKES 40	0500012002	ELKHART	INJ01L2_01B	PINE CREEK - UNNAMED TRIBUTARY	E. COLI
GREAT LAKES 40	0500012002	ELKHART	INJ01L2_02	PINE CREEK	E. COLI
GREAT LAKES 40	0500012002	ELKHART	INJ01L2_T1001	INDIAN CREEK	E. COLI
GREAT LAKES 40	0500012004	ELKHART	INJ01L4_01	SAINT JOSEPH RIVER	IMPAIRED BIOTIC COMMUNITIES
GREAT LAKES 40	0500012004	ELKHART	INJ01L4_01	SAINT JOSEPH RIVER	PCBS (FISH TISSUE)
GREAT LAKES 40	0500012004	ELKHART	INJ01L4_02	SAINT JOSEPH RIVER	PCBS (FISH TISSUE)
GREAT LAKES 40	0500012101	ST JOSEPH	INJ01M1_01	GRIMES DITCH	NUTRIENTS
GREAT LAKES 40	0500012101	ST JOSEPH	INJ01M1_01	GRIMES DITCH	DISSOLVED OXYGEN
GREAT LAKES 40	0500012101	ST JOSEPH	INJ01M1_01	GRIMES DITCH	E. COLI
GREAT LAKES 40	0500012101	ST JOSEPH	INJ01M1_01	GRIMES DITCH	IMPAIRED BIOTIC COMMUNITIES
GREAT LAKES 40	050001200020	KOSCIUSKO	INJ01M2_01	MAYER DITCH	NUTRIENTS
GREAT LAKES 40	050001200020	KOSCIUSKO	INJ01M2_01	MAYER DITCH	IMPAIRED BIOTIC COMMUNITIES
GREAT LAKES 40	050001200020	KOSCIUSKO	INJ01M2_01	MAYER DITCH	CHLORIDE
GREAT LAKES 40	050001200020	KOSCIUSKO	INJ01M2_01	MAYER DITCH	DISSOLVED OXYGEN
GREAT LAKES 40	0500012102	ELKHART	INJ01M2_T1001	WISLER DITCH	AMMONIA
GREAT LAKES 40	0500012102	ELKHART	INJ01M2_T1001	WISLER DITCH	NUTRIENTS
GREAT LAKES 40	0500012102	ELKHART	INJ01M2_T1001	WISLER DITCH	IMPAIRED BIOTIC COMMUNITIES
GREAT LAKES 40	0500012103	ELKHART	INJ01M3_01	BAUGO CREEK	IMPAIRED BIOTIC COMMUNITIES
GREAT LAKES 40	0500012104	ELKHART	INJ01M4_01	BAUGO CREEK	E. COLI
GREAT LAKES 40	0500012104	ST JOSEPH	INJ01M4_T1003	ROGERS DITCH	E. COLI
GREAT LAKES 40	0500012201	ELKHART	INJ01N1_01	COBUS CREEK	E. COLI
GREAT LAKES 40	0500012201	ELKHART	INJ01N1_01	COBUS CREEK	IMPAIRED BIOTIC COMMUNITIES
GREAT LAKES 40	0500012202	ELKHART	INJ01N2_04	SAINT JOSEPH RIVER	PCBS (FISH TISSUE)
GREAT LAKES 40	0500012203		INJ01N3_01	SAINT JOSEPH RIVER	PCBS (FISH TISSUE)
			INJ01N3_T1002	ELLER DITCH	E. COLI
GREAT LAKES 40	0500012203	ST JOSEPH	INJ01N3_T1002	ELLER DITCH	IMPAIRED BIOTIC COMMUNITIES
		ST. JOSEPH	INJ01N4_01	ST. JOSEPH RIVER	PCBS (FISH TISSUE)
		ST JOSEPH	INJ01N4_T1002	WILLOW CREEK	IMPAIRED BIOTIC COMMUNITIES
			INJ01N4_T1002	WILLOW CREEK	E. COLI
			INJ01N5_01	SAINT JOSEPH RIVER	PCBS (FISH TISSUE)
		ST JOSEPH	INJ01N5 T1003	BOWMAN CREEK	IMPAIRED BIOTIC COMMUNITIES
		ST JOSEPH	INJ01N5_T1003	BOWMAN CREEK	E. COLI
		ST JOSEPH	INJ01N6_01	JUDY CREEK	E. COLI
		ST JOSEPH	INJ01N6_02	JUDY CREEK	E. COLI
			INJ01N7_01	SAINT JOSEPH RIVER	PCBS (FISH TISSUE)
		ST JOSEPH	INJ01N8_01	SAINT JOSEPH RIVER	PCBS (FISH TISSUE)
			INJ01N8_T1002	SAINT JOSEPH RIVER - UNNAMED TRIBUTARY	IMPAIRED BIOTIC COMMUNITIES
	050001200020	KOSCIUSKO	INJ01P1023 00	WAWASEE, LAKE	PCBS (FISH TISSUE)
	050001200020	LAGRANGE	INJ01P1025_00	OLIVER LAKE	PCBS (FISH TISSUE)
	050001170030	LAGRANGE	INJ01P1025_00	OLIN LAKE	PCBS (FISH TISSUE)
	050001170030	STEUBEN	INJ01P1036 00	SNOW LAKE	IMPAIRED BIOTIC COMMUNITIES
		STEUBEN	INJ01P1037_00	MARSH LAKE	TOTAL MERCURY (FISH TISSUE)
	050001090020	STEUBEN	INJ01P1037_00	MARSH LAKE	IMPAIRED BIOTIC COMMUNITIES
		STEUBEN	INJ01P1037_00	JAMES, LAKE	PCBS (FISH TISSUE)
			_		, ,
GNEAT LAKES 40	050001090030	STEUBEN	INJ01P1038_00	JAMES, LAKE	IMPAIRED BIOTIC COMMUNITIES

BASIN	HYDROLOGIC UNIT CODE	COUNTY	ASSESSMENT UNIT ID	ASSESSMENT UNIT NAME	CAUSE OF IMPAIRMENT
GREAT LAKES	4050001090030	STEUBEN	INJ01P1039_00	JIMMERSON LAKE	IMPAIRED BIOTIC COMMUNITIES
GREAT LAKES	4050001090030	STEUBEN	INJ01P1039_00	JIMMERSON LAKE	TOTAL MERCURY (FISH TISSUE)
GREAT LAKES	4050001090020	STEUBEN	INJ01P1050_00	BIG OTTER LAKE	IMPAIRED BIOTIC COMMUNITIES
GREAT LAKES	4050001090020	STEUBEN	INJ01P1053_00	SEVEN SISTERS LAKES	IMPAIRED BIOTIC COMMUNITIES
GREAT LAKES	4050001110040	STEUBEN	INJ01P1075_00	FOX LAKE	PCBS (FISH TISSUE)
GREAT LAKES	4050001110040	STEUBEN	INJ01P1080_00	LONG LAKE	PHOSPHORUS
GREAT LAKES	4050001110040	STEUBEN	INJ01P1082_00	PLEASANT LAKE	PCBS (FISH TISSUE)
GREAT LAKES	4050001110040	STEUBEN	INJ01P1083_00	MESERVE LAKE	IMPAIRED BIOTIC COMMUNITIES
GREAT LAKES	4050001110090	DEKALB	INJ01P1088_00	UPPER STORY LAKE	PCBS (FISH TISSUE)
GREAT LAKES	4050001110110	STEUBEN	INJ01P1091_00	MCCLISH LAKE	TOTAL MERCURY (FISH TISSUE)
GREAT LAKES	4050001110110	LAGRANGE	INJ01P1093_00	LAKE OF THE WOODS	TOTAL MERCURY (FISH TISSUE)
GREAT LAKES	4050001110110	LAGRANGE	INJ01P1093_00	LAKE OF THE WOODS	IMPAIRED BIOTIC COMMUNITIES
GREAT LAKES	4050001110110	LAGRANGE	INJ01P1098_00	PRETTY LAKE	TOTAL MERCURY (FISH TISSUE)
GREAT LAKES	4050001110110	LAGRANGE	INJ01P1101_00	LITTLE TURKEY LAKE	PHOSPHORUS
GREAT LAKES	4050001120030	LAGRANGE	INJ01P1132_00	ROYER LAKE	IMPAIRED BIOTIC COMMUNITIES
GREAT LAKES	4050001120030	LAGRANGE	INJ01P1133_00	FISH LAKE	IMPAIRED BIOTIC COMMUNITIES
GREAT LAKES	4050001090060	STEUBEN	INJ01P1144_00	LIME LAKE	IMPAIRED BIOTIC COMMUNITIES
GREAT LAKES	4050001120050	LAGRANGE	INJ01P1157_00	NORTH TWIN LAKE	IMPAIRED BIOTIC COMMUNITIES
GREAT LAKES	4050001150050	ELKHART	INJ01P1174_00	SIMONTON LAKE	PCBS (FISH TISSUE)
GREAT LAKES	4050001200020	KOSCIUSKO	INJ01P1184_00	HAMMOND LAKE	PHOSPHORUS
GREAT LAKES	4050001200020	KOSCIUSKO	INJ01P1186_00	ROTHENBERGER LAKE	PHOSPHORUS
GREAT LAKES	4050001200020	KOSCIUSKO	INJ01P1187_00	BARREL AND A HALF LAKE	PHOSPHORUS
GREAT LAKES	4050001200010	NOBLE	INJ01P1193_00	KNAPP LAKE	IMPAIRED BIOTIC COMMUNITIES
GREAT LAKES	4050001200010	NOBLE	INJ01P1195_00	HINDMAN LAKE	IMPAIRED BIOTIC COMMUNITIES
GREAT LAKES	4050001200010	NOBLE	INJ01P1196_00	GORDY LAKE	IMPAIRED BIOTIC COMMUNITIES
GREAT LAKES	4050001200010	NOBLE	INJ01P1198_00	VILLAGE LAKE	IMPAIRED BIOTIC COMMUNITIES
GREAT LAKES	4050001180050	NOBLE	INJ01P1208_00	LOWER LONG LAKE	PHOSPHORUS
GREAT LAKES	4050001180050	NOBLE	INJ01P1210_00	UPPER LONG LAKE	PHOSPHORUS
GREAT LAKES	4050001180030	NOBLE	INJ01P1211_00	PORT MITCHELL LAKE	PHOSPHORUS
GREAT LAKES	4050001180030	NOBLE	INJ01P1222_00	MILLER LAKE	PHOSPHORUS
GREAT LAKES	4050001180010	NOBLE	INJ01P1223_00	RIVIR LAKE	PCBS (FISH TISSUE)
GREAT LAKES	4050001180010	NOBLE	INJ01P1223_00	RIVIR LAKE	TOTAL MERCURY (FISH TISSUE)
GREAT LAKES	4050001180010	NOBLE	INJ01P1223_00	RIVIR LAKE	PHOSPHORUS
GREAT LAKES	4050001180010	NOBLE	INJ01P1224_00	MUD LAKE	PHOSPHORUS
GREAT LAKES	4050001180010	NOBLE	INJ01P1226_00	SAND LAKE	PHOSPHORUS
GREAT LAKES	4050001180010	NOBLE	INJ01P1228_00	DOCK LAKE	PHOSPHORUS
GREAT LAKES	4050001180010	NOBLE	INJ01P1232_00	LONG LAKE	PHOSPHORUS
GREAT LAKES	4050001170050	NOBLE	INJ01P1240_00	HENDERSON LAKE	PCBS (FISH TISSUE)
GREAT LAKES	4050001170060	NOBLE	INJ01P1248_00	SYLVAN LAKE	PCBS (FISH TISSUE)
GREAT LAKES	4050001170030	LAGRANGE	INJ01P1261_00	MESSICK LAKE	IMPAIRED BIOTIC COMMUNITIES
GREAT LAKES	4050001170030	LAGRANGE	INJ01P1262_00	HACKENBURG LAKE	IMPAIRED BIOTIC COMMUNITIES
GREAT LAKES	4050001170020	LAGRANGE	INJ01P1263_00	DALLAS LAKE	IMPAIRED BIOTIC COMMUNITIES
GREAT LAKES	4050001170020	LAGRANGE	INJ01P1267_00	WITMER LAKE	IMPAIRED BIOTIC COMMUNITIES
UPPER ILLINOIS RIVER	71200010104	ST JOSEPH	INK0114_02	POTATO CREEK (DOWNSTREAM OF WORSTER LAKE)	PCBS (FISH TISSUE)
UPPER ILLINOIS RIVER	71200010104	ST JOSEPH	INK0114_02	POTATO CREEK (DOWNSTREAM OF WORSTER LAKE)	E. COLI
UPPER ILLINOIS RIVER	71200010104	ST JOSEPH	INK0114_02	POTATO CREEK (UPSTREAM OF WORSTER LAKE)	IMPAIRED BIOTIC COMMUNITIES

BASIN HYD	DROLOGIC UNIT CODE	COUNTY	ASSESSMENT UNIT ID	ASSESSMENT UNIT NAME	CAUSE OF IMPAIRMENT
UPPER ILLINOIS RIVER 7120	00010105		_	POTATO CREEK	IMPAIRED BIOTIC COMMUNITIES
UPPER ILLINOIS RIVER 7120	00010105	ST JOSEPH	INK0115_01	POTATO CREEK	PCBS (FISH TISSUE)
UPPER ILLINOIS RIVER 7120	00010106	ST JOSEPH	INK0116_T1001	PINE CREEK-HORACE MILLER DITCH	PCBS (FISH TISSUE)
UPPER ILLINOIS RIVER 7120	00010203	ST JOSEPH	INK0123_01	GEYER DITCH	PCBS (FISH TISSUE)
UPPER ILLINOIS RIVER 7120	00010203	ST JOSEPH	INK0123_01A	GEYER DITCH - UNNAMED TRIBUTARY	PCBS (FISH TISSUE)
UPPER ILLINOIS RIVER 7120	00010203	ST JOSEPH	INK0123_01B	GEYER DITCH - UNNAMED TRIBUTARY	PCBS (FISH TISSUE)
UPPER ILLINOIS RIVER 7120	00010203	ST JOSEPH	INK0123_01C	GEYER DITCH - UNNAMED TRIBUTARY	PCBS (FISH TISSUE)
UPPER ILLINOIS RIVER 7120	00010203	ST JOSEPH	INK0123_T1001	GEYER DITCH - UNNAMED TRIBUTARY	PCBS (FISH TISSUE)
UPPER ILLINOIS RIVER 7120	00010203	ST JOSEPH	INK0123_T1002	GEYER DITCH - UNNAMED TRIBUTARY	PCBS (FISH TISSUE)
UPPER ILLINOIS RIVER 7120	00010203	ST JOSEPH	INK0123_T1003	GEYER DITCH - UNNAMED TRIBUTAR	PCBS (FISH TISSUE)
UPPER ILLINOIS RIVER 7120	00010203	ST JOSEPH	INK0123_T1004	GEYER DITCH - UNNAMED TRIBUTAR	PCBS (FISH TISSUE)
UPPER ILLINOIS RIVER 7120	00010204	ST JOSEPH	INK0124_03	NIESPODZIANY DITCH	IMPAIRED BIOTIC COMMUNITIES
UPPER ILLINOIS RIVER 7120	00010206	ST JOSEPH	INK0126_01	KANKAKEE RIVER CANAL	IMPAIRED BIOTIC COMMUNITIES
UPPER ILLINOIS RIVER 7120	00010206	ST JOSEPH	INK0126_01	KANKAKEE RIVER CANAL	PCBS (FISH TISSUE)
UPPER ILLINOIS RIVER 7120	00010206	ST JOSEPH	INK0126_02	KANKAKEE RIVER - UNNAMED TRIBUTARY	IMPAIRED BIOTIC COMMUNITIES
UPPER ILLINOIS RIVER 7120	00010206	ST JOSEPH	INK0126_02A	KANKAKEE RIVER - UNNAMED TRIBUTARY	IMPAIRED BIOTIC COMMUNITIES
UPPER ILLINOIS RIVER 7120	00010208 I	LAPORTE	INK0128_01A	LITTLE KANKAKEE RIVER	IMPAIRED BIOTIC COMMUNITIES
UPPER ILLINOIS RIVER 7120	00010208 I	LAPORTE	INK0128_T1001	COLLINS DITCH	IMPAIRED BIOTIC COMMUNITIES
UPPER ILLINOIS RIVER 7120	00010209	ST JOSEPH	INK0129_M1001	KANKAKEE RIVER	PCBS (FISH TISSUE)
UPPER ILLINOIS RIVER 7120	00010209	ST JOSEPH	INK0129_M1001A	KANKAKEE RIVER CANAL - UNNAMED DITCH	PCBS (FISH TISSUE)
UPPER ILLINOIS RIVER 7120	00010209	ST JOSEPH	INK0129_M1001B	KANKAKEE RIVER - UNNAMED TRIBUTARY	PCBS (FISH TISSUE)
UPPER ILLINOIS RIVER 7120	00010209	ST JOSEPH	INK0129_M1001C	KANKAKEE RIVER - UNNAMED TRIBUTARY	PCBS (FISH TISSUE)
ILLINOIS RIVER 7120	00010209	ST. JOSEPH	INK0129_M1001D	KANKAKEE RIVER - UNNAMED TRIBUTARY	PCBS (FISH TISSUE)
UPPER ILLINOIS RIVER 7120	00010209	ST JOSEPH	INK0129_M1001E	KANKAKEE RIVER - UNNAMED TRIBUTARY	PCBS (FISH TISSUE)
UPPER ILLINOIS RIVER 7120	00010209	ST JOSEPH	INK0129_M1001F	KANKAKEE RIVER - UNNAMED TRIBUTARY	PCBS (FISH TISSUE)
UPPER ILLINOIS RIVER 7120	00010209	ST JOSEPH	INK0129_M1001G	KANKAKEE RIVER - UNNAMED TRIBUTARY	PCBS (FISH TISSUE)
UPPER ILLINOIS RIVER 7120	00010209	ST JOSEPH	INK0129_M1001H	KANKAKEE RIVER - UNNAMED TRIBUTARY	PCBS (FISH TISSUE)
UPPER ILLINOIS RIVER 7120	00010209	ST JOSEPH	INK0129_M1001I	KANKAKEE RIVER - UNNAMED TRIBUTARY	PCBS (FISH TISSUE)
UPPER ILLINOIS RIVER 7120	00010209 I	LAPORTE	INK0129_T1001	RHODA DITCH	PCBS (FISH TISSUE)
UPPER ILLINOIS RIVER 7120	00010209	ST JOSEPH	INK0129_T1001A	RHODA DITCH - UNNAMED TRIBUTARY	PCBS (FISH TISSUE)
UPPER ILLINOIS RIVER 7120	00010209 I	LAPORTE	INK0129_T1002	BARRINGER DITCH	PCBS (FISH TISSUE)
UPPER ILLINOIS RIVER 7120	00010209	ST JOSEPH	INK0129_T1003	KALE LAKE INLET	PCBS (FISH TISSUE)
UPPER ILLINOIS RIVER 7120	00010305	ST JOSEPH	INK0135_01	BUNCH DITCH, WEST BRANCH	IMPAIRED BIOTIC COMMUNITIES
UPPER ILLINOIS RIVER 7120	00010305	ST JOSEPH	INK0135_01A	BUNCH DITCH, WEST BRANCH - UNNAMED TRIBUTARY	IMPAIRED BIOTIC COMMUNITIES
UPPER ILLINOIS RIVER 7120	00010305	ST JOSEPH	INK0135_02	BUNCH DITCH, EAST BRANCH	IMPAIRED BIOTIC COMMUNITIES
UPPER ILLINOIS RIVER 7120	00010305	MARSHALL	INK0135_T1001	MATTINGLY DITCH	IMPAIRED BIOTIC COMMUNITIES
UPPER ILLINOIS RIVER 7120	00010306	KOSCIUSKO	INK0136_T1001	LAKE ARM	РН
UPPER ILLINOIS RIVER 7120	00010306	KOSCIUSKO	INK0136_T1001	LAKE ARM	NUTRIENTS
UPPER ILLINOIS RIVER 7120	00010306	KOSCIUSKO	INK0136_T1001	LAKE ARM	DISSOLVED OXYGEN
	00010306		INK0136_T1001	LAKE ARM	E. COLI
			INK0136_T1001	LAKE ARM	IMPAIRED BIOTIC COMMUNITIES
			INK0143_01	TRAVIS DITCH	IMPAIRED BIOTIC COMMUNITIES
			INK0143_01A	TRAVIS DITCH - UNNAMED TRIBUTARY	IMPAIRED BIOTIC COMMUNITIES
				KANKAKEE RIVER	IMPAIRED BIOTIC COMMUNITIES
			_	KANKAKEE RIVER	PCBS (FISH TISSUE)
			INK0147_T1002	MILL CREEK - UNNAMED TRIBUTARY	E. COLI

BASIN HY	DROLOGIC UNIT CODE	COUNTY	ASSESSMENT UNIT ID	ASSESSMENT UNIT NAME	CAUSE OF IMPAIRMENT
UPPER ILLINOIS RIVER 712	200010408	STARKE	INK0148_M1003	KANKAKEE RIVER	IMPAIRED BIOTIC COMMUNITIES
UPPER ILLINOIS RIVER 712	200010408	STARKE	INK0148_M1003	KANKAKEE RIVER	PCBS (FISH TISSUE)
UPPER ILLINOIS RIVER 712	200010503	MARSHALL	INK0153_01	YELLOW RIVER	PCBS (FISH TISSUE)
UPPER ILLINOIS RIVER 712	200010503	MARSHALL	INK0153_T1001	CLIFTON BRANCH	PCBS (FISH TISSUE)
UPPER ILLINOIS RIVER 712	200010503	MARSHALL	INK0153_T1002	LOWRY DITCH	PCBS (FISH TISSUE)
UPPER ILLINOIS RIVER 712	20001060060	STARKE	INK0155_03	YELLOW RIVER	PCBS (FISH TISSUE)
UPPER ILLINOIS RIVER 712	200010505	STARKE	INK0155_03A	YELLOW RIVER - UNNAMED DITCH (OAK GROVE, IN)	PCBS (FISH TISSUE)
UPPER ILLINOIS RIVER 712	200010505	STARKE	INK0155_T1004	YELLOW RIVER - UNNAMED TRIBUTARY DITCH	PCBS (FISH TISSUE)
UPPER ILLINOIS RIVER 712	200010505	STARKE	INK0155_T1005	BOLEN DITCH	PCBS (FISH TISSUE)
UPPER ILLINOIS RIVER 712	200010505	STARKE	INK0155_T1006	YELLOW RIVER - UNNAMED TRIBUTARY	PCBS (FISH TISSUE)
UPPER ILLINOIS RIVER 712	200010506	STARKE	INK0156_01	YELLOW RIVER	PCBS (FISH TISSUE)
UPPER ILLINOIS RIVER 712	200010506	STARKE	INK0156_T1001	YELLOW RIVER - UNNAMED TRIBUTARY	PCBS (FISH TISSUE)
UPPER ILLINOIS RIVER 712	200010506	STARKE	INK0156_T1002	CANNON DITCH	PCBS (FISH TISSUE)
UPPER ILLINOIS RIVER 712	200010506	STARKE	INK0156_T1003	CAVANAUGH DITCH	PCBS (FISH TISSUE)
UPPER ILLINOIS RIVER 712	200010704	STARKE	INK0174_M1004	KANKAKEE RIVER	IMPAIRED BIOTIC COMMUNITIES
UPPER ILLINOIS RIVER 712	200010704	STARKE	INK0174_M1004	KANKAKEE RIVER	PCBS (FISH TISSUE)
UPPER ILLINOIS RIVER 712	200010705	STARKE	INK0175_M1005	KANKAKEE RIVER	IMPAIRED BIOTIC COMMUNITIES
UPPER ILLINOIS RIVER 712	200010705	STARKE	INK0175_M1005	KANKAKEE RIVER - UNNAMED TRIBUTARY	PCBS (FISH TISSUE)
UPPER ILLINOIS RIVER 712	200010804	LA PORTE	INK0184_01	PITNER DITCH	E. COLI
UPPER ILLINOIS RIVER 712	200010806	STARKE	INK0186_M1006	KANKAKEE RIVER	IMPAIRED BIOTIC COMMUNITIES
UPPER ILLINOIS RIVER 712	200010806	STARKE	INK0186_M1006	KANKAKEE RIVER	PCBS (FISH TISSUE)
UPPER ILLINOIS RIVER 712	200010807	JASPER	INK0187_M1007	KANKAKEE RIVER	IMPAIRED BIOTIC COMMUNITIES
UPPER ILLINOIS RIVER 712	200010807	LAPORTE	INK0187_M1007	KANKAKEE RIVER	PCBS (FISH TISSUE)
UPPER ILLINOIS RIVER 712	200010809	JASPER	INK0189_M1008	KANKAKEE RIVER	PCBS (FISH TISSUE)
UPPER ILLINOIS RIVER 712	200010809	PORTER	INK0189_M1008A	KANKAKEE RIVER - UNNAMED TRIBUTARY	PCBS (FISH TISSUE)
UPPER ILLINOIS RIVER 712	200010809	PORTER	INK0189_M1008B	KANKAKEE RIVER - UNNAMED TRIBUTARY	PCBS (FISH TISSUE)
UPPER ILLINOIS RIVER 712	200010809	PORTER	INK0189_M1008C	KANKAKEE RIVER - UNNAMED TRIBUTARY	PCBS (FISH TISSUE)
UPPER ILLINOIS RIVER 712	200010901	JASPER	INK0191_01	WOLF CREEK	PCBS (FISH TISSUE)
UPPER ILLINOIS RIVER 712	200010901	JASPER	INK0191_T1001	LATERAL NO. 77	PCBS (FISH TISSUE)
UPPER ILLINOIS RIVER 712	200010901	JASPER	INK0191_T1002	SCHRADER DITCH	PCBS (FISH TISSUE)
UPPER ILLINOIS RIVER 712	200010901	JASPER	INK0191_T1003	WOLF CREEK - UNNAMED TRIBUTARY (WHEATFIELD, IN)	PCBS (FISH TISSUE)
UPPER ILLINOIS RIVER 712	200010902	JASPER	INK0192_01	WOLF CREEK	PCBS (FISH TISSUE)
UPPER ILLINOIS RIVER 712	200010902	JASPER	INK0192_01	WOLF CREEK	DISSOLVED OXYGEN
UPPER ILLINOIS RIVER 712	200010902	JASPER	INK0192_T1001	WOLF CREEK	PCBS (FISH TISSUE)
UPPER ILLINOIS RIVER 712	200010902	JASPER	INK0192_T1002	WOLF CREEK	PCBS (FISH TISSUE)
UPPER ILLINOIS RIVER 712	200010903	JASPER	INK0193_01	HODGE DITCH	DISSOLVED OXYGEN
UPPER ILLINOIS RIVER 712	200010903	JASPER	INK0193_02	HODGE DITCH	DISSOLVED OXYGEN
UPPER ILLINOIS RIVER 712	200010903	JASPER	INK0193_T1001	JAMES DITCH	DISSOLVED OXYGEN
UPPER ILLINOIS RIVER 712	200010903	JASPER	INK0193_T1002	DELEHANTY DITCH	DISSOLVED OXYGEN
UPPER ILLINOIS RIVER 712	200010903	JASPER	INK0193_T1003	JAMES DITCH	DISSOLVED OXYGEN
UPPER ILLINOIS RIVER 712	200010903	JASPER	INK0193_T1003	JAMES DITCH	IMPAIRED BIOTIC COMMUNITIES
UPPER ILLINOIS RIVER 712	200011001	LA PORTE	INK01A1_03	SLOCUM DITCH	IMPAIRED BIOTIC COMMUNITIES
		PORTER	INK01A2_01	CROOKED CREEK, WEST BRANCH	IMPAIRED BIOTIC COMMUNITIES
		PORTER	INK01A2_T1001	CROOKED CREEK, WEST BRANCH - UNNAMED TRIBUTARY	IMPAIRED BIOTIC COMMUNITIES
		PORTER	INK01A3_03	CROOKED CREEK - UNNAMED TRIBUTARY	PCBS (FISH TISSUE)
		PORTER	INK01A3_03	CROOKED CREEK - UNNAMED TRIBUTARY	IMPAIRED BIOTIC COMMUNITIES

BASIN HYD	DROLOGIC UNIT CODE	COUNTY	ASSESSMENT UNIT ID	ASSESSMENT UNIT NAME	CAUSE OF IMPAIRMENT
UPPER ILLINOIS RIVER 7120	00011003	LAPORTE	INK01A3_T1005	FORBES DITCH	IMPAIRED BIOTIC COMMUNITIES
UPPER ILLINOIS RIVER 7120	00011003	LAPORTE	INK01A3_T1006	CROOKED CREEK	IMPAIRED BIOTIC COMMUNITIES
UPPER ILLINOIS RIVER 7120	00011004	PORTER	INK01A4_01	CROOKED CREEK	E. COLI
UPPER ILLINOIS RIVER 7120	00011004	PORTER	INK01A4_01	CROOKED CREEK	IMPAIRED BIOTIC COMMUNITIES
UPPER ILLINOIS RIVER 7120	00011004	PORTER	INK01A4_01	CROOKED CREEK	PCBS (FISH TISSUE)
UPPER ILLINOIS RIVER 7120	00011004	PORTER	INK01A4_T1001	CROOKED CREEK	IMPAIRED BIOTIC COMMUNITIES
UPPER ILLINOIS RIVER 7120	00011004	PORTER	INK01A4_T1002	KOSELKE DITCH - UNNAMED TRIBUTARY	IMPAIRED BIOTIC COMMUNITIES
UPPER ILLINOIS RIVER 7120	00011004	PORTER	INK01A4_T1003	KOSELKE DITCH	IMPAIRED BIOTIC COMMUNITIES
UPPER ILLINOIS RIVER 7120	00011004	PORTER	INK01A4_T1003A	KOSELKE DITCH - UNNAMED TRIBUTARY	IMPAIRED BIOTIC COMMUNITIES
UPPER ILLINOIS RIVER 7120	00011006	PORTER	INK01A6_01	HEINOLD DITCH - UNNAMED TRIBUTARY	PCBS (FISH TISSUE)
UPPER ILLINOIS RIVER 7120	00011007	PORTER	INK01A7_01	COBB DITCH	E. COLI
UPPER ILLINOIS RIVER 7120	00011007	PORTER	INK01A7_01	COBB DITCH	IMPAIRED BIOTIC COMMUNITIES
UPPER ILLINOIS RIVER 7120	00011007	PORTER	INK01A7_02	COBB DITCH	IMPAIRED BIOTIC COMMUNITIES
UPPER ILLINOIS RIVER 7120	00011007	PORTER	INK01A7_03	LUDINGTON DITCH	IMPAIRED BIOTIC COMMUNITIES
UPPER ILLINOIS RIVER 7120	00011007	PORTER	INK01A7_T1001	SELVERS CREEK	IMPAIRED BIOTIC COMMUNITIES
UPPER ILLINOIS RIVER 7120	00011007	PORTER	INK01A7_T1001	SELVERS CREEK	E. COLI
UPPER ILLINOIS RIVER 7120	00011010	PORTER	INK01AA_M1009	KANKAKEE RIVER	PCBS (FISH TISSUE)
UPPER ILLINOIS RIVER 7120	00011010	PORTER	INK01AA_T1002	BREYFOGEL DITCH	IMPAIRED BIOTIC COMMUNITIES
UPPER ILLINOIS RIVER 7120	00011010	PORTER	INK01AA_T1003	COBB CREEK - UNNAMED TRIBUTARY (HEBRON, IN)	IMPAIRED BIOTIC COMMUNITIES
UPPER ILLINOIS RIVER 7120	00011103	NEWTON	INK01B3_01	HIBLER DITCH - UNNAMED TRIBUTARY	PCBS (FISH TISSUE)
UPPER ILLINOIS RIVER 7120	00011103	NEWTON	INK01B3_M1010	KANKAKEE RIVER	PCBS (FISH TISSUE)
UPPER ILLINOIS RIVER 7120	00011204	LAKE	INK01C4_06	WILLIAMS DITCH	PCBS (FISH TISSUE)
UPPER ILLINOIS RIVER 7120	00011205	NEWTON	INK01C5_M1011	KANKAKEE RIVER	PCBS (FISH TISSUE)
UPPER ILLINOIS RIVER 7120	00011205	LAKE	INK01C5_M1011A	KANKAKEE RIVER - UNNAMED TRIBUTARY	PCBS (FISH TISSUE)
UPPER ILLINOIS RIVER 7120	00011205	LAKE	INK01C5_M1011B	KANKAKEE RIVER - UNNAMED TRIBUTARY	PCBS (FISH TISSUE)
UPPER ILLINOIS RIVER 7120	00011205	LAKE	INK01C5_T1001	KANKAKEE RIVER - UNNAMED TRIBUTARY	PCBS (FISH TISSUE)
UPPER ILLINOIS RIVER 7120	00011205	LAKE	INK01C5_T1002	KANKAKEE RIVER - UNNAMED TRIBUTARY	PCBS (FISH TISSUE)
UPPER ILLINOIS RIVER 7120	00011205	NEWTON	INK01C5_T1003	BOGUS ISLAND DITCH	PCBS (FISH TISSUE)
UPPER ILLINOIS RIVER 7120	00011205	LAKE	INK01C5_T1004	KANKAKEE RIVER - UNNAMED TRIBUTARY	PCBS (FISH TISSUE)
UPPER ILLINOIS RIVER 7120	00011205	LAKE	INK01C5_T1005	BEST DITCH	PCBS (FISH TISSUE)
UPPER ILLINOIS RIVER 7120	00011301	LAKE	INK01D1_04	STONY RUN, EAST BRANCH	IMPAIRED BIOTIC COMMUNITIES
UPPER ILLINOIS RIVER 7120	00011301	LAKE	INK01D1_T1004	STONY RUN, EAST BRANCH - UNNAMED TRIBUTARY	CHLORIDE
UPPER ILLINOIS RIVER 7120	00011301	LAKE	INK01D1_T1004	STONY RUN, EAST BRANCH - UNNAMED TRIBUTARY	NUTRIENTS
UPPER ILLINOIS RIVER 7120	00011302	LAKE	INK01D2_03	STONY RUN HEADWATER	IMPAIRED BIOTIC COMMUNITIES
UPPER ILLINOIS RIVER 7120	00011305	LAKE	INK01D5_01	SINGLETON DITCH	IMPAIRED BIOTIC COMMUNITIES
UPPER ILLINOIS RIVER 7120	00011305	LAKE	INK01D5_T1001	LITTLE DITCH	IMPAIRED BIOTIC COMMUNITIES
UPPER ILLINOIS RIVER 7120	00011305	LAKE	INK01D5_T1002	BRYANT DITCH	IMPAIRED BIOTIC COMMUNITIES
UPPER ILLINOIS RIVER 7120	00011305	LAKE	INK01D5_T1003	VANATTI DITCH	IMPAIRED BIOTIC COMMUNITIES
UPPER ILLINOIS RIVER 7120	00011306	LAKE	INK01D6_05	CEDAR CREEK	IMPAIRED BIOTIC COMMUNITIES
	00011306		INK01D6_06	CEDAR LAKE (DOWNSTREAM OF CEDAR LAKE)	IMPAIRED BIOTIC COMMUNITIES
			INK01D6_07	CEDAR CREEK	IMPAIRED BIOTIC COMMUNITIES
			 INK01D6_T1004	FOSS DITCH	IMPAIRED BIOTIC COMMUNITIES
			_	BROWN DITCH	IMPAIRED BIOTIC COMMUNITIES
			_	BROWN DITCH	IMPAIRED BIOTIC COMMUNITIES
				BROWN DITCH - UNNAMED TRIBUTARY	IMPAIRED BIOTIC COMMUNITIES
			INK01D7_T1005	TULLY DITCH	DISSOLVED OXYGEN

BASIN	HYDROLOGIC UNIT CODE	COUNTY	ASSESSMENT UNIT ID	ASSESSMENT UNIT NAME	CAUSE OF IMPAIRMENT
UPPER ILLINOIS RIVER	71200011307	LAKE	INK01D7_T1005	TULLY DITCH	IMPAIRED BIOTIC COMMUNITIES
UPPER ILLINOIS RIVER	71200011308	LAKE	INK01D8_T1006	BULL RUN	NUTRIENTS
UPPER ILLINOIS RIVER	71200011308	LAKE	INK01D8_T1008	WEST CREEK - UNNAMED TRIBUTARY	IMPAIRED BIOTIC COMMUNITIES
UPPER ILLINOIS RIVER	71200011308	LAKE	INK01D8_T1009	WEST CREEK - UNNAMED TRIBUTARY	IMPAIRED BIOTIC COMMUNITIES
UPPER ILLINOIS RIVER	71200011308	LAKE	INK01D8_T1010	WEST CREEK - UNNAMED TRIBUTARY	IMPAIRED BIOTIC COMMUNITIES
UPPER ILLINOIS RIVER	71200011309	LAKE	INK01D9_03	WEST CREEK	IMPAIRED BIOTIC COMMUNITIES
UPPER ILLINOIS RIVER	71200011309	LAKE	INK01D9_03	WEST CREEK	E. COLI
UPPER ILLINOIS RIVER	71200011309	LAKE	INK01D9_T1009	WEST CREEK - UNNAMED TRIBUTARY	IMPAIRED BIOTIC COMMUNITIES
UPPER ILLINOIS RIVER	71200011309	LAKE	INK01D9_T1010	WEST CREEK - UNNAMED TRIBUTARY	IMPAIRED BIOTIC COMMUNITIES
UPPER ILLINOIS RIVER	71200011309	LAKE	INK01D9_T1011	WEST CREEK - UNNAMED TRIBUTARY	IMPAIRED BIOTIC COMMUNITIES
UPPER ILLINOIS RIVER	71200011309	LAKE	INK01D9_T1012	WEST CREEK - UNNAMED TRIBUTARY	IMPAIRED BIOTIC COMMUNITIES
UPPER ILLINOIS RIVER	71200011309	LAKE	INK01D9_T1013	WEST CREEK - UNNAMED TRIBUTARY	IMPAIRED BIOTIC COMMUNITIES
UPPER ILLINOIS RIVER	71200011309	LAKE	INK01D9_T1014	WEST CREEK - UNNAMED TRIBUTARY	IMPAIRED BIOTIC COMMUNITIES
UPPER ILLINOIS RIVER	71200011309	LAKE	INK01D9_T1014A	WEST CREEK - UNNAMED TRIBUTARY	IMPAIRED BIOTIC COMMUNITIES
UPPER ILLINOIS RIVER	71200011309	LAKE	INK01D9_T1015	WEST CREEK - UNNAMED TRIBUTARY	IMPAIRED BIOTIC COMMUNITIES
UPPER ILLINOIS RIVER	71200011310	LAKE	INK01DA_T1001	WEST CREEK - UNNAMED TRIBUTARY	IMPAIRED BIOTIC COMMUNITIES
UPPER ILLINOIS RIVER	71200011311	LAKE	INK01DB_T1001	BRUCE DITCH	IMPAIRED BIOTIC COMMUNITIES
UPPER ILLINOIS RIVER	71200011311	LAKE	INK01DB_T1002	BRUCE DITCH - UNNAMED TRIBUTARY	IMPAIRED BIOTIC COMMUNITIES
UPPER ILLINOIS RIVER	71200011311	LAKE	INK01DB_T1003	BAILEY DITCH	IMPAIRED BIOTIC COMMUNITIES
UPPER ILLINOIS RIVER	7120001130060	LAKE	INK01P1022_00	CEDAR LAKE	PCBS (FISH TISSUE)
UPPER ILLINOIS RIVER	7120001030050	LAPORTE	INK01P1031_00	STONE LAKE	PCBS (FISH TISSUE)
UPPER ILLINOIS RIVER	7120001040010	STARKE	INK01P1036_00	KOONTZ LAKE	PHOSPHORUS
UPPER ILLINOIS RIVER	7120001060080	MARSHALL	INK01P1037_00	LAWRENCE LAKE	IMPAIRED BIOTIC COMMUNITIES
UPPER ILLINOIS RIVER	7120001060080	MARSHALL	INK01P1038_00	MYERS LAKE	IMPAIRED BIOTIC COMMUNITIES
UPPER ILLINOIS RIVER	7120001060080	MARSHALL	INK01P1040_00	COOK LAKE	PHOSPHORUS
UPPER ILLINOIS RIVER	7120001060080	MARSHALL	INK01P1041_00	KREIGHBAUM LAKE	PHOSPHORUS
UPPER ILLINOIS RIVER	7120001010050	ST JOSEPH	INK01P1055_00	NORTH CHAIN LAKE	PCBS (FISH TISSUE)
UPPER ILLINOIS RIVER	7120001010050	ST JOSEPH	INK01P1055_00	NORTH CHAIN LAKE	TOTAL MERCURY (FISH TISSUE)
UPPER ILLINOIS RIVER	7120001010130	LAPORTE	INK01P1059_00	UPPER FISH LAKE	PHOSPHORUS
UPPER ILLINOIS RIVER	7120001010130	LAPORTE	INK01P1060_00	LOWER FISH LAKE	PCBS (FISH TISSUE)
UPPER ILLINOIS RIVER	7120001020040	ST JOSEPH	INK01P1066_00	WORSTER LAKE	PCBS (FISH TISSUE)
UPPER ILLINOIS RIVER	7120001050060	ST JOSEPH	INK01P1068_00	PLEASANT LAKE	PHOSPHORUS
UPPER ILLINOIS RIVER	7120001050060	ST JOSEPH	INK01P1069_00	RIDDLES LAKE	PHOSPHORUS
UPPER ILLINOIS RIVER	7120001050090	MARSHALL	INK01P1073_00	LAKE OF THE WOODS	PCBS (FISH TISSUE)
UPPER ILLINOIS RIVER	7120001050090	MARSHALL	INK01P1073_00	LAKE OF THE WOODS	PHOSPHORUS
UPPER ILLINOIS RIVER	7120001060070	MARSHALL	INK01P1074_00	GILBERT LAKE	PHOSPHORUS
UPPER ILLINOIS RIVER	7120001060070	MARSHALL	INK01P1075_00	FLAT LAKE	PHOSPHORUS
UPPER ILLINOIS RIVER	7120001060010	MARSHALL	INK01P1076_00	DIXON LAKE	PHOSPHORUS
UPPER ILLINOIS RIVER	7120001070010	STARKE	INK01P1078_00	BASS LAKE	PCBS (FISH TISSUE)
UPPER ILLINOIS RIVER	7120001090060	PORTER	INK01P1089_00	FLINT LAKE	PCBS (FISH TISSUE)
UPPER ILLINOIS RIVER	7120001090060	PORTER	INK01P1089_00	FLINT LAKE	TOTAL MERCURY (FISH TISSUE)
UPPER ILLINOIS RIVER	7120001090060	PORTER	INK01P1091_00	LONG LAKE	PCBS (FISH TISSUE)
UPPER ILLINOIS RIVER	7120001090060	PORTER	INK01P1091_00	LONG LAKE	TOTAL MERCURY (FISH TISSUE)
UPPER ILLINOIS RIVER	71200020204	JASPER	INK0224_01	CARPENTER CREEK	CHLORIDE
UPPER ILLINOIS RIVER	71200020204	JASPER	INK0224_01	CARPENTER CREEK	NUTRIENTS
UPPER ILLINOIS RIVER	71200020205	JASPER	INK0225_02	CARPENTER CREEK	DISSOLVED OXYGEN

BASIN HY	/DROLOGIC UNIT CODE	COUNTY	ASSESSMENT UNIT ID	ASSESSMENT UNIT NAME	CAUSE OF IMPAIRMENT
UPPER ILLINOIS RIVER 71.	200020205	JASPER	INK0225_02	CARPENTER CREEK	NUTRIENTS
UPPER ILLINOIS RIVER 71	200020205	JASPER	INK0225_02	CARPENTER CREEK	CHLORIDE
UPPER ILLINOIS RIVER 71.	200020205	JASPER	INK0225_T1011	MAY DITCH	IMPAIRED BIOTIC COMMUNITIES
UPPER ILLINOIS RIVER 71.	200020206	JASPER	INK0226_05	SLOUGH CREEK	PCBS (FISH TISSUE)
UPPER ILLINOIS RIVER 71	200020206	JASPER	INK0226_T1001	SLOUGH CREEK	PCBS (FISH TISSUE)
UPPER ILLINOIS RIVER 71.	200020206	JASPER	INK0226_T1002	BICE DITCH	PCBS (FISH TISSUE)
UPPER ILLINOIS RIVER 71	200020206	JASPER	INK0226_T1005	SLOUGH CREEK-UNNAMED TRIBUTARY	PCBS (FISH TISSUE)
UPPER ILLINOIS RIVER 71	200020301	JASPER	INK0231_T1002	ROWAN DITCH	NUTRIENTS
UPPER ILLINOIS RIVER 71	200020301	JASPER	INK0231_T1002	ROWAN DITCH	DISSOLVED OXYGEN
UPPER ILLINOIS RIVER 71	200020305	JASPER	INK0235_01	IROQUOIS RIVER	PCBS (FISH TISSUE)
UPPER ILLINOIS RIVER 71.	200020305	JASPER	INK0235_02	IROQUOIS RIVER	PCBS (FISH TISSUE)
UPPER ILLINOIS RIVER 71.	200020401	NEWTON	INK0241_01	CURTIS CREEK	IMPAIRED BIOTIC COMMUNITIES
UPPER ILLINOIS RIVER 71	200020401	NEWTON	INK0241_01	CURTIS CREEK	CHLORIDE
UPPER ILLINOIS RIVER 71	200020401	JASPER	INK0241_T1004	YEOMAN DITCH	CHLORIDE
UPPER ILLINOIS RIVER 71	200020402	JASPER	INK0242_01	IROQUOIS RIVER	CHLORIDE
UPPER ILLINOIS RIVER 71.	200020402	JASPER	INK0242_01	IROQUOIS RIVER	DISSOLVED OXYGEN
UPPER ILLINOIS RIVER 71	200020402	NEWTON	INK0242_01	IROQUOIS RIVER	IMPAIRED BIOTIC COMMUNITIES
UPPER ILLINOIS RIVER 71	200020402	JASPER	INK0242_01	IROQUOIS RIVER	NUTRIENTS
UPPER ILLINOIS RIVER 71.	200020402	JASPER	INK0242_01	IROQUOIS RIVER	PCBS (FISH TISSUE)
UPPER ILLINOIS RIVER 71	200020403	NEWTON	INK0243_T1003	WEIS DITCH	DISSOLVED OXYGEN
UPPER ILLINOIS RIVER 71	200020403	NEWTON	INK0243_T1003	WEIS DITCH	IMPAIRED BIOTIC COMMUNITIES
UPPER ILLINOIS RIVER 71.	200020405	NEWTON	INK0245_01	IROQUOIS RIVER	IMPAIRED BIOTIC COMMUNITIES
UPPER ILLINOIS RIVER 71.	200020405	NEWTON	INK0245_01	IROQUOIS RIVER	PCBS (FISH TISSUE)
UPPER ILLINOIS RIVER 71	200020405	JASPER	INK0245_T1002	SIMONIN DITCH	DISSOLVED OXYGEN
UPPER ILLINOIS RIVER 71	200020501	NEWTON	INK0251_01	THOMPSON DITCH	DISSOLVED OXYGEN
UPPER ILLINOIS RIVER 71	200020501	NEWTON	INK0251_01	THOMPSON DITCH	NUTRIENTS
UPPER ILLINOIS RIVER 71.	200020501	NEWTON	INK0251_02	CHIZUM DITCH	DISSOLVED OXYGEN
UPPER ILLINOIS RIVER 71	200020501	NEWTON	INK0251_02	CHIZUM DITCH	IMPAIRED BIOTIC COMMUNITIES
UPPER ILLINOIS RIVER 71.	200020501	NEWTON	INK0251_02	CHIZUM DITCH	NUTRIENTS
UPPER ILLINOIS RIVER 71	200020502	NEWTON	INK0252_03	HAMBRIDGE DITCH	IMPAIRED BIOTIC COMMUNITIES
UPPER ILLINOIS RIVER 71.	200020502	NEWTON	INK0252_04	WHALEY DITCH	IMPAIRED BIOTIC COMMUNITIES
UPPER ILLINOIS RIVER 71	200020503	NEWTON	INK0253_01	IROQUOIS RIVER-UNNAMED TRIBUTARY	PCBS (FISH TISSUE)
UPPER ILLINOIS RIVER 71	200020504	NEWTON	INK0254_01	MONTGOMERY DITCH	E. COLI
UPPER ILLINOIS RIVER 71.	200020504	BENTON	INK0254_T1001	MONTGOMERY DITCH	IMPAIRED BIOTIC COMMUNITIES
UPPER ILLINOIS RIVER 71.	200020505	NEWTON	INK0255_T1005	TALLEY DITCH	IMPAIRED BIOTIC COMMUNITIES
UPPER ILLINOIS RIVER 71	200020505	NEWTON	INK0255_T1007	MONTGOMERY DITCH	NUTRIENTS
UPPER ILLINOIS RIVER 71.	200020505	NEWTON	INK0255_T1007	MONTGOMERY DITCH	IMPAIRED BIOTIC COMMUNITIES
UPPER ILLINOIS RIVER 71.	200020505	NEWTON	INK0255_T1007	MONTGOMERY DITCH	DISSOLVED OXYGEN
UPPER ILLINOIS RIVER 71	200020505	NEWTON	INK0255_T1008	MORRISON DITCH	IMPAIRED BIOTIC COMMUNITIES
UPPER ILLINOIS RIVER 71:	200020505	NEWTON	INK0255_T1008	MORRISON DITCH	NUTRIENTS
UPPER ILLINOIS RIVER 71:	200020505	NEWTON	INK0255_T1008	MORRISON DITCH	DISSOLVED OXYGEN
UPPER ILLINOIS RIVER 71:	200020507	NEWTON	INK0257_04	IROQUOIS RIVER	PCBS (FISH TISSUE)
UPPER ILLINOIS RIVER 71:	200020704	BENTON	INK0274_T1001	MINIER LATERAL	E. COLI
UPPER ILLINOIS RIVER 71:	200020705	BENTON	INK0275_01	SUGAR CREEK	PCBS (FISH TISSUE)
UPPER ILLINOIS RIVER 71:	200020705	BENTON	INK0275_T1001	SUGAR CREEK-UNNAMED TRIBUTARY	PCBS (FISH TISSUE)
UPPER ILLINOIS RIVER 71.	200020705	BENTON	INK0275_T1002	SUGAR CREEK-UNNAMED TRIBUTARY	PCBS (FISH TISSUE)

BASIN HY	/DROLOGIC UNIT CODE	COUNTY	ASSESSMENT UNIT ID	ASSESSMENT UNIT NAME	CAUSE OF IMPAIRMENT
UPPER ILLINOIS RIVER 71	200020705	BENTON	INK0275_T1003	SUGAR CREEK-UNNAMED TRIBUTARY	PCBS (FISH TISSUE)
UPPER ILLINOIS RIVER 71	200020705	BENTON	INK0275_T1004	SUGAR CREEK-UNNAMED TRIBUTARY	PCBS (FISH TISSUE)
UPPER ILLINOIS RIVER 71	200020705	BENTON	INK0275_T1005	SUGAR CREEK-UNNAMED TRIBUTARY	PCBS (FISH TISSUE)
UPPER ILLINOIS RIVER 71	200020705	BENTON	INK0275_T1006	SUGAR CREEK-UNNAMED TRIBUTARY	PCBS (FISH TISSUE)
UPPER ILLINOIS RIVER 71	200021301	NEWTON	INK02D1_02	WENTWORTH CREEK	IMPAIRED BIOTIC COMMUNITIES
UPPER ILLINOIS RIVER 71	200021302	NEWTON	INK02D2_01	BEAVER CREEK	PCBS (FISH TISSUE)
UPPER ILLINOIS RIVER 71	200021302	NEWTON	INK02D2_01	BEAVER CREEK	IMPAIRED BIOTIC COMMUNITIES
UPPER ILLINOIS RIVER 71	200021302	NEWTON	INK02D2_T1001	SHEEP DITCH	PCBS (FISH TISSUE)
UPPER ILLINOIS RIVER 71	200021302	NEWTON	INK02D2_T1003	BEAVER CREEK-UNNAMED TRIBUTARY	PCBS (FISH TISSUE)
UPPER ILLINOIS RIVER 71	200021302	NEWTON	INK02D2_T1004	DEARDURFF DITCH	PCBS (FISH TISSUE)
UPPER ILLINOIS RIVER 71	200021304	NEWTON	INK02D4_01	HOUSEWORTH DITCH	DISSOLVED OXYGEN
UPPER ILLINOIS RIVER 71	200021304	NEWTON	INK02D4_01	HOUSEWORTH DITCH	IMPAIRED BIOTIC COMMUNITIES
UPPER ILLINOIS RIVER 71	200030304	LAKE	INK0333_01	CADY MARSH DITCH	NUTRIENTS
UPPER ILLINOIS RIVER 71	200030304	LAKE	_	CADY MARSH DITCH	CHLORIDE
UPPER ILLINOIS RIVER 71	200030304	LAKE	INK0333_01	CADY MARSH DITCH	E. COLI
		LAKE	INK0333_01	CADY MARSH DITCH	IMPAIRED BIOTIC COMMUNITIES
UPPER ILLINOIS RIVER 71	200030304	LAKE	INK0334_02	HART DITCH	IMPAIRED BIOTIC COMMUNITIES
UPPER ILLINOIS RIVER 71	200030304	LAKE	INK0334_02	HART DITCH	NUTRIENTS
UPPER ILLINOIS RIVER 71	200030304	LAKE		HART DITCH	CHLORIDE
UPPER ILLINOIS RIVER 71	200030304	LAKE		HART DITCH	E. COLI
UPPER ILLINOIS RIVER 71	200030304	LAKE		DYER DITCH	E. COLI
	200030304	LAKE	_	DYER DITCH	IMPAIRED BIOTIC COMMUNITIES
UPPER ILLINOIS RIVER 71	200030304	LAKE		DYER DITCH	NUTRIENTS
UPPER ILLINOIS RIVER 71	200030304	LAKE		DYER DITCH - UNNAMED TRIBUTARY	E. COLI
UPPER ILLINOIS RIVER 71	200030304	LAKE		DYER DITCH - UNNAMED TRIBUTARY	IMPAIRED BIOTIC COMMUNITIES
UPPER ILLINOIS RIVER 71	200030304	LAKE	INK0334_T1002A	DYER DITCH - UNNAMED TRIBUTARY	NUTRIENTS
UPPER ILLINOIS RIVER 71	200030304	LAKE	INK0334_T1003	HART DITCH - UNNAMED TRIBUTARY	NUTRIENTS
UPPER ILLINOIS RIVER 71	200030304	LAKE		HART DITCH - UNNAMED TRIBUTARY	E. COLI
UPPER ILLINOIS RIVER 71	200030304	LAKE	INK0334_T1003	HART DITCH - UNNAMED TRIBUTARY	IMPAIRED BIOTIC COMMUNITIES
UPPER ILLINOIS RIVER 71	200030304	LAKE		SCHOON DITCH	IMPAIRED BIOTIC COMMUNITIES
UPPER ILLINOIS RIVER 71	200030304	LAKE	INK0334_T1006	SCHOON DITCH	E. COLI
UPPER ILLINOIS RIVER 71	200030304	LAKE	_	SCHOON DITCH	NUTRIENTS
UPPER ILLINOIS RIVER 71	200030305	LAKE	_	LITTLE CALUMET RIVER	DISSOLVED OXYGEN
		LAKE	_	LITTLE CALUMET RIVER	IMPAIRED BIOTIC COMMUNITIES
UPPER ILLINOIS RIVER 71	200030305	LAKE	INK0335 01	LITTLE CALUMET RIVER	PCBS (FISH TISSUE)
UPPER ILLINOIS RIVER 71	200030305	LAKE	INK0335 01	LITTLE CALUMET RIVER	CHLORIDE
		LAKE	INK0335 02	LITTLE CALUMET RIVER	CHLORIDE
		LAKE	_	LITTLE CALUMET RIVER	DISSOLVED OXYGEN
		LAKE	_	LITTLE CALUMET RIVER	IMPAIRED BIOTIC COMMUNITIES
		LAKE	_	LITTLE CALUMET RIVER	PCBS (FISH TISSUE)
	200030305	LAKE	INK0335_03	LITTLE CALUMET RIVER	CHLORIDE
		LAKE	INK0335 03	LITTLE CALUMET RIVER	IMPAIRED BIOTIC COMMUNITIES
		LAKE	_	LITTLE CALUMET RIVER	PCBS (FISH TISSUE)
		LAKE	_	LITTLE CALUMET RIVER	DISSOLVED OXYGEN
		LAKE	_	LITTLE CALUMET RIVER	FREE CYANIDE
		LAKE	_	LITTLE CALUMET RIVER	NUTRIENTS

BASIN	HYDROLOGIC UNIT CODE	COUNTY	ASSESSMENT UNIT ID	ASSESSMENT UNIT NAME	CAUSE OF IMPAIRMENT
GREAT LAKES	71200030406	LAKE	INK0346_01	GRAND CALUMET RIVER	AMMONIA
GREAT LAKES	71200030406	LAKE	INK0346_01	GRAND CALUMET RIVER	FREE CYANIDE
GREAT LAKES	71200030406	LAKE	INK0346_01	GRAND CALUMET RIVER	IMPAIRED BIOTIC COMMUNITIES
GREAT LAKES	71200030406	LAKE	INK0346_01	GRAND CALUMET RIVER	OIL AND GREASE
GREAT LAKES	71200030406	LAKE	INK0346_01	GRAND CALUMET RIVER	PCBS (FISH TISSUE)
GREAT LAKES	71200030406	LAKE	INK0346_01	GRAND CALUMET RIVER	DISSOLVED OXYGEN
GREAT LAKES	71200030406	LAKE	INK0346_02	GRAND CALUMET RIVER (327 IAC 2-1.5-16)	AMMONIA
GREAT LAKES	71200030406	LAKE	INK0346_02	GRAND CALUMET RIVER (327 IAC 2-1.5-16)	IMPAIRED BIOTIC COMMUNITIES
GREAT LAKES	71200030406	LAKE	INK0346_02	GRAND CALUMET RIVER (327 IAC 2-1.5-16)	OIL AND GREASE
GREAT LAKES	71200030406	LAKE	INK0346_02	GRAND CALUMET RIVER (327 IAC 2-1.5-16)	PCBS (FISH TISSUE)
GREAT LAKES	71200030406	LAKE	INK0346_03	GRAND CALUMET RIVER (GARY, IN)	AMMONIA
GREAT LAKES	71200030406	LAKE	INK0346_03	GRAND CALUMET RIVER (GARY, IN)	IMPAIRED BIOTIC COMMUNITIES
GREAT LAKES	71200030406	LAKE	INK0346_03	GRAND CALUMET RIVER (GARY, IN)	PCBS (FISH TISSUE)
GREAT LAKES	71200030406	LAKE	INK0346_03	GRAND CALUMET RIVER (GARY, IN)	OIL AND GREASE
GREAT LAKES	71200030406	LAKE	INK0346_04	GRAND CALUMET RIVER (GARY, IN TO INDIANA HARBOR CANAL)	IMPAIRED BIOTIC COMMUNITIES
GREAT LAKES	71200030406	LAKE	INK0346_04	GRAND CALUMET RIVER (GARY, IN TO INDIANA HARBOR CANAL)	OIL AND GREASE
GREAT LAKES	71200030406	LAKE	INK0346_04	GRAND CALUMET RIVER (GARY, IN TO INDIANA HARBOR CANAL)	PCBS (FISH TISSUE)
GREAT LAKES	71200030406	LAKE	INK0346_04	GRAND CALUMET RIVER (GARY, IN TO INDIANA HARBOR CANAL)	E. COLI
GREAT LAKES	71200030407	LAKE	INK0347_01	GRAND CALUMET RIVER (INDIANA HARBOR CANAL TO ILLINOIS)	AMMONIA
GREAT LAKES	71200030407	LAKE	INK0347_01	GRAND CALUMET RIVER (INDIANA HARBOR CANAL TO ILLINOIS)	DISSOLVED OXYGEN
GREAT LAKES	71200030407	LAKE	INK0347_01	GRAND CALUMET RIVER (INDIANA HARBOR CANAL TO ILLINOIS)	E. COLI
GREAT LAKES	71200030407	LAKE	INK0347_01	GRAND CALUMET RIVER (INDIANA HARBOR CANAL TO ILLINOIS)	IMPAIRED BIOTIC COMMUNITIES
GREAT LAKES	71200030407	LAKE	INK0347_01	GRAND CALUMET RIVER (INDIANA HARBOR CANAL TO ILLINOIS)	NUTRIENTS
GREAT LAKES	71200030407	LAKE	INK0347_01	GRAND CALUMET RIVER (INDIANA HARBOR CANAL TO ILLINOIS)	PCBS (FISH TISSUE)
GREAT LAKES		LAKE	INM00G1000_00	LAKE MICHIGAN	TOTAL MERCURY (FISH TISSUE)
GREAT LAKES		LAKE	INM00G1000_00	LAKE MICHIGAN	PCBS (FISH TISSUE)
OHIO RIVER TRIBUTARIES	51401010201	RIPLEY	INN0121_02	INDIAN KENTUCK CREEK	E. COLI
OHIO RIVER TRIBUTARIES	51401010201	RIPLEY	INN0121_02	INDIAN KENTUCK CREEK	IMPAIRED BIOTIC COMMUNITIES
OHIO RIVER TRIBUTARIES	51401010201	RIPLEY	INN0121_02	INDIAN KENTUCK CREEK	NUTRIENTS
OHIO RIVER TRIBUTARIES	51401010201	RIPLEY	INN0121_T1002	VESTAL BRANCH	IMPAIRED BIOTIC COMMUNITIES
OHIO RIVER TRIBUTARIES	51401010201	RIPLEY	INN0121_T1002	VESTAL BRANCH	NUTRIENTS
OHIO RIVER TRIBUTARIES	51401010201	RIPLEY	INN0121_T1002	VESTAL BRANCH	PH
OHIO RIVER TRIBUTARIES	51401010202	RIPLEY	INN0122_01	WILSON FORK	IMPAIRED BIOTIC COMMUNITIES
OHIO RIVER TRIBUTARIES	51401010202	RIPLEY	INN0122_01	WILSON FORK	E. COLI
OHIO RIVER TRIBUTARIES	51401010202	JEFFERSON	INN0122_02	WILSON FORK	IMPAIRED BIOTIC COMMUNITIES
OHIO RIVER TRIBUTARIES	51401010203	RIPLEY	INN0123_01	WEST FORK INDIAN KENTUCK CREEK	E. COLI
OHIO RIVER TRIBUTARIES	51401010203	RIPLEY	INN0123_01	WEST FORK INDIAN KENTUCK CREEK	IMPAIRED BIOTIC COMMUNITIES
OHIO RIVER TRIBUTARIES	51401010203	RIPLEY	INN0123_01	WEST FORK INDIAN KENTUCK CREEK	NUTRIENTS
OHIO RIVER TRIBUTARIES	51401010203	RIPLEY	INN0123_01	WEST FORK INDIAN KENTUCK CREEK	DISSOLVED OXYGEN
OHIO RIVER TRIBUTARIES	51401010204	JEFFERSON	INN0124_02	WEST FORK INDIAN KENTUCK CREEK	NUTRIENTS
OHIO RIVER TRIBUTARIES	51401010204	JEFFERSON	INN0124_T1001	TODDYS BRANCH	IMPAIRED BIOTIC COMMUNITIES
OHIO RIVER TRIBUTARIES	51401010205	RIPLEY	INN0125_01	INDIAN KENTUCK CREEK	IMPAIRED BIOTIC COMMUNITIES
OHIO RIVER TRIBUTARIES	51401010205	JEFFERSON	INN0125_02	INDIAN KENTUCK CREEK	IMPAIRED BIOTIC COMMUNITIES
OHIO RIVER TRIBUTARIES	51401010205	JEFFERSON	INN0125_02	INDIAN KENTUCK CREEK	NUTRIENTS
OHIO RIVER TRIBUTARIES	51401010205	JEFFERSON	INN0125_T1005	SEALS FORK	IMPAIRED BIOTIC COMMUNITIES
OHIO RIVER TRIBUTARIES	51401010205	JEFFERSON	INN0125_T1006	BRUSHY FORK	IMPAIRED BIOTIC COMMUNITIES

BASIN HYD	DROLOGIC UNIT CODE	COUNTY	ASSESSMENT UNIT ID	ASSESSMENT UNIT NAME	CAUSE OF IMPAIRMENT
OHIO RIVER TRIBUTARIES 514	101010205	JEFFERSON	INN0125_T1006	BRUSHY FORK	NUTRIENTS
OHIO RIVER TRIBUTARIES 514	101010302	JEFFERSON	INN0132_T1010	DEANS BRANCH	E. COLI
OHIO RIVER TRIBUTARIES 514	101010302	JEFFERSON	INN0132_T1010	DEANS BRANCH	IMPAIRED BIOTIC COMMUNITIES
OHIO RIVER TRIBUTARIES 514	101010401	CLARK	INN0141_T1002	EAST FORK FOURTEEN MILE CREEK - UNNAMED TRIBUTARY	DISSOLVED OXYGEN
OHIO RIVER TRIBUTARIES 514	101010401	CLARK	INN0141_T1002	EAST FORK FOURTEEN MILE CREEK - UNNAMED TRIBUTARY	E. COLI
OHIO RIVER TRIBUTARIES 514	101010401	CLARK	INN0141_T1002	EAST FORK FOURTEEN MILE CREEK - UNNAMED TRIBUTARY	IMPAIRED BIOTIC COMMUNITIES
OHIO RIVER TRIBUTARIES 514	101010403	CLARK	INN0143_02	FOURTEENMILE CREEK	E. COLI
OHIO RIVER TRIBUTARIES 514	101010403	CLARK	INN0143_03	FOURTEENMILE CREEK	E. COLI
OHIO RIVER TRIBUTARIES 514	101010404	CLARK	INN0144_01	FOURTEENMILE CREEK	E. COLI
OHIO RIVER TRIBUTARIES 514	101010404	CLARK	INN0144_T1001	DRY RUN	E. COLI
OHIO RIVER TRIBUTARIES 514	101010404	CLARK	INN0144_T1002	NINE PENNY BRANCH	E. COLI
OHIO RIVER TRIBUTARIES 514	101010404	CLARK	INN0144_T1003	YANKEE CREEK	E. COLI
OHIO RIVER TRIBUTARIES 514	101010404	CLARK	INN0144_T1004	BIG BRANCH	E. COLI
OHIO RIVER TRIBUTARIES 514	101010603	CLARK	INN0163_01	BULL CREEK	DISSOLVED OXYGEN
OHIO RIVER TRIBUTARIES 514	101010603	CLARK	INN0163_01	BULL CREEK	E. COLI
OHIO RIVER TRIBUTARIES 514	101010605	CLARK	INN0165_04	LANCASSANGE CREEK	E. COLI
OHIO RIVER TRIBUTARIES 514	101010605	CLARK	INN0165_05	LANCASSANGE CREEK	E. COLI
OHIO RIVER TRIBUTARIES 514	101010703	CLARK	INN0173_03	MUDDY FORK	E. COLI
OHIO RIVER TRIBUTARIES 514	101010703	CLARK	INN0173_03	MUDDY FORK	IMPAIRED BIOTIC COMMUNITIES
OHIO RIVER TRIBUTARIES 514	101010801	CLARK	INN0181_01	MILLER FORK	E. COLI
OHIO RIVER TRIBUTARIES 514	101010801	CLARK	INN0181_02	MILLER FORK	E. COLI
OHIO RIVER TRIBUTARIES 514	101010801	CLARK	INN0181_03	MILLER FORK	E. COLI
OHIO RIVER TRIBUTARIES 514	101010801	CLARK	INN0181_04	MILLER FORK	E. COLI
OHIO RIVER TRIBUTARIES 514	101010803	CLARK	INN0183_01	BLUE LICK CREEK	IMPAIRED BIOTIC COMMUNITIES
OHIO RIVER TRIBUTARIES 514	101010803	CLARK	INN0183_01	BLUE LICK CREEK	E. COLI
OHIO RIVER TRIBUTARIES 514	101010803	CLARK	INN0183_01	BLUE LICK CREEK	DISSOLVED OXYGEN
OHIO RIVER TRIBUTARIES 514	101010803	CLARK	INN0183_T1001	LEFT BRANCH BLUE LICK CREEK	E. COLI
OHIO RIVER TRIBUTARIES 514	101010803	CLARK	INN0183_T1002	RIGHT BRANCH BLUE LICK CREEK	E. COLI
OHIO RIVER TRIBUTARIES 514	101010803	CLARK	INN0183_T1003	BARTLE KNOB RUN	E. COLI
OHIO RIVER TRIBUTARIES 514	101010803	CLARK	INN0183_T1004	STICKY BRANCH	E. COLI
OHIO RIVER TRIBUTARIES 514	101010803	CLARK	INN0183_T1005	BOWERY CREEK	E. COLI
OHIO RIVER TRIBUTARIES 514	101010804	CLARK	INN0184_01	SINKING FORK	DISSOLVED OXYGEN
OHIO RIVER TRIBUTARIES 514	101010804	CLARK	INN0184_01	SINKING FORK	E. COLI
OHIO RIVER TRIBUTARIES 514	101010804	CLARK	INN0184_T1002	SUGAR RUN	IMPAIRED BIOTIC COMMUNITIES
OHIO RIVER TRIBUTARIES 514	101010804	CLARK	INN0184_T1002	SUGAR RUN	E. COLI
OHIO RIVER TRIBUTARIES 514	101010805	CLARK	INN0185 01	SILVER CREEK	E. COLI
OHIO RIVER TRIBUTARIES 514	101010805	CLARK	INN0185_01	SILVER CREEK	IMPAIRED BIOTIC COMMUNITIES
OHIO RIVER TRIBUTARIES 514	101010805		_	SILVER CREEK	DISSOLVED OXYGEN
	101010805		_	SILVER CREEK	E. COLI
			_	SILVER CREEK	E. COLI
			_	SILVER CREEK	IMPAIRED BIOTIC COMMUNITIES
			_	SILVER CREEK - UNNAMED TRIBUTARY	IMPAIRED BIOTIC COMMUNITIES
			_	SILVER CREEK	IMPAIRED BIOTIC COMMUNITIES
				SILVER CREEK	E. COLI
			_	SILVER CREEK	E. COLI
OHIO RIVER TRIBUTARIES 514			INN0186_03	SILVER CREEK	E. COLI

BASIN HY	YDROLOGIC UNIT CODE	COUNTY	ASSESSMENT UNIT ID	ASSESSMENT UNIT NAME	CAUSE OF IMPAIRMENT
OHIO RIVER TRIBUTARIES 514	401010806	CLARK	INN0186_04	SILVER CREEK	E. COLI
OHIO RIVER TRIBUTARIES 514	401010806	CLARK	INN0186 05	SILVER CREEK	E. COLI
OHIO RIVER TRIBUTARIES 514	401010806	FLOYD	INN0186_06	SILVER CREEK	E. COLI
OHIO RIVER TRIBUTARIES 51	401010806	FLOYD	INN0186_06	SILVER CREEK	IMPAIRED BIOTIC COMMUNITIES
OHIO RIVER TRIBUTARIES 514	401010806	CLARK	INN0186_07	SILVER CREEK	PCBS (FISH TISSUE)
OHIO RIVER TRIBUTARIES 514	401010806	CLARK	INN0186_08	SILVER CREEK	PCBS (FISH TISSUE)
OHIO RIVER TRIBUTARIES 51	401010904	FLOYD	INN0194_T1002	FALLING RUN	E. COLI
OHIO RIVER TRIBUTARIES 51	401010904	FLOYD	INN0194_T1002	FALLING RUN	DISSOLVED OXYGEN
OHIO RIVER TRIBUTARIES 514	401040205	HARRISON	INN0425_02	BUCK CREEK	E. COLI
OHIO RIVER TRIBUTARIES 514	401040205	HARRISON	INN0425_02	BUCK CREEK	IMPAIRED BIOTIC COMMUNITIES
OHIO RIVER TRIBUTARIES 514	401040205	HARRISON	INN0425_03	BUCK CREEK	E. COLI
OHIO RIVER TRIBUTARIES 514	401040205	HARRISON	INN0425_03	BUCK CREEK	IMPAIRED BIOTIC COMMUNITIES
OHIO RIVER TRIBUTARIES 514	401040301	CLARK	INN0431_01	INDIAN CREEK	IMPAIRED BIOTIC COMMUNITIES
OHIO RIVER TRIBUTARIES 514	401040301	FLOYD	INN0431_02	INDIAN CREEK	NUTRIENTS
OHIO RIVER TRIBUTARIES 514	401040301	FLOYD	INN0431_02	INDIAN CREEK	IMPAIRED BIOTIC COMMUNITIES
OHIO RIVER TRIBUTARIES 514	401040301	FLOYD	INN0431_02	INDIAN CREEK	E. COLI
OHIO RIVER TRIBUTARIES 514	401040301	FLOYD	INN0431_03	INDIAN CREEK	NUTRIENTS
OHIO RIVER TRIBUTARIES 514	401040301	FLOYD	INN0431_03	INDIAN CREEK	E. COLI
OHIO RIVER TRIBUTARIES 514	401040301	FLOYD	INN0431_03	INDIAN CREEK	IMPAIRED BIOTIC COMMUNITIES
OHIO RIVER TRIBUTARIES 514	401040301	FLOYD	INN0431_04	INDIAN CREEK	NUTRIENTS
OHIO RIVER TRIBUTARIES 514	401040301	FLOYD	INN0431_04	INDIAN CREEK	E. COLI
OHIO RIVER TRIBUTARIES 514	401040301	FLOYD	INN0431_04	INDIAN CREEK	IMPAIRED BIOTIC COMMUNITIES
OHIO RIVER TRIBUTARIES 514	401040303	FLOYD	INN0433_01	INDIAN CREEK	E. COLI
OHIO RIVER TRIBUTARIES 514	401040303	FLOYD	INN0433_02	INDIAN CREEK	E. COLI
OHIO RIVER TRIBUTARIES 514	401040304	FLOYD	INN0434_01	INDIAN CREEK	E. COLI
OHIO RIVER TRIBUTARIES 514	401040304	FLOYD	INN0434_02	INDIAN CREEK	E. COLI
OHIO RIVER TRIBUTARIES 514	401040401	HARRISON	INN0441_01	INDIAN CREEK	E. COLI
OHIO RIVER TRIBUTARIES 514	401040401	HARRISON	INN0441_02	INDIAN CREEK	E. COLI
OHIO RIVER TRIBUTARIES 514	401040403	HARRISON	INN0443_01	INDIAN CREEK	E. COLI
OHIO RIVER TRIBUTARIES 514	401040403	HARRISON	INN0443_02	INDIAN CREEK	E. COLI
OHIO RIVER TRIBUTARIES 514	401040403	HARRISON	INN0443_03	INDIAN CREEK	E. COLI
OHIO RIVER TRIBUTARIES 514	401040403	HARRISON	INN0443_04	INDIAN CREEK	E. COLI
OHIO RIVER TRIBUTARIES 514	401040403	HARRISON	INN0443_05	INDIAN CREEK	E. COLI
OHIO RIVER TRIBUTARIES 514	401040403	HARRISON	INN0443_05	INDIAN CREEK	NUTRIENTS
OHIO RIVER TRIBUTARIES 514	401040403	HARRISON	INN0443_T1001	CRANDALL BRANCH	E. COLI
OHIO RIVER TRIBUTARIES 514	401040403	HARRISON	INN0443_T1002	CRANDALL BRANCH	IMPAIRED BIOTIC COMMUNITIES
OHIO RIVER TRIBUTARIES 514	401040403	HARRISON	INN0443_T1002	CRANDALL BRANCH	E. COLI
OHIO RIVER TRIBUTARIES 514	401040403	HARRISON	INN0443_T1004	RACCOON BRANCH	IMPAIRED BIOTIC COMMUNITIES
OHIO RIVER TRIBUTARIES 514	401040403	HARRISON	INN0443_T1004	RACCOON BRANCH	E. COLI
OHIO RIVER TRIBUTARIES 514	401041404	PERRY	INN0444_01	POISON CREEK	DISSOLVED OXYGEN
OHIO RIVER TRIBUTARIES 514	401041404			POISON CREEK	DISSOLVED OXYGEN
OHIO RIVER TRIBUTARIES 514			INN0444_03	POISON CREEK	DISSOLVED OXYGEN
OHIO RIVER TRIBUTARIES 514		PERRY	INN0444_04	POISON CREEK	DISSOLVED OXYGEN
OHIO RIVER TRIBUTARIES 514	401041404	PERRY	INN0444_05	POISON CREEK	DISSOLVED OXYGEN
OHIO RIVER TRIBUTARIES 514	401041404	PERRY	INN0444_T1001	LONG RUN	DISSOLVED OXYGEN
OHIO RIVER TRIBUTARIES 514	401041404	PERRY	INN0444_T1002	POISON CREEK - UNNAMED TRIBUTARY	DISSOLVED OXYGEN

BASIN	HYDROLOGIC UNIT CODE	COUNTY	ASSESSMENT UNIT ID	ASSESSMENT UNIT NAME	CAUSE OF IMPAIRMENT
OHIO RIVER TRIBUTARIES	51401041404	PERRY	INN0444_T1004	TRIGGER BRANCH	DISSOLVED OXYGEN
OHIO RIVER TRIBUTARIES	51401041404	PERRY	INN0444_T1005	WHEATLY BRANCH	DISSOLVED OXYGEN
OHIO RIVER TRIBUTARIES	51401041404	PERRY	INN0444_T1007	CANEY BRANCH	DISSOLVED OXYGEN
OHIO RIVER TRIBUTARIES	51401040502	HARRISON	INN0451_03	INDIAN CREEK	NUTRIENTS
OHIO RIVER TRIBUTARIES	51401040502	HARRISON	INN0451_03	INDIAN CREEK	PCBS (FISH TISSUE)
OHIO RIVER TRIBUTARIES	51401040502	HARRISON	INN0452_01	INDIAN CREEK	NUTRIENTS
OHIO RIVER TRIBUTARIES	51401040502	HARRISON	INN0452_01	INDIAN CREEK	PCBS (FISH TISSUE)
OHIO RIVER TRIBUTARIES	51401040502	HARRISON	INN0452_02	INDIAN CREEK	NUTRIENTS
OHIO RIVER TRIBUTARIES	51401040502	HARRISON	INN0452_02	INDIAN CREEK	PCBS (FISH TISSUE)
OHIO RIVER TRIBUTARIES	51401040502	HARRISON	INN0452_03	INDIAN CREEK	NUTRIENTS
OHIO RIVER TRIBUTARIES	51401040502	HARRISON	INN0452_03	INDIAN CREEK	PCBS (FISH TISSUE)
OHIO RIVER TRIBUTARIES	51401040502	HARRISON	INN0452_04	INDIAN CREEK	PCBS (FISH TISSUE)
OHIO RIVER TRIBUTARIES	51401040502	HARRISON	INN0452_05	INDIAN CREEK	PCBS (FISH TISSUE)
OHIO RIVER TRIBUTARIES	51401040502	HARRISON	INN0452_06	INDIAN CREEK	PCBS (FISH TISSUE)
OHIO RIVER TRIBUTARIES	51401040502	HARRISON	INN0452_07	INDIAN CREEK	PCBS (FISH TISSUE)
OHIO RIVER TRIBUTARIES	51401040502	HARRISON	INN0452_08	INDIAN CREEK	PCBS (FISH TISSUE)
OHIO RIVER TRIBUTARIES	51401040502	HARRISON	INN0452_T1010	INDIAN CREEK - UNNAMED TRIBUTARY (BLUE SPRING HOLLOW)	PCBS (FISH TISSUE)
OHIO RIVER TRIBUTARIES	51401040502	HARRISON	INN0452_T1011	INDIAN CREEK - UNNAMED TRIBUTARY (BLUE SPRING HOLLOW)	PCBS (FISH TISSUE)
OHIO RIVER TRIBUTARIES	51401040601	WASHINGTON	INN0461_04	SOUTH FORK BLUE RIVER	DISSOLVED OXYGEN
OHIO RIVER TRIBUTARIES	51401040603	WASHINGTON	INN0463_01	BEAR CREEK	E. COLI
OHIO RIVER TRIBUTARIES	51401040603	WASHINGTON	INN0463_02	BEAR CREEK	E. COLI
OHIO RIVER TRIBUTARIES	51401040603	WASHINGTON	INN0463_03	BEAR CREEK	E. COLI
OHIO RIVER TRIBUTARIES	51401040603	WASHINGTON	INN0463_04	BEAR CREEK	E. COLI
OHIO RIVER TRIBUTARIES	51401040603	WASHINGTON	INN0463_T1004	LITTLE BEAR CREEK	E. COLI
OHIO RIVER TRIBUTARIES	51401040603	WASHINGTON	INN0463_T1005	LITTLE BEAR CREEK	E. COLI
OHIO RIVER TRIBUTARIES	51401040606	WASHINGTON	INN0466_04	SOUTH FORK BLUE RIVER	IMPAIRED BIOTIC COMMUNITIES
OHIO RIVER TRIBUTARIES	51401040704	WASHINGTON	INN0474_01	MILL CREEK	E. COLI
OHIO RIVER TRIBUTARIES	51401040704		INN0474_02	MILL CREEK	E. COLI
	51401040704		INN0474_03	GOOSE CREEK	E. COLI
OHIO RIVER TRIBUTARIES	51401040704	WASHINGTON	INN0474_04	GOOSE CREEK	E. COLI
OHIO RIVER TRIBUTARIES	51401040704	WASHINGTON	INN0474_T1001	MILL CREEK - UNNAMED TRIBUTARY	E. COLI
OHIO RIVER TRIBUTARIES	51401040704	WASHINGTON	INN0474_T1002	GOOSE CREEK	E. COLI
OHIO RIVER TRIBUTARIES	51401040704	WASHINGTON	_	GOOSE CREEK	E. COLI
OHIO RIVER TRIBUTARIES	51401040704	WASHINGTON	INN0474_T1004	GOOSE CREEK - UNNAMED TRIBUTARY	E. COLI
OHIO RIVER TRIBUTARIES	51401040704	WASHINGTON	INN0474_T1005	MILL CREEK - UNNAMED TRIBUTARY	E. COLI
OHIO RIVER TRIBUTARIES	51401040704	WASHINGTON	INN0474_T1006A	MILL CREEK - UNNAMED TRIBUTARY	E. COLI
OHIO RIVER TRIBUTARIES			INN0474_T1007A	MILL CREEK - UNNAMED TRIBUTARY	E. COLI
	51401040706	WASHINGTON	_	BLUE RIVER	E. COLI
	51401040706			BLUE RIVER	E. COLI
	51401040805	WASHINGTON	_	BLUE RIVER	E. COLI
OHIO RIVER TRIBUTARIES	51401040805	HARRISON	<u>–</u>	BLUE RIVER	E. COLI
OHIO RIVER TRIBUTARIES			_	BLUE RIVER	E. COLI
	51401040805			BLUE RIVER	E. COLI
	51401040805		_	BLUE RIVER	E. COLI
	51401040805	CRAWFORD	<u> </u>	BLUE RIVER	E. COLI
OHIO RIVER TRIBUTARIES	51401040805	CRAWFORD	INN0485_08	BLUE RIVER	E. COLI

BASIN	HYDROLOGIC UNIT CODE	COUNTY	ASSESSMENT UNIT ID	ASSESSMENT UNIT NAME	CAUSE OF IMPAIRMENT
OHIO RIVER TRIBUTARIES	51401040805	CRAWFORD	INN0485_09	BLUE RIVER	E. COLI
OHIO RIVER TRIBUTARIES	51401040805	CRAWFORD	INN0485_10	BLUE RIVER	IMPAIRED BIOTIC COMMUNITIES
OHIO RIVER TRIBUTARIES	51401040805	CRAWFORD	INN0485_10	BLUE RIVER	E. COLI
OHIO RIVER TRIBUTARIES	51401040901	HARRISON	INN0491_02	BLUE RIVER	E. COLI
OHIO RIVER TRIBUTARIES	51401040901	HARRISON	INN0491_03	BLUE RIVER	E. COLI
OHIO RIVER TRIBUTARIES	51401040903	HARRISON	INN0493_01	BLUE RIVER	E. COLI
OHIO RIVER TRIBUTARIES	51401040903	HARRISON	INN0493_02	BLUE RIVER	E. COLI
OHIO RIVER TRIBUTARIES	51401040903	HARRISON	INN0493_03	BLUE RIVER	E. COLI
OHIO RIVER TRIBUTARIES	51401040903	HARRISON	INN0493_03	BLUE RIVER	NUTRIENTS
OHIO RIVER TRIBUTARIES	51401040903	HARRISON	INN0493_04	BLUE RIVER	E. COLI
OHIO RIVER TRIBUTARIES	51401040903	HARRISON	INN0493_04	BLUE RIVER	NUTRIENTS
OHIO RIVER TRIBUTARIES	51401040903	HARRISON	INN0493_05	BLUE RIVER	E. COLI
OHIO RIVER TRIBUTARIES	51401040903	HARRISON	INN0493_05	BLUE RIVER	NUTRIENTS
OHIO RIVER TRIBUTARIES	51401040905	HARRISON	INN0495_01	BLUE RIVER	PCBS (FISH TISSUE)
OHIO RIVER TRIBUTARIES	51401040905	HARRISON	INN0495_01	BLUE RIVER	E. COLI
OHIO RIVER TRIBUTARIES	51401040905	HARRISON	INN0495_01	BLUE RIVER	IMPAIRED BIOTIC COMMUNITIES
OHIO RIVER TRIBUTARIES	51401040905	HARRISON	INN0495_02	BLUE RIVER	E. COLI
OHIO RIVER TRIBUTARIES	51401040905	HARRISON	INN0495_02	BLUE RIVER	PCBS (FISH TISSUE)
OHIO RIVER TRIBUTARIES	51401040905	HARRISON	INN0495_03	BLUE RIVER	PCBS (FISH TISSUE)
OHIO RIVER TRIBUTARIES	51401040905	HARRISON	INN0495_03	BLUE RIVER	E. COLI
OHIO RIVER TRIBUTARIES	51401040905	HARRISON	INN0495_03	BLUE RIVER	IMPAIRED BIOTIC COMMUNITIES
OHIO RIVER TRIBUTARIES	51401040905	HARRISON	INN0495_04	BLUE RIVER	PCBS (FISH TISSUE)
OHIO RIVER TRIBUTARIES	51401040905	HARRISON	INN0495_04	BLUE RIVER	IMPAIRED BIOTIC COMMUNITIES
OHIO RIVER TRIBUTARIES	51401040905	HARRISON	INN0495_04	BLUE RIVER	E. COLI
OHIO RIVER TRIBUTARIES	51401041101	CRAWFORD	INN04B1_01	CAMP FORK CREEK	E. COLI
OHIO RIVER TRIBUTARIES	51401041101	CRAWFORD	INN04B1_02	CAMP FORK CREEK	DISSOLVED OXYGEN
OHIO RIVER TRIBUTARIES	51401041101	CRAWFORD	INN04B1_02	CAMP FORK CREEK	E. COLI
OHIO RIVER TRIBUTARIES	51401041102	CRAWFORD	INN04B2_T1005	OTTER CREEK - UNNAMED TRIBUTARY	IMPAIRED BIOTIC COMMUNITIES
OHIO RIVER TRIBUTARIES	51401041105	CRAWFORD	INN04B5_01	LITTLE BLUE RIVER	E. COLI
OHIO RIVER TRIBUTARIES	51401041105	CRAWFORD	INN04B5_02	LITTLE BLUE RIVER	E. COLI
OHIO RIVER TRIBUTARIES	51401041105	CRAWFORD	INN04B5_03	LITTLE BLUE RIVER	E. COLI
OHIO RIVER TRIBUTARIES	51401041105	CRAWFORD	INN04B5_04	LITTLE BLUE RIVER	E. COLI
OHIO RIVER TRIBUTARIES	51401041105	CRAWFORD	INN04B5_05	LITTLE BLUE RIVER	E. COLI
OHIO RIVER TRIBUTARIES	51401041105	CRAWFORD	INN04B5_06	LITTLE BLUE RIVER	E. COLI
OHIO RIVER TRIBUTARIES	51401041107	CRAWFORD	INN04B7_02	LITTLE BLUE RIVER	PCBS (FISH TISSUE)
OHIO RIVER TRIBUTARIES	51401041107	CRAWFORD	INN04B7_03	LITTLE BLUE RIVER	PCBS (FISH TISSUE)
OHIO RIVER TRIBUTARIES	51401041201	PERRY	INN04C1_02	OIL CREEK	DISSOLVED OXYGEN
OHIO RIVER TRIBUTARIES	51401041202	PERRY	INN04C2_01	LITTLE OIL CREEK	PCBS (FISH TISSUE)
	51401041202	PERRY	INN04C2_01	LITTLE OIL CREEK	E. COLI
	51401041202	PERRY	INN04C2_01	LITTLE OIL CREEK	DISSOLVED OXYGEN
	51401041202	PERRY	INN04C2_02	LITTLE OIL CREEK	PCBS (FISH TISSUE)
	51401041202	PERRY	INN04C2_02	LITTLE OIL CREEK	E. COLI
	51401041202	PERRY	INN04C2 02	LITTLE OIL CREEK	DISSOLVED OXYGEN
	51401041202	PERRY	INN04C2_T1001	BOONE CREEK	E. COLI
	51401041203	PERRY	INN04C3_02	OIL CREEK	IMPAIRED BIOTIC COMMUNITIES
	5140104120040	WASHINGTON	INN04P1029_00	SALINDA, LAKE	ALGAE

BASIN	HYDROLOGIC UNIT CODE	COUNTY	ASSESSMENT UNIT ID	ASSESSMENT UNIT NAME	CAUSE OF IMPAIRMENT
OHIO RIVER TRIBUTARIES	5140104120040	WASHINGTON	INN04P1029_00	SALINDA, LAKE	TASTE AND ODOR
PATOKA RIVER	51202090101	ORANGE	INP0911_01	PATOKA RIVER	E. COLI
PATOKA RIVER	51202090102	ORANGE	INP0912_01	PATOKA RIVER	E. COLI
PATOKA RIVER	51202090102	ORANGE	INP0912_01	PATOKA RIVER	DISSOLVED OXYGEN
PATOKA RIVER	51202090102	ORANGE	INP0912_02	PATOKA RIVER	DISSOLVED OXYGEN
PATOKA RIVER	51202090102	ORANGE	INP0912_T1001	HOGS DEFEAT CREEK	DISSOLVED OXYGEN
PATOKA RIVER	51202090102	ORANGE	INP0912_T1002	UNDERWOOD HOLLOW	E. COLI
PATOKA RIVER	51202090102	ORANGE	INP0912_T1002	UNDERWOOD HOLLOW	DISSOLVED OXYGEN
PATOKA RIVER	51202090102	ORANGE	INP0912_T1003	DILLARD CREEK	DISSOLVED OXYGEN
PATOKA RIVER	51202090102	ORANGE	INP0912_T1004	PATOKA RIVER - UNNAMED TRIBUTARY	DISSOLVED OXYGEN
PATOKA RIVER	51202090102	ORANGE	INP0912_T1005	PATOKA RIVER - UNNAMED TRIBUTARY	DISSOLVED OXYGEN
PATOKA RIVER	51202090102	ORANGE	INP0912_T1006	YOUNGS CREEK	E. COLI
PATOKA RIVER	51202090102	ORANGE	INP0912_T1006	YOUNGS CREEK	DISSOLVED OXYGEN
PATOKA RIVER	51202090105	DUBOIS	INP0915_T1001	LICK FORK	E. COLI
PATOKA RIVER	51202090105	DUBOIS	INP0915_T1001	LICK FORK	NUTRIENTS
PATOKA RIVER	51202090105	CRAWFORD	INP0915_T1002	RICEVILLE CREEK	NUTRIENTS
PATOKA RIVER	51202090105	CRAWFORD	INP0915_T1002	RICEVILLE CREEK	E. COLI
PATOKA RIVER	51202090105	CRAWFORD	INP0915_T1003	RITTER CREEK	NUTRIENTS
PATOKA RIVER	51202090105	CRAWFORD	INP0915_T1003	RITTER CREEK	E. COLI
PATOKA RIVER	51202090201	DUBOIS	INP0921_01	HALL CREEK	IMPAIRED BIOTIC COMMUNITIES
PATOKA RIVER	51202090201	DUBOIS	INP0921_01	HALL CREEK	E. COLI
PATOKA RIVER	51202090201	DUBOIS	INP0921_02	HALL CREEK	E. COLI
PATOKA RIVER	51202090201	DUBOIS	INP0921_02	HALL CREEK	IMPAIRED BIOTIC COMMUNITIES
PATOKA RIVER	51202090201	DUBOIS	INP0921_T1003	HALL CREEK - UNNAMED TRIBUTARY	E. COLI
PATOKA RIVER	51202090201	DUBOIS	INP0921_T1003	HALL CREEK - UNNAMED TRIBUTARY	IMPAIRED BIOTIC COMMUNITIES
PATOKA RIVER	51202090201	DUBOIS	INP0921_T1004	GRASSY FORK	E. COLI
PATOKA RIVER	51202090201	DUBOIS	INP0921_T1004	GRASSY FORK	NUTRIENTS
PATOKA RIVER	51202090201	DUBOIS	INP0921_T1004	GRASSY FORK	DISSOLVED OXYGEN
PATOKA RIVER	51202090202	DUBOIS	INP0922_01	STRAIGHT RIVER	E. COLI
PATOKA RIVER	51202090202	DUBOIS	INP0922_T1001	FLAT CREEK	E. COLI
PATOKA RIVER	51202090202	DUBOIS	INP0922_T1004	JAHN CREEK	E. COLI
PATOKA RIVER	51202090301	DUBOIS	INP0931_01	HUNLEY CREEK	E. COLI
PATOKA RIVER	51202090301	DUBOIS	INP0931_01	HUNLEY CREEK	IMPAIRED BIOTIC COMMUNITIES
PATOKA RIVER	51202090301	DUBOIS	INP0931_01	HUNLEY CREEK	DISSOLVED OXYGEN
PATOKA RIVER	51202090301	DUBOIS	INP0931_01	HUNLEY CREEK	NUTRIENTS
PATOKA RIVER	51202090301	DUBOIS	INP0931_T1002	HOLEY RUN	IMPAIRED BIOTIC COMMUNITIES
PATOKA RIVER	51202090301	DUBOIS	INP0931_T1002	HOLEY RUN	E. COLI
PATOKA RIVER	51202090301	DUBOIS	INP0931_T1002	HOLEY RUN	NUTRIENTS
PATOKA RIVER	51202090301	DUBOIS	INP0931_T1003	GREEN CREEK	NUTRIENTS
PATOKA RIVER	51202090301	DUBOIS	INP0931_T1003	GREEN CREEK	E. COLI
PATOKA RIVER	51202090301	DUBOIS	INP0931_T1003	GREEN CREEK	IMPAIRED BIOTIC COMMUNITIES
PATOKA RIVER	51202090302	DUBOIS	INP0932_01	BRUNER CREEK	E. COLI
PATOKA RIVER	51202090302	DUBOIS	INP0932 01	BRUNER CREEK	DISSOLVED OXYGEN
PATOKA RIVER	51202090302	DUBOIS	INP0932_02	BRUNER CREEK	DISSOLVED OXYGEN
PATOKA RIVER	51202090302	DUBOIS	INP0932 02	BRUNER CREEK	E. COLI
PATOKA RIVER	51202090302	DUBOIS	INP0932_T1001	SHORT CREEK	E. COLI

BASIN HYE	DROLOGIC UNIT CODE	COUNTY	ASSESSMENT UNIT ID	ASSESSMENT UNIT NAME	CAUSE OF IMPAIRMENT
PATOKA RIVER 512	202090302	DUBOIS	INP0932_T1001	SHORT CREEK	IMPAIRED BIOTIC COMMUNITIES
PATOKA RIVER 512	202090303	DUBOIS	INP0933_01	HUNLEY CREEK	IMPAIRED BIOTIC COMMUNITIES
PATOKA RIVER 512	202090303	DUBOIS	INP0933_01	HUNLEY CREEK	DISSOLVED OXYGEN
PATOKA RIVER 512	202090303	DUBOIS	INP0933_02	HUNLEY CREEK	IMPAIRED BIOTIC COMMUNITIES
PATOKA RIVER 512	202090303	DUBOIS	INP0933_T1001	INDIAN CREEK	DISSOLVED OXYGEN
PATOKA RIVER 512	202090303	DUBOIS	INP0933_T1001	INDIAN CREEK	E. COLI
PATOKA RIVER 512	202090303	DUBOIS	INP0933_T1001	INDIAN CREEK	IMPAIRED BIOTIC COMMUNITIES
PATOKA RIVER 512	202090303	DUBOIS	INP0933_T1003	HUNLEY CREEK - UNNAMED TRIBUTARY	IMPAIRED BIOTIC COMMUNITIES
PATOKA RIVER 512	202090402	DUBOIS	INP0942_02	PATOKA RIVER	DISSOLVED OXYGEN
PATOKA RIVER 512	202090402	DUBOIS	INP0942_02	PATOKA RIVER	E. COLI
PATOKA RIVER 512	202090403	DUBOIS	INP0943_01	PATOKA RIVER	E. COLI
PATOKA RIVER 512	202090403	DUBOIS	INP0943_01	PATOKA RIVER	IMPAIRED BIOTIC COMMUNITIES
PATOKA RIVER 512	202090403	DUBOIS	INP0943_T1001	POLSON CREEK	E. COLI
PATOKA RIVER 512	202090403	DUBOIS	INP0943_T1002	BAUER CREEK	E. COLI
PATOKA RIVER 512	202090403	DUBOIS	INP0943_T1006	TEDER CREEK	E. COLI
PATOKA RIVER 512	202090404	DUBOIS	INP0944_01	PATOKA RIVER	E. COLI
PATOKA RIVER 512	202090404	DUBOIS	INP0944_01	PATOKA RIVER	PCBS (FISH TISSUE)
PATOKA RIVER 512	202090404	DUBOIS	INP0944_01	PATOKA RIVER	IMPAIRED BIOTIC COMMUNITIES
PATOKA RIVER 512	202090404	DUBOIS	INP0944_02	PATOKA RIVER	PCBS (FISH TISSUE)
PATOKA RIVER 512	202090404	DUBOIS	INP0944_02	PATOKA RIVER	IMPAIRED BIOTIC COMMUNITIES
PATOKA RIVER 512	202090404	DUBOIS	INP0944_02	PATOKA RIVER	E. COLI
PATOKA RIVER 512	202090404	DUBOIS	INP0944_T1004	BUFFALO STREAM	E. COLI
PATOKA RIVER 512	202090405	DUBOIS	INP0945_01	ELL CREEK	E. COLI
PATOKA RIVER 512	202090405	DUBOIS	INP0945_01	ELL CREEK	NUTRIENTS
PATOKA RIVER 512	202090404	DUBOIS	INP0945_01A	ELL CREEK - UNNAMED TRIBUTARY	E. COLI
PATOKA RIVER 512	202090404	DUBOIS	INP0945_01B	ELL CREEK - UNNAMED TRIBUTARY	E. COLI
PATOKA RIVER 512	202090405	DUBOIS	INP0945_T1001	HUNTINGBURG LAKE OUTLET	IMPAIRED BIOTIC COMMUNITIES
PATOKA RIVER 512	202090405	DUBOIS	INP0945_T1001	HUNTINGBURG LAKE OUTLET	DISSOLVED OXYGEN
PATOKA RIVER 512	202090405	DUBOIS	INP0945_T1003	ELL CREEK - UNNAMED TRIBUTARY	NUTRIENTS
PATOKA RIVER 512	202090406	DUBOIS	INP0946_01	PATOKA RIVER	E. COLI
PATOKA RIVER 512	202090406	DUBOIS	INP0946_01	PATOKA RIVER	PCBS (FISH TISSUE)
PATOKA RIVER 512	202090406	DUBOIS	INP0946_02	PATOKA RIVER	PCBS (FISH TISSUE)
PATOKA RIVER 512	202090406	DUBOIS	INP0946_02	PATOKA RIVER	E. COLI
PATOKA RIVER 512	202090406	DUBOIS	INP0946_02	PATOKA RIVER	IMPAIRED BIOTIC COMMUNITIES
PATOKA RIVER 512	202090406	DUBOIS	INP0946_03	PATOKA RIVER	IMPAIRED BIOTIC COMMUNITIES
PATOKA RIVER 512	202090406	DUBOIS	INP0946_03	PATOKA RIVER	PCBS (FISH TISSUE)
PATOKA RIVER 512	202090406	DUBOIS	INP0946_03	PATOKA RIVER	E. COLI
PATOKA RIVER 512	202090406	DUBOIS	INP0946_03	PATOKA RIVER	DISSOLVED OXYGEN
PATOKA RIVER 512	202090406	DUBOIS	INP0946_03	PATOKA RIVER	NUTRIENTS
			INP0946_T1001	DICK CREEK	NUTRIENTS
			_	DICK CREEK	E. COLI
			INP0946_T1002	CROOKED CREEK	E. COLI
			_	CROOKED CREEK	NUTRIENTS
			_	ALTAR CREEK	E. COLI
			_	FLAT CREEK	IMPAIRED BIOTIC COMMUNITIES
			INP0952_01	FLAT CREEK	E. COLI

BASIN	HYDROLOGIC UNIT CODE	COUNTY	ASSESSMENT UNIT ID	ASSESSMENT UNIT NAME	CAUSE OF IMPAIRMENT
PATOKA RIVER	51202090502	PIKE	INP0952_01	FLAT CREEK	IMPAIRED BIOTIC COMMUNITIES
PATOKA RIVER	51202090502	PIKE	INP0952_01	FLAT CREEK	DISSOLVED OXYGEN
PATOKA RIVER	51202090502	PIKE	INP0952_T1002	FLAT CREEK - UNNAMED TRIBUTARY	IMPAIRED BIOTIC COMMUNITIES
PATOKA RIVER	51202090502	PIKE	INP0952_T1002	FLAT CREEK - UNNAMED TRIBUTARY	E. COLI
PATOKA RIVER	51202090502	PIKE	INP0952_T1003	BONE CREEK	IMPAIRED BIOTIC COMMUNITIES
PATOKA RIVER	51202090502	PIKE	INP0952_T1003	BONE CREEK	E. COLI
PATOKA RIVER	51202090502	PIKE	INP0952_T1004	FLAT CREEK - UNNAMED TRIBUTARY	IMPAIRED BIOTIC COMMUNITIES
PATOKA RIVER	51202090502	PIKE	INP0952_T1004	FLAT CREEK - UNNAMED TRIBUTARY	E. COLI
PATOKA RIVER	51202090502	PIKE	INP0952_T1005	FLAT CREEK - UNNAMED TRIBUTARY	IMPAIRED BIOTIC COMMUNITIES
PATOKA RIVER	51202090503	DUBOIS	INP0953_01	FLAT CREEK	E. COLI
PATOKA RIVER	51202090503	DUBOIS	INP0953_T1004	FLAT CREEK - UNNAMED TRIBUTARY	NUTRIENTS
PATOKA RIVER	51202090503	DUBOIS	INP0953_T1004	FLAT CREEK - UNNAMED TRIBUTARY	E. COLI
PATOKA RIVER	51202090503	DUBOIS	INP0953_T1005	LITTLE FLAT CREEK	E. COLI
PATOKA RIVER	51202090503	DUBOIS	INP0953_T1006	LITTLE FLAT CREEK	E. COLI
PATOKA RIVER	51202090601	PIKE	INP0961_01	CUP CREEK	IMPAIRED BIOTIC COMMUNITIES
PATOKA RIVER	51202090601	PIKE	INP0961_01	CUP CREEK	E. COLI
PATOKA RIVER	51202090601	PIKE	INP0961_T1001	CUP CREEK - UNNAMED TRIBUTARY	IMPAIRED BIOTIC COMMUNITIES
PATOKA RIVER	51202090601	PIKE	INP0961_T1001	CUP CREEK - UNNAMED TRIBUTARY	E. COLI
PATOKA RIVER	51202090602	DUBOIS	INP0962_01	PATOKA RIVER	PCBS (FISH TISSUE)
PATOKA RIVER	51202090602	PIKE	INP0962_02	PATOKA RIVER	PCBS (FISH TISSUE)
PATOKA RIVER	51202090602	PIKE	INP0962_T1005	ROCK CREEK	E. COLI
PATOKA RIVER	51202090602	PIKE	INP0962_T1005	ROCK CREEK	IMPAIRED BIOTIC COMMUNITIES
PATOKA RIVER	51202090602	PIKE	INP0962_T1005	ROCK CREEK	DISSOLVED OXYGEN
PATOKA RIVER	51202090603	PIKE	INP0963_01	PATOKA RIVER	PCBS (FISH TISSUE)
PATOKA RIVER	51202090603	PIKE	INP0963_02	PATOKA RIVER	IMPAIRED BIOTIC COMMUNITIES
PATOKA RIVER	51202090603	PIKE	INP0963_02	PATOKA RIVER	PCBS (FISH TISSUE)
PATOKA RIVER	51202090603	PIKE	INP0963_02	PATOKA RIVER	TOTAL MERCURY (FISH TISSUE)
PATOKA RIVER	51202090603	PIKE	INP0963_03	PATOKA RIVER	PCBS (FISH TISSUE)
PATOKA RIVER	51202090603	PIKE	INP0963_03	PATOKA RIVER	IMPAIRED BIOTIC COMMUNITIES
PATOKA RIVER	51202090603	PIKE	INP0963_03	PATOKA RIVER	TOTAL MERCURY (FISH TISSUE)
PATOKA RIVER	51202090603	PIKE	INP0963_T1003	LICK CREEK	IMPAIRED BIOTIC COMMUNITIES
PATOKA RIVER	51202090603	PIKE	INP0963_T1004	BRUSTER BRANCH	IMPAIRED BIOTIC COMMUNITIES
PATOKA RIVER	51202090603	PIKE	INP0963_T1005	MILL CREEK	IMPAIRED BIOTIC COMMUNITIES
PATOKA RIVER	51202090604	PIKE	INP0964_01	PATOKA RIVER	PCBS (FISH TISSUE)
PATOKA RIVER	51202090604	PIKE	INP0964_02	PATOKA RIVER	IMPAIRED BIOTIC COMMUNITIES
PATOKA RIVER	51202090604	PIKE	INP0964 02	PATOKA RIVER	PCBS (FISH TISSUE)
PATOKA RIVER	51202090604	PIKE	INP0964_T1005	SUGAR CREEK	DISSOLVED OXYGEN
PATOKA RIVER	51202090605	PIKE	INP0965 01	PATOKA RIVER	PCBS (FISH TISSUE)
PATOKA RIVER	51202090701	PIKE	INP0971 01	PATOKA RIVER, SOUTH FORK	E. COLI
PATOKA RIVER	51202090701	PIKE	INP0971 01	PATOKA RIVER, SOUTH FORK	SULFATE
PATOKA RIVER	51202090701	PIKE	INP0971_01	PATOKA RIVER, SOUTH FORK	IMPAIRED BIOTIC COMMUNITIES
PATOKA RIVER	51202090701	PIKE	INP0971_T1001	PATOKA RIVER, SOUTH FORK - UNNAMED TRIBUTARY	IMPAIRED BIOTIC COMMUNITIES
PATOKA RIVER	51202090701	PIKE	INP0971_T1004	HOUCHIN DITCH	IMPAIRED BIOTIC COMMUNITIES
PATOKA RIVER	51202090702	PIKE	INP0972_01	PATOKA RIVER, SOUTH FORK	E. COLI
PATOKA RIVER	51202090702	PIKE	INP0972_01	PATOKA RIVER, SOUTH FORK	IMPAIRED BIOTIC COMMUNITIES
PATOKA RIVER	51202090702	PIKE	INP0972_T1001	ROUGH CREEK	IMPAIRED BIOTIC COMMUNITIES

BASIN HYI	DROLOGIC UNIT CODE	COUNTY	ASSESSMENT UNIT ID	ASSESSMENT UNIT NAME	CAUSE OF IMPAIRMENT
PATOKA RIVER 512	202090702	PIKE	INP0972_T1003	HONEY CREEK	IMPAIRED BIOTIC COMMUNITIES
PATOKA RIVER 512	202090702	PIKE	INP0972_T1003	HONEY CREEK	E. COLI
PATOKA RIVER 512	202090702	PIKE	INP0972_T1004	HONEY CREEK	IMPAIRED BIOTIC COMMUNITIES
PATOKA RIVER 512	202090703	PIKE	INP0973_01	PATOKA RIVER, SOUTH FORK	IMPAIRED BIOTIC COMMUNITIES
PATOKA RIVER 512	202090703	GIBSON	INP0973_01	PATOKA RIVER, SOUTH FORK	E. COLI
PATOKA RIVER 512	202090703	PIKE	INP0973_T1001	HAT CREEK	IMPAIRED BIOTIC COMMUNITIES
PATOKA RIVER 512	202090703	PIKE	INP0973_T1002	WHEELER CREEK	IMPAIRED BIOTIC COMMUNITIES
PATOKA RIVER 512	202090703	PIKE	INP0973_T1004	LICK CREEK	IMPAIRED BIOTIC COMMUNITIES
PATOKA RIVER 512	202090703	PIKE	INP0973_T1005	TURKEY CREEK	IMPAIRED BIOTIC COMMUNITIES
PATOKA RIVER 512	202090801	GIBSON	INP0981_01	KEG CREEK, EAST FORK	E. COLI
PATOKA RIVER 512	202090801	GIBSON	INP0981_01	KEG CREEK, EAST FORK	IMPAIRED BIOTIC COMMUNITIES
PATOKA RIVER 512	202090801	GIBSON	INP0981_01	KEG CREEK, EAST FORK	NUTRIENTS
PATOKA RIVER 512	202090802	PIKE	INP0982_01	PATOKA RIVER	PCBS (FISH TISSUE)
PATOKA RIVER 512	202090802	GIBSON	INP0982_T1001	HURRICANE CREEK	IMPAIRED BIOTIC COMMUNITIES
PATOKA RIVER 512	202090802	GIBSON	INP0982_T1001	HURRICANE CREEK	NUTRIENTS
PATOKA RIVER 512	202090802	PIKE	INP0982_T1004	BIG CREEK	NUTRIENTS
PATOKA RIVER 512	202090802	PIKE	INP0982_T1004	BIG CREEK	IMPAIRED BIOTIC COMMUNITIES
PATOKA RIVER 512	202090804	GIBSON	INP0984_01	PATOKA RIVER	PCBS (FISH TISSUE)
PATOKA RIVER 512	202090805	GIBSON	INP0985_01	PATOKA RIVER	PCBS (FISH TISSUE)
PATOKA RIVER 512	202090806	GIBSON	INP0986_03	PATOKA RIVER	PCBS (FISH TISSUE)
PATOKA RIVER 512	202090806	GIBSON	INP0986_03	PATOKA RIVER	IMPAIRED BIOTIC COMMUNITIES
PATOKA RIVER 512	202090807	GIBSON	INP0987_01	PATOKA RIVER	IMPAIRED BIOTIC COMMUNITIES
PATOKA RIVER 512	202090807	GIBSON	INP0987_01	PATOKA RIVER	PCBS (FISH TISSUE)
PATOKA RIVER 512	202090807	GIBSON	INP0987_02	PATOKA RIVER	PCBS (FISH TISSUE)
PATOKA RIVER 512	202090807	GIBSON	INP0987_02	PATOKA RIVER	IMPAIRED BIOTIC COMMUNITIES
OHIO RIVER TRIBUTARIES 509	902030302	DEARBORN	INV0332_01	WEST FORK TANNERS CREEK	E. COLI
OHIO RIVER TRIBUTARIES 509	902030302	DEARBORN	INV0332_02	WEST FORK TANNERS CREEK	E. COLI
OHIO RIVER TRIBUTARIES 509	902030302	DEARBORN	INV0332_03	WEST FORK TANNERS CREEK	E. COLI
OHIO RIVER TRIBUTARIES 509	902030302	DEARBORN	INV0332_04	WEST FORK TANNERS CREEK	E. COLI
OHIO RIVER TRIBUTARIES 509	902030302	DEARBORN	INV0332_04	WEST FORK TANNERS CREEK	DISSOLVED OXYGEN
OHIO RIVER TRIBUTARIES 509	902030303	DEARBORN	INV0333_T1009	BRUSHY FORK	DISSOLVED OXYGEN
OHIO RIVER TRIBUTARIES 509	902030304	DEARBORN	INV0334_02	TANNERS CREEK	DISSOLVED OXYGEN
OHIO RIVER TRIBUTARIES 509	902030304	DEARBORN	INV0334_02	TANNERS CREEK	PCBS (FISH TISSUE)
OHIO RIVER TRIBUTARIES 509	902030304	DEARBORN	INV0334_02	TANNERS CREEK	IMPAIRED BIOTIC COMMUNITIES
OHIO RIVER TRIBUTARIES 509	902030304	DEARBORN	INV0334_03	TANNERS CREEK	DISSOLVED OXYGEN
OHIO RIVER TRIBUTARIES 509	902030304	DEARBORN	INV0334_03	TANNERS CREEK	PCBS (FISH TISSUE)
OHIO RIVER TRIBUTARIES 509	902030304		INV0334_03	TANNERS CREEK	IMPAIRED BIOTIC COMMUNITIES
OHIO RIVER TRIBUTARIES 509	902030304		INV0334_04	TANNERS CREEK	PCBS (FISH TISSUE)
			INV0334 05	TANNERS CREEK	PCBS (FISH TISSUE)
			INV0334_T1005	TURKEY FORK (UPSTREAM LMH UTILITIES)	E. COLI
			_	SALT FORK	E. COLI
			INV0341 03	LITTLE HOGAN CREEK	E. COLI
			_	LITTLE HOGAN CREEK	E. COLI
			INV0341_04	LITTLE HOGAN CREEK	IMPAIRED BIOTIC COMMUNITIES
				BURTON BRANCH	E. COLI
			_	LITTLE HOGAN CREEK - UNNAMED TRIBUTARY	E. COLI

BASIN HY	/DROLOGIC UNIT CODE	COUNTY	ASSESSMENT UNIT ID	ASSESSMENT UNIT NAME	CAUSE OF IMPAIRMENT
OHIO RIVER TRIBUTARIES 509	902030402	DEARBORN	INV0342_01	SOUTH HOGAN CREEK	IMPAIRED BIOTIC COMMUNITIES
OHIO RIVER TRIBUTARIES 509	902030402	DEARBORN	INV0342_02	SOUTH HOGAN CREEK	E. COLI
OHIO RIVER TRIBUTARIES 509	902030402	DEARBORN	INV0342_02	SOUTH HOGAN CREEK	IMPAIRED BIOTIC COMMUNITIES
OHIO RIVER TRIBUTARIES 509	902030402	DEARBORN	INV0342_T1007	WHITAKER CREEK	E. COLI
OHIO RIVER TRIBUTARIES 509	902030402	DEARBORN	INV0342_T1007	WHITAKER CREEK	IMPAIRED BIOTIC COMMUNITIES
OHIO RIVER TRIBUTARIES 509	902030402	RIPLEY	INV0342_T1008	WHITAKER CREEK	IMPAIRED BIOTIC COMMUNITIES
OHIO RIVER TRIBUTARIES 509	902030402	RIPLEY	INV0342_T1008	WHITAKER CREEK	E. COLI
OHIO RIVER TRIBUTARIES 509	902030403	DEARBORN	INV0343_01	SOUTH HOGAN CREEK	E. COLI
OHIO RIVER TRIBUTARIES 509	902030403	DEARBORN	INV0343_01	SOUTH HOGAN CREEK	IMPAIRED BIOTIC COMMUNITIES
OHIO RIVER TRIBUTARIES 509	902030403	DEARBORN	INV0343_02	SOUTH HOGAN CREEK	PCBS (FISH TISSUE)
OHIO RIVER TRIBUTARIES 509	902030403	DEARBORN	INV0343_03	SOUTH HOGAN CREEK	PCBS (FISH TISSUE)
OHIO RIVER TRIBUTARIES 509	902030403	DEARBORN	INV0343_T1004	ALLEN BRANCH	IMPAIRED BIOTIC COMMUNITIES
OHIO RIVER TRIBUTARIES 509	902030403	DEARBORN	INV0343_T1004	ALLEN BRANCH	DISSOLVED OXYGEN
OHIO RIVER TRIBUTARIES 509	902030403	DEARBORN	INV0343_T1004	ALLEN BRANCH	E. COLI
OHIO RIVER TRIBUTARIES 509	902030403	DEARBORN	INV0343_T1006	ALLEN BRANCH	IMPAIRED BIOTIC COMMUNITIES
OHIO RIVER TRIBUTARIES 509	902030403	DEARBORN	INV0343_T1010	SOUTH HOGAN CREEK - UNNAMED TRIBUTARY	PCBS (FISH TISSUE)
OHIO RIVER TRIBUTARIES 509	902030403	DEARBORN	INV0343_T1011	SOUTH HOGAN CREEK - UNNAMED TRIBUTARY	PCBS (FISH TISSUE)
OHIO RIVER TRIBUTARIES 509	902030403	DEARBORN	INV0343_T1012	SOUTH HOGAN CREEK - UNNAMED TRIBUTARY	PCBS (FISH TISSUE)
OHIO RIVER TRIBUTARIES 509	902030403	DEARBORN	INV0343_T1013	SOUTH HOGAN CREEK - UNNAMED TRIBUTARY	PCBS (FISH TISSUE)
OHIO RIVER TRIBUTARIES 509	902030403	DEARBORN	INV0343_T1014	SOUTH HOGAN CREEK - UNNAMED TRIBUTARY	PCBS (FISH TISSUE)
OHIO RIVER TRIBUTARIES 509	902030403	DEARBORN	INV0343_T1015	SOUTH HOGAN CREEK - UNNAMED TRIBUTARY	PCBS (FISH TISSUE)
OHIO RIVER TRIBUTARIES 509	902030403	DEARBORN	INV0343_T1016	SOUTH HOGAN CREEK - UNNAMED TRIBUTARY	PCBS (FISH TISSUE)
OHIO RIVER TRIBUTARIES 509	902030403	DEARBORN	INV0343_T1017	SOUTH HOGAN CREEK - UNNAMED TRIBUTARY	PCBS (FISH TISSUE)
OHIO RIVER TRIBUTARIES 509	902030404	DEARBORN	INV0344_02	NORTH HOGAN CREEK	PCBS (FISH TISSUE)
OHIO RIVER TRIBUTARIES 509	902030404	DEARBORN	INV0344_03	HOGAN CREEK	PCBS (FISH TISSUE)
OHIO RIVER TRIBUTARIES 509	902030404	DEARBORN	INV0344_T1004	NORTH HOGAN CREEK - UNNAMED TRIBUTARY	PCBS (FISH TISSUE)
OHIO RIVER TRIBUTARIES 509	902030404	DEARBORN	INV0344_T1005	NORTH HOGAN CREEK - UNNAMED TRIBUTARY	PCBS (FISH TISSUE)
OHIO RIVER TRIBUTARIES 509	902030404	DEARBORN	INV0344_T1006	GOOSE RUN	E. COLI
OHIO RIVER TRIBUTARIES 509	902030404	DEARBORN	INV0344_T1006	GOOSE RUN	PCBS (FISH TISSUE)
OHIO RIVER TRIBUTARIES 509	902030404	DEARBORN	INV0344_T1006	GOOSE RUN	DISSOLVED OXYGEN
OHIO RIVER TRIBUTARIES 509	902030501	DECATUR	INV0351_T1003	TUB CREEK	DISSOLVED OXYGEN
OHIO RIVER TRIBUTARIES 509	902030501	DECATUR	INV0351_T1003	TUB CREEK	E. COLI
OHIO RIVER TRIBUTARIES 509	902030501	DECATUR	INV0351_T1003	TUB CREEK	IMPAIRED BIOTIC COMMUNITIES
OHIO RIVER TRIBUTARIES 509	902030506	RIPLEY	INV0356_01	LAUGHERY CREEK	IMPAIRED BIOTIC COMMUNITIES
OHIO RIVER TRIBUTARIES 509	902030506	RIPLEY	INV0356_02	LAUGHERY CREEK	E. COLI
OHIO RIVER TRIBUTARIES 509	902030602	OHIO	INV0362_T1005	BEAR BRANCH	E. COLI
OHIO RIVER TRIBUTARIES 509	902030602	OHIO	INV0362_T1005	BEAR BRANCH	IMPAIRED BIOTIC COMMUNITIES
OHIO RIVER TRIBUTARIES 509	902030603	DEARBORN	INV0363_02	HAYES BRANCH	IMPAIRED BIOTIC COMMUNITIES
OHIO RIVER TRIBUTARIES 509	902030603	DEARBORN	INV0363_02	HAYES BRANCH	E. COLI
OHIO RIVER TRIBUTARIES 509	902030604	DEARBORN	INV0364_02	LAUGHERY CREEK	TOTAL MERCURY (FISH TISSUE)
OHIO RIVER TRIBUTARIES 509	902030604	DEARBORN	INV0364_03	LAUGHERY CREEK	PCBS (FISH TISSUE)
OHIO RIVER TRIBUTARIES 509	902030604	DEARBORN	INV0364_03	LAUGHERY CREEK	TOTAL MERCURY (FISH TISSUE)
OHIO RIVER TRIBUTARIES 509	902030604	DEARBORN	INV0364_T1006	LAUGHERY CREEK - UNNAMED TRIBUTARY (BAUM HOLLOW)	TOTAL MERCURY (FISH TISSUE)
OHIO RIVER TRIBUTARIES 509	902030604	DEARBORN	INV0364_T1007	MUD LICK	PCBS (FISH TISSUE)
OHIO RIVER TRIBUTARIES 509	902030604	DEARBORN	INV0364_T1007	MUD LICK	TOTAL MERCURY (FISH TISSUE)
OHIO RIVER TRIBUTARIES 509	902030701	OHIO	INV0371_02	SOUTH FORK LAUGHERY CREEK	E. COLI

BASIN	HYDROLOGIC UNIT CODE	COUNTY	ASSESSMENT UNIT ID	ASSESSMENT UNIT NAME	CAUSE OF IMPAIRMENT
OHIO RIVER TRIBUTARIES	50902030701	OHIO	INV0371_T1005	LONG BRANCH	E. COLI
OHIO RIVER TRIBUTARIES	50902030701	OHIO	INV0371_T1006	MUD LICK CREEK	E. COLI
OHIO RIVER TRIBUTARIES	50902030702	DEARBORN	INV0372_01	LAUGHERY CREEK	PCBS (FISH TISSUE)
OHIO RIVER TRIBUTARIES	50902030702	ОНЮ	INV0372_01	LAUGHERY CREEK	TOTAL MERCURY (FISH TISSUE)
OHIO RIVER TRIBUTARIES	50902030702	DEARBORN	INV0372_02	LAUGHERY CREEK	PCBS (FISH TISSUE)
OHIO RIVER TRIBUTARIES	50902030702	DEARBORN	INV0372_02	LAUGHERY CREEK	TOTAL MERCURY (FISH TISSUE)
OHIO RIVER TRIBUTARIES	50902030702		INV0372_02	LAUGHERY CREEK	IMPAIRED BIOTIC COMMUNITIES
OHIO RIVER TRIBUTARIES	50902030702	DEARBORN	INV0372_03	LAUGHERY CREEK	PCBS (FISH TISSUE)
OHIO RIVER TRIBUTARIES	50902030702	DEARBORN	INV0372_03	LAUGHERY CREEK	TOTAL MERCURY (FISH TISSUE)
OHIO RIVER TRIBUTARIES	50902030702	DEARBORN	INV0372_03	LAUGHERY CREEK	IMPAIRED BIOTIC COMMUNITIES
OHIO RIVER TRIBUTARIES	50902030702	DEARBORN	INV0372_04	LAUGHERY CREEK	IMPAIRED BIOTIC COMMUNITIES
OHIO RIVER TRIBUTARIES	50902030702	DEARBORN	INV0372_04	LAUGHERY CREEK	PCBS (FISH TISSUE)
OHIO RIVER TRIBUTARIES	50902030702	DEARBORN	INV0372_04	LAUGHERY CREEK	TOTAL MERCURY (FISH TISSUE)
OHIO RIVER TRIBUTARIES	50902030902	SWITZERLAND	INV0392_02	INDIAN CREEK	IMPAIRED BIOTIC COMMUNITIES
OHIO RIVER TRIBUTARIES	50902031007	SWITZERLAND	INV03A7_T1003	LOG LICK CREEK - UNNAMED TRIBUTARY	E. COLI
WHITE RIVER, WEST FORK	51202010102	RANDOLPH	INW0112_01	WHITE RIVER	IMPAIRED BIOTIC COMMUNITIES
WHITE RIVER, WEST FORK	51202010102	RANDOLPH	INW0112_01	WHITE RIVER	PCBS (FISH TISSUE)
WHITE RIVER, WEST FORK	51202010103	RANDOLPH	INW0113_01	WHITE RIVER	PCBS (FISH TISSUE)
WHITE RIVER, WEST FORK	51202010105	RANDOLPH	INW0115_01	WHITE RIVER	PCBS (FISH TISSUE)
WHITE RIVER, WEST FORK	51202010109	RANDOLPH	INW0119_01	WHITE RIVER	PCBS (FISH TISSUE)
WHITE RIVER, WEST FORK	51202010110	DELAWARE	INW011A_01	WHITE RIVER	PCBS (FISH TISSUE)
WHITE RIVER, WEST FORK	51202010111	DELAWARE	INW011B_01	WHITE RIVER	PCBS (FISH TISSUE)
WHITE RIVER, WEST FORK	51202010111	DELAWARE	INW011B_01	WHITE RIVER	IMPAIRED BIOTIC COMMUNITIES
WHITE RIVER, WEST FORK	51202010201	HENRY	INW0121_01	BUCK CREEK	E. COLI
WHITE RIVER, WEST FORK	51202010202	HENRY	INW0122_01	BELL CREEK	E. COLI
WHITE RIVER, WEST FORK	51202010203	DELAWARE	INW0123_01	NO NAME CREEK	E. COLI
WHITE RIVER, WEST FORK	51202010203	DELAWARE	INW0123_02	BELL CREEK	E. COLI
WHITE RIVER, WEST FORK	51202010203	DELAWARE	INW0123_T1001	WILLIAMS CREEK	E. COLI
WHITE RIVER, WEST FORK	51202010204	DELAWARE	INW0124_01	BUCK CREEK	E. COLI
WHITE RIVER, WEST FORK	51202010204	DELAWARE	INW0124_01	BUCK CREEK	PCBS (FISH TISSUE)
WHITE RIVER, WEST FORK	51202010204	DELAWARE	INW0124_01	BUCK CREEK	IMPAIRED BIOTIC COMMUNITIES
WHITE RIVER, WEST FORK	51202010305	DELAWARE	INW0135_01	WHITE RIVER	PCBS (FISH TISSUE)
WHITE RIVER, WEST FORK	51202010305	DELAWARE	INW0135_01	WHITE RIVER	NUTRIENTS
WHITE RIVER, WEST FORK	51202010305	DELAWARE	INW0135_T1001	YORK PRAIRIE CREEK	E. COLI
WHITE RIVER, WEST FORK	51202010306	DELAWARE	INW0136_01	WHITE RIVER	PCBS (FISH TISSUE)
WHITE RIVER, WEST FORK	51202010306	DELAWARE	INW0136_T1001	SMALL BRANCH	E. COLI
WHITE RIVER, WEST FORK	51202010307	MADISON	INW0137_01	KILLBUCK CREEK	PCBS (FISH TISSUE)
WHITE RIVER, WEST FORK	51202010307	MADISON	INW0137_01	KILLBUCK CREEK	IMPAIRED BIOTIC COMMUNITIES
WHITE RIVER, WEST FORK	51202010307	MADISON	INW0137_02	KILLBUCK CREEK	PCBS (FISH TISSUE)
WHITE RIVER, WEST FORK	51202010308	MADISON	INW0138_01	WHITE RIVER	PCBS (FISH TISSUE)
WHITE RIVER, WEST FORK	51202010308	MADISON	INW0138_01	WHITE RIVER	NUTRIENTS
WHITE RIVER, WEST FORK	51202010310	MADISON	INW013A_01	WHITE RIVER	PCBS (FISH TISSUE)
WHITE RIVER, WEST FORK	51202010310	MADISON	INW013A_02	WHITE RIVER	NUTRIENTS
WHITE RIVER, WEST FORK	51202010310	MADISON	INW013A_02	WHITE RIVER	PCBS (FISH TISSUE)
WHITE RIVER, WEST FORK	51202010405	MADISON	INW0145_01	PIPE CREEK	IMPAIRED BIOTIC COMMUNITIES
WHITE RIVER, WEST FORK	51202010405	MADISON	INW0145_01	PIPE CREEK	PCBS (FISH TISSUE)

BASIN H	YDROLOGIC UNIT CODE	COUNTY	ASSESSMENT UNIT ID	ASSESSMENT UNIT NAME	CAUSE OF IMPAIRMENT
WHITE RIVER, WEST FORK 51	1202010407	MADISON	INW0147_01	PIPE CREEK	PCBS (FISH TISSUE)
WHITE RIVER, WEST FORK 51	1202010505	HAMILTON	INW0155_T1001	LAMBERSON DITCH	E. COLI
WHITE RIVER, WEST FORK 51	1202010505	HAMILTON	INW0155_T1001	LAMBERSON DITCH	IMPAIRED BIOTIC COMMUNITIES
WHITE RIVER, WEST FORK 51	1202010602	TIPTON	INW0162_01	CICERO CREEK	IMPAIRED BIOTIC COMMUNITIES
WHITE RIVER, WEST FORK 51	1202010602	TIPTON	INW0162_01	CICERO CREEK	NUTRIENTS
WHITE RIVER, WEST FORK 51	1202010701	HAMILTON	INW0171_01	WHITE RIVER	PCBS (FISH TISSUE)
WHITE RIVER, WEST FORK 51	1202010701	HAMILTON	INW0171_02	WHITE RIVER	PCBS (FISH TISSUE)
WHITE RIVER, WEST FORK 51	1202010704	HAMILTON	INW0174_01	STONY CREEK	PCBS (FISH TISSUE)
WHITE RIVER, WEST FORK 51	1202010705	HAMILTON	INW0175_01	WHITE RIVER	IMPAIRED BIOTIC COMMUNITIES
WHITE RIVER, WEST FORK 51	1202010705	HAMILTON	INW0175_01	WHITE RIVER	PCBS (FISH TISSUE)
WHITE RIVER, WEST FORK 51	1202010705	HAMILTON	INW0175_02	WHITE RIVER	PCBS (FISH TISSUE)
WHITE RIVER, WEST FORK 51	1202010705	HAMILTON	INW0175_T1002	INGERMAN DITCH	E. COLI
WHITE RIVER, WEST FORK 51	1202010705	HAMILTON	INW0175_T1003	MALLORY GRANGER DITCH	E. COLI
WHITE RIVER, WEST FORK 51	1202010801	HENRY	INW0181_01	FALL CREEK	E. COLI
WHITE RIVER, WEST FORK 51	1202010801	HENRY	INW0181_T1001	HONEY CREEK	E. COLI
WHITE RIVER, WEST FORK 51	1202010802	MADISON	INW0182_01	SLY FORK	E. COLI
WHITE RIVER, WEST FORK 51	1202010803	HENRY	INW0183_01	FALL CREEK	E. COLI
WHITE RIVER, WEST FORK 51	1202010803	HENRY	INW0183_T1001	SUGAR CREEK	E. COLI
WHITE RIVER, WEST FORK 51	1202010803	HENRY	INW0183_T1002	DEER CREEK	E. COLI
WHITE RIVER, WEST FORK 51	1202010803	HENRY	INW0183_T1004	MUD CREEK	E. COLI
WHITE RIVER, WEST FORK 51	1202010803	HENRY	INW0183_T1005	LITTLE CREEK	E. COLI
WHITE RIVER, WEST FORK 51	1202010804	MADISON	INW0184_01	FALL CREEK	E. COLI
WHITE RIVER, WEST FORK 51	1202010804	MADISON	INW0184_T1002	PRAIRIE CREEK	E. COLI
WHITE RIVER, WEST FORK 51	1202010805	MADISON	INW0185_01	LICK CREEK	E. COLI
WHITE RIVER, WEST FORK 51	1202010805	MADISON	INW0185_T1001	CHADWICK DITCH	E. COLI
WHITE RIVER, WEST FORK 51	1202010805	MADISON	INW0185_T1002	FORT DITCH	E. COLI
WHITE RIVER, WEST FORK 51	1202010806	MADISON	INW0186_01	FOSTER BRANCH	E. COLI
WHITE RIVER, WEST FORK 51	1202010807	MADISON	INW0187_01	LICK CREEK	E. COLI
WHITE RIVER, WEST FORK 51	1202010808	MADISON	INW0188_01	FALL CREEK	E. COLI
WHITE RIVER, WEST FORK 51	1202010808	MADISON	INW0188_02	FALL CREEK	E. COLI
WHITE RIVER, WEST FORK 51	1202010809	HAMILTON	INW0189_01	FALL CREEK	PCBS (FISH TISSUE)
WHITE RIVER, WEST FORK 51	1202010902	MARION	INW0192_02	INDIAN CREEK	E. COLI
WHITE RIVER, WEST FORK 51	1202010902	MARION	INW0192_03	INDIAN CREEK	E. COLI
WHITE RIVER, WEST FORK 51	1202010902	MARION	INW0192_T1004	INDIAN BRANCH	E. COLI
WHITE RIVER, WEST FORK 51	1202010904	MARION	INW0194_01	FALL CREEK	PCBS (FISH TISSUE)
WHITE RIVER, WEST FORK 51	1202010904	MARION	INW0194_02	FALL CREEK	PCBS (FISH TISSUE)
WHITE RIVER, WEST FORK 51	1202010904	MARION	INW0194_03	FALL CREEK	PCBS (FISH TISSUE)
WHITE RIVER, WEST FORK 51	1202011001	HAMILTON	INW01A1_01	COOL CREEK	E. COLI
WHITE RIVER, WEST FORK 51	1202011001	HAMILTON	INW01A1_02	COOL CREEK	E. COLI
WHITE RIVER, WEST FORK 51	1202011001	HAMILTON	INW01A1_T1001	GRASSY BRANCH	E. COLI
WHITE RIVER, WEST FORK 51	1202011001	HAMILTON	INW01A1_T1003	COOL CREEK - UNNAMED TRIBUTARY	E. COLI
WHITE RIVER, WEST FORK 51	1202011002	HAMILTON	INW01A2_01	WHITE RIVER	PCBS (FISH TISSUE)
WHITE RIVER, WEST FORK 51	1202011003	HAMILTON	INW01A3_01	WHITE RIVER	PCBS (FISH TISSUE)
WHITE RIVER, WEST FORK 51	1202011003	HAMILTON	INW01A3_T1004	CARMEL CREEK	E. COLI
WHITE RIVER, WEST FORK 51	1202011003	HAMILTON	INW01A3_T1004	CARMEL CREEK	IMPAIRED BIOTIC COMMUNITIES
WHITE RIVER, WEST FORK 51	1202011006	MARION	INW01A6_01	WHITE RIVER	PCBS (FISH TISSUE)

BASIN	HYDROLOGIC UNIT CODE	COUNTY	ASSESSMENT UNIT ID	ASSESSMENT UNIT NAME	CAUSE OF IMPAIRMENT
WHITE RIVER, WEST FORK	51202011006	MARION	INW01A6_01	WHITE RIVER	NUTRIENTS
WHITE RIVER, WEST FORK	51202011006	MARION	INW01A6_02	WHITE RIVER	PCBS (FISH TISSUE)
WHITE RIVER, WEST FORK	51202011006	MARION	INW01A6_T1002	BROADRIPPLE TRIBUTARY	E. COLI
WHITE RIVER, WEST FORK	51202011006	MARION	INW01A6_T1002	BROADRIPPLE TRIBUTARY	NUTRIENTS
WHITE RIVER, WEST FORK	51202011101	BOONE	INW01B1_01	EAGLE CREEK	E. COLI
WHITE RIVER, WEST FORK	51202011102	BOONE	INW01B2_01	MOUNTS RUN	E. COLI
WHITE RIVER, WEST FORK	51202011103	BOONE	INW01B3_01	EAGLE CREEK	E. COLI
WHITE RIVER, WEST FORK	51202011103	BOONE	INW01B3_01	EAGLE CREEK	IMPAIRED BIOTIC COMMUNITIES
WHITE RIVER, WEST FORK	51202011103	BOONE	INW01B3_T1001	KREAGER DITCH	E. COLI
WHITE RIVER, WEST FORK	51202011103	BOONE	INW01B3_T1002	FINLEY CREEK	E. COLI
WHITE RIVER, WEST FORK	51202011104	HAMILTON	INW01B4_01	LITTLE EAGLE CREEK	E. COLI
WHITE RIVER, WEST FORK	51202011104	BOONE	INW01B4_02	LITTLE EAGLE CREEK	E. COLI
WHITE RIVER, WEST FORK	51202011104	HAMILTON	INW01B4_T1001	WOODRUFF BRANCH	E. COLI
WHITE RIVER, WEST FORK	51202011105	BOONE	INW01B5_01	EAGLE CREEK	E. COLI
WHITE RIVER, WEST FORK	51202011105	BOONE	INW01B5_T1001	LENOX DITCH	E. COLI
WHITE RIVER, WEST FORK	51202011105	BOONE	INW01B5_T1002	HOLLIDAY CREEK	E. COLI
WHITE RIVER, WEST FORK	51202011105	BOONE	INW01B5_T1003	JACKSON RUN	E. COLI
WHITE RIVER, WEST FORK	51202011106	BOONE	INW01B6_01	FISHBACK CREEK	E. COLI
WHITE RIVER, WEST FORK	51202011106	MARION	INW01B6_02	FISHBACK CREEK	E. COLI
WHITE RIVER, WEST FORK	51202011107	BOONE	INW01B7_01	EAGLE CREEK	E. COLI
WHITE RIVER, WEST FORK	51202011107	MARION	INW01B7_02	EAGLE CREEK	E. COLI
WHITE RIVER, WEST FORK	51202011107	BOONE	INW01B7_T1002	IRISHMAN RUN	E. COLI
WHITE RIVER, WEST FORK	51202011108	HENDRICKS	INW01B8_T1009	SCHOOL BRANCH	E. COLI
WHITE RIVER, WEST FORK	51202011109	MARION	INW01B9_01	LITTLE EAGLE CREEK	E. COLI
WHITE RIVER, WEST FORK	51202011109	MARION	INW01B9_02	LITTLE EAGLE CREEK	E. COLI
WHITE RIVER, WEST FORK	51202011109	MARION	INW01B9_02	LITTLE EAGLE CREEK	IMPAIRED BIOTIC COMMUNITIES
WHITE RIVER, WEST FORK	51202011109	MARION	INW01B9_T1001	GUION CREEK	E. COLI
WHITE RIVER, WEST FORK	51202011109	MARION	INW01B9_T1001	GUION CREEK	IMPAIRED BIOTIC COMMUNITIES
WHITE RIVER, WEST FORK	51202011110	MARION	INW01BA_01	EAGLE CREEK	E. COLI
WHITE RIVER, WEST FORK	51202011110	MARION	INW01BA_01	EAGLE CREEK	PCBS (FISH TISSUE)
WHITE RIVER, WEST FORK	51202011110	MARION	INW01BA_02	EAGLE CREEK	NUTRIENTS
WHITE RIVER, WEST FORK	51202011110	MARION	INW01BA_02	EAGLE CREEK	PCBS (FISH TISSUE)
WHITE RIVER, WEST FORK	51202011110	MARION	INW01BA_02	EAGLE CREEK	E. COLI
WHITE RIVER, WEST FORK	51202011201	MARION	INW01C1_01	WHITE RIVER	PCBS (FISH TISSUE)
WHITE RIVER, WEST FORK	51202011201	MARION	INW01C1_T1001	POGUES RUN	E. COLI
WHITE RIVER, WEST FORK	51202011201	MARION	INW01C1_T1001	POGUES RUN	IMPAIRED BIOTIC COMMUNITIES
WHITE RIVER, WEST FORK	51202011202	MARION	INW01C2_01	PLEASANT RUN	IMPAIRED BIOTIC COMMUNITIES
WHITE RIVER, WEST FORK	51202011202	MARION	INW01C2_02	PLEASANT RUN	IMPAIRED BIOTIC COMMUNITIES
WHITE RIVER, WEST FORK	51202011202	MARION	INW01C2_T1001	BEAN CREEK	IMPAIRED BIOTIC COMMUNITIES
WHITE RIVER, WEST FORK	51202011202	MARION	INW01C2_T1001	BEAN CREEK	E. COLI
WHITE RIVER, WEST FORK	51202011205	MARION	INW01C4_T1005	DOLLAR HIDE CREEK	E. COLI
WHITE RIVER, WEST FORK	51202011205	MARION	INW01C4_T1005	DOLLAR HIDE CREEK	IMPAIRED BIOTIC COMMUNITIES
WHITE RIVER, WEST FORK	51202011205	MARION	INW01C5_01	WHITE RIVER	PCBS (FISH TISSUE)
WHITE RIVER, WEST FORK	51202011205	MARION	INW01C5_02	WHITE RIVER	IMPAIRED BIOTIC COMMUNITIES
WHITE RIVER, WEST FORK	51202011205	MARION	INW01C5_02	WHITE RIVER	PCBS (FISH TISSUE)
WHITE RIVER, WEST FORK	51202011205	MARION	INW01C5_03	WHITE RIVER	PCBS (FISH TISSUE)

BASIN H	IYDROLOGIC UNIT CODE	COUNTY	ASSESSMENT UNIT ID	ASSESSMENT UNIT NAME	CAUSE OF IMPAIRMENT
WHITE RIVER, WEST FORK 5	1202011205	MARION	INW01C5_T1001	HIGHLAND CREEK	PCBS (FISH TISSUE)
WHITE RIVER, WEST FORK 5	1202011205	MARION	INW01C5_T1003	STATE DITCH	IMPAIRED BIOTIC COMMUNITIES
WHITE RIVER, WEST FORK 5	1202011205	MARION	INW01C5_T1003	STATE DITCH	E. COLI
WHITE RIVER, WEST FORK 5	1202011206	MARION	INW01C6_01	PLEASANT RUN CREEK	E. COLI
WHITE RIVER, WEST FORK 5	1202011206	MARION	INW01C6_01	PLEASANT RUN CREEK	IMPAIRED BIOTIC COMMUNITIES
WHITE RIVER, WEST FORK 5	1202011206	JOHNSON	INW01C6_02	PLEASANT RUN CREEK	IMPAIRED BIOTIC COMMUNITIES
WHITE RIVER, WEST FORK 5	1202011206	JOHNSON	INW01C6_T1001	PLEASANT CREEK	IMPAIRED BIOTIC COMMUNITIES
WHITE RIVER, WEST FORK 5	1202011206	JOHNSON	INW01C6_T1001	PLEASANT CREEK	E. COLI
WHITE RIVER, WEST FORK 5	1202011206	MARION	INW01C6_T1002	BUFFALO CREEK	IMPAIRED BIOTIC COMMUNITIES
WHITE RIVER, WEST FORK 5	1202011206	MARION	INW01C6_T1002	BUFFALO CREEK	E. COLI
WHITE RIVER, WEST FORK 5	1202011301	HENDRICKS	INW01D1_01	WHITELICK CREEK, WEST FORK	E. COLI
WHITE RIVER, WEST FORK 5	1202011302	HENDRICKS	INW01D2_01	WHITE LICK CREEK	E. COLI
WHITE RIVER, WEST FORK 5	1202011302	HENDRICKS	INW01D2_02	WHITE LICK CREEK	E. COLI
WHITE RIVER, WEST FORK 5	1202011302	HENDRICKS	INW01D2_T1001	ETTER DITCH	E. COLI
WHITE RIVER, WEST FORK 5	1202011302	HENDRICKS	INW01D2_T1002	WILEY THOMPSON DITCH	E. COLI
WHITE RIVER, WEST FORK 5	1202011302	HENDRICKS	INW01D2_T1003	BEAMAN DITCH	E. COLI
WHITE RIVER, WEST FORK 5	1202011303	HENDRICKS	INW01D3_01	WHITE LICK CREEK	E. COLI
WHITE RIVER, WEST FORK 5	1202011303	HENDRICKS	INW01D3_02	WHITE LICK CREEK	E. COLI
WHITE RIVER, WEST FORK 5	1202011304	HENDRICKS	INW01D4_01	WHITE LICK CREEK, WEST FORK	E. COLI
WHITE RIVER, WEST FORK 5	1202011304	HENDRICKS	INW01D4_02	WHITE LICK CREEK, WEST FORK	E. COLI
WHITE RIVER, WEST FORK 5	1202011304	HENDRICKS	INW01D4_T1001	WHITE LICK CREEK, WEST FORK - UNNAMED TRIBUTARY	E. COLI
WHITE RIVER, WEST FORK 5	1202011305	HENDRICKS	INW01D5_01	WHITE LICK CREEK	DISSOLVED OXYGEN
WHITE RIVER, WEST FORK 5	1202011305	HENDRICKS	INW01D5_01	WHITE LICK CREEK	NUTRIENTS
WHITE RIVER, WEST FORK 5	1202011305	HENDRICKS	INW01D5_02	WHITE LICK CREEK	E. COLI
WHITE RIVER, WEST FORK 5	1202011305	HENDRICKS	INW01D5_T1001	COSNER BRANCH	E. COLI
WHITE RIVER, WEST FORK 5	1202011306	HENDRICKS	INW01D6_01	WHITE LICK CREEK	E. COLI
WHITE RIVER, WEST FORK 5	1202011306	HENDRICKS	INW01D6_02	WHITE LICK CREEK	E. COLI
WHITE RIVER, WEST FORK 5	1202011306	HENDRICKS	INW01D6_T1001	CLARKS CREEK	E. COLI
WHITE RIVER, WEST FORK 5	1202011307	HENDRICKS	INW01D7_01	MCCRAKEN CREEK	E. COLI
WHITE RIVER, WEST FORK 5	1202011307	MORGAN	INW01D7_02	MCCRAKEN CREEK	E. COLI
WHITE RIVER, WEST FORK 5	1202011307	HENDRICKS	INW01D7_T1001	MCCRAKEN CREEK - UNNAMED TRIBUTARY	E. COLI
WHITE RIVER, WEST FORK 5	120201130070	MARION	INW01D7_T1120	MARS DITCH	E. COLI
WHITE RIVER, WEST FORK 5	120201130070	MARION	INW01D7_T1120	MARS DITCH	IMPAIRED BIOTIC COMMUNITIES
WHITE RIVER, WEST FORK 5	1202011308	HENDRICKS	INW01D8_01	WHITE LICK CREEK, EAST FORK	IMPAIRED BIOTIC COMMUNITIES
WHITE RIVER, WEST FORK 5	1202011308	HENDRICKS	INW01D8_01	WHITE LICK CREEK, EAST FORK	E. COLI
WHITE RIVER, WEST FORK 5	1202011308	MARION	INW01D8_02	WHITE LICK CREEK, EAST FORK	IMPAIRED BIOTIC COMMUNITIES
WHITE RIVER, WEST FORK 5	1202011308	MARION	INW01D8_02	WHITE LICK CREEK, EAST FORK	E. COLI
WHITE RIVER, WEST FORK 5	1202011308	MARION	INW01D8_02A	WHITE LICK CREEK, EAST FORK - UNNAMED TRIBUTARY	E. COLI
WHITE RIVER, WEST FORK 5	1202011308	HENDRICKS	INW01D8_T1001	COX DITCH	E. COLI
WHITE RIVER, WEST FORK 5	1202011308	HENDRICKS	INW01D8_T1002	AVON CREEK	E. COLI
WHITE RIVER, WEST FORK 5	1202011308	HENDRICKS	INW01D8_T1003	SALEM CREEK	E. COLI
WHITE RIVER, WEST FORK 5	1202011309	HENDRICKS	INW01D9_01	WHITE LICK CREEK, EAST FORK	E. COLI
WHITE RIVER, WEST FORK 5	1202011309	MARION	INW01D9_01	WHITE LICK CREEK, EAST FORK	IMPAIRED BIOTIC COMMUNITIES
WHITE RIVER, WEST FORK 5	1202011309	HENDRICKS	INW01D9_02	WHITE LICK CREEK, EAST FORK	E. COLI
WHITE RIVER, WEST FORK 5	1202011309	MORGAN	INW01D9_T1002	SILON CREEK	E. COLI
WHITE RIVER, WEST FORK 5	1202011310	MORGAN	INW01DA_01	WHITE LICK CREEK	E. COLI

BASIN	HYDROLOGIC UNIT CODE	COUNTY	ASSESSMENT UNIT ID	ASSESSMENT UNIT NAME	CAUSE OF IMPAIRMENT
WHITE RIVER, WEST FORK	51202011310	MORGAN	INW01DA_02	WHITE LICK CREEK	E. COLI
WHITE RIVER, WEST FORK	51202011310	MORGAN	INW01DA_03	WHITE LICK CREEK	PCBS (FISH TISSUE)
WHITE RIVER, WEST FORK	51202011310	MORGAN	INW01DA_03	WHITE LICK CREEK	E. COLI
WHITE RIVER, WEST FORK	51202011310	MORGAN	INW01DA_03	WHITE LICK CREEK	NUTRIENTS
WHITE RIVER, WEST FORK	51202011310	MORGAN	INW01DA_T1005	MONICAL BRANCH	E. COLI
WHITE RIVER, WEST FORK	51202011310	MORGAN	INW01DA_T1005	MONICAL BRANCH	PCBS (FISH TISSUE)
WHITE RIVER, WEST FORK	51202011402	JOHNSON	INW01E2_01	WHITE RIVER	FREE CYANIDE
WHITE RIVER, WEST FORK	51202011402	JOHNSON	INW01E2_01	WHITE RIVER	PCBS (FISH TISSUE)
WHITE RIVER, WEST FORK	51202011402	MORGAN	INW01E2_02	WHITE RIVER	PCBS (FISH TISSUE)
WHITE RIVER, WEST FORK	51202011402	MORGAN	INW01E2_02	WHITE RIVER	NUTRIENTS
WHITE RIVER, WEST FORK	51202011402	MORGAN	INW01E2_02	WHITE RIVER	FREE CYANIDE
WHITE RIVER, WEST FORK	51202011403	JOHNSON	INW01E3_01	CROOKED CREEK	E. COLI
WHITE RIVER, WEST FORK	51202011403	MORGAN	INW01E3_02	CROOKED CREEK	E. COLI
WHITE RIVER, WEST FORK	51202011404	MORGAN	INW01E4_02	STOTTS PRONG, SOUTH FORK	E. COLI
WHITE RIVER, WEST FORK	51202011405	MORGAN	INW01E5_01	STOTTS CREEK	E. COLI
WHITE RIVER, WEST FORK	51202011405	MORGAN	INW01E5_T1004	STOTTS CREEK, NORTH PRONG	E. COLI
WHITE RIVER, WEST FORK	51202011407	MORGAN	INW01E7_02	WHITE RIVER	PCBS (FISH TISSUE)
WHITE RIVER, WEST FORK	51202011407	MORGAN	INW01E7_03	WHITE RIVER	PCBS (FISH TISSUE)
WHITE RIVER, WEST FORK	51202011503	MORGAN	INW01F3_01	WHITE RIVER	TOTAL MERCURY (WATER)
WHITE RIVER, WEST FORK	51202011503	MORGAN	INW01F3_01	WHITE RIVER	PCBS (FISH TISSUE)
WHITE RIVER, WEST FORK	51202011503	MORGAN	INW01F3_02	WHITE RIVER	NUTRIENTS
WHITE RIVER, WEST FORK	51202011503	MORGAN	INW01F3_02	WHITE RIVER	PCBS (FISH TISSUE)
WHITE RIVER, WEST FORK	51202011503	MORGAN	INW01F3_03	WHITE RIVER	PCBS (FISH TISSUE)
WHITE RIVER, WEST FORK	51202011702	MORGAN	INW01H2_01	WHITE RIVER	PCBS (FISH TISSUE)
WHITE RIVER, WEST FORK	51202011703	MORGAN	INW01H3_01	WHITE RIVER	PCBS (FISH TISSUE)
WHITE RIVER, WEST FORK	51202011704	MONROE	INW01H4_01	WHITE RIVER	PCBS (FISH TISSUE)
WHITE RIVER, WEST FORK	5120201080110	HAMILTON	INW01P1036_00	MORSE RESERVOIR	PCBS (FISH TISSUE)
WHITE RIVER, WEST FORK	5120201080110	HAMILTON	INW01P1036_00	MORSE RESERVOIR	ALGAE
WHITE RIVER, WEST FORK	5120201080110	HAMILTON	INW01P1036_00	MORSE RESERVOIR	TASTE AND ODOR
WHITE RIVER, WEST FORK	5120201100150	HAMILTON	INW01P1048_00	GEIST RESERVOIR	PCBS (FISH TISSUE)
WHITE RIVER, WEST FORK	5120201100150	HAMILTON	INW01P1048_00	GEIST RESERVOIR	TASTE AND ODOR
WHITE RIVER, WEST FORK	5120201100150	HAMILTON	INW01P1048_00	GEIST RESERVOIR	ALGAE
WHITE RIVER, WEST FORK	5120201120100	MARION	INW01P1069_00	EAGLE CREEK RESERVOIR	ALGAE
WHITE RIVER, WEST FORK	5120201120100	MARION	INW01P1069_00	EAGLE CREEK RESERVOIR	PCBS (FISH TISSUE)
WHITE RIVER, WEST FORK	5120201120100	MARION	INW01P1069_00	EAGLE CREEK RESERVOIR	TASTE AND ODOR
WHITE RIVER, WEST FORK	51202020101	BROWN	INW0211_T1002	BEANBLOSSOM CREEK	E. COLI
WHITE RIVER, WEST FORK	51202020101	BROWN	INW0211_T1004	HOPPERS BRANCH	E. COLI
WHITE RIVER, WEST FORK	51202020106	MONROE	INW0216_01	BEANBLOSSOM CREEK	PCBS (FISH TISSUE)
WHITE RIVER, WEST FORK	51202020107	MONROE	INW0217_01	BEANBLOSSOM CREEK	DISSOLVED OXYGEN
WHITE RIVER, WEST FORK	51202020107	MONROE	INW0217_01	BEANBLOSSOM CREEK	PCBS (FISH TISSUE)
WHITE RIVER, WEST FORK	51202020107	MONROE	INW0217_01	BEANBLOSSOM CREEK	IMPAIRED BIOTIC COMMUNITIES
WHITE RIVER, WEST FORK	5120202010070	MONROE	INW0217_T1015	SOUTH FORK GRIFFY CREEK	IMPAIRED BIOTIC COMMUNITIES
WHITE RIVER, WEST FORK	51202020108	MONROE	INW0218_01	BEANBLOSSOM CREEK	PCBS (FISH TISSUE)
WHITE RIVER, WEST FORK	51202020202	OWEN	INW0222_01	WHITE RIVER	NUTRIENTS
WHITE RIVER, WEST FORK	51202020202	OWEN	INW0222_01	WHITE RIVER	PCBS (FISH TISSUE)
WHITE RIVER, WEST FORK	51202020202	OWEN	INW0222_01	WHITE RIVER	TOTAL MERCURY (FISH TISSUE)

BASIN	HYDROLOGIC UNIT CODE	COUNTY	ASSESSMENT UNIT ID	ASSESSMENT UNIT NAME	CAUSE OF IMPAIRMENT
WHITE RIVER, WEST FORK	51202020202	OWEN	INW0222_01	WHITE RIVER	IMPAIRED BIOTIC COMMUNITIES
WHITE RIVER, WEST FORK	5120202020030	OWEN	INW0223_M1010	WHITE RIVER	PCBS (FISH TISSUE)
WHITE RIVER, WEST FORK	5120202020030	OWEN	INW0223_M1010	WHITE RIVER	TOTAL MERCURY (FISH TISSUE)
WHITE RIVER, WEST FORK	51202020203	OWEN	INW0223_T1003	MCCORMICKS CREEK	IMPAIRED BIOTIC COMMUNITIES
WHITE RIVER, WEST FORK	51202020203	OWEN	INW0223_T1003	MCCORMICKS CREEK	DISSOLVED OXYGEN
WHITE RIVER, WEST FORK	51202020205	OWEN	INW0225_01	WHITE RIVER	NUTRIENTS
WHITE RIVER, WEST FORK	51202020205	OWEN	INW0225_01	WHITE RIVER	PCBS (FISH TISSUE)
WHITE RIVER, WEST FORK	51202020205	OWEN	INW0225_01	WHITE RIVER	TOTAL MERCURY (FISH TISSUE)
WHITE RIVER, WEST FORK	51202020209	OWEN	INW0229_02	FISH CREEK	IMPAIRED BIOTIC COMMUNITIES
WHITE RIVER, WEST FORK	51202020210	OWEN	INW022A_01	WHITE RIVER	PCBS (FISH TISSUE)
WHITE RIVER, WEST FORK	51202020210	OWEN	INW022A_01	WHITE RIVER	TOTAL MERCURY (FISH TISSUE)
WHITE RIVER, WEST FORK	5120202020100	OWEN	INW022A_T1060	UNNAMED BRANCH EAST FORK FISH CREEK	IMPAIRED BIOTIC COMMUNITIES
WHITE RIVER, WEST FORK	51202020211	GREENE	INW022B_01	WHITE RIVER	PCBS (FISH TISSUE)
WHITE RIVER, WEST FORK	5120202020150	GREENE	INW022F_M1061	WHITE RIVER	PCBS (FISH TISSUE)
WHITE RIVER, WEST FORK	51202020301	MONROE	INW0231_01	RICHLAND CREEK	DISSOLVED OXYGEN
WHITE RIVER, WEST FORK	51202020301	MONROE	INW0231_01	RICHLAND CREEK	NUTRIENTS
WHITE RIVER, WEST FORK	51202020301	MONROE	INW0231_01	RICHLAND CREEK	PCBS (FISH TISSUE)
WHITE RIVER, WEST FORK	51202020301	GREENE	INW0231_02	RICHLAND CREEK	PCBS (FISH TISSUE)
WHITE RIVER, WEST FORK	51202020301	MONROE	INW0231_T1001	RICHLAND CREEK - UNNAMED TRIBUTARY	E. COLI
WHITE RIVER, WEST FORK	51202020301	MONROE	INW0231_T1001	RICHLAND CREEK - UNNAMED TRIBUTARY	IMPAIRED BIOTIC COMMUNITIES
WHITE RIVER, WEST FORK	51202020301	MONROE	INW0231_T1002	LITTLE RICHLAND CREEK	DISSOLVED OXYGEN
WHITE RIVER, WEST FORK	51202020302	GREENE	INW0232_T1001	RICHLAND CREEK - UNNAMED TRIBUTARY	E. COLI
WHITE RIVER, WEST FORK	51202020302	GREENE	INW0232_T1002	BLAKEMAN HOLLOW	DISSOLVED OXYGEN
WHITE RIVER, WEST FORK	51202020302	GREENE	INW0232_T1002	BLAKEMAN HOLLOW	E. COLI
WHITE RIVER, WEST FORK	51202020303	GREENE	INW0233_01	BRIDGE CREEK	E. COLI
WHITE RIVER, WEST FORK	51202020303	GREENE	INW0233_01	BRIDGE CREEK	IMPAIRED BIOTIC COMMUNITIES
WHITE RIVER, WEST FORK	51202020303	GREENE	INW0233_01	BRIDGE CREEK	DISSOLVED OXYGEN
WHITE RIVER, WEST FORK	51202020305	GREENE	INW0235_T1002	CAMP CREEK	E. COLI
WHITE RIVER, WEST FORK	51202020305	GREENE	INW0235_T1003	RICHLAND CREEK - UNNAMED TRIBUTARY	E. COLI
WHITE RIVER, WEST FORK	51202020306	GREENE	INW0236_T1001	CLIFTY BRANCH	E. COLI
WHITE RIVER, WEST FORK	51202020306	GREENE	INW0236_T1001	CLIFTY BRANCH	IMPAIRED BIOTIC COMMUNITIES
WHITE RIVER, WEST FORK	51202020306	GREENE	INW0236_T1002	CLIFTY BRANCH	NUTRIENTS
WHITE RIVER, WEST FORK	51202020306	GREENE	INW0236_T1002	CLIFTY BRANCH	DISSOLVED OXYGEN
WHITE RIVER, WEST FORK	51202020306	GREENE	INW0236_T1002	CLIFTY BRANCH	E. COLI
WHITE RIVER, WEST FORK	51202020306	GREENE	INW0236_T1003	STALCUP BRANCH	E. COLI
WHITE RIVER, WEST FORK	51202020307	GREENE	INW0237_01	PLUMMER CREEK	IMPAIRED BIOTIC COMMUNITIES
WHITE RIVER, WEST FORK	51202020307	GREENE	INW0237_02	PLUMMER CREEK	DISSOLVED OXYGEN
WHITE RIVER, WEST FORK	51202020307	GREENE	INW0237_02	PLUMMER CREEK	IMPAIRED BIOTIC COMMUNITIES
WHITE RIVER, WEST FORK	51202020307	GREENE	INW0237_T1003	BLACK ANKLE CREEK - UNNAMED TRIBUTARY	IMPAIRED BIOTIC COMMUNITIES
WHITE RIVER, WEST FORK		GREENE	INW0238_T1004	WILDCAT BRANCH	IMPAIRED BIOTIC COMMUNITIES
WHITE RIVER, WEST FORK		GREENE	INW0238_T1006	ORE BRANCH	IMPAIRED BIOTIC COMMUNITIES
WHITE RIVER, WEST FORK		GREENE	INW0239_T1001	FLYBOW BRANCH	IMPAIRED BIOTIC COMMUNITIES
WHITE RIVER, WEST FORK		GREENE	INW0241_T1164	LITTLE RICHLAND CREEK	IMPAIRED BIOTIC COMMUNITIES
WHITE RIVER, WEST FORK		GREENE	INW0242_01	LATTAS CREEK	E. COLI
WHITE RIVER, WEST FORK		GREENE	INW0242_T1001	MILLER CREEK	IMPAIRED BIOTIC COMMUNITIES
WHITE RIVER, WEST FORK		GREENE	INW0242_T1001	MILLER CREEK	E. COLI

BASIN	HYDROLOGIC UNIT CODE	COUNTY	ASSESSMENT UNIT ID	ASSESSMENT UNIT NAME	CAUSE OF IMPAIRMENT
WHITE RIVER, WEST FORK	51202020404	GREENE	INW0244_01	WHITE RIVER	NUTRIENTS
WHITE RIVER, WEST FORK	51202020404	GREENE	INW0244_01	WHITE RIVER	PCBS (FISH TISSUE)
WHITE RIVER, WEST FORK	51202020504	GREENE	INW0254_01	WHITE RIVER	PCBS (FISH TISSUE)
WHITE RIVER, WEST FORK	5120202050040	GREENE	INW0254_M1029	WHITE RIVER-NEWBERRY TRIBS	PCBS (FISH TISSUE)
WHITE RIVER, WEST FORK	51202020505	GREENE	INW0255_01	FOURMILE CREEK	IMPAIRED BIOTIC COMMUNITIES
WHITE RIVER, WEST FORK	51202020505	GREENE	INW0255_01	FOURMILE CREEK	E. COLI
WHITE RIVER, WEST FORK	51202020505	GREENE	INW0255_T1001	HALL BRANCH	E. COLI
WHITE RIVER, WEST FORK	51202020505	GREENE	INW0255_T1001	HALL BRANCH	IMPAIRED BIOTIC COMMUNITIES
WHITE RIVER, WEST FORK	51202020505	GREENE	INW0255_T1002	TIMMONS DITCH	E. COLI
WHITE RIVER, WEST FORK	51202020505	GREENE	INW0255_T1002	TIMMONS DITCH	IMPAIRED BIOTIC COMMUNITIES
WHITE RIVER, WEST FORK	51202020506	GREENE	INW0256_01	WHITE RIVER	PCBS (FISH TISSUE)
WHITE RIVER, WEST FORK	51202020506	GREENE	INW0256_01	WHITE RIVER	E. COLI
WHITE RIVER, WEST FORK	51202020506	GREENE	INW0256_01	WHITE RIVER	IMPAIRED BIOTIC COMMUNITIES
WHITE RIVER, WEST FORK	51202020508	DAVIESS	INW0258_01	WHITE RIVER	PCBS (FISH TISSUE)
WHITE RIVER, WEST FORK	5120202050080	GREENE	INW0258_M1030	WHITE RIVER, WEST FORK	PCBS (FISH TISSUE)
WHITE RIVER, WEST FORK	51202020602	GREENE	INW0262_01	BUCK CREEK	E. COLI
WHITE RIVER, WEST FORK	51202020603	GREENE	INW0263_01	BLACK CREEK	IMPAIRED BIOTIC COMMUNITIES
WHITE RIVER, WEST FORK	51202020603	SULLIVAN	INW0263_02	SPENCER CREEK	IMPAIRED BIOTIC COMMUNITIES
WHITE RIVER, WEST FORK	51202020604	GREENE	INW0264_01	BLACK CREEK	E. COLI
WHITE RIVER, WEST FORK	51202020605	KNOX	INW0265_01	BLACK CREEK	E. COLI
WHITE RIVER, WEST FORK	51202020605	KNOX	INW0265_T1001	SINGER DITCH	E. COLI
WHITE RIVER, WEST FORK	51202020605	KNOX	INW0265_T1002	HILL DITCH	E. COLI
WHITE RIVER, WEST FORK	51202020701	DAVIESS	INW0271_02	FLAT CREEK	NUTRIENTS
WHITE RIVER, WEST FORK	51202020701	DAVIESS	INW0271_02	FLAT CREEK	DISSOLVED OXYGEN
WHITE RIVER, WEST FORK	51202020701	DAVIESS	INW0271_T1003	FLAT CREEK	DISSOLVED OXYGEN
WHITE RIVER, WEST FORK	51202020701	DAVIESS	INW0271_T1003	FLAT CREEK	NUTRIENTS
WHITE RIVER, WEST FORK	51202020706	DAVIESS	INW0276_01	PRAIRIE CREEK, NORTH FORK	IMPAIRED BIOTIC COMMUNITIES
WHITE RIVER, WEST FORK	51202020706	DAVIESS	INW0276_02	PRAIRIE CREEK, NORTH FORK	IMPAIRED BIOTIC COMMUNITIES
WHITE RIVER, WEST FORK	51202020706	DAVIESS	INW0276_T1001	PRAIRIE CREEK, NORTH FORK - UNNAMED TRIBUTARY	NUTRIENTS
WHITE RIVER, WEST FORK	51202020706	DAVIESS	INW0276_T1001	PRAIRIE CREEK, NORTH FORK - UNNAMED TRIBUTARY	PH
WHITE RIVER, WEST FORK	51202020706	DAVIESS	INW0276_T1002	PRAIRIE CREEK, NORTH FORK - UNNAMED TRIBUTARY	E. COLI
WHITE RIVER, WEST FORK	51202020706	DAVIESS	INW0276_T1003	PRAIRIE CREEK, NORTH FORK - UNNAMED TRIBUTARY	E. COLI
WHITE RIVER, WEST FORK	51202020707	DAVIESS	INW0277_01	PRAIRIE CREEK	IMPAIRED BIOTIC COMMUNITIES
WHITE RIVER, WEST FORK	51202020803	KNOX	INW0283_01	WHITE RIVER	E. COLI
WHITE RIVER, WEST FORK	51202020803	KNOX	INW0283_01	WHITE RIVER	IMPAIRED BIOTIC COMMUNITIES
WHITE RIVER, WEST FORK	51202020803	KNOX	INW0283_01	WHITE RIVER	PCBS (FISH TISSUE)
WHITE RIVER, WEST FORK	51202020803	KNOX	INW0283_02	WHITE RIVER	E. COLI
WHITE RIVER, WEST FORK	51202020803	KNOX	INW0283_02	WHITE RIVER	PCBS (FISH TISSUE)
WHITE RIVER, WEST FORK	51202020804	KNOX	INW0284_01	WHITE RIVER	E. COLI
WHITE RIVER, WEST FORK	51202020804	KNOX	INW0284_01	WHITE RIVER	IMPAIRED BIOTIC COMMUNITIES
WHITE RIVER, WEST FORK		KNOX	INW0284_01	WHITE RIVER	PCBS (FISH TISSUE)
WHITE RIVER, WEST FORK		DAVIESS	INW0291_01	VEALE CREEK	E. COLI
WHITE RIVER, WEST FORK		DAVIESS	INW0292 01	VEALE CREEK	E. COLI
WHITE RIVER, WEST FORK		DAVIESS	INW0293_01	WHITE RIVER	IMPAIRED BIOTIC COMMUNITIES
WHITE RIVER, WEST FORK		DAVIESS	INW0293 01	WHITE RIVER	PCBS (FISH TISSUE)
WHITE RIVER, WEST FORK		DAVIESS	INW0293_T1001	HAWKINS CREEK	IMPAIRED BIOTIC COMMUNITIES

BASIN H	YDROLOGIC UNIT CODE	COUNTY	ASSESSMENT UNIT ID	ASSESSMENT UNIT NAME	CAUSE OF IMPAIRMENT
WHITE RIVER, WEST FORK 5	1202020905	KNOX	INW0295_T1001	KESSINGER DITCH - UNNAMED TRIBUTARY	PH
WHITE RIVER, WEST FORK 5	1202020905	KNOX	INW0295_T1001	KESSINGER DITCH - UNNAMED TRIBUTARY	DISSOLVED OXYGEN
WHITE RIVER, WEST FORK 5	1202020907	KNOX	INW0297_01	WHITE RIVER	IMPAIRED BIOTIC COMMUNITIES
WHITE RIVER, WEST FORK 5	1202020907	KNOX	INW0297_01	WHITE RIVER	PCBS (FISH TISSUE)
WHITE RIVER, WEST FORK 5	1202020907	DAVIESS	INW0297_02	WHITE RIVER	IMPAIRED BIOTIC COMMUNITIES
WHITE RIVER, WEST FORK 5	1202020907	DAVIESS	INW0297_02	WHITE RIVER	PCBS (FISH TISSUE)
WHITE RIVER, WEST FORK 5	1202021001	PIKE	INW02A1_01	WHITE RIVER	IMPAIRED BIOTIC COMMUNITIES
WHITE RIVER, WEST FORK 5	1202021001	PIKE	INW02A1_01	WHITE RIVER	E. COLI
WHITE RIVER, WEST FORK 5	1202021001	PIKE	INW02A1_01	WHITE RIVER	PCBS (FISH TISSUE)
WHITE RIVER, WEST FORK 5	1202021003	KNOX	INW02A3_01	WHITE RIVER	PCBS (FISH TISSUE)
WHITE RIVER, WEST FORK 5	1202021003	KNOX	INW02A3_01	WHITE RIVER	IMPAIRED BIOTIC COMMUNITIES
WHITE RIVER, WEST FORK 5	1202021003	KNOX	INW02A3_01	WHITE RIVER	E. COLI
WHITE RIVER, WEST FORK 5	1202021004	PIKE	INW02A4_01	HARBIN CREEK	E. COLI
WHITE RIVER, WEST FORK 5	1202021004	PIKE	INW02A4_02	CONGER CREEK	E. COLI
WHITE RIVER, WEST FORK 5	1202021004	PIKE	INW02A4_T1002	CONGER CREEK	E. COLI
WHITE RIVER, WEST FORK 5	1202021004	PIKE	INW02A4_T1003	HARBIN CREEK - UNNAMED TRIBUTARY	E. COLI
WHITE RIVER, WEST FORK 5	1202021006	GIBSON	INW02A6_02	WHITE RIVER	PCBS (FISH TISSUE)
WHITE RIVER, WEST FORK 5	1202021006	GIBSON	INW02A6_02	WHITE RIVER	E. COLI
WHITE RIVER, WEST FORK 5	1202021006	KNOX	INW02A6_03	WHITE RIVER	E. COLI
WHITE RIVER, WEST FORK 5	1202021006	KNOX	INW02A6_03	WHITE RIVER	PCBS (FISH TISSUE)
WHITE RIVER, WEST FORK 5	1202021007	KNOX	INW02A7_01	WHITE RIVER	IMPAIRED BIOTIC COMMUNITIES
WHITE RIVER, WEST FORK 5	1202021007	KNOX	INW02A7_01	WHITE RIVER	NUTRIENTS
WHITE RIVER, WEST FORK 5	1202021007	KNOX	INW02A7_01	WHITE RIVER	PCBS (FISH TISSUE)
WHITE RIVER, WEST FORK 5	120202080010	DAVIESS	INW02P1045_00	PRAIRIE CREEK RESERVOIR NO. A-4-1 (FISHER DAM)	E. COLI
WHITE RIVER, WEST FORK 5	120202010070	MONROE	INW02P1079_00	GRIFFY RESERVOIR	TOTAL MERCURY (FISH TISSUE)
WHITE RIVER, WEST FORK 5	1202030101	BOONE	INW0311_01	EDLIN DITCH	E. COLI
WHITE RIVER, WEST FORK 5	1202030101	BOONE	INW0311_T1002	GRASSY BRANCH	E. COLI
WHITE RIVER, WEST FORK 5	1202030102	HENDRICKS	INW0312_01	BIG WALNUT CREEK, EAST FORK	E. COLI
WHITE RIVER, WEST FORK 5	1202030104	HENDRICKS	INW0314_01	BIG WALNUT CREEK	E. COLI
WHITE RIVER, WEST FORK 5	1202030104	BOONE	INW0314_T1001	CUNNINGHAM DITCH	E. COLI
WHITE RIVER, WEST FORK 5	1202030201	PUTNAM	INW0321_01	OWL CREEK	E. COLI
WHITE RIVER, WEST FORK 5	1202030201	PUTNAM	INW0321_02	OWL CREEK	E. COLI
WHITE RIVER, WEST FORK 5	1202030201	PUTNAM	INW0321_T1003	OWL CREEK - UNNAMED TRIBUTARY	E. COLI
WHITE RIVER, WEST FORK 5	1202030201	PUTNAM	INW0321_T1005	OWL CREEK - UNNAMED TRIBUTARY	E. COLI
WHITE RIVER, WEST FORK 5	1202030201	PUTNAM	INW0321_T1007	OWL CREEK - UNNAMED TRIBUTARY	E. COLI
WHITE RIVER, WEST FORK 5	1202030202	PUTNAM	INW0322_01	LITTLE WALNUT CREEK	E. COLI
WHITE RIVER, WEST FORK 5	1202030202	PUTNAM	INW0322 02	LITTLE WALNUT CREEK	E. COLI
WHITE RIVER, WEST FORK 5			INW0322_03	JONES CREEK	E. COLI
WHITE RIVER, WEST FORK 5	1202030202	PUTNAM	INW0322 03	JONES CREEK	IMPAIRED BIOTIC COMMUNITIES
WHITE RIVER, WEST FORK 5			INW0322_04	JONES CREEK	E. COLI
WHITE RIVER, WEST FORK 5		PUTNAM	INW0322_05	FALLS BRANCH	E. COLI
WHITE RIVER, WEST FORK 5		PUTNAM	INW0322_T1003	LITTLE WALNUT CREEK - UNNAMED TRIBUTARY	E. COLI
WHITE RIVER, WEST FORK 5			_	LITTLE WALNUT CREEK	E. COLI
WHITE RIVER, WEST FORK 5		PUTNAM	INW0323_02	LONG BRANCH	E. COLI
			_	LEATHERMAN CREEK	E. COLI
WHITE RIVER, WEST FORK 5		LEUTINAM		ILEA I DENIVIAN CREEK	

BASIN	HYDROLOGIC UNIT CODE	COUNTY	ASSESSMENT UNIT ID	ASSESSMENT UNIT NAME	CAUSE OF IMPAIRMENT
WHITE RIVER, WEST FORK	51202030301	PUTNAM	INW0331_02	LITTLE DEER CREEK	IMPAIRED BIOTIC COMMUNITIES
WHITE RIVER, WEST FORK	51202030303	PUTNAM	INW0333_01	DEER CREEK	E. COLI
WHITE RIVER, WEST FORK	51202030303	PUTNAM	INW0333_02	DEER CREEK	E. COLI
WHITE RIVER, WEST FORK	51202030303	PUTNAM	INW0333_T1001	MOSQUITO CREEK	E. COLI
WHITE RIVER, WEST FORK	51202030303	PUTNAM	INW0333_T1003	ROCKY CREEK	E. COLI
WHITE RIVER, WEST FORK	51202030303	PUTNAM	INW0333_T1004	DEWEESE CREEK - UNNAMED TRIBUTARY	E. COLI
WHITE RIVER, WEST FORK	51202030303	PUTNAM	INW0333_T1006	LEATHERWOOD CREEK	E. COLI
WHITE RIVER, WEST FORK	51202030401	PUTNAM	INW0341_01	BIG WALNUT CREEK	E. COLI
WHITE RIVER, WEST FORK	51202030401	HENDRICKS	INW0341_T1007	BIG WALNUT CREEK - UNNAMED TRIBUTARY	E. COLI
WHITE RIVER, WEST FORK	51202030402	PUTNAM	INW0342_01	CLEAR CREEK	E. COLI
WHITE RIVER, WEST FORK	51202030402	PUTNAM	INW0342_02	CLEAR CREEK	E. COLI
WHITE RIVER, WEST FORK	51202030402	PUTNAM	INW0342_T1001	CLEAR CREEK	E. COLI
WHITE RIVER, WEST FORK	51202030402	PUTNAM	INW0342_T1003	CLEAR CREEK - UNNAMED TRIBUTARY	E. COLI
WHITE RIVER, WEST FORK	51202030402	PUTNAM	INW0342_T1004	MILLER CREEK	E. COLI
WHITE RIVER, WEST FORK	51202030403	PUTNAM	INW0343_01	BIG WALNUT CREEK	E. COLI
WHITE RIVER, WEST FORK	51202030403	PUTNAM	INW0343_T1001	PLUM CREEK	E. COLI
WHITE RIVER, WEST FORK	51202030403	PUTNAM	INW0343_T1002	BLEDSOE BRANCH	E. COLI
WHITE RIVER, WEST FORK	51202030404	PUTNAM	INW0344_01	BIG WALNUT CREEK	E. COLI
WHITE RIVER, WEST FORK	51202030405	PUTNAM	INW0345_01	BIG WALNUT CREEK	E. COLI
WHITE RIVER, WEST FORK	51202030405	PUTNAM	INW0345_01	BIG WALNUT CREEK	TOTAL MERCURY (FISH TISSUE)
WHITE RIVER, WEST FORK	51202030405	PUTNAM	INW0345_02	BIG WALNUT CREEK	E. COLI
WHITE RIVER, WEST FORK	51202030405	PUTNAM	INW0345_02	BIG WALNUT CREEK	NUTRIENTS
WHITE RIVER, WEST FORK	51202030405	PUTNAM	INW0345_02	BIG WALNUT CREEK	TOTAL MERCURY (FISH TISSUE)
WHITE RIVER, WEST FORK	51202030405	PUTNAM	INW0345_T1002	MAIDEN RUN	IMPAIRED BIOTIC COMMUNITIES
WHITE RIVER, WEST FORK	51202030405	PUTNAM	INW0345_T1003	JOHNSON BRANCH	E. COLI
WHITE RIVER, WEST FORK	51202030503	HENDRICKS	INW0353_01A	MILL CREEK - UNNAMED TRIBUTARY	E. COLI
WHITE RIVER, WEST FORK	51202030508	PUTNAM	INW0358_01	MILL CREEK	E. COLI
WHITE RIVER, WEST FORK	51202030508	PUTNAM	INW0358_T1001	BELLE UNION BRANCH	E. COLI
WHITE RIVER, WEST FORK	51202030508	PUTNAM	INW0358_T1002	COTTON BRANCH - UNNAMED TRIBUTARY	E. COLI
WHITE RIVER, WEST FORK	51202030509	PUTNAM	INW0359_01	MILL CREEK	E. COLI
WHITE RIVER, WEST FORK	51202030509	PUTNAM	INW0359_T1001	VERMILLION BRANCH	E. COLI
WHITE RIVER, WEST FORK	51202030509	PUTNAM	INW0359_T1003	HIGGINS BRANCH	E. COLI
WHITE RIVER, WEST FORK	51202030509	PUTNAM	INW0359_T1004	HIGGINS BRANCH	E. COLI
WHITE RIVER, WEST FORK	51202030510	PUTNAM	INW035A_01	MILL CREEK	E. COLI
WHITE RIVER, WEST FORK	51202030510	OWEN	INW035A_T1005	MILL CREEK - UNNAMED TRIBUTARY	E. COLI
WHITE RIVER, WEST FORK	51202030512	PUTNAM	INW035C_03	MILL CREEK	E. COLI
WHITE RIVER, WEST FORK	51202030601	CLAY	INW0361_01	BIRCH CREEK	NUTRIENTS
WHITE RIVER, WEST FORK	51202030601	CLAY	INW0361_01	BIRCH CREEK	IMPAIRED BIOTIC COMMUNITIES
WHITE RIVER, WEST FORK	51202030601	CLAY	INW0361_01	BIRCH CREEK	DISSOLVED OXYGEN
WHITE RIVER, WEST FORK	51202030601	CLAY	INW0361_T1001	LITTLE BIRCH CREEK	NUTRIENTS
WHITE RIVER, WEST FORK		CLAY	INW0361_T1001	LITTLE BIRCH CREEK	DISSOLVED OXYGEN
WHITE RIVER, WEST FORK		CLAY	INW0361_T1001	LITTLE BIRCH CREEK	IMPAIRED BIOTIC COMMUNITIES
WHITE RIVER, WEST FORK		CLAY	INW0371_01	CROYS CREEK	E. COLI
WHITE RIVER, WEST FORK		CLAY	INW0371_T1001	VAN BUREN CREEK	E. COLI
WHITE RIVER, WEST FORK		PUTNAM	INW0372_01	CROYS CREEK	IMPAIRED BIOTIC COMMUNITIES
WHITE RIVER, WEST FORK		PUTNAM	INW0372_01	CROYS CREEK	E. COLI

BASIN	HYDROLOGIC UNIT CODE	COUNTY	ASSESSMENT UNIT ID	ASSESSMENT UNIT NAME	CAUSE OF IMPAIRMENT
WHITE RIVER, WEST FORK	51202030702	CLAY	INW0372_T1001	BILLY CREEK	E. COLI
WHITE RIVER, WEST FORK	51202030702	CLAY	INW0372_T1002	GUN CREEK	E. COLI
WHITE RIVER, WEST FORK	51202030702	CLAY	INW0372_T1003	WESLEY DRAIN - UNNAMED TRIBUTARY	E. COLI
WHITE RIVER, WEST FORK	51202030702	PUTNAM	INW0372_T1004	CHURCH CREEK - UNNAMED TRIBUTARY	E. COLI
WHITE RIVER, WEST FORK	51202030703	OWEN	INW0373_01	JORDAN CREEK	E. COLI
WHITE RIVER, WEST FORK	51202030703	CLAY	INW0373_02	JORDAN CREEK	E. COLI
WHITE RIVER, WEST FORK	51202030703	OWEN	INW0373_T1001	JORDAN CREEK, NORTH FORK	E. COLI
WHITE RIVER, WEST FORK	51202030703	OWEN	INW0373_T1003	JORDAN CREEK - UNNAMED TRIBUTARY	E. COLI
WHITE RIVER, WEST FORK	51202030704	CLAY	INW0374_01	EEL RIVER	E. COLI
WHITE RIVER, WEST FORK	51202030704	CLAY	INW0374_T1002	SLATE RUN	E. COLI
WHITE RIVER, WEST FORK	51202030704	CLAY	INW0374_T1003	AHLEMEYER BRANCH	E. COLI
WHITE RIVER, WEST FORK	51202030706	CLAY	INW0376_T1001	HOG CREEK	E. COLI
WHITE RIVER, WEST FORK	51202030706	CLAY	INW0376_T1001	HOG CREEK	IMPAIRED BIOTIC COMMUNITIES
WHITE RIVER, WEST FORK	51202030804	CLAY	INW0384_01	EEL RIVER - UNNAMED TRIBUTARY	IMPAIRED BIOTIC COMMUNITIES
WHITE RIVER, WEST FORK	51202030805	CLAY	INW0385_01	EEL RIVER	IMPAIRED BIOTIC COMMUNITIES
WHITE RIVER, WEST FORK	51202030811	GREENE	INW038B_01	EEL RIVER	NUTRIENTS
WHITE RIVER, EAST FORK	51202040102	HENRY	INW0412_01	BIG BLUE RIVER	IMPAIRED BIOTIC COMMUNITIES
WHITE RIVER, EAST FORK	51202040102	HENRY	INW0412_T1007	LICK BRANCH	E. COLI
WHITE RIVER, EAST FORK	51202040103	HENRY	INW0413_01	BIG BLUE RIVER	PCBS (FISH TISSUE)
WHITE RIVER, EAST FORK	51202040103	HENRY	INW0413 01	BIG BLUE RIVER	IMPAIRED BIOTIC COMMUNITIES
WHITE RIVER, EAST FORK	51202040106	HENRY	INW0416 01	BIG BLUE RIVER	IMPAIRED BIOTIC COMMUNITIES
WHITE RIVER, EAST FORK		HENRY	INW0416 01	BIG BLUE RIVER	PCBS (FISH TISSUE)
WHITE RIVER, EAST FORK	51202040106	HENRY	INW0416 02	BIG BLUE RIVER	PCBS (FISH TISSUE)
WHITE RIVER, EAST FORK	51202040108	HENRY	INW0418_01	BIG BLUE RIVER	TOTAL MERCURY (FISH TISSUE)
WHITE RIVER, EAST FORK	51202040108	HENRY	INW0418 01	BIG BLUE RIVER	PCBS (FISH TISSUE)
WHITE RIVER, EAST FORK		RUSH	INW0418_02	BIG BLUE RIVER	PCBS (FISH TISSUE)
WHITE RIVER, EAST FORK		RUSH	INW0418_02	BIG BLUE RIVER	TOTAL MERCURY (FISH TISSUE)
WHITE RIVER, WEST FORK		RUSH	INW0421_01	LITTLE BLUE RIVER	DISSOLVED OXYGEN
WHITE RIVER, WEST FORK		RUSH	INW0423 01	LITTLE BLUE RIVER	IMPAIRED BIOTIC COMMUNITIES
WHITE RIVER, WEST FORK	51202040203	RUSH	INW0423 01	LITTLE BLUE RIVER	DISSOLVED OXYGEN
WHITE RIVER, EAST FORK	51202040205	SHELBY	INW0425_T1002	LITTLE BLUE RIVER - UNNAMED TRIBUTARY	E. COLI
WHITE RIVER, WEST FORK		SHELBY	INW0433_01	BRANDYWINE CREEK	E. COLI
WHITE RIVER, EAST FORK		SHELBY	INW0434 01	BRANDYWINE CREEK	E. COLI
WHITE RIVER, EAST FORK		SHELBY	INW0434_T1003	CLARK DITCH	E. COLI
WHITE RIVER, EAST FORK		HANCOCK	INW0441 01	SUGAR CREEK	DISSOLVED OXYGEN
WHITE RIVER, EAST FORK	51202040401	HANCOCK	INW0441 01	SUGAR CREEK	NUTRIENTS
WHITE RIVER, WEST FORK		HENRY	INW0441_01	SUGAR CREEK	E. COLI
WHITE RIVER, WEST FORK		HENRY	INW0441_T1001	HENDRICKS BROOK	E. COLI
WHITE RIVER, WEST FORK		HENRY	INW0441_T1002	GRAIN CREEK	E. COLI
WHITE RIVER, WEST FORK		HENRY	INW0441 T1003	PEE DEE DITCH	E. COLI
WHITE RIVER, WEST FORK		HANCOCK	INW0442_01	SUGAR CREEK	IMPAIRED BIOTIC COMMUNITIES
WHITE RIVER, EAST FORK		MARION	INW0454 01	BUCK CREEK	E. COLI
WHITE RIVER, WEST FORK		MARION	INW0454_T1002	DOE CREEK	E. COLI
WHITE RIVER, EAST FORK		MARION	INW0454_T1003	BIG RUN	E. COLI
WHITE RIVER, EAST FORK		JOHNSON	INW0461 01	YOUNGS CREEK	E. COLI
WHITE RIVER, EAST FORK		JOHNSON	INW0461_T1006	MOORES CREEK	E. COLI

BASIN	HYDROLOGIC UNIT CODE	COUNTY	ASSESSMENT UNIT ID	ASSESSMENT UNIT NAME	CAUSE OF IMPAIRMENT
WHITE RIVER, EAST FORK	51202040602	JOHNSON	INW0462_01	HURRICANE CREEK	E. COLI
WHITE RIVER, EAST FORK	51202040603	JOHNSON	INW0463_01	YOUNGS CREEK	E. COLI
WHITE RIVER, EAST FORK	51202040603	JOHNSON	INW0463_T1002	CANARY DITCH	E. COLI
WHITE RIVER, EAST FORK	51202040603	JOHNSON	INW0463_T1003	RAY CREEK	E. COLI
WHITE RIVER, EAST FORK	51202040604	JOHNSON	INW0464_01	YOUNGS CREEK	E. COLI
WHITE RIVER, EAST FORK	51202040604	JOHNSON	INW0464_02	YOUNGS CREEK	E. COLI
WHITE RIVER, EAST FORK	51202040701	SHELBY	INW0471_01	SNAIL CREEK	IMPAIRED BIOTIC COMMUNITIES
WHITE RIVER, WEST FORK	51202040701	SHELBY	INW0471_01	SNAIL CREEK	E. COLI
WHITE RIVER, WEST FORK	51202040701	JOHNSON	INW0471_T1001	SNODGRASS DITCH	E. COLI
WHITE RIVER, WEST FORK	51202040701	SHELBY	INW0471_T1002	SEXTON DITCH	DISSOLVED OXYGEN
WHITE RIVER, WEST FORK	51202040701	SHELBY	INW0471_T1002	SEXTON DITCH	E. COLI
WHITE RIVER, EAST FORK	51202040701	SHELBY	INW0471_T1004	DRY FORK	IMPAIRED BIOTIC COMMUNITIES
WHITE RIVER, EAST FORK	51202040702	JOHNSON	INW0472_T1001	LEATHERWOOD CREEK	DISSOLVED OXYGEN
WHITE RIVER, EAST FORK	51202040702	JOHNSON	INW0472_T1001	LEATHERWOOD CREEK	IMPAIRED BIOTIC COMMUNITIES
WHITE RIVER, EAST FORK	51202040702	JOHNSON	INW0472_T1001	LEATHERWOOD CREEK	E. COLI
WHITE RIVER, EAST FORK	51202040806	SHELBY	INW0486_02	BIG BLUE RIVER	PCBS (FISH TISSUE)
WHITE RIVER, EAST FORK	51202040807	SHELBY	INW0487_01	BIG BLUE RIVER	PCBS (FISH TISSUE)
WHITE RIVER, EAST FORK	5120204090010	JOHNSON	INW0491_01	EAST GRASSY CREEK	E. COLI
WHITE RIVER, EAST FORK	51202040903	BARTHOLOMEW		DRIFTWOOD RIVER	E. COLI
WHITE RIVER, EAST FORK	5120204090030	JOHNSON	INW0493_T1050	BREWER DITCH	E. COLI
WHITE RIVER, EAST FORK	51202040904	BARTHOLOMEW	INW0494 01	DRIFTWOOD RIVER	E. COLI
WHITE RIVER, EAST FORK	5120204100060	BARTHOLOMEW	INW04A6_M1046	DRIFTWOOD RIVER (NORTH OF CR 400N)	E. COLI
WHITE RIVER, EAST FORK	51202050301	RUSH	INW0531_T1002	HODGE DITCH	NUTRIENTS
WHITE RIVER, EAST FORK	51202050301	RUSH	INW0531_T1002	HODGE DITCH	E. COLI
WHITE RIVER, EAST FORK	51202050301	RUSH	INW0531_T1002	HODGE DITCH	DISSOLVED OXYGEN
WHITE RIVER, EAST FORK	51202050402	RUSH	INW0542_02	FLATROCK RIVER	TOTAL MERCURY (FISH TISSUE)
WHITE RIVER, EAST FORK	51202050403	RUSH	INW0543_01	FLATROCK RIVER	TOTAL MERCURY (FISH TISSUE)
WHITE RIVER, EAST FORK	51202050404	RUSH	INW0544_01	FLATROCK RIVER	TOTAL MERCURY (FISH TISSUE)
WHITE RIVER, EAST FORK	5120205050020	SHELBY	INW0552_T1013	FLATROCK RIVER-WILLOW PARK	PCBS (FISH TISSUE)
WHITE RIVER, EAST FORK	51202060101	RUSH	INW0611_01	CLIFTY CREEK, NORTH BRANCH	E. COLI
WHITE RIVER, EAST FORK	51202060102	DECATUR	INW0612_01	CLIFTY CREEK, MIDDLE FORK	E. COLI
WHITE RIVER, EAST FORK	51202060102	DECATUR	INW0612_T1005	CLIFTY CREEK, SOUTH BRANCH	E. COLI
WHITE RIVER, EAST FORK	5120206010030	RUSH	INW0613 00	CLIFTY CREEK, NORTH FORK (HEADWATER)	E. COLI
WHITE RIVER, EAST FORK		DECATUR	INW0613_03	· · · · · · · · · · · · · · · · · · ·	E. COLI
WHITE RIVER, EAST FORK		RUSH	INW0613_T1001	CLIFTY CREEK, NORTH FORK - UNNAMED TRIBUTARY	E. COLI
WHITE RIVER, EAST FORK		DECATUR	INW0614 01		E. COLI
WHITE RIVER, WEST FORK			INW0615 02		E. COLI
WHITE RIVER, WEST FORK		BARTHOLOMEW	_		E. COLI
WHITE RIVER, WEST FORK		DECATUR	INW0615_T1002	1	E. COLI
WHITE RIVER, WEST FORK		DECATUR	INW0615_T1003		E. COLI
WHITE RIVER, WEST FORK		DECATUR	INW0615_T1004		E. COLI
WHITE RIVER, WEST FORK		DECATUR	INW0615_T1005	·	E. COLI
WHITE RIVER, WEST FORK			INW0615_T1006		E. COLI
WHITE RIVER, WEST FORK		DECATUR	INW0615_T1006A		E. COLI
WHITE RIVER, EAST FORK		BARTHOLOMEW			E. COLI
				[

BASIN H	YDROLOGIC UNIT CODE	COUNTY	ASSESSMENT UNIT ID	ASSESSMENT UNIT NAME	CAUSE OF IMPAIRMENT
WHITE RIVER, EAST FORK 5	120206010140	BARTHOLOMEW	INW061E_00	CLIFTY CREEK	E. COLI
WHITE RIVER, EAST FORK 5	120206010150	BARTHOLOMEW	INW061F_00	SLOAN BRANCH CLIFTY CREEK	E. COLI
WHITE RIVER, EAST FORK 5	1202060205	BARTHOLOMEW	INW0625_01	WHITE RIVER	PCBS (FISH TISSUE)
WHITE RIVER, EAST FORK 5	1202060205	BARTHOLOMEW	INW0625_01	WHITE RIVER	E. COLI
WHITE RIVER, EAST FORK 5	1202060301	DECATUR	INW0631_01	SAND CREEK	E. COLI
WHITE RIVER, WEST FORK 5	1202060302	DECATUR	INW0632_01	MUDDY FORK SAND CREEK	E. COLI
WHITE RIVER, WEST FORK 5	1202060302	DECATUR	INW0632_02	MUDDY FORK SAND CREEK	IMPAIRED BIOTIC COMMUNITIES
WHITE RIVER, WEST FORK 5	1202060302	DECATUR	INW0632_02	MUDDY FORK SAND CREEK	E. COLI
WHITE RIVER, WEST FORK 5	1202060302	DECATUR	INW0632_T1004	MUDDY FORK SAND CREEK - UNNAMED TRIBUTARY	E. COLI
WHITE RIVER, EAST FORK 5	1202060303	DECATUR	INW0633_02	COBBS FORK	DISSOLVED OXYGEN
WHITE RIVER, EAST FORK 5	120206030030	DECATUR	INW0633_T1006	MUDDY FORK (DOWNSTREAM OF GREENSBURG CITY PARK LAKE)	E. COLI
WHITE RIVER, WEST FORK 5	1202060304	DECATUR	INW0634_01	SAND CREEK	IMPAIRED BIOTIC COMMUNITIES
WHITE RIVER, WEST FORK 5	1202060304	DECATUR	INW0634_01	SAND CREEK	E. COLI
WHITE RIVER, EAST FORK 5	120206030040	DECATUR	INW0634_T1004	SAND CREEK-GAYNORSVILLE	E. COLI
WHITE RIVER, WEST FORK 5	1202060304	DECATUR	INW0634_T1006	SAND CREEK - UNNAMED TRIBUTARY	E. COLI
WHITE RIVER, WEST FORK 5	1202060304	DECATUR	INW0634_T1007	LOST FORK	E. COLI
WHITE RIVER, EAST FORK 5	1202060305	DECATUR	INW0635_01	SAND CREEK	E. COLI
WHITE RIVER, EAST FORK 5	1202060308	DECATUR	INW0638_01	WYALOOSING CREEK	IMPAIRED BIOTIC COMMUNITIES
WHITE RIVER, EAST FORK 5	1202060310	BARTHOLOMEW	INW063A_02	SAND CREEK	E. COLI
WHITE RIVER, EAST FORK 5	1202060401	BARTHOLOMEW	INW0641_01	WHITE CREEK, EAST FORK	IMPAIRED BIOTIC COMMUNITIES
WHITE RIVER, EAST FORK 5	1202060401	BARTHOLOMEW	INW0641_02	WHITE CREEK, EAST FORK	IMPAIRED BIOTIC COMMUNITIES
WHITE RIVER, EAST FORK 5	1202060401	BARTHOLOMEW	INW0641_T1002	WHITE CREEK, EAST FORK - UNNAMED TRIBUTARY	IMPAIRED BIOTIC COMMUNITIES
WHITE RIVER, EAST FORK 5	120206040030	JACKSON	INW0643_M1016	EAST FORK WHITE RIVER	PCBS (FISH TISSUE)
WHITE RIVER, EAST FORK 5	120206040030	JACKSON	INW0643_M1016	EAST FORK WHITE RIVER	E. COLI
WHITE RIVER, WEST FORK 5	1202060404	JACKSON	INW0644_02	WHITE CREEK	IMPAIRED BIOTIC COMMUNITIES
WHITE RIVER, WEST FORK 5	1202060404	JACKSON	INW0644_02	WHITE CREEK	E. COLI
WHITE RIVER, EAST FORK 5	1202060405	JACKSON	INW0645_T1003	SPRAY CREEK	E. COLI
WHITE RIVER, EAST FORK 5	1202060501	JACKSON	INW0651_01	WHITE RIVER, EAST FORK	E. COLI
WHITE RIVER, EAST FORK 5	1202060501	JACKSON	INW0651_01	WHITE RIVER, EAST FORK	PCBS (FISH TISSUE)
WHITE RIVER, WEST FORK 5	1202060502	JACKSON	INW0652_01	WHITE RIVER, EAST FORK	E. COLI
WHITE RIVER, EAST FORK 5	1202060503	JACKSON	INW0653_01	WHITE RIVER, EAST FORK	PCBS (FISH TISSUE)
WHITE RIVER, EAST FORK 5	1202060503	JACKSON	INW0653_01	WHITE RIVER, EAST FORK	E. COLI
WHITE RIVER, EAST FORK 5	120206050070	JACKSON	INW0657_00	WHITE CREEK	E. COLI
WHITE RIVER, EAST FORK 5	120206050070	JACKSON	INW0657_T1024	WHITE CREEK-UNNAMED TRIBUTARY	E. COLI
WHITE RIVER, EAST FORK 5	120206050070	JACKSON	INW0657_T1024	UNNAMED TRIBUTARY	CHLORIDE
WHITE RIVER, EAST FORK 5	120206050070	JACKSON	INW0657_T1024	WHITE CREEK-UNNAMED TRIBUTARY	DISSOLVED OXYGEN
WHITE RIVER, EAST FORK 5	1202060601	JACKSON	INW0661_01	WHITE RIVER, EAST FORK	E. COLI
WHITE RIVER, EAST FORK 5	1202060601	JACKSON	INW0661_01	WHITE RIVER, EAST FORK	PCBS (FISH TISSUE)
WHITE RIVER, EAST FORK 5	1202060602	JACKSON	INW0662_01	WHITE RIVER, EAST FORK	PCBS (FISH TISSUE)
WHITE RIVER, EAST FORK 5	1202060602	JACKSON	INW0662_01	WHITE RIVER, EAST FORK	E. COLI
WHITE RIVER, EAST FORK 5	1202060603	JACKSON	INW0663_01	WHITE RIVER, EAST FORK	PCBS (FISH TISSUE)
WHITE RIVER, EAST FORK 5	120206060040	JACKSON	INW0664_M1020	EAST FORK WHITE RIVER	E. COLI
WHITE RIVER, EAST FORK 5	120206060040		INW0664_M1020	EAST FORK WHITE RIVER	PCBS (FISH TISSUE)
WHITE RIVER, EAST FORK 5	120206030030	DECATUR	INW06P1030_00	GREENSBURG RESERVOIR	PCBS (FISH TISSUE)
WHITE RIVER, EAST FORK 5	1202070101	RIPLEY	INW0711_01	BIG CREEK	IMPAIRED BIOTIC COMMUNITIES
WHITE RIVER, EAST FORK 5	1202070101	RIPLEY	INW0711_02	BIG CREEK	IMPAIRED BIOTIC COMMUNITIES

BASIN	HYDROLOGIC UNIT CODE	COUNTY	ASSESSMENT UNIT ID	ASSESSMENT UNIT NAME	CAUSE OF IMPAIRMENT
WHITE RIVER, EAST FORK	51202070101	RIPLEY	INW0711_T1002	BIG CREEK - UNNAMED TRIBUTARY	IMPAIRED BIOTIC COMMUNITIES
WHITE RIVER, EAST FORK	51202070102	JEFFERSON	INW0712_01	BIG CREEK	IMPAIRED BIOTIC COMMUNITIES
WHITE RIVER, EAST FORK	51202070102	RIPLEY	INW0712_T1001	BIG CREEK - UNNAMED TRIBUTARY	IMPAIRED BIOTIC COMMUNITIES
WHITE RIVER, EAST FORK	51202070102	JEFFERSON	INW0712_T1002	BIG CREEK - UNNAMED TRIBUTARY	IMPAIRED BIOTIC COMMUNITIES
WHITE RIVER, EAST FORK	51202070102	JEFFERSON	INW0712_T1003	MARBLE CREEK	IMPAIRED BIOTIC COMMUNITIES
WHITE RIVER, EAST FORK	51202070103	JEFFERSON	INW0713_01	MIDDLE FORK CREEK	E. COLI
WHITE RIVER, EAST FORK	51202070103	JEFFERSON	INW0713_01	MIDDLE FORK CREEK	IMPAIRED BIOTIC COMMUNITIES
WHITE RIVER, EAST FORK	51202070103	JEFFERSON	INW0713_T1002	MIDDLE FORK CREEK - UNNAMED TRIBUTARY	IMPAIRED BIOTIC COMMUNITIES
WHITE RIVER, EAST FORK	51202070103	JEFFERSON	INW0713_T1002	MIDDLE FORK CREEK - UNNAMED TRIBUTARY	E. COLI
WHITE RIVER, EAST FORK	51202070103	JEFFERSON	INW0713_T1003	TURKEY BRANCH	E. COLI
WHITE RIVER, EAST FORK	51202070103	JEFFERSON	INW0713_T1003	TURKEY BRANCH	IMPAIRED BIOTIC COMMUNITIES
WHITE RIVER, EAST FORK	51202070104	JEFFERSON	INW0714_01	BIG CREEK	IMPAIRED BIOTIC COMMUNITIES
WHITE RIVER, EAST FORK	51202070105	JEFFERSON	INW0715_02	BIG CREEK	E. COLI
WHITE RIVER, EAST FORK	51202070105	JEFFERSON	INW0715_T1002	HARBERTS CREEK	IMPAIRED BIOTIC COMMUNITIES
WHITE RIVER, EAST FORK	51202070201	RIPLEY	INW0721_01	GRAHAM CREEK	DISSOLVED OXYGEN
WHITE RIVER, EAST FORK	51202070201	RIPLEY	INW0721_01	GRAHAM CREEK	NUTRIENTS
WHITE RIVER, EAST FORK	51202070201	RIPLEY	INW0721_T1001	GRAHAM CREEK, NORTH FORK	DISSOLVED OXYGEN
WHITE RIVER, EAST FORK	51202070202	RIPLEY	INW0722_01	LITTLE GRAHAM CREEK	РН
WHITE RIVER, EAST FORK	51202070202	RIPLEY	INW0722_01	LITTLE GRAHAM CREEK	DISSOLVED OXYGEN
WHITE RIVER, EAST FORK	51202070202	RIPLEY	INW0722_01	LITTLE GRAHAM CREEK	IMPAIRED BIOTIC COMMUNITIES
WHITE RIVER, EAST FORK	51202070202	RIPLEY	INW0722_01	LITTLE GRAHAM CREEK	NUTRIENTS
WHITE RIVER, EAST FORK	51202070202	JENNINGS	INW0722_02	LITTLE GRAHAM CREEK	IMPAIRED BIOTIC COMMUNITIES
WHITE RIVER, EAST FORK	51202070202	JENNINGS	INW0722_02	LITTLE GRAHAM CREEK	РН
WHITE RIVER, EAST FORK	51202070202	JENNINGS	INW0722_02	LITTLE GRAHAM CREEK	NUTRIENTS
WHITE RIVER, WEST FORK	51202070202	JENNINGS	INW0722_02	LITTLE GRAHAM CREEK	E. COLI
WHITE RIVER, EAST FORK	51202070202	JENNINGS	INW0722_02	LITTLE GRAHAM CREEK	DISSOLVED OXYGEN
WHITE RIVER, EAST FORK	51202070203	RIPLEY	INW0723_01	GRAHAM CREEK	DISSOLVED OXYGEN
WHITE RIVER, EAST FORK	51202070203	RIPLEY	INW0723_T1001	HUNGRY HOLLOW	DISSOLVED OXYGEN
WHITE RIVER, EAST FORK	51202070203	JENNINGS	INW0723_T1002	RUSH BRANCH	DISSOLVED OXYGEN
WHITE RIVER, WEST FORK	51202070204	JENNINGS	INW0724_02	GRAHAM CREEK	E. COLI
WHITE RIVER, EAST FORK	51202070301	RIPLEY	INW0731_01	OTTER CREEK	РН
WHITE RIVER, EAST FORK	51202070301	RIPLEY	INW0731_01	OTTER CREEK	NUTRIENTS
WHITE RIVER, EAST FORK	51202070301	RIPLEY	INW0731_01	OTTER CREEK	DISSOLVED OXYGEN
WHITE RIVER, EAST FORK	51202070301	RIPLEY	INW0731_01	OTTER CREEK	IMPAIRED BIOTIC COMMUNITIES
WHITE RIVER, EAST FORK	51202070301	RIPLEY	INW0731_T1001	LONG BRANCH	IMPAIRED BIOTIC COMMUNITIES
WHITE RIVER, EAST FORK	51202070301	RIPLEY	INW0731_T1001	LONG BRANCH	DISSOLVED OXYGEN
WHITE RIVER, EAST FORK	51202070301	RIPLEY	INW0731_T1001	LONG BRANCH	РН
WHITE RIVER, EAST FORK	51202070301	RIPLEY	INW0731_T1001	LONG BRANCH	NUTRIENTS
WHITE RIVER, EAST FORK	51202070301	RIPLEY	INW0731_T1002	LITTLE OTTER CREEK	РН
WHITE RIVER, EAST FORK	51202070301	RIPLEY	INW0731_T1002	LITTLE OTTER CREEK	IMPAIRED BIOTIC COMMUNITIES
WHITE RIVER, EAST FORK		RIPLEY	INW0731_T1002	LITTLE OTTER CREEK	DISSOLVED OXYGEN
WHITE RIVER, EAST FORK		RIPLEY	INW0732_01	OTTER CREEK	DISSOLVED OXYGEN
WHITE RIVER, EAST FORK		RIPLEY	INW0732_01	OTTER CREEK	IMPAIRED BIOTIC COMMUNITIES
•			_		IMPAIRED BIOTIC COMMUNITIES
WHITE RIVER, EAST FORK	51202070302	JENNINGS	INW0732 02	OTTER CREEK	TIME AINED DIG FIG COMMONTILS
WHITE RIVER, EAST FORK WHITE RIVER, EAST FORK		JENNINGS JENNINGS	INW0732_02 INW0732_02	OTTER CREEK	DISSOLVED OXYGEN

BASIN HYD	DROLOGIC UNIT CODE	COUNTY	ASSESSMENT UNIT ID	ASSESSMENT UNIT NAME	CAUSE OF IMPAIRMENT
WHITE RIVER, EAST FORK 5120	202070302	RIPLEY	INW0732_T1001	FALLING TIMBER BRANCH	IMPAIRED BIOTIC COMMUNITIES
WHITE RIVER, EAST FORK 5120	202070303	JENNINGS	INW0733_01	OTTER CREEK	IMPAIRED BIOTIC COMMUNITIES
WHITE RIVER, EAST FORK 5120	202070303	JENNINGS	INW0733_T1005	CROOKED CREEK	IMPAIRED BIOTIC COMMUNITIES
WHITE RIVER, EAST FORK 5120	202070303	JENNINGS	INW0733_T1006	CROOKED CREEK - UNNAMED TRIBUTARY	IMPAIRED BIOTIC COMMUNITIES
WHITE RIVER, EAST FORK 5120	202070303	JENNINGS	INW0733_T1007	GOOSE RUN	IMPAIRED BIOTIC COMMUNITIES
WHITE RIVER, EAST FORK 5120	202070401	DECATUR	INW0741_01	VERNON FORK MUSCATATUCK RIVER	NUTRIENTS
WHITE RIVER, EAST FORK 5120	202070401	DECATUR	INW0741_01	VERNON FORK MUSCATATUCK RIVER	PH
WHITE RIVER, EAST FORK 5120	202070401	DECATUR	INW0741_01	VERNON FORK MUSCATATUCK RIVER	IMPAIRED BIOTIC COMMUNITIES
WHITE RIVER, EAST FORK 5120	202070401	DECATUR	INW0741_01	VERNON FORK MUSCATATUCK RIVER	DISSOLVED OXYGEN
WHITE RIVER, EAST FORK 5120	202070401	DECATUR	INW0741_02	VERNON FORK MUSCATATUCK RIVER	NUTRIENTS
WHITE RIVER, EAST FORK 5120	202070401	DECATUR	INW0741_02	VERNON FORK MUSCATATUCK RIVER	PH
WHITE RIVER, EAST FORK 5120	202070403	JENNINGS	INW0743_T1002	BRUSH CREEK	NUTRIENTS
WHITE RIVER, EAST FORK 5120	202070404	JENNINGS	INW0744_01	VERNON FORK MUSCATATUCK RIVER	IMPAIRED BIOTIC COMMUNITIES
WHITE RIVER, EAST FORK 5120	202070404	JENNINGS	INW0744_01	VERNON FORK MUSCATATUCK RIVER	NUTRIENTS
WHITE RIVER, EAST FORK 5120	202070404	JENNINGS	INW0744_T1002	LONG BRANCH	IMPAIRED BIOTIC COMMUNITIES
WHITE RIVER, EAST FORK 5120	202070404	JENNINGS	INW0744_T1002	LONG BRANCH	NUTRIENTS
WHITE RIVER, EAST FORK 5120	02070505	SCOTT	INW0755_02	STUCKER FORK	AMMONIA
WHITE RIVER, EAST FORK 5120	202070505	SCOTT	INW0755_02	STUCKER FORK	DISSOLVED OXYGEN
WHITE RIVER, EAST FORK 5120	02070505	SCOTT	INW0755_02	STUCKER FORK	IMPAIRED BIOTIC COMMUNITIES
WHITE RIVER, EAST FORK 5120	202070601	JEFFERSON	INW0761_01	LITTLE CREEK	E. COLI
WHITE RIVER, EAST FORK 5120	202070603	JEFFERSON	INW0763_01	BIG CREEK	E. COLI
WHITE RIVER, EAST FORK 5120	202070603	JEFFERSON	INW0763_T1001	WALTON CREEK	E. COLI
WHITE RIVER, WEST FORK 5120	202070605	JEFFERSON	INW0765_01	MUSCATATUCK RIVER	E. COLI
WHITE RIVER, WEST FORK 5120	202070605	SCOTT	INW0765_02	MUSCATATUCK RIVER	E. COLI
WHITE RIVER, EAST FORK 5120	202070606	JACKSON	INW0766_01	MUSCATATUCK RIVER	DISSOLVED OXYGEN
WHITE RIVER, EAST FORK 5120	202070606	SCOTT	INW0766_T1003	MUSCATATUCK RIVER - UNNAMED TRIBUTARY	E. COLI
WHITE RIVER, EAST FORK 5120	202070606	JACKSON	INW0766_T1004	DENS FORD DITCH	E. COLI
WHITE RIVER, WEST FORK 5120	202070701	JENNINGS	INW0771_01	VERNON FORK MUSCATATUCK RIVER	E. COLI
WHITE RIVER, EAST FORK 5120	202070701	JENNINGS	INW0771_01	VERNON FORK MUSCATATUCK RIVER	TOTAL MERCURY (FISH TISSUE)
WHITE RIVER, EAST FORK 5120	202070702	JENNINGS	INW0772_01	SIXMILE CREEK	IMPAIRED BIOTIC COMMUNITIES
WHITE RIVER, EAST FORK 5120	202070702	JENNINGS	INW0772_01A	SIXMILE CREEK	DISSOLVED OXYGEN
WHITE RIVER, EAST FORK 5120	202070702	JENNINGS	INW0772_01A	SIXMILE CREEK	IMPAIRED BIOTIC COMMUNITIES
WHITE RIVER, EAST FORK 5120	202070703	JENNINGS	INW0773_01	STORM CREEK	DISSOLVED OXYGEN
WHITE RIVER, EAST FORK 5120	202070703	JENNINGS	INW0773_01	STORM CREEK	IMPAIRED BIOTIC COMMUNITIES
WHITE RIVER, EAST FORK 5120	202070703	JACKSON	INW0773_02	STORM CREEK	IMPAIRED BIOTIC COMMUNITIES
WHITE RIVER, EAST FORK 5120	202070703	JACKSON	INW0773_02	STORM CREEK	DISSOLVED OXYGEN
WHITE RIVER, EAST FORK 5120	202070703	JENNINGS	INW0773_T1002	STORM CREEK - UNNAMED TRIBUTARY	IMPAIRED BIOTIC COMMUNITIES
WHITE RIVER, EAST FORK 5120	202070703	JENNINGS	INW0773_T1002	STORM CREEK - UNNAMED TRIBUTARY	DISSOLVED OXYGEN
WHITE RIVER, EAST FORK 5120	202070703	JACKSON	INW0773_T1004	STORM CREEK - UNNAMED TRIBUTARY	IMPAIRED BIOTIC COMMUNITIES
WHITE RIVER, EAST FORK 5120	202070703		_	STORM CREEK - UNNAMED TRIBUTARY	DISSOLVED OXYGEN
WHITE RIVER, EAST FORK 5120	+		INW0773_T1004A	STORM CREEK - UNNAMED TRIBUTARY	IMPAIRED BIOTIC COMMUNITIES
			_	STORM CREEK - UNNAMED TRIBUTARY	DISSOLVED OXYGEN
WHITE RIVER, EAST FORK 5120					E. COLI
WHITE RIVER, EAST FORK 5120			INW0774_02	MUTTON CREEK	DISSOLVED OXYGEN
WHITE RIVER, EAST FORK 5120			_	MUTTON CREEK	IMPAIRED BIOTIC COMMUNITIES
WHITE RIVER, EAST FORK 5120			INW0774_03	MUTTON CREEK	IMPAIRED BIOTIC COMMUNITIES

BASIN HYE	DROLOGIC UNIT CODE	COUNTY	ASSESSMENT UNIT ID	ASSESSMENT UNIT NAME	CAUSE OF IMPAIRMENT
WHITE RIVER, WEST FORK 512	202070704	JACKSON	INW0774_03	MUTTON CREEK	E. COLI
WHITE RIVER, EAST FORK 512	202070704	JACKSON	INW0774_T1003	MUTTON CREEK - UNNAMED TRIBUTARY	DISSOLVED OXYGEN
WHITE RIVER, EAST FORK 512	202070704	JACKSON	INW0774_T1003	MUTTON CREEK - UNNAMED TRIBUTARY	IMPAIRED BIOTIC COMMUNITIES
WHITE RIVER, EAST FORK 512	202070704	JACKSON	INW0774_T1005	SANDY BRANCH	IMPAIRED BIOTIC COMMUNITIES
WHITE RIVER, EAST FORK 512	202070704	JACKSON	INW0774_T1006	LUTHER MCDONALD DITCH	IMPAIRED BIOTIC COMMUNITIES
WHITE RIVER, EAST FORK 512	202070705	JENNINGS	INW0775_01	VERNON FORK MUSCATATUCK RIVER	DISSOLVED OXYGEN
WHITE RIVER, EAST FORK 512	202070705	JENNINGS	INW0775_01	VERNON FORK MUSCATATUCK RIVER	TOTAL MERCURY (FISH TISSUE)
WHITE RIVER, EAST FORK 512	202070705	JENNINGS	INW0775_T1001	POLLY BRANCH	DISSOLVED OXYGEN
WHITE RIVER, EAST FORK 512	202070705	JENNINGS	INW0775_T1001	POLLY BRANCH	TOTAL MERCURY (FISH TISSUE)
WHITE RIVER, EAST FORK 512	202070705	JENNINGS	INW0775_T1003	TEA CREEK	DISSOLVED OXYGEN
WHITE RIVER, EAST FORK 512	202070705	JENNINGS	INW0775_T1003	TEA CREEK	E. COLI
WHITE RIVER, EAST FORK 512	202070705	JENNINGS	INW0775_T1003	TEA CREEK	IMPAIRED BIOTIC COMMUNITIES
WHITE RIVER, WEST FORK 512	202070706	JACKSON	INW0776_01	VERNON FORK MUSCATATUCK RIVER	DISSOLVED OXYGEN
WHITE RIVER, EAST FORK 512	202070802	WASHINGTON	INW0782_01	ELK CREEK	E. COLI
WHITE RIVER, WEST FORK 512	202070803	SCOTT	INW0783_01	HONEY RUN	E. COLI
WHITE RIVER, WEST FORK 512	202070803	SCOTT	INW0783_01	HONEY RUN	DISSOLVED OXYGEN
WHITE RIVER, WEST FORK 512	202070803	SCOTT	INW0783_01	HONEY RUN	IMPAIRED BIOTIC COMMUNITIES
WHITE RIVER, WEST FORK 512	202070803	WASHINGTON	INW0783_04	THOMAS DITCH	E. COLI
WHITE RIVER, WEST FORK 5120	202070803	WASHINGTON	INW0783_04	THOMAS DITCH	IMPAIRED BIOTIC COMMUNITIES
WHITE RIVER, WEST FORK 5120	202070803	WASHINGTON	INW0783_04	THOMAS DITCH	DISSOLVED OXYGEN
WHITE RIVER, EAST FORK 5120	202070902	WASHINGTON	INW0792_01	MUSCATATUCK RIVER	E. COLI
WHITE RIVER, EAST FORK 5120	202070902	JACKSON	INW0792_01	MUSCATATUCK RIVER	TOTAL MERCURY (FISH TISSUE)
WHITE RIVER, EAST FORK 5120	202070902	JACKSON	INW0792_02	SMART DITCH	E. COLI
WHITE RIVER, EAST FORK 5120	202070902	JACKSON	INW0792_02	SMART DITCH	DISSOLVED OXYGEN
WHITE RIVER, EAST FORK 5120	202070902	JACKSON	INW0792_02	SMART DITCH	IMPAIRED BIOTIC COMMUNITIES
WHITE RIVER, EAST FORK 512	202070902	WASHINGTON	INW0792_03	MUSCATATUCK RIVER	DISSOLVED OXYGEN
WHITE RIVER, EAST FORK 512	202070902	WASHINGTON	INW0792_03	MUSCATATUCK RIVER	E. COLI
WHITE RIVER, EAST FORK 512	202070902	WASHINGTON	INW0792_03	MUSCATATUCK RIVER	TOTAL MERCURY (FISH TISSUE)
WHITE RIVER, EAST FORK 512	202070904	WASHINGTON	INW0794_01	DELANEY CREEK	E. COLI
WHITE RIVER, EAST FORK 512	202070904	WASHINGTON	INW0794_02	DELANEY CREEK	E. COLI
WHITE RIVER, EAST FORK 512	202070904	WASHINGTON	INW0794_T1001	WINSLOW HOLLOW	E. COLI
WHITE RIVER, EAST FORK 512	202070904	WASHINGTON	INW0794_T1002	SPURGEON HOLLOW	E. COLI
WHITE RIVER, EAST FORK 512	202070904	WASHINGTON	INW0794_T1003	CLAY HILL HOLLOW	E. COLI
WHITE RIVER, EAST FORK 512	202070904	WASHINGTON	INW0794_T1004		E. COLI
WHITE RIVER, EAST FORK 512	202070904	WASHINGTON	INW0794_T1008	DUNCAN BRANCH	E. COLI
WHITE RIVER, EAST FORK 512	202070905	JACKSON	INW0795_01	MUSCATATUCK RIVER	IMPAIRED BIOTIC COMMUNITIES
WHITE RIVER, EAST FORK 512	202070905		INW0795_01	MUSCATATUCK RIVER	TOTAL MERCURY (FISH TISSUE)
WHITE RIVER, EAST FORK 512	202070905	JACKSON	INW0795_01	MUSCATATUCK RIVER	DISSOLVED OXYGEN
WHITE RIVER, EAST FORK 512			INW0795_02	MUSCATATUCK RIVER	TOTAL MERCURY (FISH TISSUE)
WHITE RIVER, EAST FORK 512	202070905	WASHINGTON	INW0795_02	MUSCATATUCK RIVER	PCBS (FISH TISSUE)
WHITE RIVER, EAST FORK 512			INW0795_02	MUSCATATUCK RIVER	DISSOLVED OXYGEN
WHITE RIVER, EAST FORK 512			INW0795_02	MUSCATATUCK RIVER	IMPAIRED BIOTIC COMMUNITIES
WHITE RIVER, EAST FORK 512	20207030050	SCOTT	INW07P1040_00	HARDY LAKE	PCBS (FISH TISSUE)
WHITE RIVER, WEST FORK 512	202080101		_		DISSOLVED OXYGEN
WHITE RIVER, WEST FORK 512	202080101	WASHINGTON	INW0811_02		E. COLI
WHITE RIVER, EAST FORK 512	202080102	WASHINGTON	INW0812_01	BUFFALO CREEK	E. COLI

BASIN	HYDROLOGIC UNIT CODE	COUNTY	ASSESSMENT UNIT ID	ASSESSMENT UNIT NAME	CAUSE OF IMPAIRMENT
WHITE RIVER, EAST FORK	51202080102	WASHINGTON	INW0812_T1002	BUFFALO CREEK	E. COLI
WHITE RIVER, EAST FORK	51202080103	WASHINGTON	INW0813_02	TWIN CREEK	E. COLI
WHITE RIVER, EAST FORK	51202080104	JACKSON	INW0814_01	EAST FORK WHITE RIVER	PCBS (FISH TISSUE)
WHITE RIVER, EAST FORK	51202080203	LAWRENCE	INW0821_T1004	CRAWFORD CREEK	DISSOLVED OXYGEN
WHITE RIVER, EAST FORK	51202080202	LAWRENCE	INW0822_01	GUTHRIE CREEK	IMPAIRED BIOTIC COMMUNITIES
WHITE RIVER, EAST FORK	51202080202	JACKSON	INW0822_T1001	CLEAR SPRING CREEK	IMPAIRED BIOTIC COMMUNITIES
WHITE RIVER, EAST FORK	51202080202	JACKSON	INW0822_T1002	DRY CREEK	IMPAIRED BIOTIC COMMUNITIES
WHITE RIVER, EAST FORK	51202080203	LAWRENCE	INW0823_01	GUTHRIE CREEK	E. COLI
WHITE RIVER, EAST FORK	51202080203	LAWRENCE	INW0823_01	GUTHRIE CREEK	DISSOLVED OXYGEN
WHITE RIVER, EAST FORK	51202080203	LAWRENCE	INW0823_02	GUTHRIE CREEK	E. COLI
WHITE RIVER, EAST FORK	51202080203	LAWRENCE	INW0823_T1003A	CRAWFORD CREEK	DISSOLVED OXYGEN
WHITE RIVER, EAST FORK	51202080302	WASHINGTON	INW0832_01	EAST FORK WHITE RIVER	PCBS (FISH TISSUE)
WHITE RIVER, EAST FORK	51202080302	LAWRENCE	INW0832_02	EAST FORK WHITE RIVER	PCBS (FISH TISSUE)
WHITE RIVER, EAST FORK	51202080302	WASHINGTON	INW0832_T1002	CLIFTY CREEK	E. COLI
WHITE RIVER, EAST FORK		WASHINGTON	INW0832_T1002	CLIFTY CREEK	PCBS (FISH TISSUE)
WHITE RIVER, EAST FORK	51202080304	LAWRENCE	INW0834_01	EAST FORK WHITE RIVER	PCBS (FISH TISSUE)
WHITE RIVER, EAST FORK	51202080304	LAWRENCE	INW0834_02	EAST FORK WHITE RIVER	PCBS (FISH TISSUE)
WHITE RIVER, WEST FORK	51202080402	JACKSON	INW0842_01	LITTLE SALT CREEK	E. COLI
WHITE RIVER, WEST FORK	51202080402	JACKSON	INW0842_02	LITTLE SALT CREEK	E. COLI
WHITE RIVER, WEST FORK	51202080404	BROWN	INW0844_01	SOUTH FORK SALT CREEK	DISSOLVED OXYGEN
WHITE RIVER, WEST FORK	51202080404	BROWN	INW0844_01	SOUTH FORK SALT CREEK	IMPAIRED BIOTIC COMMUNITIES
WHITE RIVER, EAST FORK		BROWN	INW0871_T1004A	CROOKED CREEK	E. COLI
WHITE RIVER, EAST FORK		MONROE	INW0882 01	CLEAR CREEK	PCBS (FISH TISSUE)
WHITE RIVER, EAST FORK		MONROE	INW0883_01	CLEAR CREEK	E. COLI
WHITE RIVER, EAST FORK	51202080803	MONROE	INW0883_01	CLEAR CREEK	PCBS (FISH TISSUE)
WHITE RIVER, EAST FORK		MONROE	INW0883_02	CLEAR CREEK	E. COLI
WHITE RIVER, EAST FORK		MONROE	INW0883_02	CLEAR CREEK	PCBS (FISH TISSUE)
WHITE RIVER, EAST FORK		LAWRENCE	INW0884_T1002	HENDERSON CREEK	IMPAIRED BIOTIC COMMUNITIES
WHITE RIVER, EAST FORK		MONROE	INW0886_01	SALT CREEK	TOTAL MERCURY (FISH TISSUE)
WHITE RIVER, EAST FORK		LAWRENCE	INW0886 02	SALT CREEK	TOTAL MERCURY (FISH TISSUE)
WHITE RIVER, EAST FORK	51202080806	LAWRENCE	INW0886_02	SALT CREEK	PCBS (FISH TISSUE)
WHITE RIVER, EAST FORK		LAWRENCE	INW0886_03	SALT CREEK	PCBS (FISH TISSUE)
WHITE RIVER, EAST FORK		LAWRENCE	INW0886_03	SALT CREEK	TOTAL MERCURY (FISH TISSUE)
WHITE RIVER, EAST FORK		LAWRENCE	INW0886_04	SALT CREEK	PCBS (FISH TISSUE)
WHITE RIVER, EAST FORK		LAWRENCE	INW0886 04	SALT CREEK	TOTAL MERCURY (FISH TISSUE)
WHITE RIVER, EAST FORK	51202080806	LAWRENCE	INW0886_T1004	WOLF CREEK	IMPAIRED BIOTIC COMMUNITIES
WHITE RIVER, EAST FORK		LAWRENCE	INW0886 T1007	PLEASANT RUN	PCBS (FISH TISSUE)
WHITE RIVER, EAST FORK		LAWRENCE	INW0886_T1007	PLEASANT RUN	IMPAIRED BIOTIC COMMUNITIES
WHITE RIVER, EAST FORK		LAWRENCE	INW0887 01	SALT CREEK	PCBS (FISH TISSUE)
WHITE RIVER, EAST FORK		LAWRENCE	INW0887 01	SALT CREEK	TOTAL MERCURY (FISH TISSUE)
WHITE RIVER, WEST FORK		LAWRENCE	INW0892 01	INDIAN CREEK	E. COLI
WHITE RIVER, WEST FORK		LAWRENCE	INW0892_T1002	MITCHELL BRANCH	E. COLI
WHITE RIVER, WEST FORK		LAWRENCE	INW0893 T1004	SPRING CREEK	E. COLI
WHITE RIVER, EAST FORK		MARTIN	INW0896 01	INDIAN CREEK	TOTAL MERCURY (FISH TISSUE)
WHITE RIVER, EAST FORK		MARTIN	INW0896 02	INDIAN CREEK	TOTAL MERCURY (FISH TISSUE)
	51202081001	LAWRENCE	INW08A1_01	LEATHERWOOD CREEK	E. COLI

BASIN HYD	DROLOGIC UNIT CODE	COUNTY	ASSESSMENT UNIT ID	ASSESSMENT UNIT NAME	CAUSE OF IMPAIRMENT
WHITE RIVER, EAST FORK 5120	02081001 I	LAWRENCE	INW08A1_02	SOUTH FORK LEATHERWOOD CREEK	E. COLI
WHITE RIVER, EAST FORK 5120	02081002	LAWRENCE	INW08A2_01	EAST FORK WHITE RIVER	PCBS (FISH TISSUE)
WHITE RIVER, EAST FORK 5120	02081003	LAWRENCE	INW08A3_01	EAST FORK WHITE RIVER	PCBS (FISH TISSUE)
WHITE RIVER, EAST FORK 5120	02081003	LAWRENCE	INW08A3_T1001	LEATHERWOOD CREEK	DISSOLVED OXYGEN
WHITE RIVER, EAST FORK 5120	02081003	LAWRENCE	INW08A3_T1001	LEATHERWOOD CREEK	E. COLI
WHITE RIVER, EAST FORK 5120	02081003	LAWRENCE	INW08A3_T1003	SPIDER CREEK	DISSOLVED OXYGEN
WHITE RIVER, EAST FORK 5120	02081003	LAWRENCE	INW08A3_T1003	SPIDER CREEK	E. COLI
WHITE RIVER, EAST FORK 5120	02081005	LAWRENCE	INW08A5_01	EAST FORK WHITE RIVER	PCBS (FISH TISSUE)
WHITE RIVER, WEST FORK 5120	02081005	LAWRENCE	INW08A5_01	EAST FORK WHITE RIVER	E. COLI
WHITE RIVER, EAST FORK 5120	02081006	MARTIN	INW08A6_01	EAST FORK WHITE RIVER	IMPAIRED BIOTIC COMMUNITIES
WHITE RIVER, EAST FORK 5120	02081006	LAWRENCE	INW08A6_01	EAST FORK WHITE RIVER	PCBS (FISH TISSUE)
WHITE RIVER, WEST FORK 5120	02081103	MARTIN	INW08B3_01	BOGGS CREEK	E. COLI
WHITE RIVER, EAST FORK 5120	02081103	MARTIN	INW08B3_02	BOGGS CREEK	E. COLI
WHITE RIVER, EAST FORK 5120	02081103 I	MARTIN	INW08B3_03	BOGGS CREEK	E. COLI
WHITE RIVER, EAST FORK 5120	02081205	ORANGE	INW08C5_01	LOST RIVER	E. COLI
WHITE RIVER, EAST FORK 5120	02081303	ORANGE	INW08D3_01	LICK CREEK	E. COLI
WHITE RIVER, EAST FORK 5120	02081303	ORANGE	INW08D3_02	LICK CREEK	E. COLI
WHITE RIVER, EAST FORK 5120	02081304	ORANGE	INW08D4_01	FRENCH LICK CREEK	E. COLI
WHITE RIVER, EAST FORK 5120	02081304	ORANGE	INW08D4_T1010	FRENCH LICK CREEK - UNNAMED TRIBUTARY	E. COLI
WHITE RIVER, EAST FORK 5120	02081304	ORANGE	INW08D4_T1010	FRENCH LICK CREEK - UNNAMED TRIBUTARY	IMPAIRED BIOTIC COMMUNITIES
WHITE RIVER, WEST FORK 5120	02081305	ORANGE	INW08D5_01	LOST RIVER	IMPAIRED BIOTIC COMMUNITIES
WHITE RIVER, WEST FORK 5120	02081305	ORANGE	INW08D5_01	LOST RIVER	E. COLI
WHITE RIVER, EAST FORK 5120	02081305	ORANGE	INW08D5_02	LOST RIVER	E. COLI
WHITE RIVER, EAST FORK 5120	02081305	ORANGE	INW08D5_03	LOST RIVER	E. COLI
WHITE RIVER, EAST FORK 5120	02081307	MARTIN	INW08D7_01	LOST RIVER	E. COLI
WHITE RIVER, EAST FORK 5120	02081308	MARTIN	INW08D8_01	LOST RIVER	E. COLI
WHITE RIVER, EAST FORK 5120	02081308	MARTIN	INW08D8_T1003	LOST RIVER - UNNAMED TRIBUTARY (HARNER HOLLOW)	IMPAIRED BIOTIC COMMUNITIES
WHITE RIVER, EAST FORK 5120	02081308	MARTIN	INW08D8_T1003	LOST RIVER - UNNAMED TRIBUTARY (HARNER HOLLOW)	DISSOLVED OXYGEN
WHITE RIVER, EAST FORK 5120	02081402	LAWRENCE	INW08E2_01	BEAVER CREEK	IMPAIRED BIOTIC COMMUNITIES
WHITE RIVER, EAST FORK 5120	02081403	MARTIN	INW08E3_01	BEAVER CREEK	DISSOLVED OXYGEN
WHITE RIVER, EAST FORK 5120	02081403	MARTIN	INW08E3_T1001	BEAVER CREEK - UNNAMED TRIBUTARY	DISSOLVED OXYGEN
WHITE RIVER, EAST FORK 5120	02081404	MARTIN	INW08E4_01	EAST FORK WHITE RIVER	PCBS (FISH TISSUE)
WHITE RIVER, EAST FORK 5120	02081404	MARTIN	INW08E4_02	EAST FORK WHITE RIVER	PCBS (FISH TISSUE)
WHITE RIVER, EAST FORK 5120	02081404	MARTIN	INW08E4_T1001	INDIAN CREEK	TOTAL MERCURY (FISH TISSUE)
WHITE RIVER, EAST FORK 5120	02081406	MARTIN	INW08E6_01	EAST FORK WHITE RIVER	PCBS (FISH TISSUE)
WHITE RIVER, EAST FORK 5120	02081407	MARTIN	INW08E7_01	EAST FORK WHITE RIVER	PCBS (FISH TISSUE)
WHITE RIVER, WEST FORK 5120	02081502	DUBOIS	INW08F2_01	LOWER EAST FORK WHITE RIVER	E. COLI
WHITE RIVER, EAST FORK 5120	02081502	MARTIN	INW08F2_01	LOWER EAST FORK WHITE RIVER	IMPAIRED BIOTIC COMMUNITIES
WHITE RIVER, EAST FORK 5120	02081502	MARTIN	INW08F2_01	LOWER EAST FORK WHITE RIVER	PCBS (FISH TISSUE)
			INW08F4_01	EAST FORK WHITE RIVER	PCBS (FISH TISSUE)
WHITE RIVER, EAST FORK 5120				EAST FORK WHITE RIVER	PCBS (FISH TISSUE)
·			_	SUGAR CREEK	E. COLI
WHITE RIVER, EAST FORK 5120			_	SUGAR CREEK	DISSOLVED OXYGEN
WHITE RIVER, EAST FORK 5120				EAST FORK WHITE RIVER - UNNAMED TRIBUTARY	DISSOLVED OXYGEN
WHITE RIVER, EAST FORK 5120				EAST FORK WHITE RIVER - UNNAMED TRIBUTARY	E. COLI
WHITE RIVER, EAST FORK 5120			INW08F6_01	EAST FORK WHITE RIVER	PCBS (FISH TISSUE)

BASIN	HYDROLOGIC UNIT CODE	COUNTY	ASSESSMENT UNIT ID	ASSESSMENT UNIT NAME	CAUSE OF IMPAIRMENT
WHITE RIVER, EAST FORK	51202081508	PIKE	INW08F8_01	EAST FORK WHITE RIVER	PCBS (FISH TISSUE)
WHITE RIVER, EAST FORK	51202081509	PIKE	INW08F9_01	EAST FORK WHITE RIVER	PCBS (FISH TISSUE)
WHITE RIVER, EAST FORK	5120208160060	ORANGE	INW08G6_02	LICK CREEK	E. COLI
WHITE RIVER, EAST FORK	5120208170060	MONROE	INW08P1024_00	MONROE RESERVOIR (LOWER)	ALGAE
WHITE RIVER, EAST FORK	5120208170060	MONROE	INW08P1024_00	MONROE RESERVOIR (LOWER)	TASTE AND ODOR
WHITE RIVER, EAST FORK	5120208170060	MONROE	INW08P1024_00	MONROE RESERVOIR (LOWER)	TOTAL MERCURY (FISH TISSUE)
WHITE RIVER, EAST FORK	5120208010050	WASHINGTON	INW08P1051_00	JOHN HAYS LAKE	ALGAE
WHITE RIVER, EAST FORK	5120208010050	WASHINGTON	INW08P1051_00	JOHN HAYS LAKE	TASTE AND ODOR
WHITE RIVER, EAST FORK	5120208090010	MONROE	INW08P1111_00	WEIMER LAKE	TOTAL MERCURY (FISH TISSUE)
WHITE RIVER, EAST FORK	5120208080040	MONROE	INW08P1140_00	MONROE RESERVOIR (UPPER)	TASTE AND ODOR
WHITE RIVER, EAST FORK	5120208080040	MONROE	INW08P1140_00	MONROE RESERVOIR (UPPER)	TOTAL MERCURY (FISH TISSUE)
WHITE RIVER, EAST FORK	5120208080040	MONROE	INW08P1140_00	MONROE RESERVOIR (UPPER)	ALGAE